General Disclaimer

One or more of the Following Statements may affect this Document


- This document has been reproduced from the best copy furnished by the organizational source. It is being released in the interest of making available as much information as possible.
- This document may contain data, which exceeds the sheet parameters. It was furnished in this condition by the organizational source and is the best copy available.
- This document may contain tone-on-tone or color graphs, charts and/or pictures, which have been reproduced in black and white.
- This document is paginated as submitted by the original source.
- Portions of this document are not fully legible due to the historical nature of some
 of the material. However, it is the best reproduction available from the original
 submission.

Produced by the NASA Center for Aerospace Information (CASI)

E7.6-10.0.90 CR-145993

"Made available under NASA sponsorship to the interest of early and wide dissemination of Earth Resources Survey Program information and without liability for any use made thereot."





(E76-10090) RETRANSMISSION OF HYDROMETRIC DATA IN CANADA Progress Report, 1 Apr. - 30 Sep. 1975 (Department of the Environment, Ottawa) 12 p HC \$3.50 CSCL 14B

N76-16513

Unclas G3/43 00090

SR 28190

Retransmission of Hydrometric

Data in Canada

R.A. Halliday

Applied Hydrology Livision Department of the Environment Ottawa, Ontario, Canada KIA OE7

October 1975

Type I Report for the period April - September, 1975

"Made available under NASA sponsorship in the interest of early and wide dissemination of Earth Resources Survey Program information and without liability for any use made thereof."

Retransmission of Hydrometric

Data in Canada

R.A. Halliday

Applied Hydrology Livision Department of the Environment Ottawa, Ontario, Canada KIA OE7

October 1975

Type I Report for the period April - September, 1975

1. SR No.	2. Type of Report	3. Recipient's Catalog No.
28190	Type 1	
4. Title		5. Report Date
Retransmission o	f Hydrometric Data in Canada	October 1975
Notice to the second	in in it is a second of the contract	6. Period Covered
		April 1 - September 30, 1975
7. Principal Investi	lgator	8. No. of Pages
R.A. Halliday		9
9. Name and Address Organization Applied Hydrolog	ss of Principal Investigators	10. Principal Investiga. Rept. No
Department of th	e Environment	11. GSFC Technical Monitor
Ottawa, Ontario	K1A 9E7	Frederick Gordon
12. Sponsoring Agen	cy Name and Address	13. Key Words (Selected by Principal Investigator)
As above		Landsat COES
		Landsat, GOES
		Data Retransmission

14. Supplementary Notes

Report prepared by I.A. Reid and R.A. Halliday

15. Abstract

Thirteen Data Collection Platforms, nine GE and four Ball Brothers Research Corporation (BBRC) Convertible Data Collection Platforms model CDCP-100 (CDCP), are transmitting hydrometric and meteorological data from remote hydrometric stations within Canada's mainland to Landsat 2.

The system has met requirements and the suitability of retransmission by satellite has been demonstrated. Several CDCPs have been checked out at a site on the Bow River below Carseland Dam near Calgary, Alberta. Experiments using one BBRC CDCP are being made in the GOES mode. So far these experiments have been unsuccessful.

TYPE I PROGRESS REPORT FOR PERIOD APRIL 1 TO SEPTEMBER 30, 1975

1. Accomplishments

The program continued with accomplishments during the reporting period as follows:

Four Ball Brothers Research Corporation (BBRC) Convertible Data Collection Platforms Model CDCP-100 were installed in the Landsat mode. One BBRC CDCP-100 was converted to the GOES mode for transmission to SMS-1 located over the equator at 75° west longitude. Unfortunately the National Environmental Satellite Service (NESS) did not receive transmissions. Checks are now being made to find out the cause of the trouble so that remedial measures can be taken.

Below are listed the DCPs installed during the report period. All units are transmitting water level data.

DCP	Date Installed 1975	Station	Lat.	Long.
6126	March 25	Carney Creek below Pambrun Creek	50° 10'	116° 35'
6502	Aug 7	Churchill River at Muskrat Falls	53° 15'	60° 47'
6404	Aug 13	St. Francis River at Outlet of Glasier Lake	47 ⁰ 12 ¹	68° 57'
6512	July 15	Root River near the mouth	62° 291	123° 26'
6572	July 15	South Nahanni River above Virginia	61° 38'	125 ⁰ 48'

Platform 6126 on Carney Creek was removed from the Duncan River below B.B. Creek Station on November 20, 1974 as land line telemetry was extended to the site by the British Columbia Hydro-Electric Power Authority. The DCP at its new location will be used mainly for providing water level data for flood forecasting on the Fraser River. DCP battery voltage data are also transmitted.

Platform 6502 on the Churchill River is used to monitor the inflow to the Churchill Falls Hydro Electric Power Project. The plant has a generating canacity of 5 x 10^6 kW and supplies power to the eastern part of the continent.

Platform 6504 is located on the St. Francis River, a tributary to the St. John River in New Brunswick. This station is ice-free providing accurate discharge data in the winter and spring when the stage-discharge relations for other stations are affected by ice. The data are used in the Streamflow Synthesis and Reservoir Regulation (SSARR) forecasting model for the lower Saint John River.

Platforms 6512 and 6517 are on the Root and South Nahanni River, tributaries to the Mackenzie River. The data from these stations along with data transmitted by DCPs from the Mackenzie River itself are used in preparing daily water level forecasts of the Mackenzie River during the short navigation season.

Many of the Ball DCPs have been tested and readied for installation at a site on the Bow River below Carseland Dam near Calgary, Alberta. (Fig. 1)




Figure 1 - Bow River Test Site

The antenna on the left is for Landsat; on the right GOES. In the center is a 3.5 W Solarex Corporation Model 435 Solar panel that is being tested as a battery charger. The unit has a cut-off voltage of 14.7 V and is installed 3.m above ground level facing due south at an elevation angle of 45 degrees. The maximum daily output has been in the order of 4500 C with 1500 C being produced in intermittent overcast conditions.

A BBRC add-on memory module has been connected to DCP 6210 which belongs to another Principal Investigator. Every 15 minutes a water level reading is entered into a shift register consisting of twelve, 60 bit memory sets. The memory sets are transmitted sequentially every 90 seconds. The number of messages received is sufficient to reconstruct the water level hydrograph on the basis of one reading every 15 minutes.

A new data format has been implemented since receiving the BBRC platforms. To meet the requirements of NESS for the SMS-GOES system an American Standard Code for Information Interchange (ASCII) compatible format will be used for all parallel digital words. This will save changing interface cables in the field if platforms are converted from Landsat to GOES operation. The format requires that the most significant digit be on the left, but that within each digit, the most significant bit be on the right. All the BBRC and GE platforms except 6102 and 6232 will transmit in the new format. DCPs 6102 and 6232 are used in the serial digital mode as they are transmitting water level and meteorological data stored in an interface unit supplied by the Atmospheric Environment Service, Department of the Environment.

An example of the computer printout prepared from the data collection system card output is shown as Figure 2. Water level data are in the ASCII compatible format.

						į	7										ď	ď	M	T.	1 3	K)N		Z1	77	T	8	I	9	7	1	D	N	A	R.
D. 07MC083	I NO. 6150		DA VOLTS	3.222	3.222	3.222	3.222	3.222	3.222	3.225	3.222	3.222	3.222	3.222	3.222	3.222	1						.242		-245	245	242.	į	.242		.222	.222		3.222	-225	
STATION NO.	PLATFORM		07 VOLTS	00000	000.0	000.0	•	9	•	٩.		•	ě	ē	=	=	990.0	9	600.	ě.		000.0	-	0.00	=	960.0					000.0	•	0.000	.00	0000	
			90	00	9	00	9	9	90	2	00	8	0	0	9	3	2	90	o 0	0		90	2	9	0	0	.		. a		9	9	9	00	00	
TONE POINT			90	90	90	000	99	90	90	00	*0	90	00	0	•	9	0	90	90	•	90	90		9	90	•	3 (9 9		06	90	00	20	3	
ATHABASCA NEAR CRACKINGSTONE	PAGE 5		04 VOLTS	•	0.0.0	•	9	00.	•	9	00000	9	. 02	9	. 00	•	. 00	9	6			0.00	9	0.00	ē.	0000		9 6		9	0	80.	.00		•	
LAKE ATHABASC			03 volts	0.00	0	0.000	0.000	•		0	0	0.000	0.000	0.000	000.0		0.00	0	000.0	0000	000.0	000.0	0.00	000.0	0.000	000	•	> €	9 C	000		000.0	000.0	0.00		
			STAGE	86.18	•	-	86.26	ۏ	6	86.24	•	86.38	96.39	86.38	66.26	86.28	66.20	86.24	86.28	86.28	96.25	N	96.24	86.24	86.26	86.26	96.26	0000		86.18	86.18	56.18	66.22	86.22	96,22	
ES BRANCH	1975		TIME (CST)	21 49 17	•	W.	_	10 67 30		10 13 29	N	25	55		8 8 9	11 2	13 2	1 53 4	ň		88 33 39	10 15 53	10 10 54	17	2	=	7	200	12 01 22		8	1	37 1	23 40 12	43.1	1
HATER RESCURCES BRANCH	DATE 0CT. 23,1975	STTAHA, ONT.	DATE	20.	26.	SEP 20,75	SEP 29.75	2	2.5	29	•	N	2	N	N		M	~	29.7	SEP 29,75	SEP 38.75	SEP 30-75	'n		30.	177		5117	OEF 56479		1	=	9	200	7.0	

ORIGINAL PAGE IS OF POOR QUALITY

Figure 2 - Printout of Data From DCS Output Cards

2. Major Problems

The supply of mating connectors for the BBRC platforms has been a problem. Initially, the mating connectors listed in the BBRC manual were incorrect. This took some time to sort out. Then the delivery of the connectors from United States manufacturers was slow as these connectors were not a shelf item. The problem could have been avoided if supply of mating connectors was called for in the CDCP-100 specifications.

3. Significant Results

The project continues to demonstrate the feasibility of transmitting hydrometric data to polar orbiting spacecraft and using these data for quasi-operational purposes.

4. Significant Changes in Operating Procedures

The adoption of the ASCII compatible format mentioned above.

5. Published Articles or Papers

A news release entitled "Satellite Data System Expanded" authored by Stephen Rybak, Inland Waters Information, Dept. of the Environment was released to the Canadian wire service on August 7, 1975. A copy appears at the end of this report. A paper entitled "Data Retransmission by Satellite for Operational Purposes" by R.A. Halliday was prepared for presentation at the International Seminar on Modern Developments in Hydrometry, Padua, Italy during September 8-13, 1975.

A paper entitled "Some Operational Uses of Satellite"

Retransmission in Canada" by R.A. Halliday and I.A. Reid was prepared

for presentation at Tenth International Symposium on Remote Sensing

of Environment at Ann Arbor, Michigan, U.S.A. during October 6-10, 1975.

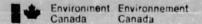
6. Recommendations

It is still true that, on the basis of the results to date, it is apparent that retransmission by satellite is an excellent method of obtaining data from isolated areas. In vast regions of Canada, it is the only way to obtain data on a near real time basis. It is therefore recommended that data required from remote areas be retransmitted by satellite.

7. Future Plans

To install the remaining BBRC Platforms and to determine cause of the malfunction of the BBRC DCP in the GCES mode.

To carry out corrective measures and test one or two additional BBRC DCPs in the GOES mode.



News Release Communique

FOR IMMEDIATE RELEASE

SATELLITE DATA SYSTEM EXPANDED

Environment Canada is expanding its use of satellites to gather vital information on water levels and flows from remote survey stations.

The Inland Waters Directorate will add 21 automatic data offection platforms this summer to the 9 in service to beam information to two U.S. resources vatellites for retransmission to ground stations in the United States and on to Canada.

Data retransmitted by the Land Satellite (LANDSAT) and Geostationary
Operational Environmental Satellite (GOES) can be put to use in Canada within an hour
of being recorded at the remote monitoring sites. Normally such information would be
stored at the inaccessible survey stations until a special trip was made to retrieve
the data.

In a three-year experiment using the LANDSAT satellite, information from nine Data Collection Platforms (DCPs) was put to use immediately in p. paring flood forecasts on the Fraser River; regulating power production on the Columbia; forecasting water levels for barge transportation on the Mackenzie; preparing a monthly run-off forecast; and planning hydrometric survey operations in Northern Ontario.

The first nine platforms were experimental. They were installed three years ago at Water Survey of Canada stations that were difficult and costly to reach. The sites provided a wide range of climatic conditions, which included temperatures as low as -50°C, winds up to 110/km/hr, and snow depths of two metres or more. Only one platform failed - because it was struck by lightning.

Flatforms recorded flows, water levels, precipitation, air temperature, water velocity, and spring ice break-up. Each platform reported as many as 20 times a day to the orbiting LANDSAT satellite, which relayed data to the LANDSAT receiving station in Maryland. Data were partially processed and then forwarded to the

This information was released to the wire services on the date indicated. Despite the delay, some releases and speeches are mailed to out of-rown media because the content is not time-dependent or because it will be useful for background files.

Cette information a eté traismise aux agencies de présse à lo date indiquée. Malgré le rotard, certains communiqués et discours sont expédiés aux media de l'extériour, parce que leur contenu n'a rich à voir arec les défais ou parce qu'ils peuvent servir comme documentation.

Canada Centre for Remote Sensing in Ottawa over a telephone line. The whole process took from 30 to 40 minutes.

The LANDSAT satellite experiment proved that retransmission of data on a "real-time" basis was reliable, accurate and relatively inex nsive.

More than 200 Water Survey of Canada gauging stations in remote areas are in now being considered as possible platform sites, and the Prairie Provinces Water

Board is considering additional sites.

- 30 -

EDITOR'S NOTE: A visit to the Ottawa-area DCP site for photographs and an interview with the IWD project coordinator. Bob Halliday, can be arranged upon request.

84/7/29/75 Stephen Rybak Inland Waters Information (613) 997-1319/997-1255