MSA CR-170573 E83-10278

"Made available under NASA sponsorship In the interest of early and wide dissemination of Earth Resources Survey Program information and without liability for any use made thereor."

LANDSAT D

DATA FORMAT CONTROL BOOK


(B83-10278)LANDSAT-DDATAFORMAT CONTROLN83-26145BOOK.VOLUME 6, APPENDIX K:UNPROCESSEDMULTISPECTRAL SCANNER HIGH DENSITY TAPE(HDT-RM/HDT-GM)(General Electric Co.)15 pUnclasHC A02/MF A01CSCL 05B G3/4300278

VOLUME VI APPENDIX K

UNPROCESSED

MULTISPECTRAL SCANNER HIGH DENSITY TAPE

(HDT-RM/GM)



- ;

١

LANDSAT-D DATA FORMAT CONTROL BOOK VOLUME VI APPENDIX K UNPROCESSED MULTISPECTRAL SCANNER HIGH DENSITY TAPE

-

=

(HDT-RM/HDT-GM)

PREPARED FOR

NATIONAL AERONAUTICS AND SPACE ADMINISTRATION

GODDARD SPACE FLIGHT CENTER

GREENBELT, MARYLAND

UNDER

CONTRACT NO. NAS5-25300

PREPARED BY

GENERAL ELECTRIC COMPANY SPACE SYSTEMS DIVISION LANHAM, MARYLAND

. :

4

LANDSAT-D

مربي وورميسيم بيروي بدانية المحقوقة لماتنا البرام المراجر المراجع

DATA FORMAT CONTROL BOOK

VOLUME VI APPENDIX K

UNPROCESSED

MULTISPECTRAL SCANNER

HIGH DENSITY TAPE

(HDT-RM/HDT-CM)

mdersea PREPARED BY: K. Andersen, Systems Analyst Engineer

APPROVED BY:

Manager, LSD System Engineering T. Aepli,

APPROVED BY R. Katucky, Landsat-D Program Marager

ISSUED BY:

<u>10:19.81</u> Gr-Ees.E CONTROL and REPRODUCTION PRINT

LSD-L/L-WPC-132

REVISION LOG

This log identifies those portions of this document which have been revised since original issue. Revised portions of each page, for the current revision only, are identified by marginal striping.

Revision	Page No.	Para.	No. Affected	Rev. Date
Á	3-1		3.1.2	2 September 1980
A	3-2	Fí	gure 3.1-1	2 September 1980
Incorp	orates AN	-01		
B	Cur	rrent respons	itle person: J, Dietz 1.1	
B	1-1 1-2			29 September 1981
**	3-1		1.2, 1.3, 1.4 3.1.1, 3.1.2,	**
44	3-2	1	Figure 3.1-1	••
**	3-3		3.1.3, 3.1.4, 3.3	61
42	4-1	I	Section 4	ft
Incor	porates Al	N-02 & 03	OP/PCER	10.19.81
		Í		
		2 2 2 2 2 2 2 2 2 2 2 2 2 2 2 2 2 2 2		
	{			
	1	1		
		1		
	1	4		
		1		
		1		
	Í	I		
	{			
	ļ			
	[ľ		
	j			
		ľ		CES 10075
			111	
		Í		

;

مىيە تەرىپىلەت بەتلەر بەرىچە بەرىپەت بەرىپەت تەرىپەت بەتلەر بەرىپەت بەرىكەت مەتلەر 1100 مەتلەر بەر بەتلەر بە

TABLE OF CONTENTS

SECTION		.•	PAGE		
1	SCOP	E			
	1.1	Introduction	1-1		
	1.2	Putpobe	1-2		
	1.3	Applicability	1-2		
	1.4	Data Processing	1-2		
2	APPL				
	2.1	Government Documents	2-1		
	2.2	General Electric Company Documents	2-1		
	2.3		2-1		
3	FORMATS				
	3.1	Tape Format	3-1		
		3.1.1 Recorded-data Formats	3-1		
		3.1.2 Gaps and Spacing	3-1		
		3.1.3 Time Code Information	3-3		
		3.1.4 Tape Reel Capacity	3-3		
	3.2	Image Data Format	3-3		
	3.3	Time Code Format	3-3		

4

;

;

. 1

1

.

ł

1 -----

:


٠,

•

ABBREVIATIONS, ACRONYMS, SYMBOLS AND TERMS

GES 10075

1



, ,

••••

.

.

:

.

.

1

GES 10075

1

- -]

SECTION 1

Scope

1.1 INTRODUCTION

The NASA GSFC Landsat-D Project is developing a Data Management System (DMS) to provide a variety of standard image products from the thematic mapper (TM) and multispectral scanner (MSS) instruments. The major digital image processing functions to be performed by the DMS for Landsat-D include: screening imagery for quality, determining cloud cover, applying radiometric and geometric corrections (including resampling the data in either cubic convolution or nearest neighbor techniques and presenting the data in either a space oblique mercator, universal transverse mercator, or polar stereographic projection), and copying original archive output trpes for distribution. Inputs to the DMS will include unprocessed MSS data which ic recorded on HDT-RM or HDT-GM tapes. An HDT-RM is a 28-track, high density tape and an HDT-GM is a 14-track, non-bias recorded, high density tape, both of which conform to the ANSI standard for high density digital tape recording.

This specification establishes the requirements for the format of the Landsat-D HDT-RM/HDT-GM. These requirements represent both derived and allocated requirements from the GSFC Specification for the Landsat-D System, GSFC-430-D-100C.

Requirements for this appendix to Data Format Control Book, Volume VI, "Products" (SVS 10127) are allocated or derived from the GSFC Specification for the Landsat-D System (GSFC-430-D-100).

7]

1.2 PURPOSE

.....

The purpose of this document is to define the format of the input HDTs which contain unprocessed MSS image data.

This document and those cited in Section 2 provide the complete data format specifications for HDT-RM and HDT-GM.

1.3 APPLICABILITY

This document applies to all Landsat-D unprocessed MSS data tapes recorded by either the DMS, the Domsat Interface Facility (DIF), or by any other receiving ground station designated to interface directly with the GS during data acquisition or relay operations.

1.4 DATA PROCESSING

HDT-RM tapes are the unprocessed data input to the MSS Image Processing System. All MSS data initially recorded on HDT-GM is copied to HDT-RM prior to data processing.

SECTION 2

. .---

ε.

.....

APPLICABLE DOCUMENTS

2.1 GOVERNMENT DOCUMENTS

None

r ...

:

٠

`. .

> > ١

•

2.2 GENERAL ELECTRIC COMPANY DOCUMENTS

a. SVS 10126

Data Format Control Book Volume V, Payload

b. SVS 10127

Data Format Control Book Volume VI, Products

2.3 OTHER DOCUMENTS

None

SECTION 3

FORMATS

3.1 TAPE FORMAT

3.1.1 RECORDED-DATA FORMATS

Unprocessed MSS data and IRIG-A time code data will be recorded on HDT-RM/HDT-GM tapes through the operations of a Martin-Honeywell high density digital tape recorder. HDT-RM are recorded on a 28-track model no. 2879-L and HDT-GM are recorded on a 14-track Model no. 1479-L or on 14-track recorders that are fully compatible with the 1479-L. The recorder tape format (i.e., track assignments, packing density, and recorder framing, randomizing, and error correction capability format specifications) are defined in Data Format Control Book Volume VI: Products.

3.1.2 GAPS AND SPACING

Image data will be recorded on HDT-RM/HDT-GM tapes in segments which correspond to periods of MSS transmission from Landsat. As illustrated in Figure 3.1-1 each HDT-RM/HDT-GM contains, typically, from one to five unprocessed MSS data segment. The data gaps are created by HDDR control between data segments. The gap footage corrusponds to the HDDR start/stop and the time required to exercise either manual or computer control of the HDDR. Gap footage will vary from the allowable minimum of five feet for HDT-RM or 19 feet for HDT-GM to a typical maximum of 300 feet for HDT-RM or 1000 feet for HDT-GM. The minimum allowable footage is a constraint of the MSS Image Processing System.

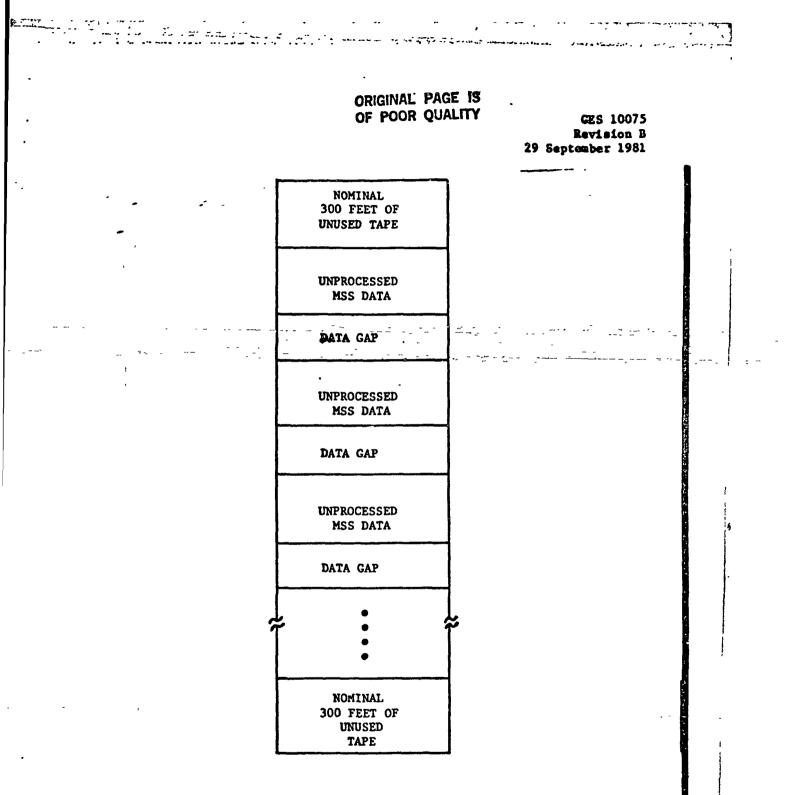


Figure 3.1-1. HDT-RM/HDT-GM Tape Layout

3-2

.

ORIGINAL PAGE IS OF POOR QUALITY

GES 10075 Revision B 29 September 1981 ł

A length (300 feet nominal) of unused tape will be provided at the beginning and end of each HDT-RM/HDT-GM tape reel for tape handling use.

3.1.3 TIME CODE INFORMATION

1

· · · · · · · · · ·

. : .

• •

: .

Time code data will be recorded continuously on RDT-RM from the beginning of the first image data segment to the end of the last image data segment (i.e., contiguous across all-gaps between image data segments). Time code data will not normally be provided through the tape handling sections at the beginning and end of each reel.

3.1.4 TAPE REEL CAPACITY

The amount of image data recorded on any HDT-RM/HDT-GM tape will vary according to the number of segments in which the data is grouped. No more than 205 Landsat scenes may be recorded on any one HDT-RM tape, or 51 on any one HDT-GM, respecting subsequent processing constraints.

3.2 IMAGE DATA FORMAT

Unprocessed MSS data for each data segment will be provided to and from the HDT recorder in the sensor output data format defined in Data Format Control Book Volume V: Payload.

3.3 TIME CODE FORMAT

The reference time code data will be recorded in IRIG-A format on each HDT-RM tape to indicate the time at which the tape was recorded, and to serve as an index mechanism for locating specific image data. Time code will be recorded at a data rate corresponding to MSS data being recorded at real-time (i.e., a 15.06

الموجعة يهده فتراجا والرجا بالراج بالداجة حاكره بالقساطسط بعداء العا ORIGINAL PAGE IS OF POOR QUALITY GES 10075 Rey. ton B 29 September 1981 HHz MSS_data playback will result in a 10 KHz time code playback). Details of this time code data format are provided in Data Format Control Book Volume VI: Products.

こうち いってん ひそうどうとう トレールしたい イート

ð

;

.....

۰,

:

GES 100/5

3-4

ORIGINAL PACE IS OF POOR QUALITY

the second s

GES 10075 Revision B 29 September 1981 4.3

Established to the second second

í

ł

1

1

ţ

1 2 1

•

د. ۲

1

SECTION 4

:

· · · ·

· · · • · .

•	ABBREVIATIONS, ACRONYMS, SYNBOLS AND TERMS				
ANSI	American National Standards Institute				
DMS	Data Management System				
65	Ground Segment				
GSFC	Goddard Space Flight Center				
HDDR	High Density Digital Recorder				
HDT	High Density Digital Tapa				
HDT-GM	14-Track Unprocessed Multispectral Scanner HDT				
HDT-RM	28-Track Unprocessed Multispectral Scanner FDT				
IRIG	Inter-Range Instrumentation Group				
MSS	Multispectral Scanner				
TM	Thematic Mapper				