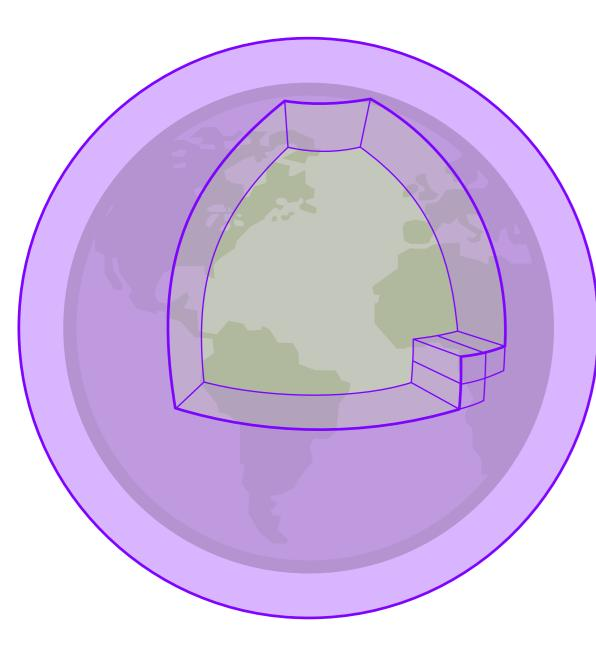


# Fredrik Jansson, Gijs van den Oord, Inti Pelupessy, Maria Chertova, Johanna Grönqvist, Daan Crommelin, Pier Siebesma High-resolution superparameterization of OpenIFS with DALES

We present a superparameterization of clouds, convection and turbulence in the global atmospheric model OpenIFS, using a high-resolution, three-dimensional large-eddy simulation, DALES. Superparameterization can be enabled for a selected region to control the computational cost, leaving the global model's regular parameterization in use on the outside. Previously, superparameterization has been applied uniformly over all columns in the global model, limiting the resolution or the local model's extent.




**OpenIFS** is a global atmospheric model, used for weather forecasts and climate simulations.

The earth is covered with a grid of OpenIFS columns.

Clouds and convection take place on length scales smaller than the grid size and cannot be explicitly resolved.

To explicitly simulate clouds in an OpenIFS column, we couple it to a local 3D atmospheric model: **DALES**.

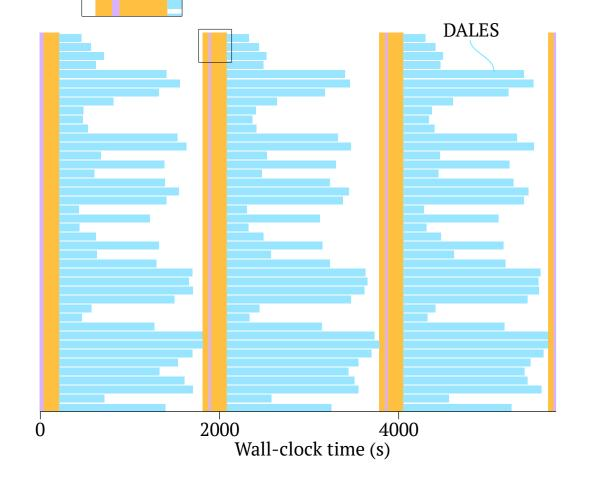
The coupling to DALES replaces parts of the 1D column physics in OpenIFS: clouds, convection, boundary layer schemes. convection, dynamics connecting to other OpenIFS columns 1D physics within column the OpenIFS grid one DALES instance inside each OpenIFS column 1D physics in rest of height OpenIFS DALES OMUSE OMUSE COUDING in Python In DALES, the grid is fine enough to resolve clouds and convection in three dimensions.



The global model OpenIFS and the local DALES are written in Fortran. We have connected them through a Python program, using the OMUSE framework to connect to the Fortran code.

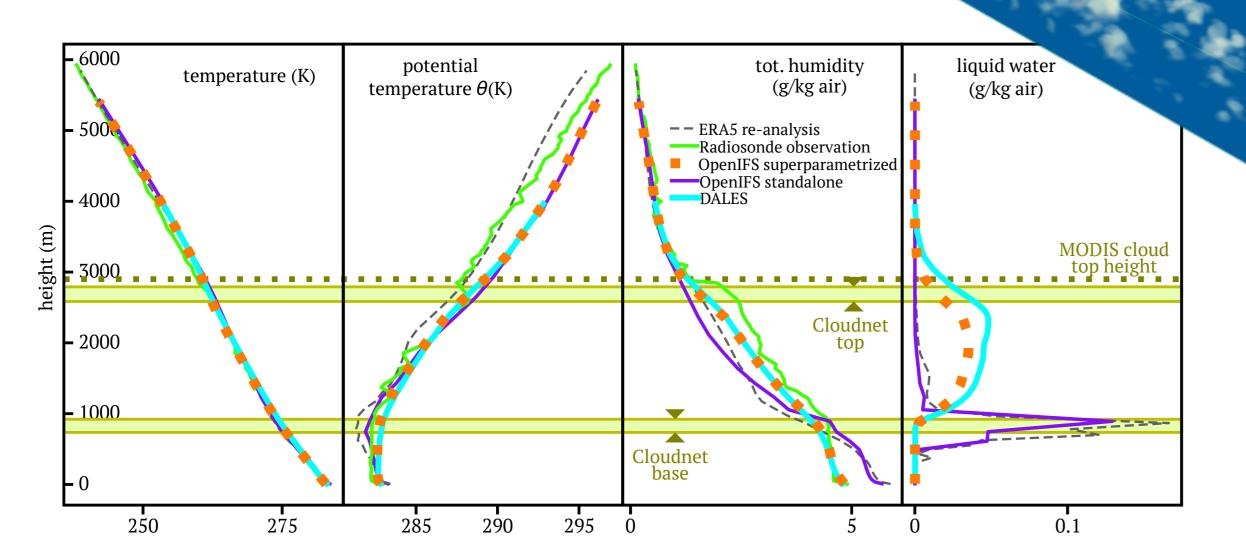


OpenIFS communication

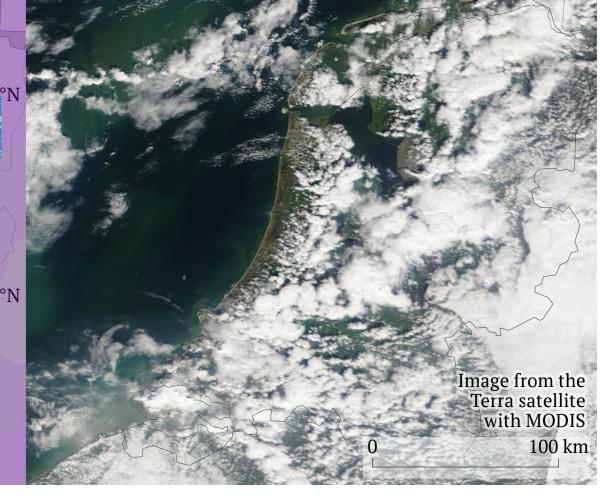


Computational requirements: 21h simulation took 39h on 10 nodes of the ECMWF Cray - 360 cores total.

Most time is spent on DALES. Grid points with more clouds require shorter time steps and take longer to simulate.



The purple background shows the liquid water path in OpenIFS, the blue squares show the liquid water path in the DALES instances.



OpenIFS T511 2012-04-13 11:35 UTC Simulation started at 00 UTC

Superparameterized simulation over the Netherlands. Different DALES instances show clearly different cloud patterns. Especially the difference between clouds

Comparing altitude dependence of atmospheric quantities; model results and observations.

The superparameterized run shows higher clouds than the ERA5 dataset and standalone OpenIFS. Cloud height observations from MODIS, Cloudnet, and radiosonde match the super-parameterized clouds.

## over sea and land conform well to the satellite image.

### References

#### Coupler:

https://github.com/CloudResolvingClimateModeling/sp-coupler F. Jansson, G. van den Oord, I. Pelupessy, J. H. Grönqvist, A. P. Siebesma, D. T. Crommelin: Selective superparameterization of clouds and convection with 3D LES models in OpenIFS (under revision)

#### Superparameterization:

W. Grabowski, An Improved Framework for Superparameterization, J. Atmos. Sci. 61, 1940 (2004)
D. Randall et al, Breaking the cloud parameterization deadlock, BAMS 84, 1547 (2003).
M. Khairoutdinov, D. Randall, C. DeMott, Simulations of the atmospheric general circulation using a cloud-resolving model as a superparameterization of physical processes. Journal of the Atmospheric Sciences 62(7), 2136 (2005)

#### **OMUSE:**

I. Pelupessy et al., The Oceanographic Multipurpose Software Environment (OMUSE v1.0), Geosci. Model Dev. 10, 3167-3187 (2017).
S. Portegies Zwart, et al., Multi-physics Simulations Using a Hierarchical Interchangeable Software Interface, Computer Physics Communications 183, 456-468 (2013).

#### DALES:

T. Heus, et al., Formulation of the Dutch Atmospheric Large-Eddy Simulation (DALES) and overview of its applications, Geoscientific Model Development 3, 415 (2010).