# Sergey R. Chalov<sup>1\*</sup>, Aleksandr S. Zavadsky<sup>2</sup>, Ekaterina V. Belozerova<sup>3</sup>, Mariya P. Bulacheva<sup>4</sup>, Jerker Jarsjö<sup>5</sup>, Josefin Thorslund<sup>6</sup>, Jambaljav Yamkhin<sup>7</sup>

<sup>1</sup> Research associate, Faculty of Geography, M.V.Lomonosov Moscow State University, Moscow, Russia; Leninskie gory, 1, 1199911, Tel. +7 495 9391552, E-mail: srchalov@rambler.ru

## \* Corresponding author

<sup>2</sup> Senior scientist, Faculty of Geography, M.V.Lomonosov Moscow State University, Moscow, Russia; Leninskie gory, 1, 1199911, Tel. +7 495 9391233, E-mail: az-mgu@rambler.ru

<sup>3</sup> Postgraduate student, Faculty of Geography, M.V.Lomonosov Moscow State University, Moscow, Russia; Leninskie gory, 1, 1199911, Tel. +7 495 9391533, E-mail: ekv.belozerova@gmail.com

<sup>4</sup> Postgraduate student, Faculty of Geography, M.V. Lomonosov Moscow State University, Moscow, Russia; Leninskie gory, 1, 1199911, Tel. +7 495 9392576, E-mail: mbulacheva@mail.ru

<sup>5</sup> Associate professor, Department of Physical Geography and Quaternary Geology, Stockholm University, SE-106 91, Stockholm, Sweden; Tel. +46 8 164958, E-mail: jerker.jarsjo@natgeo.su.se

<sup>6</sup> M.Sc. student, Department of Physical Geography and Quaternary Geology, Stockholm University, SE-106 91, Stockholm, Sweden; Tel. +46 7 03659249, E-mail: thorslund.josefin@gmail.com

<sup>7</sup> Senior scientist, Institute of Geography, Mongolian Academy of Sciences; Ulaanbaatar, Mongolia, Amariin gudamj 1, Tel. +986 11 262247, E-mail: jambaljav@gmail.com

# SUSPENDED AND DISSOLVED MATTER FLUXES IN THE UPPER SELENGA RIVER BASIN

ABSTRACT. We synthesized recent fieldbased estimates of the dissolved ions (K<sup>+</sup> Na<sup>+</sup> Ca<sup>2+</sup> Mg<sup>2+</sup> Cl<sup>-</sup> SO<sub>4</sub><sup>2-</sup> HCO<sub>3</sub><sup>-</sup>), biogens (NO<sub>3</sub><sup>-</sup>, NO<sub>2</sub><sup>-</sup>, PO<sub>4</sub><sup>3-</sup>)(C, mg/l), heavy metal (Fe<sub>sum</sub>, Mn, Pb) and dissolved load (DL, kg/day), as far as suspended sediment concentration (SSC, mg/l) and suspended load (SL, kg/day) along upper Selenga river and its tributaries based on literature review and preliminary results of our 2011 field campaign. The crucial task of this paper is to provide full review of Russian, Mongolian and English-language literature which concern the matter fluxes in the upper part of Selenga river (within Mongolia). The exist estimates are compared with locations of 3 main matter sources within basin: mining and industry, river-bank erosion and slope wash. The heaviest increase

of suspended and dissolved matter transport is indicated along Tuul-Orkhon river system (right tributary of the Selenga River where Mongolia capital Ulanbaatar, gold mine Zaamar and few other mines are located). In measurement campaigns conducted in 2005, 2006 and 2008 the increase directly after the Zaamar mining site was between 167 to 383 kg/day for Fe, between 15 and 5260 kg/day for Mn. Our field campaign indicated increase of suspended load along Tuul river from 4280 kg/day at the upstream point to 712000 kg/day below Ulaanbaatar and Zaamar. The results provide evidence on a potential connection between increased dissolved and suspended matter fluxes in transboundary rivers and zones of matter supply at industrial and mining centers, along eroded river banks and pastured lands. The gaps in the understanding of matter load fluxes within this basin are discussed with regards to determining further goals of hydrological and geochemical surveys.

**KEY WORDS:** mass flow, suspended and dissolved matter transport, transboundary rivers

#### INTRODUCTION

Matter supply into water systems affects humans and the natural environment world-wide. Both natural processes, such as dissolution of substances from weathering soil and rock, and anthropogenic activities, particularly from the agriculture and industry sectors (UNEP, 2009), can cause suspended and dissolved matter transport. Suspended and dissolved particles transported by river flow can originate either from input into channels from drainage basins (basin-sourced sediment) or from particle detachment within the channels themselves from their beds and banks (channel-sourced sediment). On any river one can find intensively eroded channel banks and recently formed accumulative within-channel bars. The different sources and characteristics of the channel particles, as well as the different river processes, induce heterogeneities in particle compositions and ultimately determine the unequal fall velocities and sediment distributions. Vertical sediment fluxes significantly correlate with transporting capacity. Near-bottom sediment exchange is the result of general laws of matter movement which are governed by the turbulent diffusion equation [Alexeevsky, 2006]:

$$\frac{\partial s}{\partial t} = \frac{A}{\rho} \left( \frac{\partial^2 s}{\partial x^2} + \frac{\partial^2 s}{\partial y^2} + \frac{\partial^2 s}{\partial z^2} \right) - (1)$$
$$- \left( v \frac{\partial s}{\partial x} + u \frac{\partial s}{\partial y} + w \frac{\partial s}{\partial z} \right) - \omega \frac{\partial s}{\partial y}$$

where the different terms reflect impacts of turbulent transport, advection, dispersion, convection and gravity, respectively, and A is the turbulent exchange coefficient,  $\rho$  – water density, **s** – suspended sediment

concentration at the point, u, v, w – local velocity vectors. In basin-scale transport assessments, a crucial task is connected with the quantification of the advection and dispersion terms. Key challenges are furthermore to identify the exact locations of main sources in river basins, and the different contributions of natural and anthropogenic impacts.

Understanding of matter fluxes along river system depends on the monitoring system. In transboundary river systems, single and coherent monitoring is often incomplete due to administrative reasons. Large efforts in terms of field measurement campaigns (numerical) transport modeling and are then typically needed for relevant pollution prediction and prevention. The transboundary river system of Selenga is particularly challenging, being for instance the biggest tributary of Lake Baikal, the largest freshwater reservoir of the world. Selenga River contributes with about 50% of the total inflow into Baikal. It originates in the mountainous part of Mongolia and then drains into Russia. There are numerous industries and agricultural activities within the Selenga drainage basin that affect the water quality of the river system. Historically the principal land use is grazing. Other land uses include mining, forestry, and row crop agriculture. In the Mongolian part of the basin, waters of the Orkhon river, downstream Tuul river, and the Eroo rivers are reported to get impacted [Integrated Water, 2010]. Orkhon, Tuul, Kharaa and Khans are experiencing increased pollution by urbanization and industrial activities within the basin [MNE, 2007; Batimaa et.al, 2011]. At the same time rivers drain broad alluvial vallevs and thus are distinguished by high rates of bank erosion. Matter fluxes of the rivers is effected by both natural (bank erosion) and anthropogenic (mining and slope wash from the deforestated lands and pastures) drivers.

Suspended and dissolved matter fluxes have been reported to increase in recent times [Boyle et al., 1998; Khazheeva et al., 2006]. At the same time, constant observations of sediment and dissolved matter mass flows in the upper Selenga basin (within Mongolia) have never been performed [Ecosystems..., 2003]. Therefore field surveys are considered to be the main source of information for suspended and dissolved matter fluxes analyses. Although extensive research has been conducted on the water quality of Lake Baikal and on the Russian reaches of the Selenga river [Munguntsetseg, 1984; Ubuganov et al., 1998; Dambiev and Mairanovsky, 2001; Garmaeva, 2001; Korytny et al., 2003; Khazheeva et al., 2004], limited information is available on the conditions of the upstream basin, in Mongolian rivers. Few studies have addressed matter movement in small catchments [Dallas, 1999; Onda et. al, 2007]. Long-term abundant research has been performed by IWRM MoMo project in the Khara river basin [IWRM-MOMO www.iwrm-momo.de] which include study on material flow and mass balances within inter- and transdisciplinary approach of the project. Full review of the single observations of water quality and suspended load of the whole Mongolian part of the basin was done earlier by Soviet [Kuznetsov, 1955; Hydrological regime..., 1977] and Mongolian scientists [Batimaa, 2000]. Limited field campaigns have recently focused on the investigation of the whole Selenga river basin [Stubblefield et.al, 2005; AATA, 2008; Baljinnyam et.al, 2009; Integrated water..., 2010: MCA 20111 and were recently complemented by our field works in 2011. The latter included measurements in the Selenga river (Mongolia and Russia) in 2011 to understand current sediment and dissolved loads of the transboundary river system during summer floods.

In the current paper we mainly focus on combining in-situ measurements with syntheses of field study results in the upper Selenga basin. A main difficulty of this work was to interpret and combine suspended sediment concentration (SSC) and dissolved concentration data and river discharge data (Q) in such a way that mass flows (Mf) could be estimated. The difficulty is generally to find data with sufficient spatial and temporal resolution, such that for instance the sampling points and sampling time for the concentration measurements are consistent with existing discharge measurement data series. Uncertain mass flow estimates of water-borne pollutants are an issue in many regions of the world due to shortcomings within monitoring systems [e.g. Zhulidov et al., 2003; Bring and Destouni, 2009].

This paper focuses on generating a contemporary full review of hydrochemical data, illustrating the suspended and dissolved matter transport. The paper aims at providing an understanding of the sources of matter input into river systems and its qualitative assessment. The work more specifically aims at quantifying downstream impacts of various sources based on limited monitoring data, a condition that the presently considered region shares with many fast developing regions of the world. Understanding of diffuse as well as point source zones of matter supply is essential to the knowledge needed for more detailed impact assessments and management decisions, regarding remediation planning and measures.

#### METHODS AND MATERIAL

The study area covers the upper part of the Selenga basin within Mongolia (Fig. 1). The Mongolian portion of the Selenga River watershed is composed predominantly of broad alluvial valleys flowing through steppe grasslands with source areas in taiga and mountain ecosystems. Maximum river discharge is driven by the spring melt of the accumulated snowpack. A second peak in river hydrographs is observed in late summer. August or September, during the rainv season. Our field campaign was conducted during the summer runoff increase and thus under the conditions of significant increase in sediment and dissolved matter concentrations.

Existing estimates of suspended and dissolved solids concentration were synthesized

and analyzed in terms of spatial distribution in river basin, its temporal variability and possible linking with various sources of matter supply. We used gathered data to assess mass flow in a river which represents the matter mass that passes through a cross section (also referred to as a control plane) of the river per unit of time. Mass flows are products of local concentrations and discharges, according to

$$Mf = C_i Q_{ii} \tag{2}$$

where  $C_i$  is the concentration (SSC or C) at the control plane for (given) time  $t_i$ , and  $Q_i$ is the water discharge through the control plane for (given) time  $t_i$ . Time period was applied as 1 day, therefore the MF (both DL and SL) was estimated as

$$Mf = 86\,400\,C_i\,Q_i$$
 (3)

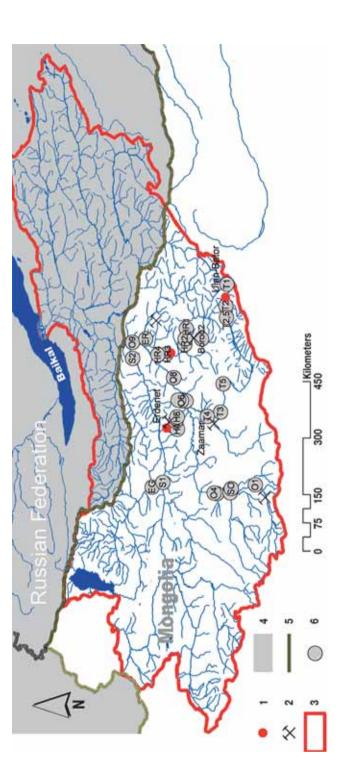
The analyzed dissolved and suspended matter concentrations (dissolved and particulate) were synthesized from our 2011 measurements and reviews and reports devoted to measurements campaigns in rivers of the region [Kuznetsov, 1955; Votincev K.K. et al., 1965; Hydrologic regime..., 1977; Stubblefield et al., 2005; AATA 2008; Integrated Water..., 2010]. Gathered information covered observations at Tuul, Orkhon, Selenga, Eroo, Khangal and Egiin-Gol rivers at 14 gauging stations.

In our 2011 (July–August) field campaign water samples for total suspended sediment concentration (SSC) assessment were collected from the rivers of the Selenga basin in Mongolia. The hydrological field measurements included discharge, turbidity (T), suspended sediment concentration (SSC) and major dissolved ions concentration (Ca<sup>2+</sup>, Mg<sup>2+</sup>, K<sup>+</sup>, Na<sup>+</sup>, Cl<sup>-</sup>, SO<sub>4</sub><sup>2-</sup>, HCO<sub>3</sub><sup>-</sup>). This paper does not introduce to the results of our samples analyses of biogens (nitrogen and phosphorous) and heavy metals (such as Zn, Cu, Ni, Cd, Pb) content in water and in sediments (bed and suspended).

In all reported works the discharge measurement and sampling procedures followed standard methods. Depthintegrated water samples were collected with a GR-16M bottle sampler at the midstream. Turbidity was measured on site using portable "HACH" 2100P meter. To study SSC the samples were filtered through pre-weighed membrane and paper filters with the "Millipore" filtration system. The samples were then ovendried and re-weighed. Discharges were determined from bridges, by boat or by wading in two ways. In the first case, flows were measured with a hydrometric propeller ISP-1 at the one-fifth depths of each width increment. The total water discharges were calculated by multiplying the discharge flow velocities with crosssectional areas of the rivers. The total sediment discharges were calculated by multiplying sediment-load velocities with average SSC-values and cross-sectional areas of the rivers. When the depth was more than 1.5 meters the Acoustic Doppler Profiler (ADP) was used.

For the present study we used information only from the stations, where any relevant hydrochemical measurements have earlier been performed. Observations at 14 stations from total 35 were used for present analyses, comprising data on suspended sediment load (SSC and SL) and concentration of dissolved ions (Ca<sup>2+</sup>, Mg<sup>2+</sup>, K<sup>+</sup>, Na<sup>+</sup>, Cl<sup>-</sup>,  $SO_{4}^{2-}$ , HCO<sub>2</sub>). Documented field monitoring stations are located at Tuul river (T): upstream from Ulaanbaator (T-1), at Ulaanbaatar (T-2), downstream from Ulaanbaatar (T-5), upstream from Zaamar goldfield (T-3), at Zaamar (T-4) and near the confluence with Orkhon river (T-6): Orkhon river at Kharkhorin Town (O-1), downstream from confluence with Tuul river (O-6), downstream from confluence with Tuul river (O-8) and above Selenga river (O-9); low reach of Egiin-Gol river (EG), low reach of Eroo river (ER) and Khangal river downstream from Erdenet (H-1) and Selenga river near Hutvk village (S-1).





1 – cities; 2 – mining areas; 3 – Selenga basin watershed; 4 – territory of Russian Federation; 5 – state border; 6 – sampling points Fig. 1. Sampling points and measured turbidity in the upper Selenga river basin during 2011 field campaign:

# CONTEMPORARY ASSESSMENTS OF SUSPENDED AND DISSOLVED MATTER FLUXES

The synthesized data concerning suspended sediment load is presented in table 1, whereas table 2 is devoted to dissolved load. Analyses of the contemporary spatial distribution of water quality parameters in the upper Selenga rivers demonstrate, that there are few driving forces in supply of material into river networks. The main sources are primarily associated with mining activities, in-channel processes and slope erosion (Fig. 2).

According to existing estimates, considerable increase of dissolved load is observed along the Tuul river. Mass flows are relatively low upstream, but can increase by orders of magnitudes directly indicating a significant impactfrom the mining activities, Ulaanbaatar



#### Fig. 2. Main sources of matter supply

a

a – mining (Zaamar), b – in-channel (bank) erosion (Orkhon river upstream from Tuul confluence), c – slope wash (near Kharkhorin village)



#### Table 1. Estimates of suspended sediment concentration (SSC) and suspended load (SL) along upper Selenga rivers

Station	Description	Date	SSC, mg/l	Q, m <sup>3</sup> /s	Mass flow, kg/day, 10 <sup>3</sup>	Reference				
T-1	Tuul river up- stream from Ulaanbaatar	23 Jul 2011	1,68	29,5	4,3 · 10 <sup>3</sup>	Present study				
<b>T</b> 0	Tuul river down-	1959–61	41,8	55,0	198,6·10 <sup>3</sup>	Hydrologic regime, 1977				
T-2	stream from Ulaanbaatar	25 Jul 2011	5,86	22,8	$11,5 \cdot 10^{3}$	Present study				
T-3	Tuul river up- stream from Zaamar	27 Jul 2011	107	33,4	308,8 · 10 <sup>3</sup>	Present study				
Τ.4	Tuul river at	1935	330	34,0	969,4 · 10 <sup>3</sup>	Hydrologic regime, 1977				
T-4	Zaamar	26 Jul 2011	289	28,5	711,6 · 10 <sup>3</sup>	Present study				
		3 May 1934	79,0	17,7	120,8 · 10 <sup>3</sup>	Kuznetsov, 1955				
		4 Aug 1934	643	65,3	3627,8 · 10 <sup>3</sup>	Kuznetsov, 1955				
	Tuul river up-	26 Aug 1934	716	33,5	2072,4 · 10 <sup>3</sup>	Kuznetsov, 1955				
T-6	stream conflu- ence with Ork-	17 Oct 1934	11,0	20,0	19,0 · 10 <sup>3</sup>	Kuznetsov, 1955				
	hon river	7–12 Aug 2001	59	11	56,1 · 10 <sup>3</sup>	Stubblefield et.al, 2005				
		18–24 Aug 2001	74	15	95,9 · 10 <sup>3</sup>	Stubblefield et.al, 2005				
		6 Aug 2011	184	29,2	464,2 · 10 <sup>3</sup>	Present study				
	Orkhon river at	1964–65	41,7	32,9	118,5 · 10 <sup>3</sup>	Hydrologic regime, 1977				
O-1	Kharkhorin Town	28–30 Aug 2011	1261	_	_	Present study				
	Orkhon river	7–12 Aug 2001	68	25	146,9 · 10 <sup>3</sup>	Stubblefield et.al, 2005				
O-6	upstream from the confluence	18–24 Aug 2001	27	27	63,0 · 10 <sup>3</sup>	Stubblefield et.al, 2005				
	with Tuul river	6 Aug 2011	215	_	_	Present study				
		5 May 1934	121	22,3	233,1 · 10 <sup>3</sup>	Kuznetsov, 1955				
	Orkhon river	6 Jul 1934	227	71,4	1400,4 · 10 <sup>3</sup>	Kuznetsov, 1955 Kuznetsov, 1955 Kuznetsov, 1955 Kuznetsov, 1955				
	downstream	28 Jul 1934	1695	283	41444,8 · 10 <sup>3</sup>	Kuznetsov, 1955				
O-8	from the conflu- ence with Tuul	17 Aug 1934	144	88,2	1097,3 · 10 <sup>3</sup>	Kuznetsov, 1955				
	river	19 Oct 1934	9,70	61,9	51,9 · 10 <sup>3</sup>	Kuznetsov, 1955				
		7 Aug 2011	141	-	-	Present study				
	Orkhon river	1961–62	110	81,9	778,4 · 10 <sup>3</sup>	Hydrologic regime, 1977				
O-9	above conflu- ence with Se-	7–12 Aug 2001	39	70	235,9 · 10 <sup>3</sup>	Stubblefield et.al, 2005				
	lenga river	18–24 Aug 2001	37	125	399,6 · 10 <sup>3</sup>	Stubblefield et.al, 2005				
		11 Aug 2011	63,4	250	1369,4 · 10 <sup>3</sup>	Present study				
C 1	Selenga river	18–24 Aug 2001	11,5	434	431,2 · 10 <sup>3</sup>	Stubblefield et.al, 2005				
S-1	near Hutyk village	2 Aug 2011	114	178	1753,2 · 10 <sup>3</sup>	Present study				
FC	Egiin-Gol river,	7–12 Aug 2001	27	-	_	Stubblefield et.al, 2005				
EG	downstream	2 Aug 2011	83,2	-	-	Present study				
	Eroo river up-	7–12 Aug 2001	7	26	15,7 · 10 <sup>3</sup>	Stubblefield et.al, 2005				
ER	stream conflu- ence with Ork-	18–24 Aug 2001	32	51	141,0 · 10 <sup>3</sup>	Stubblefield et.al, 2005				
	hon river	11 Aug 2011	7,26	51,1	32,1 · 10 <sup>3</sup>	Present study				

84 ENVIRONMENT

Sta-									DSC, mg/l	mg/l							
tion	Description	Date	Σions	, ₹	Na+	Ca <sup>2+</sup>	Mg <sup>2+</sup>	-	504 <sup>2-</sup>	HCO <sub>3</sub> <sup>-</sup>	Fe <sub>sum</sub>	Mn	Pb	NO <sup>3-</sup>	NO2 <sup>-</sup>	PO <sub>4</sub> <sup>3-</sup>	Keterence
	Timl river un-	Jun 2008	I	1	10,2	2,4	0,2	6,0	0,0	8,9	131,0	I	I	4,2	0,4	I	Integrated Water,
Τ-1	stream from	Jul 2009	I	1	10,0	2,4	0,1	0'2	0'0	3,6	I			4,8	0,1	I	2010
	Ulaanbaatar	23 Jul 2011	I	12,1	6,8	0,6	2,8	3,7	I	1	I	I	I	I	0,2	0,20	Present study
		5 Jun 1953	54,8	0,5	12,5	0,9	2,4	7,4	31,1	I	I	I	I	I	I		
		20 May 1963	91,1	1.	5,4	10,1	0,6	14,2	2,0	48,8	I	Ι	Ι	Ι	Ι	I	
		27 Jul 1954	51,0	C	0,6	10,2	2,2	7,5	2,1	27,4	1	-	I	1,0	-	Ι	Hydrologic regime,
		28 Jun 1956	111,4	1	18,4	8,0	3,6	11,6	15,0	54,8	I	Ι	I	I	Ι	Ι	1977 Č
T-2	Tuul river at Ulaanbaatar	15 Oct 1971	449,3	3.	35,6	51,9	11,4	31,6	14,8	298,8	I	I	I	5,2	Ι	Ι	
		16 Mar 1963	370,1	C	0,5	60,0	22,8	14,2	4,2	268,4	I	I	I	I	I	Ι	
		Jun 2008	Ι	1.	12,0	2,4	0,2	0'6	0'0	7,1	178,6			6,4	0'0	Ι	Integrated Water,
		Jul 2009	-	21	20,0	1,2	3,1	20,0	0'0	17,8	102,2	-	I	24,2	0,2	Ι	2010
		24 Jul 2011	Ι	0,7	9,5	1,1	2,4	4,5	I	I	i	I	Ι	Ι	3,1	3,10	Present study
ı H	Tuul river downstream	Jun 2008	I	21	20,0	4,9	0,2	29,4	0'0	21,3	222,5	I	I	50,9	0,8	I	Integrated Water 2010
<u>.</u>	trom Ulaan- baatar, near Lun	27 Jul 2011	I	2,	2,55	9,4	17,4	3,1	10,8	11,2	I	I	I	I	I	3,2	Present study
	Tuul river up-	27 Jul 2011	Ι	1,7	18,7	3,4	11,9	12,9	I	I	I	I	Ι	Ι	3,0	3,00	Present study
T-3	stream from Zaamar	Jun 2008	I	3	31,1	22,5	0,2	36,0	0'0	42,6	254,7	I	I	53,8	0'0	I	Integrated Water, 2010
	Tuul river at	Jun 2008	I	ŝ	30,1	23,7	0,2	20,1	0'0	39,1	255,0	I	I	40,5	0,3	I	Integrated Water, 2010
7-4	Zaamar	Jul 2008	I		1	I	I	I	I	I	170,0	25.7	0.34	I	I	I	AATA, 2008
		26 Jul 2011	I	1	2,1	13,5	20,1	3,9	11,4	15,4	I	I	I	I	I	I	Present study
	Tuul river	Jul 2008	I		1	I	I	I	I	I	240,0	413	0,4	I	I	I	AATA, 2008
T-6	perore con- fluence with Orkhon river	6 Aug 2011	I	1,8	22,6	4,7	13,5	17,8	I	I	I	I	I	I	4,6	4,64	Present study

Table 2. Estimates of dissolved solid concentrations along upper Selenga rivers

85 ENVIRONMENT

# 86 ENVIRONMENT

Continue table 2

Reference		Integrated Water, 2010	Present study	Hydrologic regime, 1977	Integrated Water,	2010	Present study	Votincev K.K. et al., 1965	Bayaraa U., 2010	Integrated Water, 2010	Present study	Integrated Water, 2010	Present study	Hydrologic regime, 1977	Present study	Integrated Water, 2010	Present study		Integrated Water, 2010	
	PO <sub>4</sub> <sup>3-</sup>	I	I	I	I	I	4,92	I	I	0'0	I	I	I	I	I	I	I	I	I	
	$NO_{2}^{-}$	30,1	-	I	I	I	4,9	I	I	0'0	-	0,2	-	I	-	0,0	I	0,0	0,2	7,11
	NO <sub>3</sub> -	I	I	I	I	I	Ι	I	I	-	Ι	I	Ι	I	Ι	I	I	Ι	Ι	
	Рb	I	I	I	I	I	Ι	I	I	-	Ι	I	Ι	I	Ι	I	I	I	Ι	I
	Mn	I	I	I	I	I	Ι	I	I		I		I	I	Ι		I	I	Ι	
	Fe <sub>sum</sub>	410,9		I	53,0	6'08		I	I	52,4		122,9		I		83,7	I	101,0	200,8	0,84
DSC, mg/l	HCO <sub>3</sub> -	35,5	I	167,8	I	I	Ι	91,5- 152,5	I	134,2	I	170,8	Ι	36,6- 268,4	Ι	67,1	I	292,8	26,6	263,6
DSC,	504 <sup>2-</sup>	0'0	I	25,5	I	I	Ι	10,8– 26,4	I	17,3	I	27,0	I	4,0- 10,0	Ι	4,0	I	300,0	0'0	16,8
	CI-	16,0	5,3	6,3	I	I	11,3	4,2- 12,6	I	5,3	11,5	3,6	8,2	14,2	13,6	3,6	4,6	32,0	200,0	33,9
	$Mg^{2+}$	4,0	1,3	9,2	I	I	3,7	4,1- 7,7	I	۲,3	4,1	12,2	1,5	1,5- 15,8	0,5	3,0	1,2	57,8	2,8	36,7
	Ca <sup>2+</sup>	2,4	1,9	34,0	I	I	5,1	21,1– 38,5	I	30,1	5,3	40,1	4,1	5,0- 44,1	6,3	14,0	1,9	134,3	38,9	111,5
	$Na^+$	0	9,3	23,2	-		22,9	12,6-22,4	I	13,9	23,2	12,4	21,5	4,8-31,3	33,1	7,3	9,7	23,3	115,2	33,9
	K⁺	30,1	1,54	23			2,15	12,6	I	[]	2,0	12	1,3	4,8-	1,7	7	1,1	23	11	2,5
	Σions	I	I	266,0	I	I	Ι	I	I	-	I	I	I	77,6– 377,8	Ι	I	I	I	Ι	I
i c	Date	Jun 2008	29 Jun 2011	25 Sep 1971	October 2005	June 2006	7 Aug 2011	Apr–Jul 1945, Mar, Jun 1946	Jul – Aug 2002–2009	Jul 2007	12 Aug 2011	Jul 2007	2 Aug 2011	1959-74	2 Aug 2011	Jul 2007	11 Aug 2011	Jul 2007	Jul 2009	4 Aug 2011
	Description	Orkhon river at Khark-	horin Town	Orkhon river downstream	from the	with Tuul	river	Orkhon river above Se- lenga river			Selenga river near Hutyk village		Egiin-Gol river, down-	Egiin-Gol river, down- stream		Eroo river upstream confluence with Orkhon river		Khangal river downstream from Erdenet		
Sta- tion		0-1			8-0				6-0			S-1		EG S = EG		Ti S C U E			Η-	

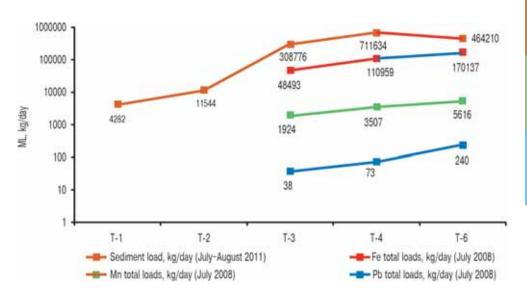


Fig. 3. Estimated mass flows (kg/day) of total suspended and dissolved load at five different sampling points along the Tuul River (numbers according to tables 1–2)

and agricultural sector. More specifically, the three considered measurement campaigns conducted in 2005, 2006 and 2008 [AATA, 2008] showed that the increase directly downstream of the mining site (from dissolved concentrations) were found to be between 167 to 383 kg/day for Fe, between 15 and 5260 kg/day for Mn, and between 3.6 to 4.6 kg/day for Pb, compared with values upstream the site. Previously [Stubblefield et.al, 2005] reported increase of SSC and total phosphorus along Tuul river. Our field campaign indicated increase of suspended load along Tuul river from 4280 kg/day at the upstream point to 712000 kg/day below Ulaanbaatar and Zaamar (Fig. 3).

Rapidly changing hydrological characteristics of rivers prevent adoption of results of in-situ sampling for temporal analyses. At the points where measurements were conducted several time in the 20th and 21st centuries (e.g. T-6, O-8) the significant fluctuations of both SSC and DSC are indicated. At the Tuul river upstream from the confluence with Orkhon river (T-6 station) measurements were done 7 times, SSC varied between 11 mg/l at 7 Oct 1934 to 716 mg/l at 26 Aug 1934. Maximal SSL was 3627,8 • 10<sup>3</sup> kg/day at 4 Aug 1934 indicating the significant impact of water discharge on sediment load.

Reported values of major ions concentration evidence up to 5 times change between measurements. For example, at the downstream reach of Orkhon river (above confluence with Selenga river) (O-9 station) major ions concentration varied up to 6 times between Jul, 2009 and Aug 2011. Simultaneously ions concentrations were highest during low water period [Votincev et al., 1965], and decreased significantly during high water periods (e.g. our field measurement during August 2011).

The following part of the paper is devoted to the analyses of main sources of matter supply within basin.

#### POINT SOURCES

#### Mining and industry

In recent years, exploration for natural resources has increased rapidly. Many river basins are used intensively for mining of gold, silver, and coal, supplying also precious stones, gravel, and other natural resources. A total of 784 enterprises are engaged in mining, of which 204 small-scale gold mining

companies are operating on 6,065,298 hectares of land [Batimaa, 2011]. Some of the gold miners are reported to use mercury in the gold extraction. The surface water inventory revealed that gold mining activity affects 28 rivers in 8 provinces of Mongolia. Many square kilometers of the river terraces are heavily disturbed. Flooding could breach thin strips of land separating dredge pits from river channels, resulting in massive sediment loading.

The most significant evidences of mining impact on suspended and dissolved matter fluxes of upper Selenga rivers exists along the Tuul river where the Zaamar Goldfield is located. The gold mining in the Zaamar Goldfield has been active since the seventies [Karpoff and Roscoe, 2005]. Today the area has the greatest gold production in Mongolia with 147 tons produced from 1998 to 2007 [AATA, 2008]. The largest and most recent gold mine in the Zaamar Goldfield is the Big Bend Placer Gold Mining Project (Big Bend).

Besides gold mines, Ulaanbaatar with its livestock and tourist camps is regarded to be a main source of matter supply into the river [Batimaa et al..., 2011]. There are currently 26 wastewater treatment plants in Ulaanbaatar, but 14 are not functioning [Tuvshinjargal, 2009]. All of the remaining 12 treatment plants are discharging into the Tuul river. The observed data from different sources (table 1-2) demonstrate elevated loading of SSC and total phosphorus along Tuul river downstream of Ulaanbaatar and Zaamar goldfield. In all mining regions of the Tuul River the fluxes of matter were observed to spike during rainfall. This leads to longitudinal increase of suspended loads and heavy metal mass flows. Due to the incorporation of local discharges with local concentrations, suspended loads and mass flows are reported to increase up to 100 times.

Another example of mining activities impact on water quality was observed in the mountainous headwaters of the Yeroo River [Stubblefield et al., 2005].Tributary drainages undergoing mining had total phosphorus concentrations 8 to 15 times higher than the main stream. SSC was 7 to 12 times higher, and turbidity was 8 times higher.

Special type of material supply is reported in the area Erdenet city which is the second largest industrial and mining city with 100 000 inhabitants in Mongolia. Todav the Erdenet Mining Corporation (EMC) extracts 25.5 million tons of ores and produces 500 thousand tons of copper and 2 thousand tons of molybdenum concentrates per year. Significant increase of dissolved ions concentration in the Khangal river which originated from Erdenet and drained by wastewaters from mining ponds was up to 100 times in comparison with background values [Baljinnyam et.al, 2009; Integrated water..., 2010]. We also indicated elevated loading of dissolved ions (see Table 2). At the same time low water discharge of the Khangal river (below 1 m<sup>3</sup>/s in August, 2011) provide fast decrease of dissolved solids concentration downstream along river network.

#### DIFFUSE SOURCES

#### In-channel erosion

Despite the fact that different hydrologic characteristics of Mongolian river systems are widely studied by Mongolian and foreign scientists, there are still many unsolved problems related to their channel processes. To the best of our knowledge and based on our literature search, no research have ever been conducted on the allocation and spread of different types of river channels, no available estimations on intensity and direction of the horizontal channel deformations, no data on different characteristics of erosion and accumulation processes in river valleys and watersheds. The only one major scientific work in this area is the PhD thesis of Mongolian scientists Natsag Zhamsrangiyna, regarding "River profiles and the formation of river channels in Selenga basin in Mongolia". This work was done in the mid of 70s on the Faculty of Geography, Lomonosov Moscow State

University. Being a research fellow in the Russian Academy of Sciences, Institutes of Geography and Permafrost, Natsag was an active participant of joint Russian-Mongolian expeditions. That allowed him to use field data on channel morphology, composition, distribution of river sediments, and hydrological characteristics. In the dissertation and scientific papers, Natsag tries to connect the main factors which influence on the formation of river channels (geomorphologic and geologic features of a territory, hydrologic regime, and alluvial sediments) with channel morphology and vertical channel deformations. He emphasized importance of geomorphologic the features which influence on the formation of river channel profiles, their shape and development.

The Selenga basin zoning was done on the basis of channel-formation activity of rivers. According to such a zoning the territory was divided into three districts: the Upper Selenga district, the Orkhon-Selenga district and the Khantay district. Each district has its own specific conditions of channel-forming determined by effective water discharge and character of inundation of floodplains. In conditions of free development of channel deformations in Upper Selenga and Khantay districts multi-thread channels are widespread due to regular and long-term floodings. In the Orkhon-Selenga district, along with multi-thread channels, meanders forming in both free and adapted conditions are also widespread. These results provide us with understanding of crucial role of channel evolution in matter supply to rivers. At the same time the absence of exact descriptions of channel development is still prevents from a complete assessment of channel erosion contribution to total sediment and dissolved matter fluxes.

#### Soil erosion

Overgrazing and land-use mismanagement are considered to be main causes of soil erosion and land degradation in the upper Selenga basin rivers. Grassland vegetation has been reported to have decreased recently due to overgrazing by an increasing number of livestock [Chuluun and Ojima, 2001]. In general, the soil in a semiarid area has low organic content and a large percentage of silt portions, which results in a high susceptibility to soil crusting. The decrease in grassland vegetation increases

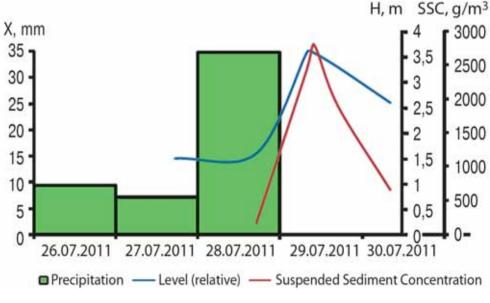


Fig. 4. Water level and SSC change at Orkhon river after period of heavy rainfall (27-07/2011–30-07/2011)

the raindrop impact on the soil surface, splash erosion, and susceptibility to surface sealing, thereby causing enhanced water erosion. Therefore, the surface vegetation cover is considered to be the primary reason for soil erosion [Onda et al., 2006].

Increase of erosion process intensity in the first two-thirds of the 20<sup>th</sup> century in the Selenga River watershed and a reduction of this intensity in the last third of the century is identified by [Korytny et al., 2003]. Changes in the river network structure (the order of rivers, lengths, etc.) as a result of agricultural activity during the 20<sup>th</sup> century are regarded to be a driving factor of this increase. The soil erosion rate was observed to be directly proportional to the severity of grazing [Chen et al., 2007].

Exact links between field data available on soil erosion and land degradation processes and mattermovementalongwaterwaysarelimited. Nevertheless some data show evidence that large floods, the rarest of hydrological events, can have the biggest impact, carrying the most sediment and dissolved matter mostly due to surface erosion. Observations made upstream of the Kharkhorin village at the Orkhon river at 29–31 of July demonstrate a significant increase of suspended load due to heavy rains and water level increase (Fig. 4). Our estimates show that the sediment load was about 3000 tons per day, which exceeds the average value for this period 10 times. It should be noted that the upstream reaches of these rivers contain large gold mining areas. Thus, the rates of matter increase could also be affected by mining.

### CONCLUSION

Synthesis of recent field campaigns data [Stubblefield et al., 2005; AATA 2008; Baljinnyam et al., 2009; Integrated Water..., 2010], reviews of mid-century observations [Kuznetsov, 1955; Hydrological regime..., 1977] and field works carried out by our team in 2011, provide new evidence from in-situ sampling of rapidly changing characteristics of rivers. Various types of mining activities appear to provide significant changes in suspended or dissolved load. Open-cast gold mines of Tuul and Orkhon river basin lead to significant increase of SSC and SL. Flooding could breach thin strips of land separating dredge pits from river channels, resulting in massive sediment loading, as it was observed in the studied rivers. Elevated loading of dissolved ions was observed below ore mining and ore processing factory of the Erdenet in the Khangal river. At the same time low water discharge of the Khangal river provide fast decrease of dissolved solids concentration downstream along river network (below Khangal river confluence with large Orkon river). Observed increase of dissolved solid load along mining zone could be compared with total water-borne mass flow of metals to surface waters in England and Wales (which is 1509 kg/day for Fe, 13.9 kg/day for Mn and 50.6 kg/day for Pb) [Mayes et al. 2010].

Mass flows in the Upper Selenga river basin are somewhat different from both suspended (SSC) and dissolved solids concentration measurements. For instance, mass flows of Fe were increasing below Zaamar goldfield and downstream at a much higher rate than concentrations do. This is due to incorporation of local discharges with local concentrations and discharges increase considerably at downstream locations of the river system. Mass flows are relatively low at the mining site, but can increase by orders of magnitudes directly after the site indicating a significant impact from the mining activities.

More generally a main result is that while both suspended and dissolved material is provided from different sources, the total annual mass flow mostly depends on specific hydrological events. Large floods can have the biggest impact, carrying the most sediment from the surface – both from mined and nonmined lands, and reworking channel and floodplain geometry. 137Cs inventory for unmined basins showed [Onda et al., 2006] that that the high sediment yields in the former case might be due to the susceptibility to erosion by recent over grazing. Industry accelerates both watershed and channel erosion and thus increases contributions from all sources. Further understanding of sources contribution, as far as understanding of sediment and dissolved matter regional budget could be done on joining largescaled and small-scaled observations.

Potentially important questions that have not been addressed include effects of sediment and dissolved matter fluxes in ground waters. Wastewaters in the area of mining and industrial centers can cause serious alterations in groundwater recharge. Since groundwater is the main drinking water source in the region [AATA, 2008] and pollution of aquifers is often irreversible due to very slow recharge rates [Zandaryaa et al. 2008] – the process should thus be controlled.

Overall, to increase the knowledge about sediment and dissolved matter fluxes spreading and long term effects in this region, hydrological measurement and monitoring need to be extended. Simultaneous monitoring of both discharges and concentrations is essential for the reliability of mass flow estimations. If such extensive monitoring would be implemented, this would considerably decrease uncertainties in future (mass flow) investigations. Addressing of individual (and combined) effects of multiple upstream matter source zones on downstream mass flows would be of great value, from both scientific and pollution management perspectives.

#### ACKNOWLEDGEMENTS

The work at Baikal lake basin is implemented under support of Russian-Mongolian complex biological expedition RAS-MAS, Russian Ministry of Science and Education project "Development of scientific basics of monitoring and forecasting of Selenga rivers basin for transboundary transport of pollutants control and their intake to Baikal lake", Russian geographical society grant "Expedition Selenga-Biakal", Fund for Support of Lake Baikal Protection grant.

#### REFERENCES

- 1. AATA International Inc. (2008) Social and Environmental Impact Assessment. Big Bend Placer Gold MiningProject, Mongolia. Denver, Colorado, USA.
- Baljinnyam, N., Gerbish, Sh., Ganbold, G., Lodoysamba, S. Frontasyeva, M.V., Pavlov, S.S. (2009) Heavy metals in the environmental objects of non-ferrous industrial region of Mongolia, the town of Erdenet. 17<sup>th</sup> International Seminar on Interaction of Neutrons with Nuclei: "Fundamental Interactions & Neutrons, Nuclear Structure, Ultracold Neutrons, Related Topics", Dubna, Russia. http://isinn.jinr.ru/17/.
- 3. Batimaa, P., Myagmarjav, B., Batnasan, N., Jadambaa, N., Khishgsuren, P. (2011). Urban water vulnerability to climate change in Mongolia. Ministry of Nature, environment and tourism Report. 78 p.
- 4. Batimaa, P. (2000). Total suspended solids in river water of Mongolia. Research of Environmental Changes, Ulaanbaatar. P. 51–60.
- 5. Bayaraa, U. (2010). Hydrochemical regime Selenga basin's rivers at Mongolia. http://ggf.bsu.edu.ru/Conf/Materials/Uranzaya.htm
- 6. Chen, Y., Lee, G., Lee, P., Oikawa, T. (2007). Model analysis of grazing effect on above-ground biomass and above-ground net primary production of a Mongolian grassland ecosystem. Hydrol., N. 333.
- 7. Chuluun, T., Ojima, D. (2001). Sustainability of pastoral systems in Mongolia. In: Open Symposium on "Change and Sustainability of Pastoral Land Use Systems in Temperate and Central Asia", Ulaanbaatar. P. 52–57.

- 8. Hydrologic regime of the Selenga basin rivers and methods of its analysis (1977). Edited by Semenov, V.A., Myagmarghav, B. L. Leningrad: Gidrometeoizdat, 236 p.
- 9. Integrated Water Management Model on the Selenga River Basin. Development and Evaluation of the IWMM on the SRB (Phase 3) (2010). JangMin, C., ChangHee, L. et al.
- 10. IWRM-MOMO. Available from: URL www.iwrm-momo.de
- 11. Karpoff, B.S, Roscoe, W.E. (2005). Report on Placer Gold Properties in the Tuul Valley, Zaamar Goldfield, 521 Mongolia. Roscoe Postle Associates INC, Toronto, Ontario. P. 1–66.
- 12. Korytny, L.M., Bazhenova, O.I., Martianova, G.N., Ilyicheva, E.A. (2003). The influence of climatic change and human activity on erosion processes in sub-arid watersheds in southern East Siberia. Hydrol. Process. N. 17. P. 3181–3193.
- 13. Kuznetsov, N.T. (1955). Main regularities rivers regime of Mongolian People's Republic. Moscow: Academy of Sciences USSR, 102 p.
- 14. Mayes, W.M., Potter, H.A.B., Jarvis, A.P. (2010). Inventory of aquatic contaminant flux arising from metal mining in England and Wales. Science of the Total Environment, N. 408. P. 3576–3583.
- 15. MCA 2011. Midterm Report, Annex 4. Chapter 5.3 Water Quality. Accessed on the internet at: 538 http://en.mca.mn/file/545.shtml, in Apr 2011.
- 16. MNE (2007). Annual report. Ministry of nature and environment. Ulaanbaatar. Adman publishing.
- 17. Natsag, Zh. (1977). River profiles and the development of river channels in Selenga basin (in Mongolia), Dissertation, M.V.Lomonosov Moscow State University, 128 p.
- 18. Natsag, Zh., Chalov, R.S. (1978). The dynamics of river flows and river channel morphology in Mongolia (Selenga basin). RAS Newsletter, edition 1. P. 110–116.
- 19. Onda Y., Hiroaki, K., Yukiya, T., Maki, T., Gombo, D., Dambaravjaa, O. (2007). Analysis of runoff generation and soil erosion processes by using environmental radionuclides in semiarid areas of Mongolia. Journal of Hydrology N. 333. P. 124–132.
- 20. Selenga basin ecosystems (2005). Edited by Vostokova E.A., Gunin P.D. Biological resources and environment of Mongolia: Proceedings of joint Rus-Mong. Biolog. Exped., vol. 44, Moscow: Nauka, 340 p.
- Stubblefield, A., Chandra, S., Eagan, S., Tuvshinjargal, D. Davaadorzh, G., Gilroy, D., Sampson, J., Thorne, J., Allen, B., Hogan, Z. (2005). Impacts of Gold Mining and Land Use Alterations on the Water Quality of Central Mongolian Rivers. Integrated Environmental Assessment and Management, vol. 1, N. 4. P. 365–373.
- 22. Tuvshinjargal (2009). Wastewater treatment in the Tuul River basins. Technical report. IWRM, Ulaaanbaatar, 26 p.
- 23. Votincev, K.K., Glazunov, I.V., Tolmacheva, A.P. (1965). Hydrochemistry of rivers of Lake Baikal basin. Moscow: Nauka.
- Zandaryaa, S., Aureli, A., Merla, A., Janchivdorj, L. (2008). Transboundary Water Pollution in Baikal Lake Basin: The Role of Surface-Ground water Interactions and Groundwater. In: Basandorj, D., Oyunbaatar, D. (eds), International conference "Uncertainties in Water Resource Management: causes, technologies and consequences". IHP Technical Documents in Hydrology N. 1. 3. 94–105.



**Sergey R. Chalov** received his M.S. (2004) and PhD (2007) degrees in Fluvial Processes and Hydrology from Faculty of Geography of Lomonosov Moscow State University. Since January 2008 he is a research assistant of the Hydrology Department of MSU. The focus of his research lies in hydrodynamics, stream communities and biodiversity, river morphodynamics, sediment transport. Main publications: Hydrological impacts of braided rivers (2009, co-author Alekseevskiy, N.I.); Channel processes of the small rivers of Kamchatka peninsula and their anthropogenic changes (2005); Forming of the braided channels (2006).



**Aleksander S. Zavadsky**, received the PhD from Moscow State University, Russia in 2001. Her research concerns the areas of Fluvial processes, river's morphology, meandering. Main publication: Formation and morphology of Northern Eurasia's river free bends (2000, co-author Chalov S.R.).



**Ekaterina V. Belozerova** graduated from Lomonosov Moscow State University in 2011. At present she is postgraduate student at the Hydrology Department of the Faculty of Geography. Her scientific interests are focused on fluvial processes and sedimentation. Main publications: Experimental investigation of suspended particles sedimentation (2009, co-authors Alekseevskiy, N.I. and Chalov, S.R.). Turbidity measurement in fluvial processes research (2010, co-author Chalov, S.R.).



**Mariya P. Bulacheva** received her MS degree in Geochemistry of landscapes and Geography of soils in 2011. At present she is postgraduate student at Moscow State University, Russia. Her research interests lie in area of aquatic geochemistry, coal region soils. 94 ENVIRONMENT



Jerker Jarsjö is an associate professor at the Department of Physical Geography and Quaternary Geology, Stockholm University, Sweden. His main research interests are hydrological and hydrogeological model interpretations of contaminant transport, groundwater – surface water interactions, and trends of hydro-climatic change. Author of 100 scientific publications; recent main publications related to the present paper are: Health risks from large-scale water pollution: Trends in Central Asia (2011, co-authors Törnqvist, R., Jarsjö, J. and Karimov, B.); Diffuse hydrological mass transport through catchments: Scenario analysis of coupled physical and biogeochemical uncertainty effects (2011, co-authors Persson, K., Jarsjö, J. and Destouni, G.);

Combined effects of spatially variable flow and mineralogy on the attenuation of acid mine drainage in groundwater (2008, co-authors Malmström, M.E., Berglund, S. and Jarsjö, J.)



Josefin Thorslund studied Environmental Sciences at the Stockholm University, graduated in 2011 with a Bachelor's degree (Diploma) and is currently a M.Sc. student in Hydrology, Hydrogeology and Water Resources at the Department of Physical Geography and Quaternary Geology, Stockholm University. Since her bachelor thesis on heavy metal pollution in tributary rivers of Lake Baikal, she has been involved in research (including fieldwork) within the Selenga river basin. Her focus of research lies on pollution quantifications within river systems. Main publication: Heavy metal pollution in a tributary river of Lake Baikal, Case study Zaamar Goldfields (bachelor thesis).



Jambaljav Yamkhin graduated from the Faculty of Geology of the Lomonosov Moscow State University in 1991. He received the PhD degree from the Geography Department of Mongolian National University in 2009. At present he is senior scientist of Permafrost Laboratory, Geography Institute, Mongolian Academy of Sciences. His scientific interests are focused on the permafrost mapping and modelling, GIS and remote sensing, engineering geocryology, hydrogeology, engineering geology. Main publications: Contemporary permafrost condition in areas surrounding Ulaanbaatar city (2007, with co-authors); Modelling approach of Mountain Permafrost distribution in areas Terelj, Nalaikh, Ulaanbaatar (2009); Mapping of permafrost in Mongolia

and its relationship to the environment (2011, with co-authors).