Weddell Sea benthic communities under the influence of different ice regimes


S. Pineda-Metz O. Kuvshinova

D. Gerdes

Universität Bremen

ALFRED-WEGENER-INSTITUT HELMHOLTZ-ZENTRUM FÜR POLAR-UND MEERESFORSCHUNG





Aims

- To show benthos distribution patterns in the Weddell Sea, and
- How these patterns relate to sea ice regimes



Benthos



Sea Ice



Ice & Benthos

Ice disturbes benthos

 Limits sea surface for production
 Sea ice modifies water characteristics

Summer sea ice coverage

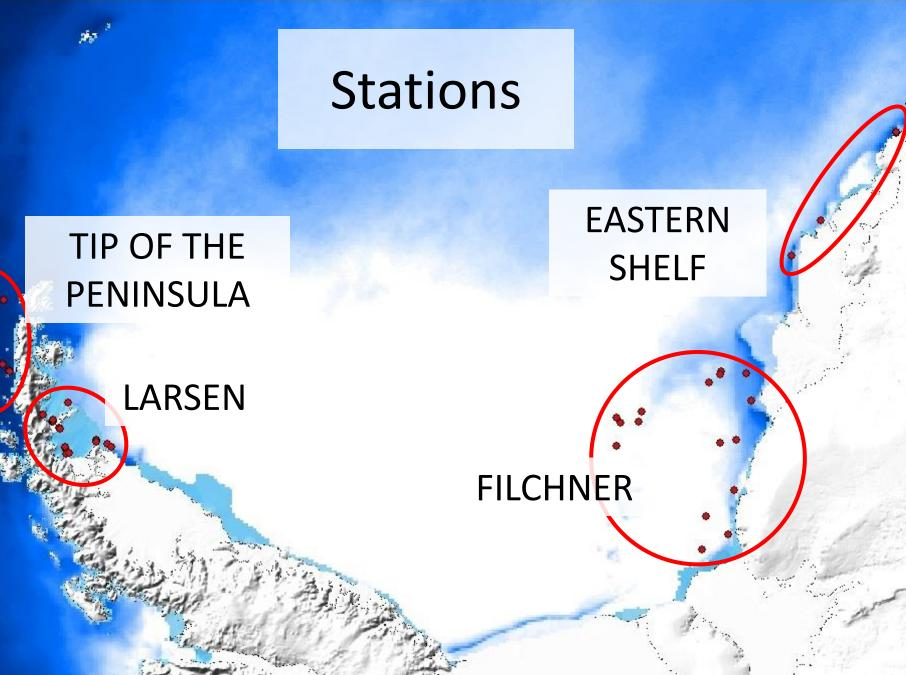
Winter sea ice coverage

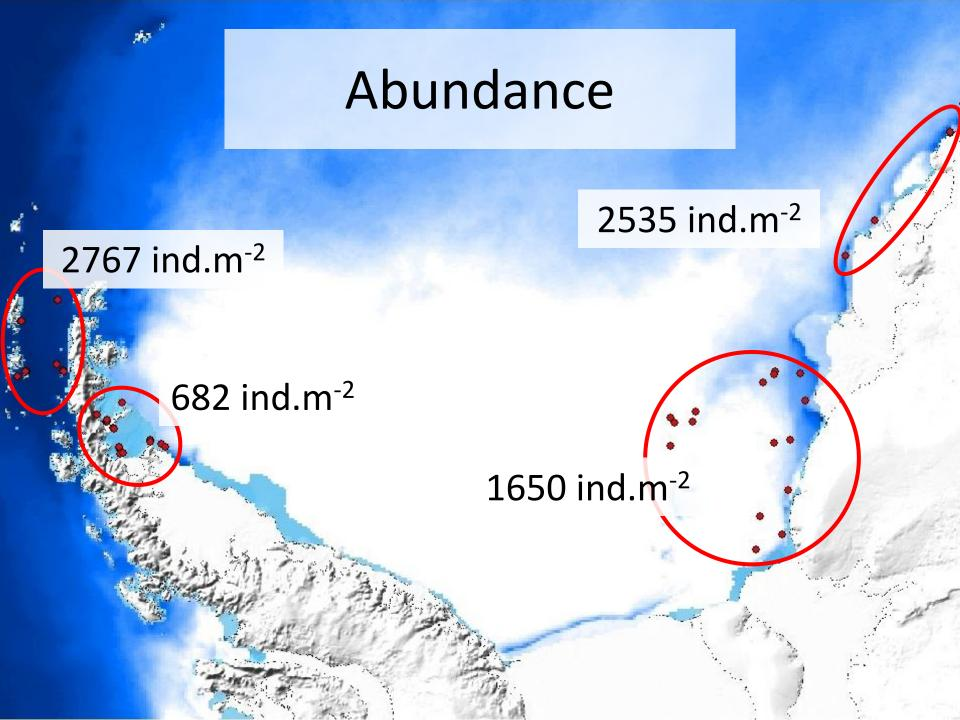
CE 2

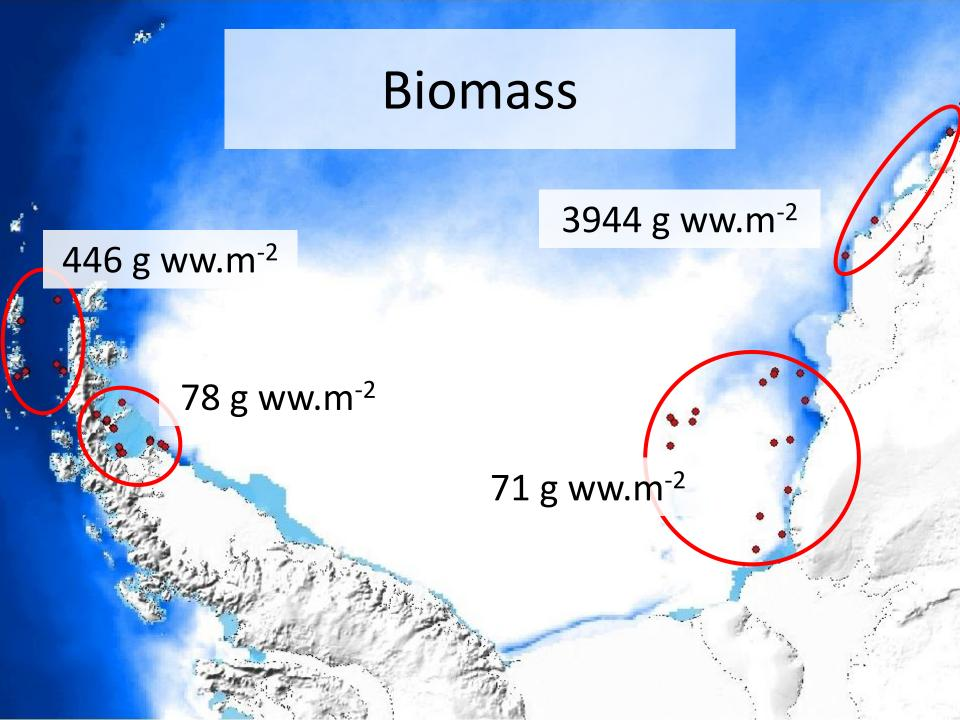
Questions

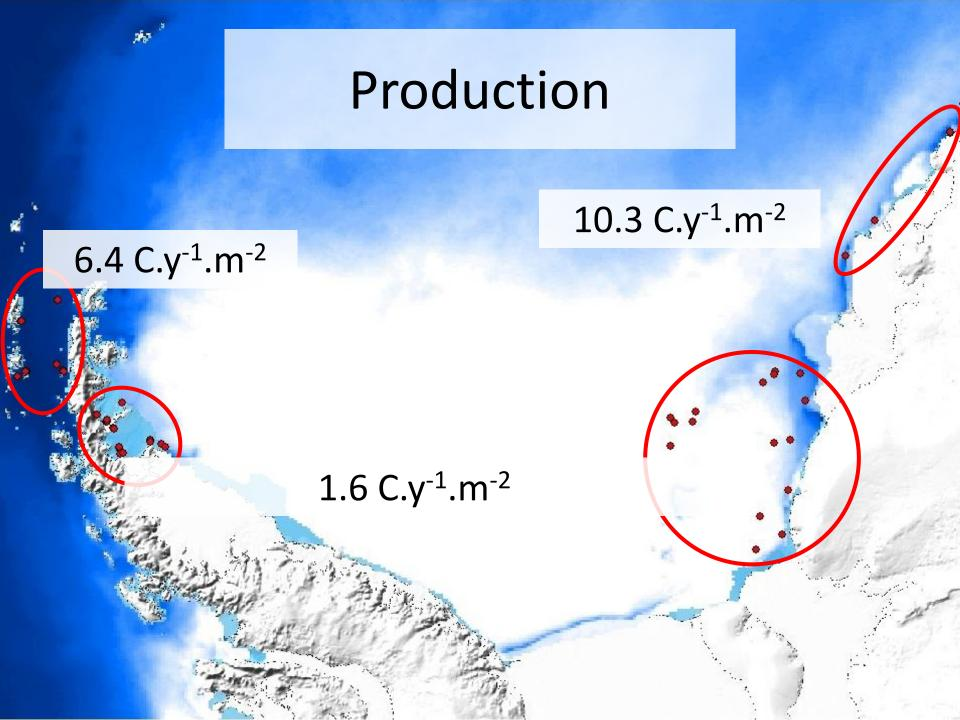
- How is benthos distributed in the Weddell Sea?
- Are there any differences along the shelf?
- How important is the role of sea ice?

STATISTICS









AbundanceBCLITELLATES9AMPHIPODS01

Biomass & production SPONGES OPHIUROIDS POLYCHAETES

Summer average sea ice coverage Rho: 0.28 – 0.38

Conclusions

- Heterogeneous distribution pattern...
 - Higher values at the "extremes"
 - All areas differ
- Sea ice coverage plays a role, but not key

Acknowledgements

- Crew of R/V Polarstern
- POLMAR & LMH
- Bentho pelagic-processes section (AWI)

Thank you