## **PGON2016**

IOP Conf. Series: Earth and Environmental Science 43 (2016) 012051

**IOP** Publishing doi:10.1088/1755-1315/43/1/012051

# Identification and assessment of geohazards affecting pipelines and urban areas

L A Strokova<sup>1,a</sup> E A Teterin<sup>1,b</sup>

<sup>1</sup>Tomsk Polytechnic University, 30 Lenina Ave., Tomsk, 634050, Russia

E-mail: <sup>a</sup>sla@tpu.ru, <sup>b</sup>badscrool@gmail.com

Abstract. The paper addresses methods and criteria of risk assessment associated with land subsidence threatening pipelines, buildings, and constructions. Currently, there are some practical issues relating to geohazards that should be taken into account while constructing a pipeline. The article provides comparison data on the effects of Spitak earthquake and the natural disaster in Neftegorsk in terms of geohazards impact on the pipeline systems. The suggested risk assessment procedure embraces a wide range of aspects: from soil properties to economic and management issues.

## 1. Introduction

The Russian gas pipeline system crosses the areas with different climatic, geological, tectonic, and hydrogeological conditions that may have negative impact on the pipeline operation and maintenance. Geological or geotechnical factors can lead to the pipeline failure. Regarding South Yakutia, there are a lot of dangerous geological and geocryological processes, such as erosion, swamping, karst, thermokarst, thermal erosion, aufeis formation, bloating, screes, slope displacement caused by thawing of soil, etc. [1].

Geohazards present a separate group of possible threats for the pipeline. Geohazard risk assessment involves evaluating failure frequency of pipelines subjected to geohazards. A geological process is considered «safe» or «dangerous» in terms of its impact on the stability of a buried pipeline. It means that if a dangerous geological process does not cause a threat to the pipeline construction and safety operation, it is regarded as "safe". However, if a geological process threatens the pipeline integrity and can cause some damage to the construction, it is classified as "dangerous". At the same time, other occasion can break integrity of pipeline, which considered as damaging event. Thus, geohazards risk assessment for pipelines has its particularities.

#### 2. Geohazards and their consequences regarding to a pipeline

The pipeline is considered to be in «safe» condition if there is no factor threatening its integrity or the pipeline can resist all possible stresses. However, some elements of the pipeline system are less reliable than a pipe, thus, they should be evaluated separately (figure 1).

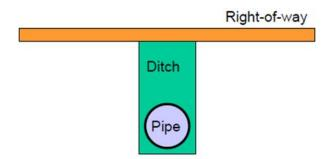


Figure 1. Pipeline elements.

Land subsidence has the most significant influence on the pipeline system. The earth's surface subsidence may occur slowly or suddenly due to different causes: oil or gas production, karsting rocks, mining activities, destruction of permafrost, etc. Land subsidence involves a downward displacement of soil that can be accompanied by horizontal movement of the soil. Both land displacements can cause negative effect on the pipeline and generate a compressive stress resulting in pipeline failure and disturbance of the pipeline stability. The deformation of land surface can occur in the form the bending, tilting, or sinkholes. Table 1 shows the list of geohazards and their impacts on a pipeline system [2].

Disaster	Effects	Elements affected (directly only)		
		Pipe	Ditch	ROW
Thawing of	It can result in deformation of pipes due	Yes	No	No
permafrost under the	to bending in pipes in areas of cavities			
pipe				
Thawing of	It can induce pipe destabilization and	No	Yes	No
permafrost around the ditch	displacement due to soil erosion along the ditch			
Thawing of permafrost	It can lead to drainage violation caused by ground subsidence	No	No	Yes
above the pipe				
Earthquake shocks	It increases dynamic strain on pipe	Yes	No	No
Soil	It decreases soil strength	Yes	Yes	Yes
liquefaction	C			
Soil erosion	It leads to erosion over the pipe	Yes	Yes	No
Sinkhole	It leads to pipe deformation	Yes	No	No
development				
(karst)				

Table 1. List of hazards and their impacts on a pipeline.

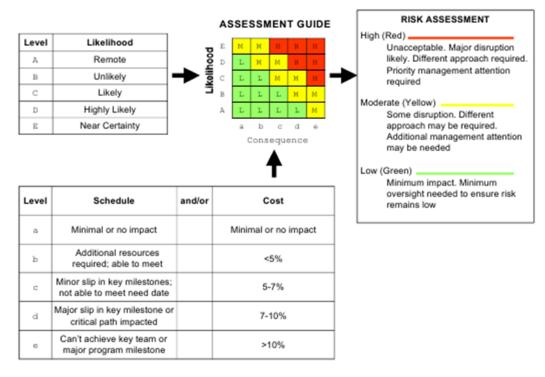
#### 3. Risk assessment procedure

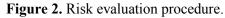
The table above presents only a part of possible geohazards that can induce a pipeline failure. However, the consequences may lead to significant economic loss and environmental problems. To avoid the negative consequences, it is necessary to evaluate all the risks in order to predict and prevent possible failures. Risk assessment is the determination of quantitative or qualitative estimate of risk related to a certain situation defined as a threat. The procedure implies two specific stages. The first stage is to determine risk frequency; the second one is to identify the influence of the risk, i.e. severity of consequences [3]. Generally, risk management consists of the following steps:

IOP Publishing doi:10.1088/1755-1315/43/1/012051

- Risk management planning;
- Risk identification;
- Qualitative and quantitative risk analysis;
- Risk response plan;
- Risk monitoring and control.

Basic principles of response to any threats are shown in figure 2. To avoid any accident associated with hazardous geological processes, it is necessary to assess the possibility of their occurrence and the scale of their negative influence. Then, the probability level is correlated to the scale for each risk category. A certain color corresponds to a specific level of threat. This method allows estimating and predicting consequences of the hazard. In addition, it identifies the value of each situation and provides the solution. The disadvantage of this method is that probability level and scale value are estimated subjectively.





## 4. Integrated approach for risk assessment of geohazards

The method and criteria mentioned above may not be enough to predict land subsidence with required accuracy. In this case, it is necessary to use additional parameters such as rock properties, tectonic fractures, morphometric characteristics of the relief, physical and mechanical properties of soils, groundwater characteristic, etc. One of the methods implies taking into consideration geological indicators that are often used in karst research. Rock stratum assessment in terms of engineering-geological conditions implies studying composition, condition, structure and texture of sediments and overlying strata of soluble rocks and their physical properties. Usually, the list consists of 21 parameters divided into 6 group [3]: structural-tectonic, geological, hydrogeological, geomorphological, engineering-geological and geocryological (table 2).

IOP Conf. Series: Earth and Environmental Science 43 (2016) 012051 doi

Group	Parameters	
Structural and tectonic	Lineaments density Ll, $km/km^2$	
	Number of lineament intersections MI, number $/km^2$	
	Modularity Bl, $km^2$	
	Distance from lineaments Rl, $m$	
Geological	The of quaternary loose layer thickness	
	Overburden thickness	
	Composition of bedrock	
Hydrogeological	Groundwater level HQ, m	
	Fissure-karst water level Hk, m	
	Salinity of groundwater M, $g/dm^3$	
	Hydrochemical facies of groundwater	
Geomorphological	Slope of a terrain, degree	
	Distance from river network U, m	
	Watershed slope tg $\alpha$ , u. f.	
Geotechnical	Density $\rho$ , $g/cm^3$	
	Total deformation modulus $E_0$ , $MPa$	
	Angle of internal friction of soil $\varphi$ , degree	
	Specific cohesion of the soil c, kPa	
Geocryological	Soil temperature t, °C	
	Ice content $i_{tot}$ , u. f.	
	Total humidity $W_{tot}$ t, u. f.	

Table 2. List of criteria to assess the risk of land subsidence

One of the most important factor in the development of subsidence is a geological structure of the area, which involves texture and structure of soluble rocks; content and composition of insoluble residue; composition, structure, thickness and nature of bedding layers; genesis and age of karst rocks. Karst is dangerous due to possible underground cavities that are sometimes difficult to identify by engineering geological hazard assessment Currently, geological assessment of subsidence risk is quite an efficient way to determine potential threat and to prevent negative impact.

#### 5. Quantitative risk assessment calculations

Quantitative risk evaluation is becoming worldwide the main constituent in decision-making related to risk management activities. Differentiated estimations of economic risks caused by landslides, sinkholes and subsidences resulted from karst development, karst-suffusion and suffusion, liquefaction and mining should be carried out in the form of total and specific (normalized to unit of area) values by the following formulas (1), (2):

$$R_e(H) = P(H) \cdot P_s(H) \cdot V_e(H) \cdot D_e \tag{1}$$

$$R_{se}(H) = R_e(H)S_0^{-1}$$
(2)

where  $R_e(H)$  and  $R_{se}(H)$  - total ( $\notin$ /year) and specific ( $\notin$ /( $m^2 \cdot year$ ) respectively,  $\notin$ /( $ha \cdot year$ ) or  $\notin$ /( $km^2 \cdot year$ ) is risk of loss caused by hazard H of certain nature and intensity; P(H) – is frequency of hazard occurrence (H) within a certain area, which is numerically equal to its statistical probability (*cases/year*);  $P_s(H) = S_0/S_t$  - geometric probability of hitting the object in hazardous area;  $S_0$  - section of the object ( $m^2$ , ha,  $km^2$ );  $S_t$  – section, where the hazard H can occur ( $m^2$ , ha,  $km^2$ );  $D_e$  - cost of the object before its destruction ( $\notin$ ).

 $V_e(H)$  - economic exposure of the evaluated object to the hazard H.Equation (3) is used for some area (the formula is different for buildings and structures) [5].

$$V_{te}(H) = D_{td} D_{te}^{-1}$$
(3)

where  $D_{td}$  – cost of the destroyed territory,  $D_{te}$  – overall cost of evaluated territory.

PGON2016	
IOP Conf. Series: Earth and Environmental Science 43 (2016) 012051	d

For better risk assessment, it is reasonable to introduce such parameters as average speed of a geological process and average amplitude of the deformations into the formulas presented above. Differentiated evaluation of loss for buildings and structures should also involve the geological risks of adjacent areas.

Geological risk assessment should be carried out at all stages of geotechnical survey and should result in geological risk maps, reports and conclusion.

## 6. Vulnerability evaluation

A vulnerability assessment is the process of identifying, quantifying, and ranking the vulnerabilities of a system. It may be conducted in the physical, social, economic or environmental fields.

In the simplest case, it may be defined by the following formula (4):

$$V(H) = n_i \cdot n^{-1} \tag{4}$$

where V(H) is the object vulnerability in any sphere of consideration of possible losses (fractions of unit, f.u.);  $n_i$  – is the number of destroyed and damaged elements by hazard H or the cost of these elements in object; n – is the total number of elements or the total cost of these elements before disaster.

The equation allows identifying vulnerability of a particular area. For example, the 8-9 magnitude earthquake in Spitak occurred in the area with 1million residents and 120000 houses. It resulted in destruction of 58 settlements and about 61000 houses. According to the equation [6]:

- Physical vulnerability of settlements is  $58 \cdot (365)^{-1} = 0.159$ ;
- Vulnerability of dwelling houses is  $61 \cdot (120)^{-1} = 0.51$ ;
- The population vulnerability is equal to 0.025.

The disaster in Neftegorsk was of the same power. However, the vulnerability of 3-5-storey houses was 1 and that of the population was 0.58 [4].

Today, experimental statistical tables of vulnerability of buildings and their occupants are developed to be applied to earthquakes, karst collapses, subsidence, and underflooding [5-8]. Until recently, the vulnerability evaluation remains a poorly developed element in the general scheme of natural risk analysis.

## 7. Conclusion

The methods described above and the assessment criteria can be used to predict and monitor land subsidence and protect the pipelines and other urbanized facilities from their negative impact. The impact of natural factors on the stability of objects in karst areas should be studied. Such study contributes to the development of petroleum industry in geologically complicated areas and investments in high-tech industry. To ensure effective prediction and monitoring of geological hazards and to manage preventive activities it is reasonable to apply the complex approach that takes into account all the aspects of possible hazards.

## References

- Strokova L A, Dutova E M, Ermolaeva AV, Alimova I N and Strelnikova AB 2015 Karst hazard assessment in the design of the main gas pipeline (South Yakutia) / IOP Conference Series: Earth and Environmental Science 27 012032 (http://iopscience.iop.org/1755-1315/27/1/012032)
- [2] Strokova L A 2015 Modeling of tunneling-induced ground surface movement *IOP Conference Series: Earth and Environmental Science* vol 24 (Tomsk: Scientific and Technical Challenges in the Well Drilling Progress) pp 1–5
- [3] Rizkalla M., Read R S 2013 Overview of pipeline geohazard assessment approaches and strategies // Paper No. IPG2013-1950, V001T02A007. ASME 2013 International Pipeline Geotechnical Conference. Bogotá, Colombia, July 24–26, 2013.

IOP Conf. Series: Earth and Environmental Science 43 (2016) 012051

- [4] Ragozin A L 2009 Geological risks, formation and assessment in urbanized territories in Russia. In Culshaw M G, Reeves H J, Jefferson I and Spink T W (ed.) Engineering Geology for Tomorrow's Cities 22 p 282
- [5] Meng Y, Dai J, Jia D and Lei M 2013 Typical methods for forecasting karst collapse in China. In Land L, Doctor DH, Stephenson JB, (ed.) Sinkholes and the Engineering and Environmental Impacts of Karst: Proc. of the Thirteenth Multidisciplinary Conference (Carlsbad, New Mexico, 6–10 May 2013) NCKRI Symposium 2. Carlsbad (NM): National Cave and Karst Research Institute pp 239–245
- [6] Thinh H P and Strokova L A 2015 Prediction maps of land subsidence caused by groundwater exploitation in Hanoi, Vietnam *Resource-Efficient Technologies: electronic scientific journal* 1 pp 80–89
- [7] Fotieva N, Bulychev N, Sammal' A S, Antziferov S, Deev P V, 2007 Influence of soil grouting on the shallow tunnel linings stress state in urban areas *The 4th Dimension of Metropolises: Proc. 33rd ITA-AITES World Tunnel Congress* (Underground Space) pp 439-444
- [8] Fotieva N, Sammal A, Deev P, Bulychev N 2005 Design of shallow tunnel linings under seismic effects of earthquakes Proc. 16th Int. Conf. Soil Mechanics and Geotechnical Engineering: Geotechnology in Harmony with the Global Environment, September 12-16 2005 Osaka, Japan vol 3 1607-1610