## The Fourth International Polar Year

## **Japanese Programs**

Rev. A



September 2004

IPY-4 Japanese National Committee Science Council of Japan

## The Fourth International Polar Year

### Japanese Programs

IPY-4 Japanese National Committee (the Committee hereafter), Science Council of Japan is pleased to publish this leaflet, which is a collection of the programs proposed by Japanese scientists to be carried out in the frame work of IPY-4. The committee hopes, the document describes the outline successfully, how the Japanese scientists intend to contribute to the Fourth International Polar Year.

The collection is by no means comprehensive. The committee did not make efforts to squeeze all possible programs, and assumes many more nice programs will be added at later time.

All the programs submitted are received as they are. The committee did not evaluate the programs in any sense; did not reject a single program or did not attach a program to another one(s) etc. Consequently, individual programs are quite different among others in many aspects, e.g. in the scale of the program. The committee believes, however, none of the program would be disqualified if an evaluation were made in terms of their scientific quality.

The committee made the editorial work absolute minimum.

The grouping of the programs are made only to limited extend. Many programs are located over the disciplinary and aerial boundaries. The precise grouping is difficult and has little meaning at this stage.

The Committee is grateful to the contributors and whishes to proceed with the preparation for the successful IPY together with them.

Tokyo, 1 September 2004

Yoshiyuki Fujii Chair IPY-4 Japanese National Committee Science Council of Japan

#### <u>IPY-4 Japanese National Committee</u> <u>Science Council of Japan</u>

#### Chair:

Yoshiyuki Fujii, National Institute of Polar Research

#### Vice-Chair:

Takatoshi Takizawa, Japan Agency for Marine-Earth Science and Technology

#### Members:

Shigeru Aoki, Hokkaido University Shuji Iwata, Tokyo Metropolitan University Tetsuo Ohata, Hokkaido University Hiroshi Naraoka, Okayama University Ryoichi Fujii, Nagoya University Takashi Yamanouchi, National Institute of Polar Research Yukuya Yamaguchi, Tokyo University of Marine Science and Technology Shuhei Okubo, Tokyo University Shigeto Watanabe, Hokkaido University Tastuo Sueda, Ehime University Hideki Shimamura, Hokkaido University Kazuyuki Shiraishi, National Institute of Polar Research Takehiko Aso, National Institute of Polar Research Motomi Ikeda, Hokkaido University Masayoshi Nakawo, Research Institute for Humanity and Nature Mitsuo Fukuchi, National Institute of Polar Research Yoko Yokouchi, National Institute for Environmental Studies Toshio Nagai, Japan Coast Guard Minoru Akiyama, Geographical Survey Institute Mitsuhiko Hatori, Japan Meteorological Agency Kenro Nozaki, National Institute of Information and Communication Technology Kazuo Shibuva, National Institute of Polar Research Kiichi Moriwaki, National Institute of Polar Research Natsuo Sato, National Institute of Polar Research Giichiro Ono, Yoyogi Hospital

#### Secretary:

Hajime Ito, National Institute of Polar Research

#### Correspondence:

Kaga 1-9-10, Itabashi, 173-8515 Tokyo, JAPAN Phone: +81-3-3962-5690 Fax: +81-3-3962-5701 e-mail: hajime@pmg.nipr.ac.jp

### Contents

### **Bi-Polar Programs**

Research on the wind dynamics in the polar lower thermosphere and mesosphere based on EISCAT/MF/meteor radar observations and simulation predictions Satonori NOZAWA (Nagoya University)1
Observation of Aurora Fine-structure via INDEX Satellite Masaki OKADA (National Institute of Polar Research)2
Coordinated radar studies of the Arctic and Antarctic middle and upper atmosphere during IPY-4 period (CRSAAMU) Takehiko ASO (National Institute of Polar Research)
Interhemispheric Conjugacy and Non-conjugacy of Aurora and Polar Ionospheric Disturbances
Natsuo SATO (National Institute of Polar Research)5
Japanese CAWSES (Climate And Weather of the Sun-Earth System) Toshitaka TSUDA (Kyoto University)6
Diversity and Potential Availability of Polar Microbial Resources Takeshi NAGANUMA (Hiroshima University)7
Antarctic Programs
Monitoring of the Global Environmental Change in the Antarctic region Hiroshi FUKUNISHI (Tohoku University)9
Water transport between the Antarctic ice sheet and atmosphere Naohiko HIRASAWA (National Institute of Polar Research)11
A study on elucidating mechanisms of polar stratospheric ozone depletion using a Fourier-transform spectrometer and balloons at Japanese Antarctic Syowa Station (69°S)
Hideaki NAKAJIMA (National Institute for Environmental Studies)
Antarctic Trace Gas and Aerosol Airborne measurement Study (AGAMES) Takashi YAMANOUCHI (National Institute of Polar Research)
Program of the Antarctic Syowa MST/IS radar (PANSY) Masaki EJIRI (National Institute of Polar Research)14
Scientific Traverse in Dronning Maud Land, Antarctica Yoshiyuki FUJII (National Institute of Polar Research)16

Monitoring movements of Antarctic Ice Sheet and Glaciers on Coastlines by SAR Makoto OMURA (Kochi Women's University)18
Evaluation of sea ice production and dense water formation / transport in the Indian Ocean sector of the Southern Ocean -towards understanding of the global thermohaline circulation - Masaaki WAKATSUCHI (Hokkaido University)
Impact of Southern Ocean and ice sheet of Antarctica on the global climate change system Takatoshi TAKIZAWA (Japan Agency for Marine-Earth Science and Technology)22
Geochemical exploration of Precambrian Antarctic meteorite - Aiming to the studies on "tectonics of the solar system" - Tsuyoshi TANAKA (Nagoya University)24
Developing Plans for Antarctic Seismic Deployments: 'Antarctic Arrays' - For Boradband Seismology on Ice-Covered Continent - Seiji TSUBOI (Japan Agency for Marine-Earth Science and Technology)26
Shallow marine drilling project for high-resolution reconstruction of East Antarctic Ice and Southern Ocean history during the late Quaternary Hideki MIURA (National Institute of Polar Research)
Gondwana evolution and dispersal: a perspective from Antarcitca Yoichi MOTOYOSHI (National Institute of Polar Research)
Studies on Antarctic Ocean and Global Environment Mitsuo FUKUCHI (National Institute of Polar Research)
Development of Automatic Research Station Net over the Antarctic Continent Okitsugu WATANABE (National Institute of Polar Research)
Systematic Airborne Observation over the Antarctic Okitsugu WATANABE (National Institute of Polar Research)
Arctic Programs Investigation of the role of the arctic middle and upper atmosphere in global environmental change Hiroshi FUKUNISHI (Tohoku University)
Synergetic observations of dynamics-chemistry-electrodynamics in the arctic middle and upper atmosphere over Alaska Yasuhiro MURAYAMA (National Institute of Information and Communications Technology)39

Development of the Polar Observing Airship "Vortex Chaser" as an Application of the Stratospheric Platform
Hiroshi L. TANAKA (University of Tsukuba)41
Study on the past variation of Eurasian Glaciated Regions and Future Monitoring Tetsuo OHATA (Hokkaido University and Japan Agency for Marine-Earth Science and Technology)43
Environment change in the Aretic Regions and Water Cycle
Environment change in the Arctic Regions and Water Cycle Tetsuo OHATA (Hokkaido University and Japan Agency for Marine-Earth Science and Technology)45
Glaciological investigation in McCall Glacier, Alaska Shuhei TAKAHASHI (Kitami Institute of Technology)46
Glaciological investigation in Suntal Khayata Range, East Siberia, for International Polar Year
Shuhei TAKAHASHI (Kitami Institute of Technology)47
Spreading pathways of Pacific- and Atlantic-origin waters, and their impact on the ice cover in the western Arctic Ocean Takatoshi TAKIZAWA (Japan Agency for Marine-Earth Science and Technology)49
Molecular biological evaluation of climate warming effects on activity of the moss ecosystem and moss habitat microbes in Arctic regions Hidetoshi OKUYAMA (Hokkaido University)
Complete Assessment of Carbon Allocation by Ground Ranging and Echoing for Arctic/Boreal Regions Tatsuo SWEDA (Ehime University)53
Response of Arctic tundra ecosystem and carbon cycle to climate change Hiroshi KANDA (National Institute of Polar Research)54
Early Detection of Boreal Forest Fire Masami FUKUDA (Hokkaido University)55
Response of permafrost to climatic change Koichiro HARADA (Miyagi Agricultural College)56
Chemical processes of the atmosphere in the circumpolar region Yutaka MATSUMI (Nagoya University)
Development of Control Method Using Satellite Monitoring Hiroshi HAYASAKA (Hokkaido University)58

Remote sensing of carbon budget in boreal forest in Alaska based on component spectral characteristics
Keiji KUSHIDA (Hokkaido University)59
Change and Recovery of Hydrological Process Affected by Forest Fire in Arctic Area Shin-ichi URANO (Hokkaido University)61
Structure and function of circumpolar biomes and its re-evaluation Yojiro MATSUURA (Forestry and Forest Products Research Institute)63
Development of the large scale estimation scheme of greenhouse gas budget at arctic terestrial ecosystems by applications of BIOME-BGC and remote sensing techniques.
Toru IWATA (Okayama University)65
Dynamic response of arctic river basins to global warming and forest fires Kazuhisa A. CHIKITA (Hokkaido University)67

## Color figure

Research on the wind dynamics in the polar lower thermosphere and mesosphere based on EISCAT/MF/meteor radar observations and simulation predictions

#### Principal Investigator, Affiliation

Satonori Nozawa STEL, Nagoya University

#### **Corresponding Post**

Satonori Nozawa (Tel) 052-789-4303 (Fax) 052-789-4311 (e-mail)nozawa@stelab.nagoya-u.ac.jp

#### Cooperative researcher/ institution in Japan

Yasunobu Ogawa (STEL, Nagoya Univ.), Ryoichi Fujii (STEL, Nagoya Univ.), Sawako Maeda (Kyoto women's University), Hitoshi Fujiwara (Tohoku University)

#### Cooperative foreign researcher/ institution

Asgeir Brekke (University of Tromsø), Chirs Hall(University of Tromsø)

#### **Related International Research Project**

The EISCAT international project

#### **Description of the Program**

In order to understand the wind dynamics in the polar mesosphere/lower thermosphere (70-120 km) much more deeply, we have been studying it based on radar observational data as well as simulation predictions. In particular, it is an vital importance to specify the role of the neutral atmosphere though the coupling process between magnetsphere-ionosphere-thermosphere occurring in the polar upper atmosphere. During the IPY4 period, observations of EISCAT radars, MF radars and other at Tromsø (69.6°N, 19.2°E) and Longyearbyen (78.1°N, 16.0°E) will be conducted to proceed this project.

## Observation of Aurora Fine-structure via INDEX Satellite

#### **Principal Investigator, Affiliation**

Masaki Okada ROIS/NIPR

#### **Corresponding Post**

Masaki Okada ROIS/NIPR 9-10, Kaga-1, Itabashi, Tokyo 173-8515 Phone: +81-3-3962-5904 Fax: +81-3-3962-5742 mokada@.nipr.ac.jp

#### Cooperative researcher/ institution in Japan

Kiyofumi Hirahara, Masaki Ejiri

#### Cooperative foreign researcher/ institution

Rikkyo Univ., ROIS/NIPR

#### **Related International Research Project**

EISCAT, Ground Aurora Observation

#### **Description of the Program**

Spatial scale of aurora fine-structure is about several 10 meters of thickness. INDEX satellite at the altitude of 680km observes this fine structure of the injecting electrons and 556.3nm, 427.8nm image, as well as hight profile of the aurora.



Picture in color on the last pages

## Coordinated radar studies of the Arctic and Antarctic middle and upper atmosphere during IPY-4 period (CRSAAMU)

#### Principal Investigator, Affiliation

Takehiko Aso, Professor Arctic Environment Research Center, National Institute of Polar Research also Department of Polar Science, School of Mathematical and Physical Science, The Graduate Univ. for Advanced Studies (Sokendai) Phone: +81-3-3962-4756 Fax: +81-3-3962-5701 E-mail: aso@nipr.ac.jp

#### **Corresponding Post**

Takehiko Aso Kaga 1-9-10, Itabashi, Tokyo 173-8515, Japan Phone: +81-3-3962-4756 Fax: +81-3-3962-5742 Aso@nipr.ac.jp

#### Cooperative researcher/ institution in Japan

N. Sato, H. Miyaoka, A. Kadokura, K. Sato, M. Tsutsumi(NIPR), R. Fujii(STE) and all university collaborators

#### Cooperative foreign researcher/ institution

A. Brekke, C. Hall (UiT, Norway), J. Forbes (UCB, U.S.A.)

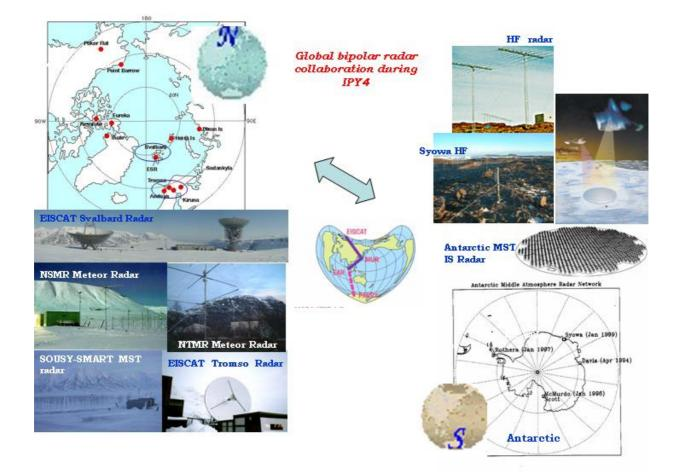
#### **Related International Research Project**

EISCAT program

#### **Description of the Program**

Description of the Program : Polar middle and upper atmosphere is a key region to study global change in that it is closely coupled to magnetosphere from above which is subject to solar wind and short-wave radiation and to lower atmosphere dynamically where various climatic changes are taking place excited by major insolation and meteorological processes. In addition, atmosphere may circulate into cold polar region and signal from lower atmosphere tends to be amplified in a rarefied higher altitude region. Hence coordinated Arctic and Antarctic radar studies are hence crucial in understanding inherent scenarios which spread out in altitude and global in nature.

The Upper Atmosphere Group of NIPR has intensively been working on EISCAT radar, SuperDARN HF, MF and meteor radars at higher latitudes on international collaborative basis. Also Antarctic area MST-IS radar is now under feasibility study toward IPY2007-2008 for future bi-polar studies with EISCAT and other MST radars in the Arctic. Scientific issues to be pursued by NIPR and collaborators by these radar studies involve aurora substorm, aurora conjugacy in the higher upper atmosphere, plasma-neutral coupling, tide and gravty waves in the upper down to middle atmosphere, and ozone and PSC in the lower atmosphere in view of dynamical coupling of atmospheric layers and asymmetry between Arctic and Antarctic regions.



Picture in color on the last pages

## Interhemispheric Conjugacy and Non-conjugacy of Aurora and Polar Ionospheric Disturbances

#### Principal Investigator, Affiliation

Natsuo Sato National Institute of Polar Research

#### **Corresponding Post**

Akira Kadokura National Institute of Polar Research 9-10, Kaga-1, Itabashi, Tokyo 173-8515 Phone: +81-3-3962-6482 Fax: +81-3-3962-5742 kadokura@nipr.ac.jp

#### Cooperative researcher/ institution in Japan

H. Yamagishi, H. Miyaoka, A. Kadokura, M. Taguchi, A.S. Yukimatu (NIPR), T. Ogawa, N. Nishitani (Nagoya Univ.), K. Hosokawa (Univ. Electro-Communications), H. Fukunishi, S. Okano, T. Ono (Tohoku Univ), K. Yumoto (Kyusyu Univ), T. Kikuchi (NICT), Y. Tonegawa (Tokai Univ)

#### Cooperative foreign researcher/ institution

M. Lester (Univ. Leicester), J-P. Villan (LPCE/CNRS), M. Pinnock (BAS), T. Saemundsson (Univ. Iceland), H. Yang (Polar Research Institute of China), B. Fraser (Univ. Newcastle), M. Candidi (IFSI), V. Papitashivili (Univ. Mishigan)

#### **Related International Research Project**

1) ICESTAR (Interhemispheric Conjugacy Effects in Solar-Terrestrial and Aeronomy Research)

2) CAWSES (Climate And Weather of the Sun-Earth System)

#### **Description of the Program**

Quantifying and understanding the similarities and differences between the Northern and Southern polar upper atmospheric phenomena, such as aurora, ionospheric disturbances, substorms, under the varying influence of the solar electromagnetic variation and of the solar wind. Main observational methods are the Super Dual Auroral Radar Network (SuperDARN) arrays, magnetometer arrays, imaging riometer network (GLORIA), and optical instruments over the conjugate polar regions.

## Japanese CAWSES (Climate And Weather of the Sun-Earth System)

#### Principal Investigator, Affiliation

Toshitaka TSUDA Research Institute for Sustainable Humanosphere, Kyoto University tsuda@rish.kyoto-u.ac.jp

#### **Corresponding Post**

Ryoichi FUJII Solar-Terrestrial Environment Laboratory, Nagoya University rfujii@stelab.nagoya-u.ac.jp

#### Cooperative researcher/ institution in Japan

Noted here are the names of the members of SCOSTEP/STPP, Research Council of Japan, which are responsible for implications of the Japanese CAWSES program. S. Watanabe (Hokkaido Univ.), Takayuki Ono(Tohoku Univ), T. Wanatabe (Ibaragi Univ.), T. Yamanouchi, Y. Fujii (NIPR), T. Kikuchi, T. Maruyama (NICT), M. Hoshino (Univ. Tokyo), T. Kosugi, T. Mukai, K. Oyama, K. Maezawa (JAXA), Y. Kamide (STEL/Nagoya Univ.), K. Shibata (Kyoto Univ.), Y. Omura (RISH/Kyoto Univ.), K. Yumoto, T. Hirooka (Kyushu Univ.)

#### Cooperative foreign researcher/ institution

It is not possible to note all related foreign researchers at this moment, e.g. A. P. van Eyken (EISCAT)

#### **Related International Research Project**

CAWSES (Climate And Weather of the Sun-Earth System: 2004-2008)

#### **Description of the Program**

IPY-4 is scheduled to be held around the end of CAWSES, the next SCOSTEP 5-year international project, which started this year. CAWSES aims at understanding physical processes throughout the entire Sun-Earth system, that is, from the Sun down to the Earth's atmosphere, especially fostering a scientific approach to understanding the short term (Space Weather) and long term (Space Climate) variability of the integrated solar-terrestrial environment, and for its societal applications. CAWSES Science Steering Group in SCOSTEP has organized the following four themes: 1) Solar Influence on Climate, 2) Space Weather: Science and Applications, 3) Atmospheric Coupling Processes, and 4) Space Climatology.

## Diversity and Potential Availability of Polar Microbial Resources

#### Principal Investigator, Affiliation

Takeshi Naganuma Graduate School of Biosphere Science, Hiroshima University

#### **Corresponding Post**

Takeshi Naganuma Graduate School of Biosphere Science, Hiroshima University 1-4-4 Kagamiyama, Higashi-hiroshima, Hiroshima, 739-8528 Japan Phone +81-82-424-7986 FAX +81-82-422-7059 E-mail: takn@hiroshima-u.ac.jp

#### Cooperative researcher/ institution in Japan

Dr. Hiroshi Kanda & Dr. Satoshi Imura, National Institute of Polar Research (NIPR)

#### Cooperative foreign researcher/ institution

Dr. Sabit Abyzov, Institute of Microbiology, Russian Academy of Sciences (INMI/RAS)

#### **Related International Research Project**

No related international research projects

#### **Description of the Program**

Objectives.

Extremely cold and dry terrains of the Antarctica are among the most severe habitats on the Earth, and may be inhabited by selected extremophilic or extremotolerant microorganisms, at least more dominantly than in other normal habitats. On the other hand, the Arctic terrains may have experienced microbial successions due to the change in ice coverage by cyclic glaciation and deglaciation. Those polar microbial communities are expected to involve novel and/or beneficial species, and thus the construction of a polar microbial culture collection has been needed. This research program targets at: 1) basic understanding of evolution and phylogeny of polar microorganisms, and 2) industrial assessment of unique characteristics of polar microorganisms as potential biological resources.

#### Study sites.

This research program focuses on four study areas of 1) vegetated terrains, 2) dry terrains, 3) ponds and lakes, and 4) glaciers and sub-glacier lakes.

- (1) Vegetated terrains: Mosses are the highest plants in the Antarctic vegetation, except part of Antarctic Peninsula. Rich moss vegetations are known and well investigated at Yukidorizawa near Syowa Station (Japan) and Edmonson Point near Terra Nova Bay Station (Italy). In addition, the Arctic field laboratory in Ny-Ålesund, Svalbard, accommodates plant ecological surveys to be linked with systematic microbiological investigations.
- (2) Dry terrains: Antarctic deserts are characterized with extreme cold and dryness, which is supposed to be analogous to Martian terrains. These deserts are found in McMurdo Dry Valleys and around Terra Nova Bay Station.

(3) Ponds and lakes: Limonological data of the ponds and lakes near Syowa Station have been accumulated as the results of the Research on Ecology and Geohistory of Antarctic Lakes (REGAL) Project, National Institute of Polar Research (NIPR, Japan), and are available at the web site

http://polaris.isc.nipr.ac.jp/~penguin/Terrestrial/regal/DataBase/index.htm.



Microbes from the Vostok ice core (2570 m deep)

Picture in color on the last pages

(4) Glaciers and sub-glacier lakes: Glaciers are regarded as "time capsules" over the past 500,000 years or so, and sub-glacier lakes are taken as "lost world" isolated from the outer world over the past several hundred thousands years. These unique habitats may harbor "less evolved" microorganisms and thus provide mines of "living microbial fossils". Target sites are the Vostok Station and Lake Vostok (US and Russia), Dome C

(France-Italy), and Dome F (Japan).

F-3 Study term.

It will take 5 years to conduct the full-scale investigation at any study sites listed above as follows, and totally 8 years (2007-2014) will be needed if studies at different sites (4 areas) start in different years:

- (1) Year 1: General sample collection (for constructing a primary culture collection)
- (2) Year 2: Specific sample collection (for determining physiological and biochemical activities)
- (3) Year 3: *In situ* measurements of physiological and biochemical activities (working hypotheses)
- (4) Year 4: Long-term *in situ* monitoring of targeted parameters (accumulation of continuous data)
- (5) Year 5: Test of the working hypotheses

#### Study methods and requirements.

Standard microbiological methods will be applied, including the following factors:

- (1) Logistics: Microbiological samples often require prompt experimental treatments and fast transportation accordingly. Such transportation may include the uses of helicopters and other aircrafts, rather than the surface-moving snowmobiles. It is very realistic that microbiological surveys would make "piggy bag" expeditions on other large-scale flight transportations.
- (2) Field laboratories: Microbiological surveys often need temporal or long-term field laboratories for promptest treatments and *in situ* experiments.
- (3) Ice-core boring: It is more realistic to conduct ice-core boring with experts from other fields than to do only by microbiologists or to do without microbiologists. Special cares and protocols must be taken into account to prevent or minimize contamination.
- (4) Routine protocols: Microbiological sample should be cared for prevention or minimization of unnecessary contamination. Using cared samples, common basic data such as (i) total counts and (ii) 16S rDNA-based microflorae should be collected as routine measurements.

## Monitoring of the Global Environmental Change in the Antarctic region

#### Principal Investigator, Affiliation

Hiroshi Fukunishi Department of Geophysics, Graduate School of Science, Tohoku University

#### **Corresponding Post**

Isao Murata, Yukihiro Takahashi, Hitoshi Fujiwara Planetary Atmosphere Physics Laboratory, Department of Geophysics, Graduate School of Science, Tohoku University Aramaki, Aoba, Aoba-ku, Sendai, 980-8578, Japan. tel. 022-217-6734 fax. 022-217-5775 e-mail: murata@pat.geophys.tohoku.ac.jp yukihiro@pat.geophys.tohoku.ac.jp fujiwara@pat.geophys.tohoku.ac.jp fuku@pat.geophys.tohoku.ac.jp

#### Cooperative researcher/ institution in Japan

#### Cooperative foreign researcher/ institution

S. Mende	University of California (Berkley), USA
H.U. Frey	University of California (Berkley), USA
RR. Hsu	National Cheng Kung University, Taiwan
HT. Su	National Cheng Kung University, Taiwan
AB. Chen	National Cheng Kung University, Taiwan
LC. Lee	National Space Program Office, Taiwan

#### **Related International Research Project**

Climate and Weather of Sun-Earth System (CAWSES) project

In order to resolve fundamental questions about variability of the Sun-Earth system, SCOSTEP program called "CAWSES" (Climate and Weather of the Sun-Earth System) is implemented in the period 2004-2008. In our plan of observations in the Antarctic region, measurements of ozone and monitoring of the global environment will be performed at Syowa Station. These observations will provide us important data sets to understand variability of climate and weather due to solar activity, particularly short period variations (e.g., 27-day variations). In addition, we will develop and maintain an observation system to continue long-term observations.

#### **Description of the Program**

Overview of the Plan

The Antarctic region is quite unique in the world. The Antarctic Continent lies in the southern polar cap area closed by sea. In addition, the resources of the Antarctic have never been exploited for human activity. We aim to understand the atmospheric

environment and phenomena in the Antarctic region and to monitor global environmental change from the Antarctic by taking advantage of undisturbed environment. We will develop and maintain an observation system to continue long-term observations. The main observation plan is as follows.

1) Monitoring of the ozone variation with balloon measurements

We have developed a balloon-borne optical ozone sensor and have observed lower to upper stratospheric ozone at Sanriku, Japan since 1994. The variation of ozone concentrations over 30 km shows a good correlation with 11-year solar cycle. One reason for this correlation is that ozone in the upper stratosphere is affected chemically more than dynamically. Solar effects in ozone variations are expected to be enhanced in polar region. Continuous measurements of ozone by balloon-borne optical ozone sensors at Syowa Station will provide information of solar effects on the upper stratosphere. We can also investigate the 'ozone recovery' in the lower stratosphere. Some observations show that the ozone decreasing rate becomes smaller after 1996 due to decrease of atmospheric CFC concentration. However, other observations show no evidence of the 'ozone recovery'. It is one of most interesting subjects to investigate when the 'ozone recovery' starts.

2) Monitoring of global lightning and sprite activities with Schumann resonance observations

Recent satellite observations have monitored global lightning activity and suggested a relationship between lightning activity and variability of climate/weather. However, satellite observations cannot cover all the regions in the world simultaneously and never provide temporally continuous data. In order to understand the relationship between lightning activity and climate/weather, global and continuous observations are necessary. Our Tohoku University group has successfully developed a new method for monitoring of global lightning activity using Schumann resonance data observed at three stations: Kiruna (Sweden), Onagawa (Japan), and Syowa (Antarctica). These three stations are deployed globally as forming the best network. In particular, Syowa is necessary not only for the global network but also for high quality data acquisition because of very low artificial noise level without human activity. In order to investigate the link mechanisms between occurrence and activity of lightning/sprites and solar/geomagnetic activities, it is essential to obtain continuous data sets. We will develop and maintain a new ELF observation system to continue long-term observations. Further, the Tohoku University group has an international collaboration with research groups in Taiwan and United States and observes sprite/air glow/aurora with the ISUAL instrument onboard the polar orbit satellite, ROCSAT-II. Coordinated ground-satellite observations will significantly contribute to accurate monitoring of global lightning and sprite activities.

## Water transport between the Antarctic ice sheet and atmosphere

#### **Principal Investigator, Affiliation**

Naohiko Hirasawa National Institute of Polar Research

#### **Corresponding Post**

Naohiko Hirasawa National Institute of Polar Research, Itabashi, Tokyo 173-8515 tel:+81-3-3962-5904, fax:+81-3-3962-5704, email:hira@nipr.ac.jp

#### Cooperative researcher/ institution in Japan

Hideaki Motoyama (NIPR), Takashi Yamanouchi (NIPR), Makoto Wada (NIPR), Koji Fujita (Nagoya Univ.), Takao Kameda (Kitami Inst. Tech.), Hiroyuki Enomoto (Kitami Inst. Tech.), Masahiko Hayashi (Fukuoka Univ.)

#### Cooperative foreign researcher/ institution

#### **Related International Research Project**

WCRP/CliC(Climate and Cryosphere)

Related to the mass balance of the Antarctic ice sheet in CliC program, our plan focuses on water transport between the Antarctic ice sheet and atmosphere.

#### **Description of the Program**

The Antarctic ice sheet is made of water transported through the atmosphere and then deposited at the surface. On the other hand, one of the consumption processes is sublimation at the surface toward the atmosphere. This research observes the amount of precipitation and frosting at the surface, and sublimation toward the atmosphere at several points representing the various ice sheet surface environments. Through the observational data analysis and numerical modeling, it aims to clarify the seasonal characteristics and interannual variability in the water transport between the ice sheet and atmosphere. The result must be a fundamental knowledge of the mass balance of the Antarctic ice sheet and also for Antarctic response to the global warming.

The observational terms are precipitation, sensible and latent heat flux at the surface, and vertical profiles of air temperature, water vapor and ice crystals in the atmospheric boundary layer and so on. The areas are a periphery of the ice sheet near Syowa Station, a downstream part of Katabatic wind (i.g., Mizuho Station), an upstream part of Katabatic wind and a summit of the ice sheet (i.g., Dome Fuji Station). These operation are planed to start from 2006 taking about 10 years.

A study on elucidating mechanisms of polar stratospheric ozone depletion using a Fourier-transform spectrometer and balloons at Japanese Antarctic Syowa Station (69°S)

#### **Principal Investigator, Affiliation**

Hideaki Nakajima National Institute for Environmental Studies, Japan

#### **Corresponding Post**

16-2, Onogawa, Tsukuba-city, Ibaraki, 305-8506, Japan Tel: +81-29-850-2800, Fax: +81-29-863-3874, E-mail: hide@nies.go.jp

#### Cooperative researcher/ institution in Japan

Dr. Isao Murata, Graduate School of Environmental Studies, Tohoku University Dr. Mitsumu Ejiri, Post-Doctoral Fellow, National Institute for Environmental Studies

#### Cooperative foreign researcher/ institution

Dr. Nicholas Jones / Wollongong University, Australia Dr. Stephen Wood / National Institute of Water and Atmospheric Research, New Zealand

#### **Related International Research Project**

Network for Detection of Stratospheric Change (NDSC)

#### **Description of the Program**

Thanks to the international regulations of emissions of chlorofluorocarbons (CFCs), halons, and major chlorocarbons started by the Montreal Protocol, amount of effective chlorine in the atmosphere reached its peak around 2000. However, the magnitude of ozone hole does not seem to diminish until 2003, when one of the largest ozone hole appeared in the Antarctica. Moreover, it is suspected that increase of green-house gases will lower the stratospheric temperature, increase the amount of polar-stratospheric clouds, and delay the recovery of stratospheric ozone. In this study, we target the elucidation of ozone-depletion mechanisms by measurements of multiple minor gas species which is related to ozone-depletion processes and measurements of types and amounts of polar stratospheric clouds. For this purpose, we will make spectroscopic measurements by a spectrometer (FTIR), high-resolution Fourier-transform and measurements bv ozonesondes and aerosol sondes at the Japanese Syowa Station, Antarctica (69°S), which is located mostly inside the polar vortex during winter.

## Antarctic Trace Gas and Aerosol Airborne measurement Study (AGAMES)

#### Principal Investigator, Affiliation

Takashi Yamanouchi National Institute of Polar Research

#### **Corresponding Post**

Makoto Wada National Institute of Polar research 9-10, Kaga-1, Itabashi, Tokyo 173-8515 Phone: +81-3-3962-5580 Fax: +81-3-3962-5719 wada@pmg.nipr.ac.jp

#### Cooperative researcher/ institution in Japan

N. Hirasawa, S. Morimoto, K. Hara, M. Hayashi

#### Cooperative foreign researcher/ institution

A. Herber, A. Minikin, J. stroem, R. Krejci, T. Garbrecht

#### **Related International Research Project**

Japan-German Airborne Observation program(ANTSYO) Vertical distribution of aerosols at high latitudes in both hemispheres using airborne laboratories, 2004-2007

#### **Description of the Program**

Behavior of greenhouse gases and direct and indirect radiative effects of aerosols have been identified as the key uncertainties for the prediction of the future climate and global warming. Long term monitoring of atmospheric constituents in the Antarctic shows the importance of transport process as well as source and sink. In order to understand source, sink and transport of greenhouse gases and aerosols, their vertical distributions are indispensable to be clarified. Also knowledge of vertical distribution of aerosols is indispensable for the interpretation of past climate from ice core analysis. Air-sea exchange with marine ecosystem is another factor as a source and sink of atmospheric constituents. To solve these subjects, National Institute of Polar Research (NIPR) and Alfred-Wegener Institute for Polar and Marine Research (AWI) have planned a cooperative airborne atmospheric observation in the East Antarctic area around Syowa Station during 2005/06 (JARE 46) and 2006/07 (JARE 47) seasons. This is a part of Japan-German Airborne Observations Program (ANTSYO) including atmospheric and geophysics part, also with other Japanese and European institutions. Also this is a part of bi-polar airborne atmospheric aerosol observation project during 2004 - 2007.

## Program of the Antarctic Syowa MST/IS radar (PANSY)

#### Principal Investigator, Affiliation

Masaki Ejiri National Institute of Polar Research

#### **Corresponding Post**

Kaoru Sato National Institute of Polar Research Kaga 1-9-10, Itabashi, Tokyo 173-8518, Japan Phone: +81-3-3962-4717 Fax: +81-3-3962-5701 Email: kaoru@nipr.ac.jp

#### Cooperative researcher/ institution in Japan

Kaoru Sato/National Institute of Polar Research Masaki Tsutsumi/National Institute of Polar Research Takehiko Aso/National Institute of Polar Research Takashi Yamanouchi/National Institute of Polar Research

Toru Sato/Graduate School of Informatics, Kyoto University

Akinori Saito/Graduate School of Science, Kyoto University Shingo Ichii/Graduate School of Mathematical Sciences,

the University of Tokyo

#### Cooperative foreign researcher/ institution

Robert A. Vincent/The University of Adelaide (Australia) Marvin A. Geller/Stony Brook University (U.S.A.)

#### **Related International Research Project**


## SPARC(Stratospheric Processes And their Role in Climate)/WCRP(World Climate Research Programme)

SCOSTEP(Scientific Committee on Solar-Terrestrial Physics)/ICSU

Recommendation from *SPARC* and *SCOSTEP*, and resolution from *IUGG*, *URSI*, and *SCAR* have already been obtained for PANSY.

#### **Description of the Program**

PANSY is a plan to introduce the first MST (Mesosphere-Stratosphere-Troposphere) /IS (Incoherent Scatter) radar, which is a VHF monostatic pulse Doppler radar, in the Antarctic to Syowa Station (39E, 69S) as an important station observing the earth's environment with the aim to catch the climate change signals that the Antarctic atmosphere shows. This radar consists of about 1000 crossed Yagi antennas having a power of 500kW which allows us to observe the Antarctic atmosphere with fine resolution and good accuracy in a wide height range of 1-500 km. Main targets of this project are sciences of 1. tropospheric circulation induced by Antarctic katabatic winds in the southern hemisphere, 2. effects on the earth climates by small-scale atmospheric phenomena such as gravity waves, tides,



n image picture of the Antarctic Syowa MST/IS radar

Picture in color on the last pages

and vortical disturbances, 3. clouds appearing only in the polar region. i.e. polar stratospheric clouds that accelerate stratospheric ozone destruction, and polar mesospheric clouds that are observed only after the end of 19<sup>th</sup> century and hence regarded as canary of the earth climate, 4. polar ionospheric disturbances such as aurora with different view points from conventional observation. The comparison of characteristics of atmospheric phenomena in the low and middle latitude region and ionospheric phenomena in arctic region is another important topic of this project. The interaction of the neutral atmosphere with the ionosphere and magnetosphere as well as the global-scale atmospheric circulation including low and middle latitude regions are also targets of PANSY. The observation data with high resolution obtained by the PANSY radar are also valuable for the certification of the reality of phenomena simulated by high-resolution numerical models. The radar construction would start in 2007 and the observation is supposed to continue for 11 years (one cycle of solar activity).

## Scientific Traverse in Dronning Maud Land, Antarctica

#### **Principal Investigator, Affiliation**

Yoshiyuki Fujii National Institute of Polar Research Research Organization of Information and Systems E-mail: fujii@pmg.nipr.ac.jp

#### **Corresponding Post**

Teruo Furukawa National Institute of Polar Research Research Organization of Information and Systems 9-10, Kaga 1-chome, Itabashi-ku, Tokyo 173-8515, Japan Phone: +81-3-3962-5580 Fax: +81-3-3962-5719 E-mail: furukawa@pmg.nipr.ac.jp

#### Cooperative researcher/ institution in Japan

Kokichi Kamiyama, Hideaki Motoyama, Kumiko Goto-Azuma, Shuji Fujita, Makoto Igarashi/ National Institute of Polar Research

Shuhei Takahashi, Hiroyuki Enomoto, Takao Kameda/ Kitami Institute of Technology

Takeo Hondoh, Takayuki Shiraiwa/ Institute of Low Temperature Science, Hokkaido University

Toshitaka Suzuki/ Yamagata University

Nobuhiko Azuma/ Nagaoka University of Technology

Sumito Matoba/ National Institute for Environmental Studies

Fumihiko Nishio/ Center for Environmental Remote Sensing, Chiba University

Ayako Abe-Ouchi, Fuyuki Saito/ Center for Climate System Research, University of Tokyo

#### Cooperative foreign researcher/ institution

Per Holmlund/ Stockholm University (Swedish Principal Investigator of Swedish side for Swedish and Japanese Antarctic Traverse)

#### **Related International Research Project**

This plan is going to develop the ITASE program (International Trans Antarctic Scientific Expedition) in the inland region of east Antarctica. The ITASE program is aiming for clarifying the spatial variability of Antarctic climate for the past 200 years.

For the climate records for longer time scale, deep ice cores have been collected from Dome Fuji by Japan, Dome C by European team led by France and Italy, EPICA-DML by European team led by Germany and Vostok by Russia. China is also planning to collect a deep ice core from Dome A.

In order to compare climatic and environmental records of glacial and interglacial period for the past 800000 years clarified by analysis of these deep ice cores, it is necessary to clarify the spatial variability of surface mass balance, the transportation processes of substances including water vapor and the mechanism of transmutation process by various kinds of chemical reaction in the inland region of the ice sheet.

The idea to carry out glaciological investigations by standard methods along the traverse routes linking these 4 deep ice core drilling sites has been discussed by glaciologists from several countries. For a comprehensive plan toward IPY4, there is the

IDEA (Ice Divide of East Antarctica) program proposed by H. Miller of Alfred Wegener Institute, Germany. IDEA program consists of scientific traverses along the East Antarctic ice divide with coordinated logistic support by the related countries.

It is expected that cooperative plans between related countries (for example Germany, France, Italy, Japan, China, Russia) will be discussed in more detail.

#### **Description of the Program**

Japan will start the joint inland traverse between WASA and Dome Fuji in cooperation with Sweden in the season of 2007/2008 after the deep ice core drilling at Dome Fuji is completed. Japanese team goes toward WASA via Dome Fuji from Syowa, and Swedish team goes toward Dome Fuji via Kohnen. Both teams join at a suitable site on the route and exchange some people and scientific equipment. They continue the traverse on the way back to each station and complete traverse for a total of 2500 km between Syowa and WASA. Furthermore, Japan is planning inland traverse between Dome Fuji and Dome A in cooperation with China after joint traverse with Sweden.

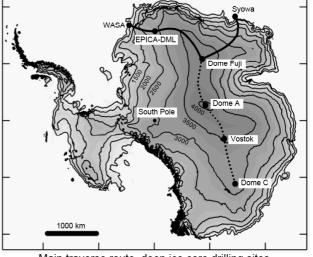
Scientific and observational plans for these joint traverses are planned as follows.

1. "Regional characteristics of atmospheric circulation in the inland region"

The main purposes are to study the atmospheric circulation patterns and to determine transfer function between atmosphere and snow for interpreting result from ice core analysis. Surface snow sampling and pit work will be carried out to study a process of deposition of various substances to ice sheet surface. And automatic weather stations will be newly installed in several sites along the traverse routes to study climatic condition.

- Snow sampling, Snow pit work, Automatic weather station
- 2. "Change in climate and surface mass balance for the last 50 years and its spatial variability"

For about 50 years after IGY of 1957, weather observation data has been collected in many



Main traverse route, deep ice core drilling sites and related stations

Picture in color on the last pages

stations in the coastal region in Antarctica. Furthermore, in the inland region, it is necessary to clarify the spatial variability of surface mass balance and a time series of the past 50 years.

- 10 m coring with hand augur to cover the last 50 years corresponding to IGY 50

- Detection of volcanic events for dating cores: Deception (1976-70), El Chichon (1982), Pinatubo (1991), Cerro Hudson (1991)

3. "Internal layers, surface and bedrock topographies along the ice divide"

It is important to collect information on internal layers within ice sheet and surface and bedrock topographies between deep ice core sites for comparing analysis result from deep ice cores. Furthermore, these provide boundary values for ice dynamics simulation with change in position of ice divide in a glacial and interglacial period scale.

- Surface elevation with GPS method
- Ice thickness and internal layers with ice radar
- Surface snow layer with snow radar
- Snow surface condition, surface roughness and glazed surface.

## Monitoring movements of Antarctic Ice Sheet and Glaciers on Coastlines by SAR

#### Principal Investigator, Affiliation

Makoto Omura Department of Environmental Science, Kochi Women's University

#### **Corresponding Post**

Makoto Omura Department of Environmental Science, Kochi Women's University 5-15 Eikokuji-cho, Kochi 780-8515 Japan TEL:+81-88-873-2436 FAX:+81-88-824-6579 E-mail: omura@cc.kochi-wu.ac.jp




Fig. 1. Interferogram of 2 km Ice Sheet and Glacier (Omura et al., 2000)

Picture in color on the last pages

#### Cooperative researcher/ institution in Japan

Koichiro Doi (NIPR: National Institute of Polar Research) Hiroyuki Enomoto (Kitami Institute of Technology) Hiroshi Kimura (Gifu University) Katsuaki Koike (Kumamoto University) Fumihiko Nishio (Chiba University) Kazuo Ouchi (Kochi University of Technology) Kazuo Shibuya (NIPR) Tsutomu Yamanokuchi (Remote Sensing Technology Center)

#### Cooperative foreign researcher/ institution

Working Group (3) InSAR for Polar Regions, Sub-Commission 4.4: Applications of Satellite & Airborne Imaging Systems,

IAG (International Association of Geodesy) Chair: Makoto Omura (Kochi Women's University, Japan)

#### **Related International Research Project**

Working Group (3) InSAR for Polar Regions, Sub-Commission 4.4: Applications of Satellite & Airborne Imaging Systems, IAG, will plan an international research project to apply InSAR for monitoring of surface topography and its change in polar regions. The project will conduct InSAR research for some selected areas on Antarctic/Arctic coastline by applying archived SAR data from JERS-1, ERS-1/2 and RADARSAT or newly acquired data by ENVISAT and ALOS. The WS is chaired by Dr. Omura who is the Principal Investigator of this research program for IPY4.

#### **Description of the Program**

Monitoring of surface topography and its change in Antarctica will show movements of ice sheet and glaciers. Studies of the movements will provide some important knowledge

on relationship between the movement of ice sheet or glaciers and climate change. InSAR is one of the best procedures to map movements of ice sheet and glaciers in Antarctica which is very large and is sometimes covered by clouds (Figure 1). However, very rare ground control points (GCPs) prevent quantitative monitoring of the movements. So we will conduct an InSAR program for some selected areas on Antarctic coastline, where relatively dense GCP distribution is attained. Members of this program will analyze the data independently and compare their InSAR results under cooperation with IAG SC 4.4 WG(3) mentioned above. The program will show better way for InSAR in Antarctica and provide snapshots of the velocity field of the movements. The snapshots will archived for future comparison of the movements. JERS-1 and ERS-1/2 SAR data for the Antarctic coastline between East longitude 0 - 90 degrees were received at the Syowa Station and archived at NIPR. Furthermore, ENVISAT and ALOS will observe the areas in the duration of IPY4 (March 2007 - March 2009).

This program aim to provide both better InSAR procedure and basic scientific data in Antarctica

Evaluation of sea ice production and dense water formation / transport in the Indian Ocean sector of the Southern Ocean -towards understanding of the global thermohaline circulation-

#### Principal Investigator, Affiliation

Masaaki Wakatsuchi Institute of Low Temperature Science / Hokkaido University

#### **Corresponding Post**

Shigeru Aoki Institute of Low Temperature Science / Hokkaido University N19W8, Kita-ku, Sapporo 060-0819, Japan Tel. +81-11-706-7430 Fax. +81-11-706-7142

#### Cooperative researcher/ institution in Japan

Kay I. Ohshima	Institute of Low Temperature Science / Hokkaido University
Yasushi Fukamachi	Institute of Low Temperature Science / Hokkaido University
Shigeru Aoki	Institute of Low Temperature Science / Hokkaido University
Shuki Ushio	National Institute of Polar Research
Hideki Nagashima	Tokyo University of Marine Science and Technology
Yutaka Michida	Oceanographic Research Institute / The University of Tokyo
Takatoshi Takizawa	Institute of Observational Research for Global Change /
	Japan Agency for Marine-Earth Science and Technology
Mikio Naganobu	National Research Institute of Far Seas Fisheries

#### Cooperative foreign researcher/ institution

#### **Related International Research Project**

This research project has a close relationship with the iAnZone program under SCOR, which focuses on physical processes in the Antarctic Seasonal Ice Zone. The project also constitutes a part of the baseline observations for long-term climate change through Southern Ocean Clivar / CliC, WCRP affiliated programs.

#### **Description of the Program**

The Weddell and Ross Seas are thought to be the major source regions of the Antarctic Bottom Water of the world oceans. In recent years, the importance of the bottom water originating in the third region, Indian Ocean Sector, has been widely perceived. There are a few prominent polynyas in this sector and sea ice production there can lead to significant bottom water formation. A bottom water variety originating from the region off Adélie Coast fills the abyssal Indian Ocean and has an impact even in Pacific. The Amery Ice Shelf is located at the eastern end of the Weddell-Enderby Basin, and the bottom water formed in this region would supply a certain portion of the abyssal water to the Weddell Sea or farther

west. Therefore it is important to evaluate the processes of sea ice production, bottom water formation / transport in this sector, towards understanding of the global thermohaline circulation. However, quantitative estimate is still lacking, especially for the direct connection between the sea ice production and bottom water formation.

With hydrographic and mooring observations, this project focuses on the spatial structure and temporal variation of the sea ice production and dense water formation / transport in the A) Amery Ice Shelf and the adjacent region and B) region off Adélie Coast. In spite of the importance of the sea ice thickness in estimating the sea ice production, there have been few time-series observation for the thickness variation. Our moorings are planned to include ice profiling sonars in addition to the standard temperature / conductivity measurements and current meter arrays.

Each component of this project stands in itself as an innovative research activity, and, at the same time, has close relationships with other international programs. The sea ice thickness measurement constitutes a possible epoch-making campaign of the circumpolar observational network. Oceanographic measurements are expected to serve as a part of the baseline observations for long-term climate change.

The project will be fulfilled under the cooperative framework of the related research institutions in Japan. Moorings will be implemented mainly with the resources of the Hokkaido University. Hydrographic observations will be conducted through the close cooperation among National Institute of Polar Research, Tokyo University of Marine Science and Technology, the University of Tokyo, Japan Agency for Marine-Earth Science and Technology, and National Research Institute of Far Seas Fisheries.

## Impact of Southern Ocean and ice sheet of Antarctica on the global climate change system

#### Principal Investigator, Affiliation

Takatoshi Takizawa Institute of Observational Research for Global Change, Japan Agency for Marine-Earth Science and Technology

#### **Corresponding Post**

Naomi Harada, Mutsu Institute for Oceanography, Japan Agency for Marine-Earth Science and Technology (JAMSTEC), 2-15 Natsushima, Yokosuka 237-0061, JAPAN Tel: +81-468-67-9504, Fax: +81-468-67-9455, e-mail: haradan@jamstec.go.jp

#### Cooperative researcher/ institution in Japan

Naokazu Ahagon, Katsunori Kimoto and Masao Uchida/ Mutsu Institute for Oceanography, JAMSTEC Hideki Miura/ National Institute of Polar Research Yusuke Yokoyama/ University of Tokyo

#### Cooperative foreign researcher/ institution

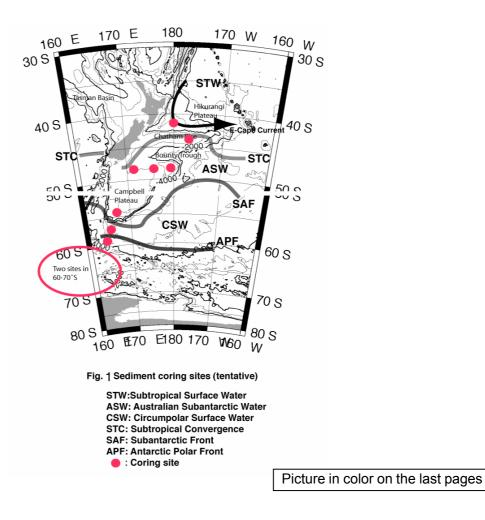
#### **Related International Research Project**

IMAGES (International Marine Past Global Environmental Changes Study, http://www.images-pages.org)

#### **Description of the Program**

Past changes in the thermohaline circulation and biogeochemical cycles recorded in marine sediments provide important information with which to predict future global climate change. Since a large part of the Southern Hemisphere is occupied by ocean, the Southern Ocean will have a significant influence on any future climate change there.

With the 2009 cruise of the R/V *Mirai* we will collect sediment cores at ten sites at least in the area of New Zealand plateau and off Adélie Coast (40°S-65°S, Fig. 1). We will intend to explore 5 of the most important themes in paleoceanography: 1) timing of expansion and reduction of Antarctic ice sheet and sea-ice distribution of adjacent area of Antarctic continent, 2) timing of south and north migrations of frontal zones, 3) production and reduction of Antarctic deepwater and Antarctic intermediate water, and relationship between intermediate and deep waters, 4) biogeochemical cycles; evaluation of Southern Ocean as a role of sink of  $CO_2$  5) mechanism of production of Antarctic bottom water and changes of Antarctic bottom water temperature and 6) phase lag or synchronization of the sea surface environment between the Southern and Northern Hemispheres. There have been a number of hypotheses for each of these themes and our results will allow us to test them. On the basis of our findings, we expect to be able to define the past environmental changes throughout the whole of the Southern Hemisphere since the last deglacial period. Our results could also be used to construct a paleo climate model. The post diction of past events is an important test of models. If they can predict the past, then they could predict the future.



Geochemical exploration of Precambrian Antarctic meteorite – Aiming to the studies on "tectonics of the solar system" –

#### Principal Investigator, Affiliation

Tsuyoshi TANAKA, Department of Earth and Environmental Sciences, Nagoya University

#### **Corresponding Post**

Department of Earth and Environmental Sciences, Nagoya University Chikusa, Nagoya 464-8602 JAPAN (tanakat@nagoya-u.jp)

#### Cooperative researcher/ institution in Japan

Masayo MINAMI • Dept. of Earth and Environmental Sci., Nagoya University Yoshihiro ASAHARA • Dept. of Earth and Environmental Sci., Nagoya University Keizo YANAI • Dept. Civil and Environmental Engineering, Iwate University Kazuyuki SHIRAISHI • National Inst Polar Res.

#### Cooperative foreign researcher/ institution

We will ask several persons cooperation for samples and isotopic analyses.

#### **Related International Research Project**

Not founded yet. The P.I. serving as an P.I. of Lunar Samples NASA, and A working group member of geochemical mapping group of IAGC.

#### **Description of the Program**

More than 22000 meteorites are listed in the Catalogue of Meteorite 5th ed. by Grady (2000). Most of the stony meteorites, however, classified into only three groups, H, L and LL. The each group seems be correspond to a mother celestial body. The meteorite groups, which have come on the earth, should not be homogeneous during the 4.6 billion years history of our solar system. The possible variation will provide us various hints on "tectonics of the solar system". Swedish Ordovician meteorites were reported in Journals "Nature" and "Science".

We know many meteorites on the Antarctic ice. We also know many curious mafic and ultramafic nodules in the Lutsow-Holm Complex, East Antarctica. The Lutsow-Holm Complex is a metamorphic complex in granulite facies. The original sedimentary rocks are considered to be formed in upper Proterozoic, probably 1000Ma. Many mafic and ultramafic rocks of a few meters or smaller are included in the Complex. (a photo in below) The source hinterland of these mafic rocks was not found yet. Antarctic geologists regard that the nodules were derived from "extinct hinterland" (Hiroi et al., 1986). We would like to propose another possibility here that a part of the metamorphosed mafic rocks were originally meteorites. Then, we need no hinterland. The current mineralogical textures are amphibolite and could not examine by petrology.

Several mafic and ultramafic nodules are preliminary examined for 28 elements including REE and PGE by INAA. Geological Survey of Japan reference JB-1 and PGE

reagents are use as standards. Allende powder was also analyzed together to check the analytical quality. Several mafic rocks have "chondritic" REE pattern. Lithophile element, however, may not be a good indicator of meteorite, because the surroundings of the nodules are gneiss. It contains lots of lithophiles. The platinum group elements, which are contained in chondrite more than 10000 times of the crustal rocks, must be a good indicator. Osmium and iridium are analyzed in appropriate numbers in Allende chondrite.

We would like to propose the **geochemical exploration of Precambrian Antarctic meteorite** as a new pioneering exploration in Antarctic region to understand the solar system tectonics. We will analyze major and minor elements including PGEs and REEs and Sr, Nd, Ce and Os isotopes for any numbers of mafic and ultramafic nodules in Antarctic region.

The meteorite is accustomed to be named the place where it falls on. The Precambrian Antarctic meteorite falls in our mind. Then it was named as *"Phantasia"*.



Picture in color on the last pages

Developing Plans for Antarctic Seismic Deployments: 'Antarctic Arrays' – For Boradband Seismology on Ice-Covered Continent –

#### **Principal Investigator, Affiliation**

Seiji Tsuboi

Institute for Research on Earth Evolution, Japan Agency for Marine-Earth Science and Technology (JAMSTEC)

#### **Corresponding Post**

Masaki Kanao National Institute of Polar research, Research Organization of Information and System 1-9-10 kaga, Itabashi-ku, Tokyo 173-8515, Japan Tel; 03-3962-3275, Fax: +81-3-3962-5741, Mail; kanao@nipr.ac.jp

#### Cooperative researcher/ institution in Japan

- K. Shibuya, M. Kanao / National Institute of Polar research, Research Organization of Information and System
- S. Tsuboi, T. Isse, Y. Tono / Institute for Research on Earth Evolution, JAMSTEC
- S. Tanaka, Faculty of Science, Tohoku University
- H. Murakami, H. Negishi, Y. Ito / National Research Institute for Earth Science and Disaster Prevention
  - T. Iwasaki, R. Kobayashi / Earthquake Research Institute, University of Tokyo
- M. Furumoto, Y. Hiramatsu, Y. Usui / Faculty of Science, Kanazawa University
- I. Nakanishi, K. Kuge / Faculty of Science, Kyoto University
- K. Ito, T. Shibutani / Research Center for Earthquake Prevention, Disaster Prevention Research Institute
- D. Zhao, A. Yamada / Geodynamics Research Center, Ehime University
- T. Matsushima / Faculty of Sciences, Kyushu University
- H. Miyamachi / Faculty of Sciences, Kagoshima University

#### Cooperative foreign researcher/ institution

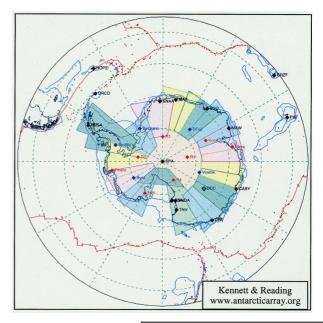
- B. Kennett, A. Reading / Australian National University
- F. Davey, S. Bannister / Institute of Geological and Nuclear Sciences, New Zealand
- M. Ritzwoller / University of Colorado at Boulder, USA
- S. Anandakrishnan, A. Nyblade / Pennsylvania State University, USA
- D. Wiens, J. Fisher / Washington University, USA
- R. Butler / The Incorporated Research Institutions for Seismology, USA
- X. Song / University of Illinois at Urbana-Champaign, USA
- C. Müller, M. Hoffmann/Alfred Wegener Institute for Polar and Marine Research, Germany
- J. Montagner, J. Leveque, G. Roult / Institut de Physique du Globe at Paris, France
- A. Morelli, S. Danesi / Institute National di Geofisica e Vulcanologia, Itary
- Y. Kim, Y. Jin / Korea Polar Research Institute

#### **Related International Research Project**

Existing seismic stations allows resolution of the structure beneath Antarctic continent at a horizontal scale of 1000 km, which is sufficient to detect fundamental differences in the lithosphere beneath East-West Antarctica, but not to clearly define the structure within each sector. In addition, seismicity around the Antarctic is limited by the sparse station distribution and the detection level for earthquakes remains inadequake for full eveluation

of tectonic activity. AntarcticArrays is an ambitious program to improve seismic instrumentation on and around the Antarctica. A science plan designed to improve the understanding of the Antarctic Plate with this Array Deployment is currently under development.

Discussions at the SCAR / ANTEC (Siena, Italy, 2001) and SEAP ('Structure and Evolution of the Antarctic Plate', Boulder, Colorado, 2003) workshops have led to the development of a strategy to radically improve our knowledge of the deep strucutre of the Antarctic plate and the degree of neotectonic actiity within it. The fourth International Polar Year (IPY-4; 2007-2008) may be a good target to initiate this AntarcticArray Deployment.



Description of the Program

Picture in color on the last pages

This AntarcticArray's strategy has several components, including 1) process-oriented experiments such as 3D-arrays at SPA; 2) evolving regional arrays; and 3) an enhanced permanent 'backbone network'. More detailed information is described at; http://www.antarcticarray.org/. A present vision for network and regional arrays follows.

<u>Backbone Network;</u> Existing broadband stations of the Federation of Digital Seismographic Network (FDSN) should be supplemented by stations operating year-round with Global Seismological Network (GSN) instrument specification. Technological advances in power supplies and real-time data transmission for remote stations, as well as significant logistical support, are required to implement such a network. Deployment of the backbone network would make a major contribution to Antarctic and global seismology, and would provide an essential framework for regional seismic arrays.

<u>Evolving Regional Array</u>; Deployments of portable broadband seismic stations with horizontal spacing of 200-300 km can delineate major tectonic boundaries beneath the vast ice-covered regions of the Antarctic continent. A strategy of attaining a sufficient density of stations (20-30 instruments) in symmetrically disposed sectors of the continent allows optimal ray path coverage across Antarctica and improves tomographic resolution. Two-three sectors could be deployed simultaneously for 1-2 seasons, then moved to adjacent sectors for the next deployment phase.

<u>Scientific targets</u>; The justification for an ambitious program to develop AntarcticArrays address both the unique aspects of seismology on Antarctica and general issues that would be common to global seismology; for example:

- lithospheric dynamics in an ice-covered environment;

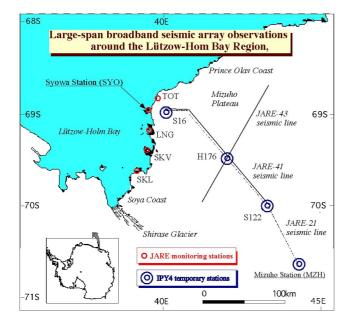
- how lithospheric processes drive and may be driven by global environmental change (sea

level, climate);

- the scale and nature of rifting as a process that has shaped the continent and dominated its evolution;
- the role of Antarctica as the keystone in the supercontinent formation and break-up throughout Earth's history;
- how the tectonic and thermal structure of the Antarctic lithosphere affect current ice sheet dynamics;
- age, growth, and evolution of the continent and processes that have shaped the lithosphere;
- the effect of improved seismic coverage on global models of the lithosphere, mantle, and core.

International Cooperation; It is clear that this deployment strategy can only be achieved through international cooperation. Nations with winter-over bases (existing or planned) and with logistical capabilities in a particular sector can participate in deployment of permanent stations in the 'backbone network' and / or of portable instruments in the evolving regional arrays.

JARE Contribution; It can be considered to make a cooperation & contribution to the AntarcticArray program in the area of Western Enderby Land – Eastern Dronning Maud Land at IPY-4 seasons. A northern part of this area, particular in the Mizuho Plateau, would most plausible with logistical capabilities to make a deployment of portable stations along the inland traverse routes on the continental ice-sheet. Several remarkable geophysical evidences to reveal the structure and evolution of this area have been achieved by the JARE's geoscientific activities in these few years. By carrying out the broadband seismic deployment on this Plateau, more detailed signature can be obtained concerning tectonics and structure from lithospehre to ascenosphere, together with heterogeneious characteristics of the deep interior of the Earth viewed from Polar region. Moreover, the broadband monitoring observations at several outcrops around the Lützow-Holm Bay area can also contribute to the AntarcticArrays, as stations in the marginal end of continent. In the situation when some deployments will be carried out on Enderby Land area by using air-bone platform from SPA, then we can make an effort to offer the ground support for the installation of seismic stations on ice sheet.



Picture in color on the last pages

# Shallow marine drilling project for high-resolution reconstruction of East Antarctic Ice and Southern Ocean history during the late Quaternary

#### Principal Investigator, Affiliation

Hideki Miura Research Organization of Information and System, National Institute of Polar Research

#### **Corresponding Post**

Hideki Miura Kaga 1-9-10, Itabashi-ku, Tokyo JAPAN Tel: +81-3-3962-8095 Fax: +81-3-3962-5741 E-mail: miura@nipr.ac.jp

#### Cooperative researcher/ institution in Japan

Takanobu Sawagaki, Hokkaido University

#### Cooperative foreign researcher/ institution

#### **Related International Research Project**

The objectives have synergies with other projects working on the Antarctic margin, such as Antarctic Neotectonics (ANTEC), Antarctic Ice Margin Evolution (ANTIME) and Antarctic Climate Evolution (ACE). The results from drill sites targeting the last million years will be of interest to ice coring projects in the interior, Dome Fuji ice coring project.

#### **Description of the Program**

The scientific goal of the proposed drilling in the Lutzow-Holm Bay region is to extract high-resolution multi-proxy records of environmental, glacial, biological and climatic change since the last interglacial and to investigate Antarctica's role in Quaternary to recent global environmental change. Drilling will all be accessible by ice surface mobilized drilling systems. It is proposed that a drill rig capable of drilling from sea ice platforms in water depths of up to 600 m and with penetration of up to 10 m below the sea floor will be developed to achieve the scientific objectives of the project. More than ten holes will be drilled per season depending on the water depth and depth of sediment core to be extracted. Since the last interglacial, the East Antarctic ice was much thicker and more extensive. The drill hole proposed will provide a record of these changes to the ice cover and consequent variations in the extent of the sea ice and its effect on ocean circulation since the last interglacial. Coring will be possible to resolve records for East Antarctic Ice and glacier retreat history, sea-ice dynamics and fluctuations in the Lutzow-Holm Bay. Proxy records of sea-ice variability and deep water production from sediment flux/diatom productivity and geochemical markers should elucidate the modulation of the Antarctic Sea super cooling of water masses and sea-ice induced brine production for the oceanic conveyor. The relationship between the Lutzow-Holm Bay record and the coastal climate record from the adjacent area along with the more distant records from Dome Fuji ice cores will improve understanding of high-resolution responses to climate in this part of the

Antarctic. This study will also address the following fundamental questions that surround Antarctica's influence on global climate: (a) What is the frequency and timing of ice sheet and/or sea ice behaviour since the last interglacial?, (b) What was the pattern of East Antarctic ice sheet behaviour when global sea-levels were fluctuated?, (c) What is the role of East Antarctic ice sheet on climate change through the production of bottom water, albedo effects, and ocean-atmosphere heat exchange?, (d) What was the interplay between the Antarctic and Northern Hemisphere cryospheres with respect to temperature, bottom water circulation, CO2 concentration in atmosphere through the biogenic productivity, and sea-level?

## Gondwana evolution and dispersal: a perspective from Antarcitca

#### Principal Investigator, Affiliation

Yoichi MOTOYOSHI National Institute of Polar Research

#### **Corresponding Post**

Yoichi MOTOYOSHI and Tomokazu HOKADA National Institute of Polar Research 9-10, Kaga-1, Itabashi, Tokyo 173-8515 Phone: +81-3-3962-4871, 4789 Fax: +81-3-3962-5741 motoyoshi@nipr.ac.jp, hokada@nipr.ac.jp

#### Cooperative researcher/ institution in Japan

M. Arima, M.Ishikawa (Yokohama National Univ.)

- Y. Hliroi (Chiba Univ.)
- T. Toyoshima, T. Shimura (Niigata Univ.)
- Y. Osanai, T. Ikeda, T. Miyamoto (Kyushu Univ.)
- T. Kawasaki (Ehime Univ.)
- H. Ishizuka, M. Santosh, Y. Yoshimura (Kochi Univ.)
- M. Owada (Yamaguchi Univ.)
- K. Shiraishi, Y. Motoyoshi, T. Hokada (NIPR)

#### Cooperative foreign researcher/ institution

Australia: G. Clarke (Univ .Sydney), D.J. Ellis, M.C. Fanning (Aust. Natl. Univ.)
Germany: J. Jacobs (Univ. Bremen)
India: S. Dasgupta (Jadavpur Univ.)
Russia: Mikhalski?
South Africa: G.H. Grantham (Geocouncil), H.E. Frimmel (Univ. Cape Town)
Sri Lanka: B. Prame (Geol. Survey), W. Kehelpannala (Inst. Fundamental Studies)
UK: S.L. Harley, N.M. Kelly (Univ. Edinburgh)
USA: E.S. Grew (Univ. Maine)

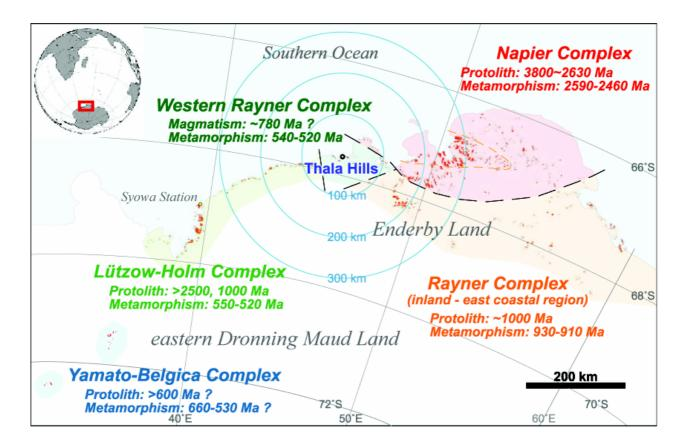
#### **Related International Research Project**

**GigaGAP** (<u>G</u>eoscientific <u>Insights of Greater Antarctica</u> in the area from <u>G</u>amburtsev Mountains, <u>Amery Ice Shelf to Prydz Bay</u>) which is proposed by Australia and Germany is very close to the present proposal in viewpoint of understanding of the Earth on a global scale. It aims a transect from the centre of the Antarctic continent, from the Gamburtsev Mountains towards Prydz Bay. Although the present proposal put the emphasis on the crustal evolution of the Precambrian to Phanerozoic Earth, both programs reveal the geologic history of a major part of the East Antarctic continent.

**WEGAS/SEAL** (West and East Gondwana its Amalgamation and Separation/ Structure and Evolution of the East Antarctica) is an Airborne Geophysical Survey in East Antarctica by Germany–Japan collaboration during 2005-07 season. The data obtained through WEGAS/SEAL program is very useful to promote the present IPY-4 program.

#### **Description of the Program**

This program aims to reveal the dynamic history of the Earth from the age of the initial crustal formation to the time of the Gondwana dispersal. The East Antarctica where we can observe the long history for 3800 million years is the best field to predict the future of the Earth. The main part of this program is the geological field work using the helicopters because the outcrops on the Antarctica are scattering in the large area and they are difficult to access by means of land transport.



Picture in color on the last pages

### Studies on Antarctic Ocean and Global Environment

#### Principal Investigator, Affiliation

Mitsuo Fukuchi National Institute of Polar Research, Tokyo

#### **Corresponding Post**

Tsuneo Odate National Institute of Polar Research, Tokyo 1-9-10, Kaga, Itabashi-ku, Tokyo 173-8515, Japan Tel: +81-3-3962-4363, Fax: +81-3962-5743 E-mail: odate@nipr.ac.jp

#### Cooperative researcher/ institution in Japan

Masaaki Wakatsuchi, Institute of Low Temperature, Hokkaido University Hideki Nagashima, Tokyo University of Marine Science and Technology Takashi Ishimaru, Tokyo University of Marine Science and Technology Ken Furuya, The University of Tokyo Yutaka Michida, Ocean Research Institute, The University of Tokyo Takatoshi Takizawa, JAMSTEC Mikio Naganobu, National Research Institure of Far Seas Fisheries Satoru Taguchi, Soka University Masao Ishii, Meteorology Research Institute Atsushi Tanimura, Mie University Tsuneo Odate, National Institute of Polar Research, Tokyo Syuki Ushio, National Institute of Polar Research, Tokyo Gen Hashida, National Institute of Polar Research, Tokyo Toru Hirawake, National Institute of Polar Research, Tokyo

#### Cooperative foreign researcher/ institution

Harvey Marchant, Australian Antarctic Division, Australia Graham Hosie, Australian Antarctic Division, Australia So Kawaguchi, Australian Antarctic Division, Australia John Church, CSIRO, Australia Steve Rintoul, CSIRO, Australia Brian Brifith, CSIRO, Australia Tom Trull, Antarctic CRC, University of Tasmania, Australia

#### **Related International Research Project**

iAnZone (International Antarctic Zone program) Clivar·CliC (CLImate VARiability and predictability·Climate and Cryosphere) ANTEC ANTIME ACE SOLAS (Surface Ocean Lower Atmosphere Study CircAntCoML (Circum-Antarctic Census of Marine Life)- CoML (Census of Marine Life)

#### **Description of the Program**

Japanese Antarctic Research Expedition (JARE) has been studying intensively on glaciology, atmosphere science, oceanography and sea ice, biology at Syowa Station on shore as well around Syowa Station including the inland area of the Antarctic Continent. However, the ice-covered sea area off Syowa Station and the seasonal sea ice zone in further north have not been investigated yet. In order to understand fully the history of Gondowana break up and paleoenvironment of the Antarctic continent and the Antarctic Ocean, the intensive investigation by the multi-ship operation in these sea area and zone is very important and essential. The present

program proposes to operate an icebreaker and ice-strengthened ship, which are equipped with necessary instruments and observation platform, prepared and arranged by multi-disciplinary research groups as follows;

1. Sea ice production and dense water formation/transport in the Indian sector of the Southern Ocean (PI: Masaaki Wakatsuchi)

2. Gondowana breakup history and paleoenvironment in the Southern Indian Ocean (PI: Yoshifumi Nogi)

3. Shallow marine drilling for high-resolution reconstruction of East Antarctic Ice and Southern Ocean history during the late Quaternary (PI: Hideki Miura)

4. Process study of marine production in the seasonal sea ice zone of the Antarctic Ocean (PI: Tsuneo Odate)

5. Circum-Antarctic Census of Marine Life, in particular to clarify structure and function of meso-pelagic system of the Antarctic Ocean (PI: Mitsuo Fukuchi)

## Development of Automatic Research Station Net over the Antarctic Continent

#### Principal Investigator, Affiliation

Prof. Okitsugu Watanabe National Institute of Polar Research

#### **Corresponding Post**

Dr. Hajime Ito National Institute of Polar Research Kaga 1-9-10, 173-8515 Itabashi, Tokyo, Japan Phone: +81-3-3962-5690 Fax: +81-3-3962-5719 hajime@pmg.nipr.ac.jp

#### Cooperative researcher/ institution in Japan

Many institutions and individuals

#### Cooperative foreign researcher/ institution

Many institutions and individuals

#### **Related International Research Project**

To be established, e.g. WG in COMNAP

#### **Description of the Program**

Research Stations have been established in the Antarctica since the time of IGY, and the number of the station becomes greater ever since. The active observation at these stations is bringing us new knowledge about the Antarctica. However, most of the Antarctic Stations are located along the coast, and only few stations are found inland: South Pole Station, Vostok Station, Dome Fuji Station, Dome Concord Station, Heinz-Kohnen Station. Further more, some of the inland stations are summer station, as the logistic requirement for year round operation would be huge and be almost unrealistic.

Considering that the Antarctic is a key component in various global systems, NIPR proposes to establish a research station net, which covers the entire continent in the occasion of IPY-4. The inland stations would be unmanned both for logistic and safety reasons, and should be operated automatically throughout the year. The automatic operation must be possible with the techniques of today, to be precise that of 2007.

The automatic observation equipments, the power supply and the data transmit system have to be developed for inland stations. The researchers in NIPR and other institutions have already started to work on the development of the three components.

The entire concept of the station net must be supported and operated internationally, but Japan will start with a pilot study at a single inland station, perhaps at the location of Dome Fuji, where the unmanned operation of an inland station is to be tested.

### Systematic Airborne Observation over the Antarctic

#### Principal Investigator, Affiliation

Okitsugu Watanabe National Institute of Polar Research

#### **Corresponding Post**

Hajime Ito National Institute of polar Research Kaga 1-9-10, Itabashi, 173-8515 Tokyo, JAPAN Phone: +81-3-3962-5690, fax +81-3-3962-5701 e-mail : hajime@pmg.nipr.ac.jp

#### Cooperative researcher/ institution in Japan

#### Cooperative foreign researcher/ institution

#### **Related International Research Project**

German Airborne Observation Plan DROMLAN

#### **Description of the Program**

The airborne observation covers greater extent in comparison to the surface observation, and gains more detailed information than the satellite observation. The method is especially useful in areas with little number of surface stations as the Antarctica.

The airborne observation has been made in the Arctic to some extent to the present, but the Antarctic airborne observation was started only recently and a fraction of the continent has been observed by the method.

It is proposed to plan a systematic airborne observation net over the continent during the IPY years.

Japan would take care of the area facing to Syowa Station. A temporary air strip is to be constructed on the ice, and the airplane is brought down from Japan either via Novozalevskaya or direct. The machine of a class, Gulf Streem II, is in consideration. The flight along an observation line of ca. 4000km length is planned in a year, and the operation is repeated in the next year(s).

Assuming other countries plan a similar operation over other parts of the continent, the entire Antarctic is covered by the airborne observation lines by the end of IPY-4.

### Investigation of the role of the arctic middle and upper atmosphere in global environmental change

#### Principal Investigator, Affiliation

Hiroshi Fukunishi Graduate School of Science, Tohoku University

#### **Corresponding Post**

Isao Murata, Yukihiro Takahashi, Hitoshi Fujiwara Graduate School of Science, Tohoku University Aramaki-Aoba, Aoba-ku, Sendai, 980-8578, Japan tel. +81-22-217-6734 fax. +81-22-217-5775 e-mail: murata@pat.geophys.tohoku.ac.jp yukihiro@pat.geophys.tohoku.ac.jp fujiwara@pat.geophys.tohoku.ac.jp fuku@pat.geophys.tohoku.ac.jp

#### Cooperative researcher/ institution in Japan

Minoru Kubota / National Institute of Information and Communications Technology

#### Cooperative foreign researcher/ institution

Shun-ichi Akasofu / International Arctic Research Center, University of Alaska, Fairbanks, U.S.A.

Vladimir Koshelev / Institute of Solar-Terrestrial Physics, Russia

#### **Related International Research Project**

'Japan Arctic Monitoring and Process study (JAMP)'

Effects of global climate change are expected to be enhanced in the polar region, particularly the arctic region. The arctic research community in Japan organized a consortium of universities and institutes and is planning a new project named JAMP. This project covers three subjects:

- 1) Investigation of the climate system in the arctic and circumpolar region
- 2) Prediction of future climate change
- 3) Controlling of human-induced global warming

This study is one of the JAMP subprojects and to investigate the role of the arctic middle and upper atmosphere in global environmental change.

#### **Description of the Program**

The arctic region plays an important role in the global climate system because the global warming is amplified in this region through the complex feedback system among the atmosphere, land, and ocean. The purpose of this study is to investigate the role of the arctic middle and upper atmosphere in global environmental change and contribute to further understanding of the global climate system. The following 4 subprojects are planned:

1) Measurements of trace species in the arctic region with a Fourier transform spectrometer

The infrared Fourier transform spectrometer (FTIR) has advantages in simultaneously measuring trace species and getting information on their height profiles. There are many stations operating FTIR for the Network for the Detection of Stratospheric Change (NDSC) in Europe and U. S. A. However, there is no FTIR station in Siberia. Siberia is a unique region because it is located inside or outside the polar vortex depending on the movement of the polar vortex. Forest fires in Siberia emit a large amount of carbon dioxide in recent years and wetlands emit a large amount of methane. We are planning to carry out FTIR measurements at Irkutsk, Siberia to investigate chemical ozone depletion in the arctic region and to estimate the emission of greenhouse gases and the trace species emitted from forest fires.

2) Studies of thermospheric/ionospheric variations using Radar Network data in the arctic region

Since recent radar networks are significantly advanced, these networks provide us useful information on temporal and spatial variations of various phenomena occurring in the polar region of both hemispheres. In particular, the Super Dual Auroral Radar Network (SuperDARN), which is the HF radar network, is a powerful tool for understanding two-dimensional structures of the magnetosphere and ionosphere. The European incoherent scatter radar (EISCAT) also provides ionospheric data and neutral wind field in the lower thermosphere which is derived from the data. Using these radar data, we can investigate energy input originated from the solar wind and the energy transfer processes. Recently, there is observational evidence that global warming due to increasing greenhouse gases makes the thermosphere/ionosphere cool. We will be able to contribute to this problem using thermospheric/ionospheric data sets in the arctic region.

3) Studies of the magnetospheric and ionospheric variations using auroral imaging data

We have investigated the quasi-corotating aurora (QCA) by analyzing auroral image data collected by all-sky imagers which are located at Poker Flat, Alaska and operated by National Institute of Information and Communication Technology, Japan. The characteristics of QCA have been investigated from the statistical analysis and simultaneous satellite observations. We have also successfully developed a new method for remote-sensing of magnetospheric dynamics from the motion of QCA. Using this method, we will investigate the coupling process between the solar wind, magnetosphere, and ionosphere. In order to discuss relationships between geomagnetic activities, variations of the middle and upper atmosphere, and the global electric current circuit (coupling between the lower and upper atmosphere through the electrodynamical processes), studies of the magnetospheric and ionospheric variations with QCA will become important.

#### 4) Measurements of sprites in Scandinavia

Lightning-induced emissions such as sprites and elves may play an important role for the global electric circuit between the surface and the ionosphere. We have observed sprites in U. S. A. and Japan, and also started observations at Kiruna, Sweden. The purpose of this study is to investigate activities of sprites in the arctic region and their mechanisms related to the global climate system with optical and electro-magnetic measurements at Kiruna, ELF measurements at Syowa, Kiruna, and Onagawa, and optical measurements with the ROCSAT-2/ISUAL instrument which was developed by a collaboration of the Republic of China, U. S. A., and Japan.

# Synergetic observations of dynamics-chemistry-electrodynamics in the arctic middle and upper atmosphere over Alaska

#### **Principal Investigator, Affiliation**

Yasuhiro Murayama National Institute of Information and Communications Technology

#### **Corresponding Post**

Yasuhiro Murayama

National Institute of Information and Communications Technology, 4-2-1 Nukui-kita, Koganei, Tokyo 184-8795, Japan, Tel: +81-423-27-6685, Fax: +81-423-27-6678, e-mail: murayama@nict.go.jp

#### Cooperative researcher/ institution in Japan

Mamoru Ishii, Minoru Kubota, Kazuyo Sakanoi, Seiji Kawamura, Satoshi Ochiai, Kohei Mizutani, Yasuko Kasai, Miho Yamamori, Yoshimasa Tanaka (NICT), Hiroshi Fukunishi, Isao Murata (Tohoku Univ.), Masaki Tsutsumi, Takehiko Aso (NIPR), Takuya Kawahara, Akio Nomura (Shinshu Univ.)

#### Cooperative foreign researcher/ institution

Roger Smith, Richard Collins, Hans Stenbaek-Nielsen, Dirk Lummerzheim, Brenton Watkins, Shin-ichiro Oyama (GI/UAF, USA), Mark Conde (Latrobe Univ., Australia), Frank Murcray (Denver Univ., USA), Nicholas Jones (Univ. of Wollongong, Australia), Iain Reid, Robert Vincent (Univ. of Adelaide, Australia), Werner Singer (Institute for Atmospheric Physics, Germany), Dennis Riggin (Colorado Research Associates, USA), Yuri Portnyagin (Institute of Experimental Meteorology, Russia)

(NB: NICT=National Institute of Information and Communications Technology, Japan; GI/UAF=Geophysical Institute, University of Alaska Fairbanks)

#### **Related International Research Project**

Theme-3 Atmospheric Coupling Processes, CAWSES (Climate and Weather in the Sun-Earth System) (proposed and promoted by Committee on Space Research)

#### **Description of the Program**

In the last decade a synergetic observing system centered in Poker Flat Research Range, Alaska, has been developed to investigate dynamics-chemistry-electrodynamics in the arctic middle and upper atmosphere in the Alaskan sector (Figure 1). The observing system includes experiments of atmospheric dynamics (Rayleigh and Na lidars, Fabry-Perot interferometers, monochromatic CCD imagers, MF radar), atmospheric chemistry/aerosol (FTIR, millimeter-wave radiometer, multi-wavelength lidar), and auroral particle precipitations and electrodynamics (imaging riometer, SuperDARN HF radars). Targets of this study include; auroral precipitation/energy distribution and effects to the atmosphere, auroral impacts to the middle atmosphere ozone and further to middle atmosphere temperature, variation of the polar vortex and atmospheric waves, variation of

the mesospheric circulation and relation to the stratosphere and troposphere. One of this study's focuses are the atmospheric processes in context of the Sun-Earth system, especially effects of solar variation to the polar atmosphere processes.

For effective use and distribution of data observed in Alaska, we also developed the System for Alaska Middle Atmosphere Observation Data Network (SALMON) using a high-speed computer network in cooperation with Geophysical Institute and Arctic Region Supercomputing Center of University of Alaska Fairbanks, and international network experiments (APAN, TransPAC, etc) (Figure 2).

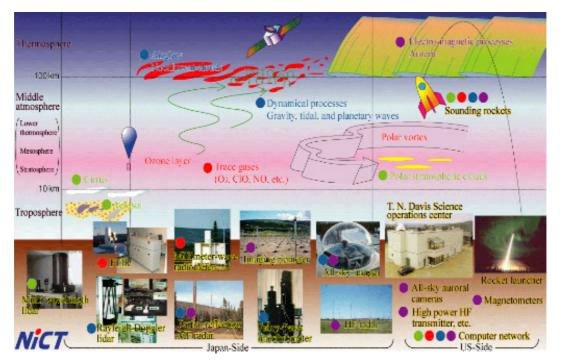


Figure 1. Observation instruments for our project and their targets.

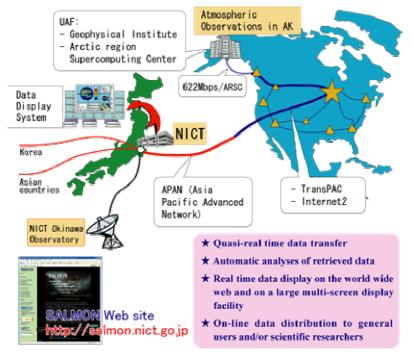


Figure 2. International high-speed computer links for the data network system SALMON.

Picture in color on the last pages

## Development of the Polar Observing Airship "Vortex Chaser" as an Application of the Stratospheric Platform

#### Principal Investigator, Affiliation

Hiroshi L. Tanaka Division of Geoenvironmental Sciences, University of Tsukuba

#### **Corresponding Post**

#### Cooperative researcher/ institution in Japan

Yasushi Watarai / University of Tsukuaba Hiroshi Fukunishi / Tohoku University Yutaka Matsumi / Nagoya University Hideaki Nakajima / National Institute for Environmental Studies Yasuhiro. Murayama / National Institute of Information and Communication Technology

#### Cooperative foreign researcher/ institution

Syun-Ichi Akasofu / Universiyt of Alaska, USA John Walsh / University of Alaska, USA Glenn E. Shaw / University of Alaska, USA

#### **Related International Research Project**

Internal Arctic Recearch Center, Climate of Arctic: Modeling and Processes (CAMP), Japanese Arctic Monitoring and Process Study (JAMP)

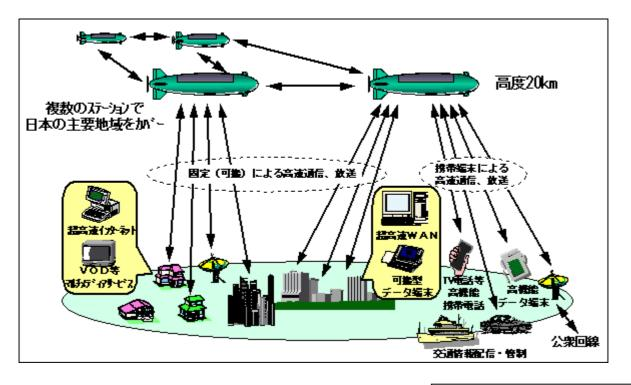
#### **Description of the Program**

Observational studies, analysis, and understanding of atmospheric and surface processed in the Arctic are the key problem for the development of the state-of-the-art climate system model. To advance the comprehensive observational system, a new project representing the 21 century will be desired with the target year of International Polar Year (IPY). Arctic observations have been based on a few number of meteorological stations along the coast of the Arctic Ocean, floating buoys, and polar orbiting satellites. Those data are assimilated in to an atmosphere-ocean-ice coupled model to estimate the geographical distributions of the meteorological elements. However, the observational system was not sufficient, especially at the upper troposphere, by a lack of appropriate monitoring system.

The proposed project is to apply the advanced modern technique of the balloon airship of Stratospheric Platform and Balloon Robot for the continuous monitoring of the Arctic in parallel with satellite or airplane observation. In the upper troposphere to the stratosphere, a pronounce polar vortex reside almost all time with a maximum wind speed of 100 m/s along the polar jet stream. Nevertheless, the center of the polar vortex is moderately calm with a lot of sunshine due to the gentle descending motion. Using this environment, we put a huge balloon airship with wide solar panels into the center of the polar vortex. The electric power is stored in the airborne fuel battery which provide sufficient power to chase the core

of the polar vortex. Under the midnight sun from March to September, the balloon airship is supplied by plenty of solar energy, keep chasing the center of polar vortex, and providing important observations over the wade area of the Arctic environment.

Since the balloon airship keeps chasing the polar vortex, we may call it "Vortex Chaser". Coupled with an accurate numerical weather prediction model data, the Vortex Chaser can move any location in the Arctic, can avoid violent weather, and can accomplish safe landing at the control sites on the land, with possible repeated flights. The proposed project of the Vortex Chaser would be the state-of-the-art monitoring system in the 21 Century over the Arctic, which should be a suitable core dream project of the IPY.



Picture in color on the last pages

## Study on the past variation of Eurasian Glaciated Regions and Future Monitoring

#### Principal Investigator, Affiliation

Tetsuo Ohata Institute of Low Temperature Science, Hokkaido University, Sapporo, Japan and Institute of Observational Research for Global Change, JAMSTEC, Yokohama, Japan

#### **Corresponding Post**

(Same) ohata@pop.lowtem.hokudai.ac.jp

#### Cooperative researcher/ institution in Japan

Shuhei Takahashi (Kitami Institute of Technology) Koji Fujita (Nagoya Univesrity) Tsutomu Kadota (IORGC, JAMSTEC) Yoshiyuki Fujii (National Institute of Polar Research) Masayoshi Nakawo (Research Institute for Humanity and Nature)

#### Cooperative foreign researcher/ institution

(Not determined)

**Related International Research Project** 

WCRP/CliC

#### **Description of the Program**

Glaciers are produch of Climate, and they respond straightforward to climate change, although there are time lags. Therefore, they are considered important as indicators of climate change. Although the most og the glaciers are retreating under the global warming, there are variation differences among regions, and the process related to it and the type of climate element affecting in each regions are still not clear. Futhermore, the reported fact that high altitude stations show larger warming than lower stations, should have strong impact to the variations, so better monitoring network should be established. If we can collect better cryosphere data, we will be able to obtain better vision of the climate change in the mountains.

The present study will be focusing on Eurasian glacier regions, and the followings will be the objectives

(1) Collect and archive data on glacier variation for the past 100 years, and test the simulation of glaciers using atmospheric data.

(2) Archive the present conditions of the glaciers in various regions.

(3) Construct observation network of the glaciers and meteorology/hydrology of glaciated regions for the purpose of future monitoring.

The study period will be 2006-2010, and following research work will be implemented.

(1) Make measurements on glaciers where there are past records and studies, and depict

the changes.

(2) In relation to GLIMS and other glacier archiving projects, satellite based glacier inventory will be made.

(3) Applying glacier model and using objective-analysis data (such as ERA40), glacier variation will be simulated and compared, for glaciated area where there are good data accumulation.

(4) According to the above analysis, optimum network of glacier monitoring will be discussed, registered glacier/ glaciated regions will be determined, and the glacier measurement/meteorology/hydrology network will be established and prepared.

### Environment change in the Arctic Regions and Water Cycle

#### Principal Investigator, Affiliation

Tetsuo Ohata Institute of Low Temperature Science, Hokkaido University, Sapporo, Japan and Institute of Observational Research for Global Change, JAMSTEC, Yokohama, Japan

#### **Corresponding Post**

(Same) ohata@pop.lowtem.hokudai.ac.jp

#### Cooperative researcher/ institution in Japan

Shuhei Takahashi (Kitami Institute of Technology) Enomoto Hiroyuki (Kitami Institute of Technology) Teruo Aoki (Meteorological Research Institute, JMA) Takashi, Yamanouchi (National Institute of Polar Research) Yuji Kodama (Institute of Low Temperature Science, Hokkaido University, Sapporo, Japan) Takeshi Ohta (Nagoya University)

#### Cooperative foreign researcher/ institution

(Not determined)

#### **Related International Research Project**

WCRP/CliC

#### **Description of the Program**

Arctic Regions show quite unique surface water/heat exchange system and circulation pattern, and interactions are occurring due to the unique continent/ocean distributions and various land surface conditions such as frozen ground/snow cover/vegetation on the continents. Water cycle is one important component of climate system there, but there are ambiguity/errors on the components such as precipitation, runoff amount and subsurface ice due to poor measurements and lack of stations. The present study hopes to fill this gap by, conducting an intensive observation during the IPY 2007-2008, and obtain more clear vision of the water cycle in the Arctic Regions. The following three are the objectives.

- (1) Obtain more high quantitative understanding of the water cycle of the Arctic Regions.
- (2) Better understand the continent-ocean interaction.
- (3) Construct better observation network for the water cycle preparing for the coming global warming expected.
- In order to fulfill the objectives followings will be implemented.
- (1) Intensify observation of radio-sonde, surface meteorology/hydrology, precipitation in the northern Eurasia region to Arctic Sea for two years during the period of 2007-2009.
- (2) Based on the above measurements, Objective analysis data will be derived from GCM models, and they will be analysed for various researches.
- (3) meteorological/hydrological measurements including the basins of non-gauged rivers.

### Glaciological investigation in McCall Glacier, Alaska

Principal Investigator, Affiliation Shuhei TAKAHASHI Kitami Institute of Technology

#### **Corresponding Post**

Shuhei TAKAHASHI Kitami Institute of Technology Koencho 165, Kitami 090-8507 Japan e-mail: shuhei@mail.kitami-it.ac.jp

## Fig. 1 McCall Glacier in Brooks Range, Alaska Picture in color on the last pages

## Cooperative researcher/ institution in Japan

Yoshiyuki Fujii, Makoto Igarashi/ National Institute of Polar Research Shuhei Takahashi, Kengo Sato / Kitami Institute of Technology Kazuhide Satow / Nagaoka Institute of Technology Takahiro Segawa, Jun Uetake / Tokyo Institute of Technology

#### Cooperative foreign researcher/ institution

Matt Nolan / Univerity of Alaska, Fairbanks Shunichi Akasofu / Univerity of Alaska, Fairbanks

#### **Related International Research Project**

None

#### **Description of the Program**

[Period]2003-2006

[Area] McCall Glacier, Brooks Range, Alaska, USA

[Purposes]

- 1) Short period of climatic change in the arctic area by ice core analysis.
- 2) Formation mechanism of internal ice layers.
- 2) Glaciological and biological survey of an arctic glacier.
- 3) Analysis of environmental change by human activities in the arctic region.
- 4) Investigations of biological activities on a glacier surface.

#### [Activities]

- 1) Ice core sampling from the surface to glacier bottom in accumulation area of McCall glacier.
- 2) Shallow ice-core observation for the formation mechanism of internal accumulation layers.
- 3) Ice core analysis of isotopes, major and minor chemical contents, pollen, micro-particles and so on.
- 4) Observation of surface mass balance by a snow stake and a digital-image recorder.
- 5) Meteorological observation on an accumulation area.

## Glaciological investigation in Suntal Khayata Range, East Siberia, for International Polar Year

#### Principal Investigator, Affiliation Shuhei TAKAHASHI Kitami Institute of Technology

#### **Corresponding Post**

Shuhei TAKAHASHI Kitami Institute of Technology Koencho 165, Kitami 090-8507 Japan e-mail: shuhei@mail.kitami-it.ac.jp

#### Cooperative researcher/ institution in Japan

Shuhei Takahashi, Hiroyuki Enomoto, Takao Kameda/ Kitami Institute of Technology Kunio Shirasawa, Takayuki Shiraiwa / Institute of Low Temperature Science, Hokkaido University Akira Fukuda / Shizuoka University Konosuke Sugiura/ Earth Observation Center, JAMSTEC

## Cooperative foreign researcher/ institution

北極海 インディギルカ川 ロリマ川 レナ川 オイミヤコン ナ川 ヤクーック〇 夕山區 アルダン川 オレクマ川 マガダン 力半息 シル 10 les 2オハ オホーツク海 ++ アムール川 八 ソンホワ川 キンの調 紋別 ウラジオストック 太平洋 日本海



Picture in color on the last pages

Yuriy KONONOV, Maria D. ANANICHEVA / Geographical Institute, Russian Academy

#### **Related International Research Project**

CliC (Climate and Cryosphere) Project

#### **Description of the Program**

In IGY Period, around 1957, extensive glaciological studies were made in Suntar-Khayata Range. In this area the following items will be investigated from 2004 to 2007.

1) Glaciological and meteorological observations of No. 31 Glacier in Suntar-Khayata Range.

2) Mass balance of glaciers in Suntar-Khayata Range.

3) Meteorological observations in Oimiyakon area, where is called "Pole of cold in the world".

4) Acquisition of meteorological data and sea-ice data around northern Okhotsuk Sea area, Magadan or Okhotsuk, for comparison of climatic change in the arctic area and sea-ice change in Okhotsuk Sea.



Fig.2 No.31 Glacier in Suntar-Khayata Range

Picture in color on the last pages

## Spreading pathways of Pacific- and Atlantic-origin waters, and their impact on the ice cover in the western Arctic Ocean

#### **Principal Investigator, Affiliation**

Takatoshi Takizawa Institute of Observational Research for Global Change/JAMSTEC

#### **Corresponding Post**

Takatoshi Takizawa Institute of Observational Research for Global Change, JAMSTEC, 2-15 Natsushima, Yokosuka 237-0061, JAPAN Tel: 81-46-867-9450 Fax: 81-46-867-9455 E-mail: takizawat@jamstec.go.jp

#### Cooperative researcher/ institution in Japan

Cooperative foreign researcher/ institution

#### **Related International Research Project**

#### **Description of the Program**

In the western Arctic, the anomalous retreat of summer ice-edge and the large open water have been observed in the Canada Basin since1997. This anomalous event has been argued in connection with the property and pathway of summer Bering water that inflows through the Bering Strait. Since summer Bering water distributes between the surface mixed layer and the cold halocline, its role as oceanic hear source for the heat budget at the ocean-ice interface is much larger than that of underlying Atlantic water below the cold halocline. A careful analysis of composite T, S structure from a variety sources indicates that summer Bering water changes its major pathway associated with change in Arctic Oscillation (AO) index (Steele et al., 2004).

In 1990's, several modern basin-wide hydrographic sections have built up accumulations of observational data. Up to now, however, hydrographic observations are sparse and necessarily covered space and time inhomogeneously, so that we have to put many pieces of fragmental observations into a jigsaw puzzle to understand the mean state of Arctic Ocean.

Within the Arctic Ocean, it is the ice climate or ice-driven climate. The physical setting will likely be impacted most and first by the change of ice condition, and vice versa. The primary objective of this study is to understand the relationships between the physical environment (oceanic structure and circulation etc.) and the ice conditions. This project focuses the properties and distributions of the substantial water masses such as Pacific-

and Atlantic-origin waters, river-input and ice melt water, in the western Arctic where the retreat of summer ice edge has been remarkable for last several years. The halocline structure is a major issue to be studied as well.

Questions of this study include:

- What is the nature and extent of Atlantic-origin waters entering the Canada Basin via the Chukchi Borderlands and Northwind Ridge?
- What is the pathway Pacific-origin waters entering the Canada Basin via the Bering Strait, and what is its influence on ice cover ?
- What is the spatial and temporal variability of heat and salt in the upper 300m of the Canada Basin?
- What are the annual and interannual signals in the seasonal ice cycle and freshwater inventories of the interior basin?

To ensure this end, we are planning the multi-ship hydrographic observations in the western Arctic Ocean.

Molecular biological evaluation of climate warming effects on activity of the moss ecosystem and moss habitat microbes in Arctic regions

#### **Principal Investigator, Affiliation**

Hidetoshi Okuyama Graduate School of Environmental Earth Science, Hokkaido University

#### **Corresponding Post**

Hidetoshi Okuyama Graduate School of Environmental Earth Science, Hokkaido University, Sapporo 060-081, Japan. Phone: +81-11-706-4523; Fax: +81-11-706-2347; e-mail: hoku@ees.hokudai.ac.jp

#### Cooperative researcher/ institution in Japan

Dr. Motoaki Tojo (Osaka Prefecture University) Dr. Tamotsu Hoshino (NEDO)

#### Cooperative foreign researcher/ institution

Dr. Oleg Borisovich Tkachenko (Botanical Garden, Russian Science Academy) Dr. Michael S. Ignatov (Botanical Garden, Russian Science Academy)

#### **Related International Research Project**

**Title**: Climate warming effects on moss pathogenic soil borne pathogens (Principal investigator, Motoaki Tojo (JSPS Grants-in-Aid for Scientific Research, no. 15510028, 2003-2006)

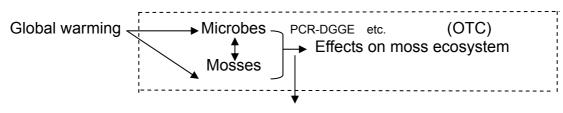
**Abstract**: Mosses play an important role as primary producer in polar regions. Many dying moss colonies were found in the moss carpets of *Sanionia uncinata* in Svalbard. In our previous results it was suggested that some soil borne plant pathogens were involved in dying of the moss. Climate warming may enhance their activity and lead to dying of moss on Svalbard. Purpose of this study is to clarify effects of climate warming on activity of the soil borne plant pathogens in the moss on Svalbard. The fungal diversity and disease development will be evaluated in every summer from 2003 to 2006 under open top chamber conditions in the field.

#### **Description of the Program**

The global warming caused by elevated atmospheric  $CO_2$  has potential effects on terrestrial ecosystems. However, little is known how it affects the moss ecosystems and the microbe-soil-moss root system in the polar regions, where mosses and microbes play an important role as primary producer and degrader, respectively. Increased atmospheric concentration of  $CO_2$  will alter in advance the activity and diversity of mosses, fungi, and bacteria in the moss carpet, and resultantly the structure and function of the moss-soil-microbe system of the polar regions, because it is considered that the global warming has more significant effects on high-latitude regions of the

northern hemisphere than on other places.

The aim of this research program is to evaluate the effect of global warming on microbial activity and diversity in the moss ecosystem by molecular biological techniques. In the field experiments at the Arctic regions such as Greenland, Svalbard, and northern Russia open-top-chambers (OTP) are set on the moss carpets. Every summer from 2005 to 2010 mosses and soils are sampled. Mosses are examined for their biomass and species composition. Disease development of mosses by soil pathogens is also evaluated. Soils and moss roots are subjected to DNA extraction and then polymorphism of microbial rDNA genes is analyzed by the molecular techniques such as PCR-DGGE (polymerase chain reaction-denaturant concentration gradient gel electrophoresis).



Evaluation of global warming

## <u>Complete Assessment of Carbon Allocation by Ground</u> <u>Ranging and Echoing for Arctic/Boreal Regions</u>

#### Principal Investigator, Affiliation

Tatsuo Sweda Faculty of Agriculture, Ehime University (sweda@agr.ehime-u.ac.jp)

#### Corresponding Post

Tatsuo Sweda Faculty of Agriculture, Ehime University sweda@agr.ehime-u.ac.jp

#### Cooperative researcher/ institution in Japan

Takehisa Oikawa, Institute of Biological Sciences, University of Tsukuba (toecolog@sakura.cc.tsukuba.ac.jp) Masahiro Amano, School of Human Sciences, Waseda University (amano@waseda.jp)

#### Cooperative foreign researcher/ institution

David Price, Northern Forestry Research Centre, Canadian Forestry Service (DPrice @NRCan.gc.ca)

Vladimir Sokolov, Sukachev Institute of Forest and International Forestry Institute (alma\_sok@hotmail.com)

#### **Related International Research Project**

#### **Description of the Program**

CACA GRANDE is a multinational campaign to assess complete carbon budget of the Arctic/Boreal terrestrial ecosystems using airborne laser altimetry (ALA) and ground penetrating radar (GPR). With immediate target on arctic-boreal North America to be eventually expanded to Scandinavia, Siberia and Russian Arctic, the project aims 1) to resolve the issues of missing carbon, 2) to answer the needs for quantifying terrestrial carbon flux in accordance with the Kyoto Protocol, and 3) to institutionalize a long-term monitoring of carbon flux in the Arctic/Boreal regions, where the warming due to increasing anthropogenic greenhouse gasses is expected most conspicuous, and as a result, significant bio- and cryo-spheric changes are expected.

## Response of Arctic tundra ecosystem and carbon cycle to climate change

#### Principal Investigator, Affiliation

Hiroshi Kanda National Institute of Polar Research

#### **Corresponding Post**

Masaki Uchida National Institute of Polar Research 9-10, Kaga-1, Itabashi, Tokyo 173-8515 Phone: +81-3-3962-4369 Fax: +81-3-3962-5743 uchida@nipr.ac.jp

#### Cooperative researcher/ institution in Japan

- H. Koizumi, H. Muraoka: River basin Research Center
- T. Nakatsubo: Graduate school of Biological Science
- Y. S. Bekku: Tusru University
- S. Nishitani: Nippon Medical School
- T. Masuzawa: Faculty of Science, Shizuoka University
- N. Wada, A. Kume: Toyama University
- T. Osono: Graduate University, Kyoto University
- T. Ueno: National Institute of Polar Research
- S. Sawaguchi: Niigata International Colledge
- H. Hasegawa: Meiji University
- S. Kojima: Tokyo Women's Colledge

#### Cooperative foreign researcher/ institution

- J. Svoboda: Toronto University
- G. Henry : University of British Columbia
- A. Elvebakk: Toromso University
- F. Wielgolaski: Oslo University

#### **Related International Research Project**

ITEX (International Tundra Experiment), IASC-GCTE, FATE(Feedbacks and Arctic Terrestrial Ecosystems)

#### **Description of the Program**

Current global warming predictions indicate that warming will be more pronounced at high latitudes in the Northern hemisphere. Since 1994, we have been studied the vegetation change, quantitative estimation of the carbon flow among the atmosphere, plant and soils at glacier foreland in both regions of Ny-Alesund, Svalbard (79oN) and Ellesmere Island (82N). The aims of the project are to study the biological response to environmental change in the glacier foreland, and to understand the pattern of the carbon cycle (light-, water-, and temperature- photosynthetic responses, potential net primary production).

### Early Detection of Boreal Forest Fire

#### Principal Investigator, Affiliation

Masami FUKUDA Institute of Low Temperature Science Hokkaido University

#### **Corresponding Post**

Keiji KUSHIDA Institute of Low Temperature Science Hokkaido University N19 W8 Kita-ku Sapporo 060-0819 JAPAN Phone +81-11-706-5490 Fax +81-11-706-7142

#### Cooperative researcher/ institution in Japan

Kouji Nakau/Hokkaido University Keiji Kushida/Hokkaido University Gen Takao/Forest Research Institute Masayuki Tamura/Kyoto University

#### Cooperative foreign researcher/ institution

B.Sharpton/University of Alaska GI A.Shuhinin/Institute of Forestry Russian Academy of Science A.Fedorov/Permafrost Institute Russian Academy of Science

#### **Related International Research Project**

JAMP Japanese Arctic Monitoring Program CAMP Community Arctic Modeling Program IGBP NES

#### **Description of the Program**

Under the global warming trend, arctic boreal forest fire occurrences tend to increase. In 2003 more than 20,000,000 ha of forest burned. These large scale boreal forest fire gives a great impact to carbon budget in atmosphere and terrestrial ecosystem.

If we take into account the fire occurrence and its influence from the view point of carbon budget, boreal forest is no more sink but source of carbon to atmosphere. As to reduce the forest fire occurrence and damages to ecosystem, it is important to improve the detection algorism using Satellite images. The international

cooperative program of early detection of boreal forest fire is under the way to establishment based on consortium among universities and institutes in Japan and foreign countries.

### Response of permafrost to climatic change

#### **Principal Investigator, Affiliation**

Koichiro HARADA Miyagi Agricultural College

#### **Corresponding Post**

Koichiro HARADA Miyagi Agricultural College 2-2-1, Hatatate, Taihaku-ku, Sendai 982-0215 Phone: +81-22-245-2211 ex.248 FAX: +81-22-245-1534 E-mail: harada@miyanou.ac.jp

#### Cooperative researcher/ institution in Japan

Toru IWATA: Graduate School of Natural Science and Technology, Okayama University

Akira MIYATA: National Institute for Agro-Environmental Sciences

Anatoli BROUCHKOV: Research Center for North Eurasia and North Pacific Regions, Hokkaido University

Go IWAHANA: Research Center for North Eurasia and North Pacific Regions, Hokkaido University

#### Cooperative foreign researcher/ institution

Kenji YOSHIKAWA: Water and Environmental Research Center, University of Alaska Fairbanks

Yoshinobu HARAZONO: International Arctic Research Center, University of Alaska Fairbanks

#### **Related International Research Project**

JAMP (Japan Arctic Monitoring and Process study) CAMP (Climate of the Arctic: Modeling and Process)

#### **Description of the Program**

In Alaska, transected lines, running in the east-west and north-south directions will be established, and continuous observations of the permafrost structure and its response to global warming in this undisturbed area will be made. The emission of the greenhouse gases from the permafrost surface will be also monitored. Observational sites will be established at Fairbanks in the discontinuous permafrost area and Barrow in the continuous area.

## Chemical processes of the atmosphere in the circumpolar region

#### Principal Investigator, Affiliation

Yutaka Matsumi Solar-Terrestrial Environment laboratory, Nagoya University

#### **Corresponding Post**

Yutaka Matsumi E-mail: matsumi@stelab.nagoya-u.ac.jp Fax: -81-533-89-5593

#### Cooperative researcher/ institution in Japan

Kenshi Takahashi, Solar-Terrestrial Environment laboratory, Nagoya University Isao Murata, Graduate School of Environmental studies, Tohoku University Hideaki Nakane, National Institute for Environmental Studies Masahiro Kawasaki, Graduate School of Engineering, Kyoto University Reijiro Takahashi Graduate School of International Cultural Studies, Tohoku University

#### Cooperative foreign researcher/ institution

Vladimir Koshelev, Russian Solar-Terrestrial Physics Laboratory William R.Simpson • Geophysical Institute, University of Alaska, Fairbanks, USA

#### **Related International Research Project**

#### **Description of the Program**

Carbon monoxide and volatile organics compounds (VOCs) which are emitted from boreal forest fires in Siberia are monitored using ground-based Fourier spectrometer systems. Transportation processes of those gases over Siberia, Alaska and Japan and photochemical reaction processes which generate tropospheric ozone are studied. The Fourier transformed infrared spectrometer system is installed in Irkutsk, Siberia and long and short term variations of atmospheric concentrations of CO, O3 and VOCs are measured. In-situ, high-sensitive and fast-response instruments for atmospheric methane and stable isotopes of carbon dioxide are developed using cavity ring-down spectroscopic techniques with lasers. The developed instruments are used for estimations of the emission rate of methane and carbon dioxide from swamps affected by boreal forest fires in the Siberia and Alaska. The effects of aerosol on air pollution and on local and global climate are studied by the sampling and analysis of aerosols generated by Siberian forest fires in Siberia and Alaska.

### Development of Control Method Using Satellite Monitoring

#### Principal Investigator, Affiliation

Hiroshi Hayasaka Graduate School of Engineering, Hokkaido University

#### **Corresponding Post**

Koji Nakau North Eurasia Center, Hokkaido University

#### Cooperative researcher/ institution in Japan

Masami Fukuda: Institute of Low Temperature Science, Hokkaido University Keiji Kushida: Institute of Low Temperature Science, Hokkaido University Keiji Kimura: Graduate School of Information Science and Technology, Hokkaido University

Hiroshi Tani: Graduate School of Agriculture, Hokkaido University

#### Cooperative foreign researcher/ institution

Buck Sharpton/ Remote Sensing, University of Alaska Fairbanks

- Sukhinin A. Ivanovich/ Institute of Forest, Siberian Branch of Russian Academy of Sciences
- Vladimir S. Solovyev/ Institute of Cosmophysical Research and Aeronomy, Siberian Branch of Russian Academy of Sciences
- Sergey Tashchilin/ Institute of solar-terrestrial physics, Siberian Branch of Russian Academy of Sciences

#### **Related International Research Project**

There are two related international research projects. They are JAMP(Japan Arctic Monitoring and Process study) and CAMP(Climate of the Arctic: Modeling and Process). International Review Meeting on the Northern Environmental Change Research Project was held at Sendai in March 2004. Both research projects were reviewed and got high evaluation. This research is one research field of JAMP.

#### **Description of the Program**

By using satellite data of MODIS and NOAA, early detection method of forest fire occurred in boreal forest in Siberia and Alaska will be developed. In addition, fire propagation simulation to reduce further fire damage will be carried out based on various field data. Both system of early fire detection and fire simulation will be developed.

### Remote sensing of carbon budget in boreal forest in Alaska based on component spectral characteristics

#### Principal Investigator, Affiliation

Keiji KUSHIDA Institute of Low Temperature Science Hokkaido University

#### **Corresponding Post**

Masami FUKUDA Institute of Low Temperature Science Hokkaido University N19 W8 Kita-ku Sapporo 060-0819 JAPAN Phone +81-11-706-4533 Fax +81-11-706-7142

#### Cooperative researcher/ institution in Japan

Masami FUKUDA /Hokkaido University

#### Cooperative foreign researcher/ institution

Yongwon Kim•IARC University of Alaska, Fairbanks Noriyuki Tanaka•IARC University of Alaska, Fairbanks

#### **Related International Research Project**

IARC (International Arctic Research Center) research using satellite data

#### **Description of the Program**

The total carbon storage in boreal ecosystem including tundra and boreal forest is larger than that of the total tropical and temperate ecosystems by about 40%, while the area extent of boreal ecosystem is close to only half of the total tropical and temperate ecosystems. Combined effects of low annual air temperature and moist soil caused by impermeable permafrost in spite of low precipitation repress decomposition of organic matters and store large amount of carbon under the ground. Recently, some observations indicate boreal forest fire causes irreversible changes on permafrost and boreal forest itself. Some model simulations predict global warming takes place especially in high latitude zones, suggesting increase of forest fire occurrences and turning of boreal forest into carbon source. Estimation of carbon budget in boreal ecosystems is necessary for predicting global warming and according environmental changes and rapid counter plans for them. Boreal ecosystems spread in wide area and estimation by not only field observations and model analyses but by satellite remotely sensed data is required.

Previous studies estimated global distribution of terrestrial Net Primary Production (NPP) by calculating fraction of Photosynthetically Active Radiation (fPAR) or leaf area index from normalized ratio between satellite near infrared and red bands, and considering plant growth models, temperature precipitation, and etc. The NPP value, however, does not include soil respiration and does not account separation of forest floor processes from

those of upper layer. Especially, boreal forest has less upper layer vegetation than tropical rain forest and temperate forest, and difference on moss types in forest floors and underlying permafrost status affect on the carbon budget.

The objective of the study is to evaluate the estimation method of Net Ecosystem Productivity (NEP) distributions in interior Alaskan boreal forest from remotely sensed data based on component spectral characteristics from the viewpoint of variability of component spectral characteristics and relationships between forest floor spectral characteristics, soil respiration, and forest floor carbon accumulation ratio.

The new estimation method of Net Ecosystem Productivity (NEP) distributions in interior Alaskan boreal forest from remotely sensed data will be evaluated from the viewpoint of variability of component spectral characteristics and relationships among forest floor spectral characteristics, soil respiration, and forest floor carbon accumulation ratio. Finally, we evaluate the method by comparing NEP of field observation and that of satellite estimation in twenty forest stands that have different characteristics. The model gives the separation of the forest floor processes from those of upper layer. The separation is not included in previous global NPP mapping models with remotely sensed data, though some of the forest floor NPP in Alaskan boreal forest reaches to 30-40% of the total NPP. The knowledge obtained in this research plan will suggest the general methodology of NEP monitoring by satellite not only in interior Alaska but in other boreal ecosystems where forest floor productivity can not be ignored.

### Change and Recovery of Hydrological Process Affected by Forest Fire in Arctic Area

#### Principal Investigator, Affiliation

Shin-ichi URANO Graduate School of Agriculture, Hokkaido University

#### **Corresponding Post**

Shin-ichi URANO Graduate School of Agriculture, Hokkaido University Kita-9, Nishi-9, Kita-ku, Sapporo 060-8589 Phone: +81-011-706-2556(Direct) FAX: +81-011-727-0805 E-mail: urano@env.agr.hokudai.ac.jp

#### Cooperative researcher/ institution in Japan

Ryuji IKEDA: Graduate School of Science, Hokkaido University Nobuyoshi ISHIKAWA: Institute of Low Temperature Science, Hokkaido University Kazuhisa CHIKITA: Graduate School of Science, Hokkaido University Yuji KODAMA: Institute of Low Temperature Science, Hokkaido University Yoshiyuki ISHII: Institute of Low Temperature Science, Hokkaido University

#### Cooperative foreign researcher/ institution

Larry D. Hinzman: Water and Environmental Research Center, University of Alaska Fairbanks Vladimir Romanovsky: Geophysical Institute, University of Alaska Fairbanks Kenji Yoshikawa: Water and Environmental Research Center, University of Alaska Fairbanks

#### **Related International Research Project**

#### **Description of the Program**

The hydrological cycle in boreal forest is very peculiar due to permafrost existing broadly. For example, river discharge, groundwater recharge, and route of subsurface flow are considerably different between north and south facing slopes. A major effect on these phenomena is caused by the difference of permafrost distribution between these slopes. In arctic region, however, this kind of hydrological characteristics is changing due to permafrost melting as the global warming. And in Alaska and Siberia areas, boreal forest fires are occurring frequently owing to human activity, resulting that the permafrost melting is accelerating and hydrological characteristics are changing. In these regions, lots of wetlands also exist. The vegetations in both of wetland and boreal forest are growing on the base of characteristic hydrological conditions controlled by permafrost distribution. Therefore, to make forest conservation and remediation it is very important to understand quantitatively the role of the hydrological cycle in these regions.

We intend to clarify the water movement, water and energy budget around permafrost in boreal forest region, interior of Alaska. Field observation will be conducted at

both sites of natural forest and forest fire area. Meteorological elements, flow rates of rivers, and water levels under the surfaces are measure observational components. From these observations, we estimate evapotranspiration rates, river discharges, subsurface water flow, groundwater recharges. The survey of permafrost distribution and vegetation will also be conducted. From these data, we analyze and make clear quantitatively the relationship between the hydro-meteorological conditions, the permafrost distributions, and the vegetations. In the final analysis, a hydro-meteorological model around permafrost will be constructed by integrating these data, in order to predict the change of hydrological cycle due to global climate change and forest fire.

Three teams will be constructed to study following subjects; (1) observation and analyzing the hydrological process, (2) studying the interaction between hydrology and vegetation, and (3) making the hydro-meteorological model. Each team executes the study in cooperation with the other teams.

## Structure and function of circumpolar biomes and its re-evaluation

#### Principal Investigator, Affiliation

Yojiro MATSUURA Forestry and Forest Products Research Institute (FFPRI)

#### **Corresponding Post**

Yojiro MATSUURA Matsunosato 1, Tsukuba, Ibaraki 305-8687 JAPAN tel: +81-29-873-3211 ext 359, fax: +81-29-874-3720 e-mail: orijoy@ffpri.affrc.go.jp

#### Cooperative researcher/ institution in Japan

Akira OSAWA/ Ryukoku University Takuya KAJIMOTO/ FFPRI Naoko TOKUCHI/ Kyoto University Muneto HIROBE/ Miyazaki University Gen TAKAO/ FFPRI Kyotaro NOGUCHI/ FFPRI

#### Cooperative foreign researcher/ institution

A. P. ABAIMOV Sukachev Institute of Forest, Siberian Division, Russian Academy of Sciences
F. S. CHAPIN, III. Institute of Arctic Biology, University of Alaska, Fairbanks
R. W. WEIN Department of Renewable Resources, University of Alberta

#### **Related International Research Project**

JAMP: Japanese Arctic Monitoring Program CAMP: Community Arctic Modeling Program IGBP-NES: International Geosphere-Biosphere Program, Northern Eurasian Studies

#### **Description of the Program**

There are three major biomes in the circumpolar region: northern forest, forest tundra, and tundra. These biomes are subject to severe environmental conditions, which are affected by permafrost types and its distribution. Though circumpolar region has been characterized as a uniform and zonal distributed biome, however, it is not uniform and simply zonal distribution. For example, dominant forest species in North America and western Eurasia are evergreen conifers, while deciduous conifer Larix is dominant in central and eastern Siberia where continuous permafrost is widespread. More precise estimation for structure and function of these biomes are necessary to predict global warming effects.

We are planning to make comparative ecological research network among Northwest Territories Canada, Interior Alaska, and northeastern Eurasia, including sporadic/discontinuous/continuous permafrost region. We will start monitoring research on carbon storage, biomass allocation pattern, nutrient cycling and stoichiometric measurements in order to re-evaluate the biome structure and function.

Development of the large scale estimation scheme of greenhouse gas budget at arctic terestrial ecosystems by applications of BIOME-BGC and remote sensing techniques.

#### Principal Investigator, Affiliation

Toru IWATA Graduate School of Natural Sci.& Tech., Okayama University

#### **Corresponding Post**

Toru IWATA Graduate School of Natural Sci.& Tech., Okayama University Tsushima-naka, Okayama, Japan 700-8530 TEL/FAX: 086-251-8846 Email: iwata@cc.okayama-u.ac.jp

#### Cooperative researcher/ institution in Japan

Akira Miyata / National Institute for AgroEnvironmental Sciences Tomoyoshi Hirota / Hokkaido Agricultural Research Center Keiji Kushida / Hokkaido University Yuraka Matsumi / Nagoya University

#### Cooperative foreign researcher/ institution

Yoshinobu Harazono/Internatioinal Arctic Research Center, University of Alaska Fairbanks Daniel White, Civil engineering, UAF Yongwon Kim, IARC/UAF Walter C. Oechel, San Diego State University Creig Tweedie, Michigan State University John Gammon, California State University, Losangeles

#### **Related International Research Project**

Internal Arctic Recearch Center, Climate of Arctic: Modeling and Processes (CAMP), Japanese Arctic Monitoring and Process Study (JAMP) NSF Biocomplexity in the Environment, 2004-2007

#### **Description of the Program**

Arctic ecosystem holds huge amount of carbon as soil organic carbon, and it becomes greenhouse gases sucgh as carbon dioxide (CO2) and methane (CH4) in relation to the global warming. Methane is the second strong greenhouse effect gas in the atmosphere. Alaskan vegetation includes large amount of flooded and wet surface, and the moist and flooded vegetation have been thought to be a large CH4 source in the northern hemisphere. However, the numbers of observations are limited because of its difficulties caused by location accessibility and management of site and the low atmospheric CH4 concentration.

The estimation of greenhouse gas budget in Alaskan ecosystem with reasonable accuracy is quite important and has been required, and the results will be expected not only

great contributions to global change studies, but also an important information to the local development of forest in Alaska. Thus we plan the proposed research to estimate greenhouse gas budget as its changes in time and space by combining satellite and in situ observation.

The goal of the proposed research is to understand a spatial and temporal variations of greenhouse gas budgets in Alaska, so that several approaches are applied to get better estimation. Continuous flux observations are the most important study, one of which was established at permafrost forest (taiga) in UAF campus from 2002. As the tower flux observation provides only a point data but provides temporal variations. On the other hands, satellite image provides spatial distributions of vegetation, surface change by wildfire and snow cover which will affect greenhouse gas budget. Objectives for the research goal are;

- 1) Clarify the spatial pattern of greenhouse gas budget applying soil map, vegetation map, satellite data showing current surface changes, and relationship between tower fluxes and meteorology.
- 2) Detect the seasonal variations of vegetation condition (sprouting, development, senescence) and snow cover by satellite images.
- 3) Estimate greenhouse gas budget using above results.

The current prior study will be conducted to verify the research approach; at first we detect the vegetation type and its distribution by using satellite images, and then the relationship among tower flux data, soil type, vegetation type and meteorology are applied. Then, the spatial differences and seasonal variations are estimated for some vegetation.

During the examination of grand truth data and model/satellite images, NSF funded NSF Biocomplexity in the Environment, 2004-2007 is the partner of the Japan-US collaboration research, both of Japan and US researchers can share the results and expand the estimation scheme from coastal tundra at Barrow (north) to interior Alaska taiga at Fairbanks (south).

## Dynamic response of arctic river basins to global warming and forest fires

#### **Principal Investigator**

Kazuhisa A. CHIKITA Graduate School of Science, Hokkaido University

#### **Corresponding Post**

Kazuhisa A. CHIKITA Graduate School of Science, Hokkaido University Sapporo, Kita-ku, 060-0810 JAPAN Phone: +81-11-706-2764 FAX: +81-11-746-2715 E-mail: chikita@ep.sci.hokudai.ac.jp

#### Cooperative researcher/institution in Japan

Shin-ichi URANO: Graduate School of Agriculture, Hokkaido University Nobuyoshi ISHIKAWA: Institute of Low Temperature Science, Hokkaido University Yoshiyuki ISHII: Institute of Low Temperature Science, Hokkaido University Atsushi SATO: National Research Institute for Earth Science and Disaster Prevention

Takane MATSUMOTO: Graduate School of Science, Hokkaido University

#### Cooperative foreign researcher/ institution

Larry HINZMAN: Water and Environmental Research Center, University of Alaska Fairbanks Kenji YOSHIKAWA: Water and Environmental Research Center, University of Alaska Fairbanks Matt SHELLEKENS: U.S. Geological Survey, Fairbanks

#### **Related International Research Project**

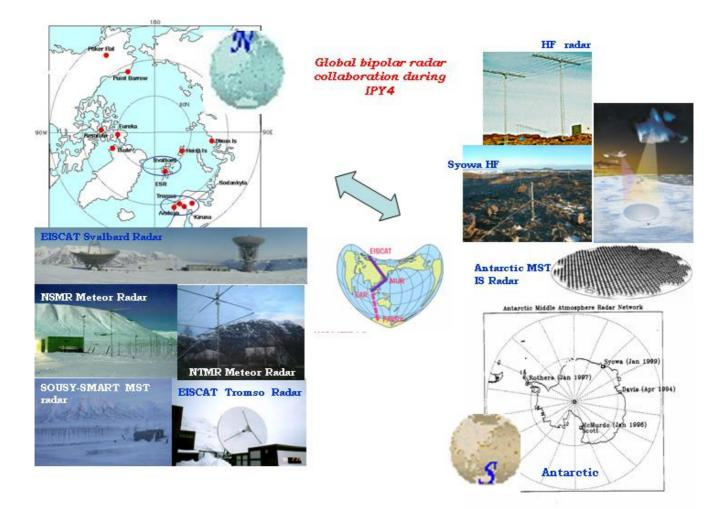
#### **Description of the Program**

Yukon River, Alaska is recharged by glacier-melt in headwater regions, ice-melt in permafrost regions and snowfall and rainfall in almost all regions. Especially, the glacier-melt, being highly sensitive to high temperature by global warming and to smoke conditions by forest fires, controls the river discharge. Water and sediment discharges and meteorology will be monitored in the Yukon River basin. Physical models will be established for prediction of the two discharges.

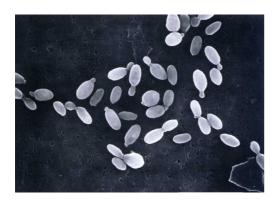
#### p 2 Principal Investigator, Masaki Okada



p 4 Principal Investigator, Takehiko Aso



#### p8 Principal Investigator, Takeshi Naganuma



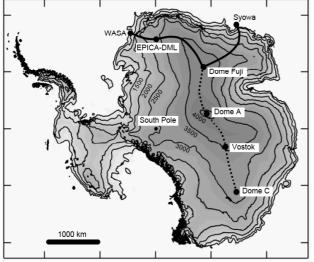
Microbes from the Vostok ice core (2570 m deep)

#### p14 Principal Investigator, Masaki Ejiri




An image picture of the Antarctic Syowa MST/IS radar

#### p17 Principal Investigator Yoshiyuki Fujii



Main traverse route, deep ice core drilling sites and related stations

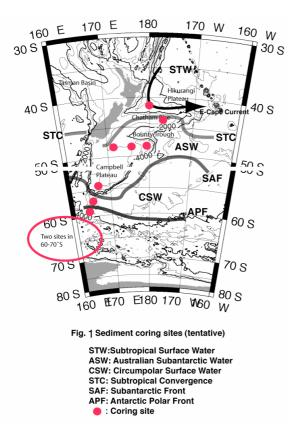
#### p18 Principal Investigator, Makoto Omura



Interferogram of Ice Sheet and Glacier (Omura *et al.*, 2000)

2 km

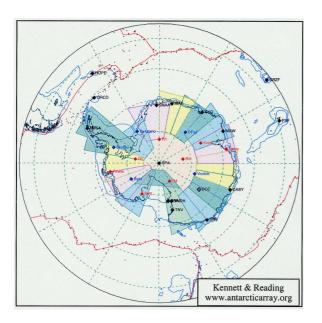
#### p23 Principal Investigator, Takatoshi Takizawa

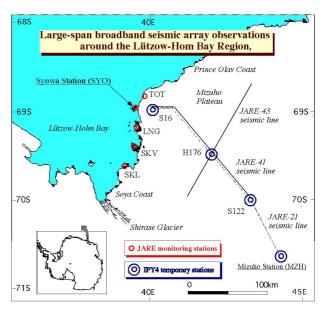


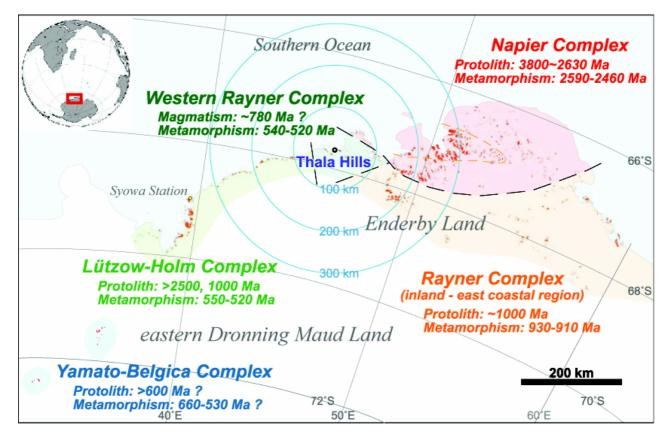
p25 Principal Investigator, Tsuyoshi TANAKA,



p 27-28 Principal Investigator, Seiji Tsuboi

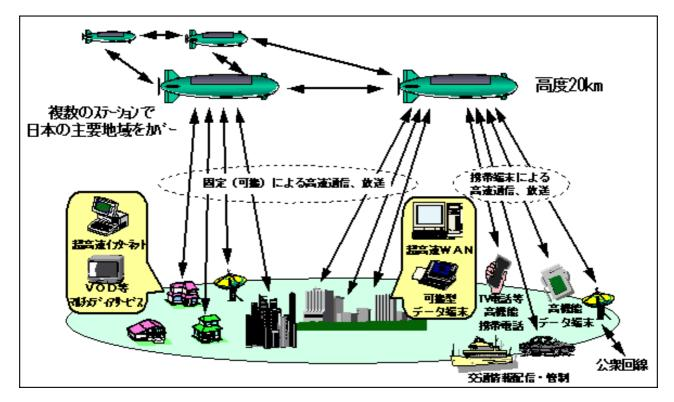






#### p32 Principal Investigator, Yoichi MOTOYOSHI

p42 Principal Investigator, Hiroshi L. Tanaka



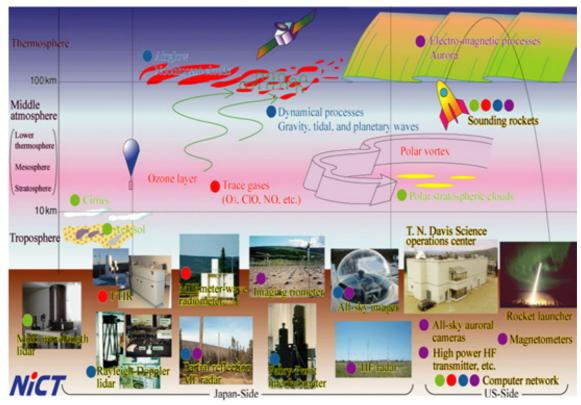


Figure 1. Observation instruments for our project and their targets.

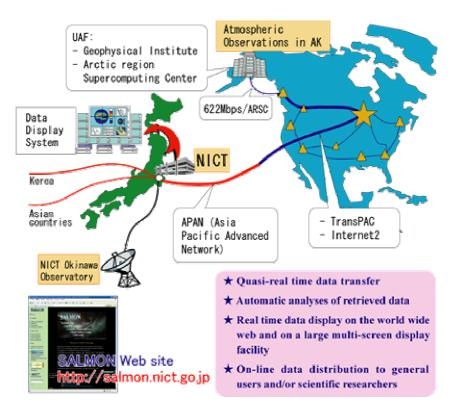


Figure 2. International high-speed computer links for the data network system SALMON.

p46 Principal Investigator, Shuhei TAKAHASHI



Fig. 1 McCall Glacier in Brooks Range, Alaska

p47-48 Principal Investigator, Shuhei TAKAHASHI

