## Journal of the Arkansas Academy of Science

Volume 60

Article 33

2006

# Distribution of Arkansas's Bottomland Bats

Rex E. Medlin Jr. Arkansas State University, rex.medlin@smail.astate.edu

Stephen C. Brandebura Arkansas State University

H. Bobby Fokidis Arkansas State University, Arizona State University

Thomas S. Risch Arkansas State University

Follow this and additional works at: http://scholarworks.uark.edu/jaas

### **Recommended** Citation

Medlin, Rex E. Jr.; Brandebura, Stephen C.; Fokidis, H. Bobby; and Risch, Thomas S. (2006) "Distribution of Arkansas's Bottomland Bats," *Journal of the Arkansas Academy of Science*: Vol. 60, Article 33. Available at: http://scholarworks.uark.edu/jaas/vol60/iss1/33

This article is available for use under the Creative Commons license: Attribution-NoDerivatives 4.0 International (CC BY-ND 4.0). Users are able to read, download, copy, print, distribute, search, link to the full texts of these articles, or use them for any other lawful purpose, without asking prior permission from the publisher or the author.

This General Note is brought to you for free and open access by ScholarWorks@UARK. It has been accepted for inclusion in Journal of the Arkansas Academy of Science by an authorized editor of ScholarWorks@UARK. For more information, please contact scholar@uark.edu, ccmiddle@uark.edu.

## Distribution Arkansas Ardemy of Science, Bottom and Bats

REX E. MEDLIN JR<sup>1,3</sup>, STEPHEN C. BRANDEBURA<sup>1</sup>, H. BOBBY FOKIDIS<sup>1,2</sup>, AND THOMAS S. RISCH<sup>1</sup>

<sup>1</sup>Arkansas State University, Department of Biological Sciences, State University, AR 72467

Graduate Programs, School of Life Sciences, Arizona State University, P.O. Box 874601, Tempe, AZ 85287-4601

Correspondence: Rex.Medlin@smail.astate.edu

The lower Mississippi River valley originally was the site of 10 million hectares of bottomland hardwood forests (Tiner 1984), but today less than half remain (Hefner and Brown 1985). Annual palustrine wetland loss has been estimated at 178,000 ha as of 1970, the majority of which (87%) is from conversion to agriculture (Tiner 1984).

These forested floodplains are important roosting and foraging sites for bottomland bats, including Rafinesque's bigeared bat (*Corynorhinus rafinesquii*; Gooding and Langford 2004) and the southeastern myotis (*Myotis austroriparius*; Mirowsky and Horner 1997), and their loss could be detrimental to populations of these poorly known (Sealander and Heidt 1990, Menzel et al. 2001) and rare bats (Harvey and Redman 2002). Yet only limited knowledge of the bats' distributions exist for the southeast (Mirowsky and Horner 1997, Fokidis et al. 2005).

To obtain current and detailed state distributions for these species, we conducted a mist-net survey of the forested bottomlands within their projected range in the Gulf Coastal Plain and Mississippi River Delta regions of Arkansas. We targeted primarily public lands such as Arkansas Game and Fish Commission Wildlife Management Areas (WMA), National Wildlife Refuges (NWR), U.S. Army Corps of Engineers' Parks, and Arkansas State Parks.

Our protocol mandated a minimum of 1 night and a maximum of 3 nights of netting in at least 1 location in each bottomland county that was lacking a documented record for either the southeastern myotis or Rafinesque's big-eared bat. Mist-netting was conducted from 6 May to 11 July 2005. Mist-nets were normally 2.6 x 6-12 m in size, although occasional use of high nets (two 2.6 x 6m nets united and placed one above the other) were made. Nets, supported by metal conduit poles, were set perpendicular to the expected flight path and rose from ground or water surface level upwards. Standard netting procedures were followed regarding net placement; and efforts were concentrated on potential bat foraging and gleaning areas including forest corridors, such as logging roads and access trails, and areas of standing water, such as ponds, ditches, and sloughs. The number of nets placed each night ranged from 2 to 9 depending upon terrain. Each net setup was maintained for a minimum of 5 hours beginning at dusk. Nets were checked for bats every 15 minutes. Species, gender, reproductive status, mass, forearm length, and presence/absence of external parasites were recorded for each bat captured.

We surveyed 22 sites in 16 counties in the Gulf Coastal Plain

Published by Arkansas Academy of Sci

and the Mississippi River Delta regions of Arkansas during 2005. Trapping efforts totaled 56 nights or 384 net-nights, with a more intensive continuous trapping effort put forth for 30 of those nights (31 May to June 29) by three investigators who netted three separate areas simultaneously. A net-night is defined as the sum of the number of nets open for 1 night of trapping. The 2005 season resulted in the capture of 401 individual bats and 6 recaptures and provided the 24 new county records detailed below.

#### Corynorhinus rafinesquii

1) Ashley Co. – Felsenthal NWR, 33°05' N 92°06' W, 18 May 2005. Logging road just outside boat launch parking lot. Two females, one pregnant and one non-reproductive (NR).

2) Chicot Co. – Lake Boggy Bayou, 33°56' N 91°45' W, 11 July 2005. Pond adjacent to road. NR male.

Crittenden Co. – Wapanocca NWR, 35°05' N 90°12' W,
June 2005. Pond on edge of farm field. NR Male.

4) Hempstead Co. – Bois d'Arc WMA, 33°35' N 93°44' W, 05 July 2005. Pond in forest interior. NR male.

5) Lincoln Co. – Cane Creek boat dock, AGFC, 33°56' N 91°45' W, 09 July 2005. Stream and stream access from boat dock. NR male.

6) Pike Co. – Saline Creek, 33°58' N 93°34' W, 07 July 2005. Stream near Highway 301 Bridge. NR male.

#### **Eptesicus fuscus**

7) Lincoln Co. – Cane Creek boat dock, AGFC, 33°56' N 91°45' W, 09 July 2005. Stream and stream access from boat dock. NR male.

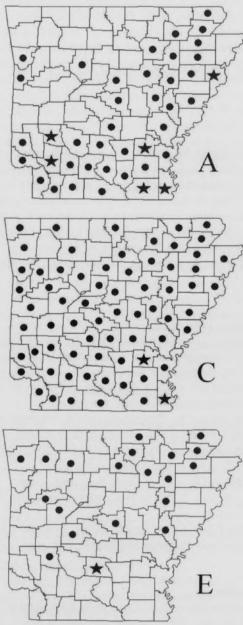
8) Ashley Co. – Felsenthal NWR, 33°05' N 92°06' W, 18 May 2005. Logging road. Scrotal male and NR male.

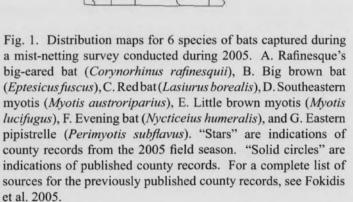
#### Lasiurus borealis

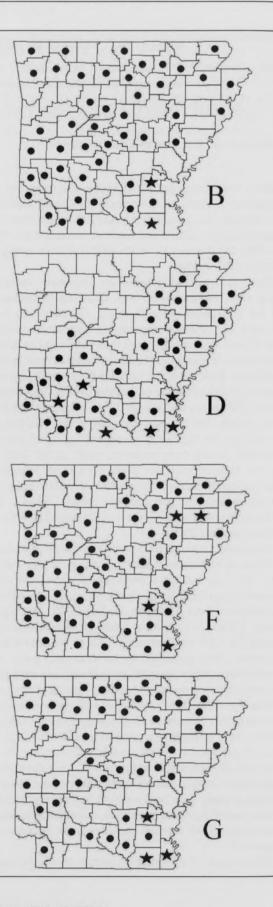
9) Chicot Co. – Lake Boggy Bayou, 33°29' N 91°14' W, 11 July 2005. Pond adjacent to road. Two NR females.

10) Lincoln Co. – Cane Creek boat dock, AGFC, 33°56' N 91°45' W, 09 July 2005. Stream and stream access from boat dock. Two NR males.

Journal of the Arkansas Academy of Science, Vol. 60, 2006







Journal of the Arkansas Academy of Science, Vol. 60, 2006

#### Myotis austroriparius

11) Ashley Co. – Casey Jones WMA, 33°20' N 91°58' W,17 May 2005. Unnamed logging road. Two NR males.

12) Chicot Co. – Lake Boggy Bayou, 33°29' N 91°14' W, 11 July 2005. Pond adjacent to road. One NR male.

 Clark Co. – Big Timber WMA, 33°49' N 93°09' W, 12 May 2005. Crossing of creek and gravel road. Two NR males.

14) Desha Co. – Sutton Bayou, 33°53' N 91°11' W, 10 July 2005. Slough near bridge. One NR male.

 15) Hempstead Co. – Bois d'Arc WMA, 33°35' N 93°44'
W, 05 July 2005. Pond in forest interior. One lactating female and 1 NR male.

16) Union Co. – Felsenthal NWR, 33°11' N 92°44' W, 21 May 2005. Slough off of access trail. Lactating female.

#### Myotis lucifugus

17) Dallas Co. – Private land, 33°54' N 92°53' W, 08 July 2005. Gravel road. NR female.

#### Nycticeius humeralis

18) Chicot Co. – Lake Boggy Bayou, 33°29' N 91°14' W,11 July 2005. Pond adjacent to road. NR female, NR male.

19) Lincoln Co. – Bayou Bartholomew, 33°56' N 91°46' W,28 May 2005. Backwater from lake. Pregnant female.

20) Poinsett Co. – Bayou de View, 35°36" N 90°57" W, 31 May 2005. Handicap access trail. Scrotal male.

21) Jackson Co. – Cache River NWR, 35°32" N 91°08" W, 2 June 2005. River access road. NR male.

#### Perimyotis subflavus

22) Ashley Co. – Casey Jones WMA, 33°21' N 91°58' W, 17 July 2005. Logging road near bayou. Pregnant female.

23) Chicot Co. – Lake Boggy Bayou, 33°21' N 91°14' W, 11 July 2005. Pond adjacent to road. NR female.

24) Lincoln Co. – Cane Creek boat dock, AGFC,  $33^{\circ}56$ ' N  $91^{\circ}45$ ' W, 09 July 2005. Stream and stream access from boat dock. NR male.

We collected bottomland bat species presence / absence data across the Gulf Coastal Plain and Mississippi River Delta regions of Arkansas resulting in range expansion over published records for 7 species (Fig. 1). The results of this survey indicate that *M. austroriparius* and *C. rafinesquii* have a broad distribution in Arkansas and suggest that they may not be as rare as previously believed. We are presently working on a more in-depth analysis of these species populations in northeast Arkansas.

ACKNOWLEDGMENTS.—Thanks to all of those at Arkansas Game and Fish Commission, U.S. Forest Service, Arkansas State Parks, U.S. Fish and Wildlife Service, and the U.S. Army Corps of Engineers who helped with locating suitable netting

Published by Arkansas Academy of Science 2000

sites. Special thanks to Blake Sasse, James Foster, Aaron Mize, Gary Stell, and Ken Key. Funding was provided by the Arkansas Game and Fish Commission; permit No. 081620041. This work benefited from the reassignment time granted to TSR from the Environmental Sciences Program at ASU.

#### **Literature Cited**

- Fokidis HB, SC Brandebura, and TS Risch. 2005. Distributions of bats in bottomland hardwood forests of the Arkansas delta region. Journal of the Arkansas Academy of Science 59:51-56.
- **Gooding G and JR Langford**. 2004. Characteristics of tree roosts of Rafinesque's big-eared bat and southeastern bat in Northeastern Louisiana. Southwestern Naturalist 49(1):61-67.
- Harvey MJ and RK Redman (Tennessee Technological University, Cookeville TN). 2002. Endangered Bats of Arkansas: Distribution, Status, and Ecology (2001-2002). Annual report to the Arkansas Game and Fish Commission for the period 1 October 2001 to 30 September 2002. Project number W-56-R. 27 p
- Hefner JM and JD Brown. 1985. Wetland trends in the southeastern United States. Wetlands 4:1-11.
- Menzel MA, JM Menzel, WM Edwards, TC Carter, JB Churchill, and JC Kilgo. 2001. Home range and habitat use of male Rafinesque's big-eared bats (*Corynorhinus rafinesquii*). American Midland Naturalist 145:402-408.
- Mirowsky KM and PA Horner (Department of Biology, Texas A&M University, Kingsville TX). 1997. Roosting ecology of the southeastern Myotis and Rafinesque's big-eared bat. 1996 annual report to the Texas Parks and Wildlife Department. 43 p.
- Sealander JA and GA Heidt. 1990. Arkansas Mammals: Their natural history, classification, and distribution. Fayetteville: The University of Arkansas Press. 308 p.
- **Tiner RW**. 1984. Wetland trends of the United States: current status and recent trends. Washington: US Fish and Wildlife Service. 59 p.

191

Journal of the Arkansas Academy of Science, Vol. 60, 2006