Performance evaluation of transfer learning based deep convolutional neural network with limited fused spectrotemporal data for land cover classification

Muhammad Hasanat^{1,2}, Waleed Khan^{1,2}, Nasru Minallah^{1,2}, Najam Aziz^{1,2}, Awab-Ur-Rashid Durrani^{1,2}

¹Department of Computer Systems Engineering, University of Engineering and Technology Peshawar, Khyber Pakhtoonkhwa, Pakistan ²National Center of Big data and Cloud Computing, University of Engineering and Technology Peshawar, Peshawar, KP Pakistan

Article Info

Article history:

Received Nov 11, 2022 Revised Apr 20, 2023 Accepted Apr 24, 2023

Keywords:

Artificial neural network Deep learning Neural networks Remote sensing Transfer learning

ABSTRACT

Deep learning (DL) techniques are effective in various applications, such as parameter estimation, image classification, recognition, and anomaly detection. They excel with abundant training data but struggle with limited data. To overcome this, transfer learning is commonly used, leveraging complex learning abilities, saving time, and handling limited labeled data. This study assesses a transfer learning (TL)-based pre-trained "deep convolutional neural network (DCNN)" for classifying land use land cover using a limited and imbalanced dataset of fused spectro-temporal data. It compares the performance of shallow artificial neural networks (ANNs) and deep convolutional neural networks, utilizing multi-spectral sentinel-2 and high-resolution planet scope data. Both machine learning and deep learning algorithms successfully classified the fused data, but the transfer learningbased deep convolutional neural network outperformed the artificial neural network. The evaluation considered a weighted average of F1-score and overall classification accuracy. The transfer learning-based convolutional neural network achieved a weighted average F1-score of 0.92 and a classification accuracy of 0.93, while the artificial neural network achieved a weighted average F1-score of 0.87 and a classification accuracy of 0.89. These results highlight the superior performance of the transfer learned convolutional neural network on a limited and imbalanced dataset compared to the traditional artificial neural network algorithm.

This is an open access article under the <u>CC BY-SA</u> license.



Corresponding Author:

Nasru Minallah Department of Computer Systems Engineering, University of Engineering and Technology Peshawar Peshawar, KP, Pakistan Email: n.minallah@uetpeshawar.edu.pk

1. INTRODUCTION

In recent times, the field of deep learning has gained immense popularity and has become a central topic in big data research due to its superior performance compared to traditional machine learning algorithms. This has resulted in its successful application in a variety of fields, such as image identification [1], natural language processing [2], and speech enhancement [3]. The use of deep learning models in remotely sensed images has also become increasingly popular, with models such as ResNet, AlexNet, and capsule network exhibiting remarkable performance when trained with ample labelled data. However, creating large-scale, well-labelled datasets for remote sensing is challenging due to the high cost associated with data collection and annotation [4]. Furthermore, the increasing availability of large amounts of data from advanced satellite sensors has led to newly collected remote sensing data often lacking labelled information, posing a challenge to deep

learning models. To address this issue, transfer learning-based frameworks have been developed, which use existing labelled remote sensing data to supplement the new, unlabeled data [5]. Transfer learning [6] is a technique inspired by the human tendency to apply prior experience to new activities, and it involves training a neural network model on a problem like the one being solved, leading to a reduction in training time and lowering generalization error [7]. The success of deep learning models heavily depends on the availability of ground truth training data, which is not always accessible. Therefore, researchers have developed transfer learning, which involves the use of finely-tuned pre-trained models, as seen in applications such as crop yield prediction in regions with limited training data. This manuscript focuses on evaluating and investigating the performance of a transfer learning-based convolutional neural network (TL-CNN) [8] pre-trained on spectro-temporal satellite data for remote-sensing scene classification over a limited imbalanced dataset. Additionally, a shallow artificial neural network and a machine learning algorithm trained from scratch exclusively on the new dataset are also evaluated.

Deep learning has been increasingly popular in recent years across a variety of academic and professional fields, particularly in computer vision [9]. Convolutional neural networks (CNNs) [10] have demonstrated extraordinary success in a variety of applications, including speech and object recognition [11]. One such model is the AlexNet, introduced by Krizhevsky *et al.* [1], which has played a vital role in the widespread adoption of deep learning in computer vision. CNNs are currently the leading approach in many image-related tasks, including image classification, segmentation, and detection, and have achieved outstanding results in benchmarks such as the Modified National Institute of Standards and Technology (MNIST) handwritten database and the ImageNet dataset [12], [13] which comprises billions of natural images.

However, training CNNs with limited data can be challenging despite their advanced featureextraction capabilities [14]. Yin *et al.* [15] and Yosinski *et al.* [16] discovered that CNN models trained on diverse sets of images tend to learn parameters in a common pattern, where layers closer to the input learn generic features, while those farther from the input learn more specific features relevant to the dataset. This finding led to the development of transfer learning, which involves using filters learned by a CNN during primary tasks for unrelated secondary tasks [17], [18]. The primary CNN model can also be used to extract features and serve as a foundation for the secondary task.

Despite the fact that huge datasets have the ability to significantly enhance CNN performance, transfer learning has made it possible to use CNN in scientific disciplines with limited data. For example, Lima *et al.* [19] used transfer learning to identify photos of drill cores from oil fields, Lima *et al.* [20] used it to categorize Herbarium specimens, Lima *et al.* [20] used it to classify diverse geo-science images, and so on. Razavian *et al.* [21], used transfer learning to research a variety of recognition tasks, including item picture classification, scene identification, and image retrieval, while Duarte-Coronado *et al.* [22] used it to detect porosity in thin section images. Remote sensing has also made substantial use of transfer learning.

2. STUDY AREA

The Agriculture University's research farm in Peshawar, Pakistan, was taken into consideration for the experimental setup. The region covers about 125 hectares of area and is regarded as experimental grounds for a variety of vegetation. The targeted pilot region illustrated in Figure 1 is a small area consisting of numerous types of agricultural crops, such as wheat, mustard, clover and also the urban class.

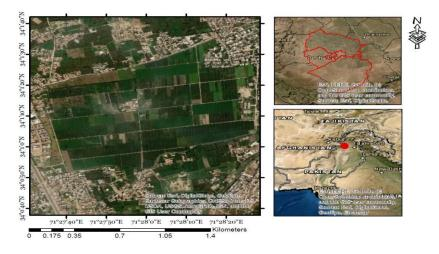


Figure 1. Locality map of agricultural farm, University of Peshawar

Performance evaluation of transfer learning based deep convolutional neural ... (Muhammad Hasanat)

2.1. Data description

Data utilized in our research is the multi-spectral sentinel-2 and planet scope data. Multi-spectral sentinel-2 is acquired from Copernicus open hub while high resolution planet data is acquired from Planet Inc through a research grant. The European satellite sentinel-2A was launched in June 2015. It has a multispectral sensors that can produce images in thirteen different spectral bands, from visible to short-wave infrared [23]. Whereas, California-based private company Planet Inc. provides satellite imaging services, launched its first dove nano satellite in 2015. Its spatial resolution in ISS orbit ranges from 2.7 to 3.2 m, while 3.7 to 4.9 m in Sun Synchronous. With a one-day temporal resolution, it gives geo analysts access to 4 channels with global coverage, comprising red, green, and blue (RGB) and near infrared reflectance (NIR) [24].

3. METHOD

Figure 2 illustrates the flow diagram of the adopted methodology. In order to capture the temporal information along with spectral surface reflectance values over the pilot region, sentinel-2 data was acquired on the 3rd of February, the 18th of February, the 19th of March, and the 23rd of April, whereas, a single planet scope scene was acquired on 29th March. After calculating normalized difference vegetation indices (NDVI) for each image, the acquired data are then layer stacked and fused into a single image comprising of four bands (red, green, NIR and NDVI) each, and accumulating to twenty overall bands.

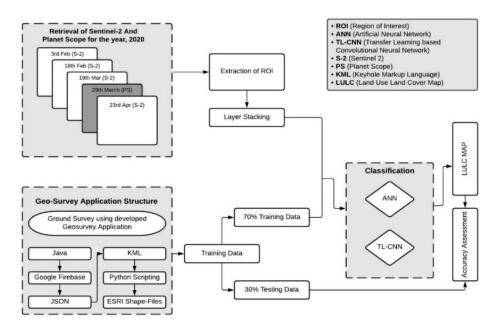


Figure 2. Data-flow diagram of experimental setup

In the specified pilot region, a survey was performed to gather ground truth data. We used our native Android based Geo Survey application to conduct the survey. During our survey eight different categories were identified over the pilot region.

3.1. Ground truth data

Survey was conducted to gather the ground truth data used in classification of crops in the region of interest using Geo Survey application. Collected field samples are mentioned in Table 1. 8 landcover types were collected during this activity which include wheat, urban, turnip, clover, oats, mustard, chickpea and barley. Our indigenously developed mobile survey application "Geo Survey" was used for this purpose. This application is freely available in both Android and iOS.

Table 1. Vegetation categorization in training data									
S. No.	1	2	3	4	5	6	7	8	
Class	Wheat	Urban	Turnip	Clover	Oats	Mustard	Chick-Pea	Barley	

The free Geo Survey application, which is accessible from the Google Play Store [25] is used to collect training data. Training dataset is made up of 70% of the data from the ground truth survey, while the remaining 30% is used for testing. The fully connected layers of the TL-CNN as well as the artificial neural networks (ANN) model algorithms are trained using the training data. In contrast, 30% of the test set data are used to validate the models' performance.

3.2. Artificial neural networks

In our experiment, we used an ANN, which is a kind of machine learning algorithm created to resemble the human cognitive system. Figure 3(a) shows the input layer, output layer, and hidden layer as the three layers that make up the ANN model. We performed non-linear classification and carried out supervised learning using a multi-layered feed-forward ANN with back propagation. The complexity of the features that neural networks learn from their input data varies with the depth of the networks.

However, as we have limited data, therefore we have not employed depth layers, rather a single hidden layer is used in neural network architecture. The implementation of the model and its utilization over a limited labeled dataset is due to the fact that usually machine learning models works best in comparison to deep learning algorithms over limited data. The model architecture of the ANN having spectro-temporal features at input is depicted in Figure 3(a). The activation function receives the sum of the input values. The network provides feedback once the input data has been processed, and if an error has occurred, it is fixed by recursively adjusting the network weights [26]. Performance of the classifier is analyzed while adjusting various parameters and weights of the interconnected nodes.

How much internal weight has affected the node's level of activation is determined by training activation threshold settings. The size of the weight change for certain nodes can be estimated with good accuracy using training rate. The training momentum parameter prevents convergence of the system to a local minimum. To stop the algorithm from obtaining additional training, training root-mean-square (RMS) Exit criteria are utilized. Mathematical calculations are needed to uncover hidden layers. The number of training iterations decides how many more iterations the algorithm should undergo training and the min output activation threshold establishes the threshold value below which a pixel is categorized as unclassified. Figure 3(b) displays the values utilized for various ANN parameters.

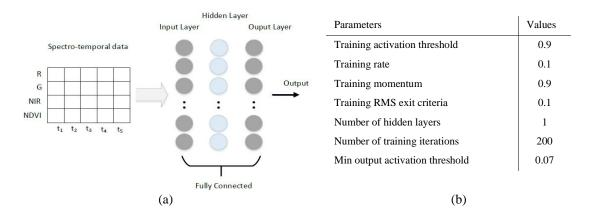


Figure 3. Illustration of input data structure and parameter selection of deep neural networks (a) ANNs with temporal features and (b) parameter selection for ANNs

3.3. Transfer learning based deep convolutional neural network

The deep convolutional neural network inspired by inception, as proposed by Minallah *et al.* [27] was the basis for the deep learning model that we aimed to build. Three temporal convolutional inception blocks, a dense layer, and a softmax layer are included in the original convolutional neural network model that was inspired by Inception. These layers are used to classify data into many categories. Parallel filters of sizes 1, 3, and 5 are utilized to create feature maps in each of the temporal convolutional inception blocks, which are then combined and sent on to the following layer. In a single temporal convolutional inception block, there are 32 filter units overall for each of the three filter sizes (1, 3, and 5), which makes it a total of 96 units. These blocks which employs 1D convolutional filters, are reason behind spectro-temporal feature learning. The convolutional filter already demonstrated their effectiveness in learning temporal characteristics [24]. The referenced model takes spectro-temporal features as input and predict the output class.

In our proposed transfer learning-based inception inspired CNN model presented in Figure 4, the model receives a $4\times5-2D$ matrix as its input, where the row represents spectral bands, while the columns are timesteps $(t_1, t_2, t_3, t_4, t_5)$ on which the images are acquired. Thus, the same pixel from numerous dates is stacked in a matrix column. In order to initialize the network, the pre-trained weights from the spectro-temporal data were employed after the convolutional block of the original network design of the Inception-inspired deep CNN was frozen. The initialized weights were then changed during the fine-tuning process so that the network could learn the specific features of the new task with limited unbalanced input. The last layers of the original model were modified with inclusion of fully connected layers in proposed model. This modified model is then trained from scratch on the limited imbalanced Spectro-temporal data for different classification classes with fine tuning of various hyper-parameters. Figures 5(a) and 5(b) shows the loss and accuracy of the TL-CNN model over hundred epochs.

For the purpose of classifying the study area, we used both our ANN and TL-CNN models to examine the raster multispectral remote sensing data that has been merged spectro-temporally. The results were then used to generate classified landcover maps of the pilot region, as depicted in Figure 6. Figure 6(a) presents classified results generated through ANN while Figure 6(b) shows classified map for TL-CNN. The results of transfer learning-based CNN implemented model are explained in results and discussion section.

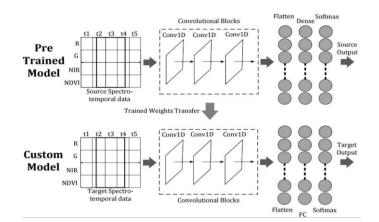


Figure 4. Transfer learning based DCNN

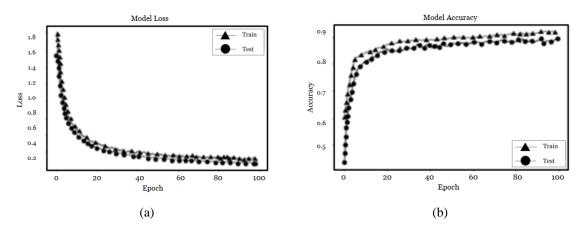



Figure 5. Model loss and model accuracy of the proposed model (a) model loss for train and test data for TL-CNN and (b) model accuracy for train and test data for TL-CNN

2.4. Accuracy Assessment

Performance of the models is measured by class-wise precision, recall, F1-score, and a weighted average of F1-score and overall accuracy [28]. Due to the unbalanced structure of the dataset, the weighted average of the F1-score is given special attention for the evaluation of the overall performance of the classifiers. Equations (1) to (4) are used to determine the precision, recall, and F1-score.



$$Overall\ Accuracy = \left(\frac{(tp+tn)}{(tp+fn+tn+fp)}\right) \tag{4}$$

In (1) to (4), t_p , f_p , f_n , and t_n , respectively, stand for true positive, false positive, false negative, and true negative.

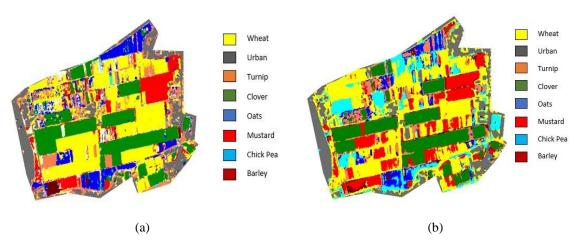


Figure 6. Land cover land use map generated through (a) ANN classified map and (b) TL-CNN classified map

4. RESULTS AND DISCUSSION

The effectiveness of the current artificial neural network and the suggested deep convolutional neural network based on transfer learning will be discussed in this section. Neural networks are incredibly effective algorithms that can be used to learn a non-linear relationship between input and desired output. The features' degree of complexity learned from the input data relates to the depth of neural networks. However, as we have limited data, therefore we have not employed depth layers, rather a single hidden layer is used in the neural network architecture. In Table 2, the classification report of the ANN model, shows that the ANN achieved 0.87 weighted average of F1-score, while classification accuracy is 0.89. The weighted average better approximates the model performance as the dataset used is imbalanced in nature. From the same table, it can also be seen that overall performance of the model in precision and recall is satisfactory, as the model achieved 0.84 and 0.86 weighted average respectively. However, for individual classes where the training data is comparatively less such as Turnip, Chickpea and Barley, the model does not perform well, as can be seen in Figures 7(a) and 7(b). Although, the urban class is also having less data, but it performed well with 0.94 and 1 precision and recall score. This is because that the urban class has different spectral reflectance, as compared to other limited data classes. The Turnip, Chickpea, and Barley classes degraded performance is because of limited training data as well the spectral overlap between these classes, which is confusing for the model to learn. For all other classes the performance of the ANN is quite satisfactory. The classification report of our implemented transfer learning-based CNN model on test set is shown in Table 3. Which shows that our TL-CNN model achieved 0.92 weighted average of F1-score and an overall classification accuracy of 0.93. The model has a good overall performance with limited data and an uneven class distribution. All the classes having similarity with the pre-trained model dataset have achieved good precision, recall and F1-score. However, the performance of the classes having different spectral reflectance values than the original pretrained model dataset, spectral similarity among themselves and also have limited number of samples are not good. The F1-score for the Chickpea class is 0.71, the least among all the classes, followed by Barley and Turnip classes, which are 0.82 and 0.83 respectively. The precision and recall score for both algorithms over individual classes is illustrated in Figures 7(a) and 7(b). The difference in support pixels of both these models is due to the fact that ANN has included some of the pixels of different classes into unclassified group, which

Performance evaluation of transfer learning based deep convolutional neural ... (Muhammad Hasanat)

is omitted. However, can be seen in ANN classified map Figure 6. The overall performance of both the models by weighted average of F1-score and classification accuracy can be seen in Figure 7(c).

Classes	Precision	Recall	F1-score	Support
Wheat	0.92	0.97	0.94	189
Urban	0.94	0.100	0.97	19
Turnip	0.100	0.37	0.54	18
Clover	0.97	0.96	0.97	262
Oats	0.84	0.93	0.88	111
Mustard	0.86	0.79	0.82	58
Chick Pea	0.40	0.80	0.53	10
Barley	0.100	0.57	0.73	11
Ac	0.89	697		
Macro Avg	0.64	0.68	0.79	697
Weighted Avg	0.84	0.86	0.87	697

Table 3. Classification results of CNN

Classes	Precision	Recall	F1-score	Support			
Wheat	0.93	0.94	0.93	191			
Urban	0.95	0.100	0.97	18			
Turnip	0.83	0.83	0.83	35			
Clover	0.97	0.97	0.97	265			
Oats	0.95	0.89	0.92	101			
Mustard	0.87	0.95	0.91	63			
Chick Pea	0.56	0.100	0.71	5			
Barley	0.93	0.74	0.82	19			
Ac	0.93	697					
Macro Avg	0.87	0.91	0.88	697			
Weighted Avg	0.94	0.93	0.92	697			
Classification Accuracy: 0.93							

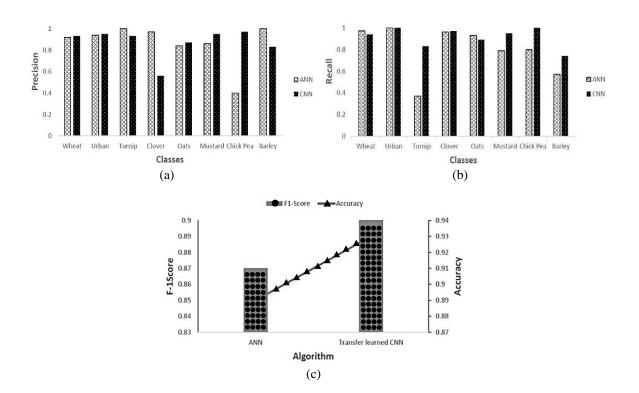


Figure 7. Precision, recall and overall accuracy of the employed models as seen in (a) graphical comparison of ANN and TL-CNN through precision, (b) graphical comparison of ANN and TL-CNN classified map, and (c) graphical comparison of F1 score and accuracy

5. CONCLUSION

In this study, the performance of a shallow artificial neural network algorithm and a convolutional neural network based on transfer learning were compared. It is determined from the experiments and findings that limited data do impact the performance of the model, however the variation in the spectral reflectance values of the various classes is more important for class distinction and model performance. Furthermore, it is also concluded that using a relatively small dataset with a machine learning model can yield satisfactory results for classes having varying spectral reflectance values, however the advantages of a transfer learning based pretrained deep convolutional neural network may be observed in this use scenario.

ACKNOWLEDGEMENTS

The project was carried out under the umbrella of National Center of Big Data and Cloud Computing (NCBC), University of Engineering and Technology, Peshawar, under the auspices of Higher Education Commission, Pakistan. We are greatly thankful to Planet INC. for their data grant which made this research possible.

REFERENCES

- [1] A. Krizhevsky, I. Sutskever, and G. E. Hinton, "ImageNet classification with deep convolutional neural networks," *Communications of the ACM*, vol. 60, no. 6, pp. 84–90, May 2017, doi: 10.1145/3065386.
- [2] R. Collobert and J. Weston, "A unified architecture for natural language processing," in *Proceedings of the 25th international conference on Machine learning ICML '08*, 2008, pp. 160–167, doi: 10.1145/1390156.1390177.
- [3] T. Gao, J. Du, L.-R. Dai, and C.-H. Lee, "Joint training of front-end and back-end deep neural networks for robust speech recognition," in 2015 IEEE International Conference on Acoustics, Speech and Signal Processing (ICASSP), Apr. 2015, pp. 4375–4379, doi: 10.1109/ICASSP.2015.7178797.
- [4] Y. Li, H. Zhang, X. Xue, Y. Jiang, and Q. Shen, "Deep learning for remote sensing image classification: A survey," WIREs Data Mining and Knowledge Discovery, vol. 8, no. 6, Nov. 2018, doi: 10.1002/widm.1264.
- [5] M. El Amin Larabi, S. Chaib, K. Bakhti, and M. S. Karoui, "Transfer learning for changes detection in optical remote sensing imagery," in *IGARSS 2019 - 2019 IEEE International Geoscience and Remote Sensing Symposium*, Jul. 2019, pp. 1582–1585, doi: 10.1109/IGARSS.2019.8900296.
- [6] S. J. Pan and Q. Yang, "A survey on transfer learning," *IEEE Transactions on Knowledge and Data Engineering*, vol. 22, no. 10, pp. 1345–1359, Oct. 2010, doi: 10.1109/TKDE.2009.191.
- [7] R. Pires de Lima and K. Marfurt, "Convolutional neural network for remote-sensing scene classification: Transfer learning analysis," *Remote Sensing*, vol. 12, no. 1, Dec. 2019, doi: 10.3390/rs12010086.
- [8] R. Thangaraj, S. Anandamurugan, and V. K. Kaliappan, "Automated tomato leaf disease classification using transfer learning-based deep convolution neural network," *Journal of Plant Diseases and Protection*, vol. 128, no. 1, pp. 73–86, Feb. 2021, doi: 10.1007/s41348-020-00403-0.
- [9] J. Chai, H. Zeng, A. Li, and E. W. T. Ngai, "Deep learning in computer vision: A critical review of emerging techniques and application scenarios," *Machine Learning with Applications*, vol. 6, Dec. 2021, doi: 10.1016/j.mlwa.2021.100134.
- [10] Z. Li, F. Liu, W. Yang, S. Peng, and J. Zhou, "A survey of convolutional neural networks: Analysis, applications, and prospects," *IEEE Transactions on Neural Networks and Learning Systems*, vol. 33, no. 12, pp. 6999–7019, 2022, doi: 10.1109/TNNLS.2021.3084827.
- [11] Y. LeCun, Y. Bengio, and G. Hinton, "Deep learning," Nature, vol. 521, no. 7553, pp. 436-444, 2015, doi: 10.1038/nature14539.
- [12] Y. LeCun, C. Cortes, C. J. C. Burges, "The MNIST database of handwritten digits," 1998. http://yann.lecun.com/exdb/mnist/ (accessed Jul. 23, 2023)
- [13] O. Russakovsky *et al.*, "ImageNet large scale visual recognition challenge," *International Journal of Computer Vision*, vol. 115, no. 3, pp. 211–252, Dec. 2015, doi: 10.1007/s11263-015-0816-y.
- [14] F. Hu, G.-S. Xia, J. Hu, and L. Zhang, "Transferring deep convolutional neural networks for the scene classification of highresolution remote sensing imagery," *Remote Sensing*, vol. 7, no. 11, pp. 14680–14707, Nov. 2015, doi: 10.3390/rs71114680.
- [15] X. Yin, W. Chen, X. Wu, and H. Yue, "Fine-tuning and visualization of convolutional neural networks," in 2017 12th IEEE Conference on Industrial Electronics and Applications (ICIEA), Jun. 2017, pp. 1310–1315, doi: 10.1109/ICIEA.2017.8283041.
- [16] J. Yosinski, J. Clune, Y. Bengio, and H. Lipson, "How transferable are features in deep neural networks?" Advances in neural information processing systems, Nov. 2014.
- [17] R. Caruana, "Learning many related tasks at the same time with backpropagation," in NIPS'94: Proceedings of the 7th International Conference on Neural Information Processing Systems, 1994, pp. 657–664.
- [18] J. Carranza-Rojas, H. Goeau, P. Bonnet, E. Mata-Montero, and A. Joly, "Going deeper in the automated identification of Herbarium specimens," *BMC Evolutionary Biology*, vol. 17, no. 1, Dec. 2017, doi: 10.1186/s12862-017-1014-z.
- [19] R. P. de Lima, A. Bonar, D. Duarte Coronado, K. Marfurt, and C. Nicholson, "Deep convolutional neural networks as a geological image classification tool," *The Sedimentary Record*, vol. 17, no. 2, pp. 4–9, Jun. 2019, doi: 10.2110/sedred.2019.2.4.
- [20] R. P. De Lima, K. Marfurt, D. Duarte, and A. Bonar, "Progress and challenges in deep learning analysis of geoscience images," in 81st EAGE Conference and Exhibition 2019, 2019, pp. 1–5, doi: 10.3997/2214-4609.201901607.
- [21] A. S. Razavian, H. Azizpour, J. Sullivan, and S. Carlsson, "CNN features off-the-shelf: an astounding baseline for recognition," in 2014 IEEE Conference on Computer Vision and Pattern Recognition Workshops, Jun. 2014, pp. 512–519, doi: 10.1109/CVPRW.2014.131.
- [22] D. Duarte-Coronado, J. Tellez-Rodriguez, R. Pires de Lima, K. Marfurt, and R. Slatt, "Deep convolutional neural networks as an estimator of porosity in thin-section images for unconventional reservoirs," in SEG Technical Program Expanded Abstracts 2019, Aug. 2019, pp. 3181–3184, doi: 10.1190/segam2019-3216898.1.
- [23] Y. Sadeh et al., "Fusion of Sentinel-2 and PlanetScope time-series data into daily 3 m surface reflectance and wheat LAI monitoring," *International Journal of Applied Earth Observation and Geoinformation*, vol. 96, Apr. 2021, doi: 10.1016/j.jag.2020.102260.
- [24] Y. Shendryk, Y. Rist, C. Ticehurst, and P. Thorburn, "Deep learning for multi-modal classification of cloud, shadow and land cover scenes in PlanetScope and Sentinel-2 imagery," *ISPRS Journal of Photogrammetry and Remote Sensing*, vol. 157, pp. 124–136, Nov. 2019, doi: 10.1016/j.isprsjprs.2019.08.018.

- [25] National Center for Big Data and Cloud Computing, "Geo survey land survey," National Center for Big Data and Cloud Computing, 2020. https://play.google.com/store/apps/details?id=com.ncbc.survey.gis&hl=en&pli=1 (accessed Jul. 23, 2023).
- [26] K. Perumal and R. Bhaskaran, "Supervised classification performance of multispectral images," Prepr. arXiv.1002.4046, 2010.
- [27] N. Minallah, M. Tariq, N. Aziz, W. Khan, A. ur Rehman, and S. B. Belhaouari, "On the performance of fusion based planet-scope and Sentinel-2 data for crop classification using inception inspired deep convolutional neural network," *PLOS ONE*, vol. 15, no. 9, Sep. 2020, doi: 10.1371/journal.pone.0239746.
- [28] W. Khan et al., "On the performance of temporal stacking and vegetation indices for detection and estimation of Tobacco Crop," IEEE Access, vol. 8, pp. 103020–103033, 2020, doi: 10.1109/ACCESS.2020.2998079.

BIOGRAPHIES OF AUTHORS



Muhammad Hasanat ^(D) ^[S] ^[S] ^[S] ^[S] ^[S] ^[C] received his BSc degree in Electrical Engineering from the University of Engineering and Technology, Peshawar, Pakistan. He is pursuing his MSc degree from the Department of Computer Systems Engineering at UET Peshawar. His primary research interest are machine learning and deep learning algorithms in Remote Sensing. He can be contacted at email imhasanat007@yahoo.com.



Waleed Khan b K s c received his B.Sc. degree in Electrical Computer Engineering from Comsats University Islamabad, Abbottabad Campus Pakistan in 2015. The MSc Degree in Computer Systems Engineering from the University of Engineering and Technology, Peshawar (UET Peshawar), Pakistan. He is pursuing his Ph.D. from the Department of Computer Systems Engineering at UET Peshawar. His main area of research involves deep learning algorithms in Remote Sensing. He can be contacted at email khanwaleed@uetpeshawar.edu.pk.





Nasru Minallah ^(D) ^(S) ^(S) ^(S) ^(S) ^(S) ^(C) received the B.Sc. degree in computer engineering from the UET, Peshawar, Pakistan, in 2004 and the M.Sc. degree in computer engineering from LUMS, Lahore, Pakistan, in 2006 and Ph.D. degree from the Communications Group, School of Electronics and Computer Science, University of Southampton, Southampton, U.K. in 2010. Furthermore, he has been a postdoctoral research fellow in France Telecom, Orange Lab, Paris. He is currently working as Associate Professor in Department of Computer Systems Engineering, University of Engineering and Technology Peshawar, Pakistan. His research interests include remote sensing, image processing, low-bit-rate video coding for wireless communications, turbo coding and detection, and iterative source-channel decoding. He can be contacted at email n.minallah@uetpeshawar.edu.pk.

Najam Aziz **D** K Is received his B.Sc and M.Sc Degrees in computer systems Engineering from University of Engineering and Technology (UET) Peshawar, Pakistan. He is pursuing his Doctorate degree from the Department of Computer Systems Engineering at UET Peshawar. Currently, he is working as a Research Assistant at National Center for Big Data and Cloud Computing (NCBC) at UET Peshawar, Pakistan. He is having research interests in data science, artificial intelligence and deep learning. His main area of research involves deep learning algorithms in the field of remote sensing and medical imaging. He can be contacted at email najamkhattak@gmail.com.



Awab-Ur-Rashid Durrani D S S S C received the B.Sc. and M.Sc. degrees in electrical engineering from Ain Shams University, Cairo, Egypt, in 1985 and 1990, respectively, and the Ph.D. degree in electrical engineering according to the channel system between Ain Shams University, Egypt, and Brunel University, U.K., in 1996. He has been a professor of electrical power engineering and Technology, Future University in Egypt, Cairo, Egypt. He has authored or coauthored more than 400 refereed journal and conference papers, 25 book chapters, and three edited books with Elsevier and Springer. His research interests include the applications of artificial intelligence, evolutionary and heuristic optimization techniques to power system planning, operation, and control. He can be contacted at email awabkhan.cse@uetpeshawar.edu.pk.