RIVM rapport 500025002/2005

Embedding soil quality in land-use planning

A.P. van Wezel, A.G.G. van der Weijden, H.J. van Wijnen, Ch. Mulder

Contact: HJ van Wijnen Laboratory for Ecological Risk Assessment harm.van.wijnen@rivm.nl

Dit onderzoek werd verricht in opdracht en ten laste van directie MNP, in het kader van project 500025, Systeemanalyse landelijk gebied, mijlpaal relatie bodemgebruik en -kwaliteit

RIVM, Postbus 1, 3720 BA Bilthoven, telefoon: 030 - 274 91 11; fax: 030 - 274 29 71

Het rapport in het kort

De rol van bodemkwaliteit in ruimtelijke ordening

Veranderingen in bodemgebruik zijn op grote schaal voorzien in Nederland. De kwaliteit van de bodem speelt echter nauwelijks een rol in de ruimtelijke ordening. Wij analyseerden de relatie tussen bodemgebruik en bodemkwaliteit, met gebruik van ecologische data en op nationaal schaalniveau.

Ondanks grootschalige veranderingen in bodemgebruik, is er nog steeds een verband tussen bodemtype en bodemgebruik. Bodembeheer, historisch bodemgebruik en de geografische situering beïnvloeden deze relatie, maar ook de invloed van bodemgebruik op verschillende bodemeigenschappen is herkenbaar. Zo wordt bodembiodiversiteit beïnvloed door de intensiteit van bodemgebruik door de landbouw. Bodemgebruik is niet altijd daar gesitueerd waar de voordelen in termen van opbrengst hoog zijn. Minder dan 20% van de akkerbouw en veeteelt is gesitueerd op ongeschikte bodem, terwijl dat geldt voor meer dan 40% van de bosbouw.

Gebiedsgericht milieubeleid biedt veel mogelijkheden om te differentiëren naar bodemgebruik, waardoor het mogelijk wordt het bodemgebruik af te stemmen op de (gewenste) bodemkwaliteit.

Trefwoorden: bodemkwaliteit; landgebruik; bodembeheer; geschiktheid; bodemeigenschappen

Abstract

Embedding soil quality in land-use planning

Changes in land use in the Netherlands are anticipated on a large scale. Soil quality, however, hardly plays a role in spatial planning, which was reason enough to analyse the relationship between land use and soil quality on a national scale using ecological data. Despite major changes in land use, the strong linkage between land use and soil type was seen to continue. Soil management practices, historical land use and the geographical situation influence the relationship between land use and soil properties; the influence of land use on several soil properties is also discernable. Thus soil biodiversity can be said to be influenced by farming intensity. Land use is not always situated in areas where benefits in terms of yield are high. Less than 20% of the arable farming and pasture is situated on unsuitable soil, whereas over 40% of the forests grow on unsuitable soil. Region-specific environmental policy offers many possibilities for differentiation according to land use. It is also possible to match occurring soil quality to both existing and desired land use.

Key words: soil quality; land-use; soil management; suitability; soil properties

Voorwoord

Het hier gerapporteerde werk is tot stand gekomen binnen het (deel) project 'Integraal Bodembeheer'. De betrokkenheid van de directie 'Bodem, Water en Landelijk Gebied' van het Ministerie van VROM bij het project was groot. We willen hier vooral Niek de Wit, Jelka Appelman en Jan Roels bedanken voor hun input. Frans Lips en Onno Knol zijn wij dank verschuldigd voor hun bijdragen in de discussie en voorbereiding van de data analyse. Tenslotte bedanken we Peter C. de Ruiter voor de rol die hij heeft gespeeld in de begeleiding van het afstudeeronderzoek van Linda van der Weijden, dat mede een basis vormde voor deze rapportage. Delen van dit rapport zijn eerder gepubliceerd in Mulder et al. (1).

Contents

Same	ivatting	6
Sumn	nary	8
1.]	Introduction	9
2.	Material and Methods	12
2.1 2.2 2.3	Data Geo-statistical analysis Coincidence of actual land-use and suitability of land-use considering criteria of yield	12 12 12
3.]	Results	15
3.1 3.2 3.3 3.4	Influence of the intensity of land-use on biodiversity of nematodes	15 16 21 21
4.]	Discussion	24
4.1 4.2	Data and method Implications in spatial planning and management of soil quality	24 25
Refer	ences	26
Anney	x 1. Soil property values per soil type	29
Anney	x 2. Soil property values per land-use type	30
Anney	3 Differences between measurements and modelling	36

Samenvatting

Het gebruik van de ruimte in Nederland is intensief. Veranderingen in bodemgebruik komen veelvuldig voor, en zijn ook voor de komende periode op grote schaal voorzien. De kwaliteit van de bodem, als substraat voor bodemgebruik, speelt nauwelijks een expliciete rol in de ruimtelijke ordening. Toch kunnen verschillende problemen rond bodemkwaliteit in relatie tot het bodemgebruik in het landelijk gebied in Nederland worden genoemd. Deels gebaseerd op de Europese bodemstrategie in wording (COM 2002 179), wordt een indicatorset voor bodemkwaliteit voorgesteld. Deze indicatoren belichten de verschillende functies van de bodem voor ecologie en menselijk gebruik. Het doel van deze studie is het in kaart brengen van de relaties tussen bodemgebruik en bodemkwaliteit om in de toekomst beter gefundeerde bodemgebruiksveranderingen te kunnen toepassen.

In deze rapportage is de relatie tussen bodemgebruik en bodemkwaliteit geanalyseerd, voornamelijk gebaseerd op gegevens uit het ecologische domein en op nationale schaal. Het actuele bodemgebruik in Nederland is beschreven door middel van de dataset 'Landelijk Grondgebruik Nederland' (LGN) van Alterra. Bodemeigenschappen zijn beschreven in de bodemkaart van Nederland. Abiotische data zijn betrokken van landsdekkende beelden in Nederland, gebaseerd op veldmetingen in het landelijk meetnet bodemkwaliteit (LMB). Voor bodembiodiversiteit is daarnaast gebruik gemaakt van additionele metingen. Ter vergelijking is een analyse gerapporteerd gebaseerd op alleen meetdata en geen geïnterpoleerde gegevens. Deze is beperkt tot de zuidelijke zandgronden in Noord-Brabant en Limburg. De gegevens voor bodemgebruik, bodemtype en bodemkwaliteit zijn gekoppeld op basis van de coördinaten.

Voor de meeste vormen van bodemgebruik, is meer dan de helft van het areaal gesitueerd op één enkel bodemtype. Ondanks grootschalige verandering van bodemgebruik in Nederland de afgelopen decennia, is er daarmee toch nog een sterk verband tussen bodemgebruik en bodemtype. Ook binnen een bodemtype, is er een duidelijk verband tussen bodemgebruik en karakteristieken van de bodem. De relatie tussen bodemgebruik en bodemeigenschappen is geanalyseerd, zowel binnen een bodemtype en voor Nederland als geheel. Wanneer de variatie van een bodemeigenschap tussen verschillende vormen van bodemgebruik binnen een bodemtype laag is in vergelijking met de variatie binnen Nederland als geheel, is dit beschouwd als een indicatie dat bodemgebruik een geringe invloed heeft of de betreffende bodemeigenschap -en vice versa. Daarnaast kreeg een eventueel systematisch verschil tussen natuur en landbouw aandacht. De relatie tussen bodemgebruik en individuele bodemeigenschappen wordt beïnvloed door bodembeheer, door historisch bodemgebruik en door de geografische situatie. Een verschil tussen bodemgebruik binnen een bodemtype is gevonden voor verschillende bodemeigenschappen, en de bodembiodiversiteit wordt beïnvloed door de intensiteit van landbouw. De geschiktheid van bodem voor akkerbouw, veeteelt of bosbouw kan geografisch gespecificeerd worden, gebaseerd op opbrengstcriteria. Het bereiken van milieudoelen en dergelijke is niet meegenomen in dit geschiktheidcriterium. Geschiktheidkaarten van Nederland voor deze vormen van landbouwkundig bodemgebruik zijn vergeleken met het actuele bodemgebruik. Bodemgebruik blijkt niet altijd daar te zijn gesitueerd waar de opbrengst hoog is. Minder dan 20% van de akkerbouw en veeteelt is gesitueerd op ongeschikte bodem, terwijl meer dan 40% van de bosbouw gesitueerd is op ongeschikte bodem.

Voor de sturing van bodemgebruik in Nederland bestaan verschillende planfiguren, i.e. ruimtelijke ordening, milieuplannen en waterbeheersplannen. In de milieuregulering bestaat de differentiatie naar bodemgebruik niet in het preventieve spoor. Gebiedsgericht milieubeleid, een veld dat aan belang wint in het Nederlandse milieubeleid, biedt meer mogelijkheden om te differentiëren naar bodemgebruik. Bijvoorbeeld in de grootschalige reconstructie van de intensieve veehouderij in de zandgebieden in Zuid- en Oost Nederland zijn er mogelijkheden om de bestaande bodemkwaliteit te laten aansluiten bij het gevraagde bodemgebruik.

Summary

In the Netherlands land is used intensively. Changes in land-use are common, and foreseen on a great scale. Soil quality as a substratum for a land-use hardly plays a role in spatial planning. Several examples of problems with soil quality related to land-use in the rural area of the Netherlands are mentioned. Partly based on the EU-paper on soil strategy, a synthesis of soil properties is proposed. The indicators highlight the various ecological and human-use related functions of soils. We analysed the relationship between land-use and soil quality, relying mainly on data from the ecological domain and at a national scale.

Actual land-use in the Netherlands is covered by the data-set LGN. Soil properties are described in the soil map of the Netherlands. Abiotic data were derived from interpolated maps of the Netherlands, based on field measurements within the framework of Dutch Soil Quality Network (DSQN) and additional plots for soil biodiversity. For an additional analysis restricted to the sandy soils in the province of Noord-Brabant and Limburg, only measured and no interpolated data are used. Data for land-use, soil type and soil quality were coupled based on their co-ordinates.

For most land-uses, over 50% of the area is located on a single soil type. Despite major changes in land-use in the Netherlands during the past decades, there is still a strong linkage between land-use and soil type. Within a soil type, there is also still a clear relation between land-use and soil characteristics. The relationship between land-use and a soil property is analysed, both per soil type and for the Netherlands overall. If the variability in a property between land-uses for a soil type is low compared to the variability for the Netherlands overall, this is an indication that land-use has a minor influence on that soil property and vice versa. In addition, we focussed on an eventual systematic difference between nature and agricultural land-uses. The relationship between land-use and individual soil properties are influenced by soil management practices, by historical land-use and by the geographical situation. However, a difference between land-uses within a soil type is observed for several soil properties. Soil biodiversity is influenced by the intensity of farming. The suitability of soil for arable farming, pastures or forestry can be modelled based on yield criteria only. Meeting environmental targets etc. is not taken into account in this suitability criterion. Suitability maps of the Netherlands for these agricultural land-uses were made and compared with the current actual land-uses arable farming, pasture or forestry. Land-use is not always situated where the benefits in terms of yield are high. Less than 20% of the arable farming and pasture is situated on unsuitable soil, whereas over 40% of the forestry is situated on unsuitable soil.

For land-use planning in the Netherlands, several planning systems exist, i.e. spatial planning, environmental planning and water management. In generic environmental planning, function attachment does not exist in the preventive track. Policy directed towards specific regions, which is a growing field in the environmental policy of the Netherlands, offers more possibilities to differentiate towards different land-uses. For example in the large-scale reconstruction of intensive livestock breeding in the sandy areas of the Netherlands, there are opportunities to match occurring soil quality with the demanded land-use.

1. Introduction

The Netherlands are a small and densely populated country, where land is used intensively. Changes in land-use are common, and foreseen on a great scale in the coming decades. Transitions from agricultural land-use to nature, from conventional to organic farming, a more extensive agriculture, the combinations of several functions within an area (multiple land-use), and urbanisation, are examples of the foreseen changes. The realisation of these intentions depends amongst others on the availability and affordability of land. Contrary to earlier times, soil quality as a substratum for a land-use hardly plays a role in spatial planning. Yet, confidence in the suitability of the soil quality for the foreseen land-use is high.

Large parts of the Netherlands belong to the deltas of the rivers Rhine, Meuse, Eems and Scheldt, with fertile soils. Nevertheless, several examples of problems in soil quality related to land-use in the rural area of the Netherlands can be mentioned. After long-term and intensive agriculture entirely devoted to the cultivation of potatoes in the 'Veenkoloniën' (north-east of the Netherlands), there are currently problems with wind erosion. In the west part of the Netherlands, livestock farming has a practice of long-term drainage of peat resulting in large-scale soil compaction and peat oxidation. Although growing bulbs is economically attractive (making the use of pastures in order to grow bulbs for one season a common practice), the breaking of pastures leads to problems related to run-off of phosphate to surrounding surface water. Also maize cropping forces a depletion of carbon in the macroorganic fractions (2), which can only be recovered after a decade of pasture. In the wet parts of the Netherlands that are to be used for reforestation and development of nature, the environmental condition is insufficient to let nature develop as intended (3). Calculations for Gelderland – a province in the middle of the Netherlands- showed that at maximum, halve of the planned area for nature development is on soils where nutrient contents are too high to develop the type of ecosystem aimed at (unpublished results). The availability of nitrogen is the main problem, even after long term nature management measures. Approximately 75% of the current agriculture in sandy soils is on soils that are vulnerable to the leaching of nitrate, phosphate and pesticides. This limits the possibility to meet the requirements of 'Good Agricultural Practice', and thus the transition to sustainable agriculture. The given examples show that consideration of soil quality should be incorporated in land-use planning.

Land-use sets demands on soil quality, and otherwise influences soil quality (Figure 1). If soil quality is sub-optimal for the actual or foreseen land-use, benefits might be lowered or costs higher than aimed at. The effects of land-use on soil quality can also affect soil quality and land-use elsewhere or in the future. Soil quality can be defined in three domains, i.e. ecological, economical and social-cultural. Each domain contains several stocks, consisting of independent properties. These can be concerned as a quantity, with inflow and outflow rates coupled to the renewability of the stock. A property has an actual value, and often a target value like a reference state or a policy goal. A synthesis of stocks and properties that are considered important for analysing the relationship between land-use and soil quality is given in Table 1. The choice is partly based upon the relevant topics discerned in the EU-paper on soil strategy (4). The indicators highlight the various ecological and human-use related functions of soils.

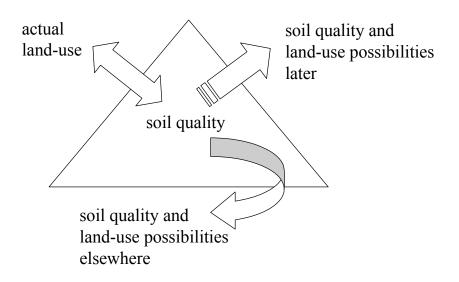


Figure 1. Mutual relationship between land-use and soil quality. An actual change in soil quality might influence soil quality and land-use possibilities later or elsewhere.

To optimise land-use and to prevent transfer of diminished quality to later or elsewhere, actual and future land-use choices could be co-determined by soil quality. If problems with soil quality are foreseen, one can seek for another spatial planning or improved soil management. Land-use in the Netherlands is driven by economical, technological, demographical and social-cultural developments. These factors can be used to model future land-use needs (5,6). Arguments of soil, water and environmental quality should be considered together with these factors. This paper aims at clarifying the relationship between land-use and soil quality, relying mainly on data from the ecological domain and at a national scale.

Domain	Stock	Property
Ecology	Soil fertility	Soil organic matter
		Organic nitrogen
		Net soil phosphate load
	Soil biodiversity	Biomass and biodiversity earthworms Biomass and functional diversity nematodes Biomass and feeding guilds micro-arthropods
	Soil structure	Biomass and activity bacterial population Biomass arbuscular mycorrhizal (AM) fungi Granular size
		Bulk density Soil compressibility % Si
		Surface erodability
	Soil hydrology	Groundwater level
		Water retaining capacity
	Soil chemistry	Brackishness \sum (heavy metals) \sum (biocides)
		\sum (persistent organic pollutants) pH
		multi-substance PAF by pollution ¹ CEC
Economy	Economic value	Price of land
	Costs of use	Labour duration
		Material costs
	Benefits of use	Material yield
Culture	Archaeology	Suspected catches/area × rareness
	Morphology	Scale of use
	~	Soil structure associated to (historical) use
	Soil-related	Employment in agriculture
	employment	Employment in nature
		Employment leisure industry
	Geological values	Geological structures

Table 1. Relevant stocks and properties to describe soil quality.

¹For explanation on potentially affected fraction see (7)

2. Material and Methods

2.1 Data

Actual land-use in the Netherlands is covered by the data-set LGN (www.lgn.nl), mainly based on remote sensing. Land-use in the year 2000 is given at a resolution of 25 m x 25 m. Per area one dominant land-use is given, multifunctional land-use is not included. Soil properties are described in the soil map of the Netherlands 1:250000 (8).

Abiotic data were derived from interpolated maps of the Netherlands, based on field measurements within the framework of Dutch Soil Quality Network (DSQN). DSQN is a monitoring infrastructure designed in 1993 to obtain information regarding soil status and trends. It covers a sample selection representing 70 % of the surface area of the Netherlands. Each complete sampling takes five successive years, and comprises 200 units, mainly farms. The sampling design comprises 20 farms acting as pseudo-replicates of land-uses and soil types. Biodiversity is regarded as an integrative indicator for soil quality, as both the taxonomic and the functional diversity are affected by environmental stressors. Nematodes (Figure 2) were sampled since 1993, in 1997 additional variables were included like nitrifying activity, diversity of microbial functions (9,10), abundance and diversity of earthworms, enchytraeids and micro-arthropods (10,11). Next to the DSQN sample points, for soil biodiversity 100 additional plots outside DSQN have been sampled, e.g. biological farms, nature areas and polluted areas. Together with the measurement of soil biodiversity, information was gained on the intensity of the agricultural land-use. The influence of the intensity of land-use on soil quality is analysed based on measured data only, as we do not dispose on a country covering database on the intensity of land-use. An overview of the type of data underlying the (interpolated) country-covering analyses is found in Table 2.

For an additional analysis restricted to the sandy soils in the provinces of Noord-Brabant and Limburg in the southern part of the Netherlands, only measured and no interpolated data are used (data from 12-17). The analysis was performed on the Pleistocene sandy soils, further subdivided in podzol, anthrosol, fluvisol and regosol. Land-uses concerned are pasture, pasture and maize, arable farming, horticulture, agriculture, forest and nature. Because of the different underlying data-sources, various classifications of land-use are used.

2.2 Geo-statistical analysis

Data for land-use, soil type and soil quality were coupled based on their coordinates. When necessary, due to differences in resolution, high-resolution files were scaled down to lower resolution. Analyses were performed using GIS software and SPSS. Relationships between land-use and soil properties were analysed per soil type and over the Netherlands as a whole.

2.3 Coincidence of actual land-use and suitability of land-use considering criteria of yield

Suitability of soils for agricultural land-use is calculated based on the available data and criteria on suitability (18). The criteria on suitability are mainly based upon considerations of

yield. The suitability of soil for a certain land-use is compared with the actual land-use for arable farming, livestock farming and forestry.

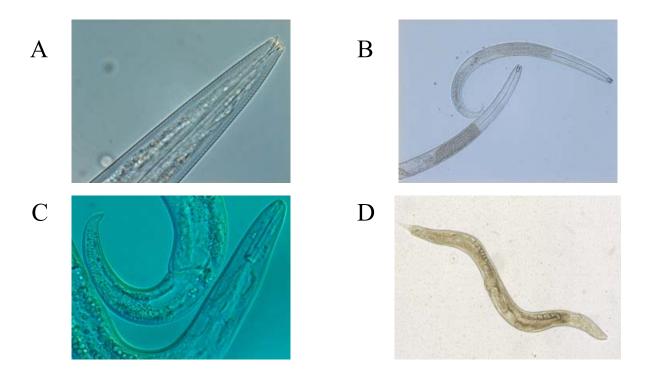


Figure 2. Nematodes, indicators for soil quality and land management (18-21), can be identified both morphologically or taxonomically to either genus/species lever, r-K life strategy or feeding habits. A) Bacterial feeding genus Chiloplacus, the nematode is about 0.6 mm long; B) Predator nematode Clarkus papillatus, the length is about 1 mm; C) Plant feeding genus Paratylenchus, about 0.4 mm; D) Bacterial feeding nematode Pristionchus lheritieri, about 1 mm (LM-photos by Hanny van Megen).

Land-use	Soil types	Soil properties
bulb fields	peat	pH
maize	sand with peat underneath	organic matter content
pastures	marine clay	groundwater table
agricultural peatlands	sandy soils	soil compressibility
potatoes	river clay	potentially affected fraction by
orchards	sand dunes	heavy metals, PAF ¹
glasshouse / horticulture	loamy soil	nematode diversity
beets		
cereals		
other crops		
natural herbaceous vegetation		
(pioneer) yellow dune		
complexes		
dune scrub complexes		
maritime heath (Empetrion)		
coniferous woods		
deciduous woods		
heath (cf. Vaccinio-Callunetum)		
heath (cf. Genisto-Callunetum)		
bog (Oxycocco-Sphagnetea)		
forested fen (mainly birch carr)		
reed marsh (Phragmition)		
flooded woods (Alnion)		
back-shore marshes		
¹ For explanation on potentially	affected fraction see (7)	

Table 2. List of land-use types, soil types and soil properties that were used for the analyses.

3. **Results**

3.1 Relation between land-use and soil type in the Netherlands

Agricultural land-uses occupy the largest part of the area in the Netherlands, with pastures being the dominant land-use type. From the agricultural land-use types, the arable farms are mainly located on marine clay, whereas pastures and maize can be found mainly on sandy soils in the eastern and southern part of the country (Table 3). Non-agricultural land-uses are located on several soil types, dependent on the type of vegetation. Backshore marshes, for example, occur on marine clays, whereas woodlands and dry heathlands mainly occur on sandy soils. Bogs, mires and freshwater marshes are located mostly on peat.

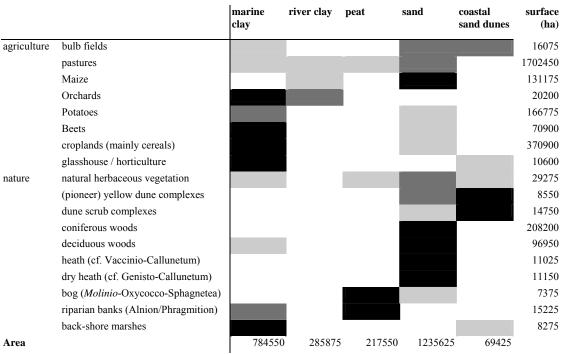


Table 3. Spatial analysis of the distribution of land-uses and soil types in the Netherlands. Black cells: >50% of the land-use is occurring on this given soil type; dark grey: 25%-50% and light grey: 10%-25%. Vegetation units according to Schaminée et al. (22,23).

For most land-uses considered, over 50% of their area is located on a single soil type. Thus, despite the fact that there have been major changes in land-use during the past decades, there is still a strong linkage between land-use and soil type. Within a soil type, there is also a clear relation between land-use and soil characteristics, as shown in Figure 3 for some sandy soils.

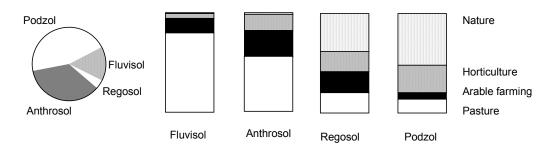


Figure 3. Relation between land-use and soil characteristics within the Pleistocene sandy soils in Noord-Brabant and the northern part of Limburg (fields represent relative areas).

3.2 Relation between land-use and individual soil properties

The relationship between land-use and a soil property is analysed for each soil type separately and for the Netherlands overall. If the investigated variation in a soil property A is low within a soil type x, when compared to the variation in property A over all areas, it indicates that soil property A is relatively little influenced by the type of land-use (Figure 4). When the variation in soil property B between land-uses within a soil type x is high and comparable to the variation over all areas, this might indicate that soil property B is influenced by land-use (Figure 5). A given number of land-uses are required per analysis. In addition, we focused on a possible systematic difference in soil property between nature and agricultural land-uses.

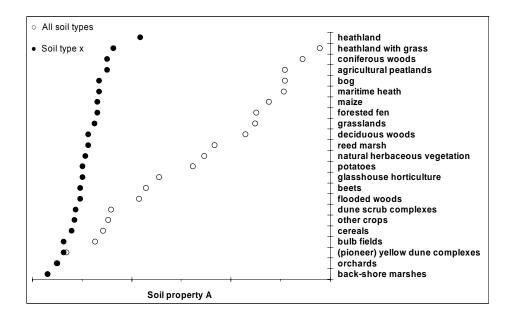


Figure 4. Hypothetical variation: the soil property is low between land-uses in soil type x compared to all soil types together (all areas), indicating a minor influence of land-use on the soil property A.

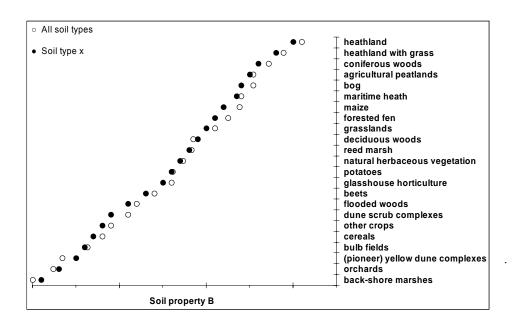


Figure 5. The variation in the soil property B between land-uses within a soil type x is high and comparable to the variation over all areas, indicating that the soil property is influenced by land-use.

An examination of the actual variation in soil properties for all soils together, and for each soil type separately, shows that in general the variation in *all* soils is larger than the variation per individual soil type (Figure 6). Especially for soil acidity and for organic matter content, the variations between soil types become much larger than those between land-use types. Soil nematode diversity and PAF seem to rely more on land-use. The variations in these soil properties are also similar to those for all soils together. There are still soil types that clearly deviate from other soils in respect to these properties. Especially loamy soils and peat show higher nematode diversity than sand dunes and marine clays do. Moreover, peat has the highest Potentially Affected Fraction (PAF).

Average soil properties such as acidity and organic matter content can differ up to 3 orders of magnitude between the main soil types in the Netherlands (Figure 6; Annex 1). Other soil properties show less variation between soils. Peaty soils have a relatively low pH and nematode diversity, but high organic matter content, high groundwater table, high soil compressibility, and the aforementioned highest PAF. On the contrary, sandy soils (with a rather a comparably low pH) have a high nematode diversity, low organic matter content, low groundwater table, low compressibility, and low PAF. Clay-rich soils have properties somewhere in between peat and sandy soils. Loamy soils are similar to sandy soils, although the pH is higher, the organic matter content lower and the groundwater table much lower.

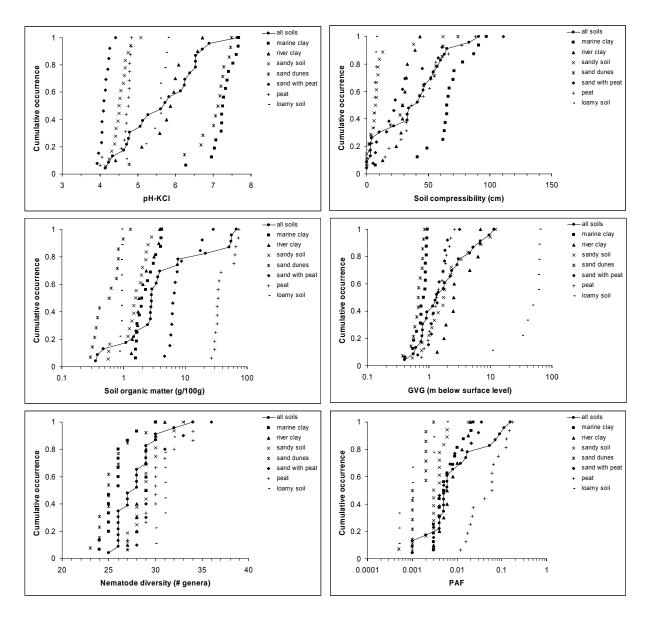


Figure 6. Variation in soil-property values for all soils together and for each soil type separately. Points in the graphs are average values for each land-use type.

Acidity

Soil acidity varies between a pH of 3.0 and 8.0, 5 orders of magnitude, when all soil types are taken into account (Figure 7). For each soil type separately, the variation is generally less then 2 orders, except for maritime sand dunes (Ca^{2+} -enriched), and river clay where variation is over 3 orders of magnitude. The pH in areas with deciduous woods and heathlands is generally lower than in agricultural areas. For the analysis with measured data only on sandy soils in the southern part of the Netherlands, pH is significantly lower in nature than in agricultural land-uses. The interpolated data from Figure 7, however, do not reflect the custom of using lime in agricultural land-uses that would normally result in a higher pH.

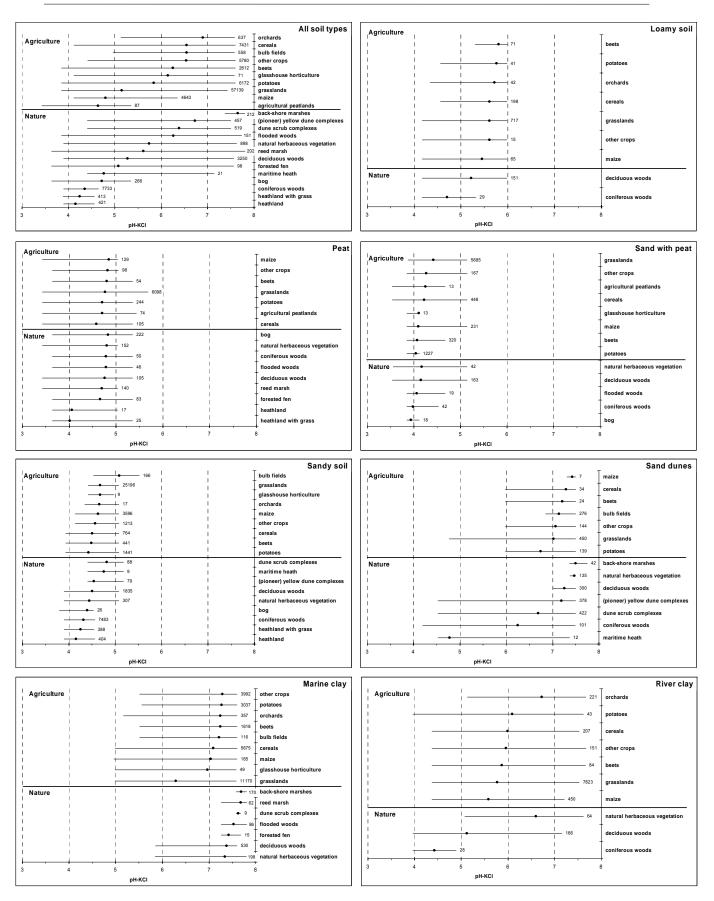


Figure 7. Average soil pH for the Netherlands overall (all soil types) in relation to land-use, and for each soil type separately. Ranges indicate the 5th and 95th percentile. Numbers in the graphs indicate the number of samples used for the calculation.

Groundwater tables

Along an inland gradient from the coast to the south-east of the Netherlands, groundwater tables show large variability over all areas in the delta (40 to 1200 cm below surface level), as well as per soil type (Annex 2). Marine clay and maritime sand dunes always show shallow groundwater tables, related to their location in the west of Holland. Variations in groundwater table per soil type are the highest for river clay and sandy soil, for the latter soil type dry heathlands and pine plantations show the lowest tables. Variability – in time - in the groundwater table within a certain land-use per soil type may be high. For loamy and peat-related soils, agricultural land-uses show generally a lower groundwater table than other land-uses, as a result of drainage practices.

Soil compressibility

Soil compressibility varies grossly between 0 and 100 cm over all areas (Annex 2). The variability per soil type is comparable, although the actual compressibility as well as the variability is lower for sandy soil, loamy soil and river clay. Only for sand dunes there is a clear distinction in the compressibility associated with agricultural land-uses, which is higher than in the nature land-uses. For peat, pasture shows the highest compressibility within the agricultural land-uses.

Soil organic matter content

The soil organic matter content (SOM) varies over all areas between 0.3 to 67% (Annex 2). The variability over all areas is mainly caused by differences in soil type, not in land-use. Aside peat-related landscapes, the variation in SOM between different land-uses is generally very low. The result for Noord-Brabant and the northern part of Limburg shows a significant decrease in SOM for agricultural land-uses.

Nematode diversity

Nematode diversity, expressed as the number of genera, show low variability in all soil types (Figure 6; Annex 2). The variability of nematode diversity per soil type is comparable with the variability for all areas. For peat soils, the agricultural land-uses show somewhat lower diversity than nature land-uses, whereas for sandy soil, agricultural land-uses show higher nematode diversity than nature shows. Such a distinction is not evident for the other soil types. The nature land-uses in sandy soil are merely Scots pine plantations and the observed shift may be explained by a shift in soil acidity (24), resulting in a higher fungal abundance. Fungi play an important role in soil biodiversity, and are sensitive to acidification, eutrophication and land management as soil tillage (24-26).

Potentially affected fraction by heavy metals

The variability in the potentially affected fraction by heavy metals, PAF, is high for peat and moderate for sand with peat underneath. This is explained for a major part by historical contamination. For all other soil types it is low. The results for Noord-Brabant and the northern part of Limburg show for cadmium, chromium, copper and zinc that metal levels are significantly lower in nature than in agricultural land-use. However, also in this dataset historical contamination by smelters is of influence on the analysis.

In conclusion, analyses on the relationship between land-use and individual soil properties are influenced by soil management practices (such as liming and drainage), by historical land-use (metal contamination) and by the geographical situation (groundwater). Therefore, a prototypic situation as depicted in Figure 5 is exceptional. Nevertheless, a difference between land-uses within a soil type is observed for several soil properties.

3.3 Influence of the intensity of land-use on biodiversity of nematodes

Soil biodiversity is influenced by the intensity of farming as shown in Figure 8. A more extensive overview and modelling of the effects of organic, conventional and intensive management in sandy pastures on functional diversity is described in (19). The total number of taxa is low for all types of nematodes in very intensive pastures (intensive+). The number of nematode taxa is increased for bacterial-feeders and decreased for plant- and hyphal-feeders in intensive farming compared to organic or extensive farming.

A higher soil biodiversity in plots with a biodynamic or bioorganic farming system compared to plots with a conventional farming was described by Mäder et al. (27). Soil biodiversity is often regarded as an integrative indicator for soil quality, as it is influenced by variable stress. Soil microbes and soil fauna strongly affects the composition of natural vegetation (27-31), and including its role might enhance the success of nature restoration projects.

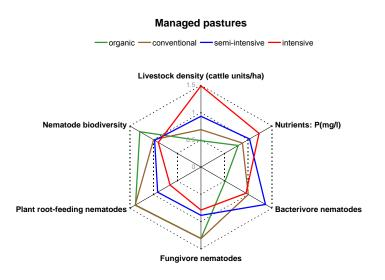


Figure 8. Web-diagram of the influence of the intensity of farming on soil properties with emphasis on soil biology. Clock-wards, the axes stand for the yearly amount of livestock, the dry P content, the different types of nematodes (bacterial-, hyphal- and plant-feeders), and their number of taxa. Weighted averages according to farming regimes (n = 134).

3.4 Requirements of land-use towards soil quality

The suitability of soil for arable farming, livestock farming or forestry can be modelled according to (32). The suitability is based on yield criteria only; meeting environmental targets is not taken into account. Suitability maps of the Netherlands for these agricultural land-uses were made and compared with the actual land-uses arable farming, livestock farming or forestry (Figure 9). It can be concluded that land-use is not always situated where the soil is suitable and benefits in terms of yield are high.

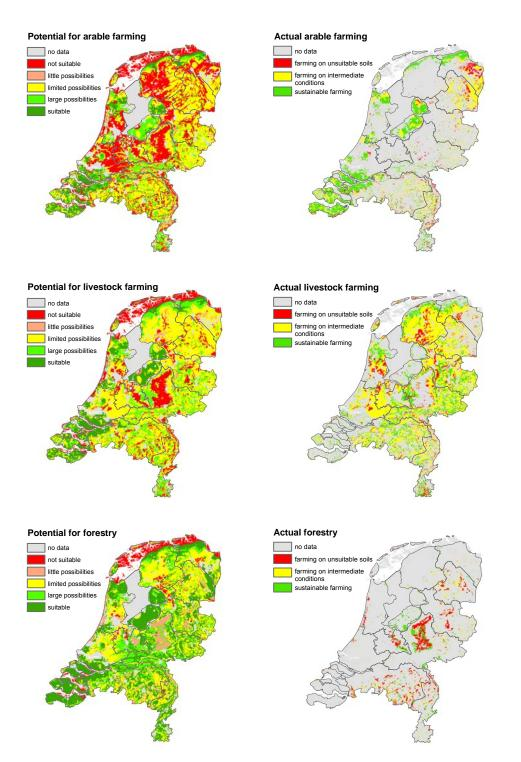


Figure 9. Suitability maps of the Netherlands for arable farms, livestock farms and forestry (three maps on the left-hand side) and suitability maps which were confronted with present land-use (three maps on the right-hand side).

Less than 20% (1500 km²) of all arable farming in the Netherlands is situated on unsuitable soil, whereas more than 40% (4000 km²) of all arable farming is located on suitable soils (Figure 10). More than 80% of all suitable soils, however, are actually used for arable farming (Figure 11). This means that, probably, arable farming on less suitable soils is only done because the suitable soils are already occupied. This might be explained by the gains that can be made in arable farming. Over 40% of the forestry is situated on unsuitable soil, which can be explained by the relative low gains that are to be made in forestry, so forestry cannot displace economically more powerful functions. Livestock farming is in between.

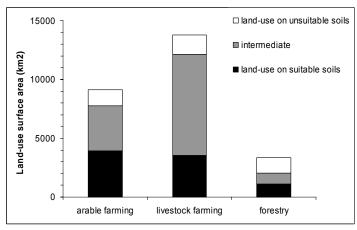


Figure 10. Actual surface area of three agricultural land-uses in the Netherlands (arable farming, livestock farming and forestry), compared to the suitability of the soil for that particular land-use based on optimal yield. Suitable soils were classes BC and C (see Figure 11), intermediate soils were class B and unsuitable soils were classes A and AB.

Soils that are most suitable for livestock farming are mainly used for arable farming (Figure 11). When soil suitability for livestock farming is intermediate, then livestock farming is mainly practiced. Soils that are unsuitable for livestock farming are used for forestry and nature. So, priority is given to arable farming. Forestry only occurs on less suitable soils.

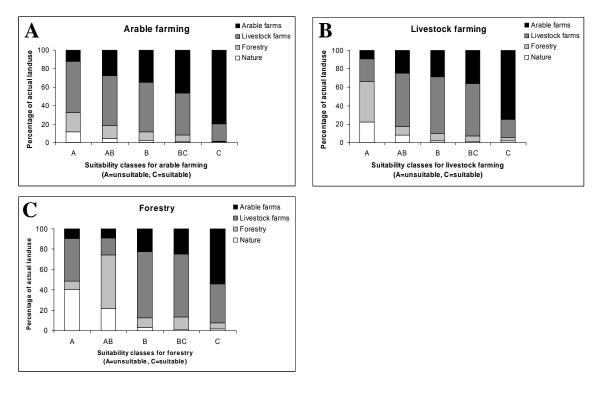


Figure 11. Suitability classes of soils for four land-use types. A. Suitability of soils for arable farming. B. Suitability of soils for livestock farming. C. Suitability of soils for forestry.

4. Discussion

4.1 Data and method

The results described here are based on analyses using interpolated data, or measured data only. For the soil properties pH and soil organic matter content, the distribution of the measured and interpolated data are compared (Annex 3). The distributions of the interpolated data are smaller; the standard deviation is lower. Therefore, relationships with land-use can be more explicit using interpolated data. Where the analyses could be compared based on both interpolated and measured data - i.e. pH, SOM and heavy metals - it can be concluded that where locally measures are taken to influence soil properties such as liming and drainage, measured data are more useful for the analysis than interpolated data. The DSQN is designed on a good coverage over the Netherlands, however not all land-uses are evenly covered. Agricultural land-uses are covered well, nature as main land-use is covered less.

The LGN data on land-use, used for the analyses on interpolated data, are recent data. If landuse is recently changed, the historical influence of other land-uses is not incorporated in the analysis. Also, multifunctional land-use and the intensity of land-use are not taken into account, due to absence of underlying data. Finally, influence of surrounding land-use as an explaining factor for soil quality is not incorporated in the analysis. In this report the empirical relationship between land-use and soil quality is described. However, soil management such as tillage, cropping pattern, use of pesticides and fertiliser are important keys for soil quality. See for example Neff et al. (33) who show the influence of nitrogen addition on the dynamics of soil organic carbon fractions. Unfortunately our analysis did not include soil management, for lack of country-covering data.

We used data on soil properties and on land-use, for an empirical description of the relationship between both variables. The absence or presence of an empirical relationship does not *per se* point to a causal relationship. We are not able to discern the influence land-use has on a given soil property, from the fact that a specific land-use for a certain location is often chosen just because of the soil properties of that particular place. In other words, due to the high correlation, what can be considered as the dependent variable? By analysing both for all areas as well as per soil type, these drawbacks have partly been taken away (see Figure 5).

Country-covering data were only available for some of the properties mentioned in Table 1, so a true integral analysis including economical and social-cultural aspects could not be made. The data used represent physical, chemical and biological soil quality. The nematode diversity or soil biodiversity is often regarded as an integrative soil indicator (20-21). The analysis here showed that nematode diversity shows variability between different types of land-use, which is comparable with the variation over all areas, apart from clayey soils. This indicates that nematode diversity is indeed influenced by land-use. Soil biodiversity seems useful for distinction between intensive and extensive farming. Nematode diversity is associated with quality and quantity of SOM. SOM can be measured against lower costs than soil biodiversity. Therefore, a combined or tiered approach seems sensible.

4.2 Implications in spatial planning and management of soil quality

For land-use planning in the Netherlands, several planning systems exist, i.e. spatial planning, environmental planning and water management. Van der Vlist (34) describes the history, characteristics and dominant practices of the various systems. He points out that environmental planning uses strategies such as separation of different land-uses, end-of-pipe and environmental licences that are well suited for industrial and urban pollution but not for the rural area and its diffuse emissions. In generic environmental planning, function attachment does not exist in the preventive track, and only recently it is embedded in the curative track for soil (35). The different planning systems offer several possibilities to regulate agricultural land-use, but there is no total coverage. Policy directed towards specific regions, which is a growing field in the environmental policy of the Netherlands, offers more possibilities to differentiate towards different land-uses. For example in the large-scale reconstruction of intensive livestock breeding in the sandy areas of the Netherlands, there are opportunities to match occurring soil quality with the demanded land-use.

References

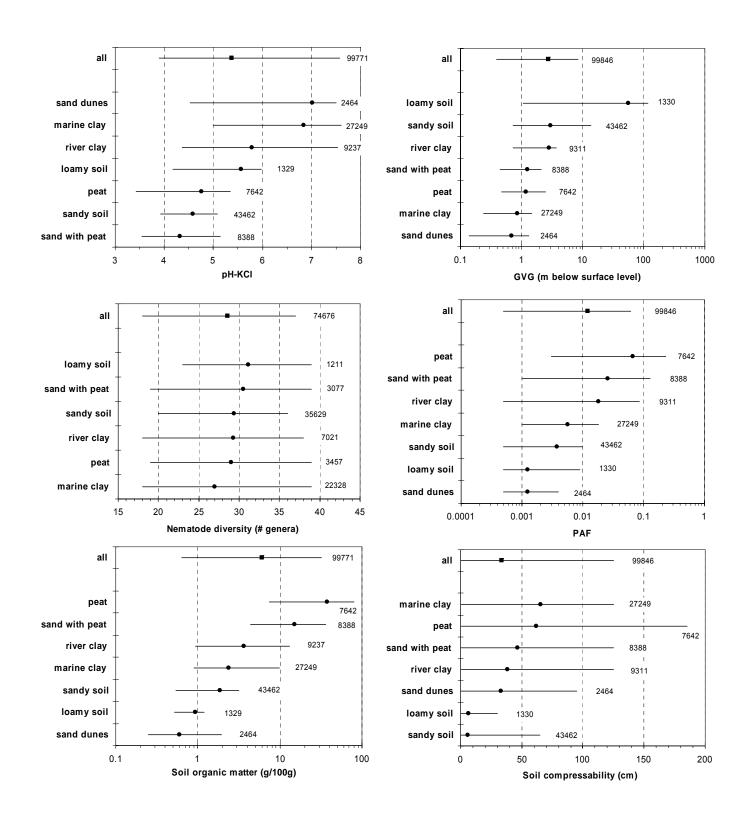
- 1) Mulder, Ch., Van Wezel, A.P. and Van Wijnen, H.J. 2005. Embedding soil quality in the planning and management of land use. Intern. J. Biodiv. Sci. Management 1, 1-8.
- 2) Römkens, P.F.A.M., Van der Plicht, J. and Hassink, J. 1999. Soil organic matter dynamics after the conversion of arable land to pasture. Biol. Fertil. Soils 28, 277-284.
- Joosten, H. 1994. Turning the tides: experiences and perspectives of mire conservation in The Netherlands. In: Mires and Man, Mire conservation in a densely populated country. Grünig, A. (ed.). Swiss Federal Institute for Forest, Snow and Landscape Research, Birmendorf, pp. 300-310.
- 4) EU 2002. 'Towards a thematic strategy for soil protection'. Decision #1600/2002/EC of the European Parliament.
- Schotten, K., Goetgeluk, R., Hilferink, M., Rietveld, P. and Scholten, H. 2001. Residential construction, land use and the environment. Simulations for the Netherlands using a GIS-based land use model. Environ. Mod. Assess. 6, 133-143.
- 6) Rapport, D.J., Costanza, R. and McMichael, A.J. 1998. Assessing ecosystem health. Trends Ecol. Evolut. 13, 397-402.
- 7) Klepper, O., Bakker, H., Traas, T.P. and Van de Meent, D. 1998. Mapping the potentially affected fraction (PAF) of species as a basis for comparison of ecotoxicological risks between substances and regions. J. Hazard. Mat. 61, 337-344.
- Steur, G.G.L., De Vries, F. and Van Wallenburg, C. (eds). 1985. Soil map of the Netherlands 1:250000. A short description of the mapunits. Stiboka, Wageningen (In Dutch).
- 9) Bloem, J. and Breure, A.M. 2003. Microbial indicators. In Bioindicators and biomonitors: principles, concepts and applications. Markert, B.A., Breure, A.M. and Zechmeister, H.G. (eds.). Elsevier Science, Oxford, pp. 259-282.
- 10) Mulder, Ch., Cohen, J.E., Setälä, H., Bloem, J. and Breure, A.M 2005. Bacterial traits, organism mass, and numerical abundance in the detrital soil food web of Dutch agricultural grasslands. Ecol. Lett. 8, 80-90.
- 11) Breure, A.M., Rutgers, M., Bloem, J., Brussaard, L., Didden, W.A.M., Jagers op Akkerhuis, G., Mulder, Ch., Schouten, A.J. and Van Wijnen, H.J. 2003. Ecologische kwaliteit van de bodem. RIVM report 607604005, Bilthoven, The Netherlands (In Dutch).
- 12) Wiersma, D., Van Goor, B.J. and Van der Veen, N.G. 1985. Inventarisatie van Cadmium, Lood, Kwik en Arseen in Nederlandse gewassen en bijbehorende gronden. AB-DLO report 8-85, Haren, The Netherlands (In Dutch).
- 13) Van Toor, C.H. and Van der Vleuten, C.W.J.M. 1990. Rappport van het onderzoek naar de gehalten aan cadmium, koper, lood en zink in Nederlandse landbouwgronden. BGGO, Oosterbeek, The Netherlands (In Dutch).
- 14) Van Duijvenbooden, W., Van Driel, W. and Willems, W.J. 1994. Resultaten van een onderzoek naar de mogelijke opzet van een Landelijk Meetnet Bodemkwaliteit. Coordinatie-commissie voor metingen in het milieu. Bilthoven, The Netherlands (In Dutch).
- 15) Groot, M.S.M., Bronswijk, J.J.B., Willems, W.J., De Haan, T. and Del Castilho, P. 1996. Landelijk meetnet bodemkwaliteit; Resultaten 1993. RIVM report 714801007, Bilthoven, The Netherlands (In Dutch).
- 16) Groot, M.S.M., Bronswijk, J.J.B. and Van Leeuwen, T.C. 1997. Landelijk meetnet bodemkwaliteit, Resultaten 1994. RIVM report 714801017, Bilthoven, The Netherlands (In Dutch).

- 17) Postma, S. and Busink, E.R.V. 1996/1997. Uitvoering nulmetingen provinciaal meetnet bodemkwaliteit Noord-Brabant. Rapportage fase 2+4. CSO, Bunnik (In Dutch).
- 18) Schouten, A.J., Bloem, J., Didden, W., Jagers op Akkerhuis, G., Keidel, H. and Rutgers, M. 2002. Bodembiologische indicator 1999. Ecologische kwaliteit van graslanden op zandgrond bij drie categorien melkveehouderijbedrijven. RIVM report 607604003, Bilthoven, The Netherlands (In Dutch).
- 19) Mulder, Ch., De Zwart, D., Van Wijnen, H.J., Schouten, A.J. and Breure, A.M. 2003. Observational and simulated evidence of ecological shifts within the soil nematode community of agroecosystems under conventional and organic farming. Funct. Ecol. 17, 516-525.
- 20) Yeates, G.W. 2003. Nematodes as soil indicators: functional and biodiversity aspects. Biol. Fertil. Soils 37, 199-210.
- 21) Mulder, Ch., Dijkstra, J.B. and Setälä, H. 2005. Nonparasitic Nematoda provide evidence for a linear response of functionally important soil biota to increasing livestock density. Naturwissenschaften 92, 314-318.
- 22) Schaminée, J.H.J., Weeda, E.J. and Westhoff, V. 1995. De vegetatie van Nederland. Deel
 2. Plantengemeenschappen van wateren, moerassen en natte heiden. Opulus Press, Uppsala-Leiden, 360 pp .(In Dutch).
- 23) Schaminée, J.H.J., Stortelder, A.H.F. and Weeda, E.J. 1996. De vegetatie van Nederland. Deel 3. Plantengemeenschappen van graslanden, zomen en droge heiden. Opulus Press, Uppsala-Leiden, 356 pp. (In Dutch).
- 24) Mulder, Ch., Van Wijnen, H.J. and Van Wezel, A.P. 2005. Numerical abundance and biodiversity of below-ground taxocenes along a pH gradient across the Netherlands. J. Biogeogr. 32, 1775-1790.
- 25) Mulder, Ch., Breure, A.M. and Joosten, J.H.J. 2003. Fungal functional diversity inferred along Ellenberg's abiotic gradients: Palynological evidence from different soil microbiota. Grana 42, 55-64.
- 26) Jansa, J., Mozafar, A., Anken, T., Ruh, R., Sanders, I.R. and Frossaard, E. 2002. Diversity and structure of AMF communities as affected by tillage in a temperate soil. Mycorrhiza 12, 225-234.
- 27) Mäder, P., Fließbach, A., Dubois, D., Gunst, L., Fried, P. and Niggli, U. 2002. Soil fertility and biodiversity in organic farming. Science 296, 1694-1697.
- 28) Klironomos, J.N. 2002. Feedback with soil biota contributes to plant rarity and invasiveness in communities. Nature 417, 67-70.
- 29) Mulder, Ch., Van Wijnen, H.J., Den Hollander, H.A., Schouten, A.J., Rutgers, M. and Breure, A.M. 2004. Reference assemblages for soil ecosystems: Evaluating functions and services. RIVM report 607604006, Bilthoven, The Netherlands.
- 30) Wardle, D.A., Bardgett, R.D., Klironomos, J.N., Setälä, H., Van der Putten, W. and Wall, D.H. 2004. Ecological linkages between aboveground and belowground biota. Science 304, 1629-1633.
- 31) Kardol, P., Bezemer, T.M., Van der Wal, A. and Van der Putten, W.H. 2005. Successional trajectories of soil nematode and plant communities in a chronosequence of ex-arable lands. Biol. Conserv. 126, 317-327.
- 32) Boogaard, H.L. and Otjens, A.J. 2000. Gebruikershandleiding BODEGA 2.1./1.0: een digitaal kennissysteem voor het bepalen van de bodemgeschiktheid voor akker-, weideen tuinbouw. Alterra-report 008, Wageningen, The Netherlands (In Dutch).
- 33) Neff, J.C., Townsend, A.R., Gleixner, G., Lehman, S.J., Turnbull, J. and Bowman, W.D. 2002. Variable effects of nitrogen additions on the stability and turnover of soil carbon. Nature 419, 915-917.

- 34) Van der Vlist, M.J. 1998. Land use planning in the Netherlands; finding a balance between rural development and protection of the environment. Landscape and Urban Planning 41, 135-144.
- 35) Dutch Parliament 2001/2002, 28199 nr.1.

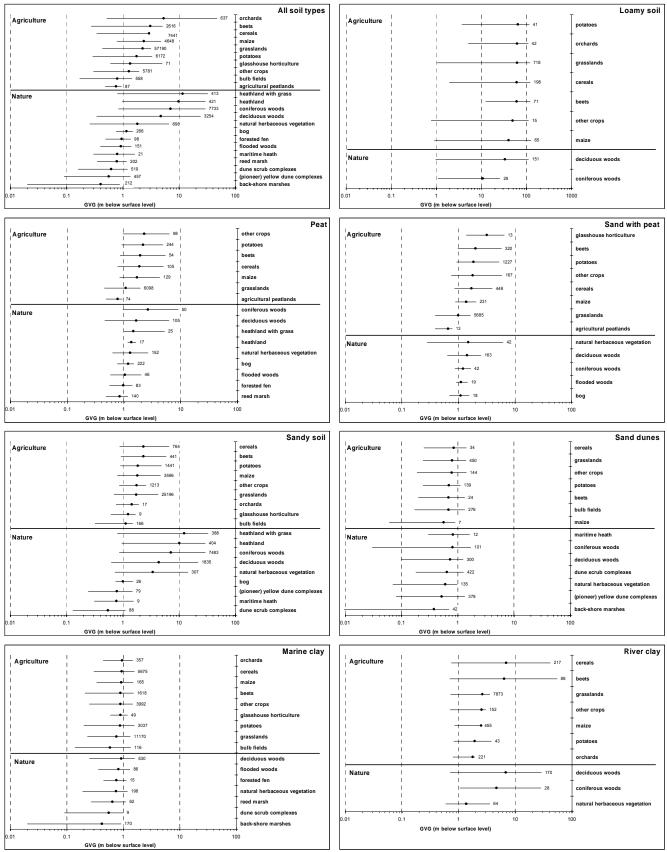
Annex 1. Soil property values per soil type

Soil property averages for the Netherlands overall and per soil type. Ranges indicate the 5th and 95th percentile. Numbers in the graphs indicate the number of samples used for the calculation.




Annex 2. Soil property values per land-use type

Relation between land-use and individual soil properties, data for the Netherlands as a whole and per soil type.

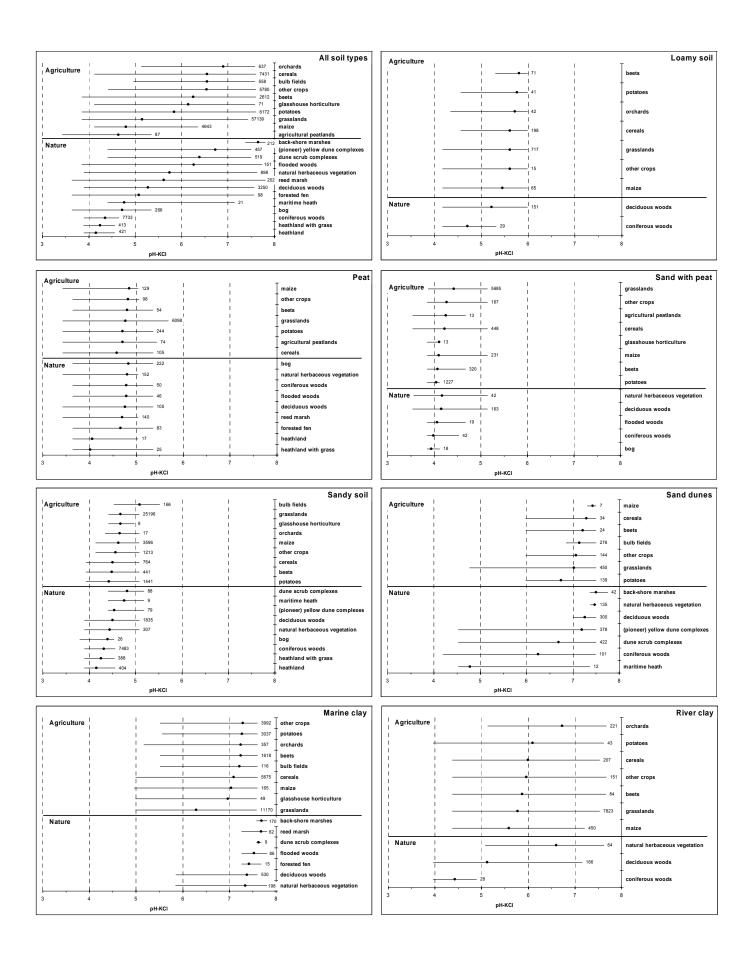


I I <u> </u>	• 87	Agriculture	All soil types		A	Loamy soil
	- 558	71	glasshouse horticulture bulb fields	198	Agriculture	cereals
↓↓ ↓	7441	1	cereals	42		orchards
↓ŧ	637	, I	other crops orchards			-
► ► +	2616		potatoes	65	1	maize
↓ • ↓ ↓ • 4648	57190		grasslands maize	718		grasslands
	202	Nature	reed marsh			-
+ + +	98	I	flooded woods forested fen	41		potatoes
	266	l l	bog natural herbaceous vegetation	Le 15		other crops
•	- 212 3254	1	back-shore marshes deciduous woods	71	-	-
457	1	l I	(pioneer) yellow dune complexes			beets
• 7733			heathland with grass coniferous woods	L 151 I	Nature	deciduous woods
• 421 519	1	1	dune scrub complexes heathland	₽ 29		coniferous woods
21			maritime heath		- 	+
0 50 Soil con	100 pressability (cm)	150 2	200	0 50 100 Soil compressability (cm)	150 20	JU
			Peat			Sand with peat
	1 74 I 74	Agriculture	agricultural peatlands	• 13	Agriculture	agricultural peatlands
•	98	609	1 9		5685	grasslands
105	98	i i	other crops cereals	• 167	1	other crops
• 54	I I	1	beets	• 448		cereals
• 244	1	1	potatoes	• 231	1	maize
• 129			maize	320	1	beets
	140 I	Nature	reed marsh natural herbaceous vegetation	• 1227	l	potatoes
	1	46	flooded woods	• 13	 	glasshouse horticulture
ll	83	I I	forested fen	19	Nature	flooded woods
•	222		bog	• 42	i.	natural herbaceous vegetation
• 25	— I 105	l I	deciduous woods heathland with grass	• 163	I I	deciduous woods
• 50		1	coniferous woods	42		coniferous woods
▲ 17		, <u>, , , , , , , , , , , , , , , , , , </u>	heathland		I - I	bog
0 50	100	150	200	0 50 100	150	200
Soil co	pressability (cm)			Soil compressability (cm)		
	— 166	Agriculture	Sandy soil	I I I 139	Agriculture	Sand dunes
	— 166 I	Agriculture	bulb fields cereals		Agriculture	potatoes
9	— 166 1	Agriculture	bulb fields cereals glasshouse horticulture		Agriculture	т
	— 166 I I I I	Agriculture	bulb fields cereals		Agriculture	potatoes grasslands
9 1213 1441 441		Agriculture	bulb fields cereals glasshouse horticulture other crops potatoes beets		Agriculture	potatoes grasslands bulb fields
9 1213 1411 441 441 25196	— 166 	Agriculture	built fields cereals glasshouse horticulture other crops potatoes beets grasslands		Agriculture	potatoes grasslands bulb fields other crops
9 1213 1441 441 441 5196 17		Agriculture	bulb fields cereals glasshouse horticulture other crops potatoes beets grasslands maize orchards		Agriculture	potatoes grasslands bulb fields other crops beets
9 1213 1441 1441 1441 1441 1441 1441 1441 1441 1441 25196 17 26		Agriculture	bulb fields cereals glasshouse horticulture other crops potatoes beets grasslands maize orchards bog	450 1 1 44 276 1 1 1 1 276 1 1 1 1 1 44 1 1 7 1 1 1 1 1 1 1	Agriculture	polatoes grasslands bulb fields other crops beets maize cereals coniferous woods
9 1213 1441 441 441 5196 17			buib fields cereals glasshouse horticulture other crops potatoes beets grasslands maize orchards bog natural herbaceous vegetation dune scrub complexes	$\begin{array}{c ccccccccccccccccccccccccccccccccccc$		polatoes grasslands bulb fields other crops beets maize cereals coniferous woods natural herbaceous vegetation
0 1213 1213 1214 1441 1441 1441 1441 1441 17 26 17 26 307 88 17 79			built fields cereals glasshouse horticulture other crops potatoes beets grasslands maize orchards bog natural herbaceous vegetation dune scrub complexes (pioneer) yellow dune complexes	$\begin{array}{c ccccccccccccccccccccccccccccccccccc$		polatoes grasslands bulb fields other crops beets maize cereals coniferous woods natural herbaceous vegetation deciduous woods
9 1213 1213 1214 1411 144	- 198 - 198 - 1 - 1 - 1 - 1 - 1 - 1 - 1 - 1		built fields cereals glasshouse horticulture other crops potatoes beets grasslands maize orchards bog natural herbaceous vegetation dune scrub complexes (ploneer) yellow dune complexes deciduous woods	$\begin{array}{c ccccccccccccccccccccccccccccccccccc$		polatoes grasslands bub fields other crops beets maize cereals coniferous woods natural herbaceous vegetation deciduous woods (pioneer) yellow dune complexes
0 1213 1213 1441 1 441 1 441 1 25196 1 17 20 307 1 1307 1 1307 1 1307 1 1305 1 1835 1 1835	- 198 - 198 - 1 - 1 - 1 - 1 - 1 - 1 - 1 - 1		bulb fields cereals glasshouse horticulture other crops potatoes beets grasslands maize orchards bog natural herbaceous vegetation dune scrub complexes (pioneer) yellow dune complexes deciduous woods heathland with grass coniferous woods	$\begin{array}{c ccccccccccccccccccccccccccccccccccc$		polatoes grasslands bub fields other crops beets maize cereals conferous woods natural herbaceous vegetation deciduous woods (pioneer) yellow dune complexes dune scrub complexes
9 1213 1441 144	- 198 - 198 - 1 - 1 - 1 - 1 - 1 - 1 - 1 - 1		built fields cereals glasshouse horticulture other crops potatoes beets grasslands maize orchards bog natural herbaceous vegetation dun scrub complexes (pioneer) yellow dune complexes deciduous woods heathland	$\begin{array}{c ccccccccccccccccccccccccccccccccccc$		polatoes grasslands buib fields other crops beets maize cereals conferous woods natural herbaceous vegetation deciduous woods (pioneer) yellow dune complexes dune scrub complexes maritime heath
9 1213 1213 1411 1411 1411 1411 125196 17 26 79 1835 1835 1835 1835 1835 1835 1835 1835 199 199 199 199 199 199 199 19		Nature	built fields cereals glasshouse horticulture other crops potatoes beets grasslands maize orchards bog natural herbaceous vegetation dune scrub complexes (plonen) yellow dune complexes deciduous woods heathland with grass coniferous woods heathland maritime heath	$\begin{array}{ c c c c c c c c c c c c c c c c c c c$	Nature	polatoes grasslands buib fields other crops beets maize cereals correats conferous woods natural herbaceous vegetation deciduous woods (pioneer) yellow dune complexes dune scrub complexes maritime heath back-shore marshes
9 1213 1441 144		Nature	built fields cereals glasshouse horticulture other crops potatoes beets grasslands maize orchards bog natural herbaceous vegetation dun scrub complexes (pioneer) yellow dune complexes deciduous woods heathland	$\begin{array}{ c c c c c c c c c c c c c c c c c c c$	Nature	polatoes grasslands buib fields other crops beets maize cereals conferous woods natural herbaceous vegetation deciduous woods (pioneer) yellow dune complexes dune scrub complexes maritime heath
9 1213 1441 144	1	Nature	built fields cereals glasshouse horticulture other crops potatoes beets grasslands maize orchards bog natural herbaceous vegetation dune scrub complexes (plonen) yellow dune complexes deciduous woods heathland with grass coniferous woods heathland maritime heath	$\begin{array}{c ccccccccccccccccccccccccccccccccccc$	Nature	polatoes grasslands buib fields other crops beets maize cereals correats conferous woods natural herbaceous vegetation deciduous woods (pioneer) yellow dune complexes dune scrub complexes maritime heath back-shore marshes
9 1213 1441 144	1	Nature Nature	built fields cereals glasshouse horticulture other crops potatoes beets grasslands maize orchards bog natural herbaceous vegetation dune scrub complexes (plonen) yellow dune complexes deciduous woods heathland with grass coniferous woods heathland maritime heath	$\begin{array}{c ccccccccccccccccccccccccccccccccccc$	Nature	polatoes grasslands buib fields other crops beets maize cereals correats conferous woods natural herbaceous vegetation deciduous woods (pioneer) yellow dune complexes dune scrub complexes maritime heath back-shore marshes
9 1213 1441 144	1 1 1 1 1 1 1 1 1 1 1 1 1 1	Nature	built fields cereals glasshouse horticulture other crops potatoes beets grasslands maize orchards bog natural herbaceous vegetation dune scrub complexes (ploneer) yellow dune complexes deciduous woods heathland with grass coniferous woods heathland maritime heath 200	i i i i i i i i i <td>Nature</td> <td>polatoes grasslands buib fields other crops beets maize cereals coniferous woods natural herbaceous vegetation deciduous woods (pioneer) yellow dune complexes dune scrub complexes maritime heath back-shore marshes</td>	Nature	polatoes grasslands buib fields other crops beets maize cereals coniferous woods natural herbaceous vegetation deciduous woods (pioneer) yellow dune complexes dune scrub complexes maritime heath back-shore marshes
9 1213 1441 144	100 100 100 100 100 100 100 100	Nature Nature	built fields cereals glasshouse horticulture other crops potatoes beets grasslands maize orchards bog natural herbaceous vegetation dune scrub complexes (pioneer) yellow dune complexes deciduous woods heathland with grass coniferous woods heathland maritime heath 200 Marine clay glasshouse horticulture built fields	450 1 1 1 1 276 1 1 1 1 1 144 1 1 276 1 1 1 1 144 1 1 1 1 1 1 1 1 144 1 1 1 1 1 1 1 1 144 1 1 1 1 1 1 1 1 144 1 1 1 1 1 1 1 1 1 144 1 1 1 1 1 1 1 1 1 1 1 144 1 1 1 1 1 1 1 1 1 1 1 1 1 1 1 1 1 1 1	Nature	polatoes grasslands bulb fields other crops beets maize cereals coniferous woods natural herbaceous vegetation deciduous woods (pioneer) yellow dune complexes dune scrub complexes maritime heath back-shore marshes 00
9 1213 1441 144	1 1 1 1 1 1 1 1 1 1 1 1 1 1	Nature Nature	built fields cereals glasshouse horticulture other crops potatoes beets grasslands maize orchards bog natural herbaceous vegetation dune scrub complexes (ploneer) yellow dune complexes deciduous woods heathland with grass coniferous woods heathland maritime heath 200	i i i i i i i i	Nature	polatoes grasslands buib fields other crops beets maize cereals conferous woods natural herbaceous vegetation deciduous woods (pioneer) yellow dune complexes dune scrub complexes maritime heath back-shore marshes 00 River clay grasslands cereals
9 1213 1441 144	100 100 100 100 100 100 100 100	Nature Nature	built fields cereals glasshouse horticulture other crops potatoes beets grasslands maize orchards bog natural herbaceous vegetation dune scrub complexes (pioneer) yellow dune complexes deciduous woods heathland with grass coniferous woods heathland maritime heath 200 Marine clay glasshouse horticulture built fields potatoes	i i i i i i i i i <td>Nature</td> <td>polatoes grasslands buib fields other crops beets maize correals coniferous woods (pioneer) yellow dune complexes dune scrub complexes maritime heath back-shore marshes 00</td>	Nature	polatoes grasslands buib fields other crops beets maize correals coniferous woods (pioneer) yellow dune complexes dune scrub complexes maritime heath back-shore marshes 00
9 1213 1441 144	1 1 1 1 1 1 1 1 1 1 1 1 1 1	Nature Nature	bub fields cereals glasshouse horticulture other crops potatoes beets grasslands maize orchards beg natural herbaceous vegetation dune scrub complexes (pioneer) yellow dune complexes deciduous woods heathland with grass coniferous woods heathland maritime heath 200 Marine clay glasshouse horticulture bub fields potatoes other crops beets cereals	i i i i i i i i	Nature	polatoes grasslands buib fields other crops beets maize cereals conferous woods natural herbaceous vegetation deciduous woods (pioneer) yellow dune complexes dune scrub complexes maritime heath back-shore marshes 00 River clay grasslands cereals
9 1213 1441 144	1 1 1 1 1 1 1 1 1 1 1 1 1 1	Nature Nature	built fields cereals glasshouse horticulture other crops potatoes beets grasslands maize orchards bog natural herbaceous vegetation dune scrub complexes (pioneer) yellow dune complexes deciduous woods heathland with grass coniferous woods heathland maritime heath 200 Marine clay glasshouse horticulture built fields potatoes other crops beets coreals maize	i i i i i i i i	Nature	polatoes grasslands butb fields other crops beets maize cereals coniferous woods natural herbaceous vegetation deciduous woods (pioneer) yellow dune complexes dune scrub complexes dune scrub complexes maritime heath back-shore marshes 00 River clay grasslands cereals other crops
9 1213 1441 144	↓ ↓ ↓ ↓ ↓ ↓ ↓ ↓ ↓ ↓ ↓ ↓ ↓ ↓	Agriculture	buth fields cereals glasshouse horticulture other crops potatoos beets grasslands maize orchards bog natural herbaceous vegetation dure scrub complexes (pioneer) yellow dune complexes deciduous woods heathland with grass coniferous woods heathland maritime heath 2000 Marine clay glasshouse horticulture buth fields potatoos other crops beets cereals maize orchards	Image: state	Nature	polatoes grasslands buib fields other crops beets maize correals conferous woods (pioneer) yellow dune complexes dune scrub complexes maritime heath back-shore marshes 00
9 1213 1441 144	1 1 1 1 1 1 1 1 1 1 1 1 1 1	Agriculture	built fields cereals glasshouse horticulture other crops potatoes beets grasslands maize orchards bog natural herbaceous vegetation dune scrub complexes (pioneer) yellow dune complexes deciduous woods heathland with grass coniferous woods heathland maritime heath 200 Marine clay glasshouse horticulture built fields potatoes other crops beets coreals maize	1 1 1 1 144 1 1 1 144 1 1 1 144 1 1 1 144 1 1 1 144 1 1 1 155 1 1 155 1 1 1 155 1 1 1 155 1 1 1 155 1 1 1 155 1 1 1 1 1 1 1 1 1 12 1 1 1 12 1 1 1 12 1 1 1 142 1 1 1 12 1 1 1 1 1 1 1 1 1 1 1 1 1 1 1 1 1 1 1 1 1 1 1 1 1 1 1 1 1 1 1 1 1 1 1 1 1 1	Nature	polatoes grasslands buib fields other crops beets maize coreals coreals conferous woods natural herbaceous vegetation deciduous woods (pioneer) yellow dune complexes dune scrub complexes maritime heath back-shore marshes 00
9 1213 1441 144	1 1 1 1 1 1 1 1 1 1 1 1 1 1	Nature	built fields cereals glasshouse horticulture other crops potatoes beets grasslands maize orchards bog natural herbaceous vegetation dure scrub complexes (pioneer) yellow dure complexes deciduous woods heathland with grass coniferous woods heathland with grass coniferous woods heathland maritime heath 200	1 1 <td>Nature</td> <td>polatoes grasslands buib fields other crops beets maize correals conferous woods (pioneer) yellow dune complexes dune scrub complexes maritime heath back-shore marshes 00</td>	Nature	polatoes grasslands buib fields other crops beets maize correals conferous woods (pioneer) yellow dune complexes dune scrub complexes maritime heath back-shore marshes 00
9 1213 1441 144		Nature	buth fields cereals glasshouse horticulture other crops potatoss beets grasslands maize orchards bog natural herbaceous vegetation dure scrub complexes (pioneer) yellow dune complexes deciduous woods heathland with grass coniferous woods heathland maritime heath 2000	1 1 1 1 144 1 1 1 144 1 1 1 144 1 1 1 144 1 1 1 144 1 1 1 155 1 1 155 1 1 1 155 1 1 1 155 1 1 1 155 1 1 1 155 1 1 1 1 1 1 1 1 1 12 1 1 1 12 1 1 1 12 1 1 1 142 1 1 1 12 1 1 1 1 1 1 1 1 1 1 1 1 1 1 1 1 1 1 1 1 1 1 1 1 1 1 1 1 1 1 1 1 1 1 1 1 1 1	Nature	polatoes grasslands buib fields other crops beets maize coreals coreals conferous woods natural herbaceous vegetation deciduous woods (pioneer) yellow dune complexes dune scrub complexes maritime heath back-shore marshes 00
9 1213 1441 144		Nature	built fields cereals glasshouse horticulture other crops potatoos beets grasslands maize orchards bog natural herbaceous vegetation dure scrub complexes (pioneer) yellow dure complexes deciduous woods heathland with grass coniferous woods heathland with grass coniferous woods heathland maritime heath 200 Marine clay glasshouse horticulture built fields potatoes other crops beets cereals maize orchards grasslands reed marsh forested fen deciduous woods fiooded woods	Image: state	150 2 Agriculture	polatoes grasslands butb fields other crops beets maize cereals coniferous woods natural herbaceous vegetation deciduous woods (pioneer) yellow dune complexes dune scrub complexes dune scrub complexes maritime heath back-shore marshes 00 River clay grasslands cereals other crops orchards beets potatoes maize natural herbaceous vegetation
9 1213 1441 144		Nature	buth fields cereals glasshouse horticulture other crops potatoss beets grasslands maize orchards bog natural herbaceous vegetation dure scrub complexes (pioneer) yellow dune complexes deciduous woods heathland with grass coniferous woods heathland maritime heath 2000	Image: state of the state o	150 2 Agriculture	polatoes grasslands buib fields other crops beets maize cereals coniferous woods natural herbaceous vegetation deciduous woods (pioneer) yellow dune complexes dune scrub complexes dune scrub complexes maritime heath back-shore marshes 00 River clay grasslands cereals other crops orchards beets polatoes maize natural herbaceous vegetation deciduous woods
9 1213 1441 144		Nature	built fields cereals glasshouse horticulture other crops potatoes beets grasslands maize orchards bog natural herbaceous vegetation dune scrub complexes deciduous woods heathland with grass coniferous woods heathland maritime heath 200 Marine clay glasshouse horticulture built fields potatoes other crops beets cereals maize orchards grasslands reed marsh forested fen deciduous woods heathland maritime heath 200	Image: state	150 2 Agriculture	polatoes grasslands bulb fields other crops beets maize cereals coniferous woods natural herbaceous vegetation deciduous woods (pioneer) yellow dune complexes dune scrub complexes dune scrub complexes maritime heath back-shore marshes 00
		Nature Nature Nature Nature Nature Nature Nature Nature	built fields cereals glasshouse horticulture other crops potatoes beets grasslands maize orchards bog natural herbaceous vegetation dune scrub complexes (gloneer) yellow dune complexes deciduous woods heathland with grass coniferous woods heathland maritime heath 200	Image: state of the state o	150 2 Agriculture	polatoes grasslands buib fields other crops beets maize cereals coniferous woods natural herbaceous vegetation deciduous woods (pioneer) yellow dune complexes dune scrub complexes dune scrub complexes maritime heath back-shore marshes 00 River clay grasslands cereals other crops orchards beets polatoes maize natural herbaceous vegetation deciduous woods
9 1213 1441 1455 1455 1464 1466 1466 1466 1466 1466 146	↓ ↓ ↓ ↓ ↓ ↓ ↓ ↓ ↓ ↓ ↓ ↓ ↓ ↓	Nature Nature Nature Nature Nature Nature Nature Nature	bub fields cereals glasshouse horticulture other crops potatoes beets grasslands maize orchards bog natural herbaceous vegetation dune scrub complexes (gloneer) yellow dune complexes deciduous woods heathland with grass coniferous woods heathland maritime heath 200 Marine clay glasshouse horticulture bub fields potatoes other crops beets cereals maize orchards grasslands reed marsh forested fen deciduous woods flooded woods natural herbaceous vegetation back-shore marshes dune scrub complexes (N=9)	Image: state	150 2 Agriculture	polatoes grasslands bulb fields other crops beets maize cereals coniferous woods natural herbaceous vegetatio deciduous woods (pioneer) yellow dune comple dune scrub complexes maritime heath back-shore marshes 00



Agriculture			All soil types						Loamy s
		41073	29 agricultural peatlands grasslands	Agriculture			16	5	other crops
		- 3805 I	grasslands maize	li i					+
!	• 36	1	glasshouse horticulture	1	1	I . I	66	I	beets
	554	451	bulb fields orchards						†
		- 1935 I	beets	li i		• •	187	l	cereals
		5962 I 4093 I	cereals		1	1			ł
		- 4093 I - 4807 I	other crops			<u>.</u> •	63	38	grasslands
N		- 104	bog	i i	i.	i i		i i	t
Nature		101	reed marsh			!• - !	38		potatoes
	• • •	52	heathland with grass forested fen		1				†
<u>_</u>	• • • •	12	maritime heath	1	I	† 39	1	I	orchards
	6565	2600 I	coniferous woods deciduous woods						maize
	+ + + +	98	flooded woods	<u> </u>	I	<u> </u>			maize
· · · · · ·	• 363	684 I	heathland natural herbaceous vegetation	Nature	1	•	13	1 37	deciduous woods
		424	dune scrub complexes		1	1 1	1	1	-
	· · · · · · · · · · · · · · · · · · ·	192 I	back-shore marshes	I I	1	l • I	27	,	coniferous woods
		- 392	(pioneer) yellow dune complexes			$ \cdot \cdot \cdot $			+
5 20	25 30 35	40	45	15 20		30 35	5 4	0	45
	Nematode diversity (# genera)				Nematode diver	'sity (# genera)			
			Peat	1	1		1		T Sand with p
Agriculture			29 agricultural peatlands	Agriculture		•	22		grasslands
	+ +		beets		1	1	1	102	maize
I		42	cereals		•		1	- 102	malze
i		55 I	maize			i i	321		potatoes
	- <u>+</u> -+	2822	grasslands		1		1		+
		77	potatoes		•	. I	- 63		other crops
<u> </u>	<u> </u>	69	other crops		<u> </u>	<u>i i</u>	72		beets
							.~		+
Nature			25 flooded woods	ii	-i•		143		cereals
. —	· · · ·	1	43 reed marsh			<u> </u>	-	- 10	hag
		10 	heathland with grass	Nature			•	— 10	bog
; —		76	bog					15	natural herbaceous vegetation
	+ +	- 24 I	coniferous woods						t
		63	natural herbaceous vegetation		· ·	· · · · · · · · · · · · · · · · · · ·	— 15		coniferous woods
		38	forested fen		_ <u> </u>	1 1	65		deciduous woods
	· · · · ·	- 65	deciduous woods			ii			ł
20	25 30 35	40	45	15 20	25 S Nematode diver	30 35	40) 4	45
	Nematode diversity (# genera)								
			Sandy soil						Sand dur
Agriculture ——	<u> </u>	125	bulb fields	Agriculture	I.	<u> </u>	15		beets
Ĩ.		16	orchards		1	T I			+
		- 346	beets			 	- 102		other crops
1		1							
		- 20548	grasslands		+		23		cereals
	1 † 1	- 20548 535	grasslands		• •	 	23 32	16	grasslands
	1 † 1	535	cereals				32	16	grasslands
		535 — 3054	cereals maize		•		32 — 65	16	grasslands potatoes
	• • •	535 — 3054 965	cereals maize potatoes		• • • •		32	16	grasslands
		535 — 3054 965 — 1045	cereals maize potatoes other crops	Nature			32 — 65	16	grasslands potatoes
 		535 - 3054 - 3054 - 1045 - 18	cereals maize potatoes other crops bog	Nature					grasslands potatoes bulb fields maritime heath
 		535 — 3054 965 — 1045	cereals maize potatoes other crops bog natural herbaceous vegetation	Nature			65 224 12		grasslands potatoes bulb fields maritime heath back-shore marshes
 		535 - 3054 - 3054 - 1045 - 18	cereals maize potatoes other crops bog natural herbaceous vegetation heathland with grass	Nature			- 65 - 224 - 12 - 12 - 352		grasslands polatoes bulb fields maritime heath back-shore marshes dune scrub complexes
l		535 - 3054 - 1045 - 1045 - 1045 - 18	cereals maize potatoes other crops bog natural herbaceous vegetation heathland with grass coniferous woods	Nature			65 224 12		grasslands potatoes bulb fields maritime heath back-shore marshes
l 		535 - 3054 - 3054 - 1045 - 18	cereals maize potatoes other crops bog natural herbaceous vegetation heathland with grass coniferous woods deciduous woods	Nature			- 65 - 224 - 12 - 12 - 352		grasslands potatoes bulb fields maritime heath back-shore marshes dune scrub complexes coniferous woods
lature		535 - 3054 - 1045 - 1045 - 18 248 1511	cereals maize potatoes other crops bog natural herbaceous vegetation heathland with grass coniferous woods deciduous woods heathland	Nature			32 65 12 12 352 87 329		grasslands potatoes bulb fields maritime heath back-shore marshes dune scrub complexes coniferous woods (pioneer) yellow dune complexes
iature		335 - 3054 - 1045 - 1045 - 1045 - 104 - 104 	cereals maize potatoes other crops bog natural herbaceous vegetation heathland with grass coniferous woods deciduous woods heathland dune scrub complexes	Nature			- 65 - 224 - 224 - 12 1 - 352 - 87 - 329 - 329 - 252		grasslands potatoes bulb fields maritime heath back-shore marshes dune scrub complexes coniferous woods (pioneer) yellow dune complexes
lature		535 - 3054 - 1045 - 1045 - 18 248 1511	cereals maize potatoes other crops bog natural herbaceous vegetation heathland with grass coniferous woods deciduous woods heathland	Nature			- 65 - 224 - 224 - 12 1 - 352 - 87 - 329 - 329 - 252		grasslands potatoes bulb fields maritime heath back-shore marshes dune scrub complexes coniferous woods (pioneer) yellow dune complexes
lature 		535 - 3054 - 1045 - 1045	cereals maize potatoes other crops bog natural herbaceous vegetation heathland with grass coniferous woods deciduous woods heathland dune scrub complexes	Image: Nature Image:	25		32 224 12 352 87 329 252 252	34	grasslands potatoes bulb fields maritime heath back-shore marshes dune scrub complexes coniferous woods (pioneer) yellow dune compl deciduous woods
		535 - 3054 - 1045 - 1045 - 1045 - 18 - 18 - 18 18 	cereals maize potatoes other crops bog natural herbaceous vegetation heathland with grass coniferous woods deciduous woods deciduous woods heathland dune scrub complexes (pioneer) yellow dune complexes				32 224 12 352 372 372 372 372 372 12 372 12 372 12 372 12 3722 3722 3722 3722 372	34	grasslands potatoes bulb fields maritime heath back-shore marshes dune scrub complexes coniferous woods (pioneer) yellow dune compl deciduous woods natural herbaceous vegetatio
		535 - 3054 - 1045 - 1045 - 1045 - 18 - 18 - 18 18 	cereals maize potatoes other crops bog natural herbaceous vegetation heathland with grass coniferous woods deciduous woods heathland dune scrub complexes (pioneer) yellow dune complexes 45		25		32 65 12 12 352 87 87 329 252 2	34	grasslands potatoes buib fields maritime heath back-shore marshes dune scrub complexes coniferous woods (pioneer) yellow dune compl deciduous woods natural herbaceous vegetatio
20		535 - 3054 - 1045	cereals maize potatoes other crops bog natural herbaceous vegetation heathland with grass coniferous woods deciduous woods deciduous woods heathland dune scrub complexes (pioneer) yellow dune complexes 45		25			34	grasslands potatoes buib fields maritime heath back-shore marshes dune scrub complexes coniferous woods (pioneer) yellow dune compl deciduous woods natural herbaceous vegetatio
20		535 - 3054 - 1045 - 1045 - 1045 - 18 - 18 - 18 18 	cereals maize potatoes other crops bog natural herbaceous vegetation heathland with grass coniferous woods deciduous woods deciduous woods heathland dune scrub complexes (ploneer) yellow dune complexes 45 Marine clay grasslands		25	1 1 1 1 1 1 1 1 1 1 1 1 1 1 1 1 1 1 1		34	grasslands potatoes buib fields maritime heath back-shore marshes dune scrub complexes coniferous woods (pioneer) yellow dune comple deciduous woods natural herbaceous vegetatio
20		535 - 3054 - 3054 - 1045 - 1045	cereals maize potatoes other crops bog natural herbaceous vegetation heathland with grass coniferous woods deciduous woods heathland dune scrub complexes (pioneer) yellow dune complexes 45 Marine clay grasslands glasshouse horticulture		25			34	grasslands potatoes buib fields maritime heath back-shore marshes dune scrub complexes coniferous woods (pioneer) yellow dune complexes coniferous woods natural herbaceous vegetatio
20		535 - 3054 - 1045	cereals maize potatoes other crops bog natural herbaceous vegetation heathland with grass coniferous woods deciduous woods deciduous woods heathland dune scrub complexes (ploneer) yellow dune complexes 45 Marine clay grasslands		25 Nematode diver	1 1 1 1 1 1 1 1 1 1 1 1 1 1 1 1 1 1 1		34	grasslands potatoes bulb fields maritime heath back-shore marshes dune scrub complexes coniferous woods (pioneer) yellow dune comple deciduous woods natural herbaceous vegetation 45 River of beets
Agriculture		535 - 3054 - 3054 - 1045 - 1045	cereals maize potatoes other crops bog natural herbaceous vegetation heathland with grass coniferous woods deciduous woods heathland dune scrub complexes (pioneer) yellow dune complexes 45 Marine clay grasslands glasshouse horticulture		25 Nematode diver	I I I I I I I I I I I I I I I I I I I		34	grasslands potatoes bulb fields maritime heath back-shore marshes dune scrub complexes coniferous woods (pioneer) yellow dune comple deciduous woods natural herbaceous vegetation 45 River of
20		535	cereals maize potatoes other crops bog natural herbaceous vegetation heathland with grass coniferous woods deciduous woods heathland dune scrub complexes (pioneer) yellow dune complexes 45 Marine clay grasslands glasshouse horticulture maize		25 Nematode diver				grasslands potatoes buib fields maritime heath back-shore marshes dune scrub complexes coniferous woods (pioneer) yellow dune comple deciduous woods natural herbaceous vegetatio 45 River of beets maize
Agriculture		335 1 - 3054 1 - 3054 1 - 65 1 - 1045 1 1511 1 - 72 1 - 63 1 - 63 1 - 72 1 - 10 40 - 11 864 - 12 1 - 40 1	cereals maize potatoes other crops bog natural herbaceous vegetation heathland with grass coniferous woods deciduous woods heathland dune scrub complexes (pioneer) yellow dune complexes 45 Marine clay grasslands glasshouse horticulture maize cereals		25 Nematode diver	I I I I I I I I I I I I I I I I I I I			grasslands potatoes bulb fields maritime heath back-shore marshes dune scrub complexes coniferous woods (pioneer) yellow dune comple deciduous woods natural herbaceous vegetation 45 River of beets
Agriculture		335 1 - 3054 1 - 3054 1 - 665 1 - 1045 1 248 1 1511 1 - 72 1 - 72 1 - 72 1 - 140 1 - 142 1 - 142 1 - 1231 1	cereals maize potatoes other crops bog natural herbaceous vegetation heathland with grass coniferous woods deciduous woods due complexes (pioneer) yellow dune complexes deciduous woods deciduous woods deciduous woods due complexes glasshouse horticulture maize orchards beets		25 Nematode diver				grasslands potatoes buib fields maritime heath back-shore marshes dune scrub complexes coniferous woods (pioneer) yellow dune comple deciduous woods natural herbaceous vegetatio 45 River of beets maize
Agriculture		335 1 - 3054 1 - 3054 1 665 1 - 1045 1 1511 1 - 72 1 - 72 1 - 72 1 - 72 1 - 142 1 - 142 1 - 142 1 - 1310 1 - 1321 1 - 3380 1	cereals maize potatoes other crops bog natural herbaceous vegetation heathland with grass coniferous woods deciduous woods due crub complexes deciduous due complexes deci		25 Nematode diver	1 1 1 1 1 1 1 1 1 1 1 1 1 1 1 1 1 1 1			rasslands potatoes buib fields maritime heath back-shore marshes dune scrub complexes coniferous woods (pioneer) yellow dune comple deciduous woods natural herbaceous vegetatio 45 River of beets maize grasslands potatoes
Agriculture		335 1 - 3054 1 - 3054 1 665 1 - 1045 1 1511 1 - 72 1 - 72 1 - 63 1 - 72 1 - 72 1 - 142 1 - 142 1 - 142 1 - 1310 1 - 1341 1 - 3380 1 - 102 1	cereals maize potatoes other crops bog natural herbaceous vegetation heathland with grass coniferous woods deciduous woods dec		25 Nematode diver				grasslands potatoes buib fields maritime heath back-shore marshes dune scrub complexes coniferous woods (pioneer) yellow dune comple deciduous woods natural herbaceous vegetatio 45 River of beets maize grasslands
Agriculture		335 1 - 3054 1 - 3054 1 665 1 - 1045 1 1611 1 - 72 1 - 72 1 - 63 1 - 142 1 - 1310 12 - 1341 1 - 3380 1 - 2591 1	cereals maize potatoes other crops bog natural herbaceous vegetation heathland with grass coniferous woods deciduous woods heathland dune scrub complexes (pioneer) yellow dune complexes 45 Marine clay grasslands glasshouse horticulture maize cereals orchards beets other crops bulb fields potatoes		25 Nematode diver	I I I I			rasslands potatoes buib fields maritime heath back-shore marshes dune scrub complexes coniferous woods (pioneer) yellow dune comple deciduous woods natural herbaceous vegetatio 45 River of beets maize grasslands potatoes
Agriculture		335 1 - 3054 1 - 3054 1 665 1 - 1045 1 1511 1 - 72 1 - 72 1 - 63 1 - 72 1 - 72 1 - 142 1 - 142 1 - 142 1 - 1310 1 - 1341 1 - 3380 1 - 102 1	cereals maize potatoes other crops bog natural herbaceous vegetation heathland with grass coniferous woods deciduous woods dec	Agriculture	25 Nematode diver	I I I I		34 	grasslands potatoes buib fields maritime heath back-shore marshes dune scrub complexes coniferous woods (ploneer) yellow dune comple deciduous woods natural herbaceous vegetation 45 River of other crops beets maize grasslands potatoes cereals orchards
Agriculture		335 1 - 3054 1 - 3054 1 665 1 - 1045 1 1611 1 - 72 1 - 72 1 - 63 1 - 142 1 - 1310 12 - 1341 1 - 3380 1 - 2591 1	cereals maize potatoes other crops bog natural herbaceous vegetation heathland with grass coniferous woods deciduous woods heathland dune scrub complexes (pioneer) yellow dune complexes 45 Marine clay grasslands glasshouse horticulture maize cereals orchards beets other crops bulb fields potatoes		25 Nematode diver	I I I I		34 	grasslands potatoes buib fields maritime heath back-shore marshes dune scrub complexes coniferous woods (pioneer) yellow dune comple deciduous woods natural herbaceous vegetation 45 River of other crops beets maize grasslands potatoes coreals
Agriculture		335 1 - 3054 1 - 3054 1 665 1 - 1045 1 1611 1 - 72 1 - 72 1 - 63 1 - 142 1 - 1310 12 - 1341 1 - 3380 1 - 2591 1	cereals maize potatoes other crops bog natural herbaceous vegetation heathland with grass coniferous woods deciduous woods heathland dune scrub complexes (pioneer) yellow dune complexes (pioneer) yellow dune complexes 45 Marine clay grasslands glasshouse horticulture maize cereals orchards beets other crops bulb fields potatoes natural herbaceous vegetation	Agriculture	25 Nematode diver	I I I I			grasslands potatoes buib fields maritime heath back-shore marshes dune scrub complexes coniferous woods (ploneer) yellow dune comple deciduous woods natural herbaceous vegetatio 45 River of other crops beets maize grasslands potatoes cereals orchards
Agriculture		335 1 - 3054 1 - 3054 1 665 1 - 1045 1 1511 1 - 72 1 - 63 1 - 63 1 - 142 1 - 142 1 - 3380 1 - 3380 1 - 2591 1 - 177 1	cereals maize potatoes other crops bog natural herbaceous vegetation heathland with grass coniferous woods deciduous woods heathland dune scrub complexes (pioneer) yellow dune complexes 45 Marine clay grasslands glasshouse horticulture maize cereals orchards beets other crops bulb fields potatoes natural herbaceous vegetation forested fen	Agriculture	25 Nematode diver	I I I I	- -		grasslands potatoes buib fields maritime heath back-shore marshes dune scrub complexes coniferous woods (pioneer) yellow dune comple deciduous woods natural herbaceous vegetation 45 River of beets maize grasslands potatoes coreals orchards deciduous woods coniferous woods
Agriculture		335 1 - 3054 1 665 1 - 1045 1 1511 1 - 72 1 - 72 1 - 72 1 - 72 1 - 72 1 - 102 1 - 12 1 - 1341 1 - 1341 1 - 1341 1 - 2991 1 - 177 1 - 58 1	cereals maize potatoes other crops bog natural herbaceous vegetation heathland with grass coniferous woods deciduous woods due complexes (pioneer) yellow dune complexes 45 Marine clay 6 grasslands glasshouse horticulture maize cereals orchards beets other crops bulb fields potatoes natural herbaceous vegetation forested fen reed marsh back-shore marshes	Agriculture	25 Nematode diver	I I I I			grasslands potatoes buib fields maritime heath back-shore marshes dune scrub complexes coniferous woods (pioneer) yellow dune comple deciduous woods natural herbaceous vegetation 45 River of beets maize grasslands potatoes coreals orchards deciduous woods coniferous woods
Agriculture		335 1 - 3054 1 665 1 - 1045 1 1511 1 - 72 1 - 72 1 - 72 1 - 72 1 - 72 1 - 102 1 - 12 1 - 1341 1 - 1341 1 - 1341 1 - 2991 1 - 177 1 - 58 1	cereals maize potatoes other crops bog natural herbaceous vegetation heathland with grass coniferous woods deciduous woods deciduous woods heathland dune scrub complexes (pioneer) yellow dune complexes (pioneer) yellow dune complexes 45 Marine clay grasslands glasshouse horticulture maize cereals orchards beets other crops buib fields potatoes natural herbaceous vegetation forested fen reed marsh back-shore marshes flooded woods	Agriculture	1 25 Nematode diver 1 1 1 1 1 1 1 1 1 1 1 1 1	I I I I			grasslands potatoes buib fields maritime heath back-shore marshes dune scrub complexes coniferous woods (pioneer) yellow dune comple deciduous woods natural herbaceous vegetation 45 River of other crops beets maize grasslands potatoes coreals orchards deciduous woods
Agriculture		335 1 - 3054 1 - 3054 1 665 1 - 1045 1 1511 1 - 72 1 - 72 1 - 72 1 - 72 1 - 142 1 - 142 142 - 1310 1 - 1330 1 - 1330 1 - 2591 1 - 2591 1 - 158 1 1 1	cereals maize potatoes other crops bog natural herbaceous vegetation heathland with grass coniferous woods deciduous woods due complexes (pioneer) yellow dune complexes 45 Marine clay 6 grasslands glasshouse horticulture maize cereals orchards beets other crops bulb fields potatoes natural herbaceous vegetation forested fen reed marsh back-shore marshes	Agriculture	1 25 Nematode divertified to the second se				grasslands potatoes buib fields maritime heath back-shore marshes dune scrub complexes coniferous woods (pioneer) yellow dune compl deciduous woods natural herbaceous vegetation 45 River other crops beets maize grasslands potatoes coreals orchards deciduous woods coniferous woods coniferous woods natural herbaceous vegetation

Agriculture	I 83	All soil types				Loamy so
Agriculture	8, 57190	agricultural peatlands grasslands	Agriculture	• 65	1	maize
	71 637	glasshouse horticulture		I.	1	+
	637 4648	orchards maize			i i	orchards
<u> </u>	5781	other crops	i i	i.	i -	+
	2616	beets		718		grasslands
	6172	cereals potatoes			i i	† .
·	558	bulb fields		15	1	other crops
Nature	202	forested fen reed marsh	↓ • 71 ↓		1	beets
L –	266	bog	i i	i	i .	
		flooded woods	• 198			cereals
·		back-shore marshes natural herbaceous vegetation	i i	i i	i -	+
	3254	deciduous woods	• 41		1	potatoes
i <u> </u>	• 413 • 421	heathland with grass heathland	Nature		1	
	• 7733	coniferous woods		• 29	1	coniferous woods
	21 519	maritime heath dune scrub complexes		• 151		deciduous woods
	457	(pioneer) yellow dune complexes				
0.001 0.001	0.01 0.1	1	0.0001 0.001	0.01	0.1	1
	PAF			PAF		
		Peat				Sand with pea
Agriculture		4 agricultural peatlands	Agriculture	· · · · ·	5685	grasslands
	6098	grasslands	li i		1	agricultural peatlands
1	98	other crops		1	-	+
		maize		•/ 167		other crops
i i	54	beets		- 231	1	maize
		cereals		320		beets
i i	244	- potatoes		448		cereals
Nature		46 flooded woods		1	-	ł
		83 forested fen		1227 I		potatoes
i i	• 140	reed marsh	<u> </u>	• 13 I	1	glasshouse horticulture
	2	22 bog	Nature	•	42	natural herbaceous vegetation
i i	• • • • •	50 coniferous woods	i	163	i -	deciduous woods
	105	deciduous woods			-	ł
· · ·	• 152	+ natural herbaceous vegetation	; ; =	• I 19	i .	flooded woods
1	- 25	heathland with grass		• 42	1	coniferous woods
	17	heathland		• 18	1	bog
0001 0.001		1				+ -
0.001	0.01 0.1 PAF		0.0001 0.001	0.01 PAF	0.1 1	1
		Sandy soil				Sand dune:
Agriculture	• 17	orchards	Agriculture	• 7	! 1	maize
	• 3596	maize		34	1	cereals
· ⊢	• 1213			450	-	÷
		other crops				
	• 441	beets			-	grasslands
	• 441 • 764	beets cereals		139		grasslands potatoes
	441 1 764 25196	beets cereals grasslands				+ -
	• 441 • 764	beets cereals grasslands potatoes		139		potatoes
		beets cereals grasslands potatoes glasshouse horticulture		139 144		potatoes other crops
	441 1 764 25196	beets cereals grasslands potatoes glasshouse horticulture bulb fields				potatoes other crops beets builb fields
Nature		beets cereals grasslands potatoes glasshouse horticulture		139 144 24 12		other crops beets bulb fields maritime heath
		beets cereals grasslands potatoes glasshouse horticulture buib fields bog heathland with grass heathland		139 144 24 1 12 42		potatoes other crops beets bulb fields maritime heath back-shore marshes
		beets cereals grasslands potatoes glasshouse horticulture buib fields bog heathland with grass		139 144 24 12		potatoes other crops beets bulb fields maritime heath back-shore marshes coniferous woods
		beets cereals grasslands potatoes glasshouse horticulture buib fields bog heathland with grass heathland coniferous woods deciduous woods		139 144 24 1 12 12 12		potatoes other crops beets bulb fields maritime heath back-shore marshes
		beets cereals grasslands potatoes glasshouse horticulture bulb fields bog heathland with grass heathland coniferous woods deciduous woods natural herbaceous vegetation		139 144 24 12 42 101 300		potatoes other crops beets bulb fields maritime heath back-shore marshes coniferous woods
		beets cereals grasslands potatoes glasshouse horticulture buib fields bog heathland with grass heathland with grass heathland coniferous woods deciduous woods natural herbaceous vegetation maritime heath	Nature	139 144 24 12 42 101 300		potatoes other crops beets bulb fields maritime heath back-shore marshes coniferous woods deciduous woods
	↓ 441 ↓ 764 ↓ 25196 ↓ 1441 ↓ 9 ↓ 166 ↓ 7483 ↓ 7483 ↓ 1835 ↓ 307 ↓ 9 ↓ 9	beets cereals grasslands potatoes glasshouse horticulture buib fields bog heathland with grass heathland coniferous woods deciduous woods deciduous woods natural herbaceous vegetation maritime heath dune scrub complexes	Nature	139 144 24 42 101 300 355		potatoes other crops beets bulb fields maritime heath back-shore marshes coniferous woods deciduous woods natural herbaceous vegetation dune scrub complexes
	↓ 441 ↓ 764 ↓ 25166 ↓ 1441 ↓ 0 ↓ 166 ↓ 7483 ↓ 7483 ↓ 1835 ↓ 1835 ↓ 907 ↓ 907 ↓ 907 ↓ 901 ↓ 790	beets cereals grasslands potatoes glasshouse horticulture buib fields bog heathland with grass heathland with grass heathland coniferous woods deciduous woods natural herbaceous vegetation maritime heath		139 144 24 42 101 300 355 422 378		potatoes other crops beets buib fields maritime heath back-shore marshes coniferous woods deciduous woods natural herbaceous vegetation dune scrub complexes (pioneer) yellow dune complexes
	↓ 441 ↓ 764 ↓ 25196 ↓ 1841 ↓ 9 ↓ 166 ↓ 26 ↓ 388 ↓ 1855 ↓ 1835 ↓ 1835 ↓ 9 ↓ 783 ↓ 783 ↓ 1855 ↓ 307 ↓ 88 ↓ 0.01	beets cereals grasslands potatoes glasshouse horticulture buib fields bog heathland with grass heathland coniferous woods deciduous woods deciduous woods natural herbaceous vegetation mariime heath dune scrub complexes	Nature	139 144 24 12 101 300 35 378 0.01		potatoes other crops beets buib fields maritime heath back-shore marshes coniferous woods deciduous woods natural herbaceous vegetation dune scrub complexes (pioneer) yellow dune complexes
	↓ 441 ↓ 764 ↓ 25166 ↓ 1441 ↓ 0 ↓ 166 ↓ 7483 ↓ 7483 ↓ 1835 ↓ 1835 ↓ 907 ↓ 907 ↓ 907 ↓ 901 ↓ 790	beets cereals grasslands potatoes glasshouse horticulture buib fields bog heathland with grass heathland coniferous woods deciduous woods deciduous woods natural herbaceous vegetation mariime heath dune scrub complexes		139 144 24 42 101 300 355 422 378		potatoes other crops beets buib fields maritime heath back-shore marshes coniferous woods deciduous woods natural herbaceous vegetation dune scrub complexes (pioneer) yellow dune complexes
	↓ 441 ↓ 764 ↓ 25196 ↓ 1841 ↓ 9 ↓ 166 ↓ 26 ↓ 388 ↓ 1855 ↓ 1835 ↓ 1835 ↓ 9 ↓ 783 ↓ 783 ↓ 1855 ↓ 307 ↓ 88 ↓ 0.01	beets cereals grasslands potatoes glasshouse horticulture buib fields bog heathland with grass heathland with grass heathland coniferous woods deciduous woods deciduous woods natural herbaceous vegetation maritime heath dune scrub complexes (pioneer) yellow dune complexes		139 144 24 12 101 300 35 378 0.01		potatoes other crops beets buib fields maritime heath back-shore marshes coniferous woods deciduous woods natural herbaceous vegetation dune scrub complexes (pioneer) yellow dune complexes
	↓ 441 ↓ 764 ↓ 25196 ↓ 1841 ↓ 9 ↓ 166 ↓ 26 ↓ 388 ↓ 1855 ↓ 1835 ↓ 1835 ↓ 9 ↓ 783 ↓ 783 ↓ 1855 ↓ 307 ↓ 88 ↓ 0.01	beets cereals grasslands potatoes glasshouse horticulture bub fields bog heathland with grass heathland coniferous woods deciduous woods deciduous woods natural herbaceous vegetation maritime heath dune scrub complexes (pioneer) yellow dune complexes	Nature	139 144 24 12 101 300 35 378 0.01		potatoes other crops beets buib fields maritime heath back-shore marshes coniferous woods deciduous woods natural herbaceous vegetation dune scrub complexes (pioneer) yellow dune complexes
		beets cereais grasslands potatoes glasshouse horticulture buib fields bog heathland with grass heathland conferous woods deciduous woods deciduous woods deciduous woods deciduous woods deciduous woods terest bornplexes (pioneer) yellow dune complexes 1 Marine clay glasshouse horticulture		139 144 24 12 101 300 35 378 0.01		potatoes other crops beets buib fields maritime heath back-shore marshes coniferous woods deciduous woods natural herbaceous vegetation dune scrub complexes (pioneer) yellow dune complexes
		beets cereals grasslands potatoes glasshouse horticulture buib fields beginstream heathland with grass heathland coniferous woods deciduous woods deciduous woods natural herbaceous vegetation maritime heath dune scrub complexes (pioneer) yellow dune complexes 1 Marine clay glasshouse horticulture grasslands	Nature	139 144 24 12 101 300 35 378 0.01		potatoes other crops beets buib fields maritime heath back-shore marshes coniferous woods deciduous woods natural herbaceous vegetation dune scrub complexes (pioneer) yellow dune complexes
		beets cereals grasslands potatoes glasshouse horticulture bulb fields bog heathland with grass heathland coniferous woods deciduous woods natural herbaceous vegetation maritime heath dune scrub complexes (pioneer) yellow dune complexes 1 Marine clay glasshouse horticulture grasslands maize	Nature	139 144 24 101 42 101 300 378 378 221 221		potatoes other crops beets bulb fields maritime heath back-shore marshes coniferous woods deciduous woods deci
		beets cereals grasslands potatoes glasshouse horticulture buib fields bog heathland with grass heathland coniferous woods deciduous woods deciduous woods natural herbaceous vegetation maritime heath dune scrub complexes (pioneer) yellow dune complexes 1 glasshouse horticulture grasslands maize buib fields	Nature	- 139 - 144 - 24 - 12 - 200 - 378 - 422 - 425		potatoes other crops beets buib fields maritime heath back-shore marshes coniferous woods deciduous woods deciduous woods natural herbaceous vegetation dune scrub complexes (pioneer) yellow dune complexes provide the state of the state of the state provide the state of the state of the state of the state provide the state of the state of the state of the state provide the state of the state o
		beets cereals potatoes glasshouse horticulture bub fields heathland with grass heathland coniferous woods deciduous woods natural herbaceous vegetation maritime heath dune scrub complexes (pioneer) yellow dune complexes 1 Marine clay glasshouse horticulture grasslands maize bub fields orchards	Nature	139 144 24 101 42 101 300 378 378 221 221		potatoes other crops beets bulb fields maritime heath back-shore marshes coniferous woods deciduous woods deci
Agriculture		beets cereais grasslands potatoes glasshouse horticulture bub fields heathland with grass heathland conferous woods deciduous woods deciduous woods natural herbaceous vegetation maritime heath dune scrub complexes (pioneer) yellow dune complexes 1 glasshouse horticulture grasslands maize bubb fields orchards cereals	Nature	139 144 24 124 101 200 101 255 278 101 221 221 101 221		potatoes other crops beets bulb fields maritime heath back-shore marshes coniferous woods deciduous woods natural herbaceous vegetation dune scrub complexes (pioneer) yellow dune complexes (pioneer) yellow dune complexes corchards cereals maize
Agriculture		beets cereais grasslands potatoes glasshouse horticulture buib fields beathland with grass heathland coniferous woods deciduous woods deciduous woods deciduous woods deciduous woods deciduous woods (pioneer) yellow dune complexes (pioneer) yellow dune complexes 1 Marine clay glasshouse horticulture grasslands maize buib fields orchards cereais beets	Nature	- 139 - 139 - 144 - 24 - 12 - 42 - 101 - 300 - 422 - 378 - 422 - 378 		potatoes other crops beets bulb fields maritime heath back-shore marshes coniferous woods deciduous woods natural herbaceous vegetation dune scrub complexes (pioneer) yellow dune complexes (pioneer) yellow dune complexes (grasslands orchards cereals
Agriculture		beets cereais grasslands potatoes glasshouse horticulture bub fields bog heathland with grass heathland conferous woods deciduous woods deciduous woods natural herbaceous vegetation maritime heath dune scrub complexes (pioneer) yellow dune complexes 1 Marine clay glasshouse horticulture grasslands maize bubb fields orchards cereals	Nature	139 144 24 124 101 200 101 255 278 101 221 221 101 221		potatoes other crops beets bulb fields maritime heath back-shore marshes coniferous woods deciduous woods natural herbaceous vegetation dune scrub complexes (pioneer) yellow dune complexes (pioneer) yellow dune complexes corchards cereals maize
Agriculture		beets cereais grasslands potatoes glasshouse horticulture buib fields beathland with grass heathland coniferous woods deciduous woods deciduous woods deciduous woods deciduous woods deciduous woods (pioneer) yellow dune complexes (pioneer) yellow dune complexes 1 Marine clay glasshouse horticulture grasslands maize buib fields orchards cereais beets	Nature	- 139 - 144 - 24 - 12 - 12 - 12 - 101 - 300 - 422 - 378 - 422 - 378 - 422 - 378 - 422 - 378 - 422 - 378 - 422 - 378 - 422 - 42 - 378 - 422 - 42 - 45 - 45		potatoes other crops beets buib fields maritime heath back-shore marshes conferous woods deciduous woods natural herbaceous vegetation dune scrub complexes (ploneer) yellow dune complexe topologies grasslands orchards cereals maize other crops beets
Agriculture		beets cereals grasslands potatoes glasshouse horticulture buib fields beg heathland with grass heathland coniferous woods deciduous woods natural herbaceous vegetation maritime heath dune scrub complexes (pioneer) yellow dune complexes 1 Marine clay glasshouse horticulture grasslands maize buib fields orchards cereals beets potatoes	Nature	- 139 - 144 - 24 - 12 - 101 - 422 - 425 - 425 - 455 -		potatoes other crops beets bulb fields maritime heath back-shore marshes coniferous woods deciduous woods deciduous woods natural herbaceous vegetation dune scrub complexes (pioneer) yellow dune complexes (pioneer) yellow dune complexes grasslands orchards cereals maize other crops
Agriculture		beets creals grasslands potatoes glasshouse horticulture bub fields bog heathland with grass heathland coniferous woods deciduous woods deciduous woods natural herbaceous vegetation maritum herbaceous vegetation maritum heath dune scrub complexes (pioneer) yellow dune complexes 1 Marine clay glasshouse buib fields orchards cereals beets beets potatoes other crops	Nature	- 139 - 144 - 24 - 12 - 12 - 101 - 300 - 422 - 378 - 422 - 378 - 422 - 378 - 422 - 378 - 422 - 378 - 422 - 101 - 42 - 221 - 217 - 455 - 455		potatoes other crops beets buib fields maritime heath back-shore marshes conferous woods deciduous woods natural herbaceous vegetation dune scrub complexes (pioneer) yellow dune complexe grasslands orchards cereals maize other crops beets potatoes
Agriculture		beets cereals grasslands potatoes glasshouse horticulture bub fields bog heathland with grass heathland coniferous woods deciduous woods natural herbaceous vegetation maritime heath dune scrub complexes (pioneer) yellow dune complexes (pioneer) yellow dune complexes grasslands maize bub fields orchards cereals beets potatoes other crops forested fen	Agriculture	- 139 - 144 - 24 - 12 - 101 - 42 - 378 - 42 - 45 - 45	 7873 	potatoes other crops beets bulb fields maritime heath back-shore marshes coniferous woods deciduous woods deciduous woods natural herbaceous vegetation dune scrub complexes (pioneer) yellow dune complexes (pioneer) yellow dune complexes (pioneer) yellow dune complexes corchards orchards cereals maize other crops beets potatoes natural herbaceous vegetation
Agriculture		beets cereals grasslands potatoes glasshouse horticulture buib fields bog heathland with grass heathland conferous woods deciduous woods deciduous woods feether beath dune scrub complexes (pioneer) yellow dune complexes f glasshouse horticulture grasslands maize buib fields orchards cereals beets potatoes other crops forested fen back-shore marshes	Agriculture	- 139 - 144 - 24 - 12 - 12 - 101 - 300 - 422 - 378 - 422 - 378 - 422 - 378 - 422 - 378 - 422 - 378 - 422 - 101 - 42 - 221 - 217 - 455 - 455	 7873 	potatoes other crops beets buib fields maritime heath back-shore marshes coniferous woods deciduous woods natural herbaceous vegetation dune scrub complexes (pioneer) yellow dune complexes grasslands orchards cereals maize other crops beets potatoes
Agriculture		beets cereais grasslands potatees glasshouse horticulture buib fields betathand with grass heathland with grass heathland coniferous woods deciduous woods deciduous woods natural herbaceous vegetation maritime heath dune scrub complexes (pioneer) yellow dune complexes 1 Marine clay glasshouse horticulture grasslands maize buib fields orchards cereais beets potatees other crops forested fen backshore marshes flooded woods	Agriculture	- 139 - 144 - 24 - 12 - 12 - 12 - 101 - 300 - 422 - 425 - 422 - 425 - 422 - 425 - 425 - 422 - 425 - 455 - 425 - 425	 7873 	potatoes other crops beets bulb fields maritime heath back-shore marshes coniferous woods deciduous woods deciduous woods natural herbaceous vegetation dune scrub complexes (pioneer) yellow dune complexer grasslands orchards cereals maize other crops beets potatoes natural herbaceous vegetation deciduous woods
Agriculture	$\begin{array}{c ccccccccccccccccccccccccccccccccccc$	beets cereals grasslands potatoes glasshouse horticulture buib fields buid heathland with grass heathland coniferous woods deciduous woods natural herbaceous vegetation maritime heath dune scrub complexes (ploneer) yellow dune complexes (ploneer) yellow dune complexes grasslands maize buib fields orchards cereals beets potatoes other crops forested fen back-shore marshes fiooded woods reed marsh	Agriculture	- 139 - 144 - 24 - 12 - 12 - 101 - 300 - 422 - 378 - 422 - 422 - 378 - 422 - 378 - 422 - 217 - 455 - 152 - 152 - 152 - 43 - 152 - 152 - 152 - 152 - 152 - 17 - 28 - 17 - 28	1 7873 1 7873 1 1 1 1 1 1 1 1 1 1 1 1 1 1 1	potatoes other crops beets bulb fields maritime heath back-shore marshes coniferous woods deciduous woods deciduous woods natural herbaceous vegetation dune scrub complexes (pioneer) yellow dune complexes (pioneer) yellow dune complexes corchards orchards orchards cereals maize other crops beets potatoes natural herbaceous vegetation
Agriculture		beets cereals grasslands potatoes glasshouse horticulture bub fields bog heathland with grass heathland coniferous woods deciduous woods deciduous woods natural herbaceous vegetation maritime heath dune scrub complexes (pioneer) yellow dune complexes (pioneer) yellow dune complexes (pioneer) yellow dune complexes grasslands maize buib fields orchards cereals beets potatoes other crops forested fen back-shore marshes flooded woods reed marsh natural herbaceous vegetation	Agriculture	- 139 - 144 - 24 - 12 - 101 - 42 - 378 - 42 - 45 - 45 - 45 - 45 - 45 - 45 - 45 - 43 - 42 - 45 - 43 - 45 - 45	 7873 	potatoes other crops beets bulb fields maritime heath back-shore marshes conferous woods deciduous woods deciduous woods natural herbaceous vegetation dune scrub complexes (pioneer) yellow dune complexes (pioneer) yellow dune complexes (pioneer) yellow dune complexes coreals maize other crops beets potatoes natural herbaceous vegetation deciduous woods
Agriculture		beets cereals grasslands potatoes glasshouse horticulture bub fields bog heathland with grass heathland confercus woods deciduous woods natural herbaceous vegetation maritime heath dune scrub complexes (pioneer) yellow dune complexes t grasslands maize potatoes totaces	Agriculture	- 139 - 144 - 24 - 12 - 12 - 101 - 300 - 422 - 378 - 422 - 422 - 378 - 422 - 378 - 422 - 217 - 455 - 152 - 152 - 152 - 43 - 152 - 152 - 152 - 152 - 152 - 17 - 28 - 17 - 28	1 7873 1 7873 1 1 1 1 1 1 1 1 1 1 1 1 1 1 1	potatoes other crops beets bulb fields maritime heath back-shore marshes conferous woods deciduous woods deciduous woods natural herbaceous vegetation dune scrub complexes (pioneer) yellow dune complexes (pioneer) yellow dune complexes (pioneer) yellow dune complexes coreals maize other crops beets potatoes natural herbaceous vegetation deciduous woods



Annex 3 Differences between measurements and modelling

Comparison of frequency distributions of pH and soil organic matter content in pastures on sandy soils, between measured data and interpolated/modelled data.

