UiT

THE ARCTIC UNIVERSITY **OF NORWAY**

Arctic Field Summer Schools:

training the next generation of Arctic researchers


Anthony P. Doulgeris

UiT - The Arctic University of Norway, Tromsø

anthony.p.doulgeris@uit.no



EGRATED REMOTE SEI



The Field School Project

The Arctic Field Summer Schools project is funded by the Research Council of Norway (NFR) and Norwegian Centre for International Cooperation in Education (SIU), under the grant agreement number 261786/H30.

The project supports research and education collaboration among UiT - The Arctic University of Norway, University of Alaska Fairbanks (UAF), USA and University of Calgary (UC), Canada.

Through a series of three summer schools, the project will engage graduate students in exploring science questions related to current Arctic challenges, and bring together leading Arctic researchers from the partner institutions.



Remote Sensing

2018 Alaskan Field School

The second Field school is currently being planned: Early June 2018 at Utqiagvik (Barrow), Alaska

Arctic Coastal Environments in Rapid Transition

- Permafrost, Land-fast sea ice, Lagoon ice, Tundra
- Coastal erosion, Sediment transfer, Hydrology, and weather events
- Remote sensing, GIS/DEM analyses, and time-series analysis • Arctic people - living in and utilising sea ice

The project aims to create a forum and learning environment for students and young researchers to obtain an understanding of the complex Arctic environment, and how it can be monitored with various remote sensing sensors and platforms as well as in-situ observations.

2017 Norwegian Field School

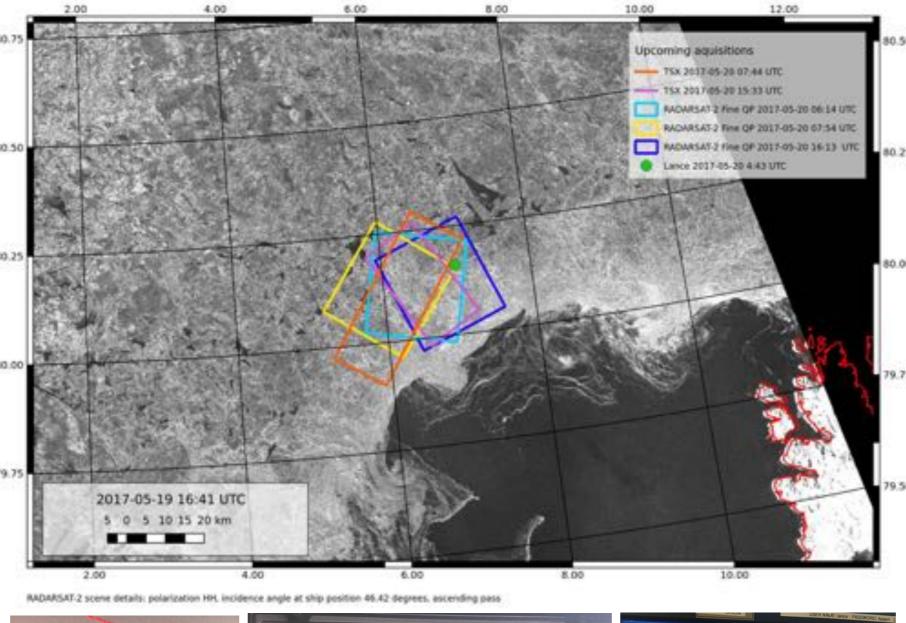
week field cruise to the marginal ice zone, NW Svalbard, on board R/V Lance

- May 2017, 15 Students and 12 Arctic researchers
- Ocean, snow and ice measurements (student participation / training)
- UAV/drone optical and radar imagery (demonstrated planning and processing)
- Satellite PolSAR imagery acquired (co-located with field data)

week remote sensing workshop at CIRFA/UiT -The Arctic University of Norway, in Tromsø

- Lectures on Arctic science and remote sensing topics
- Analysis of collected data and satellite images
- Plan and present student projects

Position tracking and route planning to match the pre-ordered satellite images - ideally get in situ data into SAR images (Radarsat-2, ALOS-2, TerrraSAR-X, and Sentinel-1)





Workshop tasks on GIS projections, image alignment, processing and classification.

2019 Calgary Workshop

The final School will be a Capstone Synthesis Workshop in Calgary and the Kluane Lake Research Station, Yukon, Canada.

- Summarise the state of the art in remote sensing of ice and polar ocean conditions
- The impacts of climate change on the Arctic environment, ecosystems and people
- Identify emerging issues in sea ice prediction, plus short and long-term prediction of meteorological and ocean conditions
- Focus on human activities in Arctic environment and stakeholder needs

Exchange Program


Exchange program in 2018 and 2019: 12 months total exchange support to build and encourage cooperation between the international partners, staff and students. To be advertised shortly.

Student Benefits

- Get excited about the Arctic science and bring home the excitement, pass it on to other people, also outside universities
- Learn new things, while experiencing the science, and from each other (scientists/instructors learn A LOT too!!!)

In situ Measurements

- Hourly visual ice watch observations from deck
- 6 CTD water stations with sampling
- 5 Snow pits and ice coring stations
- Snow and ice thickness tracks magnaprobe, EM31 and drilling
- Optical/Hyperspectral radiance upwelling and downwelling



Safety

Learning about polar bear watch, ice stability, ship and equipment safety and communication.



Student Projects

Objective to either work with collected data, or discuss a 'big picture' problem in the Arctic. Submitted reports covered:

• Methods and validation of remote sensing of sea ice, snow and ocean water applications

- Form new connections, start new collaborations (even publish papers based on project results)
- Have fun while learning about the Arctic

Educational Benefits

• Field schools and Workshops give:

- Valuable experience in the physical Arctic environment
- Knowledge on how scientific measurements are performed
- Lectures and training from leading experts in the field
- Real experimental data for research and study courses
- Exchange gives:
 - Improved academic collaboration and internationalisation
 - Access to a wider set of courses and skillsets
- Long-term aims:
 - Learn and document best-practices in assessment reports
 - Foster long-term collaboration between partners
- Obtain re-usable material for future teaching resources

Acknowledgements

Photographs: Lawrence Hislop / Norwegian Polar Institute; Tore Riise / NORUT; and Anthony Doulgeris UiT - The Arctic University of Norway

The INTPART Field School 2017 cruise was funded by the INTPART Arctic Field Summer

• Comparison of observations to global climate models • Ecological impacts of climate change

Some projects are the beginnings of scientific papers and international collaboration

Schools: Norway-Canada-USA collaboration (NFR project 261786/H30). Partly funded by CIRFA partners and the Research Council of Norway (grant 237906). RADARSAT-2 Data and Products ©MacDONALD, DETTWILER AND ASSOCIATES LTD. (2011) All Rights Reserved RADARSAT is an official mark of the Canadian Space Agency. Thanks to the Norwegian Polar Institute and crew of the R/V Lance for organising the cruise.

