

GLOBAL JOURNAL OF HUMAN-SOCIAL SCIENCE: B GEOGRAPHY, GEO-SCIENCES, ENVIRONMENTAL SCIENCE & DISASTER MANAGEMENT Volume 23 Issue 2 Version 1.0 Year 2023 Type: Double Blind Peer Reviewed International Research Journal Publisher: Global Journals Online ISSN: 2249-460X & Print ISSN: 0975-587X

Geomorphological Changes by the Action of Coastal Processes and Anthropogenic Activities along the Coastal Zone between Ras Al-Jalaiah and Ras Az-Zour, Southern Kuwait

By Adeeba Al-Hurban & Maryam Al-Shimmari

Kuwait University

Abstract- The coastline is one of the most important linear features on the earth's surface, which displays a dynamic nature. The natural processes that interact with the coastal environment of Kuwait are tides, currents, and waves. The main shoreline of the coast of Kuwait is about 325 km long. In the north, the coast is characterized by wide intertidal mudflats, bounded by a large-scale coastal sabkha, partly covered with sand drifts. The southern shore is characterized by relatively steep sand beaches with narrow to moderately wide rocky intertidal platforms, which are partly covered by sand and algal mats. The area of interest is the coastal area between Ras al-Julaiha and Ras Az-Zour in the southern area of Kuwait. Sandy berm and wave-cut cliff bound this southern intertidal environment.

The study area is a superficial, open, vulnerable bay of a maximum depth of 28 m extending along the southern shore of Kuwait. Ras Al-Jalaiah promontory bounds the area northwards and Ras Az-Zour promontory bounds it southward, with a distance measured vertically of 18.085 km.

Keywords: sand ridges, coastal zones, geomor-phological, cove, shoreline, satellite imagery.

GJHSS-B Classification: UDC: 551.35

Strictly as per the compliance and regulations of:



© 2023. Adeeba Al-Hurban & Maryam Al-Shimmari. This research/review article is distributed under the terms of the Attribution-NonCommercial-NoDerivatives 4.0 International (CC BY-NC-ND 4.0). You must give appropriate credit to authors and reference this article if parts of the article are reproduced in any manner. Applicable licensing terms are at https://creativecommons.org/ licenses/by-nc-nd/4.0/.

Geomorphological Changes by the Action of Coastal Processes and Anthropogenic Activities along the Coastal Zone between Ras Al-Jalaiah and Ras Az-Zour, Southern Kuwait

Adeeba Al-Hurban ^a & Maryam Al-Shimmari ^o

Abstract- The coastline is one of the most important linear features on the earth's surface, which displays a dynamic nature. The natural processes that interact with the coastal environment of Kuwait are tides, currents, and waves. The main shoreline of the coast of Kuwait is about 325 km long. In the north, the coast is characterized by wide intertidal mudflats, bounded by a large-scale coastal sabkha, partly covered with sand drifts. The southern shore is characterized by relatively steep sand beaches with narrow to moderately wide rocky intertidal platforms, which are partly covered by sand and algal mats. The area of interest is the coastal area between Ras al-Julaiha and Ras Az-Zour in the southern area of Kuwait. Sandy berm and wave-cut cliff bound this southern intertidal environment.

The study area is a superficial, open, vulnerable bay of a maximum depth of 28 m extending along the southern shore of Kuwait. Ras Al-Jalaiah promontory bounds the area northwards and Ras Az-Zour promontory bounds it southward, with a distance measured vertically of 18.085 km. The study area is compared with similar areas in the vicinity and Arabian Gulf countries to comprehensively view similar characteristics in the Gulf region.

The aim of this study is to detect the geomorphological changes along the coastal area between Ras Al-Julaiha and Ras Az-Zour. Remote sensing and GIS techniques are used to monitor these changes and understand the processes of landscape evolution during a 48-year period (1973-2021). The datasets that were used are LANDSAT satellite imagery, taken from 1973 to 2021. The datasets underwent radiometric correction, unsupervised classification, change detection, and maps generation. The results showed that the total coastal area was subjected to a change during the assigned period, which was calculated to be about (3.4 km²) using GIS techniques. In addition, the length of the shoreline has increased successively from (74.5 km) in 1973 to (86.4 km) in 2021.

Keywords: sand ridges, coastal zones, geomorphological, cove, shoreline, satellite imagery.

I. INTRODUCTION

he Arabian Gulf is a tectonic basin formed upon the convergent movements of the Arabian plate from its northern edge and the Asian continent.

ade.geo@hotmail.com Authorσ: Geography Dept., Faculty of Art, Kuwait University. e-mail: alshammari.maryam@ku.edu.kw This tectonic movement was followed by the gentle downward subsidence of the Arabian plate from its eastern edge creating the Gulf basin, in which water from the oceans in the vicinity accumulated. The Arabian Gulf was then subjected to a regression period in the early Pleistocene recorded on its Arabian side as successive marine terraces and inland sabkhas (Lees, 1928; Holm, 1960; Al-Asfour, 1978, and Al-Hurban (1996)). A major regression period took place in the Pleistocene glaciation in which Arabian Gulf was almost dried out and continental conditions prevailed (Fairbridge, 1961). In the late Quaternary post-glacial, the Flandrian transgression took place resulting in the present sea level of the Gulf 5,000 years ago and leaving its marks as submarine platforms cut by stillstands of rising sea levels (Al-Asfour, 1982). In relation to tectonic settings, the eastern part of the Arabian shelf is occupied by Kuwait and possibly regarded as a borderline to the fore-deep zone of the changeable shelf bounding the Iranian Orogenic Belt (Youash, 1984). Kuwait is situated in a transitional zone between the settled Arabian foreland towards the southwestern side of the Arabian Gulf and the extensive composite delta of the Mesopotamian Plain northnorthwesterly. Consequently, the distinguishing structures of the two units are displayed in the marine and coastal environments of Kuwait. Therefore, Kuwait State is subjected and influenced, to some extent, by the prevailing tectonism and geomorphic processes including aeolian and coastal weathering processes that took place during the late Pliocene-Pleistocene age, which is witnessed from the different geomorphological features occurring along the coastal area (Kassler, 1973; Al-Sarawi, et al., 1993; Al-Sulaimi & El-Rabaa, 1994).

The southern coast of Kuwait is distinguished by several coastal ridges (of maximum height of 5-15 mm) composed of sediments of both oolitic (marine) and calcareous sandstone (terrestrial/aeolian) representing recent and old beaches, barriers, and coastal dunes, which are composed of oolitic sand, sandstone, and limestone (Picha, 1978, Al-Hurban, 1996). Landward, the coastal ridges separate the coastal flat with the existing extensively low-lying flat

Author α: Earth & Environmental Sciences Dept., Faculty of Science, Kuwait University. e-mails: adeeba.alhurban@ku.edu.kw,

sabkhas from the open sea (Picha, 1978; Saleh, 1975; Khalaf et al., 1984a). The ridges are directed from north to south going parallel to the coastline with varying lengths reaching about 4 km near Ras Az-Zor and extending from 100m to 300m. There are shallow depressions between these ridges filled with some small isolated sabkhas along with the formation of some nabkhas in the same area (Fig. 1).

Oolitic limestone and sands sediments are obviously represented in Az Zor area, constituting slightly to moderately consolidated oolitic limestone exposing as parallel ridges and low cliffs. Those carbonate sediments which are of the Pleistocene and Holocene age, are sourced from the northernmost marginal part of the carbonate province of the shallow Arabian shelf extending from the Strait of Hormuz in the south up to the Tigris-Euphrates delta in the north (Picha, 1978). Saleh (1975) declared the existence of several oolitic ridges in the south of Kuwait, which were deposited while the sea level was fluctuating during the Quaternary period.



Fig. 1: Location map of the study area (Source: Esri).

Sand ridges produced by the action of tides provide a discriminative countenance of tide-prevailed continental shelves. The production of such sand ridges demands a source supplying moving sediment, either produced locally from the existing seabed or from the erosional processes occurring along the coast (Dyer and Huntley, 1999). Their pattern and physical features are resulting from a state of balance between the tidal current dynamic nature, seafloor form and structure, and supplement of sediments. On a general aspect, it is believed water depth of the sand ridges formed by tidal currents is at < 30–50 m, (Off, 1963; Liu et al., 1998; Jung et al., 1998; Park et al., 2006; Stride, 1982). On the contrary, outer shelf sand ridges are commonly considered inactive, immobile, or moribund (Bouysse et al., 1976), developed through the early phase of the last transgression (e.g., Saito et al., 1998; Park et al., 2006).

Furthermore, the eastward margin of the Arabian Gulf region witnessed a compound structural development during the period of late Triassic -Paleogene, followed by the evolution accompanied by the motion of the Arabian plate during the Neogene period. Structures associated with the Pre-Neogene movement in Kuwait include gentle domal features towards north-south, faults, and flexures, along with a major structural zone distinguished by frequent basement activation known as "Kuwait Arch". Those associated with the Neogene movement comprise rifting, faulting, and the tilting of beds with striking northwest-southeast and dipping northwesterly (Clarke, 1988).

The main goal of this study is to investigate the geomorphological changes along the coastal area bounded by Ras Al-Jalaiah and Ras Az-Zour in southern Kuwait and how it was developed by time passing during a 48-year period from 1973-2021 using GIS and remote sensing techniques. Before planning to use coastal sites for development activity, it is important to understand the main geomorphological processes and localization of accretion and erosion processes acting on these sites. Most of the previous studies have not comprehensively investigated the interference of the desert and coastal processes in the evolution of the geomorphology of the study area. Therefore, it is necessary to establish baseline data concerning that domain in the study area to establish a comprehensive database, for selecting areas for recreational purposes or in planning socio-economic development activities. Therefore, the program of this research was outlined for the purpose of updating investigations conducted previously on newly selected sites, particularly conducting detailed geomorphical and coastal investigations of the study area with an emphasis on the geomorphic processes and changes.

The results of this study will provide important data and information that can be used for environmental impact assessment studies. If attention was not paid to the desert and coastal processes, this might adversely impact the resources and their users. Utilization of geomorphic zones requires a comprehensive understanding of all existing procedures.

a) Study area

The study area is a superficial, open, vulnerable bay of a maximum depth of 28m extending along the southern shore of Kuwait. Ras Al-Jalaiah promontory bounds the area northwards and Ras Az-Zour promontory bounds it southward, with a distance measured vertically of 18.085 km. It is an open sea with a high-energy environment, is characterized by a relatively steep profile with a narrow foreshore zone, and is covered by sand deposits. The dimensions of the study area are (18.085 km x 14.255 km x 20128 km x 21.702 km) with a perimeter of 56.17 km and an area of 169.327 km². The study area is bounded between (48°16'00" E, 28°54'00" N at the northwest; 48°24'00" E, 28°54'00" N at the northeast; 48°16'00" E, 28°44'00" N at southwest; and 48°24'00" E, 28°44'00 N at the southeast).

i. Al-Jalaiah

An open coastline of sandy beaches, where the area is constituted of a hard rock surface coated by a compacted fine-medium sand layer (1m thick). The area is subjected to highly energetic currents created by the waves and tidal currents' action. In addition, this zone encompasses pocket and cuspate beaches.

ii. Az-Zour area

Oolitic limestone beaches are found farther southward of Ras Az-Zour, where the coast is constituted of a 2 m high cliff of oolitic limestone, fronted by narrow beaches surrounded by a 700 m wide rock tidal flat, partly coated with coarse sand, from the seaside. The strong waves and currents continuously erode the cliff base, preventing sand accumulation but sometimes in little amounts.

The tidal and nearshore flats of the two southern coastal coves of Kuwait are covered with a number of sand ridges and sand spits. Their morphology, morphodynamics, and sedimentological characteristics may influence the environmental conditions and consequently the biota distribution and diversity within these tidal and nearshore flats. Therefore, understanding the genesis and dynamicity of these ridges and spits can provide valuable information for the marine environment, geology, and sedimentmorphorolgy (Al-Rashidi & Al-Hurban, 2019), vulnerability to anthropogenic hazards (Al-Hurban, 2014) protection and conservation of marine natural resources and coastal zone integrated management and sustainable use.

The beach is constituted of almost 100 m wide fine-medium oolitic limestone. The tidal land is blanketed with sand spits and bars. To the land side, from the oolitic limestone zone, there exists a visible sandy tidal flat, which possesses a rocky bottom underlying thick sand deposits engraved by a group of creeps and channels (Al-Ghadban, 1980, 1990).

II. Previous Studies

Studies conducted on the recent sediments of the Arabian Gulf included studying the shallow-marine sediments of Kuwait's water. Mohammed (1978), Khalaf and Ala (1980), Khalaf et al. (1984a,b), Al-Bakri et al., 1984, Al-Hurban, 2014, and Al-Rashidi & Al-Hurban, 2019) studied the geological and sedimentological properties of the recent surface sediments of the marine environment; in addition to Picha and Saleh (1977), Picha (1978), Al-Ghadban, 1980, Al-Hurban (1996), Al-Hurban and Gharib (2003 and 2004), and (Al-Hurban Al-Ghadban. 2008) who described & the sedimentomorphic characteristics of coastal sediments along the northern and southern part of Kuwait.

The climate changes and weathering processes the area witnessed affected its recent history which was obvious from the formation of the Pleistocene and Holocene coastal ridges that of calcareous sandstone and oolitic limestone composition during the flood flow from south to north (Al-Hurban & Al-Sulaimi, 2009). The sandstone ridges show crossbedding structures pointing out the occurrence of fluvial activities while the sea level was fluctuating, as well as, the oolitic sands continued to deposit and fill in the inter-ridge area.

The submarine morphology in the open bay is characterized by the existence of ridges and banks, as they may depict ancient indurated Pleistocene or early Holocene sediments (limestone, oolitic quartoze sandstone) (Al-Ghadban, 1990). The coastal banks in the nearshore zone are roughly in a parallel alignment to the coastline, whereas the deeper banks constitute extensions of the promontories. The study area is different from other areas in the southern Arabian Gulf in the existing aeolian admixture and the shell fragments (bivalves and gastropods) which are characterized as being angular. Al-Ghadban (1990) stated that the beach is variant in its width (2-5m), which is almost flat of the indistinguishable berm with the shore heading marine word from a marine-abraded cliff of maximum height ranging from 5 and an average of 2.2m high. Most of the previous studies covered the coastal and marine recent sediments in the vicinity of the study area but for the internal domain of the study area, the existence of different marine geomorphological features was just stated not describing their sedimentomorphological characteristics. Subsequently, this study will investigate the gemorphological nature, type, and characteristics of the study area.

Al-Hurban & El-Gamily (2013) stated that sea level in the Arabian Gulf witnessed local fluctuation during the Holocene and late Pleistocene, which affected the geomorphological development and evolution of the study area. During the Würm or last glacial age (70,000 - 17,000 BP) the Gulf region was land instead of the sea (Fairbridge, 1961; Kassler, 1973) where the sea levels were lower than nowadays (100 to 120 m) and the Arabian Gulf has a maximum depth of 100 m. The Holocene sediments of the study area are low siliciclastic constituent indicating of the predominance of arid climates similar to those of the current time. The Flandrian transgression events of high sea levels involved the sedimentation of deposits composed majorly of marine shells, which normally exist in the coastal ridges foot, in the intertidal and subtidal zones.

Aladwani (2022) studied the southern coast of Kuwait in general and analyzed the shoreline changes throughout a 35-year period (1986-2021) using GIS and statistical methods. It was found that the southern shoreline witnessed alternating accretion and erosion processes due to historical changes and intervention of anthropogenic activities. A modeling vision was introduced predicting the position of the southern coast of Kuwait in 2030 and 2050.

a) Comparison with similar areas

The study area is of a very uneven bottom structure, as the banks and ridges constitute a submerged older surface flooded by a Holocene transgression, but with less abundant and less thickness depositional. Only very thin layers of Holocene sediments cover the rocky bottom of the area (Al-Ghadban, 1990).

Comparison with other similar areas/ environments in the Arabian Gulf (e.g., Kuwait Bay, Mahammad and Shamlan, 1977, off the coast of Iran, Seibold *et al.*, 1973; off the Qatar coast, Houbolt, 1957; off the United Arab Emirates coast, Shinn, 1973) showed the followings:

- 1. Existence of high carbonate content due to the influence of the little inflow of river-transported material (where Shatt Al-Arab is the closest river to the area).
- 2. More aeolian material are received by the Arabian Gulf sediments (Kukal and Saadallah, 1973), which considerably contributes to the origin of silt size fraction of the sediments in the studied area. Nevertheless, such a large contribution is not observed along the Qatar coast.
- 3. Although the proven detrital nature of the existing carbonate in the area of investigation, the grains are consistently angular differing from the observations of Houbolt's (1957) along the coast of Qatar.

Energetic tides (3m as a tidal range) and created tidal currents (1.5m/s) in the study area are common in the region of the Arabian Gulf. Such tidal currents would result in reworking the sediments as they form strong longshore and offshore currents (Figs. 2(a,b) & 3), which are different from the case in the areas that almost for tides, e.g., the Gulf of Mexico (Al Mukaimi et al. (2018a,b)) the Caribbean Sea, the Red Sea, and the Mediterranean. As a result, many variations in surficial sediment characteristics can be found among arid subtropical carbonate basins, where such characteristics can be attributed to the variability in terrestrial sediments supply, the structure of the bottom, wind activity, availability of tides, and the activity of organic nature.

III. METHODS AND MATERIAL

For this study, the LANDSAT images (path 165, rows 40) are used to study the spatial and temporal changes in the study area and to estimate the geomorphological changes in the coastal area between Ras Al-Julaiha and Ras Az-Zour during different periods. The main source for the images for this research was Landsat from the United States Geological Survey (USGS). After acquiring the images, a pre-prepared mask was used to crop the images for the investigated area. All the processing was done using two software ArcMap and ENVI. Subsequently, the prepared images

were used to quantify the changes that occurred throughout the years.

The coastline can even be extracted from a single-band image, since the reflectance of water is

nearly equal to zero in reflective infrared bands, and the reflectance of the absolute majority of land covers is greater than water (Alesheikh et.al. 2007).

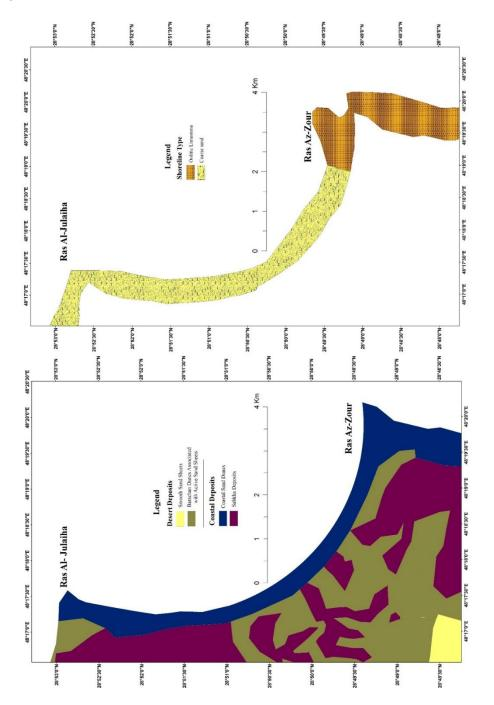


Fig. 2(a, b): Sedimentological and geomorphological maps of the study area: a. Sedimentological map (modified after Al-Hurban, 2014), b. Coastal geomorphological map (modified after Abou-Seida & Al-Sarawi, 1990).




Fig. 3: Streamline of the expected tidal flow pattern off Ras Al-Julaiha and Ras Az-Zour headlands, showing the resulting residual circulation (modified after Al-Bakri etal., 1985).

The coastal area between Ras Al-Julaiha and Ras Az-Zour was extracted from the near-infrared band. Near-Infrared band exhibits a strong contrast between land and water features due to the high degree of absorption of near-infrared energy by water (Jensen, 2015).

The methodology adopted focused mainly on the following steps (Fig. 4):

- 1. Collection of datasets composed of LANDSAT satellite imagery.
- 2. Radiometric calibration by using radiometric correction that can help to make an analysis and get information from images.
- 3. Image classification based on unsupervised classification algorithms using the near-infrared band.

- 4. Change detection method.
- 5. Analysis and management of all exported data and study the evolution to get the result of final maps.
- a) Data sets used

LANDSAT Satellite imagery is used taken in different periods with a ground spatial resolution of 30 m and 60 m. The obtained images are referenced in the World Geodetic System (WGS84) datum, in Geo Tiff format, and using the Universal Transverse Mercator system (zone UTM 39 North) as a map projection system. The main source for the images for this project was Landsat from the United States geological survey. Table 1 shows a summary of the collected Landsat satellite images for a 48-year period.

Satellite Sensor Type	Year Acquired	Source	Spectral Resolution	Spatial Resolution	
LANDSAT_1 (MSS)	1973	USGS	0.548 to 0.9 µm	60 m	
LANDSAT_5 (MSS)	1984	USGS	0.552 to 0.923 µm	60 m	
LANDSAT_5 (TM)	1994	USGS	0.485 to 2.223 µm	30 m	
LANDSAT_7 (ETM)	2003	USGS	0.483 to 2.206 µm	30 m	
LANDSAT_8 (OLI)	2013	USGS	0.443 to 2.201 μm	30 m	
LANDSAT_8 (OLI)	2021	USGS	0.443 to 2.201 μm	30 m	

Table 1: Collected Landsat images.

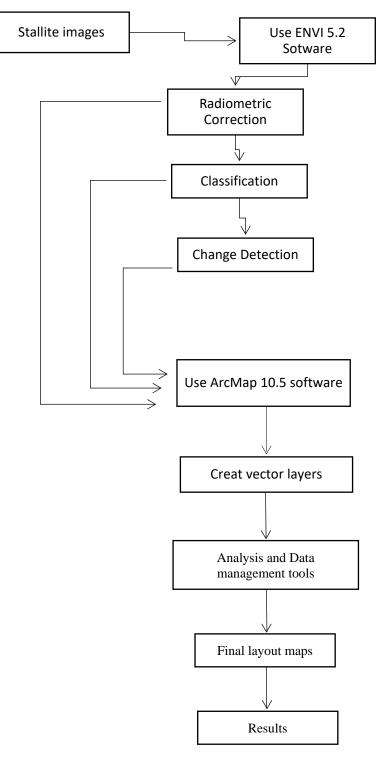


Fig. 4: The methodological framework Including data Input, processing and output.

b) Software Used

Satellite imagery must undergo several preprocessing steps prior to being used in change detection, mapping, and analysis. The datasets, which utilized and processed using the following software:

- 1. ENVI image analysis software (ver.5.3, 2015) is used to import Generic Binary data, display images, and perform a radiometric correction, image conversion, and analysis.
- 2. ArcMap Desktop (ver. 10.5) software with the Geoprocessing extensions was used to view raster and vector data, Analysis and Data management tool, edit and geocode descriptive information, and calculate change detection and mapping.

c) Remote sensing and GIS analysis

i. Digital Image Processing

The following image processing was carried out from LANDSAT images to extract the needed information.

a. Image restoration

ENVI image analysis software (ver.5.3, 2015) is used in this study to carry out digital image processing. The LANDSAT images (path 165/row 40) of 1973 and 2021 were radiometrically corrected to convert the brightness value to radiance value and the subset function of ENVI image analysis software was used to clip the study area from LANDSAT images of 1973 and 2021.

b. Image enhancement

The LANDSAT image of the study area was enhanced by utilizing the enhancement capabilities of ENVI image analysis software. This enhancement is applied to improve the appearance of an image for human visual analysis or occasionally for subsequent machine analysis (Jensen, 2015). The enhanced images were subsequently used to investigate and update the geomorphological features of the study area.

c. Change detection

Changes in the study area were determined by comparing the LANDSAT images in different years. The layer stack function of ENVI image software collected Band near-infrared (NIR) from two images and produces a new, stacked image. Areas of change appear in color in the resultant image. The unsupervised classification, the identities of land cover types to be specified as classes within a scene are not generally known a priori because ground reference information is lacking or surface features within the scene are not well defined (Jensen, 2015). The produced thematic maps from the classification were exported out to separate and quantify the changed areas.

d) Geographic information system (GIS)

All of the GIS functions and analyses in this study were completed with the ArcMap Desktop software (ver. 10.4). All exported raster layers were extracted as GIS layers. These layers hold the shoreline and coastal area.

e) Integration of remote sensing and GIS

The integration of remote sensing data and GIS layers was used to produce a geomorphological change map of the study area. All the extracted information is saved in Geodatabase. The resultant information was analyzed and compared to achieve the project aim.

IV. Results and Discussion

In order to study the geomorphological changes along the coastal area between Ras Al-Julaiha and Ras Az-Zour during the period from 1973 to 2021, change detection maps were developed using remote sensing techniques in 5-period groups (1-5) with an interval of 9 to 11 years, in addition to a net change detection map for the 48-year period (group 6). Table 2 shows the calculated change area along with the length of the shoreline during each group period, as well as, the total area subjected to change and the variation of the length of the shoreline during the 48-year period.

Based on the area in 1973 it was 2361600.0 m² (2.4 km²) and in 1984 become 2954518.3 m² (3.0 km²). In 1973, the northernmost part of the study area including Ras Al-Jalaiah and the southernmost Ras Az-Zour cuspate spit system nicely developed opposite the cape. Also, in the

Table 2: The calculated change area along with the length of the shoreline during each group period and the total calculated change.

Years Group	Change Area- m2	Length- m	Change Area- Km2	Length- Km	Per%
Group 1 (1973 - 1984)	3754800.0	78120.0	3.8	78.1	26
Group 2 (1984 - 1994)	3932442.3	87809.9	3.9	87.8	27
Group 3 (1994 - 2003)	2983011.9	89556.9	3.0	89.6	20
Group 4 (2003 - 2013)	1718182.8	82458.1	1.7	82.5	12

Group 5 (2013 - 2021)	2291619.5	90177.6	2.3	90.2	16
Total	14680056.6	428122.6	14.7	428.2	100
Years	Area-m ²	Length-m	Change Area-Km ²	Length-Km	Per%
1973	2361600.0	74520.0	2.4	74.5	19
1984	2954518.3	78101.9	3.0	78.1	24
1994	2496292.4	89112.7	2.5	89.1	20
2003	1326052.4	78904.9	1.3	78.9	11
2013	1393471.5	80837.6	1.4	80.8	11
2021	1806291.7	86403.2	1.8	86.4	15
Total	12338226.3	487880.3	12.3	487.8	100
Final Result	Change Area m2		Change Area-Km2	Length-Km	Per%
Group 6 (1973 - 2021)	3353611.7	98068.3	3.4	9.8	27

southernmost part of the study area including Ras Az-Zour cuspate spit and near the cave sand shoals were developed in 1984. The total area subject to change along the shoreline during the 11 years was calculated to be about 3.8km². In addition, the length of the shoreline has increased successively from 74520.0 m in 1973 (74.5km) to 78101.9 m (78.1km) in 1984 with 26% of the total detected change. Figure 5 shows the change detection map through the period from 1973-1984. During the period from 1984-1994, there was a slight increment in the changed shoreline area by 0.1km² with a total change of 3.9km², as well as a 1% increment of the percentage change (27%). Figure 6 shows the change detection map during this period. These twoperiod groups constituted the peaks for the change in the area of the shoreline in the study area indicating increasing in accretion rate on the account of erosion rate. This may be attributed to the increased of finegrained sediments from Shatt Al-Arab in southern Iraq to the north-northeaster portion of Kuwait State due to the enormous drainage of the Mesopotamian marshes in Iraq and to a smaller degree in Iran between the 1950s and 1990s to clear large areas of the marshes in the Tigris-Euphrates river system. The marshes particularly the central marshes were drained at different times for different reasons (Fig. 7). It was described by the United Nations Environmental Program (UNEP) and other observers as one of the worst environmental disasters of the 20th century. Among the environmental effects according to the UNEP report in 2001 was the desertification of over 7,500 square miles (19,000 km²) of the marshes, which was reflected in the study area by the increase of deflated moving fine-grained sand feeding the southwesterly net longshore current' littoral drift in the study area, justifying the above-mentioned increment in the shoreline area and associated length of the shoreline.

During the third time group (1994-2003) the total area subject was 2983011.9m² (3.0 km²), as well as, the shoreline length was 89.1km with 20% of the total change through the 48-years period. Figure 8 shows the change detection map through the period from 1994-2003. During the second and third-time period groups, there were no big changes in the capes during the 19-year period just the thickness of the shoreline was eroded in the middle and in the upper of the southernmost Ras Az-Zour cuspate. The total area subject to change along the shoreline decreased from the time period group (1984-1994) from 3932442.3 m² (3.9 km²) to 2983011.9m² (3.0 km²) in 1994-2003. This may be attributed to the reflooding that occurred in the marshes as the Central Marshes showed little recovery through 2003 and there was flooding in southern areas that had previously been dry since the early 1990s. This might probably caused less feeding of the deflated sand moving to the north-northeastern portions of Kuwait and consequently to the littoral drift brought by the longshore current in the study area.

Geomorphological Changes by the Action of Coastal Processes and Anthropogenic Activities along the Coastal Zone Between Ras Al-Jalaiah and Ras Az-Zour, Southern Kuwait

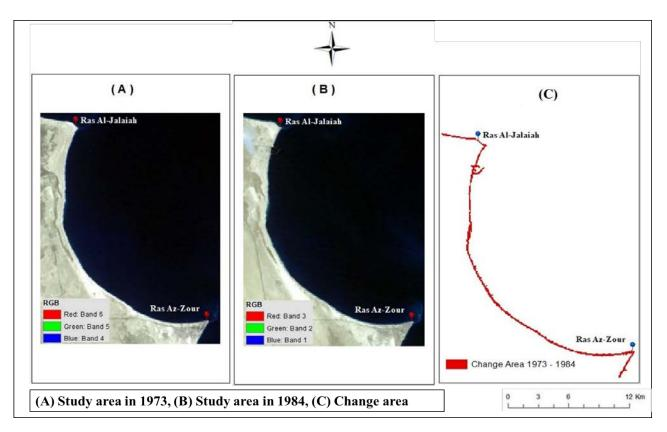


Fig. 5: Maps of the study area in the time-period group (1): (A) Study area in 1973, (B) Study area in 1984, and (C) the change detection map through the period from 1973-1984.

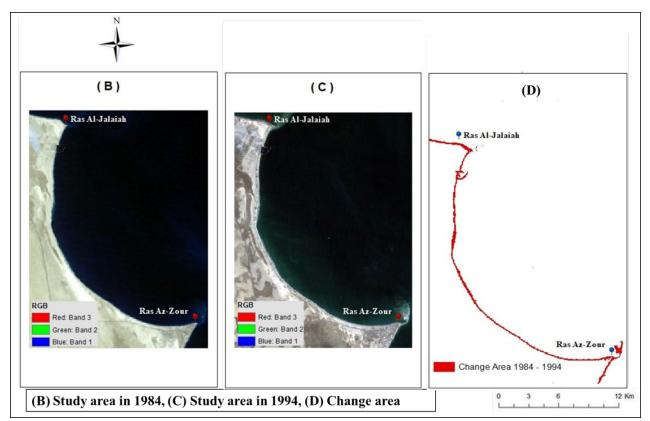


Fig. 6: Maps of the study area in the time-period group (2): (B) Study area in 1984, (C) Study area in 1994, and (D) the change detection map through the period from 1984-1994.



Fig. 7: A 1994 map of the Mesopotamian Marshes with the pink zones showing drained areas (http://www.mapcruzin.com/free-iraq-maps.htm direct link).

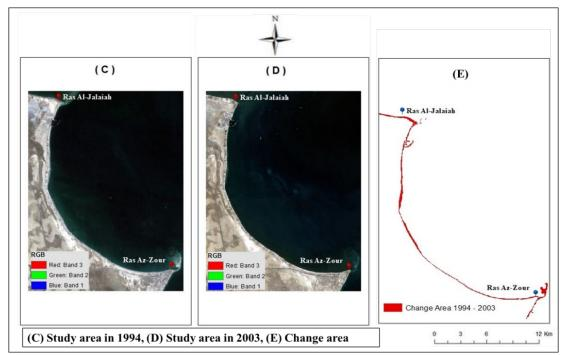


Fig. 8: Maps of the study area in the time-period group (3): (C) Study area in 1994, (D) Study area in 2003, and (E) the change detection map through the period from 1994-2003.

The fourth time period group (2003-2013) recorded the lowest amount of change with a total area subject to change of 1718182.8m² (1.7km²), shoreline length of 82.5km, and 12% of the total change in the 48-year period. Figure 9 shows the change detection map through the period from 2003-2013. In the fifth time-period group (2013-2021) the total area subject to change increased to 2291619.5m² (2.3km²), the length of the shoreline increased to 90177.6m (90.2km), and

16% of the total change in the 48-years period, where figure 10 shows the change detection map through the period from 2013-2021. Both the fourth and fifth time-period groups constituted the fewer amounts of changes as shown in figures 9 and 10, where the total area subject to change along the shoreline during 18 years was calculated to be about 4.5km² and increased from 1718182.8m² (1.7km²) in 2003-2013 to 2291619. 5m² (2.3km²) in 2013-2021.

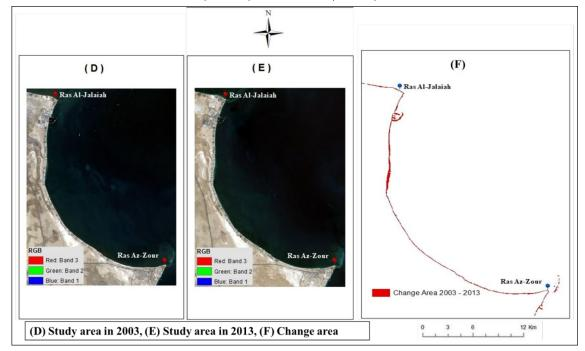


Fig. 9: Maps of the study area in the time-period group (4): (D) Study area in 2003, (E) Study area in 2003, and (F) the change detection map through the period from 2003-2013.

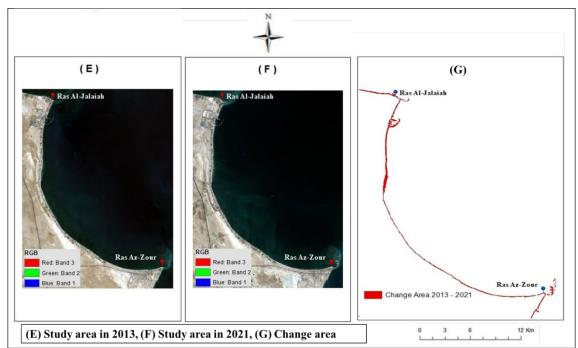


Fig. 10: Maps of the study area in the time-period group (5): (E) Study area in 2013, (F) Study area in 2021, and (G) the change detection map through the period from 2013-2021.

This may be attributed to the development of Al Zour oil refinery project (ZOR) in the southernmost part of Ras Az-Zour, which is regarded as one of the biggest refineries in the world (Fig. 11). Site preparation works started in 2015. Construction on the project commenced in December 2017 and was scheduled to be completed in 2020. It is operated by the Kuwait Integrated Petroleum Industries Company (KIPIC), a subsidiary of Kuwait Petroleum Corporation. It involves the development of a large number of support infrastructure

buildings for administration, security, operations, and maintenance. Project activities also involved feedstock and product supply pipelines, as well as the construction of various channels, a basin for a future jetty, a barge dock, roads, and the construction of a 6.5 million barrels capacity storage tank farm and marine and export facilities (Al Zour Refinery Project (ZOR) -Hydrocarbons Technology (hydrocarbons-technology. com).



Fig. 11: Al Zour oil refinery project (ZOR) in the study area at Az Zour area southern Kuwait (Al Zour Refinery Project (ZOR) - Hydrocarbons Technology (hydrocarbons-technology.com).

Figure 12 shows the net or the total change detection map through the 48-years period from 1973-2021, where The total area subjected to change along the shoreline was calculated to be about 98068.3 m² (3.4 km^2) using GIS techniques. In addition, the length of the shoreline has increased successively from 74520 m (74.5 km) in 1973 to 86403.2 m (86.4 km) in 2021. In the central part of the area, deposits accumulated in the lower portion of the northernmost part of the Ras Al-Julaiha, and erosion took place in the upper portion of the southernmost Ras Az-Zour cuspate.

GEOMORPHOLOGICAL CHANGES BY THE ACTION OF COASTAL PROCESSES AND ANTHROPOGENIC ACTIVITIES ALONG THE COASTAL ZONE BETWEEN RAS AL-JALAIAH AND RAS AZ-ZOUR, SOUTHERN KUWAIT

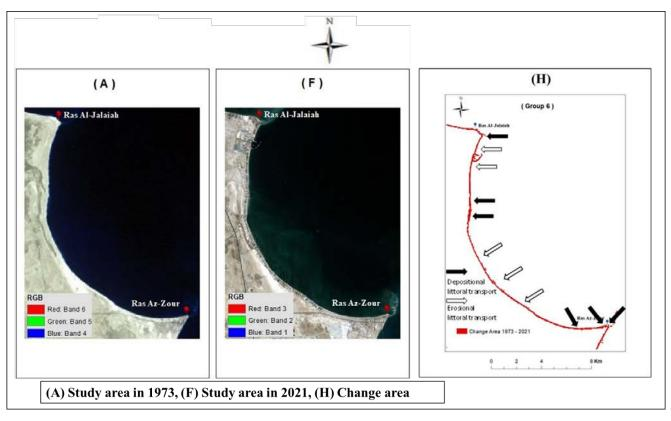


Fig. 12: Maps of the study area in the total time-period group (6): (A) Study area in 1973, (F) Study area in 2021, and (H) the total area subjected to change along the shoreline during the 48-years period (1973-2021).

V. Conclusions

Analyzing the changes in the shoreline of the study area over 48-years period using GIS, remote sensing data, and calculations using the GIS applications, provided conceptual knowledge of the littoral sand debris transport along the shoreline of the study area through locating areas of deposition and erosion. During the different time-periods groups the shoreline of the study area witnessed alternating episodes of deposition and erosion at different rates.

The two large depositional sand spits near the headlands of Ras Al-Julaiha and Ras Az-Zour formed due to the forces of tidal currents around these two headlands. These sand spits are not regularly developed and are not exactly of the same direction as the shoreline before it bends. In the central part of the area, few beach cusps, changed their shape between 1973 to 2021 possibly due to long-shore current activity. The total area subject to change along the shoreline during the 48-years period (1973-2021) was about (98068.3 m²) 3.4 km² and the length of the shoreline has increased successively from (74520 m) 74.5km in 1973 to (86403.2 m) 86.4km in 2021.

The changes were mostly in the southernmost Ras Az-Zour headland and the central part as well as the northernmost of Ras Al-Julaiha. The changes in the tip of the two promontories and the central part of the study area are mainly due to the deposition of aeolian sediments and the littoral debris drift by the northeasterly-southwesterly prevailing longshore current In addition, the anthropogenic activities in the study area, such as Az-Zour oil refinery project in the southernmost part of Ras Az-Zour headland, which is considered as a kind of land reclamation, which causes changes to the coastal morphology of this section, as well as, the shape of the shoreline between 1973 to 2021. Moreover, any actions taken in the neighboring countries or in the vicinity of shorelines can directly or indirectly affect the morphology of the shorelines, such as the environmental catastrophe occurred due to the drainage of the central marshes in Iraq during the 1990s.

According to such changes in the shoreline position would help the integrated management policies in protecting or taking mitigation measures to protect those locations which may subject erosion and consequently considerable infrastructure loss.

The outputs of this study would provide a comprehensive vision of the impact of the intervention and interaction between the anthropogenic activities and the ongoing natural coastal processes in changing the geomorphology of the shorelines. This study could be of good aid in preparing sustainable integrated management plans for such vulnerable coastal sites that are planned to be used for utilities, recreational, touristic, or developmental plants either in Kuwait or other regions worldwide of similar characteristics and protect them

from the adverse implications of beaches loss or shoreline frequent position change.

Acknowledgement

The authors would like to thank the USGS for providing Landsat images, and Mrs. Said for her participation in finalizing the introduced figures.

References Références Referencias

- 1. Abou-Seida, M. M. and Al-Sarawi, M. A., 1990. Utilization and management of coastal areas in Kuwait, Coastal Management 18(4): 385-401. DOI: 10.1080/08920759009362122.
- Aladwani, N. S., 2022. Shoreline change rate dynamics analysis and prediction of future positions using satellite imagery for the southern coast of Kuwait: A case study. Oceanologia, Elsevier, 64: 417-432. https://doi.org/10.1016/j.oceano.2022.02. 002.
- Al-Asfour, T. A., 1978. The marine terraces of the Bay of Kuwait. In W.C. Brice (ED.). An environmental History of the Near and Middle East since the last Ice Age. Academic Press. Pp. 245-254.
- 4. Al-Asfour, T. A., 1982. Changing sea-level along the North coast of Kuwait Bay, Kegan Paul International, London, 250 p.
- Al-Bakri, D. H.; Khalaf, F. I. and Al-Ghadban, A. N., 1984. Mineralogy, genesis and sources of surficial sediments in the Kuwait marine environment, northern Arabian Gulf. Journal of sedimentary petrology. 54(4): pp. 1264-1277.
- Al-Bakri, D. H., Foda, M., Behbehani, M., Khalaf, F. I., Shublaq, W., El-Sayed, M. I., Al-Sheikh, Z., Kittaneh, W., Khuraibit, A., and Al-Kadi, A., 1985. Environmental assessment of the intertidal zone of Kuwait. Report No. EES-35. Kuwait Institute for Scientific Research (KISR): 413.
- Alesheikh, A. A., Ghorbanali, A. and Nouri, N., 2007. Coastline change detection using remote sensing. International Journal of Environmental Science and Technology 4(1):61-66. DOI: 10.1007/ BF03325962.
- 8. Al-Ghadban, A. N., 1980. Recent shallow water sediments in the area between Ras Al-Jalay'ah and Ras Al-Zour (southern Kuwait). MSc. Thesis, Kuwait University, 204p.
- 9. Al-Ghadban, A. N., 1990. Holocene sediments in a shallow Bay southern coast of Kuwait, Arabian Gulf. Marine Geology, 92, pp. 237-254.
- Al-Hurban, A., 1996. Recent surface sediments and landforms of the southern area of Kuwait. Ph.D. Thesis, University of Birmingham, 317p.
- 11. Al-Hurban, A. and Gharib, I., 2003. Morphorological, sedimentological and hydrogeochemical studies of

sabkhas in southern Kuwait. Suppl. Geografia Fisica e. Dinamica Quaternaria Journal, VI, 13-18.

- Al-Hurban, A. and Gharib, I., 2004. Geomorphological and Sedimentological characteristics of coastal and inland sabkhas, Southern Kuwait. Journal of Arid Environments 58: 59-85.
- Al-Hurban, A. and Al-Ghadban, A. N., 2008. Coastal processes and beach profile changes along southern coastal area of Kuwait. Kuwait Journal of Science and Engineering, Issue No. 27, Vol. 35. Academic Publishing Council, Kuwait University, ISSN: 1024-8684.
- Al-Hurban, A. and Al-Silaimi, J. S., 2009. Recent surface sediments and landforms of the southern area of Kuwait. European Journal of Scientific Research, Vol. 38 No. 2, pp.272-295 ISSN 1450-216X.
- Al-Hurban, A. and El-Gamily H. I., 2013. Geo-Historical and Geomorphological Evolution of the Sabkhas and Ridges at the Al-Khiran Area, State of Kuwait. Journal of Geographic Information System, 5, 208-221, Scientific Research, doi: 10.4236/jgis. 2013.53020.
- 16. Al-Hurban, A., 2014. Effects of recent anthropogenic activities on the surface deposits of Kuwait. Arabian Journal of Geosciences (Arab J Geosci), Vol. 7, 2:665-691, Springer-Verlag.
- Al Mukaimi, M. E., Kaiser, K., Williams, J. R., Dellapenna, T. M., Louchouarn, P. and Santschi, P. H., 2018a. Centennial record of anthropogenic impacts in Galveston Bay: Evidnece from trace metals (Hg, Pb, Ni, Zn) and lignin oxidation products. Environmental Pollution, 237: 887-899, Elsevier Ltd.
- Al Mukaimi, M. E., Dellapenna, T. M. and Williams J. R., 2018b. Enhanced land subsidence in Galveston Bay, Texas, Interaction between sediment accumulation rates and relative sea level rise. Estuarine, Coastal and Shelf Science, 207:183-193. Elsevier Ltd.
- Al-Rashidi, S. and Al-Hurban, A. E., 2019. Geomorphological changes along the coastline of As Sabriya, northern Kuwait, Arabian Journal of Geosciences, Vol. 12 issue: 9 article no.: 290, DOI: 10.1007/s12517-019-4466-1, Springer, Verlag.
- 20. Al-Sarawi, M.A., Al-Zamel, A., and Al-Rifaiy, I., 1993. Late Pleistocene and Holocene sediments of the Khiran area (South Kuwait). Journal University of Kuwait (Sci.) 20, pp. 145-156.
- Al-Sulaimi. J.S., and El-Rabaa, S.M., 1994. Morphological and morphostructural features of Kuwait. Geomorphology 11, pp. 151-167.
- Bouysse, P., Horn, R., Lapierre, F., LeLann, F., 1976. Etude des grands bancs de sable du Sud-Est de la Mer Celtique. Marine Geology 20 (3), 251–275.

- Central Intelligence Agency The Destruction of Iraq's Southern Marshes, 1994. CIA Publication IA 94-10020 - http://www.mapcruzin.com/free-iraq-ma ps.htm direct link
- 24. Clarke, H. W. M., 1988. Stratigraphy and rock unit nomenclature in the oil-producing area of interior Oman, J. Petrol. Geol., 11, pp. 5-60.
- 25. Dyer, K.R., Huntley, D.A., 1999. The origin, classification and modeling of sand banks and ridges. Continental Shelf Research 19 (10), 1285–1330.
- Fairbridge, R.W., 1961. Eustatic changes in sea level. Physics and chemistry of the earth, 4: pp. 99-185.
- 27. Holm, D. A., 1960. Desert geomorphology in the Arabian Peninsula. Science, Vol. 132, pp. 1369-1379.
- 28. Houbolt, J. C., 1957. Surface sediments of the Persian Gulf near the Qatar Peninsula. Ph.D. Dissert., University of Utrecht (Mounton and Co., The Hague).
- Jensen, J. R., 2015. Introductory Digital Image Processing: A Remote Sensing Perspective (4th ed.) USA: University of South Carolina.
- Jung, W.Y., Suk, B.C., Min, G.H., Lee, Y.K., 1998. Sedimentary structure and origin of a mud-cored pseudo-tidal sand ridge, eastern Yellow Sea, Korea. Marine Geology 151 (1–4), 73–88.
- Kassler, P., 1973. The structural and geomorphic evolution of the Persian Gulf. In the Persian Gulf. Edited by B. H. Purser, Springer – Verlag. New York: PP. 11-32.
- Khalaf, F. I. and Ala, M., 1980. Mineralogy of the recent intertidal muddy sediments of Kuwait. M. Sc. thesis, Kuwait University.
- Khalaf, F.I.,Al-Bakri, D., and Al-Ghadban,A., 1984a. Sedimentological characteristic of the surficial sediments of the Kuwaiti marine environment, northern Arabian Gulf, Sedimentology, Vol. 31 (4), pp. 531-545.
- Khalaf, F.I., Gharib, M.I., and Al-Hashash, M.Z., 1984b. Types and characteristics of the recent surface deposits of Kuwait, Arabian Gulf. Journal of Arid Environments, 7: 9-33.
- 35. Kukal, Z. and Saadallah, A., 1973. Aeolian admixture in the sediments of the northern Persian Gulf. In: B.H. Purser (Editor), The Persian Gulf. Springer, New York, pp. 115-122.
- Lees, G. M., 1928. Physical geography of the South-East Asia. Geographical Journal 71, pp. 441-470.
- Liu, Z.X., Xia, D.X., Berne´, S., Wang, K.Y., Marsset, T., Tang, Y.X., Bourillet, J.F., 1998. Tidaldepositional systems of China's continental shelf, with special reference to the eastern Bohai Sea. Marine Geology 145 (3–4), 225–253.

- Mohammed, M. A., 1978. Preliminary marine geological studies on recent sediments of Kuwait Bay. Journal of University of Kuwait (Science), 5: 151-160.
- 39. Mohammed, M. A. and Shamlan A., 1977. Organic matter content in Kuwait Bay sediments as an index of pollution. Journal of University of Kuwait (Science), 5: 170-185.
- 40. Off, T., 1963. Rhythmic linear bodies caused by tidal currents. American Association of Petrology and Geology Bulletin 47(2), 324–341.
- 41. Park, S.C., Lee, B.H., Han, H.S., Yoo, D.G., Lee, C.W., 2006. Late Quaternary stratigraphy and development of tidal sand ridges in the eastern Yellow Sea. Journal of Sedimentary Research 76 (9), 1093–1105.
- 42. Partow, H., Witt, R., Fosnight, G., Singh, A. and D with overall supervision by Ron Witt, and Del Pietro, D., 2001. The Mesopotamian Marshlands: Demise of an Ecosystem in: Early Warning and Assessment Technical Report, UNEP/DEWA/TR.01-3, UNEP DEWA/GRID-Geneva in cooperation with GRID-Sioux Falls and the Regional Office for West Asia (ROWA). ISBN: 92-807-2069-4.
- 43. Picha, F. and Saleh, A., M., 1977. Quaternary sediments in Kuwait. Journal of University of Kuwait (Science) 4.pp. 169-184.
- 44. Picha, F., 1978. Depositional and diagenetic history of Pleistocene and Holocene oolitic sediments and sabkhas in Kuwait, Persian Gulf: Sedimentology, Vol.25, pp. 427-450.
- Saito, Y., Katayama, K., Ikehara, K., Kato, Y., Matsumoto, E., Oguri, K., Oda, M., Yumoto, M., 1998. Transgressive and highstand systems tract and post-glacial transgression, the East China Sea. Sedimentary Geology 122 (1–4), 217–232.
- 46. Saleh, A. A. M., 1975. Pleistocene and Holocene oolitic sediments in the Al-Khiran area: M. Sc. thesis, Kuwait University.
- Seibold, E., Diester, L., Fuherer, D., Lange, H., Muller, P. and Werner, F., 1973. Holocene sediments and sedimentary processes in Iranian port of the Persian Gulf. In: B.H. Purser (Editor), The Persian Gulf. Springer, New York, pp. 57-80.
- Shinn, E. A., 1973. Recent intertidal and nearshore carbonate sedimentation around rock highs, E. Qatar, Persian Gulf. In: B. H. Purser (Editor), The Persian Gulf. Springer, New York, pp. 193-198.
- 49. Stride, A.H. (Ed.), 1982. Offshore Tidal Sands, Processes and Deposits. Chapman & Hall, London, 222pp.
- 50. Youash, Y.Y., 1984. Geology and mineral resources of Kuwait. Proceedings of the 27th International Congress on Non-Metallic Mineral Ores, Moscow 15, 31–121.
- 51. Al Zour Refinery Project (ZOR) Hydrocarbons Technology (hydrocarbons-technology.com