

Global Journal of Human Social Science Geography, Geo-Sciences, Environmental Disaster Management

Volume 13 Issue 5 Version 1.0 Year 2013

Type: Double Blind Peer Reviewed International Research Journal

Publisher: Global Journals Inc. (USA)

Online ISSN: 2249-460x & Print ISSN: 0975-587X

Run-off Farming in Reducing Rural Poverty in the Cholistan Desert

By Farooq Ahmad

University of the Punjab, New Campus, Lahore, Pakistan

Abstract - This study provides an overview of the potential impact of employing indigenous rainwater- harvesting technology in alleviating poverty in the Cholistan Desert of Pakistan. Ideal characteristics for run-off farming catchments result from the combination of landforms and soil properties. Many soils in the region exhibit low to very low infiltration and high levels of run-off. It has been demonstrated that there is a direct relationship between water availability and poverty reduction. This study outlines both the advantages and disadvantages of the indigenous rainwater-harvesting technology in reducing rural poverty and recommends its use with modern water harvesting techniques.

Keywords: Catchment, Cholistan, environment, Hakra River, precipitation, runoff.

GJHSS-B Classification : FOR Code : 070107



Strictly as per the compliance and regulations of:



© 2013. Farooq Ahmad. This is a research/review paper, distributed under the terms of the Creative Commons Attribution-Noncommercial 3.0 Unported License http://creativecommons.org/licenses/by-nc/3.0/), permitting all non-commercial use, distribution, and reproduction in any medium, provided the original work is properly cited.

Run-off Farming in Reducing Rural Poverty in the Cholistan Desert

Farooq Ahmad

Abstract - This study provides an overview of the potential impact of employing indigenous rainwater- harvesting technology in alleviating poverty in the Cholistan Desert of Pakistan. Ideal characteristics for run-off farming catchments result from the combination of landforms and soil properties. Many soils in the region exhibit low to very low infiltration and high levels of run-off. It has been demonstrated that there is a direct relationship between water availability and poverty reduction. This study outlines both the advantages and disadvantages of the indigenous rainwater-harvesting technology in reducing rural poverty and recommends its use with modern water harvesting techniques.

Keywords: Catchment, Cholistan, environment, Hakra River, precipitation, runoff.

I. Introduction

he Cholistan Desert is an extension of the Great Indian Desert (Figure 1), which includes the Thar Desert in Sindh province of Pakistan and the Rajasthan Desert in India, covering an area of 2,580,000 ha. It lies within southeast quadrant of the Punjab province between 27°42' and 29°45' north latitude and 69°52' and 73°05' east longitude (FAO/ADB, 1993; Arshad et al., 1995; Jowkar et al., 1996; Ahmad, 1998; Ahmad, 1999a; Ahmad et al., 2004; Ahmad, 2005; Ahmad et al., 2005; Ahmad, 2007a; 2007b; Ahmad and Farooq, 2007; Ahmad, 2008; 2012a; 2012b).

The term *run-off collection* is used to describe the process of collecting and storing water for later beneficial use from an area that has been modified or treated to increase precipitation run-off. *Run-off farming* is the integration of all aspects of collection, storage and utilization of the run-off water (Frasier, 1994; Ahmad, 2008).

In ancient history, the first run-off collecting facility was in all likelihood nothing more than a depression in a rock surface that trapped rainwater. The collected water served as a drinking water supply for man and animals (Hardan, 1975; Ahmad, 2008).

These water depression storages are still found in many parts of the world and serve as a drinking water supply (Shanan and Tadmor, 1979; Ahmad, 2008). It is probable that the first constructed water-harvesting facility was simply an excavated pit or other water storage container placed at the out fall of a rocky ledge to catch run-off water during a rainstorm (Frasier, 1994; Ahmad, 2008). The next evolutionary step may have

Author: Department of Geography, University of the Punjab, New Campus, Lahore, Pakistan. E-mail: drylandpk@yahoo.com

been the construction of a rock diversion wall or gutter to provide a larger collection area. Researchers have found signs of early water-harvesting structures believed to have been constructed over 9000 years ago in the Edom Mountains in southern Jordan (Bruins et al., 1986; Ahmad, 2008). There is evidence in Iraq that simple forms of water-harvesting were practised in the Ur area in 4500 BC. Along desert roads, from the Arabian Gulf to Mecca, there still exist water-harvesting systems that were constructed to supply water for trade caravans (Hardan, 1975; Ahmad, 2008).

One of the earliest documented complete runoff farming installations is located in the Negev Desert of Israel. These installations were built about 4000 years ago (Evenari et al., 1961; Ahmad, 2008). The run-off area for these systems was upland hillsides, which were cleared of vegetation, and the soil smoothed to increase run-off. Contour ditches precipitation collected water for irrigating lower-lying fields. These systems provided an irrigated agriculture to an area that today has an average annual precipitation of approximately 100 mm. There is evidence that similar systems were used 500 years ago by the Native Americans in the southwestern region of the USA (Woodbury, 1963; Ahmad, 2008). Evidence of other ancient water-harvesting systems has been uncovered in Northern Africa. There is an uncertainty as to why most of these systems were abandoned. It is possible that the reticulation systems became clogged with silt or that the soils in the crop growing areas became infertile due to increased salinity. Others have speculated that some form of political instability or maybe a climate change in the areas forced the abandonment of the systems (Shanan and Tadmor, 1979; Kohei, 1989; Ahmad, 2008).



Figure 1: Location map of Cholistan Desert

II. Research Design and Methods

The work involves investigation on both constructional and depositional aspects of the archaeological record and the micro-environmental conditions (Ahmad, 2011). It is often possible to relate a soil type to a particular ecological niche in the landscape (Retallack, 1994; Buol et al., 2003; Ahmad, 2011). Soils and their properties is the product of different soil-forming factors (Jenny, 1941; Ahmad, 2011) and the parent material. As soil-forming factors also govern geomorphic processes, landscape evolution is intimately related to soil development (McFadden and Kneupfer, 1990; Kapur and Stoops, 2008; Ahmad, 2011; Kapur et al., 2011).

Traditional purposes for water resources control, storage and delivery include soil erosion prevention, rainwater harvesting, irrigation and supply of drinking water. Some of the structures associated with this have survived for many centuries. This indicates that advanced procedures had been used in their design and construction. However, it appears that indigenous knowledge has neither been well documented nor scientifically analyzed in order to utilize it for supporting the sustainable development of rain-fed run-off and spate-irrigated farming (Ahmad, 1999c).

The purpose of this study was to review and consider the potential for using water harvesting of runoff for agricultural and domestic uses to alleviate poverty in the Cholistan Desert region of Pakistan.

a) Climate of the Study Area

The climate of the area is an arid sub-tropical, continental type, characterized by low and sporadic rainfall, high temperatures, low relative humidity, high rates of evaporation and strong summer winds (Khan, 1957; Ahmad, 2008). The study site is one of the driest and hottest areas in Pakistan. The mean annual temperature of the area is 27.5°C; the mean summer temperature is 35.5°C, and the mean winter temperature is 18°C. The mean maximum summer temperature is 46°C (Figure 2) and the mean minimum winter temperature is 7°C. The month of June is the hottest and daily maximum temperature normally exceeds 45°C and occasionally is above 50°C (Ahmad, 2002a; Ahmad, 2008). The daily maximum temperature decreases in July due to the monsoon rainy season. There is always an abrupt fall in temperature during the nights. Most of the rainfall in the area is received in the months of July, August and September during the monsoon season. The annual rainfall varies between 100 and 250 mm. About half of the total rainfall events do not result in runoff, although they usually result in a favourable environment for the growth of vegetation (Abdullah et al., 1990; Ahmad, 2008).

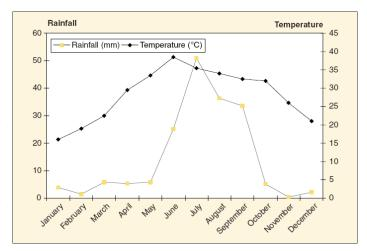


Figure 2: Ombrothermal diagram of Cholistan Desert Source: After Akhter, R. and Arshad, M. (2006).

b) Geomorphology

Geomorphologically the area presents relatively complex pattern of alluvial and aeolian deposition which has developed from: (a) wind resorting of the sediments into various forms of sand ridges, (b) re-sorting and further deposition in spill channels, (c) deposition of sediments into clayey flats and (d) wind re-sorting and dune formation (FAO/ADB, 1993; Ahmad, 2008). The soils of the area have been developed by two types of materials, viz. river alluvium and aeolian sands (Ahmad, 2002a; Ahmad, 2008). The alluvium consists of mixed calcareous material, which was derived from the igneous and metamorphic rocks of the Himalayas and was deposited by the Sutlej and abandoned Hakra Rivers most probably during different stages in the sub-recent periods. The aeolian sands have been derived mainly from the Rann of Kutch and the sea coast and also from the lower Indus Basin. Weathered debris of the Aravalli has also contributed. The material was carried from these sources by the strong south-western coastal winds (FAO/ADB, 1993; Ahmad, 2008).

Based on differences in landform, parent material, soils and vegetation, the Cholistan Desert can be divided into two main geomorphic regions: the Northern region, known as the Lesser Cholistan, which constitutes the desert margin and consists of a series of saline alluvial flats alternating with low sand ridges/ dunes; and the Southern region, known as the Greater Cholistan, a wind re-sorted sandy desert, which is comprised of a number of old Hakra River terraces with various forms of sand ridges and inter-ridge valleys (Baig et al., 1975; Tahir et al., 1995; Ahmad, 2008). The Mega Land Systems (Lesser and Greater Cholistan) are split into eight Macro Land Systems (Figure 3), based on geomorphology which controls soils, moisture and eventually vegetation - an important component of the range ecosystems on which pastoralism depends (Figure 4, 5).

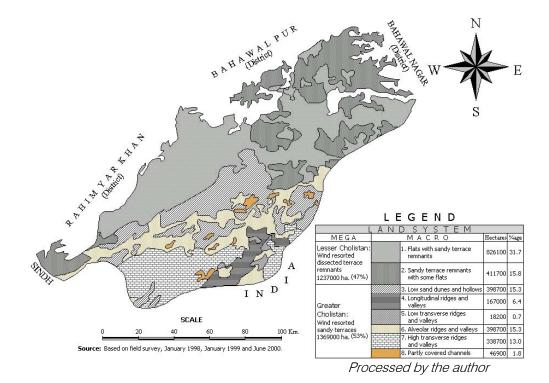


Figure 3: Land system of Cholistan Desert



Figure 4: Habitation condition on sandy desert at Cholistan Desert. Ahmad, Farooq 2008



Figure 5: Lizard looking for food at Cholistan Desert. Ahmad, Farooq 2008

Soils C)

The sand dunes have undulating to steep topography, with the dunes lying parallel to each other and connected by small streamers. They are very well drained and have coarse textured, structure-less soils derived from aeolian material. The near level to gently sloping areas have deep to very deep sandy soils which are very well drained, calcareous and coarse textured (Baig et al., 1975; Ahmad, 2008). Loamy soils occur on the level to near level areas with hummocks of fine sand on the surface. These soils are moderately deep, relatively well drained, calcareous and with a moderately coarse to medium texture (Baig et al., 1975; FAO/ADB, 1993; Ahmad, 2008). Clayey soils occur on level areas and are moderately deep, poorly drained, calcareous, saline-sodic (Table 1), moderately fine textured to fine textured with a pH range from 8.6 to 10.0 (Baig et al., 1980; Ahmad, 2008).

Table 1: Types of soil and wind erosion

| Soil Types | Total Area (ha) | Total Area (%) | Wind Erosion (degree) | Wind Erosion Area (ha) | Wind Erosion Area (%) |
|--|--------------------|-------------------|-----------------------------|------------------------------|-----------------------------|
| Loamy soils | 58,700 | 2 | Moderate | 58,700 | 2 |
| Saline sodic clayey soils (<i>Dhars</i>) | 441,900 | 17 | Non or slight | 441,900 | 17 |
| Sandy soils | 945,500 | 37 | Severe | 2,079,400 | 81 |
| Sand dunes | 1,133,900 | 44 | | | |
| Total | 2,580,000 | 100 | Total | 2,580,000 | 100 |

Source: After Pakistan Desertification Monitoring Unit (1986).

Water resources of Cholistan Desert

The primary source of water is rainfall and this is the only source of potable ("sweet") water in Cholistan. Rainwater is collected in natural depression or manmade ponds called locally "tobas" (Figure 6, 7). There are 598 tobas in Cholistan (CDA, 1996; Ahmad, 2008) where desert dwellers collect and store rainwater from natural catchments. Dhars provide an efficient catchment for rainwater-harvesting. Water loss through evaporation from these ponded water storages was estimated to be higher than for seepage losses (Khan et al., 1990; Ahmad, 2002a; Ahmad, 2008). The average rainfall in Cholistan is 100-250 mm. Most of the rainfall is received during the monsoon season from July to September however; some of it may fall during winter. If harvested and stored appropriately, a large quantity of water would be available for humans and livestock as well as for plant nurseries and growing forage (Baig et al., 1980; Ahmad, 2008).

The secondary source of water in the Cholistan is groundwater, which is saline and not suitable for drinking or agricultural purposes. However, in this region, even brackish water is being used for livestock and other domestic purposes. The aguifers in the Cholistan are deep as a result of the absence of stream flow and only neglible recharge from rainwater. Changes in water quality of wells relates to the type and amount of salts present in the parent material. Most of the groundwater resources are alkaline in reaction causing precipitation of Ca²⁺, SO₄²⁻ and CO₃²⁻ ions and increasing the ionic balance of Na⁺ and Cl⁻ in the water (Abdullah et al., 1990; Ahmad, 2008). The groundwater, located at depths ranging from 30 to 90 metres, has salinity levels ranging from 368 to 35,000 mg/l of total dissolved solids (Baig et al., 1980; Ahmad, 2008).

Two major aquifers in the Cholistan have "sweet" water but these are surrounded by saline water. The main aguifer extends for 80 km from Fort Abbas towards Moujgarh, and is 10-15 km wide. The aquifer lies between 40 to 100 metres below the surface and has an estimated volume of 10 gigalitres (FAO/ADB, 1993; Ahmad, 2008).

The second aguifer has its centre approximately 20 km north-west of Derawer Fort. It occupies an area of 50 km², has a maximal thickness of 100 metres, and lies about 25 metres below the surface. This "sweet" aguifer is surrounded and underlain by bodies of brackish to saline waters (FAO/ADB, 1993; Ahmad, 2008). "Sweet" water in Cholistan is also present as isolated lenses at Phulra, Mouigarh, Dingarh and Derawer Fort along the abandoned Hakra River bed and Bhai Khan, Ghunnianwala, Islamgarh, Lakhewala and Renhal near the Pakistan-India border. Salinities of less than 1,900 mg/l TDS at the last three locations indicate they are more than suitable for human drinking. Livestock can tolerate levels as high as 15,000 mg/l TDS, or more in the case of camels (Baig et al., 1975; Baig et al., 1980; Ahmad, 2008).



Figure 6: Adaptive approach for local toba at Cholistan Desert. Ahmad, Farooq 2008



Figure 7: Indigenous approach for local toba at Cholistan Desert. Ahmad, Faroog 2008

Because of low and spatially erratic rainfall, water scarcity in Cholistan is endemic. Low rainfall, high infiltration in the sandy soils and rapid evaporation preclude the establishment of permanent sources of surface water in the desert. However, shallow ephemeral lakes are formed in *dhars*, which have highly impervious loam or clay soil bases, often of a saline or saline-sodic nature (Abdullah et al., 1990; Ahmad, 2008). The *dhars* are surrounded by sand dunes so that they form a terminal drainage system.

e) Surface water development for irrigation

Water harvesting/runoff-farming in the Cholistan Desert can play an important role in supplying local people and their livestock with drinking and minor irrigation. It is estimated that if approximately 60% of the average annual rainfall of 120 mm was harvested from 17% of the total catchment area (i.e. the saline-sodic component - Table 1) then 318 MI of water could be stored and used for drinking and growing vegetables

per year. This volume would cover approximately 106000 ha to a depth of 30 cm. It is observed that at Dingarh, where the soil is clayey, run-off is initiated after 11 mm of rainfall and on sandy soils the run-off starts after receiving approximately 33 mm of continuous rainfall. The Pakistan Council of Research in Water Resources (PCRWR) is collecting run-off at Dingarh in earthen excavations which are 32.11 m sq and 3.67 m deep (volume = 3784 m³) (PADMU, 1986; Ahmad, 2008).

Water harvesting/runoff-farming techniques are technically sound methods of water supply. There have been many water-harvesting/runoff-farming systems constructed and evaluated at many different locations in the world. Some of the systems have been outstanding successes, while others were complete failures. Some of the systems failed, despite extensive effort, because of material and/or design deficiencies. Other systems failed, in spite of appropriate material and design, because of social and economic factors that were not

adequately integrated into the systems (Frasier, 1983; FAO, 1994; Ahmad, 2008). Other factors contributing to the failures were personnel changes, the water were not needed, lack of maintenance and/or communication failures. A successful system must be (Cluff, 1975; Hutchinson et al., 1981; Pacey and Cullis, 1986; Ahmad, 2008):

- Technically sound, properly designed and maintained
- Socially acceptable to the water user, and
- Economically feasible in both initial cost and maintenance at the user level.

The landforms and soil characteristics of the Cholistan Desert indicate that it is a very suitable area for rainwater harvesting. Some sites, partly because of their very poor drainage, are capable of generating maximum run-off (Shanan and Tadmor, 1979; Ahmad, 2008). Water infiltration is low to very low in the fine textured soils of the Cholistan desert. This may be related to the absence of soil pores or very poor porosity. Figure 8 illustrates the areas in the Cholistan Desert which are considered suitable for rainwater harvesting.

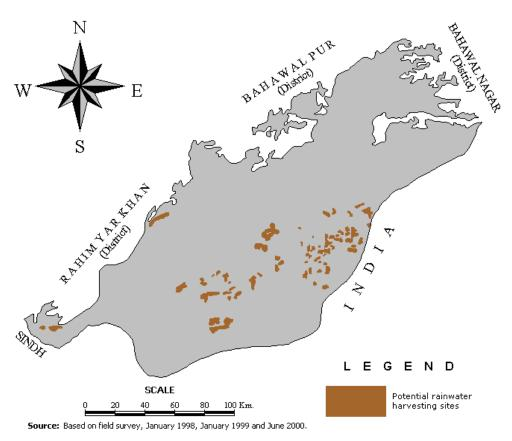


Figure 8: Potential rainwater harvesting sites in the Cholistan Desert Processed by the author

Use of ground saline water for irrigation in Cholistan Desert

Although the groundwater is saline, it can be used for irrigation to grow salt tolerant trees, vegetables, crops and fodder grasses in non-saline, non-sodic coarse textured soils (Baig et al., 1975; Ahmad, 2008). This can occur with minimum adverse effects due to the rapid leaching of salts beyond the root zone (Abdullah et al., 1990; Ahmad, 2008).

Flushing of salts from the root zone also occurs after rain. Furthermore, fine textured saline-sodic soils can be used for growing palatable grasses which are very salt tolerant and capable of surviving in soils with otherwise poor agricultural potential. The sandy and loamy textured soils that cover 1 million ha can be brought under agriculture by using underground saline water and harvested rainwater (Ahmad, 1999b; Ahmad, 2008).

Experiments have shown that where sandy gravel or dune sands occur, plants can survive very well under the use of harvested rainwater and vast areas of land could be irrigated. Moderately saline irrigation water stimulates vegetation, assists the benevolent bacteria of the soil and improves yield and quality. Further, use of brackish water reduces soil evaporation, transpiration of plants and increases resistance to drought (Abdullah et al., 1990; Ahmad, 2002b; Ahmad, 2008).

g) Water harvesting and conservation as a strategic tool Current strategies for combating drought include early warning and drought monitoring,

contingency crop planning for drought-proofing, integrated watershed management, improved agronomic practices, alternative land use systems, management of livestock, animal health, feed and fodder resources and socio-economic aspects (Khan, 1992; Ahmad, 2008). All these components are essential and important and contribute to the alleviation of the impacts of drought. However, it has been noted that the most strategic tool for combating and mitigating droughts is enhanced water supplies at the local level (Sharma, 2003; Ahmad, 2008). This may be achieved partially through importing water from other less affected regions, but more sustainably through water harvesting and conservation in the drought prone region itself. Water harvesting, although an age-old practice is emerging as a new paradigm in water resource development and management due to recent efforts of both government and non-government organizations and several innovative communities (Sharma, 2001; Ahmad, 2008). Several 'bright spots' of successful water harvesting measures for drought-proofing are readily evident in operation in Pakistan, India, Iran, China and several other countries (Michael and Jowkar, 1992; Jowkar and Michael, 1995; Ahmad, 2008). The water resources generated locally help in meeting domestic and livestock needs, provide water for supplementary irrigation, enhance groundwater recharge, reduce storm water discharges, urban flooding and sea water intrusion in coastal areas. Participatory management of water resources ensures effective utilization, maintenance and sustainable operation of these systems (Ahmad, 1997a; Ahmad, 2008).

The Government of Pakistan is committed to international action in dealing with issues of sustainable development and poverty-eradication and is taking the necessary steps, given its resource and capacity constraints, to honour its pledge to contribute to the targets agreed to by the member states of the UN in the Millennium Development Goals (Farooq et al., 2007; Ahmad, 2008). It is the firm resolve of the Government to work with the various stakeholders in the public and private-sector in meeting those commitments (Ahmad, 1997a; Ahmad, 2008).

h) Poverty Issues

The main issues of poverty (GOP and IUCN, 1992; Ahmad, 2008) in areas such as the Cholistan Desert relate to:

- Drinking water scarcity for human and livestock population.
- Fodder shortage for livestock.
- Forced migration of human and livestock toward irrigated lands due to shortage of water and fodder.
- Absence of a proper livestock marketing system.
- Absence of industry relevant to livestock products milk, wool and hides.
- Lack of medical facilities for humans and livestock.

- Lack of education because of the non-availability of schools and teaching staff.
- Lack of communication facilities.

It has been observed that poverty and lack of water, even for drinking, tend to encourage people to focus on immediate needs rather than on those benefits that may materialize only in the long term (GOP and IUCN, 1992; Kharin et al., 1999; Ahmad, 2008). This is not to say that poor land users are land degraders (Thomas, 1997; Ahmad, 2008), while the rich are conservers. Soil conservation is often viewed by many land users as being a cost and inconvenient (Farooq et al., 2007; Ahmad, 2008).

The traditional knowledge of the local inhabitants enables them to detect soil moisture and water-holding capacity using very simple methods (UNEP, 1991; Ahmad, 2008). They examine the soil subsurface for moisture, and the suitability of the soil agriculture, by rolling up a handful of soil and testing its compactness and stability. This traditional methodology allows the testing for soil moisture before cultivation, a procedure that enhances soil conservation (GOP and IUCN, 1992; Ahmad, 2008). The problems of soil erosion can be addressed, and certain practices can lead to soil enhancement and rebuilding. These options include (Ittelson, 1973; Hanan et al., 1991; Ahmad, 2008):

- Stopping the overuse that leads to the destruction of vegetation.
- Controlling overgrazing of animals (their trampling and grazing diminishes the vegetative cover).
- Enhancing rehabilitation techniques by propagation of native species.
- Careful implementation of agro-diversity (i.e. avoiding the planting of a monoculture).
- Shelter-belts (wind breaks) planted perpendicular to the prevailing wind direction (effective in reducing the wind speed at the soil surface).
- Strip farming: This involves planting crops in widely spaced rows but using the inter-row spaces for another crop to ensure complete ground cover (FAO/UNEP, 1983; Megateli et al., 1997; Ahmad, 2008). This retards overland flow of water, enhances infiltration and reduces soil erosion.

i) Constraints

The major constraint for livestock production in Cholistan Desert is the shortage of "sweet" water (Ahmad, 1997b; Ahmad, 2008). This is compounded by the prolonged droughts (often several years) when *toba* water dries out completely (Ahmad, 2002a; Ahmad, 2008).

In the Greater Cholistan, feed for livestock may still be available during a drought, but the *toba* water is depleted and the thirsty herds are forced to migrate towards semi-permanent settlements where well water is adequate but of poor and saline quality, not fit for

drinking (Baig, 1982; Ahmad, 2008). The wells are unlined and must be re-dug each season. However, in the western part (Lesser Cholistan) the quantities of both water and feed are inadequate during drought periods (Khan, 1992; Ahmad, 2008).

Landless pastoralists suffer due to the scarcity of rangelands for grazing in the irrigated fringes (Squires, 1998; IFAD, 1998; Ahmad, 2008) where they work as poorly-paid labour or as tenant farmers on farmlands generally used for agricultural crops (Khan, 1992; Farooq et al., 2007; Ahmad, 2008). The combination of long distances travelled by the livestock in search of forage, very high temperatures (above 50°C), inadequacy of feed, under-nourishment and highly saline drinking water from wells, all contribute to high mortality rates.

Conclusions III.

The potential for water harvesting in different countries and regions is not yet fully understood, quantified and implemented. Indigenous and innovative technologies in the form of micro-catchments, storage cisterns, run-off water harvesting based farming, embankment ponds, check dams on natural streams, percolation tanks, recharge tube wells, sub-surface barriers, integrated watershed development and rainwater-harvesting in urban areas offer a large potential even under water scarce regions.

Several village-level success stories have demonstrated that water harvesting based development paradigms were able to mitigate drought and positively impact on household economies. Limited studies indicate that rainwater-harvesting measures, when adopted on a large scale, may minimize the risk of water scarcity even during severe drought years. Further research is needed to ascertain more accurately to what extent these interventions would assist communities to withstand droughts.

Water harvesting as a strategic tool for drought mitigation can be realized through a policy framework to develop institutional mechanisms for water harvesting at different levels such as user, watershed, urban locality, district, state and federal level by having representatives from local level people's institutions, non-government organizations and concerned government departments. It is recommended that small and micro-water harvesting systems should be made an integral part of catchment wide planning and water resource development at the regional and national levels.

Biographical Sketch

Farooq Ahmad is an Assistant Professor at the Department of Geography, University of the Punjab, Lahore, Pakistan. He holds a Ph.D. in Geography (2002) and Post Doctoral Fellow (2009), the Department of Geography, The University of Sheffield, United Kingdom. His expertise is archaeo-historical environmental

surveys and multi-disciplinary studies on ancient settlements in the Cholistan desert. He has contributed more than 50 research papers to international conferences around the globe. His current research involves Rainwater harvesting, Geomorphology, Geoinformatics, Remote Sensing, Satellite Image Processing, Hyperspectral Image Analysis, GPS and Land Surveying.

IV. ACKNOWLEDGEMENTS

The author wishes to thank Dr. Mohammad Arshad (Late), Cholistan Institute of Desert Studies, The Islamia University of Bahawalpur, Pakistan for providing technical assistance during the field study of Cholistan desert and valuable comments on a draftversion of this paper.

References Références Referencias

- Abdullah, M., Akram, M., Khan, A.D. and Qureshi, R.H. (1990). Internal water resources management by plants under various root environment stresses with special reference to kallar grass Leptochloa Fusca. Proceedings of the National Seminar on Water Resources Development and its Management in Arid Areas, 6-8 October 1990, Quetta, Pakistan.
- Ahmad, F. (1997a). Combating desertification through participation of stakeholders. Abstract in NIKAN International Conference on the Territorial Application of Sustainable Development, 10-14 September 1997, Jonquiere, Canada, p.253.
- Ahmad, F. (1997b). UN-convention to combat desertification (CCD) and SCOPE's initiatives in Pakistan. Circular on Desertification 18, Society for Conservation and Protection of Environment (SCOPE), Karachi, Pakistan, pp.33-34.
- 4. Ahmad, F. (1998). Combating desertification: Role of rainwater harvesting in Cholistan. Proceedings of an International Symposium & 2nd Chinese National on Rainwater Utilization, Conference September 1998, Xuzhou, P.R. China, pp.82-89.
- Ahmad, F. (1999a). Ecological restoration in Cholistan. Journal Geographic, Vol. 2(1), pp.34-38.
- Ahmad, F. (1999b). Eco-regeneration and runoff collection in Cholistan. UNEP: Desertification Control Bulletin 35, pp.50-54.
- Ahmad, F. (1999c). Rainwater utilization and ecological restoration in Cholistan. Proceedings of VI International Rangeland Congress, 19-23 July 1999, Townsville, Australia, pp.709-711.
- Ahmad, F. (2002a). Socio-economic dimensions and ecological destruction in Cholistan. Ph.D. dissertation, Department of Geography, University of Karachi, Pakistan. URL: http://eprints.hec. gov.pk/801/01/517.html.htm. (Accessed on May 08,
- Ahmad, F. (2002b). Sustainable management of groundwater in the dry lands of Pakistan.

- Proceedings of 2nd South Asia Water Forum, 14-16 December 2002, Islamabad, Pakistan, pp.93-101.
- 10. Ahmad, F. (2005). Historical and archaeological perspectives of soil degradation in Cholistan. Journal Geographic, Issue No. 10, pp.31-35.
- 11. Ahmad, F. (2007a). Geo informatics application to investigate agricultural potential in Cholistan desert. Journal of Food, Agriculture & Environment, Vol. 5(2), pp.310-314.
- 12. Ahmad, F. (2007b). Archaeo-historical environ of Cholistan and significance of ancient agriculture in Pakistan. Journal of Food, Agriculture & Enviroment, Vol.5 (3&4), pp.392-398.
- 13. Ahmad, F. (2008). Runoff farming in reducing rural poverty in Cholistan Desert. Revista Sociedade & Natureza, Vol. 20(1), pp.177-188.
- 14. Ahmad, F. (2011). Soil classification and micromorphology: A case study of Cholistan desert. Journal of Soil Science and Environmental Management, Vol. 2(11), pp.321-328.
- 15. Ahmad, F. (2012a). Spectral vegetation indices performance evaluated for Cholistan Desert. Journal of Geography and Regional Planning, Vol. 5(6), pp.165-172.
- 16. Ahmad, F. (2012b). Landsat ETM+ and MODIS EVI/NDVI data products for climatic variation and agricultural measurements in Cholistan Desert. Global Journals of Human Social Science: Geography & Environmental Geo-Sciences, Vol. 12(13), pp.1-11.
- 17. Ahmad, F. and Faroog, S. (2007). Role of rainwater harvesting in reducing rural poverty in Cholistan desert. Abstract in 12th All Pakistan Geographical Conference, 19-21 March 2007, Lahore, Pakistan, p.24.
- 18. Ahmad, F., Farooq, S. and Ali, Z. (2004). GIS technique for rainwater conservation in Cholistan. Abstract in Fourth International Conference on Land Degradation, 12-17 September 2004, Murcia, Spain, p.148.
- 19. Ahmad, F., Gulzar, F., Shirazi, S.A., Faroog, S. and Ali, Z. (2005). Agropastoral systems in Cholistan. Proceedings of Silvopastoralism and Sustainable Land Management International Congress, 18-24 April 2004, Lugo, Spain, CAB International, United Kingdom, pp.346-347.
- 20. Akhter, R. and Arshad, M. (2006). Arid rangelands in the Cholistan Desert (Pakistan). Sécheresse, Vol. 17 (1-2), pp.210-217.
- 21. Arshad, M., Altaf-ur-Rehman, R. and Akbar, G. (1995). Cholistan desert in a state of flux. UNEP: Desertification Control Bulletin 26, pp.55-58.
- 22. Baig, M.S., Akram, M. and Hassan, M. (1980). Possibilities for range development in Cholistan desert as reflected by its physiography and soils. The Pakistan Journal of Forestry, pp.61-71.

- 23. Baig, M.S. (1982). Vegetation classification for evaluation of rangeland. Pakistan Soil Bulletin 15, Soil Survey of Pakistan, Lahore, Pakistan.
- 24. Baig, M.S., Khan, Ehsan-ul-Haq, Zaheer, M.R. and Ahmad, M. (1975). Reconnaissance soil survey of Cholistan. Soil Survey of Pakistan, Lahore, Pakistan.
- 25. Bruins, H.J., Evenari, M. and Nessler, U. (1986). Rainwater-harvesting agriculture for food production in arid zones: The challenge of the African famine. Applied Geography, Vol. 6, pp.13-32.
- 26. Buol, S.W., Southard, R.J., Graham, R.C. and P.A. genesis McDaniel, (2003).Soil classification. Blackwell Publishing Company, p.494.
- 27. CDA (1996). Master plan for the development in Cholistan. Cholistan Development Authority (CDA), Bahawalpur, Pakistan.
- 28. Cluff, C.B. (1975). Engineering aspects of water harvesting research at the University of Arizona. Proceedings of the water harvesting symposium, 26-28 March 1974, Phoenix, Arizona, Frasier, G.W. (Ed.), ARS-W-22, US Department of Agriculture, Agricultural Research Service, pp.27-39.
- 29. Evenari, M., Shanan, L., Tadmor, N. and Aharoni, Y. (1961). Ancient agriculture in the Negev. Science, Vol. 133(3457), pp.979-996.
- 30. FAO (1994). Water harvesting for improved agricultural production. Food and Agriculture Organization (FAO), Rome, Italy.
- 31. FAO/ADB (1993). Cholistan area development project. Report No. 59/53 ADB-PAK 58 (Final version), Food and Agriculture Organization (FAO), Rome, Italy.
- 32. FAO/UNEP (1983). Provisional methodology for assessment and mapping of desertification. Food and Agriculture Organization (FAO), Rome, Italy.
- 33. Faroog, U., Ahmad, M. and Jasra, A.W. (2007). Natural resource conservation, poverty alleviation, and farmer partnership. The Pakistan Development 46(4), Review. Vol. pp.1023-1049. http://www.pide.org.pk/pdf/PDR/2007/Volume4/102 3-1049.pdf. (Accessed on November 11, 2011).
- 34. Frasier, G.W. (1983). Water quality from water harvesting systems. Journal of Environmental Quality, Vol. 12(2), pp.225-231.
- 35. Frasier, G.W. (1994). Water harvesting/runoff farming systems for agricultural production. Proceedings of FAO Expert Consultation, 21-25 November 1993, Cairo, Egypt.
- 36. GOP and IUCN (1992). The Pakistan National Conservation Strategy. Environment & Urban Affairs Division and The World Conservation Union, Karachi, Pakistan.
- 37. Hanan, N.P., Prevost, Y., Diouf, A. and Diallo, O. (1991). Assessment of desertification around deep wells in the Sahel using satellite imagery. Journal of Applied Ecology, Vol. 28, pp.173-186.

- 38. Hardan, A. (1975). Discussion: session I. In: Proceedings of the water harvesting symposium, 26-28 March 1974, Phoenix, Arizona, Frasier, G.W. (Ed.), ARS-W-22, US Department of Agriculture, Agricultural Research Service, p.60.
- 39. Hutchinson, C.F., Dutt, G.R. and Anaya, G.M. (1981). Rainfall collection for agriculture in arid and semi-arid regions. Commonwealth Agricultural Bureau, Slough.
- 40. IFAD (1998). Drylands: sustainable use of rangelands into the 21st Century. Squires, V.R. and Sidahmed, A.E. (Eds.), International Fund for Agricultural Development (IFAD), Rome, Italy.
- 41. Ittelson, W.H. (1973). Environmental perception and contemporary perception theory. In: Idem (Ed.), Environment and Cognition, New York, Seminar Press, pp.3-11.
- 42. Jenny, H. (1941). Factors of soil formation. New York, p.146.
- 43. Jowkar, F. and Michael, M.H. (1995). Ethnicity and socioeconomic vulnerability in Pakistan. Institute for Development Anthropology (IDA), Binghamton, New York.
- 44. Jowkar, F., Khan, M.A. and Khan, M. (1996). Socioeconomic dimensions of resource management in Cholistan. Institute for Development Anthropology (IDA), Binghamton, New York.
- 45. Kapur, S. and Stoops, G. (2008). New trends in soil micromorphology. Springer.
- 46. Kapur, S., Eswaran, H. and Blum, W.E.H. (2011). Sustainable land management. Springer.
- 47. Khan, A.D., Akram, M. and Abdullah, M. (1990). Rainwater harvesting in Cholistan desert. Proceedings of the National Seminar on Water Resources Development and its Management in the Arid Areas, 6-8 October 1990, Quetta, Pakistan, pp.59-80.
- 48. Khan, M. (1957). Water balance and magnitude of water deficiency in the arid zone of West Pakistan. Pakistan Geographical Review, Vol. XII (2), pp. 65-69.
- 49. Khan, S.R.A. (1992). Agricultural development potential of Cholistan desert. Linkers Publishers, Lahore, Pakistan.
- 50. Kharin, N., Tateishi, R. and Harahsheh, H. (1999). Degradation of the drylands of Asia. Center for Environmental Remote Sensing (CEReS), Chiba University, Japan.
- 51. Kohei, K. (1989). Agricultural production system in Pakistan. In: A study of urbanization and ecological features of green space in arid and semi-arid regions of Punjab and Gilgit, Pakistan, Chiba University, Japan, pp.52-64.
- 52. McFadden, L.D. and Kneupfer, P.L.K. (1990). Soil geomorphology: The linkage of pedology and superficial processes. Proceedings of the 21st Annual Binghamton Symposium in Geomorphology, Vol. 3, pp.197-205.

- 53. Megateli, N., Schmidt, K. and Wagner, L. (1997). A summary report on the international symposium and workshop on combating desertification. Sustainable Developments, Vol. 4(1), International Institute for Sustainable Development (IISD), Canada, pp.1-10.
- 54. Michael, M.H. and Jowkar, F. (1992). Pastoral women and change in Africa, the Middle East and Central Asia. Institute for Development Anthropology (IDA), Binghamton, New York.
- 55. Pacey, A. and Cullis, A. (1986). Rainwater harvesting: the collection of rainfall and runoff in rural areas. Intermediate Technology Publications, London.
- 56. PADMU (1986). Desertification process in Cholistan desert. **PCRWR** Publication No. Pakistan Desertification Monitoring Unit 7/86, pp.155.
- 57. Retallack, G.J. (1994). The environmental factor approach to the interpretation of Paleosols in factors of soil formation. Fiftieth Anniversary Retrospective. Special Publication: Soil Science Society of America, Madison, p.33.
- 58. Shanan, L. and Tadmor, N.H. (1979). Microcatchment systems for arid zone development. A Handbook for Design and Construction, Ministry of Agriculture, Israel.
- 59. Sharma, B.R. (2001). Availability status, development and opportunities for augmentation of groundwater resources in India. Proceedings of the ICAR-IWMI Policy Dialogue on Ground Water Management, 6-7 November 2001, CSSRI, Karnal, India, pp.1-18.
- 60. Sharma, B.R. (2003). Development of water resources and their efficient utilization in water scarce regions. Proceedings of the International Workshop on "Drought Management Strategies", Iranian National Committee on Irrigations and Drainage, Tehran, Iran, pp.3-12.
- 61. Squires, V.R. (1998). The world's drylands and global change in the 21st century: challenges and prospects. Journal of Arid Land Studies, Vol. 7S, pp.1-13.
- 62. Tahir, M.A., Naim, M.A. and Ahmad, M. (1995). Landforms and soils of Bahawalpur division. Proceedings of the 6th All Pakistan Geographical Conference, 26-29 December 1993, The Islamia University of Bahawalpur, Pakistan, pp.311-325.
- 63. Thomas. D.S.G. (1997). Science and desertification debate. Journal of Arid Environments, Vol. 37, pp.599-608.
- 64. UNEP (1991). Status of desertification and implementation of the United Nations plan of action to combat desertification. UNEP/GCSS. Nairobi.
- 65. Woodbury, R.B. (1963). Indian adoptions to arid environments. In: "Aridity and Man", Publication No. 74, American Association for the Advancement of Science, Washington D.C., pp.55-85.

The author submitted the text of the paper to Revista Sociedade & Natureza, Instituto de Geografia, Universidade Federal de Uberlândia, Brazil for publication. The Revista Sociedade & Natureza is not on the list of approved journals of Higher Education Commission, Pakistan. The author obtained N.O.C. from the editor Revista Sociedade & Natureza, Prof. Dr. Sílvio Carlos Rodrigues and re-submitted the revised and modified text alongwith the N.O.C. to the Editor-in-Chief Dr. Vivek Dubey, Global Journals Inc., USA for republication.