

Rothamsted Research Harpenden, Herts, AL5 2JQ

Telephone: +44 (0)1582 763133 Web: http://www.rothamsted.ac.uk/

Rothamsted Repository Download

A - Papers appearing in refereed journals

Cole, B., Bradley, A. V., Willcock, S., Gardner, E., Allinson, E., Hagen-Zanker, A., Calo, A. J., Touza, J., Petrovskii, S., Yu, J. and Whelan, M. 2023. Using a multi-lens framework for landscape decisions. *People and Nature.* https://doi.org/10.1002/pan3.10474

The publisher's version can be accessed at:

• https://doi.org/10.1002/pan3.10474

The output can be accessed at: <u>https://repository.rothamsted.ac.uk/item/98v7q/using-a-</u> <u>multi-lens-framework-for-landscape-decisions</u>.

© 31 May 2023, Please contact library@rothamsted.ac.uk for copyright queries.

30/06/2023 08:43

repository.rothamsted.ac.uk

library@rothamsted.ac.uk





Using a multi-lens framework for landscape decisions

| Journal: | People and Nature |
|----------------------------------|--|
| Manuscript ID | PAN-21-11-263.R1 |
| Wiley - Manuscript type: | Perspective |
| Date Submitted by the Author: | n/a |
| Complete List of Authors: | Cole, Beth; University of Leicester, School of Geography, Geology and Environment Bradley, Andrew; University of Nottingham Willcock, Simon; Rothamsted Research Gardner, Emma; UK Centre for Ecology & Hydrology Allinson, Ewan; University of Dundee Duncan of Jordanstone College of Art and Design Touza, Julia; University of York Hagen-Zanker, Alex; University of Surrey, Civil and Environmental Engineering Calo, Adam; Radboud Universiteit Petrovskii, Sergei; University of Leicester Yu, Jingyan; University of Surrey Whelan, Mick; University of Leicester, School of Geography, Geology and Environment |
| Keywords: | Ecosystem Services, Landscape Decisions, Co-informing, Participatory Approaches, Ecocentric, Power and Market Gain, Place based Identity |
| Abstract: | Landscape decisions are multi-faceted. Framing landscape decision- making as a governance process that requires a collective approach can encourage key stakeholders to come together to co-inform a discussion about their priorities and what constitutes good governance, leading to more holistic landscape decisions. In this paper, we recognise that a suite of complementary and multi- dimensional approaches are in practice used to inform and evaluate land use decisions. We have called these approaches 'lenses' because they each provide a different perspective on the same problem. The four lenses are: i) Power and Market Gain, ii) Ecosystem Services, iii), Place- based Identity and iv) Ecocentric. Each brings a different set of evidence and viewpoints (narrative, qualitative and experiential, as well as quantitative metrics such as monetary) to the decision-making process and can potentially reveal problems and solutions that others do not. Considering all lenses together allows dialogue to take place which can reveal the true complexities of landscape decision-making and can facilitate more effective and more holistic decisions. Employing the lenses requires governance structures that give equal weight to all lenses, enable dialogue and coexistence between top down and bottom- up approaches, and permit adaptation to local and granular place- specifics rather than developing "one-size-fits-all" solutions. We propose that formalising the process of balancing all the lenses |

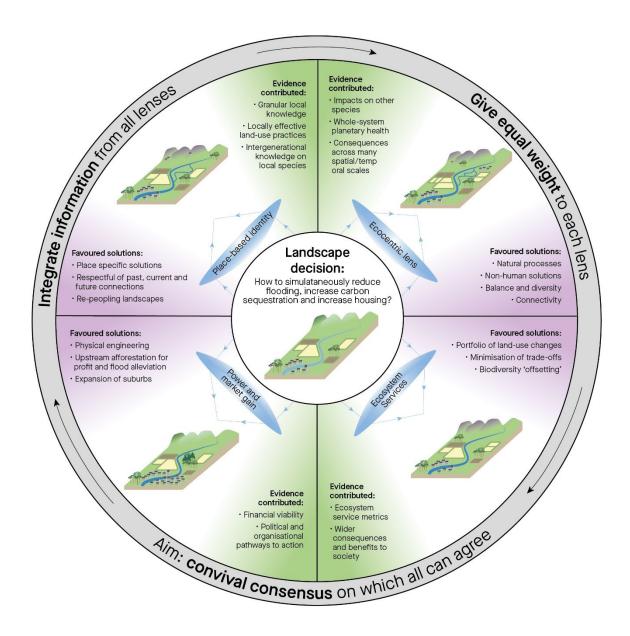
| requires public participation, and that a lens approach should be used to support landscape decisions alongside a checklist that facilitates transparency in the conversation, showing how all evidence has been considered and critically assessed. |
|---|
| |



Plain language summary:

Using a multi-lens framework for landscape decisions

Interventions in landscapes alter human and environmental systems and can substantially affect human and natural stakeholders in many ways. It is therefore important to support decision makers with frameworks to systematically account for the consequences of their decisions. The problem that we address is that such existing frameworks are naturally linked to a particular world view and when applied in isolation, are therefore bound to overlook key forms of evidence and fail to understand the consequences of landscape decisions. We propose the use of a holistic framework consisting of multiple lenses based on different world views, knowledge and evidence, that can in combination reflect more fully the complexity of place and lead to better informed landscape decisions. The Power and Market Gain lens is focused on the financial interests (profit) of organisations and people that have specific leverage over the decision area. The Ecosystem Services lens focuses on the value environmental goods and services provide to society, framing land resources as assets essential for the flow of ecosystem services. The Place-based Identity lens focuses on components of landscape character that are enshrined in the relationships between the local population and the landscapes and environments with which they co-identify. The Ecocentric Lens offers a framework where, all species equally and the focus of decisions should rest on the health of ecosystems and biodiversity. The recommendation is to embed the four lenses more fully in the governance of landscapes, especially in the context of participatory decision-making. The lenses can then be a helpful conceptual framework - and literally a checklist - to assure that in the process of public participation an appropriate range of stakeholders, experts and advocates is represented, an appropriate mix of evidence is considered, and that unavoidable compromises and trade-offs can be made with transparency to the full range of consequences involved.



1 Appendix 1 - Positionality Statement.

The consortium of authors came together as part of an interdisciplinary funding initiative called the *Landscape Decisions Programme towards a new framework for using land assets*. The funders
involved were the Natural Environment Research Council (NERC), Engineering and Physical Sciences
Research Council (EPSRC), Economic and Social Research Council (ESRC), Biotechnology and Biological
Science Research Council (BBSRC), Arts and Humanities Research Council (AHRC), Department for
Environment, Food and Rural Affairs (DEFRA).

By virtue of this funding infrastructure and program governance, the opportunity for unlikely
research collaborations were built into the program. Thus, the mandate of the program 'towards a
new framework for using land assets' implied a critical assessment of dominant land use decision
making and the deployment of interdisciplinary thinking to propose new thinking rather than
modifying or improving existing models.

The need to investigate how the ecosystem services (ES) framework was operating in land use decision-making emerged and researchers representative of the funding groups convened with their own investigative assumptions, methodological preferences, institutional norms, and personal ethical commitments. Understanding these epistemic building blocks of the consortium are helpful in understanding our process of work and our eventual decisions regarding the inclusive framing used to determine our research priorities. In fact, this attention to positionality helps explain how we arrived at our ultimate conclusions and recommendations (Holmes, 2020).

20 The group consisted of environmental economists, ecologists, ecosystem modelers, transport

21 engineers, GIS and remote sensing specialists, mathematical modelers of ecosystems, an

astrophysicist, a freelance artist, and a social scientist of the environment. With the exception of the

23 freelance artist, who brought leadership experience of award-winning rural partnerships to the table,

24 the rest of the group was dominated by researchers or professors embedded in research institutes

25 with commitments to state-of-the art knowledge production as part of their employment conditions.

26 While the consortium was dominated by a more positivist orientation to the biophysical sciences, the 27 group was open to the social democracy perspective offered by some strong minority voices. While 28 the disciplines varied, it was clear that all voices in the consortium shared research interests in the 29 field of land and landscape, with an imperative of using knowledge production to improve outcomes 30 with regards to biodiversity loss, rural livelihoods, climate mitigation and adaptation, and wildlife 31 conservation. We shared a general belief that the landscapes we lived in and researched, as well as 32 landscapes globally, faced imminent threats to both ecological quality and human wellbeing. But we 33 also had strong value biases about how to prioritise action to ameliorate these threats. For example, 34 while all held assumptions about interconnections and feedback loops, some researchers had a bias 35 towards prioritising human livelihoods, health and wellbeing in landscape decision making and others 36 saw the fate of more-than-human nature as needing more attention for land policy and 37 conservation. 38 Some of the consortium have long track records of employing the ES framework as an evidence-39 based approach to informing land use practices and policy. Others brought a philosophical scepticism 40 towards the concept and its embedded neo-classical economic values and assumptions. 41 Nonetheless, a shared starting assumption was that the ES framework would be more impactful if it 42 accepted its real limitations and would thus be more actionable in all of the communities (human 43 and more than human) in which we all worked and studied. This was the common glue that brought 44 us together. 45 This paper is an exercise in bridging epistemological and ontological divides about landscape, and 46 translating that collaborative approach into advocacy for inclusive decision-making frameworks by 47 which place-based approaches to addressing our twin global nature crises, can be managed 48 successfully. The authors' varied positionalities determined this paper's advocacy for more pluralistic

49 approaches, critical of the prevailing trend for modifying the Ecosystem Service framework to be

50 more inclusive. This advocacy emerges not least from the significant learning each member of the

- 51 consortium took away from what was a deliberately convivial discursive process. This is how our
- 52 positionality shaped the origins of 'multiple lenses' concept.

53

54 Reference

10.

- 55 Holmes, A. G. D. (2020). Researcher Positionality--A Consideration of Its Influence and Place in
- 56 Qualitative Research--A New Researcher Guide. Shanlax International Journal of Education, 8(4), 1-
- 57

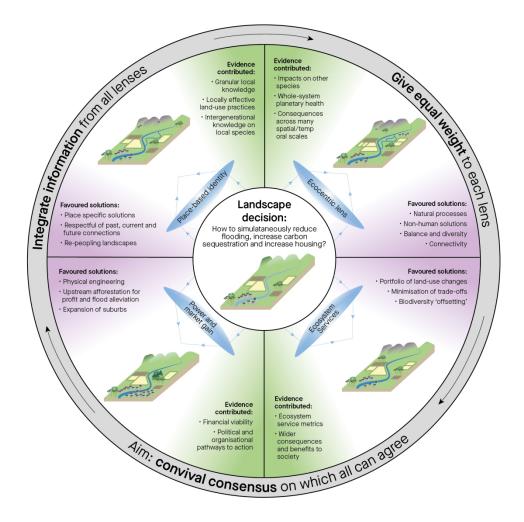


Figure 1. Evidence and favoured solutions provided by the four lenses - Ecosystem Services (ES), Placebased Identity (PI), Power and Market Gain (PMG), Ecocentric lens (EC) - to the problem of reducing flooding whilst simultaneously increasing housing and carbon sequestration. If the ES route alone prevails, many other evidence forms and potential solutions will be ignored. The outer circle describes the cycle required to integrate the perspectives provided by all the lenses into more holistic decision-making.

210x210mm (300 x 300 DPI)

1 Using a multi-lens framework for landscape decisions

- 2 Beth Cole^{1a}, Andrew V. Bradley², Simon Willcock^{3,4}, Emma Gardner⁵, Ewan Allinson⁶, Alex
- 3 Hagen-Zanker⁷, Adam J Calo⁸, Julia Touza⁹, Sergei Petrovskii¹⁰, Jingyan Yu⁷, and Mick Whelan¹
- 4
- ⁵ ¹ Centre for Landscape and Climate Research, School of Geography, Geology and
- 6 Environment, University of Leicester, University Road, Leicester, LE1 7RH, UK
- ⁷² Faculty of Engineering, Nottingham Geospatial Institute, Innovation Park, Jubilee Campus,
- 8 Nottingham, NG7 2TU, UK
- ³ Net Zero and Resilient Farming, Rothamsted Research, Harpenden, Hertfordshire, AL5 2JQ,
 UK
- ⁴ School of Natural Sciences, Bangor University, Bangor, Gwynedd, LL57 2DG, UK
- ⁵ UK Centre for Ecology and Hydrology, Benson Lane, Wallingford, OX10 8BB, UK
- ⁶ Duncan of Jordanstone College of Art and Design, University of Dundee, DD1 4HT
- ⁷ Department of Civil and Environmental Engineering, University of Surrey, GU2 7XH, UK
- ⁸ Institute for Management Research, Environmental Governance and Politics Group, Radboud
- 16 University, The Netherlands
- ⁹ Department of Environment and Geography, and York Environmental Sustainability Institute,
- 18 University of York, Wentworth Way, Heslington, York, YO10 5NG, UK
- ¹⁰ School of Computing and Mathematical Sciences, University of Leicester, LE1 7RH, UK
- 20
- ^a Corresponding Author: Beth Cole, BC132@leicester.ac.uk

| 0 | \mathbf{r} |
|---|--------------|
| 2 | _ |
| _ | _ |

23 Abstract:

Landscape decisions are multi-faceted. Framing landscape decision-making as a
 governance process that requires a collective approach can encourage key stakeholders
 to come together to co-inform a discussion about their priorities and what constitutes
 good governance, leading to more holistic landscape decisions.

- 28 2. In this paper, we recognise that a suite of complementary and multi-dimensional approaches are in practice used to inform and evaluate land use decisions. We have 29 called these approaches 'lenses' because they each provide a different perspective on 30 the same problem. The four lenses are: i) Power and Market Gain, ii) Ecosystem 31 32 Services, iii), Place-based Identity and iv) Ecocentric. Each brings a different set of 33 evidence and viewpoints (narrative, qualitative and experiential, as well as quantitative metrics such as monetary) to the decision-making process and can potentially reveal 34 35 problems and solutions that others do not.
- Considering all lenses together allows dialogue to take place which can reveal the true
 complexities of landscape decision-making and can facilitate more effective and more
 holistic decisions. Employing the lenses requires governance structures that give equal
 weight to all lenses, enable dialogue and coexistence between top down and bottom-up
 approaches, and permit adaptation to local and granular place-specifics rather than
 developing "one-size-fits-all" solutions.
- 42 4. We propose that formalising the process of balancing all the lenses requires public
 43 participation, and that a lens approach should be used to support landscape decisions
 44 alongside a checklist that facilitates transparency in the conversation, showing how all
 45 evidence has been considered and critically assessed.

46 Key Words:

47 (Ecosystem Services, Landscape Decisions, Co-informing, Participatory approaches, Place48 based Identity, Ecocentric, Power and Market Gain)

49 1. Introduction

50 The ecosystem service (ES) approach plays a positive role in landscape decision-making by providing a framework for representing landscape multi-functionality and for allowing the 51 52 disparate social consequences of decision-making to be more easily compared. It provides a multifaceted understanding of how nature promotes human well-being. In this line, the 53 54 Intergovernmental Science-Policy Platform on Biodiversity and Ecosystem Services (IPBES) 55 recently redefined ecosystem services as nature's contributions to people, as many services fit 56 into more than one category. This stresses "pluralism", with biophysical, social-cultural, economic, health, and holistic understanding of what people derive and co-produced with nature 57 (Pascual, Balvanera, et al., 2017; Díaz Sandra et al., 2018). However, landscape decision-58 making is a complex interaction between multiple sectors, and actors, and different (and 59 60 excluded) parties that often see the landscape through different perspectives. The landscape decisions that the ES approach is set out to influence, are invariably a highly contested matter; 61 and the ES concept for all its strengths cannot be expected to resolve these contested positions. 62 In this paper, we frame landscape decision-making as a governance process that requires a 63 64 collective approach that can encourage key actors to come together to co-inform a discussion about their priorities and what constitutes good governance. 65

Most landscape decisions are localised and are generally perceived as having local impacts, yet 66 the framing for these decisions is often driven by strategies, decisions and policies at a larger 67 scale. A typical decision is embedded in a spectrum of scale through international, national, 68 69 regional and local policy from which top-down and bottom-up decisions are made. Top-down 70 decisions tend to address issues at the wider scales, such as greenhouse gas emissions, water, 71 biodiversity, habitat state, rural and urban sustainability, whilst bottom-up decisions focus on 72 issues in the narrower scales, related to local planning, restoring and conserving local 73 habitat/species and aesthetics and the local impacts of land use change. Even though there is an expectation that consultation with stakeholders and communities affected should take place, 74

the actual decision-making remains cloistered. This tendency is perhaps understandable given
how contested many landscapes are, but it needs to be improved as the effects of a
participation deficit are that people feel locked out of decisions that affect their lives. For
example, the Community Empowerment and Landscape report (Dalglish, 2018), looking at
decision-making around landscape designation in rural Scotland, concluded that:

There is a gap between the principle of participation – which is enshrined in some (but not all) aspects of policy – and the delivery of participation in practice. There is a strong sense of exclusion from the processes through which the characteristics and qualities of the land are defined and through which areas of land are designated and managed for the purposes of conservation.

The decision-making processes are perceived locally to be the preserve of governmental policy 85 86 makers whom any local aspirations to encourage socio-economic development are seen as a threat to be legislated against (Dalglish, 2018). These findings, while pertaining to Scotland's 87 88 Highlands and Islands, clearly have a much broader political resonance. A widespread sense of 89 democratic deficit, perceived as an injustice, may occur, as a reaction to deep disaffection with decision-making processes. Using again a UK illustration, this disaffection amongst 90 disadvantaged communities across England was leveraged by campaigners using the slogan 91 92 "taking back control" in order to secure the electorate's decision to leave the European Union 93 (MacLeod and Jones, 2018). Scotland, which voted to remain in the EU, already had devolved 94 legislation in place to enable greater levels of locally-led governance, though it remains to be seen how this will translate into action. Meanwhile, in neighbouring Ireland, locally-led 95 environmental governance models such as that pioneered by The Burren Programme, are being 96 97 adopted nationally (Macken-Walsh, 2019).

The courtroom metaphor of dispute resolution is one approach that could be used to mediate
contested decisions. Planning applications, and the appeals process that accompanies them,
are a pragmatic example of this approach. However, a more productive and sustainable

101 approach is one that emphasises diplomacy, conviviality, listening and exchange (Büscher and Fletcher, 2019). This might be described as a partnership approach to governance in which 102 stakeholders deploy their perspectives to pull together towards a consensus in which everyone 103 104 feels ownership of the decisions made. The ES approach is one view or 'lens' that can include 105 valuable insights on ES synergies and trade-offs in a tractable way, particularly for the case of readily quantifiable environmental goods and services, however we argue that ES approach 106 107 represents a particular worldview that must be supplemented by a suite of other perspectives 108 and approaches.

109 Literature on the social construction of environmental worldviews highlights this need for multiple 110 dimensions in decision making (Clapp and Dauvergne, 2011) and has its foundations on the 111 work of 'collective-action frames', or the way meaning is made for complex and contested social 112 problems (Benford and Snow, 2000). The key relevant insight from this work is that an 113 environmental problem can be framed in countless ways. These frames become dominant 114 across language, imagery, and knowledge artifacts and provoke action with associated material 115 consequences (Hannigan, 2006). In addition, the work of collection-action frames is done by 116 different groups who wish to resolve a particular claim or grievance by key actors with the capacity to do so. For example, if a dominant frame of productivism defines the nature of 117 humans and farmland, then farming practices that boost yields and maximise efficiency enjoy 118 119 broad legitimacy. For these practices to change, key actors must successfully turn their claims 120 into a master frame that is capable of contesting productivism.

The aim of this paper is to describe a rationale for an expanded framework of multiple perspectives in landscape governance that reflect the complexity and multifunctionality of landscape decisions more holistically and fairly than a reliance on just the ecosystem services approach. To the best of our knowledge, this is the first time that multiple perspectives have been considered together with an emphasis on recognizing their full complexity, their interrelations and their equal weight and bring them together in landscape decision-making. The

paper describes our approach, each lens in turn, the benefits of multiple lenses and then
proposes a process for balancing all the lenses in landscape decisions.

129 2. Methodological Process

The UK's National Research and Innovation funding organisation (UKRI) instigated a research 130 131 programme across disciplines on Landscape Decisions (LDP). To encourage cross-disciplinary thinking on common themes of debate in landscape decision-making the LDP coordination team 132 (University of Leicester, UK) devised 4 topical workshops, including plenaries and breakout 133 sessions that were held remotely during the Covid-19 pandemic (June and July 2020) that 134 135 brought together the experiences of personnel on 52 UKRI landscape projects. A particular theme that was identified from the workshops was "Are ecosystem services used effectively in 136 137 landscape decision-making to capture the complexities of multifunctional landscapes? What are the challenges and how do we move beyond them?". LDP researchers who could commit and 138 139 contribute appropriately to address this emergent theme convened remotely and regularly over 140 the space of 18 months during 2020 and 2021 with a chair from the LDP. Based on their 141 knowledge and experience from various UK-based case studies using different disciplinary 142 backgrounds in landscape decisions, the following themes were analysed in those discussions: (i) the different perspectives and discourses that emerge frequently that need to be respected 143 144 and integrated into landscape decisions; (ii) the governance challenges required to provide better inclusivity and voice for unrepresented parties in landscape decisions; whilst (iii) 145 evaluating the role of the ecosystem services approach in this process and the ecosystem 146 147 service approach's ability to represent these different perspectives in (i).

We drew on several approaches that analyse, compile, understand and solve environmental problems. We followed, Clapp and Dauvergne (2011), which argues that ways to solve pressing environmental problems can mapped on to what they call dominant worldviews, that carry a set of logics, rationales, epistemological underpinnings, and moral paradigms. Thus, the outcome of landscape decision making consists not only of filling knowledge gaps with more precision, but

153 the extent to which scientific debates support a larger frame of understanding. In that sense, 154 Hannigan (2006) describes the construction of a frame within environmental dilemmas 155 consisting of assembling, presenting, and contesting. The rationale and epistemology 156 dimensions of landscape decision making that we discuss, e.g key actor and knowledge 157 sources, can be mapped onto assembling a frame relying strongly on scientific evidence. We 158 discuss the dynamics in landscape decision making lenses through analysis of their philosophical thought and ethics, in line with presenting a frame, in which claims to morality and 159 160 philosophical orientation become increasing important. Our discussions of ways to balance the 161 lenses for a more holistic landscape decision making is similar to Hannigans (2006) contesting 162 frames concerning how successful frames become 'sticky' and become embedded in the law, 163 politics and/or customs. Additionally, we consider temporal and spatial scales (scene and 164 setting) as key dimensions of landscape decision making, building on Cronon's (1992) work on 165 the centrality of narrative on environmental history putting forward metaphors from storytelling (characters, plot, moral, scene and setting) as the key ingredients that define how we make 166 meaning out of the complexity of human nature relationships. 167

Our interdisciplinary reflections led us to use the construct of 'lenses' representing different 168 viewpoints on the same inherently complex problem can be seen in parallel. Each lens has a 169 viewpoint which embodies a particular value system, represents a particular way of thinking and 170 carries with it particular forms of knowledge. We assume that a lens highlights the analytical 171 work of landscape decision making, often cutting across different dimensions of the framing 172 173 process. In our analysis, we thus suggest a frame helps give landscapes their meaning, but a 174 lens describe how actors decide how they ought to act on the land to achieve a certain outcome. We recognise that these findings relate to input from our backgrounds, experiences and UK 175 176 based research (see full positionality statement, appendix 1), so we have not necessarily 177 accounted for all global circumstances.

Positionality:

This paper is an exercise in bridging epistemological and ontological divides about landscape, and translating that collaborative approach into advocacy for inclusive decision-making frameworks by which place-based approaches to addressing our twin global nature crises, can be managed successfully. The authors' varied positionalities determined this paper's advocacy for more pluralistic approaches, critical of the prevailing trend for modifying the ES frameworks to be more inclusive. This advocacy emerges not least from the significant learning each member of the consortium took away from what was a deliberately convivial discursive process. This is how our positionality shaped the origins of 'multiple lenses' concept.

178

179 3. Multiple lenses for landscape decisions

- 180 Our methodology enabled us to form four major lenses which each have characteristic
- 181 perspectives and elements that most individuals or groups can directly identify with. During this
- 182 process some elements evolved from existing elements and that these lenses are not
- 183 necessarily exhaustive of all possible world views. It is also important to note that the lenses are
- not intended to be mutually exclusive e.g., some individuals or groups will hold characteristics of
- 185 multiple lenses in different decision-making contexts. We describe the following:
- i) Power and Market Gain lens
- 187 ii) Ecosystem Services lens
- 188 iii) Place-based Identity lens
- 189 iv) Ecocentric lens.

190 **3.1 Power and market gain lens**

191 Decision-making rationale and key actors

- 192 The "Power and Market Gain" lens is concerned only with private interests and informs
- 193 landscape decisions through a perspective of individual sovereignty, and long-term stewardship,
- seen through this lens, is only possible through actions that deliver a financial return, which may
- 195 be reinvested in the maintenance of the asset or utilised outside of the landscape system. This
- 196 lens envisions a number of actors operating in their own self-interests, maximising the private

197 financial benefits from the natural assets that they have the power to control. This rationale is 198 closely associated with the logic of markets as the optimal way to distribute resources. It has, 199 perhaps, been the dominant decision-making paradigm historically and relies on deep historical 200 and legal traditions of individual rights and a liberal vision of the state. For example, in much of 201 the "Global North" the right to property is strongly tied to concepts of an individual's freedom to 202 make decisions about their assets, often ignoring the consequence of those decisions to others, 203 often termed as externalities (Sax, 1971; Sax, 1993). In fact, it is well-known that market failures 204 justify the intervention of the state in the economy. A core purpose of the state is also to 205 distribute, uphold and defend the property rights of its citizens (Kedar, 2003). In these legal 206 contexts, a property holder's ability to manage their assets is strongly protected from state 207 interference, a power granted to individuals by the state itself (Sikor and Lund, 2009). 208 Landscape decisions, therefore, tend to be made by private actors through this powerful agency 209 of distributed ownership (Blomley, 2017).

210 As applied to landscapes, property rights grant private actors dominion over their property to 211 dispose of and modify land. These rights to property exist amongst owners of land (which can 212 be individuals and collectives), but also owners of businesses that are often best left unregulated in order to provide economic growth. Tenancy agreements, depending on their 213 terms and conditions, may offer strong or weak access to land resources, either approaching the 214 power and incentives of an owner, or in contrast, producing diverging interests. Key international 215 development and trade policy has followed this rationale, as it is recognised that land use 216 217 improvement depends upon clearly measured and legally protected land tenure (De Soto, 2000; 218 Bromley, 2009) and agricultural subsidy payments that are directed to land owners (Matthews et 219 al., 2013). Key institutions that influence landscape decisions through this lens point out that 220 successful stewardship is supported through strongly protecting property rights and then 221 engaging the empowered rights holders in projects of collaboration or awareness raising. This 222 is, in this lens, to influence environmental conservation decisions from which there can be

societal gains, there must be a demonstrated financial gain to the private actors and legalentities who currently have rights and ability to make changes to their management units.

225 Sources of knowledge and how this is obtained (epistemology)

226 This lens stems historically from liberal thought about the best way to maximise freedom and 227 wealth creation (Hayek, 1944). It draws on micro-economics concepts such as rational-choice-228 theory, which assumes that individuals are likely to operate in their own best interest. Therefore, 229 if policy or regulation is to influence change, it should seek to promote the maximising of private 230 benefits for landowners. Project appraisals to quide private decisions, do not correct for market 231 failures, and therefore social benefits and costs of private decisions are ignored. This lens 232 underpins the potential open-access dilemma (Hardin, 1968; Ostrom, 1990) where the fact that, 233 common-property natural resources are nonexcludable can lead to their over-exploitation, 234 because the individual drive to maximise private benefits ignores the social external cost of their 235 actions, and thus individual rational decisions become socially irrational. Game theoretical 236 analysis has contributed to explain the difficulties of cooperation and the potential remedies of 237 local and global commons (Diekert, 2012).

238 Spatial and temporal scale

239 The default scale of the "power and market gain lens" is often the parcel (field or farm). 240 Expanding the scale of decision making requires some form of social or institutional innovation. 241 For example, there are powerful illustrations of collaborative land ownership landscape 242 partnerships, where adjacent landowners make voluntary changes to their management in order 243 to maximise the benefits to all members of the partnership, but often a significant investment from third sector organisations or state funding agencies is required to make these collaboration 244 successful (Bidwell and Ryan, 2006). The temporal scale is limited by the time horizons relevant 245 246 to the owning entity. For example, many mutual fund companies model investment returns over a 30 year timeframe and landowners often benefit from intergenerational asset appreciation. 247 248 This lens may be predisposed to a relatively short-term perspective (i.e. the desire for immediate results) and can ignore long term consequences. However, the guiding rationale is maintenance
of control over their assets which can extend through relations of inheritance over generations
(Piketty, 2011). Motivated by narratives of stewardship and legacy, powerful actors who are
secure in their access to natural resources may make decisions intended to ensure the these
produce value well into the future, such that those inheriting them (an heir for example) will also
benefit.

Consequences outside of the individual's domain (externalities) are often neglected, and 255 256 intervention of the state, although contested, is required, through either regulation (command 257 and control strategies) or the use of economic incentives to encourage shifts in land use via 258 inducing individual actions to take into account the environmental consequences of their 259 behaviour. Examples of government intervention include "public money for public good" policies, 260 as payments for ecosystem services schemes (PES), that align market-based lens behaviour 261 with a more ecosystem services focused perspective (detailed below), as this instrument 262 motivates landowners to provide public good (therefore non-marketed) ecosystem services 263 using financial payments. These schemes are currently being applied worldwide (Ezzine-de-264 Blas et al., 2016).

265 Role of humans with respect to environmental philosophy and ethics

This lens prioritises individual liberty over other principles, but stresses that an individual with power to decide provides the best pathways to preservation. This can be linked to concepts of dominion and stewardship. While financial private gain dominates, individuals with power over land can orient their land use to any philosophy they choose. The concept of stewardship requires land managers to be authoritative actors on the land over generations, developing both the competency to influence landscape change or maintain the status quo.

272 **Example**

273 Consider an owner of undeveloped, biodiverse land being approached by a housing developer. The landowner must decide to sell land for a hefty profit or keep it under its current 274 management. Under the "power and market gain lens", the owner and developer may seek to 275 maximise their private benefit. However, because the benefits of habitat protection are largely 276 277 unpriced due to the public good nature of many of the societal benefits from biodiversity 278 conservation, and the owner is likely to obtain a higher financial return for the sale of the land, converting the land into homes is often an attractive choice. Alternatively, the owner may be 279 280 motivated by other personal values to reject the developer's offer, but these values must 281 outweigh the immediate private benefit gained by the sale. Importantly, the interests of the 282 developer and the potential demand for housing they aim to serve, have no power to compel the 283 owner's decision, other than through the market mechanism of price.

284 3.2 Ecosystem Services lens

285 Decision-making rationale and key actors

286 The ES approach (de Groot, 1987; Costanza et al., 1997) is based on the idea that the natural 287 environment provides many and varied goods and services that underpin human well-being. It 288 recognises the complex interdependencies in human-nature relationships and provides a framework to acknowledge, organise and assess the trade-offs and synergies among 289 290 ecosystem services in a transparent and tractable manner to inform decision-making (e.g. 291 Polasky et al., 2019; Dasgupta, 2021). It often involves the quantification of changes in 292 environmental goods and services, often using a common (monetary) unit (e.g. Bateman et al., 293 2013; Liekens et al., 2013) to help comparison of the multitude of different consequences of 294 almost any landscape decision. The ES lens is anthropocentric, and it emphasises the need to 295 account for how social welfare is affected by decisions. It therefore integrates both the private financial gains and public-good values of changes in nature associated with decision-making. 296 The ES lens derives the value of nature's contributions to human wellbeing. This value is 297 298 associated how people benefit from the natural world, affected by peoples' knowledge,

299 practices, beliefs, and moral principles that guide interactions with nature, and also judgments 300 regarding the importance of nature in specific context, whether it is instrumental, relational, or 301 intrinsic (IPBES, 2022). The ES lens is therefore able to facilitate a governance system where 302 the needs, benefits and impacts of a landowner decision on nearby landowners and overall 303 community can be better taken into account. Unfortunately, few ecosystem services 304 assessments consider all ES components simultaneously, and often focus only those that are 305 more amenable to be guantifiable and/or which can be more easily measured, often in monetary 306 units. Furthermore, studies that then also disaggregate the ES flows to beneficiary groups can 307 go on to look at the winners and losers of changes to ecosystem service (Jopke et al., 2015). 308 Cruz-Garcia et al., (2019) demonstrate how the perceived importance of a given ES may be 309 affected by gender, and Sandifer et al., (2015) summarise the existing evidence on the wide 310 range of actors that need to be considered when looking at the health effects of biodiversity and 311 ecosystem degradation. Sandifer et al (2015) call-to-arms for more interdisciplinarity in ES research to ensure that more causal links are established within this subject area. 312

313 Sources of knowledge and how this is obtained (epistemology)

314 While scientists and environmentalists have discussed ES implicitly for decades, the formal 315 process of ES accounting evolved in the 1970s and 1990s - when nature was often little more 316 than an afterthought in many landscape decisions, which scope was largely restricted to those 317 environmental goods and services that are trade in markets (Gómez-Baggethun et al., 2010). 318 The approach became widely accepted internationally after the United Nations (UN) Millennium 319 Ecosystem Assessment (Millennium Ecosystem Assessment, 2005). This was then followed by a number of international and national initiatives which subsequently cemented some of the 320 321 concepts into policy (e.g. The Economics of Ecosystems and Biodiversity (TEEB) UN initiative: 322 (Kumar and Martinez-Alier, 2011) and the United Kingdom (UK) National Ecosystem Assessment: (2011). Despite the implementation gap between ES research and its use in 323 practice (Laurans et al., 2013), many environmental policies now rely on the ES approach as a 324 325 justifiable means for government target-setting, reporting and planning. The ES approach has

also gained backing in the private sector. The Natural Capital Protocol sets out a framework for
how businesses can identify and measure their impacts and dependencies on natural capital to
inform decision-making (Natural Capital Coalition, 2016). Across a number of sectors, the idea
of recognising the many societal benefits of a healthy ecosystem to society are now widely
accepted.

The ES approach to environmental stewardship has, in part, developed through the recognition 331 of environmental damage caused by evolving priorities and policies in landscape use. For 332 333 example, in the UK, during and after World War 2, policy was dominated by the drive to increase 334 agricultural efficiency and improve national self-sufficiency. This demanded increased productivity assisted by a combination of scientific and technological developments (e.g. new 335 crop varieties, new machinery, more fertilisers and new pesticides), accompanied by increases 336 337 in farm specialisation, artificial drainage, field sizes and changes in crop rotations. The 338 unintended consequences of these developments included increased leaching of soil nutrients 339 to surface- and ground-waters (Whitmore et al., 1992; Holman et al., 2010; Howden et al., 340 2010), potential reduction in soil carbon stocks (Bellamy et al., 2005) and a loss of biodiversity in 341 the landscape (Stoate et al., 2001). The ES concept helped to challenge the dominance of productivity in the landscape decision-making process and helped policy move away from the 342 single objective of maximising financial private returns, towards a multi-objective approach 343 which included improved environmental outcomes and societal benefits. In the UK, the ES and 344 345 natural capital framework are now at the heart of many national policies, including net zero 346 carbon budgets and reversing declines in biodiversity, as outlined in the UK 25 Year 347 Environment Plan (2018).

348 Spatial and temporal scale

ESs are not bound by spatial scale and are dynamic through time (Raudsepp-Hearne and Peterson, 2016; Sun et al., 2019). However, in order to formally assess them, researchers need to define the spatial extent of the area of interest and acquire data for particular points in time. 352 ES production, consumption, management (including engineering and access to the landscape), supply and demand, and "bundles" of ES can all be defined in these terms at different scales. 353 354 although across spatial scales there are also contradictions, generalisations and loss of information which are somewhat difficult to predict (Raudsepp-Hearne and Peterson, 2016; Sun 355 356 et al., 2019; Madrigal-Martínez and Miralles i García, 2020). Clearly in this conceptualisation, 357 upscaling and downscaling of ESs is challenging, and until this is fully understood, ES 358 processes, interactions and quantification (or transfer of values) are smudged with unintentional 359 or hidden trade-offs (Pascual, Palomo, et al., 2017). The consensus is that a better 360 understanding of the scale issues will help governing and provisioning of these services, but 361 there is currently little on offer for how this could be achieved.

362 A few relatively easily quantifiable provisioning, cultural and regulating services tend to 363 dominate ES research and practice (Egoh et al., 2012; Crossman et al., 2013; Wong et al., 364 2015). These include changes in provisioning services (e.g. the products of agriculture or 365 forestry), carbon stocks, water fluxes, and recreational benefits. Moreover, whilst people 366 benefiting from natural services is a vital part of the ES concept, the flows of ESs to some local and marginalised communities are often neglected (Sangha et al., 2019). Moreover, benefits are 367 also often linked to inconsistent (e.g. much larger) scales that become meaningless for decision-368 making. For example, the large-scale contribution to societal well-being of farmland in providing 369 370 clean air, flood control and the important role farming plays in culture and heritage are rarely 371 understood at fine spatial scales at which land use decisions are usually made - e.g. the 372 individual farm.

373 Role of humans with respect to environmental philosophy and ethics

Despite its clear advantages, the ES concept has been widely criticised, particularly the anthropocentric nature of the approach, which promotes a utilitarian view of nature – nature only 'serving' human wellbeing (Thompson and Barton, 1994; McCauley, 2006). Some authors have argued against using the ES concept in decision-making, highlighting its inadequacy in dealing 378 with equity, environmental justice and moral values (Chee, 2004; McCauley, 2006; Victor, 2020). Operational challenges of ES assessments include uncertainties in our current understanding of 379 380 how changes in ecosystems lead to changes in present and future flows of ecosystem services, how different ES can be quantified (and potentially monetised) and how intangible ES, such as 381 382 cultural identity, experience, learning, and mental health can be accounted for (Daniel et al., 383 2012: Polasky et al., 2019). Thus, the framing of cultural ES has conceptual limitations, "Cultural services" have been described as spatially and temporally distinct, intangible, subtle, mutable 384 385 and intuitive in nature, based on ethical and philosophical perceptions. It can be argued that 386 they are, thus, largely unique to the individual and essentially unguantifiable (Church et al., 387 2014). Moreover, the logical underpinning of the cultural service concept is that things of value 388 to people provide a service. However, for many people, when a particular place has value to 389 them because it is integral to their life, the cultural benefit provided cannot be satisfactorily 390 conceived in terms of means and ends - in the conceptual terms of cultural services (James, 2015). Similarly, attempts to capture aesthetic and spiritual value in terms of a "service" are not 391 392 always commensurate with the nature of the relations being described (Cooper et al., 2016).

393 *Example*

394 In Wales, ESs are, by law, central to landscape decisions. Specifically, Part 1 of the 395 Environment (Wales) Act aims for sustainable management of natural resources, including 396 building resilience into Welsh natural resources so that their services continue to be provided 397 now and for future generations (Welsh Government, 2018). This is further expanded as ESs are considered in wellbeing goals under the Well-being of Future Generations (Wales) Act 2015, 398 whereby actions must improve economic, social, environmental and cultural well-being both at 399 400 local and global scales (Welsh Government, 2015). Other examples of policy-making using ES lens is the PES schemes mentioned earlier. The global portfolio of PES schemes has been 401 estimated to be more than USD \$36 billion annually (Ruggiero et al., 2019). However, the 402 effectiveness and equity outcomes of this investment in payments for ES provision is still 403 404 guestionable. Ruggiero et al., (2019) used a counterfactual approach to evaluate two well-

established PES programmes in South America. They found that PES was associated with an 405 406 additional 2.8-5.6% of area covered in native forest over a five-year period, as well as a non-407 significant trend toward decreased loss of vegetation. However, this represents a relatively 408 minor success because achieving robust forest restoration gains at this rate would require 409 approximately 180 years (Ruggiero et al., 2019). Furthermore, substantial effort is required to 410 support communal governance mechanisms and promote participatory and transparent decision 411 processes, to ensure that the resulting distribution of benefits within a PES scheme is fair; 412 evidence for the livelihood impacts of PES schemes is even weaker (Hayes and Murtinho, 413 2018).

414 3.3 Place-based Identity lens

415 **Decision-making rationale and key actors**

416 'The place-based Identity lens articulates those ways of valuing and knowing a landscape that are representative of the local and indigenous population in their everyday identification with 417 418 place. This lens represents those people constituted by a place and whose culture is both a component of the landscape and is shaped by it. They may be local farmers (often pivotal to this 419 420 lens), gamekeepers and land managers, but they might equally be local artists, naturalists, 421 historians, and whosoever immerses themselves in the particularities of that locale. As such, this 422 lens contributes evidence to decision-making that pertains to belonging, identity, and the 423 particularities of a place.

The Place-based Identity lens is key to accessing the on-the-ground complexity that quantitative approaches and modelling can struggle with because it brings to the decision-making process, the knowledge, nous and vernacular expertise that is embedded in local people, whose livelihoods and culture are enmeshed with the landscape about which decisions are being made (Lowe et al., 2019). This is the lens that provides the granular detail, the counter-intuitive and the non-conforming particulars, without which any decision could be flawed. Thus, the Placebased Identity lens should not be thought of as equivalent to the 'cultural services' portfolio in

431 ES approaches (e.g. Plieninger et al., 2013), though of course it is indispensable to432 understanding the intangibles that the latter seeks to capture.

433 Sources of knowledge and how this is obtained (epistemology)

The sources of knowledge that contribute to the place-based Identity lens are diverse and will vary from place to place and from context to context. Unlike the ES lens, which codifies its knowledge gains through secondary sources (e.g. peer-reviewed papers, policy reports and preexistent databases), access to vernacular expertise requires more local knowledge at the outset. The principal repositories of expertise will be individuals who are known and respected in their communities for their knowledge. Local trusts, charities and foundations will also pool some of this localised knowledge.

441 If we take the farmer as a key repository of this type of landscape knowledge, his or her acquisition of learning begins as a child when helping out on the farm and becoming familiar 442 with the landscape's particulars through the stories that parents and grandparents tell as well as 443 444 through watching and engaging in practical interactions with the land, the livestock and crops. 445 The practical side of these interactions develops the functioning of common sense which 446 becomes a methodology of learning. Affect and attachment aligned with daily observation of and 447 immersion in the landscape provide an intimate understanding of stability and change across the 448 landscape (von Bonsdorff, 2005; Brook, 2012). As Calvo-Iglesias et al. (2006) discovered, 449 "farmer's knowledge is a valuable source of information for documenting past and present land-450 use practices, local cultural heritage and changes in the landscape, all of which are helpful for 451 the design of landscape-orientated policies". These narrative and experiential sources of 452 understanding are complemented by knowledge exchange with other farmers at auction marts 453 and at social events, interactions with other landscape professionals, as well as attentiveness to farming publications, periodicals and other media. Many farmers in developed nations will also 454 have graduated from universities and so have a good working knowledge of the science 455 456 pertaining to their farm business.

457 Spatial and temporal scale

The strength of this lens is in its alignment to the hyper-local and to the minutiae and character of the landscape (e.g. individual fields, hillsides, streams and habitats) via immersion in the landscape on most days of the year. Because this knowledge is acquired and applied within the context of a local culture, it also extends across the local scale, encompassing parish, catchment, county and region. This knowledge is also contextualised by national and global inputs with respect to markets, diseases and policy, so ought not to be typecast as insular.

464 **Role of humans with respect to environmental philosophy and ethics**

The principal reason the place-based identity lens is necessary is that it brings evidence and 465 ways of understanding to the table that are beyond the scope of other lenses. However, there 466 467 are also other components that reinforce this necessity. Landscape decision-making has long 468 been, and continues to be, a contested matter and too often it is those with the least power to 469 influence decisions who have to live with the consequences; namely the local population. If 470 people are not participants in a decision, then they are unlikely to endorse it nor engage with the 471 consequences that flow from it. If, instead, local people feel that, through deliberative democratic 472 processes their knowledge and values are reflected in a decision through trusted 473 representatives, then not only will they endorse it, but they will work collectively and 474 imaginatively to ensure that it achieves its desired outcomes over the medium and long term 475 (Sayer et al., 2013).

It is this lens that delivers the keys to sustainability within landscape decision-making, as the driver is rooted in local identity, in belonging to a particular landscape, being constituted by it and having a deep relation with it that penetrates far further into the particularities of place than modelling can capture.

480 <u>Example</u>

The £3.6 million, lottery funded Heart of Teesdale (HoT) Landscape Partnership, County
Durham, England operated from 2011 to 2016, and developed a cultural landscape approach
that foregrounded place-based identity and in so doing, drove local engagement and facilitated
local design and delivery of programme objectives. As described in the independent evaluation

A particular feature of HoT is its focus on the area as a cultural landscape. This has
helped generate unity of purpose across all elements (not merely those projects
involving the arts and creative media) and it has helped foster grassroots engagement.
In this regard, HoT has been to the fore in exploring a cultural landscape approach to
vernacular landscapes (Clarke, 2016):

490 The starting point for HoT's programme was the artistic celebrations of the dale from the 16th 491 century onwards by artists such as Glover, Turner and Cotman, and writers like Defoe, Wordsworth, Scott and Dickens. This emphasis on experience and narrative opened up the 492 opportunity to engage with contemporary stories of local landscape character and landscape 493 494 change and particularly upon how the dale continues to be a worked landscape. A key 495 innovation was to involve local organisations in the vision and delivery of the partnership's programme, rather than, as is commonplace, put the delivery in the hands of large NGOs that 496 497 are experienced in such programmes.

The partnership manifested the value for money argument of integrating the place-based identity lens, synonymous with cultural landscape approaches, into decision-making processes. It demonstrated the adaptability and responsiveness of this approach to local complexity and granularity. By empowering local expertise and local capacity in the delivery of its programme, the partnership has driven longer-term and lasting engagement with landscape-scale issues at the local level, one of the key legacies of the project.

504 3.4 Ecocentric lens

505 Decision-making rationale and key actors

The ecocentric lens takes a non-anthropocentric whole-system viewpoint that sees no separation between human and non-human nature (e.g. Leopold, 1949; Naess, 1973). It asserts that biophysical diversity and the complexity of ecosystems require representation within decision-making from a perspective that is outside the limited anthropocentric service logic of the ES lens, because humans do not have a monopoly on defining the 'value' of other things and other entities have needs, wants and objectives that require independent representation (Brown and Dilley, 2012; Wolch, 2017).

513 The lens promotes ecological awareness by reaching out of human-centric scales, timeframes 514 and concerns to consider the wider implications of decisions on other species, the physical 515 environment, ecological interactions and planetary-scale biophysical processes (Hakkarainen et 516 al., 2020). The ecocentric lens reminds us that this complex interlinked web is not an optional 517 aesthetic extra but is in fact essential, not only for ecosystem function, but also for the stability of 518 these functions over time. The lens accepts that it is impossible, and in many ways 519 meaningless, to try to quantify the importance of any single link or entity within this highly 520 complex web. The goal should, therefore, be to maintain the diversity and complexity of the whole. Maintaining biophysical diversity better enables evolutionary adaptation of ecosystems to 521 changing environmental conditions and this, in turn, promotes stability in whole-system 522 processes, such as nutrient cycling and temperature regulation, which in turn ensure the 523 continued habitability of the whole Earth system (Ochoa-Hueso et al., 2021). This implies that 524 525 each species (including Homo sapiens) plays an essential role in maintaining whole-system 526 functioning and that decisions should avoid prioritising the needs of a single species over the 527 needs of others. The lens acknowledges that species extinctions are an integral part of the 528 natural selection processes that generate diversity but decisions must not increase species 529 extinction risks, disadvantage recovering populations, or lead to a situation where habitat and 530 species extinctions exceed speciation rates and cause loss of biodiversity. This lens' decision-531 making rationale therefore has at its core the desire to maintain biophysical diversity in order to 532 maintain earth's habitability and sustain life in general.

533 The lens encompasses multiple actors, all operating according to their own compulsions, 534 whether this is a species engaged in competition or facilitation, or a river assuming the course of 535 least resistance over time. These actors may be individuals capable of making decisions based 536 on their own knowledge/sensory information, or physical entities simply following the laws of 537 physics. Usually, only some of these actors will be given representation at the table of human 538 decision-making processes, e.g. protected species must be given consideration under law. 539 Knowledge from the ecocentric lens is, therefore, often filtered through the incomplete 540 understanding of a human advocate and may be coloured by that advocate's inherent biases or 541 priorities, including those of future generations to a greater or lesser extent, making it essential 542 to involve multiple advocates with different areas of expertise in order for the interlinked 543 complexity of the whole system to be properly represented (Gray et al., 2020).

Nonetheless, this lens offers an essential contribution because: i) the needs of other species are as complex as our own, ii) non-human actors are an integral part of good decisions and can contribute to the recovery of natural complexity, iii) decisions on small spatial scales can have long-term and far-reaching consequences due to the mobility of species and the interplay between land-use, biodiversity and biophysical ecosystem processes, and iv) preserving complexity is essential for prolonging life on - and as a result the habitability of - the Earth.

550 Sources of knowledge and how this is obtained (epistemology)

551 Where as the place based lens represents the knowledge/nous of local people, the ecocentric lens represents the combined knowledge of human, non-human species and the planet's 552 553 biophysical system. Decision-making humans may access this knowledge indirectly through 554 monitoring of indicator species and our planet's physical vital signs (temperature etc.), through 555 the scientific study of ecology and environmental science, through local first-hand knowledge of particular species and landscapes (e.g. gained through the place-based identity lens), through 556 knowledge embodied in cultural practices, philosophies or religious beliefs (e.g. Berkes et al., 557 2000; Pierotti and Wildcat, 2000; Lefale, 2010) or through empathy (gained by being embedded 558

559 within the same ecosystem as other species/entities). The lens emphasises the need to monitor 560 and observe widely in order to understand the behaviours and responses of multiple species, 561 detect signs of imbalance and identify causes and consequences within complex interacting 562 ecosystems. However, it also acknowledges that human knowledge of biophysical ecosystem 563 functioning is still, and will always be, incomplete; that there are multiple sources of uncertainty 564 due to the sheer complexity of the system; and that there is a risk of irreversible effects. The 565 ecocentric lens reminds us that decisions should be constantly revisited and adapted in the light 566 of subsequent (potentially unexpected and/or irreversible) change.

567 Spatial and temporal scale

Fundamentally, the lens advocates for diverse landscapes but the scale at which it views this diversity is not fixed. It acknowledges that many ecosystems (such as peatlands) are geologically and hydrologically constrained in terms of where they occur and, in these locations, their interests may be given priority, and that some species or processes operating at large spatial scales may require large continuous patches of uniform habitat. The lens, therefore, does not require every landscape to have habitat diversity at the same spatial scale but views variation in patch size and heterogeneity between landscapes as equally essential.

575 This lens gives information on the consequences of landscape decisions integrated over 576 multiple spatial and temporal scales, by considering the perspectives of multiple species and 577 ecological processes, operating at spatial scales from sub-meters to thousands of kilometers, 578 with life spans/timescales from a few weeks to centuries and even millennia. It enables the 579 landscape-level context of decisions to be taken into account and exposes the 580 inappropriateness of 'benefit transfer' tools that omit the complexities of multi-scale processes 581 and habitat configuration. By taking a whole-system approach, the lens encourages consideration of potential consequences at the scale appropriate to each biophysical process. 582 from e.g. catchment scale to ocean scale, from daily or seasonal to geological timescales. Its 583 multi-species viewpoint means it does not use fixed scales but instead uses scaleable concepts, 584

such as foraging or dispersal distances, and uses these to interpret landscapes in terms of their
habitability for other species.

587 Role of humans with respect to the environmental philosophy, ethics

The lens views humans as part of the ecosphere; humans are not separate from it and not superior to it but are one of the millions of species that have evolved within it. Humans are therefore part of the complexity that contributes to supporting life on Earth and the lens recognises that human actions can be essential for maintaining diversity through creating and maintaining habitats (Ellis, 2021).

In this way, scientific users of the ecocentric lens might categorise the role of humans, alongside 593 other species such as beavers that also significantly influence ecosystem habitability for others, 594 595 as 'ecosystem engineers'. With this comes a responsibility to engineer fairly, giving other 596 species equal opportunity to coexist in order to maintain diversity. In acknowledging our incomplete knowledge of other species' needs, the lens advocates precautionary approaches 597 598 when interacting with the ecosystem, limiting risks, emphasising the need for improving 599 ecosystem health and, crucially, making space for other species to also carry out their own 600 engineering roles within the ecosystem (which links to the philosophy of 'wilding').

601 Other users of the ecocentric lens may not derive the roles and responsibilities of humans from 602 a scientific evolutionary perspective but they may instead arise from religious or cultural 603 perspectives (Washington et al., 2017). For example, in some indigenous societies, non-human 604 species may be recognised as relatives and/or teachers, who are respected and honoured 605 accordingly, and people's contributions towards ecosystem maintenance - and the identification 606 of human roles with the roles of other species - may be well recognised through Traditional 607 Ecological Knowledge (Pierotti and Wildcat, 2000). By extending the idea of the community to 608 include other species and entities, the ecocentric lens therefore opens up a much more complex 609 range of roles for humans with respect to the ecosystem (just as individual humans may take up

a wide range of roles within a human community), bringing with it a correspondingly diverserange of responsibilities, duties and ethical standpoints.

612 *Example*

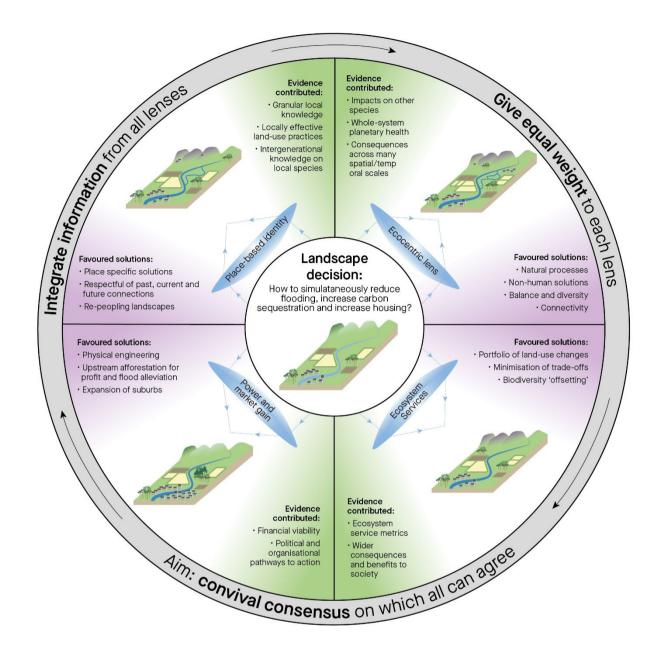
Public response to biodiversity crises can be considered as an example of taking an ecocentric 613 perspective and environmentalists often identify with this lens (Kopnina, 2012). Committees 614 615 formed to advise on the management of local wildlife sites are examples of the use of advocates representing multiple species-specific ecocentric perspectives, and multi-species place-making 616 617 projects within urban environments have used participatory arts-based approaches to give voice 618 to multiple non-human interests (Sachs Olsen, 2022). Examples of improving legal 619 representation of ecocentric perspectives include enshrining the rights of nature in law in 620 Ecuador (Charman, 2008) and granting legal personhood to the Whanganui River in New 621 Zealand (Hutchison, 2014). Some ('re')wilding projects can be considered examples of taking the ecocentric lens beyond consideration of other species' needs to its second level of also 622 623 viewing other species as enactors of landscape decisions and acknowledging there are 624 situations where other species may be more effective and considerate agents than humans. 625 However, rewilding projects that perpetuate the idea of humans and nature as separate entities 626 remain at odds with the core conviction of the ecocentric lens that humans are a natural part of 627 the Earth's biophysical system (albeit one whose role within it needs redefining into something 628 more responsible). The concepts of "Planetary Boundaries" (Rockström et al., 2009), "One-629 Health" (Zinsstag et al., 2011) and "Strong Sustainability" (e.g. Ekins et al., 2003) approaches seem all examples of trying to link human health and wellbeing explicitly to whole-system 630 planetary health and habitability. However, they may retain anthropocentrism at their core and 631 632 so also do not necessarily reach the full philosophical position of the ecocentric lens in terms of 633 its redefinition of the role of humans within this system (Washington et al., 2017). The UK's net gain policy, like similar biodiversity offset schemes implemented globally (Bull and Strange, 634 2018), which attempt to compensate biodiversity losses from development with gains 635

| 636 | elsewhere, is currently unable to adequately represent the ecocentric perspective, as it uses a |
|-----|--|
| 637 | single biodiversity metric approach that struggles to represent the complexity of biodiversity. |
| 638 | (Needham et al., 2019; Natural England, 2021), and the chosen metric is based on a human- |
| 639 | determined habitat prioritisation system that overlooks the fact the definition of 'habitat' and its |
| 640 | value is species-specific (Mayfield et al., 2022). |
| | |

641

642 3.5 Multiple lenses, multiple benefits

643 Let us suppose that a local authority were required to allocate land for 1000 new homes whilst 644 simultaneously implementing measures to reduce flooding and increase carbon capture. This is a pertinent example since urban sprawl, driven by population growth and economic 645 development, is a global environmental challenge. Urbanisation affects both peri-urban and rural 646 environments (Shaw et al., 2020), often at the expense of agriculture and woodland (van Vliet, 647 2019). It causes ecosystem fragmentation (Dupras and Alam, 2014), enhances urban heat 648 islands, increases rapid runoff and hence flood risk and may contribute to global warming 649 650 (Eigenbrod et al., 2011; Bassett et al., 2020). In the UK, for example, urban land increased from 651 4.5% in 1975 to 5.8% in 2014 (Bassett et al., 2020), some of the highest values in Europe 652 (Hennig et al., 2015). Each of our proposed lenses will have a favoured solution for the local 653 authority's dilemma, due to their different viewpoints. This is illustrated in Fig. 1.



655

656

Figure 1. Evidence and favoured solutions provided by the four lenses - Ecosystem Services (ES), Place-based Identity (PI), Power and Market Gain (PMG), Ecocentric lens (EC) - to the problem of reducing flooding whilst simultaneously increasing housing and carbon sequestration. If the ES route alone prevails, many other evidence forms and potential solutions will be ignored. The outer circle describes the cycle required to integrate the perspectives provided by all the lenses into more holistic decision-making.

663 The *power and market gain lens* would provide evidence on existing land ownership structures,

the cost and legal difficulties of disrupting these structures and the financial benefits that human-

665 centred development would bring to current and future owners, as well as wider financial 666 benefits through, for instance, local taxes and custom to local businesses. This may favour the 667 development of premium (high cost) housing on land owned by the local authority, at a high 668 build density, and well connected to existing transport networks. Flood protection would be 669 based on a risk-based financial analysis, favouring those areas of high revenue or concentrated 670 power (Schanze, 2006). Technical solutions would be based on the net present value benefits. 671 as individuals tend to attach less value to outcomes that they will experience in the future. 672 Future benefits are discounted using a private rate of time preferences, which is determined by 673 the market rate of return of private investments in financial assets. Solutions for carbon capture 674 which, in itself, may not be profitable, might focus on solutions with financial co-benefits, for 675 instance through afforestation projects that generate also timber harvesting benefits.

676 The ES lens would provide evidence on the different pathways through which natural land 677 benefits/provides value to society. For flood management, as well as carbon sequestration, it is 678 likely to favour Nature Based Solutions (also referred to as Natural Flood Management (Dadson 679 et al., 2017). These will have the potential to deliver a range of societal benefits to the wider population, for instance related to ecosystem services changes in air quality, noise, recreation 680 opportunities, crop pollination and biodiversity, as well as potential flood mitigation, albeit 681 probably only for small and medium sized events (Soulsby et al., 2017). The development of 682 housing would also be informed by the disruption this would create to existing ecosystem 683 684 services. Design solutions may be preferred that maintain, restore or introduce some public-685 good ecosystem services, for instance through the inclusion of ample green and blue space for 686 its human health and wellbeing benefits, including (where applicable) rewetting peatlands upstream by blocking drainage channels and upstream woodland creation. Cost-benefit analysis 687 688 and ecosystem services assessments typical inform these decisions, where future ecosystem 689 services benefits are also discounted but using a social discount rate, which accounts among 690 other things for the societal preferences over intergenerational equity, implying that this discounting effect of future benefits is lower than using the private market discount rate. 691

692 The *place-based identity lens* might advocate using the housing allocation to re-people the 693 landscape by providing potentially cheaper rural homes, regenerating rural economies and 694 reconnecting people with landscapes from which they have historically become disconnected, 695 with a focus on promoting integration with the existing population in order to preserve historical 696 characteristics and share local knowledge. In terms of flood alleviation, it would offer the 697 granular perspectives of land managers whose knowledge encompasses information on 698 historical changes in land use and practices at the local level. Using this knowledge, bespoke 699 local solutions may be identified and implemented in the most appropriate places. In terms of 700 carbon capture, this local knowledge could prevent woodland creation in locations where trees 701 are unlikely to grow well, based on prior experience, or where this would negatively impact 702 species known to currently depend on such locations for alternative habitats. For instance, if a 703 field identified for woodland creation by an ES assessment is known by a land manager to be 704 regularly used by breeding lapwings, despite that field's deviations from their typical recorded 705 habitat, a more suitable location for woodland creation could be selected instead. This lens, 706 therefore, enables more suitable and effective selection and location of options, because it 707 allows for place-specific peculiarities and deviations from the expected norm.

708 The ecocentric lens would question whether more land really needs to be dedicated to human-709 centric habitat and whether existing housing could not be improved and measures taken (e.g. 710 via investment and incentives) to relocate housing demand to places where there is already 711 adequate housing supply, in order to maintain a balance of habitats. It might view housing 712 development at specific habitat types, where some species thrive and others simply cannot 713 exist; without relying on the use of cost-benefit analysis (and positive discount rate) tool for 714 appraising these decisions, as economic efficiency is not pursued (Wegner and Pascual, 2011). 715 Since different species require connectivity and heterogeneity at different spatial scales, it 716 advocates any new houses that are constructed (as with any habitat type) should occur in 717 patches of varying size and concentration in order to produce a heterogeneous landscape 718 across multiple spatial scales. This increases the diversity of niches available for different

719 species to occupy. It also advocates that 'house habitat' should provide resources for multiple 720 species, not just humans, e.g. through requiring that each dwelling should provide multiple 721 nesting/roosting/hibernating/foraging opportunities for other species and that a set proportion of 722 native vegetation and open water are present within developments. Similarly, in terms of flood 723 alleviation and carbon storage, the lens values the natural dynamics of river flooding, the 724 diversity and complexity it creates within the landscape and the opportunities it offers for a 725 variety of species to thrive. Since floodplain ecosystems (like peatlands) are geologically and 726 hydrologically constrained in terms of where they can occur, their needs should be given 727 particular weight when balancing priorities in these locations. The lens advocates land-use 728 changes that promote restoration of complex ecosystem processes since, having captured 729 carbon or reduced downstream flooding, such processes are then expected to subsequently 730 maintain a neutral carbon flux balance and be more resilient to future perturbations. It advocates 731 that other species should be given the space to carry out such restoration, e.g. through natural regeneration or careful support of keystone species. However, it also acknowledges the crucial 732 733 contribution of humans and their land management practices (particularly traditional practices, now often neglected) towards creating habitat and maintaining an appropriate balance. The lens 734 735 advocates that converting habitats from one type to another should only be done after considering the impacts, not only on those species using habitat at a given location and time, 736 but also on those species which may require it to travel between other (more suitable) habitat 737 738 patches or require it as part of a habitat mosaic, or which may only require it for only part of their lifecycle (e.g. amphibians or migratory birds). 739

Several elements drive the lens's differing solutions: perspective, decision-making rationale, epistemology, discourse, scales of impact (spatial and temporal) and their view on humanenvironment interactions (Table 1). While the lens discourse and role of humans are major drivers of differences between the lenses, there are also compatible and complementary elements between the lenses. The way knowledge is obtained and used, often through principles of social science, ecology and economics, requires some form of observation and

boundary of judgment that can be communicated with reason. Each lens can be accountable to a particular set of scales, thereby enhancing the understanding of networks and structures and cross cutting scales between the lenses clarifying the impact of a decision. For instance, the place-based lens operates with methods that provision types of evidence that other techniques fail to observe or represent. We argue then, that many lenses should be considered because each lens not only brings a different perspective on a decision but, when combined with the other lenses, they together create a multidimensional view of any given landscape decision.

753 Combining multiple lenses is, therefore, not just about being equitable to everyone who has an 754 interest. It may also enable a better decision to be reached by allowing a wider range of 755 evidence to be taken into account. Considering the decision through multiple lenses empowers 756 stakeholders to have their views recognised and may also reveal a fuller range of potential 757 options and solutions than could have been identified through the perspective of a single lens. 758 Even if you have a full view of all the different lenses this does not make a decision easier. The 759 challenge is how to understand the way the lenses represent information and how these sources 760 can be combined to make a better decision. We propose that an operational system needs to be 761 devised and implemented to make this happen (i.e., how the different lenses can co-inform one 762 another).

763 **Table 1: A comparison of the main elements of the different landscape decision lenses.**

| | | Lens | | | |
|------------------|-----------------|---|---|---|--|
| Element | | Power and market gain | Ecosystem Services | Place-based Identity | Ecocentric lens |
| Perspective / | | Financial viability of assets, private gains. | Society as a whole enjoys multiple benefits from the environment via economic efficiency of public goods. | People as part of the landscape and landscapes as particular or unique. | Complexity, diversity and balance; no single species' needs are more important than any other, with every entity having an equally valued place/role in the system; precautionary |
| Epistemolo gy | How Knowledg | Micro- economics, (rational | Ecology, study of biophysical | Direct personal experience of | principle. Experience of other species which is |

| Obtainedtheory).environmentahuman(necessarily)I andgeography,incompletelyecologicalhuman affect.througheconomics,GIS.expertGIS.I andexpertnaturalistsobservations,study ofbiophysicalprocesses,TraditionalEcologicalKnowledge,viabilityservicesspecifics,Health,providedcost-benefitprovidedcost-benefitnaturalnaratives,observations,cost-benefitanalysis,testimony,diversity, directnaturalnaratives,observations,capitalarcounting,predictiveresponses,data,interspecies- | e is | choice | processes, | humans, | mediated |
|--|----------|-----------|--------------|---------------|-------------------|
| Forms of providedFinancial viabilityEcosystem services analysis, capital accounting,Local specifics, health, habitability and bio-physical processes, Traditional Ecological Knowledge, empathy, deep history.Whole-planet health, habitability and bio-physical provided | Obtained | theory). | environmenta | human | (necessarily) |
| economics, GIS.ecology and expert naturalists observations, study of biophysical processes, Traditional Ecological Knowledg empathy, deep history.Forms of knowledgFinancial viabilityEcosystem services assessments, qranular, individualLocal bio-physical processes, Traditional Ecological knowledge, empathy, deep history.Forms of knowledgFinancial viabilityEcosystem services assessments, qranular, individual individual bio-physical arratives, observations, diversity, direct observations, capital accounting, responses,Uocal data, | | | l and | geography, | incompletely |
| GIS.expert naturalists observations, study of biophysical processes, Traditional Ecological Knowledg, empathy, deep history.Forms of knowledg viabilityFinancial services assessments, cost-benefit individualLocal specifics, health, health, health, individual bio-physical eitersting, diversity, direct natural analysis, capital accounting, responses,Whole-planet diversity, direct observations, services | | | ecological | human affect. | through |
| Forms of knowledg e providedFinancial knowledg kibilityEcosystem services assessments, cost-benefit analysis,Local specifics, health, habitability and bio-physical processes, Traditional Ecological Knowledge, empathy, deep history.Forms of knowledg e uiabilityFinancial services assessments, cost-benefit individualVwhole-planet health, habitability and bio-physical individual diversity, direct natural capital accounting, responses,Vwhole-planet health, individual diversity, direct observations, data, | | | economics, | | ecology and |
| Forms of knowledg e ProvidedFinancial knowledg kiabilityEcosystem services assessments, analysis, natural accounting,Local specifics, health, bio-physical processes, Traditional Ecological Knowledge, empathy, deep history.Forms of knowledg e e e e individualFinancial services assessments, analysis, testimony, diversity, direct natural acounting, responses,Vhole-planet health, habitability and bio-physical diversity, direct observations, data, | | | GIS. | | expert |
| Forms of knowledg providedFinancialEcosystem servicesLocalWhole-planet health, deep history.eviabilityservices assessments, analysis,granular, testimony, diversity, direct naturalHolivalual poservations, capital accounting,biophysical provesses, Traditional Ecological Knowledge, empathy, deep history. | | | | | naturalists |
| Forms of knowledg providedFinancial knowledg kibilityEcosystem servicesLocal specifics, health, bio-physical health, deep history.Whole-planet health, deep history.eindividual cost-benefit analysis, natural natural accounting,bio-physical provises, individual artistic ecological diversity, direct diversity, direct adata, | | | | | observations, |
| Forms of knowledg e providedFinancial tabilityEcosystem services specifics, assessments, individualLocal bio-physical bio-physical diversity, direct observations, capital accounting,Whole-planet health, desphare testimony, atistic ecological knowledg | | | | | study of |
| Forms of knowledg viabilityFinancial Ecosystem servicesLocalWhole-planet health, deep history.eviabilityservices specifics, assessments, analysis, testimony, diversity, direct natural analysis, capital accounting, responses, data,Uocal wiability bio-physical diversity, direct observations, ecological | | | | | biophysical |
| Forms of knowledg viabilityFinancial EcosystemEcological Knowledge, empathy, deep history.Forms of viabilityFinancial servicesLocalWhole-planet health, health, assessments, granular,Whole-planet health, ideophysical diversity, direct observations, capital accounting,LocalWhole-planet responses, | | | | | processes, |
| Forms of knowledg viabilityFinancial EcosystemLocalWhole-planetknowledg viabilityEcosystemLocalWhole-planetprovidedviabilityservicesspecifics, individualhealth, bio-physicalprovidedImage: Cost-benefit analysis,individualbio-physicalprovidedImage: Cost-benefit analysis,individualbio-physicalindividualbio-physicalanalysis, analysis,testimony, attisticdiversity, directindividualindividualindividualbio-physicalindividualanalysis, analysis,testimony, attisticdiversity, directindividualindiv | | | | | Traditional |
| Forms of knowledgFinancialEcosystemLocalWhole-planetknowledgviabilityservicesspecifics,health,eassessments,granular,habitability andprovidedcost-benefitindividualbio-physicalnaturalnarratives,observations,capitalartisticecologicalaccounting,responses,data, | | | | | Ecological |
| Forms of knowledgFinancialEcosystemLocalWhole-planetknowledgviabilityservicesspecifics,health,eassessments,granular,habitability andprovidedcost-benefitindividualbio-physicalanalysis,testimony,diversity, directnaturalnarratives,observations,capitalartisticecologicalaccounting,responses,data, | | | | | Knowledge, |
| Forms of knowledgFinancial viabilityEcosystem servicesLocal specifics, health, health,eviabilityservices assessments, cost-benefitgranular, individualhabitability and bio-physicalprovidedImage: Cost-benefit analysis, naturalindividual narratives, ecological artisticbio-physical ecologicalLocalVhole-planet health, individualbio-planet health, bio-physical | | | | | empathy, |
| knowledgviabilityservicesspecifics,health,eassessments,granular,habitability andprovidedcost-benefitindividualbio-physicalanalysis,testimony,diversity, directnaturalnarratives,observations,capitalartisticecologicaldata,kata | | | | | deep history. |
| knowledgviabilityservicesspecifics,health,eassessments,granular,habitability andprovidedcost-benefitindividualbio-physicalanalysis,testimony,diversity, directnaturalnarratives,observations,capitalartisticecologicaldata,kata | | | | | |
| eassessments,granular,habitability andprovidedcost-benefitindividualbio-physicalanalysis,testimony,diversity, directnaturalnarratives,observations,capitalartisticecologicalaccounting,responses,data, | Forms of | Financial | Ecosystem | Local | Whole-planet |
| providedcost-benefitindividualbio-physicalanalysis,testimony,diversity, directnaturalnarratives,observations,capitalartisticecologicalaccounting,responses,data, | knowledg | viability | services | specifics, | health, |
| analysis,testimony,diversity, directnaturalnarratives,observations,capitalartisticecologicalaccounting,responses,data, | е | | assessments, | granular, | habitability and |
| naturalnarratives,observations,capitalartisticecologicalaccounting,responses,data, | provided | | cost-benefit | individual | bio-physical |
| capital artistic ecological accounting, responses, data, | | | analysis, | testimony, | diversity, direct |
| accounting, responses, data, | | | natural | narratives, | observations, |
| | | | capital | artistic | ecological |
| predictive interspecies- | | | accounting, | responses, | data, |
| | | | predictive | | interspecies- |

| | | 1 | I | I I |
|---------------|-------------|----------------|---------------|--------------------|
| | | modelling, | historical | empathy, |
| | | mapping, | accounts. | geology, |
| | | metrics. | | planetary |
| | | | | 'boundaries'. |
| | | | | |
| | | | | |
| Key discourse | Finance, | Optimisation, | Equity, power | Complexity, |
| | security, | maximising | relations, | diversity, |
| | asset | societal net | justice, | processes, |
| | manageme | benefits, | reparations, | interdependen |
| | nt, market- | multifunctiona | identity, | ce, |
| | based | l landscapes, | connectedne | relationships, |
| | individual | natural | SS. | flux, variability, |
| | decision- | capital | | balance |
| | making, | management, | | stability, |
| | market- | social | | resilience, |
| | based | discount | | responsibility. |
| | discount | rate., | | |
| | rate. | inclusive | | |
| | | wealth. | | |
| | | | | |

| | | l | l | |
|------------------------|--------------|----------------|-----------------|------------------|
| Innate spatial scales | Range from | Correspond | Range from | Range from |
| | a land | to ecosystem | field-scale, to | spatial scales |
| | holding to a | processes, | a parish, to a | relevant to |
| | nation but | but often | portion of a | smallest |
| | can extend | curtailed by | catchment, to | species (e.g. |
| | beyond | the scales of | a county. | foraging range |
| | (e.g. | human | | of a solitary |
| | colonialism) | beneficiaries | | bee ~50m) up |
| | | (e.g. | | to global (e.g. |
| | | countries) | | circulation of |
| | | ignoring spill | | ocean |
| | | overs. | | currents). |
| | | | | |
| Innate temporal scales | Lifetime of | Correspond | Intergeneratio | Range from |
| | owning | to ecosystem | nal. | ~week-long |
| | entity. | processes. | | life-time-scales |
| | | | | of smallest |
| | | | | species up to |
| | | | | |
| | | | | geological and |
| | | | | |
| | | | | geological and |

| 1 | I | I | l | I |
|-------------------------|--------------|----------------|---------------|------------------|
| Role of humans with | Dominion, | Beneficiaries, | Relational, | Communal |
| respect to the | individual | utilitarian, | rights-based, | (i.e. humans |
| environment, | sovereignty, | service-user. | stewardship, | are a part of |
| environmental | human right | | care. | ecological |
| philosophy and bio- | to property, | | | community) |
| ethics | Liberal. | | | leading to a |
| | | | | range of roles |
| | | | | & |
| | | | | responsibilities |
| | | | | as diverse as |
| | | | | those humans |
| | | | | experience |
| | | | | within human |
| | | | | communities, |
| | | | | responsibility |
| | | | | to contribute |
| | | | | towards |
| | | | | maintaining |
| | | | | diversity, |
| | | | | respect, |
| | | | | duty/obligation |
| | | | | |
| | | | | |
| Examples of key | Individuals, | Statutory | Individuals, | Individuals, |
| stakeholders using lens | landowners, | agencies, | land | communities, |
| | business, | business | | wildlife trusts, |
| | | | | |

| | government | (natural | managers, | conservation |
|--|------------|-----------|-------------|----------------|
| | S. | capital | landowners, | organisations, |
| | | protocol) | | (re)wilding |
| | | | | initiatives. |
| | | | | |

764 4. Co-informing: combining information from different lenses

765 **4.1 The multiple lens framework**

766 Decisions about landscapes by their very nature involve a large number of stakeholders (not all 767 of which are human beings). This is evident in decisions at small scales, such as planning 768 decisions or public rights of way, as well at large scales, such as major infrastructure 769 developments. When good landscape decisions are made, we hope that they take heed of a 770 variety of interests, perspectives and sensitivities. We have now been able to define at least part 771 of this variety through the viewpoint of four complementary lenses (Fig. 1). An actionable framework for policy makers that can integrate these lenses is now required. Currently, there are 772 773 institutional structures that are more attuned to some lenses and their associated considerations 774 than to others and a more balanced representation is required. Such a framework needs to build 775 in structures that will balance the power relations between the different lenses to improve 776 landscape decision-making. This framework needs to appreciate and address several challenges including different perspectives and scales, types of knowledge (e.g. narrative or 777 778 numeric), equality of voice, how the lenses are represented and the mechanism or participation required for the decision-making, as well as being transparent in justifying the outcome. These 779 780 challenges will be discussed in the following subsections.

781 4.2 Perspectives and scales

A landscape decision is made and enacted within the boundaries of the spatial and temporal
scales of the decision maker. However, that decision always has wider consequences which are

multidimensional in both the spatial, temporal and social domains due to the complexity of the
landscape system. The challenge is for land use decision makers to appreciate the contributions
each lens can make towards illuminating these wider-reaching spatial and temporal
perspectives, the likely conflicts that may be thrown up and where compromises can be found to
reach a consensus.

789 Presently, top-down policy-making commonly adopts a quantitative ES lens, often as a counterbalance to the power and market gain lens. In contrast, the detailed local narrative of the cultural 790 791 lens and place-specific knowledge from the ecocentric lens may drive more bottom-up decision-792 making. More often than not, top-down decisions fail to consider local needs and knowledge 793 leading to the loss of relevant local functional practices. These are highlighted by the other 794 lenses, which often orientate around bottom-up decisions. Top-down decisions need to allow for 795 a range of cultural variations at the smaller scales, and bottom-up decisions need to be able to 796 identify their contribution to wider (national and international) contexts.

797 Major landscape decisions are usually related to broad landscape functions, such as agriculture, 798 forestry, and urban and peri-urban development. They are also facilitated by large-scale 799 quantitative evidence from either an inventory, census, or mapping. This usually provides data 800 along continuous surfaces in classes of grids or polygons that stratifies the landscape into broad 801 regions. A plethora of national agencies may provide these data (e.g. planners, custodians of 802 biodiversity, water managers). However, a pre-prescribed stratification at a predetermined 803 resolution risks excluding other interests and perspectives. Each lens would naturally stratify the landscape at different scales and using different systems of categorisation (e.g. for the cultural 804 lens, this might be a farm holding or portion of a catchment or parish; from an ecocentric lens 805 806 view it might be a river catchment or an animal's home range, migratory route or habitat 807 preferences). This will rarely coincide with a national or administrative stratification. In addition, a 808 low-level stratification adhering too closely to the ES lens may provide no localised context for 809 the consequences of this decision. A landscape decision maker would benefit more from a 810 combination of thematic information (e.g. maps plus narratives) relevant to the context of the

Page 46 of 62

decision in order to help understand the multiple dimensions of all (known and unknown)
problems that might be faced. One area where this approach has seen much development is in
participatory mapping (PM). PM is an interactive approach in which potentially less tangible
stakeholder concerns are mapped to become more prominent, visual and better understood,
with the aim to improve decision making. There is mixed evidence of the success of the
approach, as the improved knowledge base for decision making is not always reflected in the
ultimate decision (Brown et al., 2018).

818 The lens approach can improve this situation by gathering both specific and general information 819 that cuts through different scales. For each lens, some information may solely come from that 820 lens and be quite specific but highly important. Other information may align with and 821 complement several lenses (Table 1). As this information is gathered, it becomes more obvious 822 what and where the intended and unintended consequences will be and the different scales and 823 extents involved. With a better understanding of the intertwining of different lenses and scales, 824 landscape decision-making processes will be better-informed and, thus, able to reach better 825 decisions. The key to making this work is a mechanism that will allow equal knowledge exchange, representation, understanding and defence for the different lenses. 826

827 4.3 Types of knowledge and voice

828 To some extent, real world decisions often do take into account the perspectives of multiple lenses. Protected species legislation is an attempt to give representation to some aspects of the 829 830 ecocentric lens, and public consultation can elicit some information from the place-based identity lens. However, lens-specific information derived in this way is often patchy, incomplete and 831 832 rarely integrated simultaneously or given equal weight in the decision-making process. Such 833 asynchrony and imbalance can prove costly when an apparently sound decision, dominated by 834 information from a single lens, is later revealed to be inappropriate or impractical through the 835 late integration of information from an overlooked lens. For instance, agri-environment 836 interventions that are demonstrated to perform under general conditions may fail at a local level

if local landowner/farmer knowledge, specific to regional adaptations, is overlooked or not
permitted during implementation. Furthermore, earlier integration of knowledge from multiple
lenses may reveal solutions to the problem that could never be identified when examining it
through a single lens.

841 This suggests that better decisions could be made if a process can be established that ensures 842 information from all lenses is considered in full from the outset. However, even if it is possible to 843 present information from all lenses to the decision-maker, it is very likely that some lenses may 844 present opposing solutions and the decision-maker would still be forced to make their own 845 judgement on the relative importance of each lens in determining the outcome of their decision. 846 The bias the decision-maker places on information from each lens is almost certainly influenced 847 by the degree of alignment of that lens with the decision-maker's own value-system. Thus, even 848 when the perspectives of all lenses are available, poor decisions can be made, particularly 849 where the value-systems of those in control of decision-making are different to the value-850 systems of those experiencing the consequences. Avoiding this situation requires further work on formalising how the different lenses are measured and balanced against each other, to 851 reduce potential decision-maker bias and to ensure that different, quiet and silent voices are 852 represented. It is particularly important that the place-based identity and ecocentric lenses are 853 given equal consideration alongside other more frequently dominating lenses. 854

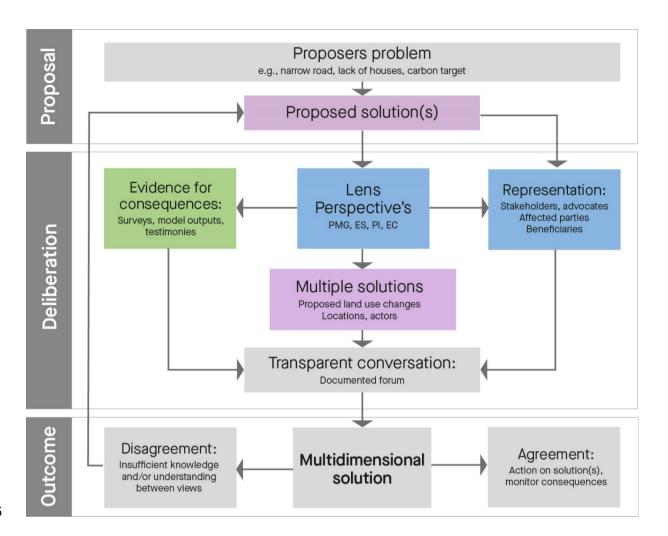
855 Integrating both numeric and narrative information can be a challenge when weighing evidence, 856 which suggests a need for a post-normal approach to scientific conclusions about landscape decisions (Martinez-Alier et al., 1998; Funtowicz and Ravetz, 2018). Some of the lenses we 857 propose here are more predisposed to numeric information (e.g. the power and market gain lens 858 859 and the ES lens). In contrast, the place-based identity lens represents knowledge stored 860 predominantly in narrative form, whilst the ecocentric lens can incorporate information in both 861 formats (e.g. combining statistics from environmental and ecological surveys with anecdotal observations of local species behaviour) (Molnár and Berkes, 2018). This may lead to conflicts 862 863 in representing understanding of the landscape. An approach that can integrate these two forms

of information (narrative and numeric) is, therefore, crucial in decision-making using the lensframework.

To include these factors there needs to be increased democratisation within decision-making and an acceptance of accountability to the needs of those who are affected by the arising decisions but do not 'own' the land themselves. Thus, the decision-making needs to be able to involve, and give equal consideration to, both numeric and narrative evidence.

870 4.4 Representation

871 For a landscape decision to be thorough and effective with multiple lenses, the scales and data 872 sources that represent each lens need to be identified, combined and presented with equality 873 within a deliberation and decision-making process. Initially, one might consider a hierarchical 874 modelling framework to identify who should be involved and who dominates the decision, at 875 which scales. We may begin with stratifying the landscape with mapping and numerical 876 modelling of networks, but this kind of desk-based analysis has the potential to overlook relevant 877 local stakeholders. Stratification should be complemented by a local survey in the surrounding 878 landscape and involving people who interact with the land itself, investigating which species use 879 it and what habitats and physical features exist that might need representation. Such a 880 procedure or protocol may take the following steps, albeit with flexibility to account for the 881 dynamic nature of individual landscape decisions. Here, we define the entity starting the decision-making process as the proposer. We would advocate the use of an independent 882 883 arbitrator to oversee the process and ensure fair representation from the outset. The subsequent decision-making process is outlined in Fig. 2. 884



885

Figure 2: Putting the multiple lens framework into practice within landscape decision-886 making. The proposer perceives a problem and proposes a solution but has a limited 887 888 understanding of the wider implications of the proposed solution. Stakeholders and 889 advocates that represent interests within each of the lenses contribute evidence and 890 offer a better understanding of who/what else needs to be considered. This leads to a 891 deeper knowledge base and identification of affected parties and appropriate knowledge 892 holders who can contribute evidence, potential solutions, evaluate options and contribute to the debate. A wider transparent and convivial conversation then follows to 893 894 refine and mutually agree on the desired actions required to solve the initial problem. 895 Insufficient knowledge or inability to come to an agreement suggests that a redefinition 896 of the problem and potential solutions is required. Lens perspectives are: PMG, Power and Market Gain; ES, Ecosystem services; PI, Place-based Identity; EC, Ecocentric. 897

First, the landscape decision is defined by the proposer in terms of what problem needs to be addressed and the proposed solution from their perspective (e.g., a major road project to improve mobility, housing expansion to accommodate a growing human population, land use 901 change to improve biodiversity, etc.) from which the directly-affected land can be readily
902 identified. The proposer's solution, whether they are aware of it or not, will align with one or
903 more of the lenses.

Bringing in the wider lens framework allows the proposer to identify, mobilise and involve 904 905 stakeholders, advocates and affected parties who understand the encroachment of the decision 906 into the different domains of each lens. Their knowledge of the heterogeneity and complexity of landscapes and the networks within them enable the impact of the decision to be considered 907 908 more fully and in greater detail. Together they reveal the multidimensionality of the decision and 909 the consequences at different scales inside and outside the directly affected land, from the 910 perspective of each lens. Crucially, allowing the different lenses to identify affected parties and 911 to gather and represent evidence in their own ways (e.g. Table 1), should reveal more fully the 912 consequences of the decision and preserve many important aspects that may otherwise be 913 overlooked. This collective knowledge base provides a body of evidence for the potential 914 consequences of the landscape decision and an improved understanding of the land system. 915 This could include far reaching consequences, from national concerns such as carbon 916 emissions, and economics, to more local impacts on cultural heritage and knowledge, and the interconnectedness of habitats in local, regional and national ecosystem functioning. This step 917 918 can be considered analogous to planning support systems that have assisted planners to 919 understand the multiple dimensions of a particular problem, by compiling an understanding of 920 the integration between different stakeholders, networks and their interactions. The outputs from 921 this process could be represented as an atlas (set of maps, graphs, stories and other 922 representations pertaining to a particular area) of different benefits, stakeholder interests, and effects on nature, culture and other aspects viewed through each lens. 923

The knowledge base enables exploration of what-if scenarios and their effects by the proposer, lens representatives, stakeholders and affected parties. This will facilitate discussions to support cultural debates, throw up unnoticed or unimportant environmental impacts and hazards, reveal multiple potential solutions, which the proposer may have previously been unaware of, and

928 provide deeper information for different modelling techniques. At this stage, different types of modelling could be used to augment the evidence base but these would require some 929 competence and knowledge to operate. They should allow for uncertainties and they will all 930 have errors. This may include cognitive, numerical and network modelling. Cognitive modelling 931 (Fuzzy Cognitive modelling, Analytical Hierarchy Process) may produce conceptual outcomes 932 and highlight important features of the problem. Numerical modelling can identify 933 interdependencies, synergies, conflicts, consequences, costs and benefits. However, its 934 apparently objective nature should not cloud the fact that such models are limited 935 representations of reality. They, thus, contribute to the plurality of evidence and should not, by 936 937 themselves, be the sole means of making decisions. For the same reason, it is more useful for 938 models to provide insight into some potential consequences than to necessarily weigh 939 alternatives or provide optimal solutions.

In most cases, the aim will be to collapse the set of multiple potential solutions into a single solution that takes into account all dimensions of the decision, as represented by the lenses (the 'multidimensional solution'). This would also mean that different solutions, or different blends of solutions, could be adopted in different locations in the landscape. This is carried out through the next stage of transparent conversation, in order to consider all the evidence and potential solutions where all lenses continue to have equal say in considering their combined arguments and carefully collected evidence.

947 4.5 Participation in the decision-making

Our proposed framework aims to promote a transparent convivial conversation, rather than a contested one, with the ultimate objective of agreeing a landscape decision where all stakeholders, decision makers and those affected can mix in an open forum, agreeing on the best course of action (Fig. 2). The challenge is the complexity of information that the lenses represent. We do not intend to give the definitive answer of how this stage should progress,

953 since it will be influenced by socio-cultural context, but instead consider some possible954 directions.

955 An analogy that deals with such a mismatch of information is the courtroom, where the legal system routinely considers narrative and numeric information types together when considering 956 957 witness testimonies alongside forensic evidence. Perhaps some of the roles that allow this to 958 happen (witnesses, advocates and juries) can inspire the landscape decision-making process. 959 Crucially, all three roles should include representatives from all four lenses, i.e. all lenses 960 contribute evidence or information, their perspectives are all represented, and all are involved in 961 the evidence-balancing decision-making stage in the form of a jury or council of lens 962 representatives. This would ensure information from each lens is given equal consideration and 963 that the enactor of the decision is otherwise held to account. This process already happens in 964 many nature reserves, where there is often an advisory board providing evidence on, and 965 representing the interests of, different species and the reserve managers then make habitat 966 management decisions based on the contributed information, knowing that the council will later hold them to account. However, the courtroom can also be a site of massive injustice and, 967 968 arguably, a battle. The ultimate aim for a decision-making process would be to move beyond the combative analogy of a courtroom towards a more convivial process, where dialogue between 969 970 the advocates of each lens enables decision-makers to understand the perspectives of all those 971 affected, where the process itself dismantles the combative standpoints participants typically 972 enter with, and where a good decision would be defined as a consensus reached after the value 973 in all lens perspectives has been recognised (Owens, 2000; Abelson et al., 2003).

An example of such a forum for convivial exchange of perspectives is known as the "landscape approach" which can help stakeholders to overcome some of the siloed thinking that could give rise to conflicts over landscape decision-making. "*In a landscape approach, no single stakeholder has a unique claim to relevant information, and the validity of different knowledge systems must be recognized. All stakeholders should be able to generate, gather, and integrate the information they require to interpret activities, progress, and threats.*" (Sayer et al., 2013).

980 The multiple lenses method advocated here has governance implications which the landscape 981 approach is, in turn, ideally placed to manage because it implements a "long-term collaborative 982 process bringing together diverse stakeholders aiming to achieve a balance between multiple 983 and sometimes conflicting objectives in a landscape or seascape" (Sayer et al., 2017, p.466). 984 The landscape approach has been promoted by the European Landscape Convention (ELC, 985 2000). In particular, the Hercules Project (2016) which was part of the ELC, found that the 986 "approach is overtly participative, where policies are based on deliberation informed by experts 987 as well as the knowledge and opinions of lay people, stakeholders and citizens" (Hercules 988 Project, 2016, p.6). This, in turn, means that "landscape can be a mechanism for communities to 989 reach collective views about the future. A landscape approach to environmental governance is 990 therefore not necessarily, or even usually, protectionist; rather it enables participative 991 management of change to effect the transition from past to future" (Hercules Project, 2016, p.7). 992 In the UK, this approach has been used in the Landscape Partnership Programme.

993 Public participation has long been seen as a means of incorporating a multitude of perspectives 994 and interests in environmental planning, impact assessment and decision-making. Public participation processes are not only seen to lead to better decisions, but also to foster better 995 relations and mutual understanding between stakeholders through social learning (Pahl-Wostl 996 997 and Hare, 2004). However, public participation is a complex process and its effective 998 implementation remains a challenge. This is a topic of considerable ongoing research and 999 discussion (e.g. O'Faircheallaigh, 2010; Glucker et al., 2013; Mees et al., 2016). Other key 1000 concerns include accountability and legitimacy. Uittenbroek et al. (2019) emphasise how 1001 influential the framing of the public participation is: who is invited? when? and how is the 1002 participation run? Even if appropriate stakeholders and participants are identified, their 1003 participation is not certain. The sustained participation requires trust and effective relationship 1004 building (Holifield and Williams, 2019). In order to reflect the true complexity of landscape 1005 decisions, each lens must be considered equally in the framing of the problem, the

engagements of participants, the presentation of views and evidence, the identification ofpotential solutions and in the summary of the conclusion.

1008 Whichever participatory process is followed, the whole conversation, as well as the agreed 1009 outcome, needs to be documented in a transparent way. Checklists can be useful for facilitating 1010 transparency and for ensuring that all evidence, from all four lenses, has been considered. In 1011 the event that a particular lens has been under-represented, the proposed solutions need to be 1012 reassessed, with a specific focus on redressing gaps in information and representation. All 1013 participants have to be confident that all views and evidence have been appropriately 1014 considered in arriving at the final verdict which should, ideally, be a reasoned compromise 1015 between stakeholders facilitated by the different lenses. We can rarely be sure that we have an 1016 optimal solution but the final decision will be a good one if it is based on all the available 1017 evidence, within the environmental, legal, social and political constraints operating at the time. A 1018 key message from this paper is that more inclusive decisions will be made when decision 1019 makers systematically query viewpoints and potential solutions through all lenses.

1020 5. Conclusions

1021 We live at a time when the consequences of decisions which are made predominantly through 1022 the power and market gain lens are seriously endangering the habitability of our planet 1023 (Dasgupta, 2021). Whilst ES and Natural Capital approaches can play a positive role in reducing 1024 some of the deleterious externalities of such decisions (e.g. by highlighting the value of carbon 1025 sequestration, biodiversity and nutrient and water retention etc.), we argue here that landscape decision-making needs to be even more holistic. This has already been recognised by ES 1026 1027 advocates who have attempted to incorporate "difficult-to-measure" aspects of the landscape 1028 (such as cultural and heritage services) into ES assessments. However, this approach runs the 1029 risk of undervaluing the meaning and importance of these aspects. Instead, we propose a wider 1030 framework of lenses through which landscape decisions can be viewed in parallel: i) Power and 1031 Market Gain, ii) Ecosystem Services, iii) Place-based Identity, and iv) Ecocentric. Each lens

1032 brings particular perspectives, evidence base, solutions and pathways to action to landscape 1033 decision-making which can be presented and discussed together in an attempt to reach a 1034 consensus. We argue that, with a better understanding of the complementarity of these lenses 1035 at different spatial and temporal scales, better (more balanced) decisions can be made. The 1036 application of the lens approach requires a formal process which enables all lenses to be 1037 considered fully and equally from the outset and which avoids bias from any particular lens or 1038 value-system. We outline two possible systems by which formalisation could occur; akin to 1039 decisions arising from a courtroom or via public participation. Whilst the former can be relatively 1040 combative, the latter can provide a forum for more convivial exchange of perspectives which can 1041 help stakeholders to overcome siloed thinking that can potentially give rise to conflicts. Both 1042 systems would explicitly value transparency and balance, supported by a formal checklist to 1043 ensure that evidence and solutions from all lenses are considered and critically assessed. The 1044 outcome of the process would be a documented agreement that would, ideally, be a reasoned compromise between stakeholders viewing the same issues through different lenses. 1045

1046

1047 Acknowledgements

1048 We thank the participants of the UKRI Landscape Decisions workshops for their thoughts and

1049 contributions that allowed members of the PCT (Beth Cole, Rhiannan Harte-Chance) to identify

1050 the emergent theme underpinning this paper. All the authors have received funding from the

1051 UKRI Landscape Decisions Programme (grant numbers: NE/T002182/1, NE/T010118/1,

1052 NE/T00391X/1, NE/T004150/1, NE/T003936/1, NE/V007823/1, NE/T004029/1, NE/V007831/1),

1053 and we thank the programme for bringing us together

1054 Author Contribution

- All authors conceived the ideas. The writing group was led by BC. BC, AB, SW, EG, EA, AC, JT,
- 1056 and AHZ contributed significant sections of writing to the manuscript. All authors contributed
- 1057 critically to the drafts and gave final approval for publication.

1058 References

- Abelson, J., Forest, P.-G., Eyles, J., Smith, P., Martin, E. and Gauvin, F.-P. 2003. Deliberations about
 deliberative methods: issues in the design and evaluation of public participation processes. *Social Science & Medicine*. 57(2), pp.239–251.
- Bassett, R., Young, P.J., Blair, G.S., Cai, X.-M. and Chapman, L. 2020. Urbanisation's contribution to climate warming in Great Britain. *Environmental Research Letters*. 15(11), p.114014.
- Bateman, I.J., Harwood, A.R., Mace, G.M., Watson, R.T., Abson, D.J., Andrews, B., Binner, A., Crowe, A.,
 Day, B.H., Dugdale, S., Fezzi, C., Foden, J., Hadley, D., Haines-Young, R., Hulme, M.,
 Kontoleon, A., Lovett, A.A., Munday, P., Pascual, U., Paterson, J., Perino, G., Sen, A.,
 Siriwardena, G., van Soest, D. and Termansen, M. 2013. Bringing Ecosystem Services into
 Economic Decision-Making: Land Use in the United Kingdom. *Science*. **341**(6141), p.45.
- Bellamy, P.H., Loveland, P.J., Bradley, R.I., Lark, R.M. and Kirk, G.J.D. 2005. Carbon losses from all soils
 across England and Wales 1978–2003. *Nature*. 437(7056), pp.245–248.
- Benford, R.D. and Snow, D.A. 2000. Framing Processes and Social Movements: An Overview and
 Assessment. *Annual Review of Sociology*. 26, pp.611–639.
- Berkes, F., Colding, J. and Folke, C. 2000. Rediscovery of Traditional Ecological Knowledge as Adaptive
 Management. *Ecological Applications*. **10**(5), pp.1251–1262.
- Bidwell, R.D. and Ryan, C.M. 2006. Collaborative Partnership Design: The Implications of Organizational
 Affiliation for Watershed Partnerships. Society & Natural Resources. 19(9), pp.827–843.
- Blomley, N. 2017. Land use, planning, and the "difficult character of property". *Planning Theory & Practice*. **18**(3), pp.351–364.
- von Bonsdorff, P. 2005. Agriculture, Aesthetic Appreciation and the Worlds of Nature. *Contemporary Aesthetics.* 3.
- Bromley, D. 2009. Formalising property relations in the developing world: The wrong prescription for the wrong malady. *Land Use Policy*. **26**, pp.20–27.
- Brook, I. 2012. Aesthetic appreciation of landscape *In*: P. Howard, I. Thomson and E. Waterton, eds. *The Routledge Companion to Landscape Studies* [Online]. Abingdon: Routledge. [Accessed 29
 October 2021]. Available from: https://www.routledgehandbooks.com/doi/10.4324/9780203096925.ch9.
- 1087 Brown, G., Sanders, S. and Reed, P. 2018. Using public participatory mapping to inform general land use 1088 planning and zoning. *Landscape and Urban Planning*. **177**, pp.64–74.

Brown, K.M. and Dilley, R. 2012. Ways of knowing for 'response-ability' in more-than-human encounters: the role of anticipatory knowledges in outdoor access with dogs. *Area.* 44, pp.37–45.

- Bull, J.W. and Strange, N. 2018. The global extent of biodiversity offset implementation under no net loss policies. *Nature Sustainability*. 1(12), pp.790–798.
- Büscher, B. and Fletcher, R. 2019. Towards Convivial Conservation. *Conservation & Society*. **17**(3),
 pp.283–296.
- Calvo-Iglesias, M.S., Crecente-Maseda, R. and Fra-Paleo, U. 2006. Exploring farmer's knowledge as a source of information on past and present cultural landscapes: A case study from NW Spain.
 Landscape and Urban Planning. **78**(4), pp.334–343.
- 1098 Charman, K. 2008. Ecuador First to Grant Nature Constitutional Rights. *Capitalism Nature Socialism*.
 1099 **19**(4), pp.131–133.
- Chee, Y.E. 2004. An ecological perspective on the valuation of ecosystem services. *Biological Conservation*. **120**(4), pp.549–565.
- Church, A., Fish, R., Haines-Young, R., Mourato, S., Tratalos, J., Stapleton, L., Willis, C., Coates, P.,
 Gibbons, S. and Leyshon, C. 2014. UK national ecosystem assessment follow-on. *Work package report.* 5.
- Clapp, J. and Dauvergne, P. 2011. Peril or Prosperity? *In: Paths to a Green World* [Online]. The Political
 Economy of the Global Environment. The MIT Press, pp.1–18. [Accessed 19 September 2022].
 Available from: http://www.jstor.org/stable/j.ctt5hhcr3.7.
- Clarke, R. 2016. *Heart of Teesdale Landscape Partnership Final Evaluation* [Online]. [Accessed 15
 November 2021]. Available from:
 https://westminsterresearch.westminster.ac.uk/download/9c0e91ac2a6011db9014d0a84c55bb3d
 8aaac9dc8388450c0d451b07e4758fab/2443436/HoT-Final Report.pdf.
- Cooper, N., Brady, E., Steen, H. and Bryce, R. 2016. Aesthetic and spiritual values of ecosystems:
 Recognising the ontological and axiological plurality of cultural ecosystem 'services'. *Shared, plural and cultural values.* 21, pp.218–229.
- 1115 Costanza, R., D'Arge, R., De Groot, R., Farber, S., Grasso, M., Hannon, B., Limburg, K., Naeem, S.,
 1116 O'Neill, R.V., Paruelo, J., Raskin, R.G., Sutton, P. and Van Den Belt, M. 1997. The value of the
 1117 world's ecosystem services and natural capital. *Nature*. 387(6630), pp.253–260.
- Cronon, W. 1992. A Place for Stories: Nature, History, and Narrative. *The Journal of American History*.
 78(4), pp.1347–1376.
- Crossman, N.D., Burkhard, B., Nedkov, S., Willemen, L., Petz, K., Palomo, I., Drakou, E.G., Martín-Lopez,
 B., McPhearson, T., Boyanova, K., Alkemade, R., Egoh, B., Dunbar, M.B. and Maes, J. 2013. A
 blueprint for mapping and modelling ecosystem services. *Special Issue on Mapping and Modelling Ecosystem Services.* 4, pp.4–14.
- Cruz-Garcia, G.S., Vanegas Cubillos, M., Torres-Vitolas, C., Harvey, C.A., Shackleton, C.M.,
 Schreckenberg, K., Willcock, S., Navarrete-Frías, C. and Sachet, E. 2019. He says, she says:
 Ecosystem services and gender among indigenous communities in the Colombian Amazon.
 Ecosystem Services. 37, p.100921.
- Dadson, S.J., Hall, J.W., Murgatroyd, A., Acreman, M., Bates, P., Beven, K., Heathwaite, L., Holden, J.,
 Holman, I.P., Lane, S.N., O'Connell, E., Penning-Rowsell, E., Reynard, N., Sear, D., Thorne, C.
 and Wilby, R. 2017. A restatement of the natural science evidence concerning catchment-based
 'natural' flood management in the UK. *Proceedings of the Royal Society A: Mathematical, Physical and Engineering Sciences.* 473(2199), p.20160706.
- Dalglish, C. 2018. Community Empowerment and Landscape [Online]. Inherit and Community Land
 Scotland. [Accessed 9 August 2021]. Available from:

- 1135https://www.communitylandscotland.org.uk/wp-content/uploads/2018/09/Inherit-CLS_Community-1136Empowerment-Landscape_Report.pdf.
- Daniel, T.C., Muhar, A., Arnberger, A., Aznar, O., Boyd, J.W., Chan, K.M.A., Costanza, R., Elmqvist, T.,
 Flint, C.G., Gobster, P.H., Grêt-Regamey, A., Lave, R., Muhar, S., Penker, M., Ribe, R.G.,
 Schauppenlehner, T., Sikor, T., Soloviy, I., Spierenburg, M., Taczanowska, K., Tam, J. and von
 der Dunk, A. 2012. Contributions of cultural services to the ecosystem services agenda. *Proceedings of the National Academy of Sciences.* 109(23), p.8812.
- 1142
 Dasgupta, P. 2021. The Economics of Biodiversity: The Dasgupta Review [Online]. London: HM Treasury.

 1143
 Available from:

 1144
 https://doc.org/do
- 1144https://assets.publishing.service.gov.uk/government/uploads/system/uploads/attachment_data/file1145/962785/The_Economics_of_Biodiversity_The_Dasgupta_Review_Full_Report.pdf.
- 1146 De Soto, H. 2000. *The mystery of capital: Why capitalism triumphs in the West and fails everywhere else.* 1147 Civitas Books.
- 1148 Defra 2018. *A green Future: Our 25 Year Plan to Improve the Environment* [Online]. [Accessed 29 1149 October 2021]. Available from:
- 1150 https://assets.publishing.service.gov.uk/government/uploads/system/uploads/attachment_data/file 1151 /693158/25-year-environment-plan.pdf.
- 1152Díaz Sandra, Pascual Unai, Stenseke Marie, Martín-López Berta, Watson Robert T., Molnár Zsolt, Hill1153Rosemary, Chan Kai M. A., Baste Ivar A., Brauman Kate A., Polasky Stephen, Church Andrew,1154Lonsdale Mark, Larigauderie Anne, Leadley Paul W., van Oudenhoven Alexander P. E., van der1155Plaat Felice, Schröter Matthias, Lavorel Sandra, Aumeeruddy-Thomas Yildiz, Bukvareva Elena,1156Davies Kirsten, Demissew Sebsebe, Erpul Gunay, Failler Pierre, Guerra Carlos A., Hewitt Chad1157L., Keune Hans, Lindley Sarah, and Shirayama Yoshihisa 2018. Assessing nature's contributions1158to people. Science. 359(6373), pp.270–272.
- Diekert, F.K. 2012. The Tragedy of the Commons from a Game-Theoretic Perspective. Sustainability.
 4(8).
- 1161 Dupras, J. and Alam, M. 2014. Urban Sprawl and Ecosystem Services: A Half Century Perspective in the 1162 Montreal Area (Quebec, Canada). *Journal of Environmental Policy and Planning*. **17**.
- 1163 Egoh, B., Drakou, E., Dunbar, M., Maes, J. and Willemen, L. 2012. *Indicators for mapping ecosystem* 1164 *services: a review.*
- Eigenbrod, F., Bell, V.A., Davies, H.N., Heinemeyer, A., Armsworth, P.R. and Gaston, K.J. 2011. The
 impact of projected increases in urbanization on ecosystem services. *Proceedings of the Royal Society B: Biological Sciences.* 278(1722), pp.3201–3208.
- Ekins, P., Simon, S., Deutsch, L., Folke, C. and De Groot, R. 2003. A framework for the practical
 application of the concepts of critical natural capital and strong sustainability. *Identifying Critical Natural Capital.* 44(2), pp.165–185.
- 1171 Ellis, E. 2021. Land Use and Ecological Change: A 12,000-Year History. *Annual Review of Environment* 1172 *and Resources.* **46**, pp.1–33.
- 1173 Ezzine-de-Blas, D., Wunder, S., Ruiz-Pérez, M. and Moreno-Sanchez, R. del P. 2016. Global Patterns in 1174 the Implementation of Payments for Environmental Services. *PLOS ONE*. **11**(3), p.e0149847.
- Funtowicz, S. and Ravetz, J. 2018. Post-normal science *In: Companion to Environmental Studies*.
 Routledge, pp.443–447.
- Glucker, A.N., Driessen, P.P.J., Kolhoff, A. and Runhaar, H.A.C. 2013. Public participation in
 environmental impact assessment: why, who and how? *Environmental Impact Assessment Review.* 43, pp.104–111.

- Gómez-Baggethun, E., de Groot, R., Lomas, P.L. and Montes, C. 2010. The history of ecosystem
 services in economic theory and practice: From early notions to markets and payment schemes.
 Special Section Payments for Environmental Services: Reconciling Theory and Practice. 69(6),
 pp.1209–1218.
- Gray, J., Wienhues, A., Kopnina, H. and Demoss, J.A. 2020. Ecodemocracy : Operationalizing
 ecocentrism through political representation for non-humans. *The Ecological Citizen*. 3(20),
 pp.166–177.
- de Groot, R.S. 1987. Environmental functions as a unifying concept for ecology and economics.
 Environmentalist. 7(2), pp.105–109.
- Hakkarainen, V., Anderson, C.B., Eriksson, M., van Riper, C.J., Horcea-Milcu, A. and Raymond, C.M.
 2020. Grounding IPBES experts' views on the multiple values of nature in epistemology,
 knowledge and collaborative science. *Environmental Science & Policy*. **105**, pp.11–18.
- Hannigan, J. 2006. Social construction of environmental issues and problems *In: Environmental Sociology*. Routledge, pp.62–78.
- 1194 Hardin, G. 1968. The Tragedy of the Commons. *Science*. **162**(3859), pp.1243–1248.
- 1195 Hayek, F. 1944. The Road to Serfdom. UK: Routledge Press.
- Hayes, T. and Murtinho, F. 2018. Communal governance, equity and payment for ecosystem services.
 Land Use Policy. **79**, pp.123–136.
- Hennig, E.I., Schwick, C., Soukup, T., Orlitová, E., Kienast, F. and Jaeger, J.A.G. 2015. Multi-scale
 analysis of urban sprawl in Europe: Towards a European de-sprawling strategy. *Land Use Policy*. **49**, pp.483–498.
- Hercules Project 2016. Hercules. The Landscape approach: Recommendations towards landscape *centred policies* [Online]. [Accessed 15 November 2021]. Available from: https://www.hercules landscapes.eu/tartalom/publications/articles_5.pdf.
- Holifield, R. and Williams, K.C. 2019. Recruiting, integrating, and sustaining stakeholder participation in
 environmental management: A case study from the Great Lakes Areas of Concern. *J Environ Manage*. 230, pp.422–433.
- Holman, I.P., Howden, N.J.K., Bellamy, P., Willby, N., Whelan, M.J. and Rivas-Casado, M. 2010. An
 assessment of the risk to surface water ecosystems of groundwater P in the UK and Ireland. *Science of The Total Environment.* 408(8), pp.1847–1857.
- Howden, N.J.K., Burt, T.P., Worrall, F., Whelan, M.J. and Bieroza, M. 2010. Nitrate concentrations and fluxes in the River Thames over 140 years (1868–2008): are increases irreversible? *Hydrological Processes.* 24(18), pp.2657–2662.
- Hutchison, A. 2014. The Whanganui River as a Legal Person. *Alternative Law Journal*. **39**(3), pp.179–
 182.
- IPBES 2022. Summary for policymakers of the methodological assessment of the diverse values and valuation of nature of the Intergovernmental Science-Policy Platform on Biodiversity and Ecosystem Services (IPBES) [Online]. [Accessed 19 September 2022]. Available from: https://www.unep.org/resources/report/assessment-report-diverse-values-and-valuation-nature.
- James, S.P. 2015. Cultural Ecosystem Services: A Critical Assessment. *Ethics, Policy & Environment*.
 18(3), pp.338–350.

- Jopke, C., Kreyling, J., Maes, J. and Koellner, T. 2015. Interactions among ecosystem services across
 Europe: Bagplots and cumulative correlation coefficients reveal synergies, trade-offs, and regional
 patterns. *Ecological Indicators*. 49, pp.46–52.
- Kedar, A. (Sandy) 2003. On the Legal Geography of Ethnocratic Settler States: Notes Towards a
 Research Agenda *In*: J. Holder and C. Harrison, eds. *Law and Geography* [Online]. Oxford:
 Oxford University Press. Available from:
- 1227 https://oxford.universitypressscholarship.com/10.1093/acprof:oso/9780199260744.001.0001/acpr 1228 of-9780199260744-chapter-20.
- 1229 Kopnina, H. 2012. The Lorax complex: deep ecology, ecocentrism and exclusion. *Journal of Integrative* 1230 *Environmental Sciences*. **9**(4), pp.235–254.
- 1231 Kumar, P. and Martinez-Alier, J. 2011. The Economics of Ecosystem Services and Biodiversity: An 1232 International Assessment. *Economic and Political Weekly*. **46**(24), pp.76–80.
- Laurans, Y., Rankovic, A., Billé, R., Pirard, R. and Mermet, L. 2013. Use of ecosystem services economic
 valuation for decision making: Questioning a literature blindspot. *Journal of Environmental Management.* 119, pp.208–219.
- Lefale, P.F. 2010. Ua 'afa le Aso Stormy weather today: traditional ecological knowledge of weather and climate. The Samoa experience. *Climatic Change*. **100**(2), pp.317–335.
- Leopold, A. 1949. A Sand County Almanac: With other essays on conservation from Round River. New
 York, NY, USA: Random House.
- Liekens, I., Schaafsma, M., De Nocker, L., Broekx, S., Staes, J., Aertsens, J. and Brouwer, R. 2013.
 Developing a value function for nature development and land use policy in Flanders, Belgium.
 Land Use Policy. **30**(1), pp.549–559.
- Lowe, P., Phillipson, J., Proctor, A. and Gkartzios, M. 2019. Expertise in rural development: A conceptual and empirical analysis. *World Development*. **116**, pp.28–37.
- Macken-Walsh, Á. 2019. Multi-actor co-design of extension interventions: paradoxes arising in three
 cases in the Republic of Ireland. *The Journal of Agricultural Education and Extension*. 25(3),
 pp.245–265.
- 1248 MacLeod, G. and Jones, M. 2018. Explaining 'Brexit capital': uneven development and the austerity state. 1249 Space and Polity. **22**(2), pp.111–136.
- Madrigal-Martínez, S. and Miralles i García, J.L. 2020. Assessment Method and Scale of Observation
 Influence Ecosystem Service Bundles. *Land.* 9(10).
- 1252 Martinez-Alier, J., Munda, G. and O'Neill, J. 1998. Weak comparability of values as a foundation for 1253 ecological economics. *Ecological Economics*. **26**(3), pp.277–286.
- Matthews, K.B., Buchan, K., Miller, D.G. and Towers, W. 2013. Reforming the CAP With area-based payments, who wins and who loses? *Themed Issue 1-Guest Editor Romy GreinerThemed Issue* 2- *Guest Editor Davide Viaggi*. **31**, pp.209–222.
- Mayfield, H.J., Bird, J., Cox, M., Dutson, G., Eyre, T., Raiter, K., Ringma, J. and Maron, M. 2022.
 Guidelines for selecting an appropriate currency in biodiversity offset transactions. *Journal of Environmental Management.* 322, p.116060.
- 1260 McCauley, D.J. 2006. Selling out on nature. *Nature*. **443**(7107), pp.27–28.
- Mees, H., Crabbé, A., Alexander, M., Kaufmann, M., Bruzzone, S., Lévy, L. and Lewandowski, J. 2016.
 Coproducing flood risk management through citizen involvement: insights from cross-country comparison in Europe. *Ecology and Society.* 21(3).

- Millennium Ecosystem Assessment 2005. *Ecosystems and human well-being: synthesis*. Washington,
 DC: Island Press.
- Molnár, Z. and Berkes, F. 2018. Role of traditional ecological knowledge in linking cultural and natural capital in cultural landscapes. *In*: M. L. Paracchini, C. Blasi and P. C. Zingari, eds. *Reconnecting natural and cultural capital. Contributions from science and policy*. Joint Research Centre (European Commision), pp.183–195.
- Naess, A. 1973. The shallow and the deep, long-range ecology movement. A summary. *Inquiry*. 16(1–4),
 pp.95–100.
- Natural Capital Coalition 2016. Natural Capital Protocol [Online]. [Accessed 10 May 2021]. Available from: https://capitalscoalition.org/capitals-approach/natural-capital-protocol/.
- Natural England 2021. *The Biodiversity Metric 3.1 (JP039)* [Online]. Available from:
 http://publications.naturalengland.org.uk/publication/6049804846366720.
- Needham, K., de Vries, F.P., Armsworth, P.R. and Hanley, N. 2019. Designing markets for biodiversity
 offsets: Lessons from tradable pollution permits. *Journal of Applied Ecology*. 56(6), pp.1429–
 1435.
- Ochoa-Hueso, R., Delgado-Baquerizo, M., Risch, A.C., Schrama, M., Morriën, E., Barmentlo, S.H.,
 Geisen, S., Hannula, S.E., Resch, M.C., Snoek, B.L. and van der Putten, W.H. 2021. Ecosystem
 coupling: A unifying framework to understand the functioning and recovery of ecosystems. *One Earth.* 4(7), pp.951–966.
- O'Faircheallaigh, C. 2010. Public participation and environmental impact assessment: Purposes,
 implications, and lessons for public policy making. *Environmental Impact Assessment Review*.
 30(1), pp.19–27.
- Ostrom, E. 1990. Governing the Commons: The Evolution of Institutions for Collective Action [Online].
 Cambridge: Cambridge University Press. Available from:
 https://www.cambridge.org/core/books/governing-the commons/7AB7AE11BADA84409C34815CC288CD79.
- Owens, S. 2000. 'Engaging the Public': Information and Deliberation in Environmental Policy.
 Environment and Planning A: Economy and Space. **32**(7), pp.1141–1148.
- Pahl-Wostl, C. and Hare, M. 2004. Processes of social learning in integrated resources management.
 Journal of Community & Applied Social Psychology. 14(3), pp.193–206.
- 1294 Pascual, U., Balvanera, P., Díaz, S., Pataki, G., Roth, E., Stenseke, M., Watson, R.T., Basak Dessane, E., Islar, M., Kelemen, E., Maris, V., Quaas, M., Subramanian, S.M., Wittmer, H., Adlan, A., Ahn, 1295 1296 S., Al-Hafedh, Y.S., Amankwah, E., Asah, S.T., Berry, P., Bilgin, A., Breslow, S.J., Bullock, C., 1297 Cáceres, D., Daly-Hassen, H., Figueroa, E., Golden, C.D., Gómez-Baggethun, E., González-Jiménez, D., Houdet, J., Keune, H., Kumar, R., Ma, K., May, P.H., Mead, A., O'Farrell, P., Pandit, 1298 R., Pengue, W., Pichis-Madruga, R., Popa, F., Preston, S., Pacheco-Balanza, D., Saarikoski, H., 1299 1300 Strassburg, B.B., van den Belt, M., Verma, M., Wickson, F. and Yagi, N. 2017. Valuing nature's 1301 contributions to people: the IPBES approach. Open issue, part II. 26-27, pp.7-16.
- Pascual, U., Palomo, I., Adams, W.M., Chan, K.M.A., Daw, T.M., Garmendia, E., Gómez-Baggethun, E.,
 de Groot, R.S., Mace, G.M., Martín-López, B. and Phelps, J. 2017. Off-stage ecosystem service
 burdens: A blind spot for global sustainability. *Environmental Research Letters*. 12(7), p.075001.
- Pierotti, R. and Wildcat, D. 2000. Traditional Ecological Knowledge: The Third Alternative (commentary).
 Ecological Applications. **10**(5), pp.1333–1340.
- Piketty, T. 2011. On the Long-Run Evolution of Inheritance: France 1820–2050 *. *The Quarterly Journal of Economics*. **126**(3), pp.1071–1131.

- Plieninger, T., Dijks, S., Oteros-Rozas, E. and Bieling, C. 2013. Assessing, mapping, and quantifying
 cultural ecosystem services at community level. *Land Use Policy*. 33, pp.118–129.
- Polasky, S., Kling, C.L., Levin, S.A., Carpenter, S.R., Daily, G.C., Ehrlich, P.R., Heal, G.M. and
 Lubchenco, J. 2019. Role of economics in analyzing the environment and sustainable
 development. *Proceedings of the National Academy of Sciences*. **116**(12), p.5233.
- Raudsepp-Hearne, C. and Peterson, G.D. 2016. Scale and ecosystem services: how do observation,
 management, and analysis shift with scale—lessons from Québec. *Ecology and Society.* 21(3).
- Rockström, J., Steffen, W., Noone, K., Persson, Å., Chapin, F.S., Lambin, E.F., Lenton, T.M., Scheffer,
 M., Folke, C., Schellnhuber, H.J., Nykvist, B., de Wit, C.A., Hughes, T., van der Leeuw, S.,
 Rodhe, H., Sörlin, S., Snyder, P.K., Costanza, R., Svedin, U., Falkenmark, M., Karlberg, L.,
 Corell, R.W., Fabry, V.J., Hansen, J., Walker, B., Liverman, D., Richardson, K., Crutzen, P. and
 Foley, J.A. 2009. A safe operating space for humanity. *Nature*. 461(7263), pp.472–475.
- Ruggiero, P.G.C., Metzger, J.P., Reverberi Tambosi, L. and Nichols, E. 2019. Payment for ecosystem
 services programs in the Brazilian Atlantic Forest: Effective but not enough. *Land Use Policy*. 82, pp.283–291.
- Sachs Olsen, C. 2022. Co-Creation Beyond Humans: The Arts of Multispecies Placemaking. Urban
 Planning; Vol 7, No 3 (2022): Co-Creation and the City: Arts-Based Methods and Participatory
 Approaches in Urban PlanningDO 10.17645/up.v7i3.5288.
- Sandifer, P.A., Sutton-Grier, A.E. and Ward, B.P. 2015. Exploring connections among nature, biodiversity,
 ecosystem services, and human health and well-being: Opportunities to enhance health and
 biodiversity conservation. *Ecosystem Services*. 12, pp.1–15.
- Sangha, K.K., Russell-Smith, J. and Costanza, R. 2019. Mainstreaming indigenous and local communities' connections with nature for policy decision-making. *Global Ecology and Conservation.* 19, p.e00668.
- Sax, J.L. 1993. Property Rights and the Economy of Nature: Understanding Lucas v. South Carolina
 Coastal Council. *Stanford Law Review*. **45**(5), pp.1433–1455.
- 1335 Sax, J.L. 1971. Takings, Private Property and Public Rights. *The Yale Law Journal*. **81**(2), pp.149–186.
- Sayer, J., Sunderland, T., Ghazoul, J., Pfund, J.-L., Sheil, D., Meijaard, E., Venter, M., Boedhihartono,
 A.K., Day, M., Garcia, C., van Oosten, C. and Buck, L.E. 2013. Ten principles for a landscape
 approach to reconciling agriculture, conservation, and other competing land uses. *Proceedings of the National Academy of Sciences.* **110**(21), p.8349.
- Sayer, J.A., Margules, C., Boedhihartono, A.K., Sunderland, T., Langston, J.D., Reed, J., Riggs, R., Buck,
 L.E., Campbell, B.M., Kusters, K., Elliott, C., Minang, P.A., Dale, A., Purnomo, H., Stevenson,
 J.R., Gunarso, P. and Purnomo, A. 2017. Measuring the effectiveness of landscape approaches
 to conservation and development. *Sustainability Science*. 12(3), pp.465–476.
- Schanze, J. 2006. Flood Risk Management A basic framework *In*: J. Schanze, E. Zeman and J.
 Marsalek, eds. *Flood Risk Management: Hazards, Vulnerability and Mitigation Measures*.
 Dordrecht: Springer Netherlands, pp.1–20.
- Shaw, B.J., van Vliet, J. and Verburg, P.H. 2020. The peri-urbanization of Europe: A systematic review of
 a multifaceted process. *Landscape and Urban Planning*. **196**, p.103733.
- Sikor, T. and Lund, C. 2009. Access and Property: A Question of Power and Authority. *Development and Change*. 40(1), pp.1–22.
- Soulsby, C., Dick, J., Scheliga, B. and Tetzlaff, D. 2017. Taming the flood—How far can we go with trees?
 Hydrological Processes. **31**(17), pp.3122–3126.

- Stoate, C., Boatman, N.D., Borralho, R.J., Carvalho, C.R., Snoo, G.R. de and Eden, P. 2001. Ecological
 impacts of arable intensification in Europe. *Journal of Environmental Management*. 63(4), pp.337–365.
- Sun, W., Li, D., Wang, X., Li, R., Li, K. and Xie, Y. 2019. Exploring the scale effects, trade-offs and driving forces of the mismatch of ecosystem services. *Ecological Indicators*. **103**, pp.617–629.
- 1358 Thompson, S.C.G. and Barton, M.A. 1994. Ecocentric and anthropocentric attitudes toward the 1359 environment. *Journal of Environmental Psychology*. **14**(2), pp.149–157.
- Uittenbroek, C.J., Mees, H.L.P., Hegger, D.L.T. and Driessen, P.P.J. 2019. The design of public
 participation: who participates, when and how? Insights in climate adaptation planning from the
 Netherlands. *Journal of Environmental Planning and Management*. 62(14), pp.2529–2547.
- 1363 UK National Ecosystem Assessment 2011. *The UK National Ecosystem Assessment: Synthesis of the* 1364 *Key Findings.* [Online]. Cambridge: UNEP-WCMC. [Accessed 9 June 2021]. Available from:
 1365 http://uknea.unep-wcmc.org/Resources/tabid/82/Default.aspx.
- 1366 Victor, P.A. 2020. Cents and nonsense: A critical appraisal of the monetary valuation of nature.
 1367 *Ecosystem Services*. 42, p.101076.
- van Vliet, J. 2019. Direct and indirect loss of natural area from urban expansion. *Nature Sustainability*.
 2(8), pp.755–763.
- Washington, H., Taylor, B., Kopnina, H., Cryer, P. and Piccolo, J.J. 2017. Why ecocentrism is the key pathway to sustainability. *The Ecological Citizen*. 1, pp.35–41.
- Wegner, G.I. and Pascual, U. 2011. Cost-benefit analysis in the context of ecosystem services for human
 well-being: A multidisciplinary critique. *Global Environmental Change-human and Policy Dimensions*. 21, pp.492–504.
- 1375 Welsh Government 2018. Essentials Guide: Sustainable Management of Natural Resources and our Well-1376 being.
- 1377 Welsh Government 2015. Well-being of Future Generations (Wales) Act 2015 [Online]. [Accessed 23 July
 1378 2021]. Available from: https://www.futuregenerations.wales/wp-content/uploads/2017/01/WFGAct 1379 English.pdf.
- 1380 Whitmore, A.P., Bradbury, N.J. and Johnson, P.A. 1992. Potential contribution of ploughed grassland to 1381 nitrate leaching. *Agriculture, Ecosystems & Environment.* **39**(3), pp.221–233.
- 1382 Wolch, J. 2017. Zoöpolis *In: Environment*. Routledge, pp.275–301.
- Wong, C.P., Jiang, B., Kinzig, A.P., Lee, K.N. and Ouyang, Z. 2015. Linking ecosystem characteristics to
 final ecosystem services for public policy. *Ecology Letters*. 18(1), pp.108–118.
- Zinsstag, J., Schelling, E., Waltner-Toews, D. and Tanner, M. 2011. From "one medicine" to "one health"
 and systemic approaches to health and well-being. *Preventive Veterinary Medicine*. **101**(3),
 pp.148–156.