#### **ACCEPTED MANUSCRIPT • OPEN ACCESS**

# The Guiana Shield rainforests – overlooked guardians of South American climate

To cite this article before publication: Isabella Bovolo et al 2018 Environ. Res. Lett. in press https://doi.org/10.1088/1748-9326/aacf60

## Manuscript version: Accepted Manuscript

Accepted Manuscript is "the version of the article accepted for publication including all changes made as a result of the peer review process, and which may also include the addition to the article by IOP Publishing of a header, an article ID, a cover sheet and/or an 'Accepted Manuscript' watermark, but excluding any other editing, typesetting or other changes made by IOP Publishing and/or its licensors"

This Accepted Manuscript is © 2018 The Author(s). Published by IOP Publishing Ltd.

As the Version of Record of this article is going to be / has been published on a gold open access basis under a CC BY 3.0 licence, this Accepted Manuscript is available for reuse under a CC BY 3.0 licence immediately.

Everyone is permitted to use all or part of the original content in this article, provided that they adhere to all the terms of the licence <a href="https://creativecommons.org/licences/by/3.0">https://creativecommons.org/licences/by/3.0</a>

Although reasonable endeavours have been taken to obtain all necessary permissions from third parties to include their copyrighted content within this article, their full citation and copyright line may not be present in this Accepted Manuscript version. Before using any content from this article, please refer to the Version of Record on IOPscience once published for full citation and copyright details, as permissions may be required. All third party content is fully copyright protected and is not published on a gold open access basis under a CC BY licence, unless that is specifically stated in the figure caption in the Version of Record.

View the article online for updates and enhancements.

## **ERL**

## The Guiana Shield rainforests – overlooked guardians of South American climate.

**C. Isabella Bovolo (Isabella.bovolo@durham.ac.uk) <sup>a,b</sup>	+44 (0) 191 334 1801
Thomas Wagner (t.wagner@hw.ac.uk) <sup>c</sup>	+44 (0) 131 451 3300
Geoff Parkin (Geoff.parkin@ncl.ac.uk) <sup>d</sup>	+44 (0) 191 208 6146
David Hein-Griggs (d.hein-griggs@exeter.ac.uk) <sup>e</sup>	+44 (0) 779 561 6971
Ryan Pereira (r.pereira@hw.ac.uk) <sup>c</sup>	+44 (0) 131 451 3537
Richard Jones (richard.jones@metoffice.gov.uk) f, g	+44 (0) 186 528 5714

<sup>\*\*</sup> Corresponding author

## **Keywords:**

atmospheric rivers, Guyana, Amazon, La Plata Basin, moisture transfer, tropical forests

<sup>&</sup>lt;sup>a</sup> Department of Geography, Durham University, South Road, Durham. DH1 3LE, UK

<sup>&</sup>lt;sup>b</sup> Iwokrama International Centre for Rainforest Conservation & Development, Guyana

<sup>&</sup>lt;sup>c</sup> The Lyell Centre, Heriot-Watt University, Research Avenue South, Edinburgh, EH14 4AP, UK

<sup>&</sup>lt;sup>d</sup> School of Engineering, Newcastle University, Newcastle upon Tyne, NE1 7RU, UK

<sup>&</sup>lt;sup>e</sup> Department of Geography, College of Life and Environmental Sciences, University of Exeter, Exeter EX4 4PS, UK

f Met Office Hadley Centre, Exeter, EX1 3PB, UK

<sup>&</sup>lt;sup>9</sup> School of Geography and the Environment, University of Oxford

## **Abstract**

Tropical forests are global climate regulators through their interaction with hydrological and biogeochemical cycles. Despite extensive research on deforestation in South America and its global impact, the role of the largely intact Guiana Shield forests, north of the Amazon, has not yet been considered as part of this climate system. We use a regional climate model with a realistic deforestation scenario to test the impact of deforestation in the Guiana Shield on climate throughout South America. We show that replacing ~28% of the current Guiana Shield rainforest with savannah leads to multi-scale impacts across South America, through vegetationland-atmosphere interactions that disrupt the initial phase of two major 'atmospheric' rivers': the Caribbean Low-Level Jet and the South American Low Level Jet (SALLJ). Our climate simulations suggest that following deforestation, locally, precipitation and runoff would more than double in lowland forests, whilst mean annual temperatures would increase by up to 2.2°C in savan nahs. Regionally, significant wetting is simulated in northern South America (Apr-Sep) and the western Amazon (Oct-Mar), while temperatures increase up to 2°C in central and eastern Amazon, causing more dry months in up to 64% of the Amazon basin. Reduction of moisture transfer by the SALLJ of 2.2% of total annual flow causes noticeable and highly diverse spatial changes in simulated monthly rainfall in La Plata Basin (LPB). These results highlight the potential consequences of land cover change in a sensitive hotspot with hydro-climatic impacts 1000km west and 4000km south. Such multi-scale perturbations can severely impact biodiversity and ecosystem services across South America, including agriculture in LPB. Recognition of the far field effects of localised deforestation in key areas is urgently needed to improve development plans for a sustainable future.

## **Significance Statement**

The Guiana Shield, at the northern boundary of Amazonia, is located at the start of two atmospheric rivers which carry moisture across South America. We show that deforesting less than a third of the Guiana Shield, in areas currently under threat from mining, logging and agricultural activities, could result in significant changes in the water cycle across the continent. This includes large variations in temperature and precipitation affecting areas 4000 km away, impacting ecosystems and economies, with consequences for society. The study demonstrates how land-use change, even if small in spatial scale, but occurring in particularly sensitive hot-spots, can alter the flow of atmospheric rivers, with large consequences. This pancontinental cascade must be considered when designing trans-national management plans for a sustainable future.

## Introduction

Understanding the role of water in the Earth system, especially within the humid tropics, is one of the major scientific challenges today. The humid tropics cover approximately 40% of the Earth's surface, and hydrological processes here have much greater energy inputs and faster rates of change than in any other climate zone (Wohl et al 2012). The tropics critically regulate many Earth system processes by exerting a huge and rapid influence on the water cycle, planetary energetics and global atmospheric composition (Bonan et al 2008), thereby impacting climate and hydrological response regionally and globally (Lawrence & Vandecar 2015), Devaraju et al 2015). Given their global significance and sensitivity to climate change, tropical forests have been identified as a key biome for comprehensive study (Chambers et al 2012).

In South America, international research on the regional and global impacts of deforestation have largely focussed on the Amazon River basin (Malhi et al 2008, Lorenz & Pitman 2014, Spracklen & Garcia-Carreras 2015, Lawrence & Vandecar 2015, Devaraju et al 2015), it's 'arc of deforestation' (Silva et al 2015) or areas further south Salazar et al 2015), with the Guiana Shield to the north not explicitly considered for its role as part of the climatic system. The Guiana Shield covers parts of northern Brazil, southern Venezuela, eastern Colombia and all of the Guianas (Guyana, Suriname and French Guiana) and incorporates ~1,342,000 km² of continuous, intact tropical forest (Hammond 2005), approximately 26% of Amazonia (based on RAISG 2012). As large-scale deforestation continues in the southern Amazon basin (e.g.RAISG 2012), the Guiana Shield forests may increasingly represent a greater share of the remaining closed forest cover of Amazonia (Hammond 2005).

The Guiana Shield is strategically positioned to the northeast of South America (Supplementary Fig. 1), at the point where the easterly trade winds begin to bring vast amounts of moisture from the equatorial Atlantic Ocean into the centre of the continent, thereby directly influencing precipitation in the Amazon basin and areas as far south as La Plata Basin (LPB). Moisture is transferred across the continent largely through two major 'atmospheric rivers': the Caribbean Low-Level Jet (CLLJ) (Poveda et al 2006, 2014) to the north (Fig. 1a), and the atmospheric river taking moisture-rich air from the equatorial Atlantic Ocean, over the Guiana Shield into Amazonia and then south to LPB via the South American Low Level Jet (SALLJ) (Marengo et al 2004, 2012) (Fig 1b). This moisture contributes to continental precipitation which is sustained by evapotranspiration from rainforests via moisture recycling (van der Ent et al 2010). Densely vegetated areas such as rainforests (as opposed to savannahs) contribute substantially to rainfall generation downwind (Spracklen et al 2012) emphasising the role of wind patterns in redistributing moisture across the land surface.

Major wind patterns in South America are controlled by seasonal shifts in the Inter-Tropical Convergence Zone (ITCZ). In the austral winter (Apr-Sep), the ITCZ is north, and the trade winds advance west over the northern tip of South America, feeding into the CLLJ (Poveda et al 2006, 2014). Over the continent, these winds carry moisture into eastern Colombia and back around the Guiana Shield highlands, supporting high rainfall in the Venezuelan Amazonas (Fig. 1a, Supplementary Fig. 1). Conversely, in the austral summer (Oct-Mar), the ITCZ is south, and the trade winds carry moist air over the Guiana Shield and into Amazonia

before being diverted southeast by the Andes. Near Bolivia, this atmospheric river narrows into the SALLJ (Marengo et al 2004, 2012), before moisture is distributed over the LPB where meso-scale convective activity leads to rainfall generation (Salio et al 2007), essential for sustaining agricultural activities (Marengo et al 2004, 2012) in one of the largest food producing areas of the world (Salio et al 2007) and for generating ~70% of the GDP of the LPB area (Mechoso et al 2001) (Fig. 1b). In fact, LPB has been shown to rely on moisture from Amazonia for 70% of its water resources (van der Ent 2010) with the initial source region originating in the Guiana Shield (Duran-Quesada et al 2012). Although the Guiana Shield has been recognised as a potential moisture source (van der Ent 2010), its role in regulating this moisture flow across the continent has not yet been considered.

It has been shown that in the tropics, forests have high rates of evapotranspiration and the surface warming arising from their low albedo is offset by strong evaporative cooling, thereby resulting in an overall cooling of the surface air temperature (Bonan et al 2008). High levels of water vapour can support the formation of clouds which contribute to additional cooling by reflecting away sunlight, whilst the forests' uneven canopy (and thus high surface roughness), can also help increase upwelling of air thereby maintaining high precipitation levels (Jackson et al 2008) through moisture recycling. It is therefore conceivable that deforestation in the Guiana Shield, positioned at the start of two atmospheric rivers, could cause disproportionately large impacts downwind by lowering evapotranspiration, increasing surface air temperature, decreasing precipitation, and hence lowering the recycling ratio, eventually leading to drying in the La Plata Basin. Recent modelling studies also conclude that the impacts of deforestation are strongly dependent on the geographical location of the deforestation (Devaraju et al 2015, Jackson et al 2008), with both the orientation and size of deforested patches influencing regional climate (Lawrence & Vandecar 2015). Furthermore, impacts would compound those resulting from deforestation in the southern Amazon (Lawrence & Vandecar 2015, Silva et al 2015, Salazar et al 2015): for example, deforestation-induced disturbances to the continental-scale moisture pathways could be strong enough to influence the zonal variability of the ITCZ (Wang & Fu 2007, Badger & Dirmeyer 2015, Devaraju et al 2015) and thus precipitation patterns in North America (Avissar & Werth 2005, Medvigy et al 2013), Africa (Mounier et al 2007, Nguyen & Duvel 2008, McKonnen et al 2008) and Western Europe (Gedney & Valdes 2000) via large-scale tele-connections (Lawrence & Vandecar 2015).

Here we test whether a realistic scenario of deforestation in the Guiana Shield can result in local, regional and continental scale climatic impacts in South America. We used the PRECIS (Jones et al 2004) Regional Climate Model (RCM) driven by ERA-Interim reanalysis (Dee et al 2011) run at 0.44° (~50km) resolution ov er South America (see Methods section for further details). We ran a control simulation from December 1979 to November 2010, disregarding the first year as the spin-up period. We also ran a deforestation scenario for the same 30 year historical period to assess the resultant climate impacts. The deforestation was simulated in the model by changing key biogeophysical properties of vegetation in the model, including surface albedo, roughness and hydraulic properties of the roots and vegetated canopy, important for regional impacts (Devaraju et al 2015, Jackson et al 2008). For the scenario we increased the proportion of savannah in the Guiana Shield at the expense of rainforest from the current 14% to 42% based on existing or proposed mining concession locations (RAISG 2012) (Fig. 2a, Supplementary Fig. 2). We then compared the

land-cover scenario against the control (no change) to understand the local, regional and continental scale impacts of deforestation.

#### Results and Discussion

## Local scale impact

Our model simulations show that locally, following deforestation, average monthly rainfall increases in lowland, downwind forests in the Guiana Shield, particularly over the Venezuelan Amazonas and the Brazilian Trombetas Catchment (+717 mm/year (23%) and +374 mm/year (19%), respectively) (Fig. 2, Supplementary Figs. 1, 20). This is accompanied by large increases in runoff (+800 mm/year (49%) and +668 mm/year (103%), respectively). Additional increases in rainfall and runoff occur over the Rio Negro, connecting both areas. Monthly scale impacts are much more pronounced, with significant wetting occurring in the Venezuelan Amazonas and surrounding area between Apr-Nov. Strikingly, the Trombetas catchment, despite experiencing overall wetting at the annual scale (with significant wetting occurring between Mar-Jul), becomes drier during Sep-Oct (although not with a significant change), showing an intensification of the rainfall cycle (Supplementary Figs. 5, 6, 20). Significant increases in downwind rainfall are particularly pronounced across savannah to forest transitions where there is a relatively sharp decrease in moisture transport due to a reduction in low-level wind velocities caused by the relative increase in surface roughness. Conversely, (insignificant) drying occurs along the Guiana coastlines upwind of the deforested areas, related to decreases in surface roughness and turbulence causing increases in wind-speeds, consistent with previous modelling (Saad et al 2010, Nogherotto et al 2013) (see Supplementary Fig 3). Over newly deforested areas, annual average temperatures increase (up to 2.2°C) (Fig. 2) due to a rise in monthly mean maximum temperatures (Supplementary Fig. 20), whilst evapotranspiration decreases (up to 142 mm/month) (Fig. 2, Supplementary Figs. 3, 20). Changes in mean monthly temperatures, evapotranspiration and runoff are significant across most of the Guiana Shield (Supplementary Fig. 11, 15, 19). Deforestation generally has competing effects on surface air temperature: reductions in evapotranspiration and surface roughness (hence turbulent exchange) can lead to increases in temperature, whilst increases in surface albedo can reduce net solar radiation amount thereby decreasing temperatures (See Zhang et al 2013). The resultant temperature change is dependent on the balances of these processes (Jackson et al 2008) along with the effect of any changes in atmospheric humidity and cloudiness on long-wave radiation forcing. In the tropics, most large-scale deforestation simulations tend to result in increased temperatures (see Zhang et al 2013) consistent with this work.

## Regional Scale Impact

Deforestation in the Guiana Shield also results in large regional impacts in our simulations. During Apr-Sep, when the ITCZ is north and trade winds contribute to the CLLJ, most impacts are restricted to areas north of the equator. Significant wetting extends west from the Guiana Shield into western Colombia in April-September (Fig. 3, Supplementary Fig. 4-7, 20), resulting from enhancement of the moisture convergence in this region downwind of the Guiana Shield (Fig. 1a, Supplementary Fig. 23). Towards the end of this period, as the ITCZ begins to move south (Jul-Sep), significant drying occurs south of the Guiana Shield in the

central to western Amazon due to reduced moisture convergence (Supplementary Fig. 23). Consequently significant monthly mean temperatures increase up to  $2^{\circ}$ C (Supplementary Figs. 8-11, 20) and evapotranspiration decreases (up to 40 mm/month) (Supplementary Figs. 12-15, 20). This area also experiences increased numbers of dry months (<100 mm/month (Sombroek 2001)), particularly in July when up to 64% of the Amazon basin is impacted to some degree. A maximum of 10 July months out of the 30 years simulated become dry, indicating an extension of the dry season (Fig. 3, Supplementary Figs. 21-22).

From Oct to Mar, when the ITCZ is south, regional impacts occur south of the equator with wetting (>218 mm/year, 7%) and increased runoff (>217 mm/year, 14%) in the core (western Brazil) region of the Amazon basin, particularly in January (Fig. 3, Supplementary Figs. 4-7, 16-20). This region has been referred to as an aerial lake (Arraut et al 2012). Weak atmospheric flow tends to allow for further accumulation of moisture (leading to increased wetting) in the area, but when the flow strengthens again, an above-normal release of moisture from the basin occurs via the SALLJ area to LPB (Martinez & Dominquez 2014). In our simulations, following deforestation in the Guiana Shield, meridional moisture transfer through the SALLJ is reduced by 0.35 GT/day (equivalent to 2.5%) at 18°S (with control flows of -14.10 GT/day between -64°W to -54°W) (Fig. 4) resulting in complex patchy wetting and drying patterns in the LPB region (Supplementary Fig. 5, Nov-Mar).

There is naturally a large variability in the direction of flow from the SALLJ to subtropical areas, where moisture is dispersed in a wide 'atmospheric delta' covering large parts of southern South America: southward anomalies of flow are associated with increased rainfall in South-Eastern South America (SESA) in LPB, whilst eastern anomalies (linked with an eastward shifted SALLJ) contribute to increased rainfall in the South American Convergence Zone (SACZ) slightly north of LPB (Silva & Berbery 2006, Boers et al 2015) (Fig. 5). A rainfall dipole behaviour between these two areas has previously been linked with the South American Monsoon System (Nogues-Paegle & Mo 1997, Boers et al 2014). Our simulations show that the patchy wetting and drying over LPB following Guiana Shield deforestation is not significant at the monthly-mean timescale. This is because rainfall is more sensitive to sub-monthly variations in the atmospheric flow, leading to changes in the timing and location of rainfall events. Over the 30 year time-series, in our deforestations scenario, however (Fig. 5), rainfall in both SACZ and SESA experiences large fluctuations in rainfall (extreme wetting or drying) at the individual monthly level with 5% of individual months having 20-99% change in rainfall. Most changes over 25% occur between Oct-Mar for both areas (corresponding with the southerly moisture flow from the Guiana Shield, and the SACZ wet season) and mostly occur at least once every year, with several months experiencing precipitation changes of >40%. These fluctuations impact the number of dry months in LPB (especially in Jan, Fig. 3) implying local lengthening or shortening of the dry-season.

Consequences of Guiana Shield deforestation across South America

Deforesting the Guiana Shield therefore has the potential to cause multiple consequences at the local and regional scales. Locally, in the Guiana Shield more intense and longer wetseasons inland with prolonged and intense flooding in the Rupununi/Rio Branco savannah/wetlands region would severely impact remote (indigenous) communities for example by damaging subsistence crop production (such as cassava), reducing fish-catch and restricting road-travel and access to alternative supplies. It would also reduce water

quality and promote water-borne diseases such as mosquito-related malaria, dengue fever, zika and chikungunya (eg International Federation of Red Cross and Red Crescent Societies, 2008). Flooding would also impact the productivity of the extractive industries (gold mining, forestry) and negatively impact larger scale agriculture which is currently being promoted in the savannah. Further south, high discharges in the Rio Negro may enhance flood risks in Manaus (Espinoza et al 2014). In the east, along the coastal regions of the Guiana Shield where the majority of the population live, any drying and warming is likely to cause pressures on water-management during the dry season, directly impacting agriculture (particularly rice and sugar crops) on which local economies rely. Further afield in the west and southwest, wetting in Colombia during Apr-Sep may cause flooding, negatively affect economic activities (including coffee, fruit, cocoa and banana growing) and enhance the risks of landslides, whilst wetting and/or drying in the Amazon forest may lead to changes in the dry-season length, forcing shifts in tree composition and forest ecosystem stability noticeable in our lifetime (Sombroek 2001, ter Steege et al 2006, Feeley et al 2012). Changes in the rainfall pattern may also affect the structure and composition of the forests via edge-effects (Cumming et al 2012) and increased frequency of storms and downbursts that are a major mechanism of tree mortality in mature forests (Nelson et al 1994, Chambers et al 2013, Marra et al 2014, Negron-Juarez et al 2018). In the distant south of the LPB, enhanced extreme weather events (droughts and floods) would likely impact agriculture and therefore the economy of several countries.

Our study establishes that deforestation in the currently intact Guiana Shield, at a critical geographic location near the start of two atmospheric rivers, is likely to have significant remote impacts downstream. Stronger international efforts are therefore urgently needed to better understand and sustainably manage the Guiana Shield and other tropical forests in South America making use of mechanisms to value and finance such natural capital (Ebeling & Yasue 2008, van Noordwijk et al 2014, Pfaff et al 2015). Further research is needed to explore the impact of varying the orientation and size of deforestation (Lawrence & Vandecar 2015) as well as the effect of incorporating biogeochemical feedbacks. Use of ensembles of experiments and models would help assess both scenario and model uncertainty. This study focusses on South America, however, the generic processes and feedbacks identified may well also apply to other tropical and non-tropical systems, shifting the focus to climate sensitive local hotspots as key components of multi-scale climate and environmental change.

How likely is deforestation in the Guiana Shield and replacement by savannah?

The land-cover change scenario used in this study is based on expansion of the Rupununi-Rio Branco savannah (Supplementary Fig 1) and deforestation of existing or planned mining blocks (Supplementary Fig 2, see also Dezecache et al 2017) and assumes total forest removal and replacement by savannah.

This deforestation scenario is not extreme when compared to areas that have been deforested along the southern margin of Amazonia, recognising that overall it is estimated that ~20% of the Amazon rainforest has been replaced with pasture and other landcovers (see Davidson et al 2012). Although deforestation rates in the Guiana Shield forests have previously been low due to their inaccessibility, rates are now increasing in contrast to a general slowing of deforestation rates in Brazil (Nepstad et al 2009, Lapola et al 2014). In

fact, the tropical forests of the Guiana Shield are currently the most affected by gold-mining in South America, with gold-mining accounting for 41% of total forest loss in the region (Alvarez-Berrioss & Mitchell Aide 2015; Dezecache et al 2017). Increasing deforestation in the Guiana Shield is not only due to growing pressures from open-cast mining for gold, diamonds, iron and bauxite (Hammond et al 2007, Clifford 2011, Dezecache et al 2017), but also to selective timber logging (Veríssimo et al 2008, Ahmed & Ewers 2012), encroaching agricultural activities (Armenteras et al 2009), and new roads and infrastructure developments (Armenteras et al 2013). New pressures may also include oil and gas-related deforestation if onshore oil is discovered, following the discovery of Guyana's major offshore oil-reserves.

Forest and savannah biomes dominate the tropics, but factors controlling their natural (ie non-perturbed) distribution, especially at the regional to local scale, remain poorly understood (Oliveras & Malhi 2016), with some savannah areas shifting towards forest (Rutishauser et al 2015; Poorter et al 2016), and some forest areas tending towards savannisation (Silva et al 2010, Veldman & Putz 2011, Anadón et al 2014), depending on regional and local variations. Water availability is a key factor in determining the location of savannah, but evolutionary history, carbon dioxide concentrations, fire dynamics, herbivore pressure and soil properties also play important roles (Oliveras & Malhi, 2016). At the northern boundary of the Amazonian forest, the Rupununi-Rio Branco savannah, running through northern Brazil to southern Guyana, marks an area where natural or anthropogenic activities could easily lead to expansion of the savannah boundaries. The forest-savannah boundary here is abrupt, and marks a general change in rainfall regime from a two wet season maritime climate over the coastal forests, to a continental climate with one wet season over the savannahs (Bovolo et al 2012). In mesic environments such as these, it has been postulated that savannah or 'treeless states' may represent stable alternatives to tropical forests (Hirota et al 2011, Staver et al 2011) and that the presence and maintenance of one state or the other may be related to disturbances such as fire, and tree shade-fire suppression feedbacks (Hoffmann et al 2012). However, human-created disturbances from pressures such as open-cast mining and logging as well climate-related changes such as altered rainfall regimes, length of dry season, increasing temperatures and rising CO<sub>2</sub> levels, may act to push the system towards one particular state (Oliveras & Malhi, 2016). For example, deforestation due to fire or felling could cause the spread of savannah into the forest (Tredennick & Hanan 2014, Staal et al 2016). Within the Guiana Shield, forests may also be particularly vulnerable to savannisation as the region already has poorer soils in comparison to the rest of the Amazon (ter Steege et al 2012) and disturbed 'open' areas are known to be prone to soil erosion (Labriere et al 2015). Also the Guiana Shield forest is characterised by high density trees with larger seeds (ter Steege et al 2006) which are relatively slow growing (Mahli et al 2006) and require a shady understory to thrive, unlike in other Amazon areas where small seeds tend to grow quickly in large gaps (van Ulft 2008) therefore large open areas caused by deforestation may hamper primary forest regeneration. Changes in the location of the forest-savannah boundary, brought about by natural feedback mechanisms or anthropogenic land management may therefore lead to expansion of the savannah corridor as has happened in the past (Werneck et al 2012) and it is therefore possible, if not likely, that savannah could replace Guiana Shield rainforest in these regions in the future e.g. Salazar & Nobre (2010), Hoffmann et al (2012).

The Regional Climate Model (RCM) simulations of South America were performed using the UK Met Office's Hadley Centre for Climate Science and Services PRECIS model (Providing Regional Climates for Impact Studies (Jones et al 2004) based on a third-generation RCM (HadRM3P) (Massey et al 2015). PRECIS has been used successfully in a range of studies researching present and future regional climates worldwide (eg Roy et al 2015, Williams et al 2015, Almazroui 2013, Rao et al 2014, Deshpande & Kulkarni 2015, Taylor et al 2012, Narsimlu et al 2013, Patwardha et al 2012, Rajbhandari et al 2015). For example, it has been used within the CORDEX suite of RCMs (eg Awange et al 2013, Megue & Abiodun / 2015, Owusu & Klutse 2013, Lejeune et al 2015) as well as in multiple weather@home projects as part of climateprediction.net (http://www.climateprediction.net/weatherathome/) (Massey et al 2015), resulting in multiple publications isolating human and natural influences on observed climate events (see eg Sippel & Otto 2014, Anel et al 2014, Rosier et al 2015a,b, Black et al 2015, 2016, Bergaoui et al 2015, Marthews et al 2015, King et al 2015, Sippel et al 2015, Schaller et al 2014). (Note that the weather@home modelling system uses the HadAM3P AGCM (Atmospheric General Circulation Model) and the HadRM3P RCM, which is the regional model used in PRECIS. The HadRM3P regional model has essentially the same model formulation and vertical resolution as HadAM3P, but increases the horizontal resolution to either 50 or 25km.). PRECIS performance over South America was evaluated separately by Marengo et al (2009) and Alves & Marengo (2010) who concluded that "the model simulates well the spatial distribution of extreme temperature and rainfall events when compared with observations" and that "the regional simulation reproduces reasonably well the spatial and temporal patterns of precipitation and temperature and the large-scale circulation".

The model has 19 vertical atmospheric levels and was run at 0.44° resolution (approx. 50km at the equator) for the whole of South America. The model uses the MOSES1 land-surface scheme (Cox et al 1999), where parameterization includes the hydrologic cycle and the effects of vegetation on energy and water fluxes by representing plant canopies, including radiative transfer, turbulent processes above and within the canopy and the physical and biological controls of evapotranspiration. Primary (50-100%) and secondary (25-50%) vegetation cover types for each grid cell are based on soil and land cover types derived from the WHS dataset (Wilson & Henderson-Sellers 1985).

The model was nested within the European Centre for Medium-range Weather Forecasting (ECMWF) ERA-Interim reanalysis (Dee et al 2011), a quasi-observed set of boundary data which provides horizontal wind components, temperature, water vapour and surface pressure at every time-step. ERA-Interim has been used with various RCMs, all of which have been shown to capture the spatial and temporal patterns of precipitation and temperature and the main features of large-scale circulation over South America, despite some biases (Solman et al 2013). Note that biases in the model become less important when comparing relative changes rather than absolute magnitudes. PRECIS performance was evaluated separately by Alves & Marengo (2010) with similar results (also see Supplementary Fig. 16).

We ran the model for 31 years from 1<sup>st</sup> Dec 1979 to 30<sup>th</sup> Nov 2010 (discarding the first year as the spin-up period and the outer model rim for analysis purposes) for both a control simulation (no land-cover alterations) and the land-cover change scenario. The land-cover

change scenario is based on expansion of the Rupununi-Rio Branco savannah (Supplementary Fig. 1) and deforestation of mining areas currently under production, exploration or tender or open for bidding based on RAISG (2012) maps (Supplementary Fig. 2). For the scenario, primary and/or secondary vegetation was altered by replacing the control vegetation (mostly equatorial rainforest) with tropical savannah so that the proportion of savannah was increased from approximately 14% to 42% of the Guiana Shield (see Fig. 2a, Supplementary Table 1, Supplementary Fig. 2), altering the surface albedo, roughness and hydraulic properties of the roots and vegetated canopy (see Cox et al (1999) and Wilson & Henderson-Sellers (1985) for details). The design of our simulation allows us to isolate the biogeophysical land-atmosphere interactions responsible for climatic change across the continent. Biogeochemical processes (e.g. changes in atmospheric composition) (Bonan et al 2008), more important for global impacts (Devaraju et al 2015) are not simulated in our study. Such biogeophysical and biogeochemical impacts are, however, expected to amplify each other in the tropics (Jackson et al 2008) implying that our simulations represent a conservative approach.

We compared the land-cover change scenario against the control (no change) simulation. Mean differences in precipitation, temperature, evapotranspiration and runoff with respect to the control simulation were tested under the assumption that multi-annual (30-year) monthly means have a normal distribution using an unpaired two-tailed Student's *t*-test (eg Kanae et al 2001, Werth & Avissar 2002, Costa & Pires 2010, Canziani & Benitez 2012) with *n*=30. Evapotranspiration was calculated as the sum of evaporation from the soil surface and canopy, plus transpiration. All model data was re-gridded to a regular 0.5%0.5° resolution for manipulation and display.

## Acknowledgements

We thank: Andrew Mitchell for initial discussions in developing the concept; Chris Kilsby, Michael W. Douglas and Richard Betts for discussions in developing the work and for reviews of early draft manuscripts; Iain Woodfine and Simon Wilson for technical support in running the model; and Rosanna Amato for helping to process datasets. CIB was funded by the Newcastle University Institute for Sustainability. TW acknowledges support from the Royal Society Wolfson Research Merit Award. Provision of the PRECIS model and driving data by the Met Office is noted with thanks.

## **Author Contributions**

CIB conceptualised the experiment with inputs from TW and GP. CIB carried out the research, drafted the main manuscript and produced diagrams. DHG ran the control simulation and provided advice on technical processing of data. GP advised on calculation methods and contributed to the data analysis. RP performed GIS analysis. RJ helped to interpret the data. All authors contributed to discussions, analyses and evaluation of results. All authors revised and contributed to the main text.

## **Author Information**

Correspondence should be addressed to Isabella.bovolo@durham.ac.uk

## References

- Ahmed S.E., Ewers R.M. 2012, Spatial Pattern of standing timber value across the Brazilian Amazon. PLoS ONE, 7 (5) e36099
- Almazroui M 2013 Simulation of present and future climate of Saudi Arabia using a regional climate model (PRECIS). Int. J. Climatol. 33, 2247-2259
- Alvarez-Berrios N.L., Mitchell Aide T. 2015 Global demand for gold is another threat for tropical forests. Environmental Research Letters 10 014006
- Alves L.M., Marengo J. 2010 Assessment of regional seasonal predictability using the PRECIS regional climate modelling system over South America. Theor. Appl. Climatol. 100, 337-350
- Anadón J.D., Sala O.E., Maestre F.T. 2014 Climate change will increase savannas at the expense of forests and treeless vegetation in tropical and subtropical Americas. Journal of Ecology (102:6). https://doi.org/10.1111/1365-2745.12325
- Anel JA, Lopez-Moreno JI, Otto FEL, Vicente-Serrano S, Schaller N, Massey N, Buisan ST, Allen MR, 2014 The extreme snow accumulation in the western Spanish Pyrenees during winter and spring 2013. [in "Explaining extreme events of 2013 from a climate perspective"]. Bulletin of the American Meteorological Society, 95 (9) 2014, p 573-576
- Armenteras D., Cabrera E., Rodriguez N., Retana J. 2013 National and regional determinants of tropical deforestation in Colombia. Reg. Environ. Change 13:1181-1193
- Armenteras D., Rodriguez N., Retana J., 2009 Are conservation strategies effective in avoiding the deforestation of the Colombian Guyana Shield? Biological conservation 142, 1411-1419
- Arraut J.M., Nobre C., Barbosa H.M.J., Obregon G., Marengo J. 2012 Aerial rivers and lakes: looking at large-scale moisture transport and its relation to Amazonia and to subtropical rainfall in south America. Journal of Climate, 25, 543-556
- Avissar R, Werth D, 2005, Global hydroclimatological teleconnections resulting from tropical deforestation. Journal of Hydrometeorology, 6, 134-145
- Awange JL, Anyah R, Angola N, Forootan E, Omondi P 2013 Potential impacts of climate and environmental change on the stored water of Lake Victoria Basin and economic implications. Water Resources Research 49, 8160-8173 DOI: 10.1002/2013WR014350
- Badger A.M., Dirmeyer P.A. 2015 Remote tropical and sub-tropical responses to Amazon deforestation. Climate Dynamics DOI: 10.1007/s00382-015-2752-5
- Bergaoui K, Mitchell R, Zaaboul R, McDonnell R, Otto F, Allen M. 2015 The contribution of human-induced climate change to the drought of 2014 in the Southern Levant [in "Explaining Extreme Events of 2014 from a Climate Perspective"]. Bull. Amer. Meteor. Soc., 96 (12), S66-S70, doi:10.1175/BAMS-D-15-00129.1.
- Black MT, Karoly DJ, Rosier SM, Dean SM, King AD, Massey NR, Sparrow SN, Bowery A, Wallom D, Jones RG, Otto FEL, Allen MR. 2016 The weather@home regional climate modelling project for Australia and New Zealand. Geosci. Model Dev. Discuss. doi 10.5194/gmd-2016-100
- Black, M. T., D. J. Karoly, and A. D. King, 2015: The contribution of anthropogenic forcing to the Adelaide and Melbourne, Australia, heatwaves of January 2014 [in "Explaining Extreme Events of 2014 from a Climate Perspective"]. Bull. Amer. Meteor. Soc., 96 (12), S145–S148, doi:10.1175/BAMS-D-15-00098.1.
- Boers N. Bookhagen B., Marengo J., Marwan N., von Storch J-S., Kurths J. 2015 Extreme rainfall of the South American Monsoon System: A dataset comparison using complex networks. Journal of Climate 28, 1031-1056
- Boers N., Rheinwalt A., Bookhagen B., Barbosa H.M.J., Marwan N., Marengo J., Kurths J. 2014 The South American rainfall dipole: A complex network analysis of extreme events. Geophysical Research Letters 41, 7397-7405
- Bonan G B et al 2008 Forests and climate change: forcings, feedbacks, and the climate benefits of forests, Science 320, 1444 DOI 10.1126/science/1155121
- Bovolo CI, Pereira R, Parkin G, Kilsby C, Wagner T 2012 Fine-scale regional climate patterns in the Guianas, Tropical South America, based on Observations and Reanalysis Data. International Journal of Climatology 32, 1664-1689, doi: 10.1002/joc.2387

- Canziani P.O., Benitez G.C. 2012 Climate Impacts of Deforestation/Land-Use Changes in Central South America in the PRECIS Regional Climate Model: Mean precipitation and temperature response to present and future deforestation scenarios. The Scientific World Journal doi:10.1100/2012/972672
- Chambers J., Fisher R., Hall J., Norby R.J., Wofsy S.C., 2012 US DOE Research Priorities for Tropical Ecosystems under climate change workshop report, DOE/SC-0153. US Department of Energy Office of Science. Science.energy.gov/ber/news-and-resources/.
- Chambers J.Q., Negron-Juares R.I., Marra D.M., di Vittorio A., Tews J., Dar R., Ribeiro G.H.P.M., Trumbore S.E., Higuchi N. 2013 The steady-state mosaic of disturbance and succession across an old-growth Central Amazon forest landscape. PNAS 110 (10) 3949-3954.
- Clifford M.J. 2011 Pork knocking in the land of many waters: Artisanal and small-scale mining (ASM) in Guyana. Resources Policy 36, 354-362 doi: 10.1016/j.resourpol.2011.09.004
- Costa M.H., Pires G.F. 2010 Effects of Amazon and Central Brazil deforestation scenarios on the duration of the dry season in the arc of deforestation. International Journal of Climatology. 30 (13), 1970-1970 DOI:10.1002/joc.2048
- Cox P.M., Betts R.A., Bunton C.B., Essery R.I.H., Rowntree P.R., Smith J. 1999 The impact of new land surface physics on the GCM simulation of climate and climate sensitivity. Climate Dynamics 15, 183-203
- Cumming GS, Southworth J, Rondon XL et al 2012 Spatial complexity in fragmenting Amazon rainforests: do feedbacks from edge effects push forests towards an ecological threshold? Ecological Complexity 11, 67-74 doi:10.1016/j.ecocom/2012.03/002
- Davidson E.A. de Araujo A.C., Artaxo P., Balch J.K., Brown I.F., Bustamante M.M.C., Coe M.T., DeFries R.S., Keller M., Longo M., Munger J.W., Schroeder W., Soares-Filho B.S., Souza C.M., Wofsy S.C. 2012 Review The Amazon in Transition. Nature, 481, 321-329
- Dee D.P., Uppala S.M., Simmons A.J., Berrisford P., Poli P., Kobayahsi S., Andrae U., Balmaseda M.A., Balsamo G., Bauer P., Bechtold P., Belijaars M., van de Berg L., Bidlot J., Bormann N., Delsol C., Dragani R., Fuentes M., Geer A.J., Haimberger L., Healy S.B., Hersback H., Holm E.V., Isaksen L., Kalberg P., Kohler M., Matricardi M., McNally A.P., Monge-Sanz M.B., Morcretter J.J., Park B.K., Peubey C., de Rosnay P., Trvolato C., Thepaut J.N., Vitart F. 2011 The ERA-Interim reanalysis: configuration and performance of the data assimilation system. 137 (656), 553-397.
- Deshpande NR, Kulkarni BD 2015 Changing pattern of heavy rainstorms in the Indus basin of India under global warming scenarios. Journal of Earth System Science 124 (4) 829-841
- Devaraju N., Bala G., Modak A. 2015 Effects of large-scale deforestation on precipitation in the monsoon regions: Remote versus local effects. PNAS 112 (11), 3257-326257(4), 612-624
- Dezecache C., Faure E., Gond V. Salles J.M., Vieilledent G., Herault B. 2017 Gold-rush in a forested El Dorado: deforestation leakages and the need for regional cooperation. Environmental Research Letters 12, 034013
- Duran-Quesada A.M., Reboita M., Gimeno L 2012 Precipitation in tropical America and the associated sources of moisture; a short review. Hydrological Sciences Journal 57 (4), 612-624
- Ebeling J., Yasue M. 2008 Generating carbon finance through avoided deforestation and its potential to create climatic, conservation and human development benefits. Phil Trans R. Soc. B, 363, 1917-1924
- Espinoza J.C., Marengo J.A., Ronchail J., Carpio J.M., Flores L.N., Guyot J.L. 2014 The extreme 2014 flood in south-western Amazon basin: the role of tropical-subtropical South Atlantic SST gradient. Environ Res. Lett 9 124007
- Feeley K.J., Malhi Y., Zelazowski P., Silman M.R. 2012 The relative importance of deforestation, precipitation change, and temperature sensitivity in determining the future distributions and diversity of Amazonian plant species. Global Change Biology 18, 2636-2647
- Gedney N., Valdes P.J. 2000 The effect of Amazonian deforestation on the northern hemisphere circulation and climate. Geophysical research letters 27 (19), 3053-3056.
- Gibbs A.K. and Barron C.N. 1993 The geology of the Guiana Shield. Oxford University Press, Oxford UK

- Hammond D.S. 2005 Ancient land in a modern world. Chapter 1, p1-14, In Hammond DS (editor) Tropical forests of the Guiana Shield Ancient Forests in a modern world. CABI Publishing. pp528, ISBN: 0-85199-536-5.
- Hammond DS, Gond V, de Thoisy B, et al 2007 Causes and consequences of a tropical forest gold rush in the Guiana Shield, South America . Ambio 36, 8, 661-670
- Hirota M. Holmgren M., van Nes E.H., Scheffer M. 2011 Global resilience of tropical forest and savana to critical transitions 2011 334, 232-235
- Hoffmann WA et al 2012 Ecological thresholds at the savannah-forest boundary: how plant traits, resources and fire govern the distribution of tropical biomes. Ecology Letters 15, 7, 759-768 doi:10.1111/j.1461-0248.2012.01789.x
- International Federation of Red Cross and Red Crescent Societies, 2008 St Ignatious Community Assessment for Disaster Reduction. Available from: https://www.preparecenter.org/sites/default/files/lethem\_st\_ignatius\_vca.pdf
- Jackson R.B. Randerson J.T., Canadell J.G., Anderson R.G., Avissar R., Baldocchi D.D., Bonan G.B., Caldeira K., Diffenbaugh N.S., Field C.B., Hungate B.A., Jobbagy E.G., Kueppers L.M., Nosetto M.D., Pataki D.E. 2008 Protecting climate with forests. Environmental Research Letters doi:10.1088/1748-9326/3/4/0/44006
- Jones R.G., Noguer M., Hassell D.C., Hudson D., Wilson S.S., Jenkins G.J., Mitchell J.F.B. 2004 Generating high resolution climate change scenarios using PRECIS, Met Office Hadley Centre, Exeter, UK, 40pp.
- Kanae S., Oki T., Musiake K. 2001 Impact of deforestation on regional precipitation over the Indochina Peninsula. Journal of Hydrometeorology, 2, 51-70
- King AD, Black MT, Karoly DJ, Donat MG. 2015 Increased likelihood of Brisbane, Australia, G20 heat event due to anthropogenic climate change. [in "Explaining Extreme Events of 2014 from a Climate Perspective"]. Bull. Amer. Meteor. Soc., 96 (12), S141-S144, doi:10.1175 /BAMS-D-15-00098.1.
- Labriere N. Locatelli B., Laumonier Y., Freycon V., Bernoux M. 2015 Soil erosion in the humid trpics: A systematic quantiative review. Agriculture, Ecosystems and Environment 203, 127-139
- Lapola D.M. Martinelli L.A., Peres C.A., Ometto J.P.H.B., Ferreira M.E., Nobre C.A., Aguiar A.P.D. Bustamente M.M.C., Cardoso M.F., Costa M.H., Joly C.A., Leite C.C., Moutinho P., Sampaio G., Strassburt B.B.N., Vieira I.C.G. 2014 Pervasive transition of the Brazilian land-use system. Nature Climate Change 4, 27-35, doi:10.1038/nclimate2056
- Lawrence D., Vandecar K. 2015 Effects of tropical deforestation on climate and agriculture. Nature Climate Change, 5, 27-36 DOI:10.1038/NCLIMATE2430
- Lejeune Q, Davin E.I., Guillod B.P, Seneviratne S.I. 2015 Influence of Amazonian deforestation on the future evolution of regional surface fluxes, circulation, surface temperature and precipitation. Climate Dynamics. 44: 2769-2786 DOI: 10.1007/s00382-014-2203-8
- Lorenz R., Pitman A.J. 2014, Effect of land-atmosphere coupling strength on impacts from Amazonian deforestation. Geophysical Research Letters 41, 5987-5995
- Malhi Y, Roberts JT, Betts RA, Killeen TJ, Li W, Nobre CA 2008 Climate change, deforestation and the fate of the Amazon, Science 319, 169-172
- Malhi Y. Wood D., Bakers T.R. et al 2006 The regional variation of aboveground live biomass in old-growth Amazonian forests. Global change biology, 12, 1107-1138
- Marengo JA, Liebmann B, Grimm AM, 2012 Review-Recent developments on the South American monsoon system. International Journal of Climatology 21, 1-21 doi:10.1002/joc.2254
- Marengo JA, Soares WR, Saulo C, Nicolini M, 2004, Climatology of the Low-level jet east of the Andes as derived from the NCEP-NCAR reanalysis-characteristics and temporal variability. Journal of climate 17(12), 2261-2280
- Marengo, J.A., R. G. Jones, L. M. Alves and M. C. Valverde, 2009. Future change of temperature and precipitation extremes in South America as derived from the PRECIS regional climate modeling system: International Journal of Climatology doi:10.1002/joc.1863

- Marra D.M., Chambers J.Q., Higuchi N., Trumbore S.E., Ribeiro G.H.P.M, dos Santos J., Negron-Juarez R.I., Reu B., Wirth C. 2014 Large-scale wind disturbances promote tree diversity in a central amazon forest. PLOS ONE 9 (8) e103711
- Marthews TR, Otto FEL, Mitchell D, Dadson SJ, Jones RG. 2015 The 2014 drought in the Horn of Africa: Attribution of meteorological drivers. [in "Explaining Extreme Events of 2014 from a Climate Perspective"]. Bull. Amer. Meteor. Soc., 96 (12), S83-S88, doi:10.1175 /BAMS-D-15-00115.1.
- Martinez J.A., Dominguez F. 2014 Sources of atmospheric moisture for the La Plata River Basin. 2014 Journal of Climate (27), 6737-6753
- Massey N., Jones, R., Otto FEL, Aina T, Wilson S., Murphy JM. Hassell D, Yamazaki YH, Allen MR. 20154 weather@home development and validation of a very large ensemble modelling system for probabilistic event attribution. Q.J.R. Meteorol. Soc. 141 1528-45
- McKonnen A., Thorncroft C.D., Aiyyer A.R., Kiladis G.N. 2008 Convectively coupled Kelvin waves over tropical Africa during the boreal summer: structure and variability. Journal of Climate 21 6649-6667
- Mechoso C.R., Silva P.D., Baethgen W., Barros V., Berbery E.H. Clarke R., Cullen H., Ereno C., Grassi B., Lettemaier D. 2001 Climatology and Hydrology of the Plata Basin: A document of VAMOS Scientific Study Group on the Plata Basin. Available from: http://www.clivar.org/sites/default/files/documents/vamos/laplata.pdf
- Medvigy D., Walko R.L., Otte M.J., Avissar R. 2013 Simulated changes in Northwest US climate in response to Amazon deforestation. Journal of Climate, 26, 9115-9136 DOI 10.1175/JCLI-D-12-00775.1
- Meque A, Abiodun BJ 2015 Simulating the link between ENSO and summer drought in Southern Africa using regional climate models. Climate Dynamics 44 (7) 1881-1900.
- Mounier F., Kiladis G.N., Janicot S. 2007 Analysis of the dominant mode of convectively coupled Kelvin waves in the West African monsoon. Journal of Climate 20, 1487-1503
- Narsimlu B, Gosain AK, Chahar BR 2013 Assessment of future climate change impacts on Water Resources of Upper Sind River Basin, India, using SWAT model. Water Resources Management, 27 (10), 3647-3662
- Negron-Juarez R.I., Holm J.A., Marra D.M., Rifai S.W., Riley W.J., Chambers J.Q., Koven C.D., Knoxx R.G., McGroddy M.E., di Vittorio A.V., Urquiza-Munoz J., Tello-Espinoza R., Munoz W.A., Ribeiro G.H.P.M, Higuchi N. 2018 Vulnerability of Amazon forests to strom-driven-tree mortality. ELR 13 054021
- Nelson B.W., Kapos V., Adams J.B., Oliveira W.J., Braun O.P.G. 1994 Forest disturbance by large blowdowns in the Brazilian Amazon. Ecology 75 (3), 853-858
- Nepstad D., Soares-Filho B.S., Merry F., Lima A., Moutinho P., Carter J., Bowman M., Cattaneo A., Rodrigues H., Schartzman S., McGrath D.G., Stickler C.M., Lubowski R., Piris-Cabezas P., Rivero S., Alencar A., Almeida O., Stella O. 2009 The end of deforestation in the Brazilian Amazon. Science 326, 1350-1351 doi: 10.1126/science.1182108
- New M., Hulme M., Jones P.D. 1999 Representing twentieth century spacetime climate variability Part 1: development of a 1961-90 mean monthly terrestrial climatology. J. Clim 12:829-856
- Nguyen H., Duvel J.P. 2008 Synoptic wave pertubationsperturbations and convective systems over equatorial Africa. Journal of Climate 21, 6372-6388
- Nogherotto R., Coppola E, Giorgi E, Mariotti I 2013 impact of Congo basin deforestation on the African monsoon. Atmos. Sci. Lett 14, 45-51
- Nogues-Paegle J., Mo K.C. 1997 Alternating wet and dry conditions over South America during Summer. Monthly Weather Review, 125, 279-291
- Oliveira P.T.S., Nearing M.A., Wendland E. 2015 Orders of magnitude increase in soil erosion associated with land use change from native to cultivated vegetation in a Brazilian savannah environment. Earth Surface Processes and Landforms 40, 1524-1532 DOI:10.1002/esp.3738.
- Oliveras I., Malhi Y. 2016 Many shades of green: the dynamic tropical forest savannah transition zones. Phil. Trans. R. Soc. B. 371 20150308

- Owusu K, Klutse NAB 2013 Simulation of rainfall regime over Ghana from CORDEX. Int. J. Geosciences. 4 (4) DOI: 10.4236/ijg.2013.44072
- Patwardha S, Karni AK, Kumar KK 2012 Impact of global warming on cyclonic disturbances over South Asian Region. Journal of Earth System Science 121 (1) 203-210
- Pfaff A., Amacher G.S., Sills E.O. 2015 Realistic REDD: Improving the forest impacts of domestic policies in different settings. Review of Environmental Economics and Policy, 7 (1), 114-135
- Poorter L. Bongers F., Alide M. et al 2016 Biomass resilience of Neotropical secondary forest. Nature 330, p211
- Poveda G. Jaramillo L. Vallejo L.F. 2014 Seasonal precipitation patterns along pathways of South American low-level-jets and aerial rivers. Water Resources Research, 50, 98-118
- Poveda G., Waylen P.R., Pulwarty R.S. 2006 Annual and inter-annual variability of the present climate in northern South America and southern Mesoamerica. Palaeogeography, Palaeoclimatology, Palaeoecology 234, 3-27
- RAISG 2012 Amazonian network of georeferenced socio-environmental information: Amazonia under pressure. 68 pages (www.raisg.socioambiental.org). Downloaded from http://gisserver.socioambiental.org:6080/arcgis/rest/services/raisg/raisg\_mineria/MapServer (September 2015)
- Rajbhandari R, Shrestha AB, Kulkarni A, Patwardhan SK, Bajracharya SR 2015 Projected changes in climate over the Indus river basin using a high resolution regional climate model (PRECIS). Climate Dynamics 44 (1) 339-357
- Rao KK, Patwardhan SK, Kulkami A, Kamala K, Sabade SS, Krishna Kumar K 2014 Projected changes in mean and extreme precipitation indices over India using PRECIS. Global and Planetary Change 113, 77-90
- Rosier S, Dean S, Stuart S, Carey-Smith T, Black MT, Massey N 2015 Extreme rainfall in early July 2014 in Northland, New Zealand was there an anthropogenic influence? [in "Explaining Extreme Events of 2014 from a Climate Perspective"]. Bull. Amer. Meteor. Soc., 96 (12), S136-140, doi:10.1175/BAMS-D-15-00105.1.
- Rosier, S., S. Dean, S. Stuart, T. Carey-Smith, M. T. Black, and N. Massey, 2015: Extreme rainfall in early July 2014 in Northland, New Zealand—Was there an anthropogenic influence? [in "Explaining Extreme Events of 2014 from a Climate Perspective"]. Bull. Amer. Meteor. Soc., 96 (12), S136–S140, doi:10.1175 / BAMS-D-15-00105.1.
- Roy PK, Samal NR, Roy MB, Mazumdar A 2015 Integrated assessment of impact of water resources of important river basins in eastern India under projected climate conditions. Global NEST journal, 17 (3), 594-606
- Rutishauser E., Herault B., Baraloto C., Blanc L., Descroix L., Doff Soffa E., Ferreira J., Kanashiro M., Mazzei L., d'Oliveira M.V.N., de Oliveira L.C., Pena-Claros M., Putz F.E., Ruschel A.R., Rodney K., Roopsind A., Shenkin A., da Silva K.E., Sist P. et al 2015 Rapid tree carbon stock recovery in managed Amazon forests. Current Biology 25 (18) R787-R788
- Saad S.I., da Rocha H.R., Silva Dias M.A.F., Rosolem R. 2010 Can the deforestation breeze change the rainfall in Amazonia? A case study for the BR-163 highway region. Earth Interact. 14, 18.
- Salazar A., Baldi G., Hirota M., Syktus J., McAlpine C. 2015 Land use and land cover change impacts on the regional climate of non-Amazonian South America: A review. Global and Planetary Change. 128, 103-119
- Salazar LF, Nobre CA 2010 Climate change and thresholds of biome shifts in Amazonia 37, LI7706 doi:10/1029/2010GL043538
- Salio P., Nicolinin M., Zipser E.J. 2007 Mesoscale convective systems over Southeastern South America and their relationship with the South American Low-Level Jet. Monthly weather review, 135, 1290-1309 DOI: 10.1175/MWR3305.1
- Schaller N, Kay AL, Lamb R, Massey NR, van Oldenborgh GJ, Otto FEL, Sparrow SN, Vautard R, Yiou P, Ashpole I, Bowery A, Crooks SM, Haustein K, Huntingford C, Ingram WJ, Jones RG, Legg T, Miller J, Skeggs J, Wallom D, Weisheimer A, Wilson S, Scott PA, Allen MR. 2016 Human

- influence on climate in the 2014 southern England winter floods and their impacts. Nature Climate Change 6, 627-634 doi: 10.1038/nclimate2927
- Silva L, Haridasan M, Sternberg L, Franco A, Hoffmann W. 2010. Not all forests are expanding over central Brazilian savannas. Plant Soil. 333, 431–442. (doi:10.1007/s11104-010-0358-6)
- Silva M.E.S., Pereira G., da Rocha R.P 2015 Local and remote climatic impacts due to land use degradation in the Amazon 'Arc of deforestation'. Theor Appl Climatol DOI: 10.1007/s00704-015-1516-9
- Silva V.B.E., Berbery E.H. 2006 Intense rainfall events affecting the La Plata Basin. Journal of Hydrometeorology, 7, 769-787
- Sippel S, Mitchell D, Black MT, Dittus AJ, Harrington L, Schaller N, Otto FEL. 2015 Combining large model ensembles with extreme value statistics to improve attribution statements of rare events. Weather and Climate Extremes 9, 25-35
- Sippel S, Otto FEL 2014 Beyond climatological extremes assessing how the odds of hydrometeorological extreme events in South-East Europe change in a warming climate. Climate Change 125: 381 doi: 10.1007/s10584-014-1153-9
- Solman S.A., Sanchesz E., Samuelsson P., da Rocha R.P., Li L., Marengo J., Pessacg N.L., Remedio A.R.C., Chou S.C., Berbery H., le Treut H., de Castro M., Jacob D. 2013 Evaluation of an ensemble of regional climate model simulations over South America driven by the ERA-Interim reanalysis: model performance and uncertainties. Clilm. Dyn. 41, 1139-1157
- Sombroek W 2001 Spatial and temporal patterns of Amazon rainfall: consequences for the planning of agricultural occupation and the protection of primary forests. Ambio 30, 7, 388-396
- Spracklen D.V. Arnold S.R., Taylor C.M. 2012 Observations of increased tropical rainfall preceded by air passage over forests. Nature doi:10.1038/nature11390
- Spracklen, D. V., and L. Garcia-Carreras (2015), The impact of Amazonian deforestation on Amazon basin rainfall, Geophys. Res. Lett., 42, doi:10.1002/2015GL066063.
- Staal A., Dekker S.C., Xu C., van Nes E.H. 2016 Bistability, spatial interaction, and the distribution of tropical forests and savannas. Ecosystems, 19 (6), p1080-1091
- Staver AC, Archibald S, Levin SA 2011. The global extent and determinants of savanna and forest as alternative biome states. Science. 2011 Oct 14; 334(6053):230-2.
- Taylor MA, Felicia SW, Stephenson TS, Campbell JD 2012 Why dry? Investigating the future evolution of the Caribbean Low Level Jet to explain projected Caribbean drying. Int. J. Climat. 33 (3), 784-792 DOI 10.1002/jo.3461
- ter Steege, H. et al 2006 Continental-scale patterns of canopy tree composition and function across Amazonia, Nature, 443(7110), 444-447.
- Tredennick A.T., Hanan N.P., 2015 Effects of tree harvest on the stable-state dynamics of savannah and forest. The American Naturalist 185, (5) http://dx.doi.org/10.5061/dryad.vg121.
- van der Ent R, Savenije HG, Schaefli B et al 2010 Origin and fate of atmospheric moisture over continents. Water Resources Research 46, W09525, doi:10.1029/2010WR009127
- van Noordwijk M., Namirembe S., Catacutan D., Williamson D., Gebrekirsos A. 2014 Pricing rainbow, green, blue and grey water: tree cover and geopolitics of climatic teleconnections. Current Opionions in Environmental Sustainability, 6, 41-47
- van Ulft L.H. 2008 The effect of seed mass and gap size on seed fate of tropical rain forest tree species in Guyana. Plant Biology 6, 214-221. doi: 10.1055/s-2004-815736
- Veldman JW, Putz FE. 2011. Grass-dominated vegetation, not species-diverse natural savanna, replaces degraded tropical forests on the southern edge of the Amazon Basin. Biol. Conserv. 144, 1419–1429. (doi:10.1016/j.biocon.2011.01.011)
- Veríssimo A., Souza Junior C., Stone S., Uhl C. 2008 Zoning of Timber Extraction in the Brazilian Amazon. Conservation Biology 12(1) 128-136.
- Wang H., Fu R. 2007 The influence of Amazon rainfall on the Atlantic ITCZ through convectively coupled Kelvin waves. Journal of Climate 20, 1188-1201 DOI: 10.1175/JCL14061.1

- Werneck FP, Nogueira C, Colli GR et al 2012 Climatic stability in the Brazillian Cerrado-implications for biogeographical connections of South American savannas, species richness and conservation in a biodiversity hotspot. J. Biogeogr, 39, 1695-1706
- Werth D. Avissar R. 2002 The local and global effects of Amazon deforestation. Journal of Geophysical Research Atmospheres. 107 (D20), LBA 55-1-LBA 55-8 DOI:10.1029/2001JD000717
- Williams K, Chamberlain J, Buontempo C, Bain C 2015 Regional climate model performance in the Lake Victoria basin. Climate Dynamics 44 (5) 1699-1713
- Wilson M.F., Henderson-Sellers A. 1985 A global archive of land cover and soils data for use in general circulation climate models. Journal of Climatology, 5, 119-143.
- Wohl E., Barros A., Brunsell N., Chappell N.A., Coe M., Giambelluca ., Goldsmith S., Harmon R., Hendrick J.M., Juvik J., McDonnell J., Ogden F. 2012 The hydrology of the humid tropics. Nature Climate Change 2, 655-662 doi: 10.1038/nclimat1556
- Zhang M., Lee X, Yu G., Han S., Wang H, Yan J., Zhang Y., Li Y., Ohta T., Hirano T., Kim J., Yoshifuji N., Wang W. 2013 Response of surface air temperature to small-scale land clearing across latitudes. Environ. Res. Lett 9, 034002

## **Figure Legends**

**Figure 1:** Elevation map of South America (m) superimposed by 30 year (Dec 1980 to Nov 2010) mean seasonal 925 hPa Wind Fields (m/s) for (a) Oct-Mar and (b) Apr-Sep for the control simulation derived from the PRECIS RCM, and highlighting the Caribbean Low Level Jet and the South American Low Level Jet, as well as the main wind flow pathways over the Guiana Shield.

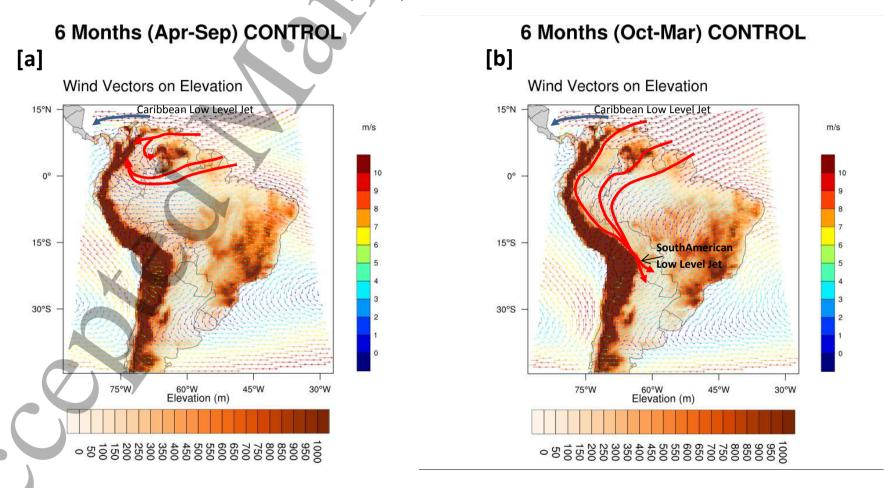
**Figure 2**: [A] Elevation of the Guiana Shield showing grid-cells where primary and/or secondary vegetation was changed to savannah (see also Supplementary Fig. 2). [B] Changes (deforestation scenario minus control) in mean monthly precipitation (mm) for Dec 1980 to Nov 2010. [C] [D] and [E] as for [B] but for Temperature (°C), Runoff (mm) and Evapotranspiration (mm) respectively.

**Figure 3:** Changes in mean monthly precipitation [A] and temperature [B] showing Guiana Shield (red outline), Amazon Basin (green outline) and LPB (yellow outline). [C] Changes in the number of dry months where a dry month is assumed to have <100mm/month rainfall (Sombroek 2001).

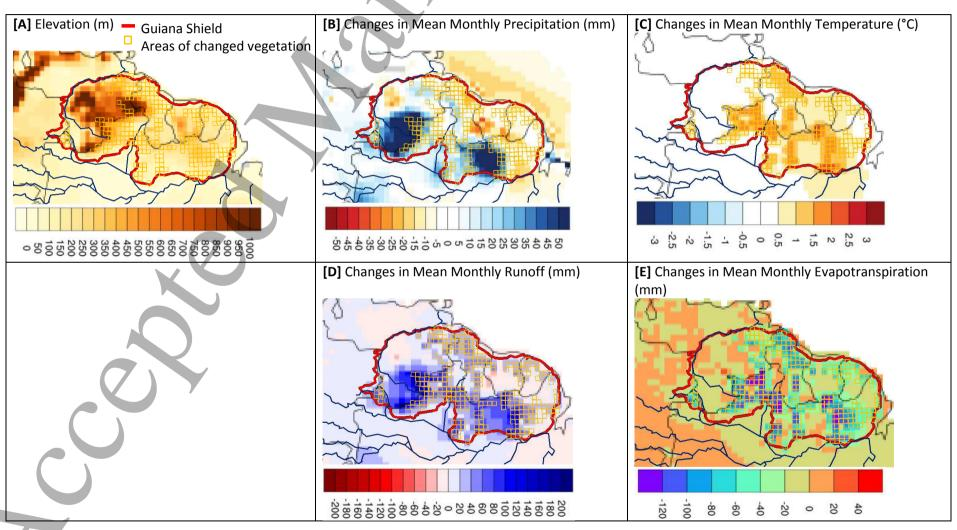
**Figure 4:** [A] Vertically Integrated Meridional (north-south) Moisture Flux (Specific Humidity (Q) x Meridional wind (V) component). By convention negative numbers refer to magnitude in the southerly direction. Magnitude of moisture flux [B] and changes [C] along the latitudinal line at 18 % shown in [A] showing that the moisture flux is less intense and spans a broader area during the dry season (ASO) with reductions of moisture flux of 4.7% (-64 to 54W, grey area). Conversely, flow is particularly intense over a narrower corridor between -64 to -60W (dark grey area) in NDJ (Marengo et al 2004, Poveda et al 2014), with reductions of over 2.8% (with a maximum reduction of 6.9% at -64W).

Figure 5: [A] Percent change in precipitation between deforestation scenario and control simulations averaged over SESA and SACZ dipole areas for Dec 1980 to Nov 2010. Increases or decreases in precipitation of over 25% have been highlighted with the appropriate date. 5% of monthly rainfall in SACZ has reductions of 21% or more, whilst 5% has increases of 31% of more; 5% of SESA rainfall has reductions of 20% or more whilst 5% has increases of 21% or more. [B] Map showing SESA and SACZ zones. [C] Mean monthly (control) precipitation for SACZ and SESA (solid line is control, dotted line is scenario). Note that most changes over 25% occur between Oct-Mar for both areas (corresponding with SACZ wet season), and mostly occur every year, with several months experiencing precipitation change of >40%, constituting particular months where drought or flooding could significantly impact agricultural activities.

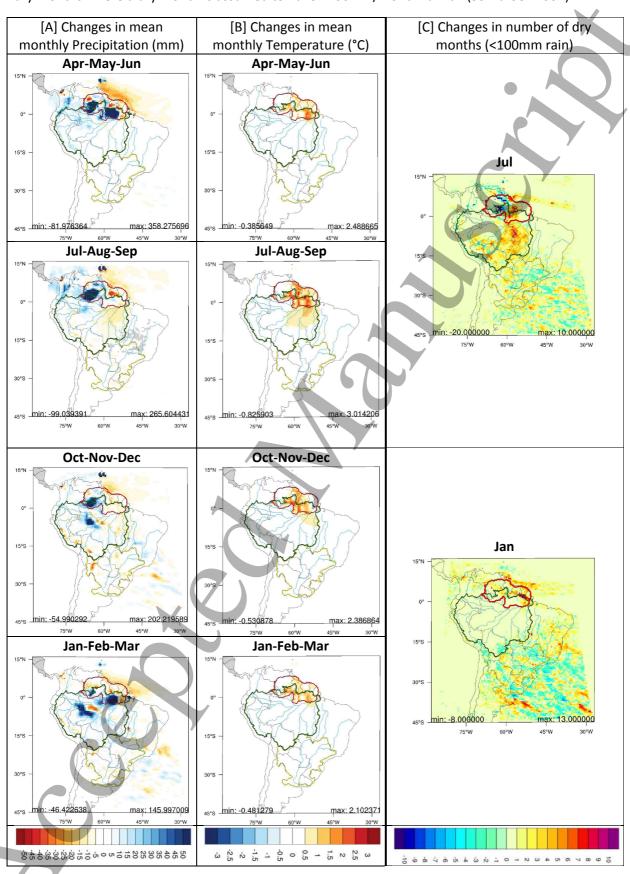
**Figure 1:** Elevation map of South America (m) superimposed by 30 year (Dec 1980 to Nov 2010) mean seasonal 925 hPa Wind Fields (m/s) for (a) Oct-Mar and (b) Apr-Sep for the control simulation derived from the PRECIS RCM, and highlighting the Caribbean Low Level Jet and the South American Low Level Jet, as well as the main wind flow pathways over the Guiana Shield.



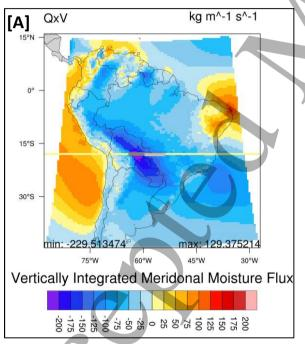
**Figure 2:** [A] Elevation of the Guiana Shield showing grid-cells where primary and/or secondary vegetation was changed to savannah (see also Supplementary Fig. 2). [B] Changes (deforestation scenario minus control) in mean monthly precipitation (mm) for Dec 1980 to Nov 2010. [C] [D] and [E] as for [B] but for Temperature (°C), Runoff (mm) and Evapotranspiration (mm) respectively.



**Figure 3:** Changes in mean monthly precipitation [A] and temperature [B] showing Guiana Shield (red outline), Amazon Basin (green outline) and LPB (yellow outline). [C] Changes in the number of dry months where a dry month is assumed to have <100mm/month rainfall (Sombroek 2001).



**Figure 4:** [A] Vertically Integrated Meridional (north-south) Moisture Flux (Specific Humidity (Q) x Meridional wind (V) component). By convention negative numbers refer to magnitude in the southerly direction. Magnitude of moisture flux [B] and changes [C] along the latitudinal line at 18 °S shown in [A] showing that the moisture flux is less intense and spans a broader area during the dry season (ASO) with reductions of moisture flux of 4.7% (-64 to 54°W, grey area). Conversely, flow is particularly intense over a narrower corridor between -64 to -60°W (dark grey area) in NDJ (Marengo et al 2004, Poveda et al 2014), with reductions of over 2.8% (with a maximum reduction of 6.9% at -64W).



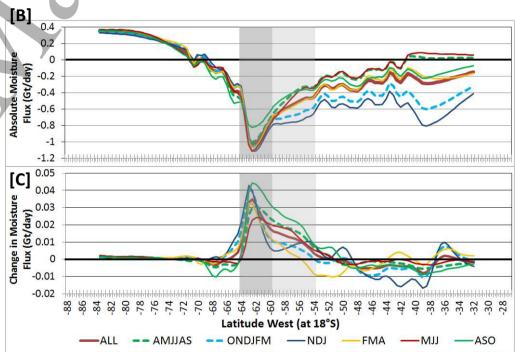


Figure 5: [A] Percent change in precipitation between deforestation scenario and control simulations averaged over SESA and SACZ dipole areas for Dec 1980 to Nov 2010. Increases or decreases in precipitation of over 25% have been highlighted with the appropriate date. 5% of monthly rainfall in SACZ has reductions of 21% or more, whilst 5% has increases of 31% of more; 5% of SESA rainfall has reductions of 20% or more whilst 5% has increases of 21% or more. [B] Map showing SESA and SACZ zones. [C] Mean monthly (control) precipitation for SACZ and SESA (solid line is control, dotted line is scenario). Note that most changes over 25% occur between Oct-Mar for both areas (corresponding with SACZ wet season), and mostly occur every year, with several months experiencing precipitation change of >40%, constituting particular months where drought or flooding could significantly impact agricultural activities.

