
			HAUS	
				The second
	EDITORIAL		A R.C.	
BREATHE, LOOK, STAND UP	THE SECOND LIFE OF WATER INFRASTRUCTURE Lindsay Winstead			e III
THE TEARS OF THE U.S.S. ARIZONA	A TOMB THAT LIVES Alexander Ford and Nicholas Gervasi	WA		
THE EDGE CONDITION	RE-USE OF INDUSTRIAL HERITAGE ON URBAN WATERFRONTS Graeme Evans and Naomi House	WATER AS		PINE
BACK TO THE FUTURE	THE SPATIAL DIMENSION OF WATER MANAGEMENT Kees Lokman	CATALYST		
THE OYSTER BLOCKS PROJECT	SUBAQUEOUS INTERVENTIONS FOR NON-HUMANS Michael Leighton Beaman	_YST	12 A4	
THE HAMMAM OF ERBIL CITADEL	A CONFLUENCE OF PAST, PRESENT, AND FUTURE Ahmed Abbas and Karen Lens			
(re)MADE BY WATER	OBSOLESCENCE, URBAN NOMADISM AND THE NEW WORLD MALL, BANGKOK Gergory Marinic		- Louis - 2	
T-HOUSE	WATER AS MEDIUM IN INTERVENTIONS AND ADAPTIVE REUSE Katherine Bambrick and Brian Ambroziak			Contraction in the
THE BLUE LINE	REUSING TRADITIONAL RURAL WATER MANAGEMENT SYSTEMS Francesco Garofalo		2.2	N
ENVIRONMENTAL IDENTITY	THE SÃO PAULO RIVERS CASE Anne Schraiber	-44		WATER AS
A METROPOLITAN PARK OF WATER	Renzo Lecardane and Paola La Scala		Carl Carl	
ETWEEN RESILIENCY AND ADAPTATION	Catherine Joseph			
WATER AS MEDIUM	ADAPTING WATER TOWERS Inge Donné and Bie Plevoets	<	R. E.	Land In



www.intar-journal.risd.edu www.birkhauser.com







Editors In Chief: Markus Berger Liliane Wong Graphic Design Editor:

Ernesto Aparicio

Int|AR is an annual publication by the editors in chief: Markus Berger + Liliane Wong, and the Department of Interior Architecture, Rhode Island School of Design.

2

	Members of the Advisory Board:
DEFATUE LOOK STAND UD	-Heinrich Hermann, Adjunct Faculty, RISD; Head of the Advisory Board, Co-Founder of Int AR
BREATHE, LOOK, STAND UP	-Uta Hassler, Chair of Historic Building Research and Conservation, ETH Zurich.
	-Brian Kernaghan, Professor Emeritus of Interior Architecture, RISD
THE TEARS OF THE U.S.S. ARIZONA	-Niklaus Kohler, Professor Emeritus, Karlsruhe Institute of Technology.
	-Dietrich Neumann, Royce Family Professor for the History of Modern Architecture and Urban Studies at
THE EDGE CONDITION	Brown University.
	-Theodore H M Prudon, Professor of Historic Preservation, Columbia University; President of Docomomo USA.
BACK TO THE FUTURE	-August Sarnitz, Professor, Akademie der Bildenden Künste, Wien.
	-Friedrich St. Florian, Professor Emeritus of Architecture, RISD.
THE OYSTER BLOCKS PROJECT	-Wilfried Wang, O'Neil Ford Centennial Professor in Architecture, University of Texas, Austin; Hoidn Wang Partner, Berlin.
THE HAMMAM OF ERBIL CITADEL	Layout + Design Coordination_Cara Buzzell, Sungkyu Yang
	Editorial + Communications Assistant_Toban Shadlyn
(re)MADE BY WATER	Cover Design_Ernesto Aparicio, Cara Buzzell
(IE)MADE DI WAIER	Cover Photo_Browning Cottage, Matunuck, RI_Aerial Photograph by John Supancic
	Inner Cover Photos_Markus Berger, Jeremy Wolin
T-HOUSE	Support Team_Iris Kuo
	Copyediting_Amy Doyle, Clara Halston, Jeremy Wolin
THE BLUE LINE	Printed by SYL, Barcelona
	Distributed by Birkauser Verlag GmbH, Basel P.O. Box 44, 4009 Basel, Switzerland,
ENVIRONMENTAL IDENTITY	Part of Walter de Gruyter GmbH, Berlin/Boston
A METROPOLITAN PARK OF WATER	Int AR Journal welcomes responses to articles in this issue and submissions of essays or projects for
	publication in future issues. All submitted materials are subject to editorial review. Please address feedback,
BETWEEN RESILIENCY AND ADAPTATION	inquiries, and other material to the Editors, Int AR Journal, Department of Interior Architecture,
	Rhode Island School of Design, Two College Street, Providence, RI 02903 www.intar-journal.edu,
WATER AS MEDIUM	email:INTARjournal@risd.edu
WATER AS MEDIUM	



CONTENTS

- **04** EDITORIAL
- P 08 THE SECOND LIFE OF WATER INFRASTRUCTURE Lindsay Winstead
- A TOMB THAT LIVES Alexander Ford and Nicholas Gervasi
- IN 26 RE-USE OF INDUSTRIAL HERITAGE ON URBAN WATERFRONTS Graeme Evans and Naomi House
- RE 34 THE SPATIAL DIMENSION OF WATER MANAGEMENT Kees Lokman
- CT 44 SUBAQUEOUS INTERVENTIONS FOR NON-HUMANS Michael Leighton Beaman
- L 50 A CONFLUENCE OF PAST, PRESENT, AND FUTURE Ahmed Abbas and Karen Lens
- ER 56 OBSOLESCENCE, URBAN NOMADISM AND THE NEW WORLD MALL, BANGKOK Gergory Marinic
- **5E 64** WATER AS MEDIUM IN INTERVENTIONS AND ADAPTIVE REUSE Katherine Bambrick and Brian Ambroziak
- IE 72 REUSING TRADITIONAL RURAL WATER MANAGEMENT SYSTEMS Francesco Garofalo
- Y 76 THE SÃO PAULO RIVERS CASE Anne Schraiber
- **R 82** Renzo Lecardane and Paola La Scala
- IN 88 Catherine Joseph
- M 96 ADAPTING WATER TOWERS Inge Donné and Bie Plevoets

EDITORIAL

PROJECTING CHANGE

FROM NEWPORT TO SÃO PAOLO BY WAY OF VENICE

by LILIANE WONG

5th century B.C. Greek philosopher Empedocles posited a world composed of a combination of fire, earth, air, and water. Half a century later, Plato, in his dialogue *Timaeus*, termed these as elements and associated them with forms now referred to as the Platonic solids. Fire was associated with the tetrahedron, earth with the cube, air with the octahedron, and water with the twenty-sided icosahedron. Ostensibly, these volumetric associations related to identifying traits of each element; the sharp points of the tetrahedron conjuring the heat of fire, the cloddish quality of the cube to clumps of earth and the smoothness of the many-sided icosahedron to spherical drops of water. From sustenance to survival, inspiration, memory and power, the many aspects of and about water justify its designation as the Platonic solid with the greatest number of faces.

In Volume 08, our contributing authors corroborate Plato's multifaceted depiction and provide a complex picture of this element as a catalyst for design and adaptation. Through adaptive reuse, the temporal nature of infrastructure/structures of and about water is revealed as they are brought forward in time with renewed purpose, or, in the case of Erbil, Irag, returned in time to resuscitate an important socio-cultural function. Memory and memorial of water-related events past reveal distant histories of the United States through the properties of water in its many states and its comingling with other substances. Outside the U.S., water is portrayed as a catalyst for urban development in Spain, agro-tourism for Albania and a trigger for environmental policy in Brazil. The life within the waters, too, inspire new perspectives; reinterpreted oyster habitats in the Chesapeake Bay and an unanticipated appropriation of space for today's coterie of *flâneurs* in the koi filled waters of Bangkok.

In this post-Paris Agreement era, many of our authors focus on water's role in climate change. They remind us of the force of nature and the strength of water onto Easton's Point. Co-taught by Markus Berger,

as elements to be contended with in the environment. In recognition that this is not a novel problem, recollections of water management in history not only resurrect exemplary water strategies - from the chinampas of Mexico to hydrographic basins in the American West - but also remind us that design has served and can continue to serve as a catalyst for political ideology. On the other hand, acknowledging the immensity of water as power, one author ponders a unique approach for the future in which we accept mortality and design for failure

Our authors and their representation of the many faces of water in this issue of Int AR speak to a changing world in which water plays a pivotal role. In the Department of Interior Architecture at RISD, where the focus is on the practice of adaptive reuse, we also look to understanding the changing face of reusing existing structures at the water's edge. Thanks to the generosity of the van Beuren Charitable Foundation and the Newport Restoration Foundation, graduate students of our post-professional Master of Arts (MA) in Adaptive Reuse program are focusing this spring on the changing face of heritage in Newport, RI. In this 378-year old city on the water are embodied many issues of American historic buildings and cities today, including the impact of sea level rise. With 39% of the U.S. population living on the water's edge, this is of particular relevance at Easton's Point, a 17th century settlement along the western shoreline. While this area has historically experienced extreme storms, high tides and storm surge, the National Oceanic and Atmospheric Administration (NOAA) model adopted in 2016 by the RI Coastal Resources Management Council predicts 1 foot of sea level rise by 2035. For this historic community, built on grade, the possibility of inundation is far from remote.

This year's cohort of MA graduate students will undertake to 'project change', literally and figuratively,

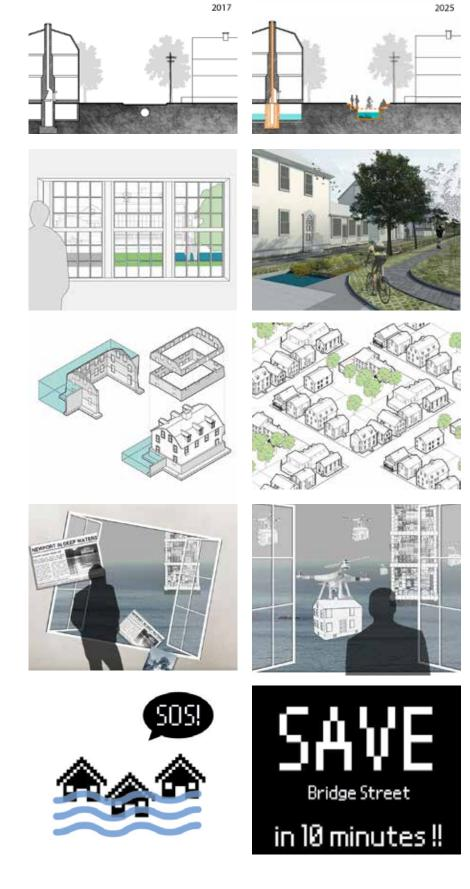
Michael Grugl and me, the project addresses Bridge Street in the Point Neighborhood and extends the wor begun in the Keeping 74 Bridge Street Above Water proj ect of our co-sponsor, Newport Restoration Foundatio (NRF). Where NRF's project focused on immediate and tangible solutions for a single historic house combatting sea level rise in the next decade, the RISD project, Projecting Change, instead focuses on raising public awareness of the effects of sea level rise on cultural heritage.

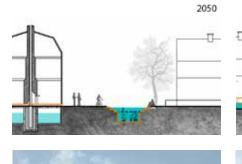
The students are conducting their investigations or issues of preservation in historic neighborhoods seriously threatened by rising sea water levels through the use of new data acquisition technology, together with state of the art visualization and processing technolog such as Augmented Reality (AR) and Virtual Reality (VF The objective in using these digital tools with virtual building models is to engage a general public, at times skeptical and inured to the dangers of climate change for waterfront heritage. The visualization of these objectives through Mixed Reality tools will allow for the creation of an immersive and interactive built environment that enables the public to 'see,' in situ, the physical effects of rising sea levels on a threatened area of Easton's Point. Through a mobile device, the citizen wil experience a neighborhood transformed in the future through proposed, virtual design interventions.

Embracing the impermanence enabled by such technology, the studio endeavors to intervene on the heritage of Newport, without encroaching upon its authenticity. Through a projection of temporary image directly onto buildings, this project aims to pose questions of the not-too-distant future of such heritage. One can 'try on' an inundated Bridge Street in 2035 wit the luxury of retreating to the Bridge Street of today. For a heritage-laden Newport threatened by sea level rise, realization, and perhaps even a call to action, may eventually come with exposure to small glimpses of th future. These glimpses will perhaps convince the publ that design interventions to heritage are no longer simply part of a privileged conversation but, rather, a new and urgent discussion that will push the boundaries of preservation and adaptive reuse. On May 26, we will host an event on Bridge Street in which Google Cardboard viewers and mixed reality markers will offe five glimpses into the possible future of this historic community. The projects - Walking on Water, Grey-Green-Blue, Memory Trace, Up-Struct and The Game provide views of Bridge Street in a future in which water is catalyst. They offer new interpretations of what it means to "protect, accommodate, retreat." We offer the same augmented reality opportunity for our readers, with directions on the following page.

My colleagues and I had the opportunity to present the work of this studio in New Orleans, Louisiana, at the 3D Digital Documentation conference of the U.S. Dept.

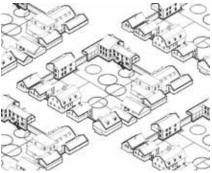
	of the Interior. In this vibrant city, more than a decade
k	after devastation by water, we spoke with members of
j-	the architectural firm of Waggoner and Ball who spear-
n	headed the multi-layered efforts for "living with water,"
	post-Katrina. While they have worked tirelessly since
	2005, there is only now talk of the implementation of the
	schemes arising from their work. This inertia is evident
	in Governor John Bel Edwards' April 19th official declara-
	tion of a state of emergency for Louisiana's coastal land
	loss, "a move he hopes will expedite a host of restoration
n	projects mired in federal permitting. In his declaration,
	the governor said that "The Louisiana coast is in a state
Э	of crisis that demands immediate and urgent action to
	avert further damage to one of our most vital resources."
gy	While many now engage in designing for the effects
R).	of water, the implications of the long time efforts of
	Waggoner and Ball speak to the need for not only design
;	but collaboration, economic initiatives, community
	engagement, education and, most of all, endurance.
	Late one afternoon we drove away from New Orleans
е	through inundated landscapes of semi-submerged trees
	to Venice, marked simply by a sign that read, "you have
	reached the southernmost point in Louisiana." The last
	community down the Mississippi River that is acces-
.l	sible by car, Venice (population of 200+ inhabitants) was
	entirely destroyed by Katrina but has since rebuilt itself
	as a floating community on buoyant foundations as well
	as buildings elevated high up above the water's reach.
	We delighted in the visible evidence of resilience, borne
	of water as catalyst.
ſУ	Today, in a world shifting beneath our feet, the
-	need for positive adaptation is not exclusive. Through
	Int AR — the RISD studio and this publication on adap-
h	tive reuse — we embrace these challenges through
	projecting our hopes for change.
,	Providence
/ e	Spring 2017
ic	opring 2017
	ENDNOTES:
	1 http://oceanservice.noaa.gov/facts/population.html
	2 Louisiana's Governor Declares State Of Emergency Over
	Disappearing Coastline," National Public Radio, April 20, 2017
r	

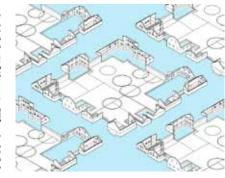


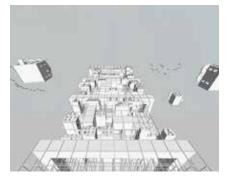















cast raise float retreat



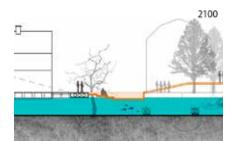
Project Change Proposals: (from top to bottom) Walking on Water, Grey-Green-Blue, Memory Trace, Up-Struct, The Game

The five projects, herein, of the RISD Master of Arts in Adaptive Reuse students offer uniquely different views for an historic community threatened by sea level rise in the next 75 years. These projects were shared with the Newport community in an augmented reality event in May 2017. The students have created virtual and augmented reality experiences for this edition of the Int|AR Journal on Water as Catalyst. To learn more about the project 'Projecting Change' and to access and activate this experience on your mobile device, please go to http://www.vbcf-risd.com

2075













MER 2017

7



Introduction


The phenomenon of waterfront architecture has, since the 1980s, focused on high profile port, dock and lake/riverside cities — from Barcelona, Liverpool, London and Venice, to Boston, Baltimore, Toronto and Montreal¹, whilst these and cities such as 'Guggenheim Bilbao' also look to iconic new buildings to reimagine their post-industrial futures. More prosaic and everyday waterside sites seldom attract this attention and investment, as either visitor attractions or as 'aesthetic anchors' to larger redevelopment projects, whether commercial, housing or culture-based. However, huge tracts of riverside industrial sites lay largely undeveloped and/or under-appreciated — from central and

THE EDGE CONDITION

RE-USE OF INDUSTRIAL HERITAGE ON URBAN WATERFRONTS: A CASE OF LONDON'S SECOND RIVER

by GRAEME EVANS & NAOMI HOUSE

The beginning of the twenty-first century has seen growing interest in how industrial heritage is considered — its contribution to our understanding of the past and its place in the evolution of landscapes and societies. Waterside architecture has a special place in cultural heritage, and in industrial heritage in particular. It offers an entry point to the waterways that fuelled both production and early mass transportation, as well as essential infrastructure to support the growth of urban populations through the provision of drinking water, sewage disposal and human-nature ecosystems. Buildings that originated as mills, pumping stations and factories have been gradually transformed into studios for artists, designers and digital industries, into arts centres and museums, as well as private residences, waterside restaurants and leisure facilities, as these previously 'private' industrial waterways open up for recreation, dwelling and commercial use.



eastern Europe, North America, mainland China, to This intersection of landscape and architecture crethe 'hidden' rivers and canals which serve major cities ates a complex and layered environment that is obsolete such as London. However, continued population growth as a space of industry, yet vibrant as a place. The watery and demand for land and brownfield development for nature of this peculiar urbanity sustains it in a desirable housing have started to make those waterfront areas continuum between past and present. The three sites that are more connected to major cities, more attractive that we encounter here all demonstrate a capacity to be for residential, culture-led regeneration and mixedrewritten, offering themselves up as spaces of intervenuse development. These heritage buildings and sites tion and re-use. Engaging with the material condition of also provide an important legacy of their industrial and the architecture, is it possible to isolate fragments that cultural production past.² Their re-use nonetheless persist into the next iterations of use and inhabitation? presents a challenge to viable redevelopment given the The remnants of the erased, which are still visible here high costs of conversion — often listed historic buildings as traces, become clues — evidence perhaps of existing in conservation areas — the particular risks (and costs) or passing design precedents; or clues to more traces as associated with their waterside location, notably flood yet un-covered. In engaging with these sites forensically prevention and subsidence, and the limited options for we operate as detectives, revealing the extraordinary re-use required in order to justify the capital investment instability, and potency of spaces and things. and ongoing revenue support.

This article offers an investigation of the lower Lee **Defining the Edge Condition** Valley and the re-use of selected waterfront industrial The River Lee, also known as London's 'hidden' or 'second heritage buildings. As an indication of the Lee Valley's river', originates in Marsh Farm in the Chiltern Hills north of London and flows for 50 miles south where it meets amenity value and industrial heritage, over thirty the River Thames at Bow Creek. With tributaries such as mills are located on the river and Lee Navigation Canal, which today represent an important physical legacy the 'New' River (constructed in 1613) 20 miles in length. and cultural heritage, alongside a network of locks and or the Lee Navigation Canal a further 28 miles, the bridges. The river creates an edge condition, simultaneriver feeds into 13 major reservoirs, which provide drinkously linking and separating the surrounding landscape ing water for a catchment area that extends over 500 and framing our experience of this obsolescent infrasquare miles of flood plain. Several of these man-made structure. These watery fragments of the past slip into reservoir areas are in the process of conversion to wetview as you descend into the valley towards the River land 'nature' reserves incorporating visitor and interpre-Thames, offering a glimpse of London's pasts, presents tive education centres, making them open to the public and possible futures. How might we identify an afterfor the first time. life for this strange environment? And what narratives The River Lee also provides a litmus test of London's can be suggested through the adaptive re-use of the industrial history and growth. Much of the City's waterfront architecture that persists? Water provides a manufacturing history is located here, plus agricultural medium for land and buildings, and mediates both production, which still serves London's population today. Industries such as gravel and mineral extraction, metas it flows over time and space, eroding and reshaping the built and natural environment as it goes. alwork, ordnance (weaponry, e.g. Lee-Enfield rifle), early

Rewriting cultural identity

'If an original building is considered as a first discourse that conditions future formal discourses to be inscribed of which is visible in wharf, mill and dockside buildings.⁵ upon it, then remodeling can be conceived of as rewriting...as writing over, as underlining, as partially erasing, as interstitial writing (writing between the lines), as a way of qualifying, accentuating, quoting, commenting developments on the revalorised waterfronts. Since upon, as digression, interlude, or interval, as a way of the 1980s, an increasing number of artists have worked writing parenthetically, of setting off by punctuation, as from studios along the river, attracted by their low cost, a new form for an old story.'3 Within the context of urban large loft style spaces and the promise of an alternative regeneration and re-use it is useful to understand the lifestyle/environment, as well as the inspiration derived Lee Valley as a palimpsest landscape both in terms of its from this watery post-industrial landscape. topography and with regards to the architectural heri-The Lee Valley is also significant within the topogtage that punctuates it — '...palimpsest landscapes...are raphy of London. Once the border between Viking and not only the material expressions of physical and human Saxon Kingdoms, today borough boundaries are drawn processes at work over different spatial and temporal down the middle of the river with the left bank in a separate jurisdiction from the right. As a flaw in the scales, they also capture aspects of the nonmaterial expressions of cultural identity and sense-of-place.'4 urban landscape it separates and divides much of the

Millstones and wheels, House Mill at Three Mills Island

TV set production, the first plastic (Parkene), brewing, sweets factories, furniture-making, textiles, were all served by the working river transport system, the legacy The Lee Valley has therefore been a source of innovation and industrial production throughout this time, now represented by creative industries, new housing and leisure



eastern reaches of the city from the rest of London. As an extended threshold, the Lee Valley is a place of otherness, where the water operates as an acoustic buffer zone, softening the edges of urbanity, and operating as a portal into another world. This liminal landscape represents what Solà-Morales describes as 'terrain vague' - 'strange places (that) exist outside the city's effective circuits and productive structures'6- a concept that Barron and Mariani extend — 'terrain vagues act variously as refuges, mirrors, and memento mori... As counter-spaces, terrain vagues are also containers of a fragmented shared history, illuminating the imperfect process of memory that constantly attempts to recall and reconstruct the past.⁷ Employing this metaphor we suggest that the Lee Valley is itself a terrain vague, simultaneously of London yet apart from it. Here the presence of the past is experienced as a heightening of the senses — a tuning in to the uncanny quality of place.

Towards a meaning of place

Norberg-Schulz describes the genius loci as the sense that people have for a place, while he considers the

traditional form of buildings and cities as the basis for understanding this symbolic value.⁸ As he later observes: 'the structure of a place is not a fixed, eternal state. As a rule places change, sometimes rapidly. [A]ny place ought to have the 'capacity' of receiving different 'contents'... A place which is only fitted for one particular purpose would soon become useless.'9 Indeed the meaning of places should not reside with professionals alone, but with the people who have used, occupied and constructed their own meanings from them. As Bluestone maintains, 'we need a system for taking measure of and working with the reception side of cultural heritage ... conservators can take an active role, however they also need to be open to the possibility that the places they conserve for one purpose may take on very different meanings over time.'¹⁰

In The Secret Lives of Buildings, Hollis suggests that 'The life of [a] building is both perpetuated and transformed by the repeated act of alteration and re-use.¹¹ In practice, this alteration can be gradual or punctuate long periods of sustained single use (e.g. milling, pumping). In the waterside architectural re-use

the potential for new spatial typologies in this rapidly case studies reviewed here, the intermediate and planned adaptations have been conceived and executed changing part of London, their attempts to address with the input of former workers, such as retired dockthe edge condition revealed themselves through a range workers, millwrights (originally a specialized carpenter of interventions that often looked to exploit water, either with knowledge of gear ratios, driveshaft speeds etc.), as the focus of the project narrative, or as a contingent local historians, water utility workers and heritage part of the urban landscape into which these narratives volunteers who act as the stewards of, and interface were inserted. with, the public over access to the sites. New occupants, The three buildings that we focus on here all notably practicing artists and architects, have also represent examples of spaces that have endured and played an important role in the adaptation and usage experienced intensive historic industrial (including of these buildings, particularly in the 'meanwhile' and water utility) use, and change of use, followed by sigself-build stage of their reincarnation and in the reinternificant periods of redundancy and decline, and today, pretation of their past. Students of Interior Architecture reoccupation and adaptation. And our reading of these places engages the slow look, utilizing peripheral also provide a speculative insight into the possibilities of context-driven design projects, and this article incorvision to attend to the lost details of these environporates schemes developed as part of final year work sited in these waterside heritage buildings.

Speculative Interventions

Using the lower Lee Valley as a site-specific context for a year-long study of the edge condition, a design brief looked to explore the complex social needs of incoming populations, and long-term inhabitants and businesses. Testing and exploring the potentially divergent needs of these groups, the proposals sought to accommodate either a duality of purpose through meantime projects, or to reconcile differing modes of occupancy and use through more permanent interventions. Testing



The Sinking Future Post Apocalyptic Flood Survival Centre

- ments. As Pallasmaa suggests, '[t]he very essence of the lived experience is moulded by hapticity and peripheral, unfocussed vision. Focussed vision confronts us with the world, whereas peripheral vision envelops us in
- the flesh of the world.'12 Situated within 'an emergent forensic sensibility, an object-oriented juridicial culture immersed in matter and materialities,'¹³ our analyses encounter the Lee Valley through the following buildings:
- The Marine Engine House at Walthamstow Reservoirs, 'Wetlands'
 - The White Building on the Lee Navigation Canal, Hackney Wick
 - Three Mills at Bromley-by-Bow on the River Lee

Adaptive Practices

The Marine Engine House, located between several Reservoirs at Walthamstow, is an example of Victorian civic utilitarian architecture. Constructed in 1894 as the Ferry Lane Pumping Station, it was designed by East London Waterworks Company's Architect, H. Tooley and Chief Engineer, Sir William Booth Bryan. The building is no longer in use and has been derelict for several years.

Consisting primarily of a two-storey building — the Engine House — with a single storey building attached to its northern side, there is a further parallel single storey building to the west, which includes the base of a now-demolished chimneystack.

Constructed in brick, the Engine House was designed in the simplified Italianate style much used for Victorian industrial buildings, with semi-circular heads to all of the principal door and window openings. There is also a relatively elaborate string course at mid-height and a highly detailed cornice to the two-storey section, with less elaborate details to the single-storey adjacent structures.

The roof of the Engine House is finished in plain clay tiles with extensive use of patent glazed rooflights and ridge lights in the single storey sections, and is pitched at around 45 degrees, half-hipped at its northern and southern ends. Doors and window frames are in painted softwood. Despite the missing chimney, and some external alterations, the building is still an imposing piece of Victorian industrial architecture. The Engine House, and the Pump Room at the extreme northern end of the building, both have interesting interiors — in the latter case this authenticity is enhanced by the remnants of its utilitarian past, with derelict equipment surviving redundancy prior to conversion.

These silent artefacts represent an important feature of industrial heritage 'consisting of remains of industrial culture which are of historical, technological, social, architectural or scientific value, including machinery, buildings, factories, mills, workshops, sites, mines, warehouses, stores.'¹⁴ The renovation of the Marine Engine House plans to open up this abandoned edifice for the public and other users of the wetlands, transforming the Triple Engine Room, the Boiler House and the Turbine Room into a visitor centre, with exhibition spaces, education facilities and a cafe. The Marine Engine House is located at the centre of a new network of path and walks and the existing reed bed areas are being extended to diversify and increase the habitat, which, it is hoped, will attract a wide variety of new species to the site.

What is curious about the Marine Engine House, and indeed many of the buildings that extend through the Lee Valley, is that they were designed to house machinery and goods, rather than for human occupation. Adaptive practices read and interpret buildings in order to establish valid modes of intervention, but how can these practices respond to the material fragments of the past if these fragments bear witness to the sentience of objects rather than to the absent presence of human subjectivity?

The 'watery' fragments of the Marine Engine House that are imaged here evidence something akin to the 'vibrancy' of things, rather than human inhabitation, and suggest that objects and buildings have an agency independent of ourselves.

From the expansive reservoir and marshes of the Lee Valley, the river and canal system run south, supporting colonies of canal boats, waterside housing, residual industry, and parks and recreational areas. At Hackney Wick & Fish Island it bounds a long established urban settlement, an edge community descended from the former industrial and working river folk. Here a legacy of industrial buildings, wharfs and warehouses sits amongst largely social housing and new waterfront apartments, which have emerged as the East End docklands regeneration and transport system spread north up the Lee Valley.

The White Building, Hackney Wick, was built in 1897 by Clarnico, the confectioner, as a chocolate factory for the roasting and processing of imported cocoa beans brought from the docks by barge. Today the building serves as a mixed-use 'creative lab' with studio space for practicing artists, a residency space, community meeting room, an event space, and a waterside craft brewery & pizzeria. As Farley and Symmons observe: 'many and varied are the balconied canalside apartments and floating restaurants emerging from dark stretches of urban waterways.'¹⁵

From Fish Island, the canal and river run close together until they reach the tidal zone as the Lee finally flows into the River Thames at Bow. Here, Three Mills Island is located, built to exploit the ebb and flow of the river and driving a series of mills housed in a complex of buildings.

At the Three Mills Bow, the House Mill is a Grade 1-listed eighteenth century tidal mill set on the River Lee at Bromley-By-Bow in east London. The Mill was built on a pre-Domesday site in 1776, replacing an earlier mill located between two houses occupied by the miller and his family. Water mills were known in Roman times and were normally operated by the flow of a river. The Domesday Survey (the Domesday Book is a manuscript record of the "Great Survey" of much of England completed in 1086 by order of King William the Conqueror) recorded eight tidal mills in this area. They provided flour for the bakers of nearby Bow, who supplied bread to the City of London. In 1588, one of the two remaining mills was described as a gunpowder mill.¹⁶ In 1728, Three Mills was bought by Peter Lefevre, a Huguenot, who operated the mills in conjunction with an adjacent distillery. The company also had its own carpenters, coopers and managed a large piggery fed on waste products gleaned from the mills various operations.

Built across the River Lee, the Mill operated by

trapping the sea and river water at high tide to turn the water wheels on the ebb. The outflowing water turned four large wheels driving twelve pairs of millstones. These four wheels and six of the pairs of millstones survive together with other historic machinery inside t building today.

The House Mill is now the oldest surviving and large est tidal mill in the UK and represents the qualities of both pre-industrial and industrial periods. Although milling ceased in 1941 after the area was bombed during the Second World War, the mill today functions as a low-key heritage visitor attraction with adjoining buildings occupied for film, theatre and creative indus tries — a growing typology of use for larger industrial heritage buildings, otherwise destined for private residential occupancy. A timber framed building, the Hous Mill, is clad in brick on three sides and has a doubledridged, steep roof with 12 dormer windows lighting its two attic storeys.

All buildings on the Three Mills site were partially restored and converted over a ten-year period by Julia Harrap Architects between 1989-1997. Minimal intervention led to sophisticated structural repairs to these timber frames using complex scarf joints and flitch plate reinforcement, including the repair and restoration of the fabric and the waterways below the building. The interior provides an insight to the world of the preturbine age of milling.

Water as a medium and mediator

In the three examples of adaptive re-use described, actual and speculative, water is both a medium -historically drawn to pump clean water for consumption, to drive millstones and transport raw materials for manufacture — and also a mediator between land and water, between territories or 'edges', and between time and space. On the one hand, the sense of place that these architectural representations evoke offers an insight to their utilitarian past, whilst their adaptation — pragmatic, functional and speculative — seeks to engage with present and future uses, and the values attached to these waterside structures. These building and their locales can be seen as heterotopian,¹⁷ rather than understood in terms of a dialectical utopian/dyst pian conflict between nostalgia and sentimentality, and decline through redundancy, neglect and gentrification. In this sense, their flexiblity and fluidity, where water again defines their re-use through wetlands nature reserve, mill heritage centre, or post-industrial creative industrial workspace, reveal their palimpsest nature, but this layering leaves enough in each case to detect the traces and meanings from their past purpose and heritage.

ne 1	ENDNOTES: 1 Richard Marshall, Waterfronts in Post-Industrial Cities (London: Spon, 2001)
the	2 Graeme Evans, "The Lee Valley: an industrial river system and heritage landscape". In <i>Patrimonie Paesaggi : Costruiti Dall'acqua</i> . Edited by Margherita Vanore, Milano: Mim Edizioni Srl-Udine, 2016, (90-101).
g- h	3 Rodolfo Machado, "Toward a Theory of Remodelling — Old Buildings as Palimpsest", <i>Progressive Architecture</i> , 11, 76, (1976), 48
S-	4 Jasper Knight, "Development of Palimpsest Landscapes", 2012, http://serc.carleton.edu/68942, accessed 16 December 2016. 5 Jim Lewis, London's Lee Valley: Britain's Best Kept Secret
i- se	(Chichester: Phillimore & Co), 1999. 6 I. De Solà Morales, "Terrain Vague". In <i>Anyplace</i> , Edited by Cynthia C. Davidson, Cambridge, MA: MIT Press, (1995), 118-123. 7 Patrick Barron and Manuela Mariani, Terrain Vague: Interstices
5	at the Edge of the Pale (London: Routledge, 2013), 1-2. 8 Christian Norberg-Schulz, Genius Loci: Towards a Phenomenology of Architecture (New York: Rizzoli, 1985), 33–35.
an - se	9 Christian Norberg-Schulz, "The phenomenon of place", in Kate Nesbitt, ed., <i>Theorizing a new agenda for architecture: an</i> <i>anthology of architectural theory 1965-1995</i> (New York: Princeton Architectural Press), 1996, 422.
ion 9-	10 Daniel Bluestone, "Challenges for Heritage Conservation and the role of Research on Values" In: <i>Values and Heritage</i> <i>Conservation</i> , edited by Erica Avrami, Randall Mason, Marta de la Torre (Los Angeles: The Getty Conservation Institute, 2000), 67.
	11 Ed Hollis, The Secret Lives of Buildings: From the Parthenon to the Vegas Strip in Thirteen Stories (London: Portobello Books), 2010.
	12 Juhani Pallasmaa, The Eyes of the Skin (Chichester: J. Wiley & Sons, 1996), 10
	13 Eyal Weizman, Forensic Architecture: Notes from Fields and Forums, Kassel: <i>Documenta</i> Series 062, 13.
-	14 TICCIH (The International Committee for the Conservation of the Industrial Heritage), Industrial Heritage Re-tooled: The TICCIH guide to Industrial Heritage Conservation. Lancaster: Carnegie. 2012, p.236.
es S	15 Michael Symmons Roberts & Paul Farley, Edgelands (London: Vintage, 2012), 118.
ngs er to	16 Brian Strong, "A tidal mill tale", <i>Journal of the Islington</i> Archaeology & History Society, 4, 1 (2014), 16–17.
to-	17 Michael Foucault, "Of Other Spaces: Utopias and Heterotopias", Architecture, Mouvement, Continuité, 5, 1984: 46 – 49.

PROJECT CREDITS. INFORMATION AND BIBLIOGRAPHIES

FDITORIAL

Project Name_Projecting Change

Image Credits: Neethi Abraham, Angelica Carvahales, Udeeta Jain, Mengran Jiang, Vinoti Kabara, Krishna Lingutla, Sneha Mathreja, Hana Mehta, Gloria Ramirez, Eshank Rishi, Eder Romero, Yinghua Tan, Rohit Vantaram, Ananya Vij, Plub Warnitchai, Mengyue Zhou

BREATHE, LOOK, STAND UP

Project Name 01_ DC ExchangeProject_Site_ McMillan Slow Sand Filtration site_Location_Washington DC_New use 01_Community center, marketplace, performance_ Project Name 02_ People's Liberation Army No. 1102_ Location_ Shenyang China_ Original architect_ Communist Party China_ Rehabilitation architect_ META-Project_ New use 02_ Exhibition space, mini theatre

Image Credits_ Figure 01,02, 08_ McMillan slow sand filtration site, Washington, DC, Lewis Francis; Figure 03 – 07_ Public Folly, Shenyang, China, META-Project; Figure 09_ Courtesy of Lindsay Winstead

BIBLIOGRAPHY:

- Burian, S., J. Stephan Nix, Robert E. Pitt, S. Rocky Durrans. "Urban Wastewater Management in the United States: Past, Present, and Future". Journal of Urban Technology 7, no. 3 (2010): 33-62, https://dx.doi.org/10.1080%2F713684134.

- Cartwright, M. "Aqueduct — Definition." Ancient History Encyclopedia. 2012. http://www.ancient.eu /aqueduct/ (accessed September 5, 2016).

- EHT Traceries, Inc. "McMillan Slow Sand Filtration Plant." Historic Preservation Report for the Proposed Redevelopment of the McMillan Slow Sand Filtration Plant. 2010.
- Greenberg, S. Invisible New York: The Hidden Infrastructure of the City. London: The Johns Hopkins Press Ltd. 1998.

- Harper, D. "Infrastructure." Online Etymology Dictionary. http:// dictionary.reference.com/browse/infrastructure (accessed January 10, 2014).

- Hobsbawm, E. The Age of Revolution: Europe 1789-1848. United Kingdom: Weidenfeld & Nicolson Ltd. Vintage Books, 1962 - Jacobsen, T., and L. Seton. Sennacherib's Aqueduct at Jerwan. University of Chicago Press: Oriental Institute Publication. 1935. - META-Project. "Public Folly — Water Tower Renovation PR Text." Dongcheng District, Beijing: August 5, 2013. September 3 2016

- META-Project. "Water Tower Renovation — Industrial Heritage Reuse." December 2012. http://www.meta-project.org/ projectdetail?projectQueryCon.id=47&select=2,1 (accessed September 3, 2016).

- Metcalf, L.; Harrison P. Eddy. "American Sewerage Practice." New York: McGraw-Hill. Vol. I, Design of Sewers, 1914. - "Public Folly — Water Tower Renovation / META - Project." ArchDaily. August 20, 2013. http://www.archdaily.com/417034/

public-folly-water-tower-renovation-meta-project/ (accessed September 3, 2016). - "Reference Terms - Infrastructure." ScienceDaily, 2006.

https://www.sciencedaily.com/terms/infrastructure.htm. - Rodda, J. C. and Lucio Ubertini. "The Basis of Civilization — Water Science?" International Association of Hydrological Sciences, 2004.

- Staley, Cady; George S. Pierson. The Separate System of Sewerage, Its Theory and Construction. New York: D. Van Nostrand Co. 1891.

THE TEARS OF THE U.S.S. ARIZONA

Project Name_ A tomb that lives; Location_ Pearl Harbor, Hawaii

Image Credits_ Figure 01_ View of USS ARIZONA taken from Manhattan Bridge on the East River in New York City on its way back from sea trials. December 25, 1916, Library of Congress Prints and Photographs Division Washington, D.C. 20540 USA http://hdl.loc.gov/loc.pnp/pp.print; photographer_Enrique Muller, Jr. / E. Muller; 1916; Wikimedia; Figure 02_ A TOMB THAT LIVES Monument proposal, illustration by author; Figure 03_An aerial view of the USS Arizona Memorial, U.S. Navy photo by Photographer's Mate 3rd Class Jayme Pastoric, Wikimedia

BIBLIOGRAPHY

- Henderson, S. "Submerged Cultural Resources Study, USS Arizona Memorial and Pearl Harbor National Historic Landmark". Santa Fe, NM: Submerged Cultural Resources Unit.

- Shapiro, T. "Arizona Memorial Seen as a Dedication to Peace". Honolulu Star Bulletin. May. 2002. Southwest Cultural Resources Center. 1989. "Section IV: Biofouling and Corrosion Study."

Stille, M., and A. Hook. Yamamoto Isoroku: Leadership, Strategy, Conflict. Oxford: Osprey. 2012.

- Stillwell, P. Battleship Arizona: An Illustrated History. Annapolis, MD. Naval Institute. 1991.

- The National World War Two Museum, New Orleans. "The

D-Day Invasions in the Pacific". December 2001. http://www. nationalww2museum.org

- U.S.S. Arizona Preservation Project 2004, "Baseline Environmental Data Collection." http://128.146.17.149/previous-programs/Arizona/ Legacy_2.html (accessed 10 December, 2016).

THE EDGE OF CONDITION

Project Name 01_ Three Mills_ Bromley-by-Bow_ River Lee_ London, England_ Project Name 02_ The White Building_ Lee Navigation Canal_ Hackney Wick_Stratford, England,_Project Name 03_The Marine Engine House_ Wlathamstow Reservoirs

Image Credits_ All images courtesy of the authors; Figure 01, 02_Three Mills Island, London_ Figure 03_ White Building_ Hackney Centre Wick_ Stratford_ Figure 04_ The Sinking Future Post Apocalyptic Flood Survival Centre.

BIBLIOGRAPHY:

- Bluestone, Daniel. "Challenges for Heritage Conservation and the role of Research on Values" In Values and Heritage Conservation, ed. Erica Avrami, Randall Mason, Marta de la Torre. Los Angeles: The Getty Conservation Institute, 2000.

- Evans, Graeme. "The Lee Valley: an industrial river system and heritage landscape". In Patrimonie Paesaggi : Costruiti Dall'acqua, ed. Margherita Vanore, 90-101. Milano: Mim Edizioni Srl-Udine, 2016. - Foucault, Michael. "Of Other Spaces: Utopias and Heterotopias," Architecture, Mouvement, Continuité. 5, 1984, 46 - 49. - Hollis, Ed. The Secret Lives of Buildings: From the Parthenon to the Vegas Strip in Thirteen Stories. London: Portobello Books, 2010. - Knight, Jasper. "Development of Palimpsest Landscapes", 2012, http://serc.carleton.edu/68942, (accessed December 16, 2016.) - Lewis, Jim. London's Lee Valley: Britain's Best Kept Secret. Chichester: Phillimore & Co, 1999.

- Machado, Rodolfo. "Toward a Theory of Remodelling — Old Buildings as Palimpsest." Progressive Architecture. 11, no. 76, (1976): 48.

- Marshall, R. Waterfronts in Post-Industrial Cities. London: Spon, 2001.

- Norberg-Schulz, Christian. Genius Loci: Towards a Phenomenology of

Architecture. New York: Rizzoli, 1985.

- Norberg-Schulz, Christian. "The phenomenon of place." In Theorizing a new agenda for architecture: an anthology of architectural theory 1965–1995. ed. Kate Nesbitt. New York: Princeton Architectural Press, 1996.

- Pallasmaa, Juhani. The Eyes of the Skin. Chichester: J.Wiley & Sons, 1996.

- Solà-Morales, I de. "Terrain Vague." In Anyplace. ed. Cynthia C. Davidson. 118-123. Cambridge: MIT Press, 1995.

- Strong, Brian. "A tidal mill tale." Journal of the Islington

- Archaeology & History Society 4, no. 1 (2014): 16-17.
- Symmons Roberts, Michael & Paul Farley. Edgelands. London: Vintage, 2012.

- TICCIH (The International Committee for the Conservation of the Industrial Heritage), Industrial Heritage Re-tooled: The TICCI guide to Industrial Heritage Conservation. James Douet (ed.) Lancaster: Carnegie. 2012. 236.

- Weizman, Eyal. Forensic Architecture: Notes from Fields and Forums. Kassel: Documenta. Series 062.

BACK TO THE FUTURE

Image Credits_ Figure 01_ The Big U, Courtesy of Bjarke Ingels Group; Figure 02, 03, 05) by Julia Casol; Figure 04_ Courtesy of H+N+S Landscape Architects; Figure 06_ Dijkdoorbraak bij Bemme 1799, Christiaan Josi, naar Jacob Cats (1741 - 1799), 1802, source: Riiksmuseum. Amsterdam

BIBLIOGRAPHY:

81 – 9

- de Vries, J. "The Netherlands and the polder model: Questionir the polder model concept." BMGN — the Low Countries Historica Review 129, no. 1 (2014): 99-111.

- Dutch Water Authorities. 2015. Water Governance: The Dutch Water Authority Model. URL: http://www.dutchwaterauthorities. com/wp-content/uploads/2015/05/Water-Governance-The-Dutch-Water-Authority-Model1.pdf (accessed August 30, 2016) - Gunn, C. "Acequias as Commons: Lessons for a Post-Capitalist World." Review of Radical Political Economics 48, no. 1 (2016):

- Lewis, M. E., and Craig L. Torbenson. "Cultural Antecedents of

J. W. Powell's Arid Lands Report." Journal of Geography 89, no. 2 (1990):74-80

- Lokman, Kees. "Dam[ned] landscapes: Envisioning fluid geographies." Journal of Architectural Education 70, no. 1 (2016) 6-12.

- Lokman, K. "Exploring a New Paradigm: Water management in Mexico City." Topos: European Landscape Magazine, no. 96 (2016b): 44 - 50.

- Lokman, K. "Progressive Pragmatism: The Next Generation of Dutch Landscape Design Practices." Proceedings of the Cracow Landscape Conference, (2016c): 19 – 28. http://www.clc.edu.pl/ wp-content/uploads/2016/09/VOL_1_CLC2016.pdf

- Merlín-Uribe, Yair, et al. "Environmental and Socio-Economic Sustainability of Chinampas (Raised Beds) in Xochimilco, Mexic City." International Journal of Agricultural Sustainability 11, no. 3 (2013): 216.

- Parsons, J. R. "Political implications of prehispanic chinampas agriculture in the Valley of Mexico." In H.R. Harvey (ed.) Land and politics in the Valley of Mexico. A two thousand year perspective. Albuquerque: University of New Mexico Press, 1997 - Powell, J. W. Report on the lands of the arid region of the United States: With a more detailed account of the lands of Utah with maps. Washington, DC: Government Printing Office, 1878.

" International Journal Of The Commons 9, no. 1 (2015):
jem. "A common-pool resource experiment in acequia " International Journal of the Commons 9 (1) (2015):
Dutch new worlds: Scenarios in physical planning and Netherlands, 1970–2000. Rotterdam: 010 Publishers,
lliam T., Robert S. Santley, and Jeffrey R. Parsons. The co: The Ecological Processes in the Evolution of a ew York: Academic Press, 1979.
, M. "Acequia Culture and the Regional Food
te Gulch. URL: <u>https://coyotegulch.blog/2016/10/16/</u> ure-and-the-regional-food-system-miguel-
accessed November 15, 2016).
, and D. Shrubsole. "Modern Water Ethics: Implications vernance." <i>Environmental Values</i> , vol. 22, no. 3 (2013):
, P., B. Canabal-Cristiani, and G. Burela-Rueda. "Urban griculture: The Paradox of the Chinampa System in Agriculture and Human Values 11, no. 1 (1994): 37 – 46. M. "Forced Solidarity: Maintenance of
aces Along the North Sea Coast in the Early Modern comment and History 21, no. 3 (2015): 319 – 350. A River Running West: Reflections on John Wesley al of Cultural Geography 26, no. 2 (2009): 113 –126.
n, Chris, et al. "Taming Global Flood Disasters. Lessons Dutch Experience." <i>Natural Hazards</i> 65, no. 3 (2013):
BLOCKS PROJECT The Oyster Blocks Project
_ Figure 01 – 07_ courtesy of the author
Y: esign Versus Non-Design," <i>Oppositions</i> , no. 6 (1976). , F. Steimle, and R. Stone. "Evolution of Marine Artificial ment — A philosophical Review of Management". <i>Gulf of</i> the 16, no. 1 (1998). Geology of Mankind," <i>Nature</i> 415 (2002).
eanic and Atmospheric Association. "Ocean Pollution"
baa.gov/resource-collections/ocean- pollution.
baa.govresource conections/ocean politicion.
a 12, 2017). 3. "Humans as Geologic Agents: A Deep-time Geology 33, no. 3 (2003).
n 12, 2017). 3. "Humans as Geologic Agents: A Deep-time Geology 33, no. 3 (2003).
n 12, 2017). 3. "Humans as Geologic Agents: A Deep-time Geology 33, no. 3 (2003). M OF ERBIL CITADEL
n 12, 2017). 3. "Humans as Geologic Agents: A Deep-time Geology 33, no. 3 (2003). M OF ERBIL CITADEL Hammam of Erbil; Location_ Erbil, Iraq
n 12, 2017). 3. "Humans as Geologic Agents: A Deep-time Geology 33, no. 3 (2003). M OF ERBIL CITADEL Hammam of Erbil; Location_ Erbil, Iraq Figure 01 – 04_ courtesy of the authors
n 12, 2017). 3. "Humans as Geologic Agents: A Deep-time Geology 33, no. 3 (2003). M OF ERBIL CITADEL Hammam of Erbil; Location_ Erbil, Iraq
n 12, 2017). 3. "Humans as Geologic Agents: A Deep-time Geology 33, no. 3 (2003). M OF ERBIL CITADEL Hammam of Erbil; Location_ Erbil, Iraq . Figure 01 – 04_ courtesy of the authors Y: A. Urban renewal for Erbil Citadel: tafseer office Erbil A. Popular bathrooms in Erbil between past and ern Discussion (2014).
n 12, 2017). 3. "Humans as Geologic Agents: A Deep-time Geology 33, no. 3 (2003). M OF ERBIL CITADEL Hammam of Erbil; Location_ Erbil, Iraq . Figure 01 – 04_ courtesy of the authors Y: A. Urban renewal for Erbil Citadel: tafseer office Erbil A. Popular bathrooms in Erbil between past and
 12, 2017). 3. "Humans as Geologic Agents: A Deep-time Geology 33, no. 3 (2003). 4 OF ERBIL CITADEL Hammam of Erbil; Location_ Erbil, Iraq Figure 01 – 04_ courtesy of the authors Y: A. Urban renewal for Erbil Citadel: tafseer office Erbil A. Popular bathrooms in Erbil between past and ern Discussion (2014). D. Highlights of Erbil Citadel. Erbil: Government
 12, 2017). 3. "Humans as Geologic Agents: A Deep-time Geology 33, no. 3 (2003). 4 OF ERBIL CITADEL Hammam of Erbil; Location_ Erbil, Iraq Figure 01 – 04_ courtesy of the authors Y: A. Urban renewal for Erbil Citadel: tafseer office E A. Popular bathrooms in Erbil between past and ern Discussion (2014). D. Highlights of Erbil Citadel. Erbil: Government of Erbil High commission of Erbil Citadel Revitali ammam – Herbestemming als brug naar de toeka

by Kurdistan archaeologists syndicate. Second year, no. 2 (2008): 140-141.

- MacGinnis, J. Erbil in the Cuneiform sources. Erbil: Ministry of Culture and Youth, Kurdistan Regional Government (2013). - Musatafa, M.J. Art of Decoration and Ornaments on the Stone in Erbil: University of Salahaddin-Erbil in partial fulfillment of the requirements for the degree of M.A.in Islamic Archaeology, 2011. - Plevoets, B. & K. Van Cleempoel. "Adaptive reuse as an emerging discipline: an historic survey," In Reinventing architecture and interiors: a socio-political view on building adaptation, ed. G. Cairns, 13 – 32. London: Libri Publishers, 2013. - Resul, E. Erbil, a historical study of Erbil's intellectual and political Role. Cultural Centre of the Ministry of Culture — the Kurdistan Regional Government publications (2005). - Yaraly, B. So do not forget Arbil: tafseer office of publishing & advertising / Erbil (2001).

(re)MADE BY WATER

Project Name_ New World Mall, Bangkok, Thailand

Image Credits_ All images courtesy of the author; Figure 01_ Mall; central court, Photograph by Perfect Lazybones; Figure 02_ Floating market in Bangkok, Photograph by Georgie Pauwels: Figure 03_ Mall, escalators, Photograph by Olga Saliy: Figure 04_ Mall, koi, Photograph by Olga Saliy; Figure 05_ Mall, escalators, Photograph by Olga Saliy.

BIBLIOGRAPHY:

- Behnke, A. Angkor Wat. Minneapolis: Twenty-First Century Books, 2008.

- Benjamin, W. and M. Jennings. The Writer of Modern Life: Essays on Charles Baudelaire. Cambridge, MA: Belknap Press, 2006.

- Bharne, V. The Emerging Asian City. London: Routledge, 2013. - Bharne, V. and K. Krusche. Rediscovering the Hindu Temple: The Sacred Architecture and Urbanism of India. Newcastle-upon-

Tyne: Cambridge Scholars Publishing, 2012. - Budziak, A. Text, Body and Indeterminacy: The Doppelganger Selves in Pater and Wilde. Newcastle-upon-Tyne: Cambridge Scholars, 2008.

- Burke, P. The New Cambridge Modern History: Volume 13. Cambridge: Cambridge University Press, 1979.

- Byrnes, Mark. "Removing Fish from a Surreal Abandoned Shopping Mall," The Atlantic, January 16, 2015.

- Foucault, M., and Miskowiec, J. "Of Other Spaces." Diacritics 16, no. 1 (1986): 22 – 27.

- Fredrickson, Terry. "Bangkok's hidden fish pond," Bangkok Post, July 1, 2014.

- Goldstein, Sasha. "Abandoned Bangkok shopping mall Becomes incredible koi pond after years of neglect," New York Daily News, July 1, 2014.

- Grossman, N. Chronicle of Thailand: Headline News Since 1946. Paris: Editions Didier Millet, 2009

- Hadjiyanni, T. "Rethinking Culture in Interior Design Pedagogy: The Potential Beyond CIDA Standard 2g," Journal of Interior Design 38, no. 3 (2013).

- Heberle, L. and S. Opp. ed. Local Sustainable Urban

Development in a Globalized World. London: Routledge, 2008. - Hill, C. South Asia: An Environmental History. Santa Barbara: ABC-CLIO Publishing, 2008.

- Kongarchapatara, B., and R. Shannon. "Transformations in Thailand's Retailing Landscape: Public Policies, Regulations, and Strategies" in Retailing in Emerging Markets: A Policy and Strategy Perspective, ed. Malobi Mukherjee, Richard Cuthbertson, Elizabeth Howard. New York: Routledge.

- Lefebvre, H. Critique of Everyday Life, Volume II. Brooklyn: Verso, 2002.

- Leslie, E. "Ruin and Rubble in the Arcades," in Walter Benjamin and the Arcades Project, ed. Beatrice Hanssen. London: Bloomsbury, 2006.

- McDonough, T. Guy Debord and the Situationist International: Texts and Documents. Cambridge: The MIT Press, 2004.

- Peng, H. Dandyism and Transcultural Modernity: The Dandy, the Flaneur, and the Translator in 1930s Shanghai, Tokyo, and Paris. London: Routledge, 2015.

- Pleasance, Chris. "Splashing out at the shops: Hundreds of fish take over abandoned Thai mall after it's Flooded." Daily Mail, June 26.2014.

- Sobocinska, A. "The Expedition's Afterlives: Echoes of Empire in Travel to Asia." In Expedition into Empire: Exploratory Journeys and the Making of the Modern World, ed. Martin Thomas. New York: Routledge, 2015.

- Turnbull, D. "Soc. Culture: Singapore." In The Architecture of Fear, ed. Nan Ellin. New York: Princeton Architectural Press, 1997. - Vidler, A. The Architectural Uncanny: Essays in the Modern

Unhomely. Cambridge: The MIT Press, 1994.

- Wancharoen, Supoj. "Fish pulled from New World pond." Bangkok Post. January 13, 2015.

- Wancharoen, Supoj. "A New World fish pond." Bangkok Post, June 30, 2014.

T-HOUSE

Project Name_T-HOUSE, theoretical project; Location_ Hains Point, Washington, D.C.

Image Credits_ Figure 01 - 08_ courtesy of the authors

BIBLIOGRAPHY:

- Bell, Catherine. Ritual: Perspectives and Dimensions. New York: Oxford University Press, 1997.

- DeFerrari, John. "The Vanished Teahouse at Hains Point."

Paper presented at the 40th Annual Conference on DC Historical Structures, Washington, D.C., November 14-17, 2013.

- "EPA, D.C. Area Students Officially Launch World Water

Monitoring Day 2008." US Newswire, Alexandria, Virginia:

September 18, 2008. Ga | A185264601.

- Howes, F.N. "Tea." Review of Tea by T. Eden. Nature 4649 (1958): 1577.

- Jackson, J.R. "Tea." *Nature*, July 14, 1870: 215 – 217.

- James, H. The Portrait of a Lady. New York: Random House, the Modern Library, 1851.

- Okakura, K. The Book of Tea. Rutland, Vermont: Charles E. Tuttle Company, 1956.

- Proust, M. Swann's Way. Translated by Lydia Davis. New York:

- Sen, H. Afterword to The Book of Tea, by Kakuzo Okakura. Translated by the Urasenke Foundation, Foreign Affairs Division.

Architecture from Piranesi to the 1970s. Cambridge: The MIT Press,

2 - 4.

THE BLUE LINE

Project Name_ blue developments; Location_ Battir, Palestine; Qeparo, Albania

Image Credits_ Figure 01- illustration by author

BIBLIOGRAPHY

- De Sherbinin, A.; A. Schiller.; A. Pulsipher. "The vulnerability of global cities to climate hazards." Environ. Urban. 19 (2007): 26 - 39.

- Farmer B H "Perspectives on the 'Green Revolution' in South Asia." Modern Asian Studies 20. no. 1 (1986): 175 - 199.

- McDonald, R.I.; P. Green; D. Balk.; B.M. Fekete.; C. Revenga; M. Todd; M. Montgomery. "Urban growth, climate change, and freshwater availability." Proc. Natl. Acad. Sci. USA 108 (2011): 6312 - 6317.

- Schuetze, T.; L. Chelleri. "Integrating Decentralized Rainwater Management in Urban Planning and Design: Flood Resilient and BETWEEN RESILIENCY AND ADAPTATION Sustainable Water Management Using the Example of Coastal Image Credits_ All images courtesy of the author; Figure 01_ by author, Cities in The Netherlands and Taiwan". Water 5 (2013): 593 – 616. background_ by Aleks Dahlberg at www.unsplash.com; Figure 02_ - Shiklomnov, I. "World fresh water resources" in Water in Crisis: a by author; Figure 03, 04_ graphic by author, background_ by Frantzou guide to the World's Fresh Water Resources. edited by Gleick P.H. Fleurine: www.unsplash.com New York: Oxford University Press.

- UN, "International decade for action 'Water for life' 2005 – 2015." http://www.un.org/waterforlifedecade/scarcity.shtml (accessed November 6th, 2016).

- World DataBank, World Bank. "Rural population (% of total population)." http://data.worldbank.org/indicator/SP.RUR.TOTL. ZS (accessed November 6th, 2016).

ENVIRONMENTAL IDENTITY

Project Name 01_ Caiaques kayaks; Location_ Pinheiros River, São Paulo, Brazil; Artist_ Eduardo Srur; Project Name 02_Pets; Location_ Tietê River in São Paulo, Brazil: Artist Eduardo Srur

Image Credits_ All photos courtesy of Eduardo Srur; Figure 01_ Caiaques, kayaks, Pinheiros River, photo_ Eduardo Nicolau; Figure 02_ Caiaques, kayaks, Pinheiros River, photo_Alexandre Schneider; Figure 03_ Pets, Tietê River, photo_Eduardo Srur; Figure 04_ Pets, Tietê River, photo_ Almeida Rocha

BIBLIOGRAPHY:

- Brocaneli, Pérola Felipette. O ressurgimento das águas na paisagem paulistana: fator fundamental para a cidade sustentável. Phd diss., Universidade de Sao Paulo, 2007 - Carvalho, Fabíola Araújo de. Caminho das águas: A água na cidade de São Paulo. Sao Paulo, Revista Belas Artes 13 (2013): 1-43, url http://www.belasartes.br/revistabelasartes/?pagina =player&slug=caminho-das-aguas-a-agua-na-cidade-de-saopaulo (accessed February 25, 2017)

A METROPOLITAN PARK OF WATER

Project Name_ Metropolitan Water Park project, Location_ Saragossa, Spain

Image Credits_ Figure 01_ Bridge Pavilion & Third Millennium Bridge, Río Ebro, Zaragoza, España, Source_Pabellón Puente y Puente del Water tower in Delft (NL), photo by Christiaan Richters; Figure 03, 04, Tercer Milenio, Author_Juan E De Cristofaro from Zaragoza, España, 05_ Water tower in Brasschaat (BE), Crepain-Binst Architects, photo_ CC-BY-SA-2.0; Figure 02_Google Earth aerial view of Zaragoza, Spain; Crepain Binst; Figure 06, 07_ Water tower Sint-Jans convent, Overijssel Figure 03_ Plano topográfico de la ciudad de Zaragoza del siglo XVIII, (NL), Zecc Architects, photo_ Stijn Poelstra, http://www.stijnstijl.nl/; Wikimedia:

- Cercleux, A.-L., Mercliu F.-C., Peptenatu D. "Conversion of water towers — An instrument for conserving heritage assets." Urbanism architectura constructi 5, no. 2 (2014): 3-19. - Norberg- Schulz, C. Genius loci: Towards a phenomenology of architecture. New York: Rizzoli, 1980.

BIBLIOGRAPHY: - Ebropolis, Plan Estratégico de Zaragoza y su entorno, Zaragoza 2006 - Ezquiaga, J.M., "El lugar: Zaragoza y la Expo", Arquitectura viva 117, Pabellón de Espana Expo Zaragoza 2008, (2007).

- La Expo de Zaragoza acumula unas pérdidas de 502 millones de euros, El Periódico de Aragón, April 04, 2010.

Penguin Books, 2003.

Tokyo: Kodansha International 1td 1989

- Tafuri, M. The Sphere and the Labyrinth: Avant-Gardes and 1992.

- Thomas, F. "Tea." New England Review 33, no. 1 (2012): 82 - 87. - Wedzicha, B.L. "Tea." Nutrition & Food Science 79, iss. 6 (1979):

- Lecardane, R., G. Cimadomo. "Las grandes exposiciones en Europa1992 - 2002. Efectos duraderos sobre la ciudad y apropriación por parte de la ciudadanía", in Proceedings of International Seminar on World Events and Urban Change, Grupo de Investigación HUM-700, Siviglia, 2012.

- Lecardane, R., "Expo, ville, architecture. Lisbonne et l'héritage de l'Expo'98, in Cahiers thématiques — L'architecture et l'événement, 8 (2009) 127-135

- Martínez Ramírez, I.M., "Las estaciones del ferrocarril Zaragoza-Caminreal, vistas por sus autores, los arquitectos Luis Gutiérrez Soto y Secundino Zuazo Ugalde." Artigrama 14 (1999): 99-107.

BIBLIOGRAPHY:

- Buchanan, L., H. Fairfield, A. Parlapiano, S. Peçanha, T. Wallace, D. Watkins and K. Yourish.

- Erickson, C. "Crumple Zones in Automobiles," Sourced through the American Institute of Physics. (accessed July 28. 2015).

- Guattari, F. The Three Ecologies. 1989, Trans. Ian Pindar and Paul Sutton. New Brunswick, NJ: Athlone P, 2000. - "Mapping the Destruction of Typhoon Haiyan", The New York Times. November 11, 2013. http://www.nytimes.com/
- interactive/2013/11/11/world/asia/typhoon-haiyan-map.html - NOAA. "Storm Surge Overview", National Hurricane Center | National Oceanic and Atmospheric Administration. http://www.nhc. noaa.gov/surge/. August 27. 2015.
 - Reed, C., and N. Lister. "Parallel Genealogie." In Projective ecologies New York 2014

- Schwartz, J. "How to Save a Sinking Coast? Katrina Created a Laboratory", The New York Times | Science. August 7, 2015. http:// www.nytimes.com/2015/08/08/science/louisiana-10-years-afterhurricane-katrina.html?_r=0

- Wu, J., and W. Tong. "Ecological resilience as a foundation for urban design and sustainability", In Resilience in Ecology and Urban Design 3 (2013): 211 – 229.

WATER AS MEDIUM

Project Name 01_ Water tower in Delft, Architect_ Rocha Tombal; Location_ Delft, NL; Project name 02_ Water tower in Brasschaat, Architect_ Crepain-Binst Architects; Location_ Brasschaat, Belgium; Project name 3_ Water tower Sint-Jans convent, Overijssel; Architect_ Zecc Architects; Location_ Overijssel, NL

Image Credits_All images courtesy of the authors_ Figure 01_ typological evolution of the water tower, Source: Inge Donné; Figure 02_

BIBLIOGRAPHY:

- Van Craenenbroeck, W. Eenheid in verscheidenheid watertorens in Belgie. Brussels: NAVEWA, 1991.

COLOPHON

Ahmed Abbas holds a Bachelor Degree in Architecture from the Technical University of Avans and a Master in Interior Architecture from Hasselt University in Belgium. He has six years of experience as an architect in leading his own company. He has been a lecturer at the University of Newroz (Iraq) since 2014, where he teaches Modern Design and coordinates Working/Drawing and Building Construction. Since 2015 he has been working on his Ph.D. entitled "A Proposed Methodology for the Adaptive Reuse of Traditional Buildings in the Buffer Zone of Erbil Citadel".

Brian Ambroziak is an Associate Professor of Architecture at the University of Tennessee, Knoxville. His publications include Michael Graves: Images of a Grand Tour (2005) and Infinite Perspectives: Two Thousand Years of Three Dimensional Mapmaking (1999) with Princeton Architectural Press. In 2008, Brian Ambroziak founded time[scape]lab with Andrew McLellan and Katherine Ambroziak.

Katherine Bambrick Ambroziak is an Associate Professor of Architecture at the University of Tennessee, Knoxville. Her publications include DeadSpace Arlington, Material Scribe: Memoirs of the Collective Individual, Surrogate Stones, Odd Fellows: Constructing the Positive Place|Self, and Codification of Ritual in Design. Since 2009, she has served as the primary designer and coordinator of the Odd Fellows Cemetery Reclamation Project, a conservation and rehabilitation initiative that aims to educate and support the minority communities of East Knoxville through the design and implementation of a responsive memorial landscape.

Michael Leighton Beaman is the founding principal of Beta-field, a design/research office run with Landscape Architect and educator Zaneta Hong. Michael is also a cofounding member of the design nonprofit GA Collaborative. Michael currently teaches at the University of Virginia where he is an Assistant Professor in Architecture and at the Rhode Island School of Design, where he is a critic in the Interior Architecture Dept. In addition to teaching and practice, Michael is a writer for Architectural Record focusing on design technologies and techno-centric design practices.

Inge Donné completed her bachelor's degree in Interior Architecture at Lucca School of Arts, Brussels, and her master's degree on the topic of adaptive reuse at Hasselt University. After internships at Baccarne and Lens°ass architects, she researched the reuse of water towers and created a masterproject for the water tower of Hoeilaart (BE) as co-working space.

Dr Graeme Evans is Professor of Urban Design at Middlesex University, Department of Design and Director of the Art & Design Research Institute. He has been leading a research project in the Lee Valley as part of a 3 year Arts & Humanities Research Council-funded project: Towards Hydrocitizenship, exploring the changing relationships between people, ecosystems and urban water landscapes, and the legacy of waterside architecture and heritage. In June 2015 he curated the Hackney Wick & Fish Island Connecting Communities Festival including an exhibition of site-based design schemes including BA Interior Architecture student work, as part of the London Festival of Architecture. Graeme is also Professor

of Culture & Urban Development at Maastricht University, The Netherlands where he has been working on several industrial heritage re-use schemes

Alexander Ford earned a B.S. in Architecture from the University of Arizona in 2014, and an M.S. in Historic Preservation from Columbia University in 2016. Ford currently works for Daniel Libeskind in New York. His architectural work has been published internationally.

Francesco Garofalo founded Openfabric in 2011, an office specialized in landscape architecture and urban planning based in the Netherlands. Francesco Garofalo studied Landscape Architecture in Van Hall Larenstein Arnhem, the Netherlands and in Genoa University. Through Openfabric he has led various awarded competitions and commissions, including: a proposal for New Tahrir square in Cairo, Egypt; an AIDS memorial park, New York USA: renewal of the main boulevard in Genoa -Via XX Settembre, Italy (First prize); an urban square, realized in The Hague, The Netherlands (First prize). Francesco currently teaches at the Amsterdam Academy.

Nicholas Gervasi earned a B.ARCH and M.ARCH from Tulane University in 2012, and an M.S. in Historic Preservation from Columbia University in 2016. Gervasi currently works for AYON Studio Architecture and Preservation in New York.

Naomi House is a Designer, Educator and Writer with an approach to the Interior that is framed through forensic investigation. A Senior Lecturer in Interior Architecture at Middlesex University she is also a Tutor in Critical and Historical Studies at the Royal College of Art. Naomi is a founding member and Superintendent of C.I.D — the Council of Inordinate Design.

Catherine R Joseph is an architect based in New York City. She earned a Master of Architecture from Cornell University and a Bachelor of Science in Structural Engineering from Duke University.

Paola La Scala PLS, architect, she is Doctor Europaeus in Museography (Palermo). In 2013 attended, as a guest PhD student, the School of Museum Studies at University of Leicester (UK). Since 2013 she has been taking an active part in L@bCity Architecture, a research group headed by Prof. Renzo Lecardane at Department of Architecture in Palermo, concerning architecture and city planning, focusing on culture as important strategy for urban regeneration. Currently she is working on the use of digital technologies to enhance architectural heritage.

Renzo Lecardane, Ph.D. in Architectural Design (Palermo) and docteur de l'Ecole Nationale des Ponts et Chaussées (Paris), is Associate Professor in Architectural Design at Department of Architecture of University of Palermo. From 2000 to 2005 he carried out research and teaching activities in France (EAPMalaguais, EAPLa Villette, EAPVal de Seine; LATTS/ENPC-Paris; GRAI). From 2002 is associate to Laboratoire Infrastructure, Architecture, Territoire (ENSAPMalaguais). Since 2009 he is member of the Academic Board for the PhD in Architecture at University of Palermo. In 2013 he founded the research group *L@bCity Architecture* creating connections between architectural design and urban shape.

Karen Lens holds a Master in Architecture and Architecture Sciences from Sint-Lucas and KU Leuven, both in Belgium. She worked for 10 years as an architect specializing in adaptive reuse, energy efficiency and design for all. In 2012, Karen started a Ph.D. on the reinterpretation of underused monastic sites in Limburg (Belgium) and Western Europe at Hasselt University. She is also engaged in several design studios concerning adaptive reuse and collective dwelling at the same university.

Kees Lokman is an Assistant Professor of Landscape Architecture at the University of British Columbia. He holds degrees in planning, urban design and landscape architecture. Current research focusing on the intersection of landscape, infrastructure and ecology has been published in the Journal of Architectural Education, Topos, Landscapes|Paysages and New Geographies. Kees is also founder of Parallax Landscape, a collaborative and interdisciplinary design and research platform.klokman@sala.ubc.cawww.parallaxlandscape.com

Gregory Marinic an associate professor and head of the environmental and interior design program in the Syracuse University School of Design. His research and practice are focused on the intersection of architecture, interiors, obsoles cence, geography, and adaptive reuse. A widely published design scholar and researcher, Marinic has served as an editor/associate editor of several international peer-reviewed publications, and as co-founder of the International Journal of Interior Architecture & Design. His most recent publication include Journal of Architectural Education, Journal of Interior Design, AD Journal, Design Issues, International Journal of Architectural Research, IntAR Journal of Interventions and Adaptive Reuse, and various publications of the Association Collegiate Schools of Architecture.

Bie Plevoets studied Interior Architecture at the PHL University College in Hasselt (BE) and Conservation of Monuments and Sites at the Raymond Lemaire International Centre for Conservation in Leuven (BE). In 2014, she obtained a PhD in architecture at Hasselt University; her thesis was entitled 'retail-reuse: an interior view on adaptive reuse of buildings'. Her current research focuses on the theory of ada tive reuse, and preservation of spirit of place. She teaches courses on adaptive reuse at Hasselt University in the specialized master programme in Interiors 'Adaptive Reuse exploring spatial potentials and the poetics of the existing'.

Anne Schraiber is a practicing architect based in São Paulo, Brazil. She holds a bachelor degree in Architecture and Urba Planning from Universidade Mackenzie (2006) and a Master in Business Administration from Fundação Armando Álvares Penteado (2010). She continued her education at a postgrad ate course in Ephemeral Architecture at Escuela Técnica Superior de Arquitectura de Madrid (2015). Anne was a participant at the 10th São Paulo Architecture Biennale (2013) and won a best interior design project award at CASACOR TRIO (2011). Her academic interest focus on the research of the ephemeral design in the contemporary culture.

Lindsay Winstead is an architectural designer working in Sai Francisco, California for Rapt Studio. She began her career at Davis Brody Bond in New York City, after which she receive

a Masters of Design in Adaptive Reuse, from the Rhode Island School of Design. Some of her built work includes the US Embassy Compound in Jakarta, Indonesia, Vivint Solar's headguarters in Lehi, Utah, and Lydian Dental in Tempe, Arizona.

EDITORS

S-	Ernesto Aparicio is a Senior Critic in the Department of
_	Graphic Design at RISD. Aparicio earned his BA at the Escuela de Bellas Artes, La Plata, Buenos Aires and completed his
	Post Graduate Studies at the Ecole des Art Decoratifs, Paris.
	Prior to moving to the US, he served as Art Director for
าร	Editions du Seuil in Paris, while maintaining his own graphic
r	design practice, Aparicio Design Inc. Best known for his work
	in the world of publishing, Aparicio has worked on corporate
	identities, publications, and way-finding for corporations and
of	institutions in France, Japan, and the US. Recently, Aparicio
	was named Creative Director for the New York firm DFA.
	Markus Berger is Associate Professor and Graduate Program
	Director in the Department of Interior Architecture at RISD.
l	Berger holds a Diplomingenieur für Architektur from the
d	Technische Universität Wien, Austria and is a registered
	architect (SBA) in the Netherlands. Prior to coming to the US,
	Berger practiced and taught in the Netherlands, Austria,
p-	India, and Pakistan, and currently heads his own art and
	design studio in Providence. His work, research, writing, and
	teaching focus on art and design interventions in the built
	environment, including issues of historic preservation,
	sensory experience and alteration. He is a co-founder and co-editor of the Int AR Journal.
	co-editor of the intlar Journal.
in	Liliane Wong is Professor and Head of the Department of
	Interior Architecture at RISD. Wong received her Masters of
6	Architecture from Harvard University, Graduate School of
u-	Design and a Bachelor of Art in Mathematics from Vassar
	College. She is a registered Architect in Massachusetts and
	has practiced in the Boston area, including in her firm,
	MWA.She is the author of Adaptive Reuse_Extending the
	Lives of Buildings, co-author of Libraries: A Design Manual and
	contributing author of <i>Designing Interior Architecture</i>
	and Flexible Composite Materials in Architecture, Construction and Interiors. A long time volunteer at soup kitchens, she
ın	emphasizes the importance of public engagement in archi-
	tecture and design in her teaching. Wong is a co-founder and
ed	co-editor of the Int AR Journal.



Creative building in existing fabric

Liliane Wong

Adaptive Reuse Extending the Lives of Buildings

264 pages | 300 Figures (c)

Building in existing fabric requires more than practical solutions and stylistic skills. The adaptive reuse of buildings, where changes in the structure go along with new programs and functions, poses the fundamental question of how the past should be included in the design for the future.

On the background of long years of teaching and publishing, and using vivid imagery from Frankenstein to Rem Koolhaas and beyond, the author provides a comprehensive introduction to architectural design for adaptive reuse projects. History and theory, building typology, questions of materials and construction, aspects of preservation, urban as well as interior design are dealt with in ways that allow to approach adaptive reuse as a design practice field of its own right.

Liliane Wong, Head of Interior Architecture Dept., Rhode Island School of Design

Fundamental introduction to an important field of architectural design

For those who teach and those who learn

Versatile and vivid presentation

Paperback:

RRP *€ [D] 39.95 / *US\$ 44.95 / *GBP 29.99 ISBN 978-3-03821-537-0

eBook:

RRP *€[D] 39.95 / *US\$ 44.95 / *GBP 29.99 PDF ISBN 978-3-03821-313-0 EPUB ISBN 978-3-03821-981-1

Print/eBook:

RRP *€ [D] 59.95 / *US\$ 68.00 / *GBP 44.99 ISBN 978-3-03821-315-4

Date of Publication: November 2016

Language of Publication: English

Subjects:

Architecture > Types, Functions

Of interest to: Those who learn and those who teach design in existing structures

Order now! orders@degruyter.com

birkhauser.com

*Prices in US\$ apply to orders placed in the Americas only. Prices in GBP apply to orders placed in Great Britain only. Prices in € represent the retail prices valid in Germany (unless otherwise indicated). Prices are subject to change without notice. Prices do not include postage and handling. RRP: Recommended Retail Price.

© 2017

by Rhode Island School of Design. All rights reserved. No part of this publication may be reproduced, stored in a retrieval system or transmitted in any form or by any means electronic, mechanical, photocopying, recording, or otherwise without the prior permission of Int|AR and the Department of Interior Architecture. The views expressed in the articles do not necessarily reflect those of the editors, the Department of Interior Architecture, or of RISD. The editors would like to thank all contributors for their kind permission to publish their material.

ISSN 2154-8498 ISBN 978-3-0356-1197-7 ISBN 978-0-9832723-6-6



Please find our current call for papers on our website.



Vol. **01 "Inaugural Issue"** 2009, (out of print) co-editors: Markus Berger, Heinrich Hermann and Liliane Wong



Vol. 02 "Adapting Industrial Structures" 2011, ISBN: 978-0-9832723-0-4 co-editors: Markus Berger, Heinrich Hermann and Liliane Wong



Vol. 03 "Emerging Economies" 2012, ISBN: 978-0-9832723-1-1 co-editors: Markus Berger, Liliane Wong Associate Editor Maya Marx



Vol. 04 "Difficult Memories: **Reconciling Meaning**"

2013, ISBN: 978-0-9832723-2-8 co-editors: Markus Berger, Liliane Wong



Vol. 05 "Resilience and Adaptability" 2014, ISBN 978-3-03821-606-3 co-editors: Markus Berger, Liliane Wong

Int AR

Vol. 06 "The Experience Economy"

2015 ISBN:978-3-03821-984-2 co-editors: Markus Berger, Liliane Wong



Vol. 07 "Art in Context"

2016 ISBN:978-3-0356-0834-2 co-editors: Markus Berger, Liliane Wong