Calabrò et al. European Transport Research Review

https://doi.org/10.1186/s12544-020-00409-7

Open Access

Improving inbound logistic planning for large-scale real-world routing problems: a novel ant-colony simulation-based optimization

(2020) 12:21



Giovanni Calabro¹, Vincenza Torrisi^{1*}, Giuseppe Inturri² and Matteo Ignaccolo¹

Abstract

This paper presents the first results of an agent-based model aimed at solving a Capacitated Vehicle Routing Problem (CVRP) for inbound logistics using a novel Ant Colony Optimization (ACO) algorithm, developed and implemented in the *NetLogo* multi-agent modelling environment. The proposed methodology has been applied to the case study of a freight transport and logistics company in South Italy in order to find an optimal set of routes able to transport palletized fruit and vegetables from different farms to the main depot, while minimizing the total distance travelled by trucks. Different scenarios have been analysed and compared with real data provided by the company, by using a set of key performance indicators including the load factor and the number of vehicles used. First results highlight the validity of the method to reduce cost and scheduling and provide useful suggestions for large-size operations of a freight transport service.

Keywords: Ant Colony optimization, Vehicle routing problem, Multi-agent simulation, logistics

1 Introduction

Logistics is the set of services and activities that allow goods to be carried from the place of origin in which they are available to the destinations where they are required. Transport helps to connect the sources of raw materials, production centres and markets, generating an increase in the value of goods sufficiently to justify the transport cost incurred. The first component of the logistics system is inbound logistic, which deals with the management of incoming materials, so it has to do with the purchases and supplies of raw materials, components or semi-finished products arriving from upstream suppliers of the logistics network. Among the activities of order management, collection, storage, internal handling and transport of goods, the latter often represents the

* Correspondence: vtorrisi@dica.unict.it; enza.torrisi@hotmail.it ¹Department of Civil Engineering and Architecture, University of Catania, Catania, Italy main cost item. Therefore, a transport company that is able to provide an efficient and timely service achieves a competitive advantage in the increasingly competitive national and international markets. By improving route assignments to the vehicles of the fleet, it is possible to obtain significant time and cost savings.

However, even big companies often plan loading and distribution operations based on their empirical experience, without optimization methods able to minimize driving distance, avoid space waste inside the transport vehicles or at worse infeasible loading [1]. Since the relatively recent development of computer tools, a huge amount of scientific literature has been produced with the aim of optimizing delivery and/or pickup operations for a fleet of vehicles serving a set of customers and subject to side constraints. This gave rise to a whole class of problems sharing the generic name of *Vehicle Routing Problem* (VRP). The original version of the VRP was proposed by Dantzig and Ramser [7] under the definition of Truck



© The Author(s). 2020 **Open Access** This article is licensed under a Creative Commons Attribution 4.0 International License, which permits use, sharing, adaptation, distribution and reproduction in any medium or format, as long as you give appropriate credit to the original author(s) and the source, provide a link to the Creative Commons licence, and indicate if changes were made. The images or other third party material in this article are included in the article's Creative Commons licence, unless indicated otherwise in a credit line to the material. If material is not included in the article's Creative Commons licence and your intended use is not permitted by statutory regulation or exceeds the permitted use, you will need to obtain permission directly from the copyright holder. To view a copy of this licence, visit http://creativecommons.org/licenses/by/4.0/.

Full list of author information is available at the end of the article

Dispatching Problem, which dealt with the calculation of optimal routes for a fleet of trucks for petrol deliveries. This issue, in turn, may be considered as a generalization of the Traveling-Salesman Problem (TSP), consisting in finding the shorter route (or, in general terms, the lowest cost path) connecting all vertex of a graph, starting and finishing at a specified vertex after having visited each other vertex exactly once. Thanks to its numerous practical implications (especially in logistics but also in passenger transport), several variants of the basic problem have been put forward in recent years. One of the most studied members of the VRP family is the Capacitated Vehicle Routing Problem (CVRP), in which a fleet of identical vehicles has to be optimally routed from a central depot to supply a set of geographically dispersed customers with known demands [2]. Although CRVPs are not so "hard" to deal with as problems with pickups and deliveries and/ or time-windows, when we deal with large-scale instances, it is fundamental to reduce the computational demand by acting both on the optimization algorithm and on the network topology, which is precisely the point on which this paper is focused.

The work is organized as follows: Section 1 introduced the research topic, highlighting the applicability of the Ant Colony Optimization metaheuristic to solve freight transport problems; Section 2 presents a brief literature review on VRP instances and their resolution approaches, with reference to the research contribution; Section 3 describes in detail the methodology adopted and the algorithm implemented in the multi-agent simulation environment; Section 4 presents the application of the model to a real case study; Section 5 shows and discusses the experimental results; finally, Section 6 concludes the work, providing some considerations for further research.

1.1 The use of ant Colony optimization to solve the VRP

It is well known that VRP, in its various specifications, is a non-determistic polynomial-time hard problem (NPhard problem) which is not easily addressed with exact algorithms, since the computational time grows exponentially with problem size (with the increase in the scale of logistics and distribution this time would be extremely high). Therefore, a feasible option consists in formulating heuristic and metaheuristic algorithms, conceived so as to generate solutions that are as close as possible to the optimal one.

Ant Colony Optimization (ACO) algorithms are derived from an analogy with ants which lay a volatile substance called "pheromone" on their trail when foraging for food. In this family of metaheuristics, by extension, a certain number of simple artificial agents cooperate to build good solutions to hard combinatorial optimization problems via low-level based communications [8]. Iteration after iteration, more pheromone is deposited on the more frequented trails and this brings out a learning mechanism: when constructing a VRP solution, the probability of selecting a certain move is higher if this move has previously led to a better solution in previous iterations. Therefore, the "auto catalytic" nature of the process leads to the convergence towards good nearoptimal solutions. A detailed explanation of the algorithm proposed in the present work will be provided in section 3.2.

In general, ACO is conceived to find the minimum cost paths within a network, so it presents several applications to routing and scheduling problems and is of particular interest in transport problems (Calabrò, G., Inturri, G., Le Pira, M., Pluchino, A., & Ignaccolo, M.: Bridging the gap between weak-demand areas and public transport using an ant-colony simulation-based optimization. Forthcoming) [16]. Besides, thanks to its easy applicability to dynamic problems, where the topology of the characteristics of the network changes during the simulation, ACO algorithms are able to perform better than other metaheuristics. The excellent performances of ACO in solving such optimization problems are highlighted by the works of Catay [5] and Carabetti et al. [4], which applied the ACO approach to a series of benchmark problems finding results that were comparable and in some cases better than those available from the literature.

2 Literature review and research contribution

An extensive review on VRP instances exists [6, 20] and numerous variations of the basic problem in real-world applications have been addressed, including supply chain and freight transport issues [13], public transport [22], street cleaning, urban solid waste collection [3], school bus routing [11] and other instances.

Zhang et al. [25] investigate the reverse logistics vehicle routing problem with a single depot, simultaneous distribution and collection of the goods by a homogeneous fleet of vehicles under the restrictions of maximum capacities and maximum distance. They proposed an Ant Colony System (ACS) approach in which the vehicle residual loading capacity is introduced into the heuristic function to consider the dynamic fluctuation of vehicle load. Xiao et al. [21] extended the classical CVRP introducing the objective of minimizing fuel consumption, assumed as load dependent function, and using a simulated annealing algorithm to solve the problem. Lin et al. [14] addressed the recent trend of the environmental sensitivity in the supply chain management through a survey of green vehicle routing problems. Schneider et al. [17] introduced the electric VRP with time windows with the possibility for vehicles of recharging at any of the available stations, exploiting a hybrid heuristic that combines neighbourhood search and tabu search.

Wang et al. [23] propose a modified ACO algorithm integrated with other savings algorithms in order to solve the CVRP allowing ants to go in and out the depots more than once until they have visited all customers, aiming at simplifying the procedure of constructing feasible solutions. Martin et al. [15] developed a multi-agent framework for scheduling and routing problems where agents use different metaheuristics and cooperate by sharing partial solutions during the search, giving rise to a reinforcement learning and pattern matching process. Hannan et al. [10] address the routing and scheduling optimization problem in waste collection by using a modified particle swarm optimization algorithm in a CVRP model, with the objective of minimizing travel distance, collected waste and tightness. Song et al. [18] propose a multi-objective approach to solve a CVRP with Time Windows and two-dimensional loading constraints, making use of mixed integer linear programming and a generalised variable neighbourhood search algorithm.

This paper contributes to the current literature by proposing a new agent-based modelling framework for the optimized planning of truck routes in large-scale inbound operations. This work provides a twofold contribution, methodological, since the ACO has been applied to a specific real transport network, allowing to vary and verify the incidence of some specific parameters related to truck freight (e.g. maximum working time, average speed, truck capacity, etc.) in each simulation, and operational, considering that the proposed model stands as a useful practical optimization tool able to support logistics operators in the route planning phase of their service.

3 Methodology

The problem addressed in the present work is to plan and design an optimal set of routes for the collection of goods through a new methodological approach. Its main components are described as follows:

- a single depot (D) where collection, groupage and distribution activities are centralized;
- a set of clients (farms) clustered in client nodes (N) spread on the study area, with a pick-up demand (P_i);
- a fleet of vehicles (V) with the same capacity (Q), able to collect goods from the farms to the depot;
- the road network and the set of possible links (i, j ∈ L) between different client nodes.

Starting from the assumption of no congestion on the road network (considering the suburban and rural context) and thus assuming a constant average speed for all vehicles, the objective of the optimization process is to minimize the Total Distance Travelled (TDT) by the vehicles of the fleet (minimization of the operational costs), while taking into account a work hours constraint. Decision variables, objective function and constraints will be explained in section 3.1. The optimal assignment of vehicles to routes is achieved by using an ACO algorithm that will be described in detail in section 3.2. Simulations have been carried out in NetLogo [24], a multi-agent programming and modelling environment which allows to model and simulate complex systems and allowing the visualization of their parameters in real time.

3.1 Model conceptualization

The agent-based model is structured on a double-layer network. The base layer spatially reconstructs the real road network, while the upper layer reproduces the directed graph of the possible connections (links) between the different client nodes and between the depot and the all the nodes.

The first step is the reconstruction of the road network in the NetLogo workspace and the localization of client nodes, to each of which an array of indivisible loading units from each farm belonging to the clientnode itself is associated. This particular procedure has been designed to reduce the number of nodes and links of the graph by creating clusters of neighbouring farms since when the problem deals with hundreds of customers (large-scale VRP) it is computationally demanding and difficult to tackle (Fig. 1).

Starting from the base layer of the road network, the upper layer is created by connecting each client node with the depot and with a certain number of other client nodes. This number varies from node to node once a maximum road distance (d-max) to other nodes and a minimum number of links (n-links) to the nearest nodes are selected. The road distance (d_{ij}) is an attribute of the link connecting two client nodes; it is calculated for each link through a shortest path algorithm before the simulation starts.

The CVRP model formulated as follows:

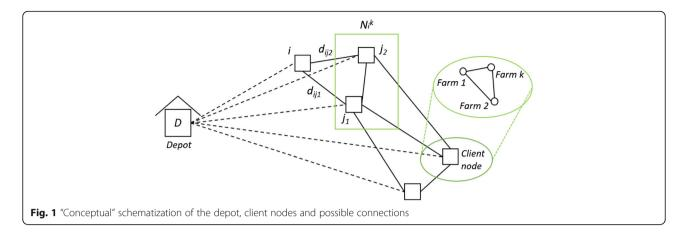
Minimize
$$TDT = \sum_{i \in N} \sum_{j \in N} \sum_{\nu \in V} d_{ij} \cdot x_{ij,\nu}$$
 (1)

Subject to
$$0 \le \sum_{i \in N} \sum_{j \in N} P_j \cdot x_{ij,\nu} \le Q$$
 $\nu \in V$

(2)

$$\sum_{i \in \mathbb{N}} \sum_{j \in \mathbb{N}} (t_{ij} + n_f * t_s) \cdot x_{ij,\nu} \le TT_{max} \qquad \nu \in V$$
(3)

Eq. (1) is the objective function which minimizes the TDT, $x_{ij,\nu}$ is a binary variable equal to 1, if vehicle ν travels along the link (i, j), or 0, otherwise. Eq. (2)



ensures that the pick-up load of each vehicle never exceeds its capacity. Eq. (3) imposes a maximum travel time TT_{max} (work hours constraints, generally equal to 8 h) for each vehicle, defining t_s as the service-time that the vehicle takes in each farm to for loading operations (about 15 min), t_{ij} as the travel time along the link (i, j) and n_f as the number of farms of the client-node j served by vehicle v.

It should be specified that each farm must be visited only once (indivisibility of pickup loads), considering a constant service-time, and each vehicle has a certain capacity that cannot be exceeded considering any pickup operations (however, since a client node could have an overall demand exceeding the vehicle capacity, it may be served by more than one vehicle of the fleet, as opposed to classical VRP instances).

3.2 The ant Colony optimization algorithm

It is well known that CVRPs are NP-hard problems in the field of operations research. Moreover, the proposed model aims at addressing large-scale instances, where the residual orders of client nodes changes dynamically during the simulation, so they are practically impossible to solve using exact methods. In last decades, a huge number of heuristic procedures have been developed in order to find good suboptimal solutions with acceptable computational efforts. Among them, metaheuristics take inspiration from natural optimization mechanisms, translating them into specific algorithms. In particular, ACO algorithms [9] derives from the social behaviour of some ant species which are capable to find the shortest paths between their nest and a food source. This ability arises because ants can exploit a sort of communication based only on pheromone trails, a volatile chemical substance deposited on the ground by ants. Artificial ant colonies, despite being very simple organisms, can form systems able to perform highly complex tasks and jointly solve optimization problems by dynamically interacting with each other.

The algorithm implemented in the present model derives from MAX-MIN Ant System [19], which improved the first member of the ACO family, named Ant System, originally applied to the resolution of the Travelling Salesman Problem. Simulations are based on an iterative optimization process that ends after a given number of generations (g) of a chosen number of colonies (m) made of a specified number of ants. This process leads to the quality improvement of the final solution comes from the comprehensive exploitation of three different information components, iteration after iteration: simulated artificial ants build routes by considering a) the pheromone trail, b) the "visibility" and c) the residual capacity. The first component is updated for each link when a new generation g of colonies is launched. The last two component are included in the heuristic function, which structure is shown in Eq. (4). The visibility is given by the reciprocal of the distance related to a link and represents the fixed information available a priori. As concern the residual capacity, when ants explore their neighbourhood (client nodes linked with the actual node), the feasible combination of orders from the farms belonging to the next client node has to be recalculated every time. So, if a client node consists of *n* farms, each one with a given pick-up demand (number of loading units), ant kat iteration t investigates the combination of all pick-up demands $p_{i,h}$ that can be served without exceeding the residual loading capacity (orders combination list).

$$\eta_{ij}(t) = \frac{1}{d_{ij}} \cdot \sum_{h=1}^{n} p_{j,h}(t)$$
(4)

Where d_{ij} is the road distance between node *i* and node *j* and $p_{j,h}(t)$ is $p_{j,h}$ if it belongs to the orders combination list, zero otherwise. However, there are situations in which, although the remaining capacity makes possible to satisfy another pick-up demand, it may be preferable to return to the depot in order not to further lengthen the distances covered. In consequence, we took into account a heuristic function related to the links from client node *i* to the depot *D*, given by the reciprocal of the product between the distance d_{iD} and the residual loading capacity at iteration t. Since the total numbers of orders, represented by standard loading unit, is usually much higher than the single vehicle capacity, multiple routes must be found, each one served by one vehicle. So, every solution must be built by an ant colony, able to jointly minimize the total distance travelled without violating the constraints of maximum capacity and maximum working time. Step by step, each ant of the colony applies a random proportional rule to decide the next farm to go. Therefore, the probability with which ant *k*, currently at farm *i*, chooses to go to farm *j* is given by Eq. (5):

$$p_{ij}^{k}(t) = \frac{\left[\tau_{ij}(g)\right]^{\alpha} \cdot \left[\eta_{ij}(t)\right]^{\beta}}{\sum_{l \in N_{i}^{k}} \left[\tau_{il}(g)\right]^{\alpha} \cdot \left[\eta_{il}(t)\right]^{\beta}} \quad \text{if } j \in N_{i}^{k}$$
(5)

where and α and β are calibration parameters that control the relative importance of the pheromone trail τ_{ij} versus the heuristic information η_{ij} , N_i^k is the feasible neighbourhood.

When an ant of the colony reaches the loading capacity (or its feasible neighbourhood is empty) it comes back to the depot and the next ant of the same colony starts its tour. When pick-up demands are all satisfied, the following colony of ants is allowed to explore other possible solutions, until the given number m of colonies is reached.

Once all the *m* colonies have found their solution, only the "best" colony (i.e. the one that founds the solution that minimises the total distance travelled) is allowed to reinforce the pheromone trail, to better exploit the best of the *m* solutions found, using the following updating rule (Eq. (6)):

$$\tau_{ij}(g+1) = (1-\rho) \cdot \tau_{ij}(g) + \Delta \tau_{ij}^{best}(g)$$
(6)

where ρ is the evaporation rate, ranging from 0 to 1, $\Delta \tau_{ij}^{best}$ is the amount of pheromone deposited on link (*i*, *j*) used by the best colony at generation *g*, which is given by Eq. (7):

$$\Delta \tau_{ij}^{best}(g) = Q \cdot \left(\frac{E^{best}(g)}{E^{global-best}}\right)^2 \tag{7}$$

E represents the value of the objective function (i.e. the reciprocal of the total distance travelled by vehicles) and Q is the diffusion rate, which is greater than zero. Finally, when the maximum number of generations is reached, the simulation stops and outputs the results. The whole process described so far is showed through a flow chart in Fig. 2.

4 Case study

4.1 Territorial framework

The described methodology is applied to the case study of *Gali Group*, a freight transport and logistics company, located in Ispica (Sicily), on the eastern end of the province of Ragusa, bounding Siracusa's district. Ispica is 33 km from Ragusa (Fig. 3); it has an area of about 110 km² with a population density of 143,54 inhabitants/ km² [12]. Its economy is primarily agricultural boasting major outputs of early fruit, tomato, vegetables and carob – for which Ispica is Italian's biggest producer and exporter. Industry has developed in recent decades, particularly the agriculture-related businesses. Thus, the main industrial activities are those involved in processing and marketing the agricultural products.

In this context, the Gali Group company is recognized as a landmark for the activity of pick-up and delivery of horticultural products from Sicily to the central-northern Italy and in some cases also abroad. Its activity is based on road transport. The company offers the possibility to request the pick-up order by clients up to 5.00 p.m.; and only after this time the pick-up activity is carried out. This way of working arises from the concept that logistics operators can decide the routes when they have an almost complete awareness of the orders. This clearly affects the subsequent phases of the logistics process. Hence, this work analyses the upstream of the process by addressing to the pick-up procedure, in order to provide an optimized route planning in terms of times and costs. The study area is represented by the catchment area of Gali Group, as shown in Fig. 3 (on the right side) and the data analysis and the algorithm implementation are provided below.

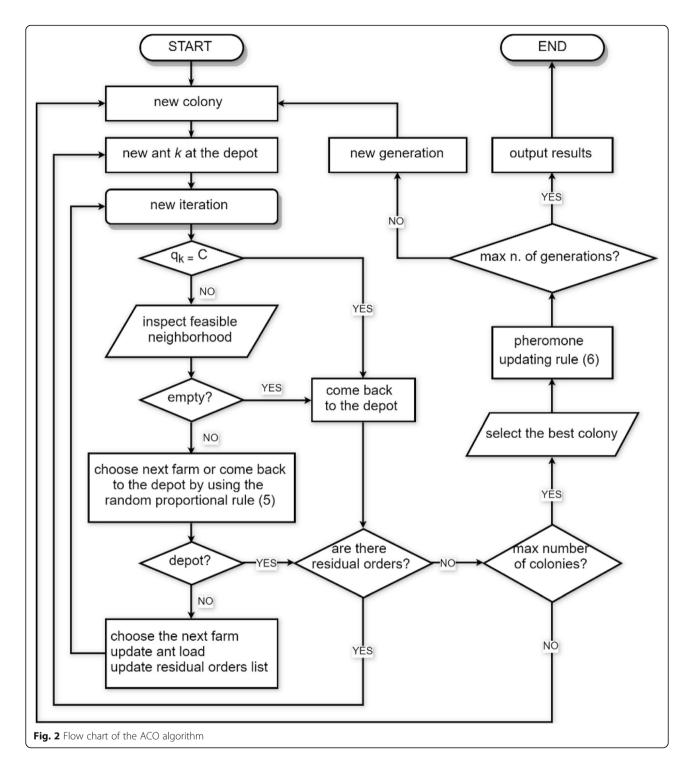
4.2 Data analysis and algorithm implementation

Data analysis is referred to a period between May 2018 and March 2019. The initial basis of data for this study is essentially represented by the analysis of 3 days with a maximum flow of goods. For all these days, incoming orders have been collected, with the following information:

- number, code and time of arrival of the order;
- name and pick-up zone of the customer/provider company corresponding to each order;
- number and type of loading units.

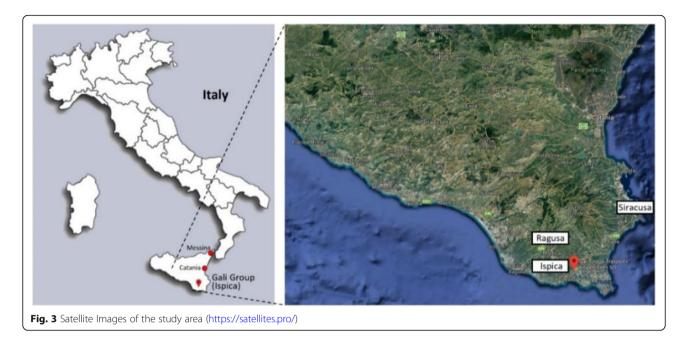
On average, about 90 orders have been registered for each day with more than 1400 loading units. In addition, the operating program of the logistics operators concerning the procedure of pick-up of goods has been recorded for each day, i.e. total distance travelled (TDT), number of vehicles (NV) and load factor (LF).

Once the study area has been identified, coinciding with the catchment area of *Gali Group* characterized by the various provider companies, the first step to start



simulations in NetLogo consisted in the definition and construction of the road network graph. It has been drawn using OpenStreetMap as a basis and it is characterized by a double-layer network (as stated in section 3.1). Figure 4 shows the reconstruction of the real road network (on the left side) and the directed graph of the possible connections between the different client nodes and between the depot and all the nodes (on the right side), reproduced by links.

In the proposed model, the clients have been considered by creating clusters of neighbouring farms clustered in client nodes, with the corresponding number of loading units organized in an array for each node. Therefore, 60 client nodes or farms have been positioned.

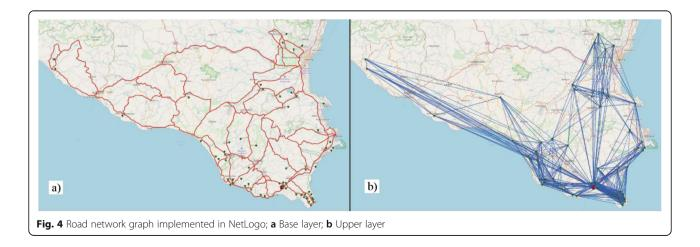


5 Results and discussion

Several simulations have been performed to test the model and results are shown in Table 1. Since the ants apply to each node a probability-based choice criterion, an initial level of pheromone concentration is assigned to each link of the network. Moreover, the maximum number of generations g_{max} , the number of colonies for each generation m_i , the vehicles capacity C (i.e. maximum number of units), the diffusion rate Q, the evaporation rate ρ , exponents α and β have been fixed as input parameters. They have been chosen after several tests which resulted in better computational times and model outcomes. The only two variable parameters have been constituted by the maximum road distance *d-max* to other client nodes and the minimum number of links nlinks to the nearest nodes. Three combinations of d-max and *n-links* have been considered. The first one, 10-5 is characterized by a low number of connections and from the nearest ones considering the reduced radius. In the second combination 50-10, both the radius and the number of minimum connections have been increased. The third one, 50-30 has an equal radius value while the number of minimum connections is increased.

The results of these three sets of simulations highlight that the shorter distances have been obtained for the second combination 50–10. This proves that an increase in exploration possibilities does not correspond to a better solution found by the algorithm (in this case a decrease of TDT).

To demonstrate the effectiveness of the model, Fig. 5 shows the convergence curve of the objective function obtained in one of the simulations for the day 1. The x-coordinate denotes the number of generations and the y-coordinate denotes the corresponding TDT. It can be

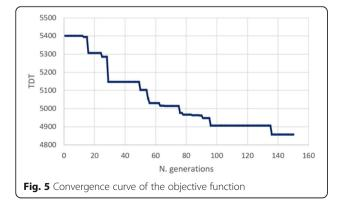


Avg. TDT	NV	LF	TDT [km]	β	α	ρ	Q	Initial ph. val.	С	m	g _{max}	n-links	d-max	N. Sim
	39	0.922	4951.8	1.0	2.0	0.05	0.1	2.0	33	25	150	5	10	1
	39	0.922	4919.3											2
4976	40	0.897	5018.5											3
	39	0.926	5006.7											4
	40	0.903	4983.1											5
	39	0.923	4857.5	1.0	2.0	0.05	0.1	2.0	33	25	150	10	50	1
	39	0.923	4867.1											2
4880	39	0.927	4901.2											3
	38	0.959	4846.7											4
	39	0.920	4928.5											5
	38	0.952	4920.8	1.0	2.0	0.05	0.1	2.0	33	25	150	30	50	1
	38	0.945	4956.7											2
4915	39	0.954	4912.6											3
	38	0.935	4866.3											4
	39	0.958	4916.4											5

Table 1 Input parameters set and simulations results (day 1)

seen that the convergence TDT within 150 iterations is increasing almost constantly. It remains fixed at a value of approximately 4900 between 95 and 130 iteration, and finally converge to the best solution.

For each analysed day, considering the second combination of *d-max* and *n-links* (50–10), several simulations have been performed. Scheduled data (provided by the company) with reference to the total number of travelled kilometers (calculated considering the optimal minimum path for the trip of each vehicle), the number of vehicles and the load factors have been taken into consideration to make a comparison with data derived from simulations. Table 2 shows the aggregated results of simulations deriving from the elaboration of collected data during the three analysed days. It is noticeable that the total number of travelled kilometres (TDT) deriving from the simulation is significantly lower than the scheduled one provided by the company. This outcome is more emphasized in the case of the second and third



days, during which the scheduled number of travelled km and vehicles is greater. Moreover, the load factors of simulated vehicles are higher than the scheduled ones, consequently leading to a fewer number of vehicles to carry out the procedure of pick-up of goods. Only the Average Distance Travelled (ADT) by vehicles is higher than the scheduled one for "Day 1", but this outcome is due to the minor number of vehicles resulting from simulations.

These findings are much more evident from a graphical point of view in Fig. 6 which show the comparison between the daily programme of the logistics company and data obtained through some simulations, related to the number of travelled kilometres and the load factor for each vehicle and for all days.

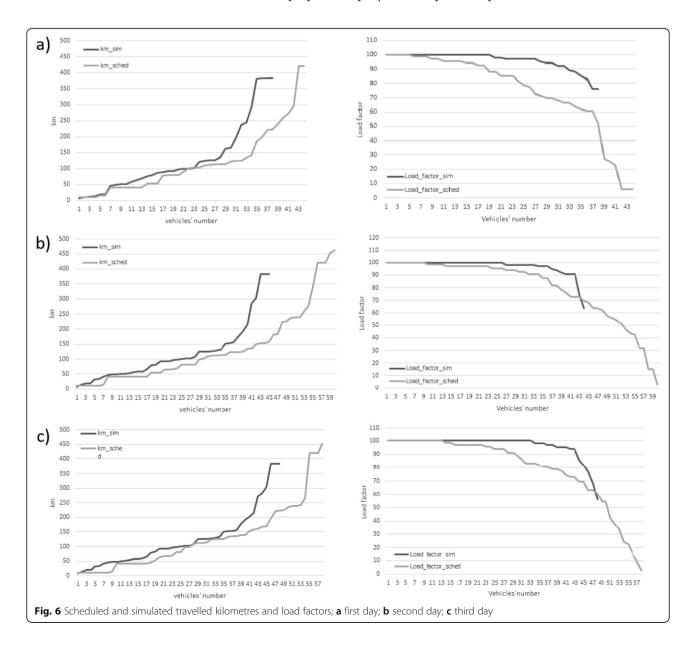
For most vehicles, the number of travelled kilometres deriving from simulations is consistent with the scheduled one. Then, despite for the latest vehicles this number appears higher in the case of simulation (Fig. 6 on the left side). This is largely justified by the fact that the load factor of vehicles is higher (Fig. 6 on the right side).

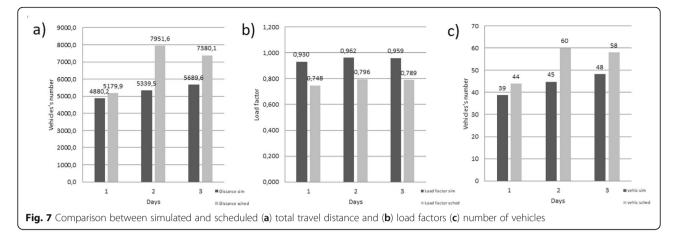
Figure 7 shows the aggregated results for all 3 days. Comparing the average results obtained from the simulations and scheduled data, it is demonstrated how the model can optimize the routes for the collection of goods. This optimization is configured not only in a reduction of the travelled kilometres and a higher load factor of vehicles (as stated before), but also in a lower simulated number of vehicles (e.g. vehicles' number = 47 for the second day) compared to the one scheduled (i.e. vehicles' number = 60 for the second day) (see Fig. 7 on the right).

	Day 1		Day 2		Day 3		
	Simulated	Scheduled	Simulated	Scheduled	Simulated	Scheduled	
TDT [km]	4880	5280	5340	7952	5690	7380	
LF	0.930	0.748	0.962	0.796	0.959	0.789	
NV	39	44	45	60	48	58	
ADT [km]	125.1	120.0	118.7	132.5	118.5	127.2	
Min TDT [km]	4846.7		5287.9		5954.0		

Table 2 Aggregated results of simulations for the analysed days

As seen, the implementation of the ACO in NetLogo, besides representing an optimization tool, it allows the logistics company to optimize resources through the model results of routing, in terms of travelled km, load factor and number of vehicles. Moreover, the proposed study has an important advantage represented by the fact that NetLogo gives the possibility of graphically representing networks and displaying the best routes, configuring NetLogo as an operational tool for the company from a practical point of view. Furthermore, the





element of absolute originality of the work consists in having applied the multi-agent modelling environment NetLogo to solve optimization problems in the planning of transport operations. The simulations based on parameters of Table 1, after an initial calibration, could be replicated in other contexts, allowing benchmark analyses to be performed between different contexts. Currently, the model does not consider the congestion level of each link belonging to the transport network, but the computations are based on the travelled distance. Furthermore, the time-wasters due to the pick-up of goods at each farm are considered in an equivalent manner in the probabilistic choice made by the model in each iteration (i.e. when the number of array components of each pick-up zone varies). This is because more farms are clustered in a single pick-up zone to simplify the model and to decrease computational demand. These aspects could be further investigated in future research.

6 Conclusions

This study proposes a new methodological approach of CVRP to optimize inbound logistics in a large-scale problem. The model has been tested using input data provided by the logistics company Gali Group, located in the Sicilia region in southern of Italy. Data have been acquired for a significant period and 3 days with a maximum flow of goods have been considered for comparisons. From the analysis of data, the catchment area of Gali Group has been identified and the road network graph has been constructed in NetLogo to start simulations. The CVRP using ACO algorithm has been implemented for the identification of an optimal set of routes for the collection of goods, by using an objective function coinciding with the travel distance and a maximum working time of 8 h/day as a constrain. In this way, the proposed model is able to support the logistics operators during the route planning phase, optimizing the operations related to their service: in fact, comparing the obtained results from simulations and the scheduled ones,

it is evident a significant reduction in the traveled distances by vehicles, as well as in the number of vehicles itself, compared to those planned by the company, with a corresponding higher load factor. Therefore, this study lays the basis for a deeper analysis in order to investigate the logistics process in its overall perspective. Further analysis will be carried out in future research, in order to obtain more information on the operation of the logistics company through interviews to planners and drivers (e.g. departure and arrival times of vehicles fromto the depot; groupage and delivery processes), identifying algorithm improvements (although in the initial phase, the model is providing very interesting results) and paving the way for a well-thought-out decision support service of an optimized logistics freight transport.

Acknowledgements

Our sincere thanks are expressed to those who participated in the study. This work has been partially financed by the University of Catania within the project "Piano della Ricerca Dipartimentale 2016-2018" of the Department of Civil Engineering and Architecture and the project "Piano per la Ricerca 2016-2018 - Linea di intervento 2" of the Department of Electric, Electronic and Computer Engineering. This study was also supported by the MIUR (Ministry of Education, Universities and Research [Italy]) through a project entitled WEAKI TRANSIT: WEAK-demand areas Innovative TRANsport Shared services for Italian Towns (Project code: 20174ARRHT; CUP Code: E44117000050001), financed with the PRIN 2017 (Research Projects of National Relevance) programme. We authorize the MIUR to reproduce and distribute reprints for Governmental purposes, notwithstanding any copyright notations thereon. Any opinions, findings and conclusions or recommendations expressed in this material are those of the authors, and do not necessarily reflect the views of the MIUR.

Authors' contributions

VT and GC designed the methodological approach. GC implemented the model. VT ran all computations and analyses. GI and MI participated in the literature review and interpretation of the results. The author(s) read and approved the final manuscript.

Funding

Not applicable.

Availability of data and materials

The datasets used and/or analyzed during the current study are available from the corresponding author on reasonable request.

Ethics approval and consent to participate

This study was approved by the Ryerson University Research Ethics Board, No. 2014–250-2.

Competing interests

The authors declared that they have no competing interests.

Author details

¹Department of Civil Engineering and Architecture, University of Catania, Catania, Italy. ²Department of Electrical electronic and computer engineering, University of Catania, Catania, Italy.

Received: 11 July 2019 Accepted: 8 March 2020 Published online: 14 April 2020

References

- Aprile, D., Egeblad, J., Aravelli, A. C., Pisinger, D., & Lisi, S. (2007). Logistics optimization: Vehicle routing with loading constraints. In *ICPR – 19, the* development of collaborative production and Service Systems in Emergent Economies, 19th international conference on production research, Valparaiso, CL, Jul 29 - Aug 2, 2007.
- Baldacci, R., Mingozzi, A., & Roberti, R. (2012). Recent exact algorithms for solving the vehicle routing problem under capacity and time window constraints. *European Journal of Operational Research*, 218(1), 1–6.
- Benjamin, A. M., & Beasley, J. E. (2010). Metaheuristics for the waste collection vehicle routing problem with time windows, driver rest period and multiple disposal facilities. *Computers & Operations Research*, 37(12), 2270–2280.
- Carabetti, E. G., de Souza, S. R., Fraga, M. C. P., & Gama, P. H. A. (2010). An application of the ant colony system metaheuristic to the vehicle routing problem with pickup and delivery and time windows. In 2010 eleventh Brazilian symposium on neural networks. 2010 (pp. 176–181). Sao Paulo: IEEE.
- Catay, B. (2009). Ant colony optimization and its application to the vehicle routing problem with pickups and deliveries. In R. Chiong & S. Dhakal (Eds.), *Natural intelligence for scheduling, Planning and packing problems* (pp. 219– 244). Berlin Heidelberg: Springer.
- Cordeau, J. F., Laporte, G., Savelsbergh, M. W., & Vigo, D. (2007). Vehicle routing. Handbooks in operations research and management science (Vol. 14, pp. 367–428).
- Dantzig, G. B., & Ramser, R. H. (1959). The truck dispatching problem. Management Science, 6, 80–91.
- Dorigo, M., & Gambardella, L. M. (1997). Ant colony system: a cooperative learning approach to the traveling salesman problem. *IEEE Transactions on evolutionary computation*, 1(1), 53–66.
- Dorigo, M., & Stützle, T. (2003). The ant Colony optimization Metaheuristic: Algorithms, Applications, and Advances. https://doi.org/10.1007/0-306-48056-5_9.
- Hannan, M. A., Akhtar, M., Begum, R. A., Basri, H., Hussain, A., & Scavino, E. (2018). Capacitated vehicle-routing problem model for scheduled solid waste collection and route optimization using PSO algorithm. *Waste* management, 71, 31–41 https://doi.org/10.1016/j.wasman.2017.10.019.
- Huo, L., Yan, G., Fan, B., Wang, H., & Gao, W. (2014). School bus routing problem based on ant colony optimization algorithm. In *IEEE transportation electrification conference and expo*, *ITEC Asia-Pacific 2014 - conference proceedings* https://doi.org/10.1109/ITEC-AP.2014.6940973.
- ISTAT (2017). Italian National Institute of Statistics, Population data. http:// demo.istat.it/pop2017/index.html
- Lee, Y. H., Jung, J. W., & Lee, K. M. (2006). Vehicle routing scheduling for cross-docking in the supply chain. *Computers & Industrial Engineering*, 51(2), 247–256.
- Lin, C., Choy, K. L., Ho, G. T., Chung, S. H., & Lam, H. Y. (2014). Survey of green vehicle routing problem: Past and future trends. *Expert systems with* applications, 41(4), 1118–1138.
- Martin, S., Ouelhadj, D., Beullens, P., Ozcan, E., Juan, A. A., & Burke, E. K. (2016). A multi-agent based cooperative approach to scheduling and routing. *European Journal of Operational Research*, 254(1), 169–178.
- Neogi, A. G., Mounika, S., Kalyani, S., & SA, Y. (2018). A comprehensive study of vehicle routing problem with time windows using ant Colony optimization techniques. *International Journal of Engineering & Technology*, 7(2.32), 80–85.

- Schneider, M., Stenger, A., & Goeke, D. (2014). The electric vehicle-routing problem with time windows and recharging stations. *Transportation Science*, 48(4), 500–520.
- Song, X., Jones, D., Asgari, N., & Pigden, T. (2019). Multi-objective vehicle routing and loading with time window constraints: A real-life applicationrouting and loading. *Annals of Operations Research*, 1–27. https://doi.org/10. 1007/s10479-019-03205-2.
- 19. Stützle, T., & Hoos, H. H. (2000). MAX–MIN ant system. Future Generation Computer Systems, 16(8), 889–914.
- Toth, P., & Vigo, D. (2014). Vehicle Routing: Problems, Methods, and Applications. In Society for Industrial and Applied Mathematics and the Mathematical Optimization Society https://doi.org/doi:10.1137/1. 9781611973594.
- Xiao, Y., Zhao, Q., Kaku, I., & Xu, Y. (2012). Development of a fuel consumption optimization model for the capacitated vehicle routing problem. *Computers & Operations Research*, 39(7), 1419–1431.
- Xiong, J., Guan, W., Song, L., Huang, A., & Shao, C. (2013). Optimal routing design of a community shuttle for metro stations. *Journal of Transportation Engineering*, 139(12), 1211–1223.
- Wang, X., Choi, T. M., Liu, H., & Yue, X. (2016). Novel ant colony optimization methods for simplifying solution construction in vehicle routing problems. *IEEE Transactions on Intelligent Transportation Systems*, 17(11), 3132–3141.
- Wilensky, U. (1999). NetLogo. Center for Connected Learning and Computer Based Modeling. Evanston: Northwestern University http://ccl.northwestern. edu/netlogo/.
- Zhang, T., Tian, W. X., Zhang, Y. J., & Liu, S. X. (2008). Improved ant Colony system for VRPSPD with maximum distance constraint. *Systems Engineering -Theory & Practice* https://doi.org/10.1016/s1874-8651(09)60008-9.

Publisher's Note

Springer Nature remains neutral with regard to jurisdictional claims in published maps and institutional affiliations.

Submit your manuscript to a SpringerOpen[®] journal and benefit from:

- Convenient online submission
- Rigorous peer review
- Open access: articles freely available online
- High visibility within the field
- Retaining the copyright to your article

Submit your next manuscript at ► springeropen.com