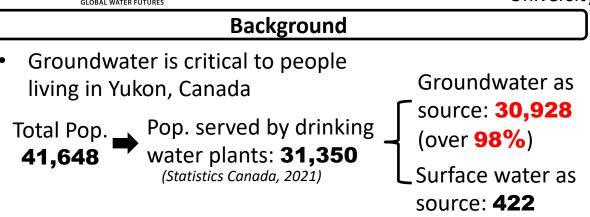
Influence of dynamic river stage on the vulnerability of water wells and structure foundations in cold regions

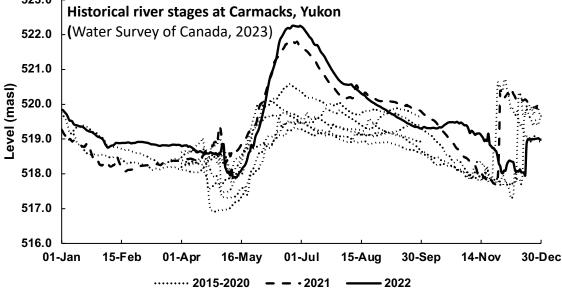
Yin, H.¹, Wiebe, A.¹, Rudolph, D.¹, and McKenzie, J.²

^{1.} University of Waterloo, Waterloo, ON, Canada N2L 3G1, ^{2.} McGill University, Montreal, QC, Canada H3A 2A7



#GWF2023

- Many aquifers are **hydraulically connected** to the surrounding river (s)
- Seasonal snow/ice melt **Seasonal river stage variation** 523.0



Overland flood











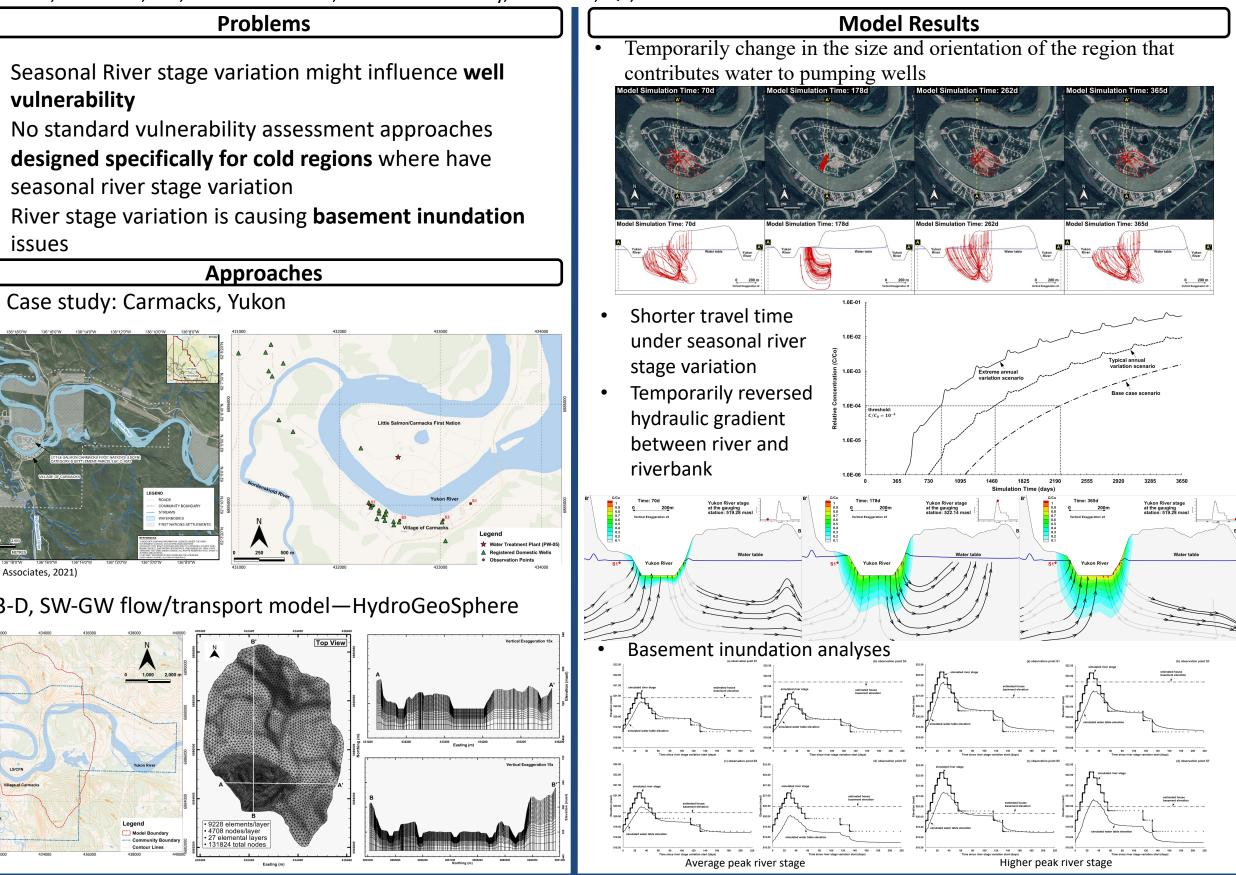






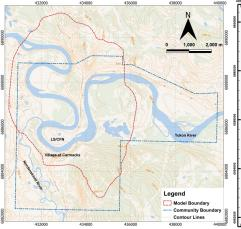
- vulnerability
- No standard vulnerability assessment approaches designed specifically for cold regions where have seasonal river stage variation
- issues

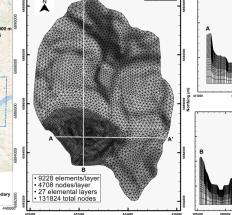
Case study: Carmacks, Yukon

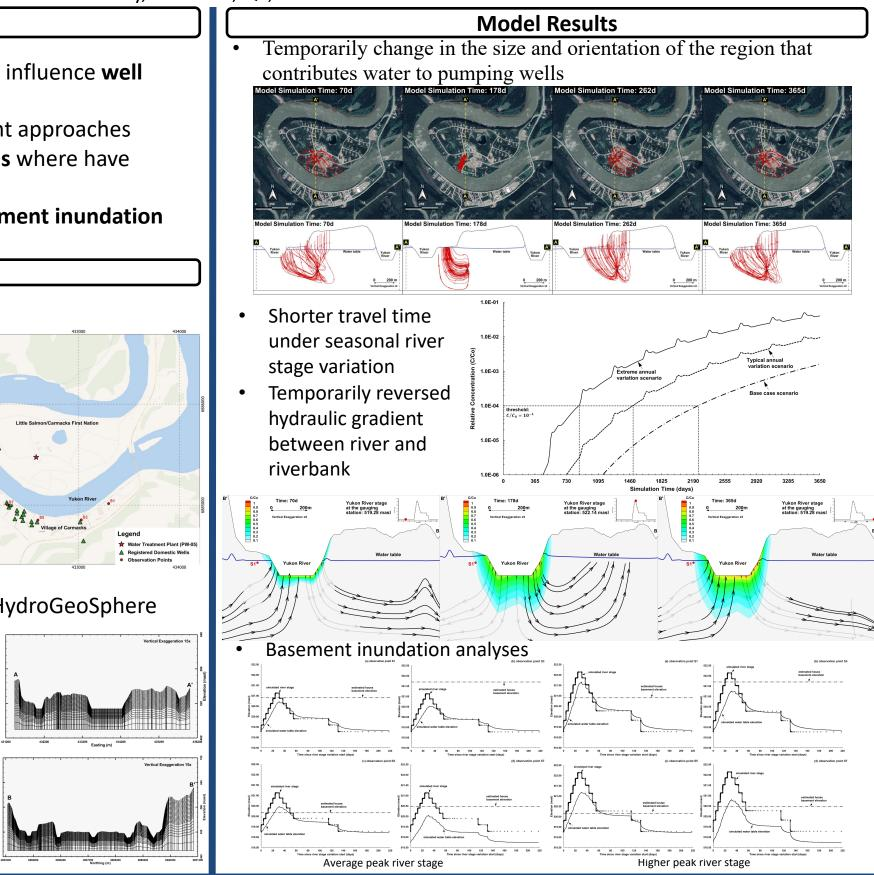


(Golder Associates, 2021)

3-D, SW-GW flow/transport model—HydroGeoSphere







References

Golder Associates. (2021). Aquifer Mapping Report: Village of Carmacks.

Statistics Canada. (2021, Aug 17). Population served by drinking water plants (Table 38-10-0093-01). https://doi.org/10.25318/3810009301-eng

Water Survey of Canada. (2023, March 2). Daily discharge graph for Yukon River at Carmacks (09AH001).