70 - 576 - 576

Seismic Hazard Prediction on Basis of Risk Targeted MCE Using Clustering

Soniya Sinha, Mtech Scholar, Rungta College of Engineering and Technology, Bhilai Mr. Kapil Nagwanshi, Reader CSE Department, Rungta College of Engineering and Technology, Bhilai

Abstract— A natural disaster is that the results of a natural hazard(e.g. flood, tornado, volcanic eruption, earthquake, heat wave, or landslide). Earthquake, landslide, tsunamis and volcanoes area unit sophisticated phenomenon that finishes up in cash ,environment or human losses. This paper highlight the knowledge mining techniques applied to mine for surface changes over time (e,g. Earthquake rupture). the knowledge mining techniques facilitate researchers to predict the changes at intervals the intensity of volcano. This paper uses apocalyptical math models which can be applied to areas like unstable activity.

This analysis proposes a technique mistreatment data processing to analyze patterns in seismic information for earthquake prediction. Recent trends in earthquake observation and prediction have targeted on the observation of seismic frequencies that square measure terribly near the natural frequencies of buildings and different structures, like bridges.

Keywords— MCE(maximum thought-about earthquake), data processing, Clustering, seismic knowledge, Risk Targeted price, geographic information system, PERT(program evaluation and review technique).

I. Introduction

Earthquake is that the unforeseen movement of the Earth's crust caused by the abrupt unharnessed of stress accumulated on earth science fault within the interior. Earthquakes don't seem to be isolated events, they occur in sequences. Most often, every sequence is dominated by an incident with a bigger magnitude than all others within the sequence (usually concerning one magnitude unit larger). We decision the big event the mainshock, and also the events that follow are referred to as aftershocks. little earthquakes rupture little faults or little sections of huge faults. Fault movement throughout such events is fast, little quakes last solely a fraction of a second and also the rocks on either facet of the fault do not move terribly so much. massive earthquakes rupture faults that ar tens to thousands of kilometers long. Such ruptures will take minutes to finish, therefore sturdy shaking close to the earthquakes will last many minutes and rocks across the fault is offset tens of meters throughout terribly massive earthquakes.

Data mining

Data mining is associate knowledge base sub-field of applied science. it's the machine method of discovering patterns in giant knowledge sets ("big data") involving strategies at the intersection of computer science, machine learning, statistics, and info systems. The overall goal of the {information} mining method is to extract information from a knowledge set and remodel it into a lucid structure for any use. other than the raw analysis step, it involves info and knowledge management aspects, knowledge pre-processing, model and reasoning concerns, powerfulness metrics, quality concerns, post-processing of discovered structures, visualization, and on-line change. data processing is that the analysis step of the "knowledge discovery in databases" method, or KDD.

1.2 DATA MINING TECHNIQUES

Data mining involves six common classes of tasks

• AnomalyDetection

The identification of bizarre knowledge records, that may be attention-grabbing or knowledge errors that need additional investigation. Anomaly detection is that the identification of things ,events or observations that don't change to associate

expected pattern or different things in a very dataset. Anomalies also are stated as outliers, novelties, noise, deviations and exceptions. Anomaly detection is applicable in a very kind of domains such as intrusion, fraud detection, fault detection, system health observation, event detection in device networks and detection of Ecosystem disturbances.

ISSN: 2321-8169

• Association rule learning

Searches for relationships between variables. For instance, a food market may gather information on client buying habits, mistreatment, association learning, the food market will confirm that product are of times bought along and use this data for promoting function. This can be typically brought up as market basket analysis. Association rule learning could be a methodology locating fascinating relations for between variables in giant databases. It's meant to spot discovered in databases mistreatment study rules completely different measures of interest.

Clustering

Clustering is that the task of discovering teams and structures within the information that area unit in a way or another "similar", while not exploitation proverbial structures within the information. Clustering could be a data processing technique that produces pregnant or helpful cluster of objects that have similar characteristics exploitation automatic technique. The bunch technique defines the categories and puts objects in every category, while within the classifications technique, objects area unit appointed into predefined categories.

Classification

Classification is that the task of generalizing famed structure to use to new information. for instance, AN e-mail program may decide to classify AN e-mail as "legitimate" or as "spam". Classification may be a classic data processing technique supported machine learning. Basically classification is employed to classify every item during a information into one among predefined set of categories or teams. Classification methodology makes use of mathematical technique like call trees, linear programming , neural network and statistics.

Volume: 4 Issue: 6 575 – 578

Regression

Regression makes an attempt to seek out a perform that models the information with the smallest amount error. multivariate analysis may be a applied mathematics method for estimating the relationships among variables. It includes several techniques for modeling and analyzing many variables, once the main target is on the link between a dependent variable and one or additional experimental variable predictors.

Summarization

Summarization providing a more compact representation of the data set, including visualization and report generation. Summarization is quite a common thing but may require a very powerful and time consuming approach in order to analyze ultra large datasets. Data summarization in very large multi-dimensional datasets as in the case of data warehouses is a very challenging work. Data summarization provides the capacity to give data consumers generalize view of disparate bulks of data.

GEOGRAPHIC INFORMATION SYATEM

A geographic data system or geographical system (GIS) could be a system designed to capture, store, manipulate, analyze, manage, and gift all kinds of spatial geographical information. The signifier GIS is usually used for geographic information processing (GIScience) to ask educational|the tutorial|the educational} discipline that studies geographic system and could be a giant domain at intervals the broader academic discipline of geoinformatics. What goes on the far side a GIS could be a spatial information infrastructure, an idea that has no such restrictive boundaries.GIS will relate unrelated data by mistreatment location because the key index variable. Locations or extents within the Earth space-time is also recorded as dates/times of prevalence, and x, y, and z coordinates representing, longitude, latitude, and elevation, severally. All Earth-based spatial-temporal location and extent references ought to, ideally, be relatable to at least one another and ultimately to a "real" physical location or extent. This key characteristic of GIS has begun to open new avenues of scientific inquiry.

II. PROBLEM DEFINATION

Prediction is one amongst the foremost difficult world issues. In massive datasets there exists a spread of information things, which might or can't be classified accurately to mounted categories. data content of given information will solely be discovered through use of correct techniques and manual intervention find which means of out of sophistication information points that square measure a blessing in disguise.

Determining the amount of clusters is that the 1st drawback in clump, the amount of clusters to run ought to be supported however we tend to area unit attending to use the results of such classification. for instance, A batch of product from the producing unit will be classified into elect or rejected labels, on the opposite hand if we tend to use five clusters, we will have intermediate quality labels for the merchandise which might be priced consequently.

Clustering algorithmic program like k-means works on centralized knowledge repository, house complexness will be a problem for vast datasets during this case. distant information points in dataset square measure usually thought of dead i.e of no use once bunch, therefore once finding an information mining drawback with bunch wants manual intervention.

ISSN: 2321-8169

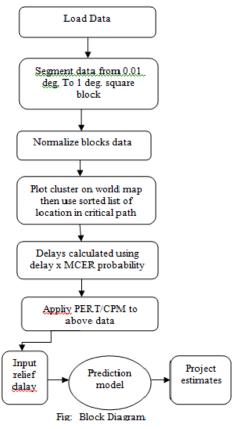
The Risk Targeted Ground Motion Calculator is employed to calculate risk-targeted ground motion values . Users will input a hazard curve from a site-specific analysis to get a risk-targeted ground motion worth.

SOLUTION OF THE PROBLEM

- 1. K-Means formula ought to be used with an effort and error approach to search out the most effective worth of k
- 2. Distant information points either got to be cleaned within the preprocessing stages of KDD, else they ought to be understood to form a special case, which can increase the hassle of understanding frequent patterns in dataset.

III.METHODOLOGY

Open dataset got to be procured for the appliance the information within the open dataset are going to be scrutinized for applied math deviations and normalizations. Based on the normalized dataset we'd like to arrange corresponding model. Sequential patterns ought to be mine later mistreatment Markoff process or another applicable theorem network. centre of mass or geometric center of a two-dimensional region (area) is that the mean value (average) position of all the points within the form. The definition extends to any object in n-dimensional area. In geographical, the centre of mass of a redial projection of a neighborhood of the earth's surface to water level is understood because the region's geographical center.



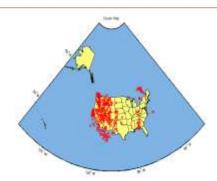


Fig: segmentation of Seismic zone 1.

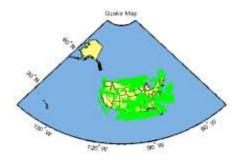


Fig: Segmentation of Seismic zone 2.

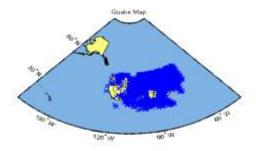


Fig: segmentation of Seismic Zone 3.

Seismic Dataset:- :- unstable information offer a "time picture" of subterranean structure. For correct structural analysis, a trial ought to be created to convert the time information to depth.

There area unit 3 sorts of unstable data:

- •Reflection (including 2-D and 3-D)
- •Shear wave
- •Refraction
- •2-D reflection unstable knowledge give cross-sectional views in each the dip and strike directions. knowledge on the lines area unit a combination of each in-plane and out-of-plane reflectors. 2-D reflection unstable knowledge area unit most significant within the earlier stages of an enquiry program, particularly in frontier basins.
- •3-D reflection seismal knowledge give resolved crosssectional views on any angle at intervals the survey space. Time "slices" (maps) on any horizon may also be generated. the character and site of out-of-plane options may be additional accurately determined. due to the high acquisition

prices, 3D seismal techniques unremarkably ar used solely to additional accurately outline individual prospects.

ISSN: 2321-8169

- •Shear wave information, together with typical compressional wave information, can offer data on lithology, fractures, and therefore the presence of hydrocarbons.
- •Refraction seismal knowledge offer a deep crustal read of gross structure (basin scale to lithosphere-upper mantle scale), that is beneficial once attempting to know regional tectonics

K-mean Clustering:- K-means Clustering could be a technique of vector quantisation, originally from signal process, that's common for cluster analysis in data processing. k-means bunch aims to partition n observations into k clusters during which every observation belongs to the cluster with the nearestmean, serving as a image of the cluster.

The algorithmic program contains a loose relationship to the k-nearest neighbor classifier, a well-liked machine learning technique for classification that's usually confused with k-means as a result of the k within the name. One will apply the 1-nearest neighbor classifier on the cluster centers obtained by k-means to classify new information into the prevailing clusters, this is often called nearest centre of mass classifier or Rocchio algorithmic program.

Given a set of observations (x1, x2, ..., xn), where each observation is a d-dimensional real vector, k-means clustering aims to partition the n observations into $k \leq n$ sets $S = \{S1, S2, ..., Sk\}$ so as to minimize the withincluster sum of squares (WCSS). In other words, its objective is to find:

$$\underset{\mathbf{S}}{\operatorname{arg\,min}} \sum_{i=1}^{k} \sum_{\mathbf{x} \in S_i} \|\mathbf{x} - \boldsymbol{\mu}_i\|^2$$

where µi is the mean of points in Si.

Euclidean center of mass:- Centroid or geometric center of a two-dimensional region (area) is that the arithmetic mean(average) position of all the points within the form. The definition extends to any object in n-dimensional area. In geographical, the centre of mass of a redial projection of

In geographical, the centre of mass of a redial projection of a neighborhood of the earth's surface to water level is thought because the region's geographical center.

Directed graph:- A directed graph could be a graph, or set of vertices connected by edges wherever the sides have a direction related to them. In formal terms, a directed graph is associate ordered combine

$$G=(V,A)$$

V could be a group whose parts square measure referred to as vertices, nodes or points

A could be a set of ordered pairs of vertices ,called arrows, directed edges, directed arcs or Directed lines.

PERT (Program/project evalution and review techniques):Irreverent might be a way to analysis the involved tasks in finishing a given project, notably the time needed to end each task, and to identify the minimum time needed to end the general project.

PERT was developed primarily to change designing|the look} and planning of big and sophisticated comes.

Volume: 4 Issue: 6 575 – 578

Part may be a technique to investigate the concerned tecks in _____ or "mayimum thought of event" (MCE) for a particular

Pert may be a technique to investigate the concerned tasks in finishing a given project, especially the time required to finish every task and to spot the minimum time required to finish the work.

$$te = (o + 4m + p) / half-dozen$$

Optimistic time: The minimum doable time needed to accomplish Associate in Nursing activity (o) or a path (O), forward everything take higher than is often expected Pessimistic time: the most doable time needed to accomplish Associate in Nursing activity (p) or a path (P), forward everything goes wrong(but excluding major catastrophes). Most likely time: the simplest estimate of the time needed to accomplish Associate in Nursing activity (m) or a path (M), forward everything take as traditional.

Expected time: The best estimate of the time needed to accomplish Associate in Nursing activity (te) or a path (TE), accounting for the very fact that things do not invariably proceed as traditional (the implication being that the expected time is that the average time the task would need if the task were continual on variety of occasions over Associate in Nursing extended amount of time). Rescue Plan:-

- 1.Mark cities that area unit in high risk zones
- 2.Establish food, ration, medical offer supply in cities
- 3. Produce the simplest attainable route suggestion for transport.
- 4.Looking for that co-ordinates area unit connected to road, air, water and rail.
- 5. Then deciding the value and time area unit pay in every paths.



Figure 5.1: Seismic risk zones in united state. IV. RESULT

In a traditional unstable hazard analyses supposed for the general public, that of a "maximum thought of earthquake",

or "maximum thought of event" (MCE) for a particular space, is Associate in Nursing earthquake that's expected to occur once in around two,500 years; that's, it's a 2-percent chance of being exceeded in fifty years. The term is employed specifically for general building codes, which individuals unremarkably occupy; building codes in several localities would force non-essential buildings to be designed for "collapse prevention" in Associate in Nursing MCE, so the building remains standing - allowing safety and escape of occupants - instead of full structural survival of the building.

ISSN: 2321-8169

In this project we've known the input time delay then check the prediction of earthquake and supply relief in relief center to a such as time.and take the relief to settled space by earthquake.as presently as attainable in minimum time delay.

V. CONCLUSION

A vital a part of any new analysis venture is that the construction of a decent classification framework and therefore the organization of a reference assortment of relevant literature. The analysis space of earthquake prediction isn't any exception .Although the importance of knowledge mining techniques within the prediction of earthquake has been recognized. A comprehensive classification framework or a scientific review of their application is lacking. A way more elaborated and demanding MCE stands for "maximum credible earthquake", that is employed in coming up with for skyscrapers and bigger civil infrastructure, like dams, wherever structural failure may lead to different ruinous consequences. These MCEs would possibly need crucial over one specific earthquake event, counting on the range of structures enclosed.

Reference

- [1] Oleg Aulov and John Milton Halem, Proceedings of the IEEE, vol. 100, No. 10, pp. 2812-2823, october 2012.
- [2] G. V. Otari, Dr. R.V. Kulkarni,(IJCSIT)International journal Of applied science and knowledge Technology, Vol.3(2),pp.3570-3574,2012
- [3] Levent Sevgi, IEEE Antennas and Propagation Magazine, Vol.56,No.6,pp. 319-326,December 2014.
- [4] Y.Y.Kagan and L.Knopoff,"Statistical short Earthquake prediction,"Science,236,1987,pp.1563-1567.
- [5] J. D. Jackson ,Classical Electrodynamics.New York: Wiley, 1975.
- [6] P.H. Sydenham, "Acceleration activity," in vade mecum Of measuring instrument style. New York: Wiley, 2005
- [7] P.A. Tipler, Physics. ny: price Publishers, 1986.
- [8] D.K.Cheng, Field and Wave physics.Reading,MA:Addison-Wesley,1992
- [9] W.C.Dunn,Fundamentals of Industrial Instrumentation and Process Control.Boston,MA:Artech House,2005.
- [10] S.A. Dyer ,Survey of Instrumentation and Measurement .New York :Wiley,2001 I.Langmuir,physics Today,42,10,p.36,1989.
- [11] R.Fairlie, "Samsung Compact camera adds GPS." The New York.