Addition to the lichen biota of Franz Josef Land archipelago

Sergey V. Chesnokov^{1*}, Liudmila A. Konoreva^{1, 2}, Evgeny A. Davydov^{3, 4}

¹Komarov Botanical Institute RAS, Professor Popov St. 2, 197376 St. Petersburg, Russia ²Avrorin Polar-Alpine Botanical Garden-Institute of Kola Scientific Centre of RAS, 184250 Kirovsk, Murmansk Region, Russia

³Altai State University, Lenina Prosp. 61, Barnaul, 656049, Russia

⁴Central Siberian Botanical Garden, Siberian Branch of the Russian Academy of Sciences, Zolotodolinskaya 101, Novosibirsk, 630090, Russia

Abstract

Forty-four new lichen species and one lichenicolous fungus have been identified as a result of studies of the lichen biota of the Franz Josef Land archipelago. *Bryocaulon hyperboreum* was reported for the first time from Russia. *Gyalecta hypoleuca* and *Umbilicaria maculata* were first identified in the Arctic. *Arctocetraria andrejevii*, *Brodoa oroarctica*, *Candelariella borealis*, *Cercidospora stereocaulorum*, *Massalongia carnosa*, *Miriquidica nigroleprosa*, *M. plumbeoatra*, *Myriolecis zosterae* var. *palanderi* and *Polyblastia gothica* are new to the Arkhangelsk Region; and *Arthrorhaphis citrinella*, *Mycoblastus alpinus*, *Racodium rupestre*, *Rhizocarpon ferax*, *Scytinium intermedium*, *Stereocaulon glareosum* are new to the Arctic part of the Arkhangelsk Region. Species new to Arkhangelsk Region, Arctic and Russia are supplied with information on distribution in neighboring regions and world and on differences from closely related species. The checklist of the Franz Josef Land archipelago thus includes 277 species and 6 varieties of lichenized and 43 lichenicolous fungi to date.

Key words: Arctic, Arkhangelsk Region, lichenized fungi, new records

DOI: 10.5817/CPR2022-1-6

Received April 2, 2022, accepted August 4, 2022.

^{*}Corresponding author: S. V. Chesnokov <lukinbrat@mail.ru>

Acknowledgements: The authors express their gratitude to the "Russian Arctic" National Park (NP) for their help in organizing the expedition to the Franz Josef Land archipelago and the NP staff for ensuring safety during field work. We are grateful to D. E. Himelbrant and I. S. Stepanchi-kova (Saint-Petersburg University) for their help in thin-layer chromatography of *Bryocaulon hyperboreum* specimens. The work of L. Konoreva was supported by the institutional research projects of the Avrorin Polar-Alpine Botanical Garden-Institute of the Kola SC RAS No. 1021071612832-8-1.6.11 Flora of lichens, cyanoprokaryotes, bryophytes and vascular plants of the European Arctic and Subarctic. The work of S. Chesnokov was supported by institutional research projects of the Komarov Botanical Institute RAS No: 121021600184-6: Flora and taxonomy of algae, lichens and bryophytes of Russia and phytogeographically important regions of the world.

Introduction

The history of lichenological research on the Franz Josef Land archipelago dates back about 120 years. The most important investigation of the archipelago took place in the period from the 90s of the 19th century to the 30s of the 20th century by the Jackson-Harmsworth expedition in 1894 -1897 (Fischer 1899), Polar expedition Luigi Amadeo of Savoy Duke of Abruzzi in 1899-1900 (Mattirolo and Belli 1903), the Russian "Yermak" expedition in 1901 (Elenkin and Savicz 1912), and "Sedov" expedition in 1929 (Savicz 1932), and Norwegian expedition in 1930 (Lynge 1931). Significant material was collected on 14 islands of the archipelago, which still serves as the basis for a number of taxonomic studies (e.g., Vitikainen 1994, Zhurbenko and Santesson 1996, Halonen et al. 2009, Zhurbenko 2009, Kukwa and Zhurbenko 2010) and generalizing checklists (Andreev et al. 1996, Kristinsson et al. 2010). An insignificant contribution to the study of lichens was made during the geobotanical

Material and Methods

Study area

The Franz Josef Land archipelago administratively belongs to the Arkhangelsk region and is located in the northern part of the Barents Sea within $79^{\circ}55'-81^{\circ}51'$ N and $44^{\circ}50'-65^{\circ}30'$ E. It includes more than 190 islands with a total area 16 134 km². The surface of most of the islands of the Franz Josef Land archipelago is plateaulike. Average heights range 400-490 m a. l. s., and the highest point of the archipelago reaches 620 m a. s. l. It is located on the Wiener Neustadt Island. Most of the islands are covered with glaciers (about 85% of the area of the archipelago). Only small areas of the coastal plains are icestudy of Alexandrova (1969, 1977, 1981, 1983) on the Alexandra Land Island. New data on the diversity of lichens in the archipelago were obtained thanks to geobotanical research by S. S. Kholod, where he collected lichens on 24 islands, and revisions of the unstudied collections of V. P. Savich (Konoreva et al. 2019a). Due to a great distance from the mainland, the archipelago remains one of the poorly studied territories in the Arctic. Strong fragmentation of the territory into small islands (about 192 islands) and the difficulty of moving between the islands, as well as harsh conditions contribute to still unsuffient bioecological studies of lichens at the Fraz Josef Land as well. Currently, the checklist includes 234 species and 6 varieties of lichenized and 42 lichenicolous fungi (Savicz 1932, Lynge 1931, Andreev et al. 1996, Kristinsson et al. 2010, Konoreva et al. 2019a). This paper is a followup study of lichen biodiversity in the Franz Josef Land archipelago.

free. Many lakes are located on glacierfree places. The islands are mainly composed of sandstones, siltstones, and limestones overlain by an effusive sequence of horizontal basalt sheets. Permafrost occurs over the entire surface of the islands. The climate of the archipelago is typically arctic. Cold period lasts 8–10 months. In June, the maximum temperature is $\pm 1.6^{\circ}$ C. January is characterized by a temperature of -24° C. The wind in the archipelago can reach speeds of up to 40 m/s. The average annual rainfall is 400–500 mm (Govorucha 1968, Dzhenyuk 2014).

Data collection

The material was collected in 2019 by Liudmila A. Konoreva (LK). Sergev V. Chesnokov (SC) on Alexandra Land, George Land, Ziegler, Kuhn, Jackson and Hooker islands (Fig. 1). The collection of material was carried out by the route method, mainly in coastal areas, which are typical of rocky outcrops, rubble and/or mosslichen tundras, wetlands and polar deserts (Fig. 2). The area and time of study of lichens on each of the islands was limited by weather conditions and the proximity of the polar bear. In total, about 1000 specimens of mainly terricolous and saxicolous lichens were collected. Additionally, lichens growing on mosses and plant debris were collected. We analyzed morphology and anatomy of the lichens using a binocular stereoscopic microscope MBS-10 (JSC LZOS, Russia), transmitted light microscope Zeiss Primo Star (Zeiss, Germany) and chemical tests (Smith et al. 2009). The presence or absence of olivetoric and physodic acids in the genus *Briocaulon* was checked using thin layer chromatography with solvent system A (Orange et al. 2001). The voucher specimens are deposited at the herbarium of the Komarov Botanical Institute RAS (LE), the Altai State University (ALTB) and the Institute of Experimental Botany V. F. Kuprevich National Academy of Sciences of Belarus (MSK-L).

In the species list, the nomenclature of taxa generally follows Westberg et al. (2021). For each species the substrates and localities of collection are specified. Species new to the Arkhangelsk Region, Arctic and Russia are supplemented with information on distribution in neighboring regions and world and the differences from closely related species.

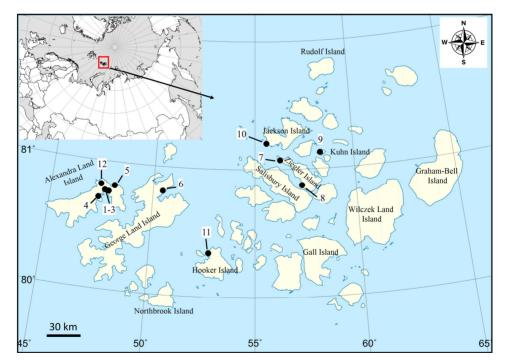


Fig. 1. Location of sampling sites on Franz Josef Land archipelago [1].




Fig. 2. Coastal communities of the Franz Josef Land archipelago. A – large boulders on the shore on Alexandra Land Island, B – moss-lichen tundra on George Land Island, C – moss-lichen community near rocks on Jackson Island, D – moss-lichen slope with stones under seashore colony of birds on Hooker Island.

List of the studied locations on Franz Josef Land archipelago:

- 1. Alexandra Land Island, Severnaya Bay, vicinity of the Omega Base, 80°46′44.4″N, 47°43′07.5″E, alt. 30 m, polar desert with depressions occupied by mosses, 11 VII 2019.
- 2. ibidem, 80°46'36.4"N, 47°48'00.9"E, alt. 15 m, rubble-moss-lichen community on the shore, 13 VII 2019.
- 3. ibidem, 80°46′36.1″N, 47°48′35.0″E, alt. 14 m, large boulders on the shore, 14 VII 2019.
- 4. ibidem, Ostrovnaya Bay, opposite Dvoynoy Cape, 80°43'17.7"N, 47°24'58.4"E, alt. 20 m, stone rubble-lichen tundra, 15 VII 2019.
- 5. ibidem, Zveroboyev Bay, 80°48'30.0"N, 48°07'30.6"E, alt. 5 m, stone rubble-lichen tundra on sea shore, 17 VII 2019.
- 6. George Land Island, Armitidzh Peninsula, Geografov Bay, 80°48'14.3"N, 50°28'25.6"E, alt. 5 m, moss-lichen tundra, 23 VII 2019.
- Ziegler Island, vicinity of Bryce Cape, site of the former Austrian camp, 81°04'01.0"N, 56°17'39.0"E, alt. 9 m, polygonal tundra, gravelly areas with mosslichen cover, 25 VII 2019.

- ibidem, in the area of the Rods Strait, 80°52'28.4"N, 57°17'17.6"E, alt. 3 m, in the area of seashore colony of birds, swampy moss-lichen tundra with *Salix polaris*, 25 VII 2019.
- 9. Kuhn Island, 81°06'47.2"N, 58°19'13.1"E, alt. 2 m, finely polygonal moss-lichen tundra on the shore, 26 VII 2019.
- 10. Jackson Island, Cape Norvegia, 81°12′04.1″N, 55°33′27.6″E, alt. 7 m, moss-lichen community near rocks, 27 VII 2019.
- Hooker Island, Sedov Cape, Tikhaya Bay polar station, 80°20'18.7"N, 52°47'27.6"E, alt. 10 m, moss-lichen slope with stones under seashore colony of birds, 29 VII 2019.
- 12. Alexandra Land Island, vicinity of the Nagurskaya Base, 80°49'12.8"N, 47°27'11.7"E, alt. 10 m, anthropogenically disturbed tundra, 6 VIII 2019.

Results and Discussion

In total, we have identified 44 species of lichenized and one lichenicolous fungi new to the Franz Josef Land archipelago (*see* the below List of species). Most of the identified species are widespread in the Arctic and are known in neighboring regions – Novaya Zemlya, Svalbard, Murmansk region. *Bryocaulon hyperboreum* is new to Russia, and *Gyalecta hypoleuca* and *Umbilicaria maculata* – new to Arctic. Nine species (*Arctocetraria andrejevii, Brodoa oroarctica, Candelariella borealis, Cercidospora stereocaulorum, Massalongia carnosa, Miriquidica nigroleprosa, M. plumbeoatra, Myriolecis zosterae var. palanderi, and Polyblastia gothica)* are new to the Arkhangelsk Region; and six species (*Arthrorhaphis citrinella, Mycoblastus alpinus, Racodium rupestre, Rhizocarpon ferax, Scytinium intermedium*, and *Stereocaulon glareosum*) are new to the Arkhangelsk Region.

Thus, the checklist includes 277 species and 6 varieties of lichenized and 43 lichenicolous fungi.

In the species list the following symbols and abbreviations are used:

"+" - lichenicolous fungus;

"#" – new to the Arctic part of the Arkhangelsk Region;

"*" - new to Arkhangelsk Region;

"**" - new to Arctic;

"!" – new to Russia.

The list of species

Adelolecia kolaensis (Nyl.) Hertel & Rambold – on siliceous stones, 1, 2, 7, 11, LE. *Amundsenia approximata* (Lynge) Søchting et al. – on small grave, 1, 6, LE.

*Arctocetraria andrejevii (Oxner) Kärnefelt & A. Thell – on soil among mosses, 6, 7, LE. – The species is widespread in northern Asia (Kristinsson et al. 2010), but rare in North-West European Russia. Distribution in neighboring regions: Nenets Autonomous Area (Kulyugina 2013), Republic of Komi (Pystina 2019) and Norway (Westberg et al. 2021). Morphologically it is similar to *Cetraria islandica* Ach. but distinguished by punctate rare whitish pseudocyphellae and sparse and short marginal projections (Thell and Kärnefelt 2011).

#*Arthrorhaphis citrinella* (Ach.) Poelt – on soil among stones, 3, LE. *Athallia holocarpa* (Hoffm.) Arup et al. – on siliceous stone, 11, LE.

Biatora subduplex (Nyl.) Räsänen ex Printzen – on soil and plant debris, 6, 9, LE.

- *Brodoa oroarctica (Krog) Goward on siliceous stones, 1, 7, 10, 11, LE. Distribution in neighboring regions: Svalbard (Øvstedal et al. 2009), Murmansk Region (Urbanavichus et al. 2008), Yamalo-Nenets Autonomous Area (Zhurbenko 1999) and Severnaya Zemlya (Kristinsson et al. 2010). It is characterized by loosely attached thallus with irregularly spreading by torulose lobes and the presence of physodic acid (C+ and KC+ red) and traces of protocetraric acid (Pd+ orange near the lobe tips) (Thell and Westberg 2011).
- !Bryocaulon hyperboreum Øvstedal (Fig. 3) on soil, 10, 11, LE L17585. It was described from Svalbard and was known from the Svalbard and Greenland until now (Øvstedal et al. 2009). The studied samples do not contain substances determined by TLC. Bryocaulon hyperboreum is very similar to B. divergens (Ach.) Kärnefelt, but the latter is distinguished by the presence of olivetoric acid, distinct, conspicuous pseudocyphellae, and a large angle between branches at the top of the thallus (B. divergens $78 \pm 5^\circ$; B. hyperboreum $65 \pm 7^\circ$) (Øvstedal et al. 2009).

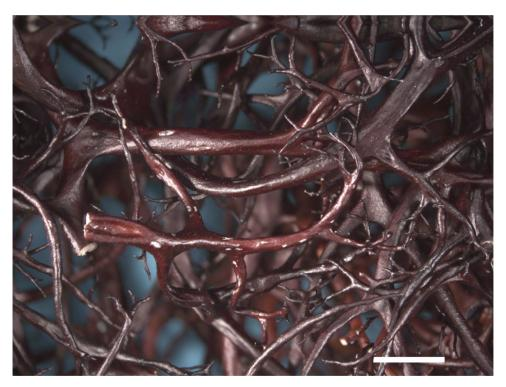


Fig. 3. New species to Russia – Bryocaulon hyperboreum Øvstedal. Scale bar = 2 mm.

*Candelariella borealis M. Westb. (Fig. 4A) – on soil, 7, LE. – Distribution in neighboring regions: Svalbard (Konoreva et al. 2019b, Konoreva and Chesnokov 2021), and Taymyr Peninsula (Kristinsson et al. 2010). It is closely related to *C. placodizans* (Nyl.) H. Magn. from which it differs in the larger and darker yellow thallus with a smooth surface (Westberg 2007).

Catapyrenium daedaleum (Kremp.) Stein - on soil, 10, LE.

- *+*Cercidospora stereocaulorum* (Arnold) Hafellner on phyllocladia of *Stereocaulon* sp., 6, LE. Distribution in neighboring regions: Svalbard, Murmansk Region, Nenets Autonomous Area, Yamalo-Nenets Autonomous Area, Severnaya Zemlya (Zhurbenko 2010).
- **Gyalecta hypoleuca (Ach.) Zahlbr. on sandstone underside, 7, LE. Rare species. Known mainly from Europe and the Republic of Adygea (Urbanavichus and Urbanavichene 2014, Gagarina 2015). Here we report the species for the second time for Russia, constituting a considerable northern range extension for the species. Gyalecta hypoleuca is characterized by a thin (up to 0.4 mm thick), entire, fissured or areolated thallus, developed thallus margin and ascospores 3-9-septate (Gagarina 2015).

Hymenelia arctica (Lynge) Lutzoni - on siliceous stone, 9, LE.

Hypogymnia austerodes (Nyl.) Räsänen – on siliceous stone, 10, LE.

Hypogymnia subobscura (Vain.) Poelt - on soil, 10, LE.

Lecidea plana (J. Lahm) Nyl. - on siliceous stone, 6, LE.

Lecidella wulfenii (Hepp) Körb. - on plant debris, 11, LE.

Leciophysma finmarkicum Th. Fr. - on soil, 6, 10, LE.

Leptogium saturninum (Dicks.) Nyl. - on siliceous stone, 10, LE.

Lobaria linita (Ach.) Rabenh. (Fig. 4B) - on soil, 8, LE.

*Massalongia carnosa (Dicks.) Körb. – on mossy stone, 10, LE. – Distribution in neighboring regions: Svalbard (Øvstedal et al. 2009), Murmansk Region (Urbanavichus et al. 2008). Morphologically, the species is very similar to members of the Pannariaceae, especially to *Fuscopannaria praetermissa* (Nyl.) P. M. Jørg., but is distinguished by thallus, with smooth, often glossy upper surface, preference for mossy, moist, acidic rocks and soils and the absence of lichen substances (Jørgensen 2007).

Miriquidica griseoatra (Flot.) Hertel & Rambold - on siliceous stone, 6, LE.

- **Miriquidica nigroleprosa* (Vain.) Hertel & Rambold on siliceous stone, 7, LE. Distribution in neighboring regions: Svalbard (Øvstedal et al. 2009), Murmansk Region (Urbanavichus et al. 2008), Polar Ural (Kristinsson et al. 2010). The species is characterized by a dark gray thallus, consisting of shiny convex areoles with dark blue-grey soralia on the upper surface (Smith et al. 2009).
- **Miriquidica plumbeoatra* (Vain.) A. J. Schwab & Rambold on siliceous stone, 11, LE. Distribution in neighboring regions: Murmansk Region (Urbanavichus et al. 2008). The species differs from other species of the genus in dark gray thallus with rusty spots, immersed or slightly sessile apothecia with a thin true exciple and the absence of lichen substances (Andreev 2003).

#Mycoblastus alpinus (Fr.) Th. Fr. ex Hellb. - on mosses, 11, LE.

*Myriolecis zosterae var. palanderi (Vain.) Śliwa et al. – on plant debris, sandstone, siliceous stones, 10, 11, LE. – Distribution in neighboring regions: Svalbard (Konoreva and Chesnokov 2022). Myriolecis zosterae var. palanderi differs from the M. zosterae var. zosterae (Ach.) Śliwa et al. by the moderately to heavily pruinose apothecial disc which is also predominantly dark coloured (Śliwa 2007).

Nephroma expallidum (Nyl.) Nyl. - among mosses, 7, 8, LE.

Ochrolechia grimmiae Lynge – on mosses, 7, LE.

Orphniospora moriopsis (A. Massal.) D. Hawksw. - on siliceous stone, 7, LE.

Physcia tenella (Scop.) DC. - on siliceous stones, 10, MSK-L.

Placopsis gelida (L.) Linds. (Fig. 4C) - on small siliceous stone, 7, 12, LE.

Placynthium asperellum (Ach.) Trevis. - on sandstones, 4, 5, LE.

Polyblastia bryophila Lönnr. - on soil, 6, LE.

*Polyblastia gothica Th. Fr. – on soil, 8, LE. – Distribution in neighboring regions: Svalbard (Øvstedal et al. 2009), Murmansk Region (Urbanavichus and Fadeeva 2013), Severnaya Zemlya (Zhurbenko and Matveeva 2006). Polyblastia gothica is similar to Agonimia gelatinosa (Ach.) M. Brand & Diederich by dark subgelatinous thallus, but is distinguished by slightly immersed perithecia (Polyblastia gothica – one-quarter to one-half, Agonimia gelatinosa – one-half to fully immersed) and smaller ascospores (Polyblastia gothica – 15-28 × 7-15 µm, Agonimia gelatinosa – 25-75 × 12-30 µm) (Øvstedal et al. 2009, Smith et al. 2009).

Protomicarea alpestris (Sommerf.) McCune - on soil, 11, LE.

#Racodium rupestre Pers. - on soil, 11, LE.

Rhexophiale rhexoblephara (Nyl.) Hellb. (Fig. 4D) - on soil, 11, LE.

Rhizocarpon eupetraeoides (Nyl.) Blomb. & Forssell - on siliceous stone, 11, LE.

#Rhizocarpon ferax H. Magn. - on siliceous stone, 7, LE.

Scytinium imbricatum (P. M. Jørg.) Otálora et al. - on soil, 6, LE.

#Scytinium intermedium (Arnold) Otálora et al. - on soil, 10, LE.

Sporastatia polyspora (Nyl.) Grummann - on siliceous stone, 7, LE.

Sporodictyon schaererianum A. Massal. - on soil, 10, LE.

#Stereocaulon glareosum (Savicz) H. Magn. - on soil, 10, 11, LE.




Fig. 4. New species for the Franz Josef Land archipelago: A – *Candelariella borealis* M. Westb., B – *Lobaria linita* (Ach.) Rabenh., C – *Placopsis gelida* (L.) Linds., D – *Rhexophiale rhexoblephara* (Nyl.) Hellb.

LICHENS OF THE FRANZ JOSEF LAND ARCHIPELAGO

**Umbilicaria maculata Krzew. et al. (Fig. 5) – on siliceous stones, 1, 2, ALTB. – Rare species. Umbilicaria maculata was recently described from Europe (Krzewicka et al. 2009). It is known from Russia from the Altai Territory, the Republic of Altai and Kabardino-Balkaria (Davydov et al. 2019). It is characterized by having a monophyllous, flattened, maculate thallus adhering to the substratum, with sparse or lacking cilia, and sessile omphalodisc apothecia with crenulated margin (Krzewicka et al. 2009).




Fig. 5. Upper surface of *Umbilicaria maculata* Krzew. et al. with maculae and apothecia. Scale bar = 5 mm.

EXCLUDED TAXA

Alectoria nigricans var. tschuctschorum Vain. - This species was published by Savicz (1932) from Hooker Island (Sedov Cape). However, during the revision of Alectoria Ach. in the LE the specimen was redefined by I. S. Stepanchikova and D. E. Himelbrant as Bryocaulon hyperboreum.

References

ALEXANDROVA, V. D. (1969): Over and underground mass of plants in polar desert plant community of Aleksandra Land Island (Franz Joseph Land). *In*: V. D. Alexandrova (ed.): The Problems of Botany. Vol. XI. Papers on Coenology, Geography, Ecology and utilisation of vegetation of the USSR. Nauka, Leningrad, pp. 47–60. (In Russian).

- ALEXANDROVA, V. D. (1977): Structure of plant communities of polar desert in Zemlya Aleksandry Island (Zemlya Frantsa Iosifa). *In*: Z. V. Karamysheva (ed.): The Problems of Ecology, Geobotany, Botanical geography and Floristics. Nauka, Leningrad, pp. 26–36. (In Russian).
- ALEXANDROVA, V. D. (1981): Open plant communities of the polar desert of the Alexander Land Island (Franz Josef Land) and their classification. *Botanicheskii Zhurnal*, 66: 636-649. (In Russian with English summary).
- ALEXANDROVA, V. D. (1983): The vegetation of polar desert of the USSR. Nauka, Leningrad, 143 p. (In Russian).
- ANDREEV, M. P. (2003): Family Lecanoraceae Fée emend. Hafellner. *In*: N. S. Golubkova (ed.): Handbook of the lichens of Russia. Vol. 8. Nauka, St. Petersburg: pp. 111–184. (In Russian).
- ANDREEV, M., KOTLOV, Y. and MAKAROVA, I. (1996): Checklist of lichens and lichenicolous fungi of the Russian Arctic. *Bryologist*, 99: 137-169.
- DAVYDOV, E. A., URBANAVICHUS, G. P., URBANAVICHENE, I. N. and SELIVANOV, A. E. (2019): Umbilicaria freyi – A new lichen species for Russia and other noteworthy records of Umbilicaria from the Elbrus region (Central Caucasus, Kabardino-Balcaria). Turczaninowia, 22(2): 94-109. (In Russian with English summary).
- DZHENYUK, S. L. (2014): Climate-forming factors and climatic specific features of the Franz-Josef Land Region. *Trudy Kolskogo Nauchnogo Tsentra RAN*, 4(23): 61-69. (In Russian with English summary).
- ELENKIN, A. A., SAVICZ, V. P. (1912): Lichens collected by I. V. Palibin during the journey of icebreaker "Ermak" in the Arctic ocean in 1901. *Trudy Imperatorskago Botanicheskago Sada Petra Velikago*, 32: 69-100. (In Russian).
- FISCHER, H. (1899): Report on the flora of Franz Josef Land from Cape Barents to Cape Neale. *In*: F. G. Jackson (ed.). A thousand days in the Arctic. Vol. 2. Cambridge University Press, New York: pp. 547–553.
- GAGARINA, L. V. (2015): Gyalectoid lichens (Families Gyalectaceae Stizenb. and Coenogoniaceae (Fr.) Stizenb.) in extratropical Eurasia. St. Petersberg: Nestor-Istoriya. 240 p. (In Russian).
- GOVORUKHA, L. S. (1968): Landscape and geographical characteristic of Franz Josef Land. *Proceedings of the AARI (Arctic and Antarctic Scientific Research Institute)*, 285: 86-117. (In Russian).
- HALONEN, P., MYLLYS, L., VELMALA, S. and HYVÄRINEN, H. (2009): *Gowardia* (Parmeliaceae) A new alectorioid lichen genus with two species. *Bryologist*, 112: 138-146.
- JØRGENSEN, P. M. (2007): Massalongiaceae. In: T. Ahti, P. M. Jørgensen, H. Kristinsson, R. Moberg, U. Søchting & G. Thor (eds.): Nordic lichen flora. Vol. 3. Cyanolichens. Uddevalla: pp. 87–90.
- KONOREVA, L., CHESNOKOV, S. (2021): Lichens of the Innvika Bay, Prins Oscars Land (Nordaustlandet, Svalbard). Czech Polar Reports, 11(2): 253-269.
- KONOREVA, L., CHESNOKOV, S. (2022): Lichens of Frankenhalvøya Peninsula (Northern part of Barentsøya, Svalbard archipelago). *Polish Polar Research*, 43(1): 39-70.
- KONOREVA, L. A., KHOLOD, S. S., CHESNOKOV, S. V. and ZHURBENKO, M. P. (2019a): Lichens of Franz Josef Land archipelago. *Polish Polar Research*, 40(2): 139-170.
- KONOREVA, L., KOZHIN, M., CHESNOKOV, S. and HONG, S. G. (2019b): Lichens and vascular plants in Duvefjorden area on Nordaustlandet, Svalbard. *Czech Polar Reports*, 9(2): 182-199.
- KRISTINSSON, H., ZHURBENKO, M. and HANSEN, E. S. (2010): Panarctic checklist of lichens and lichenicolous fungi. CAFF Technical Report, 20: 1-120.
- KRZEWICKA, B., GARSÍA, M. A., JOHANSEN, S. D., SANCHO, L. G. and MARTÍN, M. P. (2009): Morphological and nuclear ribosomal DNA data support distinguishing two new species of *Umbilicaria* (Umbilicariaceae, Ascomycota) from Europe. *Lichenologist*, 41: 631-648.
- KUKWA, M., ZHURBENKO, M. P. (2010): Notes on the lichen genus *Lepraria* from the Arctic. *Graphis Scripta*, 22: 3-8.
- KULYUGINA, E. (2013): Vegetation of the Vasyakha River Basin (Yugorsky Peninsula, Pai-Hoy Ridge) A case study of vegetation diversity in the European sector of the Russian Arctic. *CAFF Proceedings Report*, 10: 60-63.

- LYNGE, B. (1931): Lichens collected on the Norvegian scientific expedition to Franz Josef Land 1930. *Skrifter Svalbard og Ishavet*, 38: 1-31.
- MATTIROLO, O., BELLI, S. (1903): Cryptogamae. In: Osservazioni scientifi che eseguite durante la Spedizione polare di S. A. R. Luigi Amedeo di Savvia duca degli Abruzzi 1899-1900. Parte 2. Vol. 2. Botanico. Ulrico Hoepli, Milano: pp. 649–685.
- ORANGE, A., JAMES, P. W. and WHITE, F. J. (2001): Microchemical methods for the identification of lichens. London. 101 p.
- PYSTINA, T. N. (2019): Arctocetraria andrejevii (Oxner) K\u00e4rnefeldt et Thell. In: S. V. Degteva (ed.): Red Data Book of the Komi Republic. Syktyvkar: Komi Republican Printing House LLC. 163 p. (In Russian).
- ØVSTEDAL, D. O., TØNSBERG, T. and ELVEBAKK, A. (2009): The lichen flora of Svalbard. Sommerfeltia, 33: 1-393.
- SAVICZ, V. P. (1932): Die während der expedition des eisbrechers "G. Sedow" im jahre 1929 auf Franz-Joseph Land von I. M. Iwanow gesammelten flechten. *Transactions of the Arctic Institute*, 2: 53-58. (In Russian).
- ŚLIWA, L. (2007): A revision of the Lecanora dispersa complex in North America. Polish Botanical Journal, 52: 1-70.
- SMITH, C. W., APTROOT, A., COPPINS, B. J., FLETCHER, A., GILBERT, O. L., JAMES, P. W. and WOLSELEY, P. A. (eds). (2009): The Lichens of Great Britain and Ireland. The British Lichen Society, London. 1046 p.
- THELL, A., KÄRNEFELT I. (2011): Arctocetraria. In: A. Thell & R. Moberg (eds.): Nordic Lichen Flora. Vol. 4. Parmeliaceae. Uppsala, pp. 18–19.
- THELL, A., WESTBERG, M. (2011): Brodoa. In: A. Thell & R. Moberg (eds.): Nordic Lichen Flora. Vol. 4. Parmeliaceae. Uppsala, pp. 22–24.
- URBANAVICHUS, G. P., FADEEVA, M. A. (2013): Addition to the lichen flora of Pasvik Reserve (Murmansk Region). Vestnik Tverskogo gosuderstvennogo universiteta. Seria Biologia I Ecologia, 30(7): 77-84. (In Russian with English summary).
- URBANAVICHUS, G., AHTI, T. and URBANAVICHENE, I. (2008): Catalogue of lichens and allied fungi of Murmansk Region, Russia. *Norrlinia*, 17: 1-80.
- URBANAVICHUS, G., URBANAVICHENE, I. (2014): An inventory of the lichen flora of Lagonaki Highland (NW Caucasus, Russia). *Herzogia*, 27(2): 285-319.
- VITIKAINEN, O. (1994): Taxonomic revision of *Peltigera* (lichenized Ascomycotina) in Europe. *Acta Botanica Fennica*, 152: 1-96.
- WESTBERG, M. (2007): *Candelariella* (Candelariaceae) in western United States and northern Mexico: The polysporous species. *The Bryologist*, 110(3): 375-390.
- WESTBERG, M., MOBERG, R., MYRDAL, M., NORDIN, A. and EKMAN, S. (2021): Santesson's Checklist of Fennoscandian Lichen-Forming and Lichenicolous Fungi. Uppsala University, Museum of Evolution. 933 p.
- ZHURBENKO, M. P. (1999): Lichens of the Polar Urals in the valley of the Sob River. *Novosti* Sistematiki Nizshikh Rastenii, 33: 120-130. (In Russian).
- ZHURBENKO, M. P. (2009): Lichenicolous fungi and some lichens from the Holarctic. Part II. *Opuscula Philolichenum*, 7: 121-186.
- ZHURBENKO, M. P. (2010): Lichenicolous fungi and lichens growing on *Stereocaulon* from the Holarctic, with a key to the known species. *Opuscula Philolichenum*, 8: 9-39.
- ZHURBENKO, M. P., MATVEEVA, N. V. (2006): Terricolous lichens of the Bolshevik Island (Severnaya Zemlya Archipelago). *Botanicheskii Zhurnal*, 91(10): 1457-1484. (In Russian with English summary).
- ZHURBENKO, M. P., SANTESSON, R. (1996): Lichenicolous fungi from the Russian Arctic. *Herzogia*, 12: 147-161.

Web sources / Other sources

[1] https://upload.wikimedia.org/wikipedia/commons/b/b6/Outline_Map_of_Franz_Josef_Land.svg