DOI: 10.1111/avsc.12605

RESEARCH ARTICLE



Global change, novel ecosystems and the ecological restoration of post-industrial areas: The case of a former brown coal mine in Søby, Denmark

Timo Conradi¹ Maria V.J. Henriksen² | Jens-Christian Svenning^{2,3}

¹Plant Ecology, Bayreuth Center of Ecology and Environmental Research (BayCEER), University of Bayreuth, Bayreuth, Germany

²Section for Ecoinformatics and Biodiversity, Department of Biology, Aarhus University, Aarhus C, Denmark

³Department of Biology, Center for Biodiversity Dynamics in a Changing World (BIOCHANGE), Aarhus University, Aarhus C, Denmark

Correspondence

Timo Conradi, Plant Ecology, Bayreuth Center of Ecology and Environmental Research (BayCEER), University of Bayreuth, Universitätsstraße 30, 95447 Bayreuth, Germany.

Email: Timo.Conradi@uni-bayreuth.de

Funding information

This work is a contribution to JCS's Carlsberg Foundation Semper Ardens project MegaPast2Future (grant CF16-0005), his VILLUM Investigator project "Biodiversity Dynamics in a Changing World" funded by VILLUM FONDEN (grant 16549), and the Danish National Research Foundation Niels Bohr professorship project Aarhus University Research on the Anthropocene (AURA)

Co-ordinating Editor: Guillaume Decocq

Abstract

Questions: Can multi-decadal vegetation changes in a decommissioned brown coal mine be attributed to global-change forcing? Given novel drivers of community assembly and ongoing global change, what are sensible restoration goals and strategies for large post-industrial areas?

Location: A decommissioned brown coal mine near Søby, central Denmark (56°01'45'' N, 9°04'4'' E).

Methods: We resurveyed the plant communities of the mine 31 years after an initial survey. Changes in the prevalence of exotic species and species indicator values for environmental conditions were used to link the observed vegetation changes to global change factors.

Results: The plant communities, including their unmined reference sites, changed over the 31-year period toward plant communities with higher proportions of exotics, nitrophilous, warmth- and moisture-indicating species, and species of low foraging quality for deer. The changes are consistent with the novel drivers of community assembly at the site, such as the introduction of exotic species, increased nitrogen deposition, elevated temperatures, steadily increasing groundwater level post mining, and the massive comeback of red deer.

Conclusions: The global-change forcing of novel plant communities suggests that it is becoming increasingly difficult to restore historical references. It may thus be more sensible to acknowledge novelty and adopt an open-ended approach for the restoration of this and similar post-industrial areas, e.g. using rewilding principles to promote biodiverse self-sustaining ecosystems.

KEYWORDS

brown coal mining, ecological restoration, global change, novel ecosystems, open-endedness, rewilding

This is an open access article under the terms of the Creative Commons Attribution License, which permits use, distribution and reproduction in any medium, provided the original work is properly cited.

© 2021 The Authors. Applied Vegetation Science published by John Wiley & Sons Ltd on behalf of International Association for Vegetation Science

1 | INTRODUCTION

Applied Vegetation Science 📚

Human impacts on Earth are accelerating, with an increasing number of habitats being destroyed, fragmented or degraded (Venter et al., 2016; IPBES, 2019). To avert declines in biodiversity and ecosystem functioning, nature conservation managers are restoring degraded and destroyed ecosystems alongside the protection of remaining habitats. The goal of ecological restoration is to improve abiotic and biotic conditions and to provide new habitat for endangered and other target species, and its success is often measured by how well the biodiversity or ecosystem functions of a reference system are emulated (Benayas et al., 2009; Kollmann et al., 2016). Ecological restoration projects often use remnant (near-)intact patches or historical descriptions of ecosystems as references, but in some cases, the ecological or societal context makes a full restoration unlikely, for instance in heavily disturbed sites. In such cases, a partial restoration of a reference is a more feasible target (Gann et al., 2019).

Reference ecosystems have often assembled under conditions that are unlike those of today (often prior to the Industrial Revolution). Given the increasing novelty of ecological drivers, the use of reference ecosystems as restoration targets is thus increasingly questioned. In a recent contribution, Wilsey (2021) argued that multiple global change factors such as climate change, nutrient additions or altered regional species pools make it increasingly difficult to establish plant communities similar to reference ecosystems that assembled under very different conditions in the past (Choi, 2007; see also Harris et al., 2006). If novel drivers of community assembly promote the formation of plant communities that are unlike ancient reference points and force further continual change in ecosystems, managers will have to work increasingly hard and invest large amounts of precious resources to reach and maintain ancient reference points (Hobbs et al., 2006, 2009).

As an alternative to using references, restoration targets can also be more flexibly defined. For instance, restoration targets can be the provision of alternative habitat for certain species or — more forward-looking – projections of future vegetation states that are in equilibrium with future conditions (Gann et al., 2019; Conradi et al., 2020 — although such projections have considerable uncertainties; Thuiller et al., 2019). Alternatively, and open-ended approach may be adopted, where natural processes are restored that, under contemporary and future conditions, allow ecosystems to adapt on a new trajectory toward a desired ecosystem state (e.g. a biodiverse, spatio-temporal dynamic habitat mosaic) rather than prescribing a fixed vegetation target based on surroundings or history (Hughes et al., 2011, 2012).

The question of using references vs adopting an open-ended approach is pertinent in the restoration of decommissioned surface mines. In particular, spontaneous vegetation succession in decommissioned surface mines (i.e. passive restoration/rewilding) may serve as a prime example for the formation of novel ecosystems. Such mines have experienced profound and large-scale disturbances, including the removal of vegetation and soil, and often also artificial lowering of the groundwater table, which are necessary to extract resources from below-ground (Kirmer & Tischew, 2019). This results in the large-scale availability of newly exposed surfaces for succession, which promotes the establishment of non-native species (Theoharides & Dukes, 2007) that are common members of today's species pools (van Kleunen et al., 2015) and thus often immigrate from the surroundings or have been planted to stabilize soils and initiate succession (Dutta & Agrawal, 2003; Prach et al., 2015). Due to the absence of humans over vast areas, decommissioned mines often provide important habitat for wildlife that is likely to influence vegetation dynamics (Müller et al., 2017; Beale & Boyce, 2020; Lituma et al., 2021). Regarding the question of using references vs an openended approach, this is relevant because the presence or absence of large herbivores can strongly influence vegetation trajectories (Shiponeni & Milton, 2006; Thrippleton et al., 2018), and a desired reference state may not be reached if the animal community is (functionally) different from that of the reference state (Schweiger et al., 2019). Another interesting feature in some mines is that the successional dynamics are acting on an abiotic template in disequilibrium due to a constantly rising groundwater table after mining. This not only creates increasingly moister soil conditions in the lower parts of the mines, but can also lead to subsidence of slopes when pore space of the bedrock becomes filled with water (Højrup & Swanson, 2018; Hancock et al., 2020). In addition to these factors, the ecological dynamics are likely to be influenced by anthropogenic climate change (IPCC, 2014) and elevated rates of nutrient deposition relative to the conditions under which most reference ecosystems have assembled (Galloway et al., 2004; Bobbink et al., 2010). Decommissioned mines are thus true melting pots of novel ecological drivers, which may pose limitations to restoring and maintaining fixed references, especially if these references assembled under conditions that are unlike today's.

Ecological novelty in decommissioned mines is often discussed as a consequence of irreversible changes to the substrates for plant growth due to mining. However, after this singular disturbance event, global changes continue and further alter this novel template. Continual environmental change is expected to be forcing changes in plant communities toward increasing novelty (in terms of difference to the baseline), implying that any fixed restoration goal may soon be in disequilibrium with the abiotic and biotic factors of plant community assembly (Williams et al., 2021).

There are few empirical studies that have attempted to attribute long-term vegetation dynamics in decommissioned mines to multiple global change factors. Attributing the causes of vegetation change is critical for developing effective and global change-robust restoration strategies. For instance, if no fingerprint of global change on vegetation change is diagnosed, using historical and other fixed references as restoration targets may be well justified. By contrast, if global-change forcing of vegetation dynamics is diagnosed, an open-ended approach to restoration in which ecosystems are allowed to adapt on a new desirable trajectory rather than managed to resemble a reference state may be more practicable (Hughes et al., 2011, 2012). In this contribution, we present a case study of long-term (31 years) spontaneous vegetation dynamics in a decommissioned brown coal mine in Denmark. Our goal is not to evaluate the success of this passive restoration in terms of the similarity to reference ecosystems or how many rare species established. Rather, our goals are to detect vegetation change and assess its links to multiple novel drivers of community assembly. We see the greatest value of this analysis in revealing if and which global change drivers act upon vegetation dynamics in the mine (these drivers should also influence actively restored sites), and use our findings to discuss possible restoration targets and strategies (i.e., fixed state vs open-ended) for this and similar post-industrial ecosystems.

2 | METHODS

2.1 | Study site

Our study site is a former brown coal mine near Søby, Denmark (56°01'45" N and 9°04'45" E) with a size of ca. 1,100 ha. The mine is surrounded by a flat agricultural landscape, small villages and coniferous plantations. Mean annual temperature is 7.5°C, the highest monthly mean occurs in August with 20.1°C (day) and the lowest in February with -3.1°C (night). Mean annual precipitation is 781 mm and distributed evenly among the months, but with a peak from September to November. The surface is up to 30 m of uncompacted Pleistocene sand perched on brown coal layers. The natural vegetation in the region would likely be oak-dominated woodland (with Quercus petraea and Quercus robur) as well as open grass- and heathland areas (Odgaard, 1994), but the landscape had been transformed into a Calluna vulgaris heathland maintained by sod cutting and sheep grazing centuries before industrial mining started during World War I (Odgaard, 1994). To extract the coal, the groundwater table in the area was artificially lowered and sand layers were removed. The sand was deposited within the mining site, creating a topographically diverse landscape with large hills of sand and pits where coal was extracted.

When brown coal mining ended in 1971, the groundwater table rose again - a process that is continuing. This turned some of the pits into lakes, and creates increasingly moister conditions in habitats that once were well elevated above the groundwater table. Another consequence of the rising groundwater table is the filling of pores in the loose sand, making the terrain susceptible to subsidence and the ground surface can drop several meters in such events. In addition, landslides occur frequently at lake sides (Højrup & Swanson, 2018). To reduce sand drift by wind into surrounding areas, exotic lodgepole pine (Pinus contorta) was planted in parts of the mining site as a reclamation measure in the 1950s and 60s and into the early 70s (just after the brown coal extraction stopped) and has since naturalized at the site. The area has also seen a massive comeback of large herbivores, in particular red deer (Cervus elaphus), but also fallow deer (Dama dama) and roe deer (Capreolus capreolus). Population densities at the site are estimated to be 27 red deer

 $\frac{3 \text{ of } 12}{2}$

 $\rm km^{-2}$, five fallow deer $\rm km^{-2}$ and five roe deer $\rm km^{-2}$ (Dahm, 2013). As in most industrial regions, atmospheric nitrogen deposition strongly increased throughout the late 19th and the 20th century. In 1860 and 1990, i.e., 50 years before and 20 years after mining, respectively, atmospheric N deposition was estimated to be 100–250 mg N m⁻² year⁻¹ and 1,000–2,000 mg N m⁻² year⁻¹ respectively (Galloway et al., 2004). Nitrogen deposition rates have declined in Denmark since 1990, but were still high in 2016 with 1,300 mg m⁻² year⁻¹ (Denmark-wide average), exceeding critical loads for sensitive ecosystems (Ellermann et al., 2018).

2.2 | Vegetation sampling

Sørensen (1984) conducted a first survey of the floristic composition of six habitat types in the former mining site: open sand, dry and wet meadow, heathland, broad-leaved deciduous forest, and conifer plantations (Figure 1). From each habitat type, he selected up to six sites where mining had taken place and were then recovering, and one or two reference sites that were not mined, resulting in a total of 36 sites. No reference sites were available for the open sand habitat, but, as mentioned above, our goal was not to assess convergence toward reference sites, but detection and attribution of vegetation changes. For each site, Sørensen (1984) recorded a comprehensive species list.

We resurveyed 35 sites in June and July 2015, but with a different vegetation sampling approach. Within each site, five plots of 5-m radius were randomly selected in a Geographic Information System software, and the presence of vascular plant species in these plots was noted. Trees >2 m tall were not recorded by us because we focused on spontaneous dynamics since 1984 and the majority of the trees had been planted for erosion control or forestry purposes. The minimum distance between plots was constrained by the size of the sites, with a minimum distance of 12 m, 30 m and 55 m for sites up to 2 ha, 7.5 ha and 20 ha, respectively. In larger sites, the minimum distance between plots was 90 m. If the randomly generated plot coordinates were in a lake, we selected the next closest terrestrial location. We pooled the plots from each site to obtain one species list per site, which we compared to Sørensen's species list from 1984. Because we sampled a smaller total area than Sørensen (1984), lowabundant species may have been recorded with lower probability by our survey, but we believe this does not introduce a systematic bias to our results. The nomenclature follows Frederiksen et al. (2006).

2.3 | Data analysis

We analyzed vegetation changes between the 1984 and 2015 censuses in relation to changes in abiotic factors and herbivory. To this end, we extracted for each plant species Ellenberg Indicator Values (EIVs) from Ellenberg et al. (1992) for light, temperature, nitrogen, soil reaction and soil moisture, as well as the foraging value for deer from Briemle et al. (2002). The EIVs characterize the environmental




FIGURE 1 Terrestrial habitat types of a former brown coal mine near Søby, Denmark. (a) Open sand; (b) dry meadow with self-sown *Pinus sylvestris* (the only pine native to northern Europe, albeit historically exterminated from Jutland); (c) wet meadow; (d) heathland; (e) broad-leaved forest; (f) conifer forest. The conifer visible on most pictures is lodgepole pine (*Pinus contorta*), a North American tree species that has been planted for erosion control in the 1950–70s and is now very common and widely naturalizing at the site. Picture credits: Jens-Christian Svenning

conditions under which plant species occur most frequently in plant communities and have been assigned by experts. They range from 1 to 9 (except moisture, which ranges from 1 to 12), with a low value indicating that a species is occurring mostly in habitats with e.g. low light or moisture availability. Because they are good surrogates of the actual environmental conditions, EIVs are frequently used by European plant ecologists to infer spatial or temporal changes in environmental conditions (Diekmann, 2003). We used the species' EIVs to compute community mean indicator values for each site in each census year.

For each of the six habitats, we performed non-metric multidimensional scaling (NMDS) of the site species lists from 1984 and 2015 to visualize compositional differences between sites and censuses. Compositional dissimilarity was quantified using the Sørensen index. We fitted environmental vectors (linear trends) of the mean indicator values to find directions in the ordination space toward which the community mean indicator values change most rapidly and to which they have maximal correlations with the ordination configuration. The NMDS and the fitting of environmental vectors were conducted using the *vegan* package in R (Oksanen et al., 2019). The NMDS and the mean indicator values are computed from the same information, i.e., species composition. Their correlation is thus inflated and we therefore do not report the correlation coefficients or judge significance, but the environmental vectors are still useful for interpretation (Zelený & Schaffers, 2012).

To compare the community mean indicator values between 2015 and 1984 we computed an effect size, the log response ratio for each habitat as $\ln(\overline{X}_{2015}/\overline{X}_{1984})$. Therein, \overline{X}_{2015} and \overline{X}_{1984} are the average mean indicator values of all sites in 2015 and 1984 respectively (Hedges et al., 1999). A positive effect size indicates an increase of the community mean indicator value between the censuses. The standard deviation of the effect sizes of the individual sites was also computed. The analysis of effect sizes is not affected by inflated correlations and offers a straightforward temporal comparison, whereas the NMDS also visualizes differences between the sites of each census.

In addition, we had a closer look at the species that were found in 2015, but not in the 1984 census. Specifically, we examined their indicator values and prevalence across our sampling plots. This was done for each habitat separately.

3 | RESULTS

All sites and habitats showed marked compositional changes between 1984 and 2015 (Figure 2). This is reflected by the 1984 and 2015 species lists clustering at opposite ends of the ordination diagrams. The temporal change analysis using the response ratios (Figure 3) supported the environmental trends seen in the NMDS. The vegetation changes in all habitats appear to be driven by succession toward more closed communities, as indicated by the increasing dominance of shade-tolerant plant species. Nutrient-demanding species increased in all except the dry meadow and broad-leaved forest habitats. Warmth-demanding species increased in all but the wet meadow and broad-leaved forest habitats. Moisture-indicating

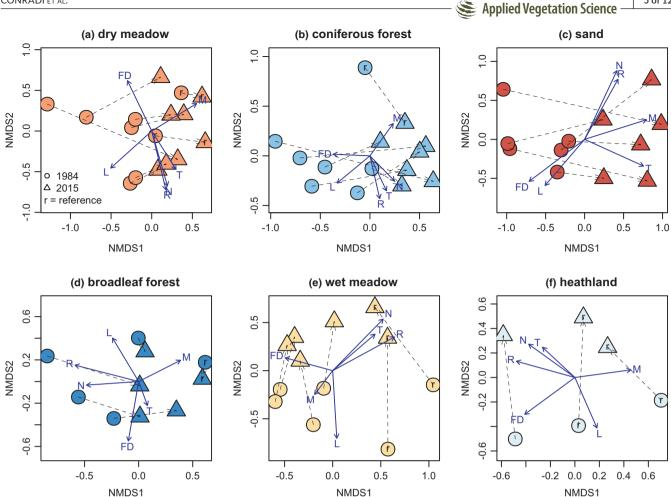


FIGURE 2 Non-metric multidimensional scaling (NMDS) of plant species lists from six habitat types of a former brown coal mine near Søby, Denmark. Symbols represent sampling sites and census year (circles, 1984; triangles, 2015). Black arrows link the 1984 and 2015 species lists of the same site. Blue arrows show linear trends of community mean indicator values: L = light; M = soil moisture; N = soil nitrogen, R = soil reaction; T = temperature, FD = foraging value for deer. Community mean indicator values without significant correlation with the NMDS are not shown. No reference sites were available for the sand habitat

species increased in the sand patches and in some of the dry meadows and coniferous forests, probably as a result of the continuously increasing ground water table at the mining site. In the coniferous forest and some of the sand and heathland sites, there was also a shift toward species with low foraging value for deer throughout the study period. In the other habitats, temporal shifts in species composition were not related to foraging value for deer (Figure 3), although foraging value was related to spatial variation in species composition (Figure 2). Soil reaction seems to have increased in all but the broadleaved forest habitat. Notably, there were also strong temporal dynamics in the unmined reference sites of most habitats (Figure 2).

Appendix S1 in the Supporting Information shows newcomer species per habitat, i.e., species that were found in a habitat in 2015, but not in 1984, and their prevalence in the plots of each habitat type in 2015. A consistent pattern was the widespread establishment of woody species, such as broad-leaved trees that are dominants (*Fagus sylvatica*) and subdominants (*Quercus petraea*, *Quercus robur*) of latesuccessional forests on acidic soils, but also nutrient-demanding trees such as *Acer pseudoplatanus*, which is not historically native to Denmark (albeit very widely naturalized since its introduction from Germany in the 18th century). Notable is the abundant establishment of two North American tree species, black cherry (*Prunus serotina*) and lodgepole pine (*Pinus contorta*), the latter widely planted in the mining site in the 1950s-70s as part of the reclamation efforts.

5 of 12

The newcomer species often had different habitat requirements than species that were lost from a habitat type between the two censuses (see Appendices S2–S7). For example, in most habitats, newcomer species had lower indicator values for light and higher indicator values for nitrogen than species that were lost from a habitat type.

4 | DISCUSSION

4.1 | Novel drivers of community assembly

The successional dynamics at the Søby mine area show numerous symptoms of global change (Table 1). We do not have time series of environmental data from our study site or records of the changing

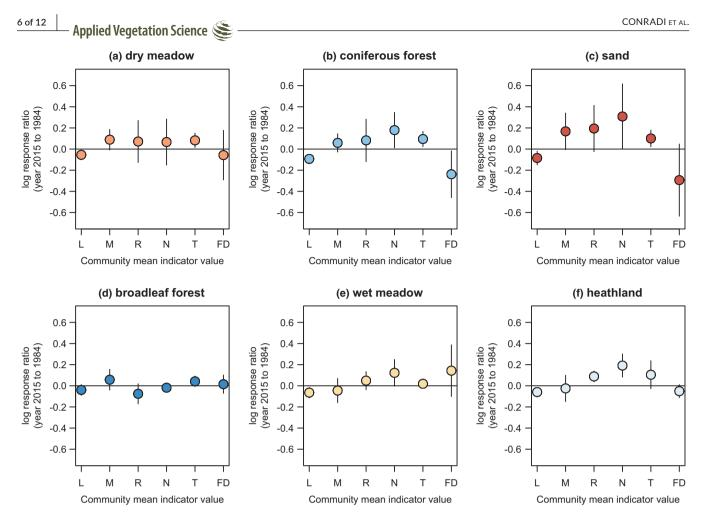


FIGURE 3 Relative difference in community mean indicator values between the 1984 and 2015 surveys of six habitat types of a former brown coal mine near Søby, Denmark. The difference is expressed as the log response ratio (dots) of the community mean indicator values in 2015 and 1984. Positive values indicate an increase in mean indicator values between 1984 and 2015. Bars indicate the standard deviation

numbers of exotic species in the surrounding area that would have enabled a more direct attribution of the observed vegetation changes to global changes. However, the observed symptoms can be interpreted as circumstantial evidence because they are consistent with findings from other studies and would not be expected in a succession that is not influenced by global changes, e.g. a succession that would have taken place in the pre-industrial era. For instance, the increase of warmth-demanding species is consistent with positive anomalies of mean annual temperatures in Denmark in most years after 1985 (relative to the 1981-2010 mean; in contrast to almost entirely negative anomalies prior to 1985) (Cappelen, 2019) and with the period 2001-2010 being the warmest decade since Danish records began (Rasmussen, 2018), and mirrors the temperature-driven compositional changes reported from other ecosystems (IPCC, 2014). The increase in thermophilous species is not driven by the exotics, which were less warmth-demanding than the native species in our data set (Appendix S8 and S9). The results are also robust to removing the most "thermophilous" exotic species, Prunus serotina, which is also the most frequent newcomer (see Appendixes S10 and S11). The high abundance of exotic species reflects that intended and unintended introductions of exotic plant species to the region have increased the number of potential community members, some of which have been purposefully widely planted at Søby (prior to the first survey) and are now spreading to other habitat types (e.g. Pinus contorta), whereas others established largely spontaneously in large numbers (e.g. Prunus serotina). A recent analysis of the longterm monitoring program of Danish habitats has found these two species to be among the most invasive exotic species, with both exhibiting increasing trends (Damgaard et al., 2019). Establishment in early phases of succession is an important determinant of successional trajectories (Tischew et al., 2014; Conradi & Kollmann, 2016), and immigration into abandoned open-cast mines strongly depends on the species pools in the surroundings (Kirmer et al., 2008; Prach et al., 2015). While exotic species are not necessarily more abundant in decommissioned mines than in their surroundings if succession is sporadic (Tischew et al., 2014), exotics are often planted in mine reclamation due to their ability to achieve rapid ground cover and stabilize soils. Both has happened at Søby, which may result in exotic species being permanent members of the plant communities in this decommissioned mine.

In four habitats, we observed an increasing community mean nitrogen indicator value between 1984 and 2015. This was driven by

7 of 12

Factor	Symptom at Søby
Natural processes	
• Succession	Decrease of light-demanding speciesEstablishment of woody species
Local anthropogenic environmental modification	
Rising groundwater table after miningUnstable geomorphologyCreation of virgin soil	 Increase of moisture-demanding species Not investigated, but frequent slope subsidence Presence of initial vegetation (sand slacks)
Global change factors	
 Climate change Exotic species in species pool Nitrogen deposition Megafauna recovery 	 Increase of warmth-demanding species Increased prevalence of exotic species Increase of N-demanding Selection for species with low palatability for deer
Intended post-industrial use (not analyzed)	
 Nature conservation Recreation Forestry Agriculture 	 Management of open habitats Hunting (influencing red deer movement) Conifer plantations^a Not applicable

^aLargely abandoned since planting the unstable ground did not allow use of heavy forestry machines.

both a loss of species associated with nutrient-poor habitats and the immigration of new species with high nutrient demands (Appendixes S2-S7 sites with semi-natural ecosystems in Denmark also found species with high EIV for N to have increased and species with low EIV for N to have decreased (Timmermann et al., 2015). The loss of species associated with nutrient-poor habitats may be explained by high atmospheric N deposition rates in Denmark (Ellermann et al., 2018). The effects of atmospheric N deposition vary in type and magnitude by ecosystem (Simkin et al., 2016), but one important effect is elevated soil N availability (Bobbink et al., 1998, 2010), which may have led to the competitive exclusion of species with low N indicator value at Søby. Elevated soil N availability may have also favored the establishment of the new species with higher nutrient demands between 1984 and 2015 at Søby. Søby mine was already surrounded by an intensively used agricultural matrix before the 1984 survey (pers. obs.), so it is unlikely that the increased occurrence of N-demanding species is due to an increased propagule pressure from the matrix. It is more likely that the establishment (rather than the dispersal) of these species is no longer limited. An alternative explanation may be that soils have matured between the two censuses. However, even the unmined reference sites on mature soils exhibited higher mean nitrogen indicator values in 2015 (Appendix S12), indicating that soil maturation is not the primary driver behind the higher proportions of nutrient-demanding species.

Lastly, there has been a massive comeback of a large herbivore at Søby, the red deer (*Cervus elaphus*; Müller et al., 2017), and consumptive uptake by red deer is a significant factor of species composition in most habitats at Søby (Figure 2). Red deer has been shown to influence plant dispersal (Heinken & Raudnitschka, 2002) and the recruitment and composition of tree species (Kuijper et al., 2010), and to sometimes maintain open vegetation (Tschöpe et al., 2011; Riesch et al., 2019, 2020). Wild large herbivores such as red

deer are not a "novel" component of European ecosystems, but have shaped ecosystem structure and nutrient cycling for millennia prior to their widespread extinctions in the Late Pleistocene and the sharp range contractions of many remaining species through the Holocene (Sandom et al., 2014; Crees et al., 2016; Schowanek et al., 2021). However, the baseline for the conservation of many natural ecosystems often is a Holocene-to-preindustrial state with only small populations of wild large herbivores. Previously extirpated or near-extirpated large herbivores are currently repopulating many areas across Europe (Deinet et al., 2013), with vast decommissioned mining sites serving as important stepping stones. Our finding of vegetation modification by returning red deer suggests that its influence on vegetation dynamics and species composition needs to be considered in the definition of achievable restoration goals for our study site.

Our study design poses some limitations to making causal inferences about the directionality of the observed vegetation change and its underlying drivers, however. For instance, with a comparison of just two time points, we cannot rule out the possibility that the observed compositional changes are transient. Related to this, we assumed directional environmental change, but environmental conditions may in fact have varied between the censuses. There is thus a possibility that some species may have established during times that were favorable for their establishment and are now persisting and influencing our community mean indicator values, which would then be misleading. On the other hand, the reported vegetation changes at Søby have also been observed elsewhere, e.g. the increasing prevalence of nitrophilous, thermophilous and exotic species (Feeley et al., 2020; Staude et al., 2020; e.g. Stohlgren et al., 2008), supporting the role of these global drivers of directional plant community change also in the Søby mining area.

4.2 | Restoration targets post mining

Given novel drivers of community assembly and ongoing global change, this raises the question what a sensible restoration target for Søby and similar post-industrial ecosystems should be (Figure 4). Should ecosystem managers target the full or partial restoration of a reference that has assembled in the past or target another fixed restoration goal (e.g. potential natural vegetation) that may soon be in disequilibrium with future environmental conditions? Or should managers adopt an open-ended approach that targets a desirable ecosystem trajectory? If so, can the system be put on such a trajectory using passive restoration/rewilding, or should managers actively promote ecosystem integrity and species richness (e.g., active rewilding, including species introductions)?

In Søby, historical references could be a Holocene-style nearnatural woodland or mosaic of (semi-)closed and open natural ecosystems (Odgaard, 1994), a pre-industrial management-dependent Calluna heathland, or a mosaic of pre-industrial and Holocene ecosystems to maximize biodiversity. However, the changes to lithology and geomorphology after mining are often hard to reverse (Doley & Audet, 2013; Hancock et al., 2020) and ongoing global change has deflected ecosystems from Holocene and pre-industrial conditions at our study site (Figure 2; Appendix S1). It may thus require strong management and ecological engineering to develop and then maintain ecosystems that resemble historical references well. At Søby for instance, we detected an increased abundance of exotic and acidtolerant species in the heathlands and broad-leaved forests after 31 years of vegetation development. These novel components suggest that emulating historical references would require continuous removal of exotic species and soil amelioration. The heathlands and

broad-leaved forests at Søby also exhibited an increase in warmthdemanding species, and it is likely that future climatic warming will force further changes in the composition and abundance of species (Conradi et al., 2020). In summary, there are indications that the ecosystems at Søby are increasingly forced away from historical references, implying that it becomes increasingly hard at this site to restore any fixed target that is (implicitly or explicitly) assumed to be in equilibrium with past or present-day environmental conditions.

In this light, the site managers may adopt the view that it is not practicable to aim for the restoration of pre-industrial or Holocene reference ecosystems or other fixed restoration goals (Doley & Audet, 2013). One alternative strategy for managing the abandoned post-industrial system at Søby is passive rewilding that targets the development of self-sustaining ecosystems (Navarro & Pereira, 2012; Perino et al., 2019), where natural processes are allowed to happen with minimal human intervention and where species fitting into the system arrive over time. However, this low-intervention strategy may produce undesired outcomes at Søby mine because the intensively used surrounding landscape may not provide sufficient colonization rates of native focal species (Conradi & Kollmann, 2016), site degradation is high and because open ecosystems and overall habitat heterogeneity may disappear in later stages of succession if the developing ecosystems lack important disturbance agents (Conti & Fagarazzi, 2005; Holl & Aide, 2011; Řehounková et al., 2016; Prach et al., 2020). Indeed, the observed decrease of light-demanding species in all habitats at Søby (Figure 3) suggests that the biodiversity associated with open ecosystems may decline in the midterm in the absence of disturbances.

Promoting a mosaic of open, semi-open and closed ecosystems with a high native biodiversity at Søby may thus require active

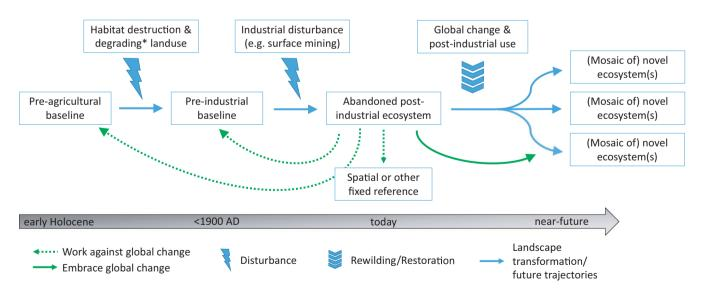


FIGURE 4 Phases of landscape transformation in industrial landscapes and potential targets for restoration. Novel starting conditions after disturbance and ongoing global change mean that restoring fixed targets becomes increasingly difficult. These include e.g. early-Holocene or pre-industrial baselines, but also fixed goals assumed to be in equilibrium with today's (but not future) conditions. Alternatively, restoration targets can be desirable ecosystem trajectories where ecosystems are allowed to change, as in open-ended approaches (Hughes et al., 2011, 2012). * Pre-industrial land use practices degraded forest ecosystems and soils, but promoted biodiverse open and semi-open ecosystems in central and northwestern Europe

Searce Applied Vegetation Science

restoration and rewilding measures. These could include assisted migration of native species (Hofmann et al., 2020; e.g. Kiehl et al., 2010) in combination with the reintroduction of a functionally diverse large-herbivore fauna ("trophic rewilding") as a tool for managers for promoting open and semi-open habitats and enhancing the area's overall biodiversity (Svenning et al., 2016, 2019; Schowanek et al., 2021), especially given the large size of Søby which makes maintaining open ecosystems with machines not feasible. The heterogeneous vegetation structures and high dispersal rates produced by large herbivores are also expected to increase species' resilience to climate change via the provision of diverse microclimates and by reducing dispersal limitation to track the changing climate (Svenning, 2020).

If active rewilding is chosen at Søby, it may be best implemented in an open-ended approach (Svenning et al., 2016). This is because of both the high ecosystem heterogeneity and dynamism created by large herbivores and the expected continued forcing of vegetation change. Søby mine exhibits a number of additional characteristics that makes it a suitable candidate for open-ended restoration, including its large size, the novelty of starting conditions that even with strong technical restoration interventions may be hard to reverse (Doley & Audet, 2013), dependence on processes external to the site (e.g. colonization rates) and high levels of abiotic ecosystem dynamism (Hughes et al., 2012). Adopting an open-ended approach for Søby and comparable post-industrial ecosystems will of course require the definition of acceptable ecosystem states (e.g. minimum abundances of focal species or a dynamic habitat mosaic of open, semi-open and closed ecosystems) and their monitoring (Hughes et al., 2011). In the case of Søby, the land has already passed to the state and a national authority has the power to alter its restoration strategies toward restoring processes that promote a self-sustaining biodiverse habitat mosaic through e.g. the rewilding measures suggested above. In mines where commercial operators are responsible for the restoration, the operator could be relieved from their obligations if it is evaluated after some years that these dynamic processes operate across the restoration area.

ACKNOWLEDGEMENTS

We thank the Danish Nature Agency for assistance and local landowners for permission to do research on their land.

AUTHOR CONTRIBUTIONS

JCS and MVJH conceived of and designed the research; MVJH collected the data; TC analyzed the data and led the writing; JCS and MVJH edited the manuscript.

DATA AVAILABILITY STATEMENT

The species lists and associated metadata are available in the article supporting information Appendices S12–S15.

ORCID

Timo Conradi ២ https://orcid.org/0000-0003-2360-9284

REFERENCES

- Beale, M.M. & Boyce, M.S. (2020) Mine reclamation enhances habitats for wild ungulates in west-central Alberta. *Restoration Ecology*, 28, 828–840. https://doi.org/10.1111/rec.13137
- Benayas, J.M.R., Newton, A.C., Diaz, A. & Bullock, J.M. (2009) Enhancement of biodiversity and ecosystem services by ecological restoration: a meta-analysis. *Science*, 325, 1121–1124. https://doi. org/10.1126/science.1172460
- Bobbink, R., Hicks, K., Galloway, J., Spranger, T., Alkemade, R., Ashmore, M. et al. (2010) Global assessment of nitrogen deposition effects on terrestrial plant diversity: a synthesis. *Ecological Applications*, 20, 30– 59. https://doi.org/10.1890/08-1140.1
- Bobbink, R., Hornung, M. & Roelofs, J.G.M. (1998) The effects of airborne nitrogen pollutants on species diversity in natural and seminatural European vegetation. *Journal of Ecology*, 86, 717–738. https:// doi.org/10.1046/j.1365-2745.1998.8650717.x
- Briemle, G., Nitsche, S. & Nitsche, L. (2002) Nutzungswertzahlen für Gefäßpflanzen des Grünlandes. Schriftenreihe Für Vegetationskunde, 38, 203–225.
- Cappelen, J. (2019) Denmark–DMI Historical Climate Data. Danish Meteorological Institute.
- Choi, Y.D. (2007) Restoration ecology to the future: a call for new paradigm. *Restoration Ecology*, 15, 351–353. https://doi. org/10.1111/j.1526-100X.2007.00224.x
- Conradi, T. & Kollmann, J. (2016) Species pools and environmental sorting control different aspects of plant diversity and functional trait composition in recovering grasslands. *Journal of Ecology*, 104, 1314– 1325. https://doi.org/10.1111/1365-2745.12617
- Conradi, T., Slingsby, J.A., Midgley, G.F., Nottebrock, H., Schweiger, A.H. & Higgins, S.I. (2020) An operational definition of the biome for global change research. *New Phytologist*, 227, 1294–1306. https:// doi.org/10.1111/nph.16580
- Conti, G. & Fagarazzi, L. (2005) Forest expansion in mountain ecosystems: "environmentalist's dream'" or societal nightmare. *Planum*, 11, 1–20.
- Crees, J.J., Carbone, C., Sommer, R.S., Benecke, N. & Turvey, S.T. (2016) Millennial-scale faunal record reveals differential resilience of European large mammals to human impacts across the Holocene. *Proceedings of the Royal Society B: Biological Sciences*, 283, 20152152. https://doi.org/10.1098/rspb.2015.2152
- Dahm, M. (2013) Habitat selection by red deer (Cervus elaphus) at a former browncoal mining area [Master thesis]. Aarhus University.
- Damgaard, C., Nygaard, B., Ejrnæs, R., Bruus, M., Strandberg, B., Strandberg, M. et al. (2019) Has the frequency of invasive higher plants stabilized? Results from a long-term monitoring program of Danish habitats. *Applied Vegetation Science*, 22, 292–299. https://doi. org/10.1111/avsc.12429
- Deinet, S., Ieronymidou, C., McRae, L., Burfield, I.J., Foppen, R.P., Collen, B. et al. (2013) Wildlife comeback in Europe: The recovery of selected mammal and bird species. Final report to Rewilding Europe by ZSL, BirdLife International and the European Bird Census Council. London: ZSL.
- Diekmann, M. (2003) Species indicator values as an important tool in applied plant ecology – a review. *Basic and Applied Ecology*, 4, 493–506. https://doi.org/10.1078/1439-1791-00185
- Doley, D. & Audet, P. (2013) Adopting novel ecosystems as suitable rehabilitation alternatives for former mine sites. *Ecological Processes*, 2, 22. https://doi.org/10.1186/2192-1709-2-22
- Dutta, R.K. & Agrawal, M. (2003) Restoration of opencast coal mine spoil by planting exotic tree species: A case study in dry tropical region. *Ecological Engineering*, 21, 143–151. https://doi.org/10.1016/j.ecole ng.2003.10.002
- Ellenberg, H., Weber, H.E., Düll, R., Wirth, V., Werner, W. & Paulißen, D. (1992) Zeigerwerte von Pflanzen in Mitteleuropa. Scripta Geobotanica, 18, 1–258.

Applied Vegetation Science 📚

- Ellermann, T., Nygaard, J., Christensen, J., Løfstrøm, P., Geels, C., Nielsen, I. et al. (2018) Nitrogen deposition on Danish nature. *Atmosphere*, 9(11), 447. https://doi.org/10.3390/atmos9110447
- Feeley, K.J., Bravo-Avila, C., Fadrique, B., Perez, T.M. & Zuleta, D. (2020) Climate-driven changes in the composition of New World plant communities. *Nature Climate Change*, 10, 965–970. https://doi. org/10.1038/s41558-020-0873-2
- Frederiksen, S., Rasmussen, F.N. & Seberg, O. (2006) Dansk flora. Copenhagen: Gyldendal.
- Galloway, J.N., Dentener, F.J., Capone, D.G., Boyer, E.W., Howarth, R.W., Seitzinger, S.P. et al. (2004) Nitrogen cycles: past, present, and future. *Biogeochemistry*, 70, 153–226. https://doi.org/10.1007/s1053 3-004-0370-0
- Gann, G.D., McDonald, T., Walder, B., Aronson, J., Nelson, C.R., Jonson, J. et al. (2019) International principles and standards for the practice of ecological restoration. *Restoration Ecology*, 27, S1–S46. https://doi. org/10.1111/rec.13035
- Hancock, G.R., Duque, J.F.M. & Willgoose, G.R. (2020) Mining rehabilitation – Using geomorphology to engineer ecologically sustainable landscapes for highly disturbed lands. *Ecological Engineering*, 155, 105836. https://doi.org/10.1016/j.ecoleng.2020.105836
- Harris, J.A., Hobbs, R.J., Higgs, E. & Aronson, J. (2006) Ecological restoration and global climate change. *Restoration Ecology*, 14, 170–176. https://doi.org/10.1111/j.1526-100X.2006.00136.x
- Hedges, L.V., Gurevitch, J. & Curtis, P.S. (1999) The meta-analysis of response ratios in experimental ecology. *Ecology*, 80, 1150–1156. https://doi.org/10.2307/177062
- Heinken, T.&Raudnitschka, D. (2002) TrägtSchalenwilddurch Epizoochorie zur Ausbreitung von Gefäßpflanzen in mitteleuropäischen Wäldern bei? Eine Fallstudie aus Nordostdeutschland. Forstwissenschaftliches Centralblatt Vereinigt Mit Tharandter Forstliches Jahrbuch, 121, 179– 194. https://doi.org/10.1046/j.1439-0337.2002.02029.x
- Hobbs, R.J., Arico, S., Aronson, J., Baron, J.S., Bridgewater, P., Cramer, V.A. et al. (2006) Novel ecosystems: Theoretical and management aspects of the new ecological world order. *Global Ecology and Biogeography*, 15, 1–7. https://doi.org/10.1111/j.1466-822X.2006.00212.x
- Hobbs, R.J., Higgs, E. & Harris, J.A. (2009) Novel ecosystems: Implications for conservation and restoration. *Trends in Ecology & Evolution*, 24, 599–605. https://doi.org/10.1016/j.tree.2009.05.012
- Hofmann, S., Conradi, T., Kiehl, K. & Albrecht, H. (2020) Effects of different restoration treatments on long-term development of plant diversity and functional trait composition in calcareous grasslands. *Tuexenia*, 40, 175–200.
- Højrup, M. & Swanson, H.A. (2018) The making of unstable ground: The anthropogenic geologies of Søby, Denmark. *Journal of Ethnobiology*, 38, 24–38. https://doi.org/10.2993/0278-0771-38.1.024
- Holl, K.D. & Aide, T.M. (2011) When and where to actively restore ecosystems? Forest Ecology and Management, 261, 1558–1563. https:// doi.org/10.1016/j.foreco.2010.07.004
- Hughes, F.M.R., Adams, W.M. & Stroh, P.A. (2012) When is openendedness desirable in restoration projects? *Restoration Ecology*, 20, 291–295. https://doi.org/10.1111/j.1526-100X.2012.00874.x
- Hughes, F.M.R., Stroh, P.A., Adams, W.M., Kirby, K.J., Mountford, J.O. & Warrington, S. (2011) Monitoring and evaluating large-scale, 'open-ended' habitat creation projects: a journey rather than a destination. *Journal for Nature Conservation*, 19, 245–253. https://doi. org/10.1016/j.jnc.2011.02.003
- IPBES (2019). Global assessment report on biodiversity and ecosystem services of the Intergovernmental Science-Policy Platform on Biodiversity and Ecosystem Services. IPBES secretariat.
- IPCC (2014) Climate Change 2014: Synthesis Report. Contribution of Working Groups I, II and III to the Fifth Assessment Report of the Intergovernmental Panel on Climate Change. Geneva: IPCC.
- Kiehl, K., Kirmer, A., Donath, T.W., Rasran, L. & Hölzel, N. (2010) Species introduction in restoration projects - Evaluation of

different techniques for the establishment of semi-natural grasslands in Central and Northwestern Europe. *Basic and Applied Ecology*, 11, 285-299. https://doi.org/10.1016/j.baae.2009.12.004

- Kirmer, A., Tischew, S., Ozinga, W.A., Von Lampe, M., Baasch, A. & Van Groenendael, J.M. (2008) Importance of regional species pools and functional traits in colonization processes: Predicting re-colonization after large-scale destruction of ecosystems. *Journal of Applied Ecology*, 45, 1523–1530. https://doi.org/10.1111/j.1365-2664.2008.01529.x
- Kirmer, A. & Tischew, S. (2019) Tagebaufolgeflächen. In: Kollmann, J., Kirmer, A., Tischew, S., Hölzel, N. & Kiehl, K. (Eds.) *Renaturierungsökologie*. Berlin: Springer Spektrum, pp. 411–432.
- Kollmann, J., Meyer, S.T., Bateman, R., Conradi, T., Gossner, M.M., de Souza Mendonça, M. et al. (2016) Integrating ecosystem functions into restoration ecology–Recent advances and future directions. *Restoration Ecology*, 24, 722–730. https://doi.org/10.1111/rec.12422
- Kuijper, D.P.J., Jędrzejewska, B., Brzeziecki, B., Churski, M., Jędrzejewski, W. & Żybura, H. (2010) Fluctuating ungulate density shapes tree recruitment in natural stands of the Białowieża Primeval Forest, Poland. Journal of Vegetation Science, 21, 1082–1098. https://doi. org/10.1111/j.1654-1103.2010.01217.x
- Lituma, C.M., Cox, J.J., Spear, S.F., Edwards, J.W., De La Cruz, J.L., Muller, L.I. et al. (2021) Terrestrial Wildlife in the Post-mined Appalachian Landscape: Status and Opportunities. In: Zipper, C.E. & Skousen, J. (Eds.) Appalachia's Coal-Mined Landscapes: Resources and Communities in a New Energy Era. Cham: Springer International Publishing, pp. 135–166.
- Müller, A., Dahm, M., Bøcher, P.K., Root-Bernstein, M. & Svenning, J.-C. (2017) Large herbivores in novel ecosystems—Habitat selection by red deer (Cervus elaphus) in a former brown-coal mining area. *PLoS* One, 12, e0177431. https://doi.org/10.1371/journal.pone.0177431
- Navarro, L.M. & Pereira, H.M. (2012) Rewilding abandoned landscapes in Europe. *Ecosystems*, 15, 900–912. https://doi.org/10.1007/s1002 1-012-9558-7
- Odgaard, B.V. (1994) The holocene vegetation history of northern west Jutland, Denmark. *Opera Botanica*, 123, 1–171.
- Oksanen, J., Blanchet, F.G., Friendly, M., Kindt, R., Legendre, P., McGlinn, D. et al. (2019) vegan: Community Ecology Package. Version 2.5-6. Available at: https://CRAN.R-project.org/package=vegan
- Perino, A., Pereira, H.M., Navarro, L.M., Fernández, N., Bullock, J.M., Ceauşu, S. et al. (2019) Rewilding complex ecosystems. *Science*, 364(6438), eaav5570. https://doi.org/10.1126/science.aav5570
- Prach, K., Karešová, P., Jírová, A., Dvořáková, H., Konvalinková, P. & Řehounková, K. (2015) Do not neglect surroundings in restoration of disturbed sites. *Restoration Ecology*, 23, 310–314. https://doi. org/10.1111/rec.12189
- Prach, K., Šebelíková, L., Řehounková, K. & del Moral, R. (2020) Possibilities and limitations of passive restoration of heavily disturbed sites. *Landscape Research*, 45, 247–253. https://doi. org/10.1080/01426397.2019.1593335
- Rasmussen, E. (2018) Denmark's Seventh National Communication and Third Biennial Report under the United Nations Framework Convention on Climate Change and the Kyoto Protocol. Copenhagen: Ministry of Energy, Utilities and Climate.
- Řehounková, K., Čížek, L., Řehounek, J., Šebelíková, L., Tropek, R., Lencová, K. et al. (2016) Additional disturbances as a beneficial tool for restoration of post-mining sites: A multi-taxa approach. *Environmental Science and Pollution Research*, 23, 13745–13753. https://doi.org/10.1007/s11356-016-6585-5
- Riesch, F., Tonn, B., Meißner, M., Balkenhol, N. & Isselstein, J. (2019) Grazing by wild red deer: Management options for the conservation of semi-natural open habitats. *Journal of Applied Ecology*, 56, 1311– 1321. https://doi.org/10.1111/1365-2664.13396
- Riesch, F., Tonn, B., Stroh, H.G., Meißner, M., Balkenhol, N. & Isselstein, J. (2020) Grazing by wild red deer maintains characteristic vegetation of semi-natural open habitats: evidence from a three-year exclusion

experiment. Applied Vegetation Science, 23, 522–538. https://doi. org/10.1111/avsc.12505

- Sandom, C.J., Ejrnæs, R., Hansen, M.D.D. & Svenning, J.-C. (2014) High herbivore density associated with vegetation diversity in interglacial ecosystems. *Proceedings of the National Academy of Sciences*, 111, 4162–4167. https://doi.org/10.1073/pnas.1311014111
- Schowanek, S.D., Davis, M., Lundgren, E.J., Middleton, O., Rowan, J., Pedersen, R.Ø. et al. (2021) Reintroducing extirpated herbivores could partially reverse the late Quaternary decline of large and grazing species. *Global Ecology and Biogeography*, 30, 896–908. https:// doi.org/10.1111/geb.13264
- Schweiger, A.H., Boulangeat, I., Conradi, T., Davis, M. & Svenning, J.-C. (2019) The importance of ecological memory for trophic rewilding as an ecosystem restoration approach. *Biological Reviews*, 94, 1–15. https://doi.org/10.1111/brv.12432
- Shiponeni, N.N. & Milton, S.J. (2006) Seed dispersal in the dung of large herbivores: Implications for restoration of Renosterveld shrubland old fields. *Biodiversity & Conservation*, 15, 3161–3175. https://doi. org/10.1007/s10531-005-6317-5
- Simkin, S.M., Allen, E.B., Bowman, W.D., Clark, C.M., Belnap, J., Brooks, M.L. et al. (2016) Conditional vulnerability of plant diversity to atmospheric nitrogen deposition across the United States. *Proceedings* of the National Academy of Sciences, 113, 4086–4091. https://doi. org/10.1073/pnas.1515241113
- Sørensen, P.M. (1984). Søby brown coal mine. Strategic plan–Botanical survey (Danish).
- Staude, I.R., Waller, D.M., Bernhardt-Römermann, M., Bjorkman, A.D., Brunet, J., De Frenne, P. et al. (2020) Replacements of small- by large-ranged species scale up to diversity loss in Europe's temperate forest biome. *Nature Ecology & Evolution*, 4, 802–808. https://doi. org/10.1038/s41559-020-1176-8
- Stohlgren, T.J., Barnett, D.T., Jarnevich, C.S., Flather, C. & Kartesz, J. (2008) The myth of plant species saturation. *Ecology Letters*, 11, 313– 322. https://doi.org/10.1111/j.1461-0248.2008.01153.x
- Svenning, J.-C. (2020) Rewilding should be central to global restoration efforts. One Earth, 3, 657–660. https://doi.org/10.1016/j. oneear.2020.11.014
- Svenning, J.-C., Munk, M. & Schweiger, A.H. (2019) Trophic rewilding: Ecological restoration of top-down trophic interactions to promote self-regulating biodiverse ecosystems. In: Pettorelli, N., Durant, S.M. & du Toit, J.T. (Eds.) *Rewilding.* Cambridge: Cambridge University Press, pp. 73–98.
- Svenning, J.-C., Pedersen, P.B.M., Donlan, C.J., Ejrnæs, R., Faurby, S., Galetti, M. et al. (2016) Science for a wilder Anthropocene: Synthesis and future directions for trophic rewilding research. *Proceedings* of the National Academy of Sciences, 113, 898–906. https://doi. org/10.1073/pnas.1502556112
- Theoharides, K.A. & Dukes, J.S. (2007) Plant invasion across space and time: factors affecting nonindigenous species success during four stages of invasion. New Phytologist, 176, 256–273.
- Thrippleton, T., Bugmann, H. & Snell, R.S. (2018) Herbaceous competition and browsing may induce arrested succession in central European forests. *Journal of Ecology*, 106, 1120–1132. https://doi. org/10.1111/1365-2745.12889
- Thuiller, W., Guéguen, M., Renaud, J., Karger, D.N. & Zimmermann, N.E. (2019) Uncertainty in ensembles of global biodiversity scenarios. *Nature Communications*, 10, 1446. https://doi.org/10.1038/s41467-019-09519-w
- Timmermann, A., Damgaard, C., Strandberg, M.T. & Svenning, J.-C. (2015) Pervasive early 21st-century vegetation changes across Danish semi-natural ecosystems: More losers than winners and a shift towards competitive, tall-growing species. *Journal of Applied Ecology*, 52(1), 21–30. https://doi.org/10.1111/1365-2664.12374
- Tischew, S., Baasch, A., Grunert, H. & Kirmer, A. (2014) How to develop native plant communities in heavily altered ecosystems: Examples

from large-scale surface mining in Germany. Applied Vegetation

- Science, 17, 288–301. https://doi.org/10.1111/avsc.12078
 Tschöpe, O., Wallschläger, D., Burkart, M. & Tielbörger, K. (2011)
 Managing open habitats by wild ungulate browsing and grazing: A case-study in North-Eastern Germany. Applied Vegetation Science, 14, 200–209. https://doi.org/10.1111/j.1654-109X.2010.01119.x
- van Kleunen, M., Dawson, W., Essl, F., Pergl, J., Winter, M., Weber, E. et al. (2015) Global exchange and accumulation of non-native plants. *Nature*, 525, 100–103. https://doi.org/10.1038/nature14910
- Venter, O., Sanderson, E.W., Magrach, A., Allan, J.R., Beher, J., Jones, K.R. et al. (2016) Sixteen years of change in the global terrestrial human footprint and implications for biodiversity conservation. *Nature Communications*, 7, 12558.
- Williams, J.W., Ordonez, A. & Svenning, J.-C. (2021) A unifying framework for studying and managing climate-driven rates of ecological change. *Nature Ecology & Evolution*, 5, 17–26. https://doi.org/10.1038/s4155 9-020-01344-5
- Wilsey, B. (2021) Restoration in the face of changing climate: Importance of persistence, priority effects, and species diversity. *Restoration Ecology*, 29, e13132. https://doi.org/10.1111/rec.13132
- Zelený, D. & Schaffers, A.P. (2012) Too good to be true: Pitfalls of using mean Ellenberg indicator values in vegetation analyses. *Journal of Vegetation Science*, 23, 419–431. https://doi. org/10.1111/j.1654-1103.2011.01366.x

SUPPORTING INFORMATION

Additional supporting information may be found online in the Supporting Information section.

Appendix S1. Newcomer species and their prevalence across sampling plots in the 2015 census in six habitats of a former brown coal mine near Søby, Denmark.

Appendixes S2. Indicator values of species new to, lost from and persisting in dry meadows of a former brown coal mine near Søby, Denmark between 1984 and 2015.

Appendixes S3. Indicator values of species new to, lost from and persisting in coniferous forests of a former brown coal mine near Søby, Denmark between 1984 and 2015.

Appendixes S4. Indicator values of species new to, lost from and persisting in sand habitats of a former brown coal mine near Søby, Denmark between 1984 and 2015.

Appendixes S5. Indicator values of species new to, lost from and persisting in broadleved forests of a former brown coal mine near Søby, Denmark between 1984 and 2015.

Appendixes S6. Indicator values of species new to, lost from and persisting in wet meadows of a former brown coal mine near Søby, Denmark between 1984 and 2015.

Appendixes S7. Indicator values of species new to, lost from and persisting in heathlands of a former brown coal mine near Søby, Denmark between 1984 and 2015.

Appendix S8. Temperature indicator values of exotic and native species at Søby, Denmark.

Appendix S9. Comments on exotic status assignment.

Appendix S10. Non-metric multidimensional scaling (NMDS) of plant species lists from six habitat types of a former brown coal mine near Søby, Denmark, with *Prunus serotina* removed from the analysis.



Applied Vegetation Science 📚

Appendix S11. Relative difference in community mean indicator values between the 1984 and 2015 surveys of six habitat types of a former brown coal mine near Søby, Denmark, with *Prunus serotina* removed from the analysis.

Appendix S12. Community mean nitrogen indicator values of unmined reference sites in 1984 and 2015.

Appendix S13. Species lists of the habitats of a former brown coal mine near Søby, Denmark, in the 1984 and 2015 census.

Appendix S14. Descriptors of the species lists in Appendix S1.

Appendix S15. Metadata description file for Appendix S13 and S14.

CONRADI ET AL.

How to cite this article: Conradi T, Henriksen MVJ, Svenning J-C. Global change, novel ecosystems and the ecological restoration of post-industrial areas: The case of a former brown coal mine in Søby, Denmark. *Appl Veg Sci.* 2021;24:e12605. <u>https://doi.org/10.1111/avsc.12605</u>