
JAL REPORTS of the TOWN OFFICERS of HANCOCK, NEW HAMPSHIRE



For the Year Ending December 31, 2015

TOWN OF HANCOCK **INCORPORATED 1779**

OFFICES

TOWN OFFICE BUILDING

office@hancocknh.org

SELECTMEN'S OFFICE select@hancocknh.org 50 MAIN STREET - 525-4441

MONDAY - FRIDAY 8:30 - 4:30 P.M. (SEPTEMBER - JUNE) MONDAY - THURSDAY 8:00 - 5:00 P.M. (JULY & AUGUST)

FRIDAY 8:00 - NOON

(JULY & AUGUST)

TAX COLLECTOR tax@hancocknh.org MONDAYS 3:30 P.M. TO 6:30 P.M. DAY TAXES ARE DUE 9-5 P.M.

TOWN CLERK

MONDAY 6:00 - 9:00 P.M. & WEDNESDAY 3:00 - 6:00 P.M. Vehicle Registration, Dog License, Vital Records

HANCOCK LIBRARY

clerk@hancocknh.org

LIBRARY HOURS

25 MAIN STREET - 525-4411

MONDAY & WEDNESDAY 2:00 - 6:00 P.M. TUESDAY & THURSDAY 10:00 A.M. - 7:00 P.M.

SATURDAY 10:00 A.M. - 4:00 P.M.

RECYCLING CENTER - DUMP

HOUSEHOLD DISPOSAL

44 BENNINGTON ROAD - 525-4722

WEDNESDAYS 3:00 -7:00 AND SATURDAYS 8:00 - 5:00

BURN PILE & DEMOLITION

MONDAY 2:30 - 4:30 PM SATURDAY 1:30 - 3:00 P.M.

HISTORICAL SOCIETY

OFFICE HOURS MUSEUM HOURS 7 MAIN STREET - 525-9379

9:00 - 11 A.M. WEDNESDAY YEAR ROUND

2:00 - 4:00 P.M. MEMORIAL DAY - MID OCTOBER

WED. & SAT. JULY & AUGUST

MEETINGS

SELECT BOARD

FIRST THREE MONDAYS OF THE MONTH - 4:00 P.M. 4TH MON. OF THE MONTH - 7:00 P.M. - TOWN OFFICE

PLANNING BOARD

1ST & THIRD WED. OF THE MONTH AT 7:00 P.M. AT TOWN OFFICE

CONSERVATION COMMISSION

IST TUESDAY AT 7:00 P.M. AT TOWN OFFICE - TOP FLOOR

ZONING BOARD OF ADJUSTMENT

2ND & 4TH WEDNESDAY AS NEEDED - TOWN OFFICE

COMMON COMISSION

3RD THURSDAY EVERY OTHER MONTH AT 7:00 P.M. TOWN OFFICE (SMALL MEETING ROOM)

RECYCLING COMMITTEE

THIRD TUESDAY AT 4:00 P.M. DEPT. OF PUBLIC WORKS

RECREATION COMMITTEE

3RD WEDNESDAY AT 6:30 P..M. SMALL CONFERENCE ROOM

INDEX CONTNUED ON INSIDE BACK

COVER

Front cover photo of Norway Pond coutersy of Roberta Bell Back cover photo of Fireman Bill Eva courtesy of HPD

Inside page drawing by Eleanor Amidon.

HANCOCK TOWN REPORT TABLE OF CONTENTS

		PAGE NO.
INTRODUCTION		
IN MEMORIAM		12,13
TOWN OFFICIALS AND COMMITTEES		3
SELECT BOARD REPORT	•••••	15
TOWN MEETING 2015		16
REPORTS FOR TOWN MEETING 2015		
BUDGET		19
WARRANT ARTICLES	••••••	25
VITAL STATISTICS		
BIRTHS	***************************************	60
DEATHS	******	61
MARRIAGES		60
FINANCIAL REPORTS		
AUDITOR'S REPORT	***************************************	30
OPERATING EXPENSES	***************************************	44
LONG TERM DEBT SCHEDULE	***************************************	41
SCHEDULE OF TOWN OWNED PROPERTY	***************************************	49
REVENUES		48
SUMMARY INVENTORY VALUATION		50
TAX COLLECTOR		52
TAX RATE 2015		51
TREASURER'S REPORT		42
TOWN CLERK		59
TRUSTEE OF TRUST FUNDS		56
WATER RENT COLLECTOR		55
REPORTS OF THE TOWN DEPARTMENTS		
AND COMMITTEES		
CEMETERY TRUSTEES		64
CODE OFFICER'S REPORT		66
COMMON COMMISSION		68
CONSERVATION COMMISSION		63
DEPARTMENT OF PUBLIC WORKS		70
FIRE DEPARTMENT	***************************************	72
FIRE WARDEN		74
HANCOCK HAPPENINGS	***************************************	69
HEALTH OFFICER	***************************************	89
HISTORIC DISTRICT COMMISSION		84
LIBRARY DIRECTOR		78
LIBRARY TREASURER		77
LIBRARY TRUSTEES		76
PLANNING BOARD		75
POLICE DEPARTMENT		80
PUBLIC WORKS DIRECTOR		70
RECREATION DEPARTMENT		87
RECYCLING (DUMP) COMMITTEE		85
SELECT BOARD		15
WEBMASTER		83
WELFARE OFFICER		88
ZONING BOARD OF ADJUSTMENT		90
REGIONAL REPORTS		70
HOME HEALTH CARE & COMMUNITY SERVICE	TE .	91
ANNUAL PROPERTY REPORT		91

ANNUAL REPORTS of the TOWN OFFICERS of HANCOCK, NEW HAMPSHIRE



HANCOCK TOWN OFFICERS ELECTED BY BALLOT AT TOWN MEETING

ELECTED BY TOWN		TERM EXPIRES
	MODERATOR	
Richard Haskins		2016
	SELECT BOARD	
Erik Spitzbarth		2016
John Jordan Thomas Shevenell		2017 2018
Thomas she vener		2010
	TOWN TREASURER	
Diane Loomis Nancy Luby, Deputy		2016
	TOWN CLERK	
	TOWN CLERK	
Joan Joseph Elizabeth Grosjean, Deputy		2016
	WATER RENT COLLECTOR	
Linda Coughlan	WATER COMMISSIONERS	2018
	WATER COMMISSIONERS	
Sean Kerwin		2016
Jeffrey Wilder Joel Chandler		2017 2018
	COMMON COMMISSIONERS	2010
Jarvis Coffin, III		2016
Sonja Mucha		2017
Alison Kerwin		2018
Erik Spitzbarth		For the Selectboard

	LIBRARY TRUSTEES	
Laurie Bryan		2016
Suzanna Shevenell		2017
Mary Garland	Resigned 10/15	
Suzanna Shevenell		2017
	TRUSTEES OF TRUST FUNDS	
Paul Faber		2016
David Huntington		2017
Leonard H. Dowse, Jr.		2018
	SUPERVISORS OF THE CHECKLIST	
Roberta Bell		2016
Jane Richards-Jones		2018
Robin Mose		2020
	SCHOOL BOARD REPRESENTATIVE	
Pierce Rigrod		2016
	CEMETERY TRUSTEES	
Sandra Ceres Weston		2016
Dennis Rossiter		2017
John Hayes		2018
	APPOINTED BY THE SELECT BOARD	

TOWN ADMINISTRATOR

Diane Kendall

ADMINISTRATIVE ASSISTANT

Linda E. Coughlan

TAX COLLECTOR

Ann Charbonneau Linda Coughlan, Deputy

BOOKKEEPER

Sheila Bamford

FIRE CHIEF

Nevan Cassidy John Pirkey, 1st Assistant Chief Thomas Bates, 2nd Assistant Chief

OVERSEER OF HEALTH AND WELFARE

Linda E. Coughlan Charles Stevenson, Deputy Health

AUDITORS

Plodzik and Sanderson Professional Association

DIRECTOR OF PUBLIC WORKS

Kurtis Grassett

HIGHWAY CREW

Jeffrey Wright Robyn Clough Damon Beaudreau James Morris Timothy Chapman

CHIEF OF POLICE

Andrew Wood

POLICE OFFICERS

Full Time
Melissa Hettrick - Resigned 1/20/16
Part Time
John Minichiello Brian Giammarino
Sean Sweeney

AGENT FOR TOWN CLOCK

Robert A. Fogg, Sr.

FEMA/ADA COORDINATOR

Jon Grosjean

PLANNING BOARD RSA 673:2

5 or 7 Members

Stephen Froling, Chair Ellena Weston-Zimmerman		2016 2016
Carolyn Boland, Alt.		2016
Mark Stevens		Resigned 10/15
Thomas Bates		2017
Erik Spitzbarth		For the Select Board
Joe Cummings, Alt.		2018
Richard LeFebvre - Secretary		2018
Nathanial Peirce, Alt.	minimal landering market but like	2018

ZONING BOARD OF ADJUSTMENT

5 Members

Alison Rossiter, Chair	2016
David Carney, Alt.	2016
Jeff Reder	2017
Leonard Hunt Dowse, Vice-Chair	2017
Tom Shevenell	For the Select Board
Laurie Bryan, Alt.	2018
Linda Renna	2018
Jon GrosJean	2018

CONSERVATION COMMISSION RSA 36-A:2

Henry Pollock	2017
Lynn Estep-Goodridge	2017
Nina Pollock	2017
James Mussara	2017
John McWhorter	2017
Roberta LaPlante-Chair	2018
David Westaway	2018
Phil Brown	2018
Erik Spitzbarth	For the Select Board

FOREST MANAGEMENT COMMITTEE

Pending - Conservation Commission

Pending - Water Commission

Kurtis Grassett

At Large

RECREATION COMMITTEE

Kary Shumway, Chair	2016
Cynthia Hixson	2016
Dan Harper	2017
Scott Daniels	2017
Emily Daniels	2017
Kristin Harris	2018
Alexis Beaudin	Resigned 11/15
Erik Spitzbarth	For the Select Board

Erik Spitzbarth
Nahida Sherman - "Happenings Staff" - Resigned 1/31/2016

Jaime Donovan -"Happenings Staff"

RECREATION SUB-COMMITTEE CONCERT SERIES

Deb Porter Hayes

SEXTON

Kurtis Grassett

TOWN APPRAISERS

Norm LeBlond Cross Country Appraisal Group

HISTORIC DISTRICT COMMISSION

John McWhorter, Alt.	2016
Nathaniel Peirce	For the Planning Board
Nancy Macalaster	2017
Marcia Coffin	. 2017
Fred Heyliger	2017
Tom Shevenell	For the Select Board

CODE ENFORCEMENT OFFICER

Charles Stevenson

TRANSFER/RECYCLE COMMITTEE

Dennis Caldwell George Salazar Clay Sherman Karlene Embler Kurtis Grassett John Jordan 2016 2018 2018 2018 Public Works Director For the Select Board

CIP COMMITTEE

Stephen Froling Lawrence Schwartz

Alison Rossiter Hunt Dowse Rich LeFebvre

BALLOT CLERKS

Linda Coughlan Barbara Caverly Neal Cass
Clay Sherman Judy Zanca Hunt Dowse
John Hayes Sharon Gordon
Mary Garland Karen McCormack
Nancy Adams Erik Spitzbarth John Jordan
Carolyn Boland Judith Stout Lauren Carney
Terri Lombardi Sandra Jackson
Tom Shevenell Susie Shevenell

HANCOCK ENERGY ADVISORY TEAM

Judith Stout Tom Faber Phil Jones Amy Sulborski
Pierce Rigrod Michelle Russell
John Jordan for the Select Board
Kurtis Grassett - Director of Public Works

MEETINGHOUSE AD HOC COMMITTEE

Kathy Anderson, Chair Marcia Coffin Alison Kerwin

APPOINTED BY RECREATION COMMITTEE

LIFEGUARDS

Ryan Betz Samantha Hensel Madeline Zimmermann

SUMMER RECREATION PROGRAM

Karen Plourde, Summer Recreation Director
Camp Counselor
Jared Booth

APPOINTED BY STATE

FOREST FIRE WARDEN

Nevan P. Cassidy - P

APPOINTED BY SELECTMEN ON RECOMMENDATION OF FIRE WARDEN

DEPUTY FIRE WARDENS

John Pirkey - P Tom Bates - P
Kurtis Grassett - P Tom Ball
Mark Thompson Bill Eva
P=Gives Burn Permits

APPOINTED BY MODERATOR

BUDGET ADVISORY COMMITTEE

Lauren Carney	2016
Matthew Hale	2017
Mark Lombardi	2017
Helene Bickford	2018

OTHER COMMITTEES

HANCOCK TOWN LIBRARY

Amy Markus, Library Director

Callista Faucher, Children's Librarian - Retired in December

Jennifer Wood - Children's Librarian

FIREWORKS

Woody Huntington Harry Pollock Nina Pollock Erik Spitzbarth for the Selectboard

ARCHIVES COMMITTEE

Eric Aldrich Barbara Caverly
Marie Fogg Howard Mansfield Joan Joseph

MEMORIAL DAY 2015

Kenneth Davis, Co-Chair
Dr. Robert Benoit, Co-Chair
Hank Drury Howard Weston
Jonathan Coyne Dennis Caldwell

OLD HOME DAY COMMITTEE

Siobhan Martin 3 Years Melody Russell -3 Years Cindy Hixson - 3 years

MASTER PLAN WORKING GROUP

Stephen Froling John Hayes Linda Renna Ellena Weston-Zimmerman Tom Ward

NUBANUSIT LANDING COMMITTEE

Laurie Bryan Margaret Carlson Clay Sherman George Salazar David Robinson

CONTOOCOOK/NORTH BRANCH LOCAL ADVISORY COMMITTEE

Warren Sponsler


REPRESENTATIVE TO GENERAL COURT

Jonathan Manley Frank Edelblut Richard D. McNamara

WITH GRATITUDE AND APPRECIATION

IN MEMORIAM

Edward J. Coughlan, Jr. January 29th, 1947 – February 13th, 2015



Edward J. Coughlan, Jr. (Ed) passed away at home on February 13th, 2015. Ed was a lifelong resident of the area, attending local schools and raising his children in Hancock. He was in the U.S. Army serving in the Viet Nam War and was awarded multiple medals including the National Defense Service Medal. He graduated from the 35th class of the NH Police Academy in 1977 then served as Hancock's Police Chief for 22 years. He served on the Select Board for three years and was a Deputy Fire Warden for many years. After his retirement, he worked at the Hancock Market and later at Roy's Market in Peterborough.

Ed was a star basketball and baseball player in high school and carried on his love of sports by coaching and umpiring baseball and basketball, including Little League and All Star teams. He coached and mentored hundreds of Hancock and Peterborough kids over the years.

Ed will always be remembered for always looking out for the welfare of the people in the community, his devotion and integrity to the town as Police Chief and for his kindness, compassion and quirky sense of humor and as a good friend to all who knew him.

IN MEMORIAM

Richard E .Amidon November 16th, 1927 – October 30th, 2015



Richard E. "Dick" Amidon passed away on October 30th, 2015. He served in the U.S. Army during World War II. Richard also served as a Representative to the New Hampshire House, as well as the director of the Office of Leglislative Services. He later served as Chief of Staff for the Speaker of the New Hampshire House.

Richard was active in the Hancock community, serving on the Select Board and town moderator for many years. He served on the Hancock Fire Department for 16 years and was also instrumental in preserving Hancock's historic railroad depot and the adjacent Camp Guild property. He also served on the building committee for Conval High School, was a trustee of the Peterborough Savings Bank, and volunteered for Habitat for Humanity. He is also remembered for being a founding member of Hancock's Jug Band which entertained the town for many years.

He was always ready to help his family, friends, neighbors and community in any way possible and his contributions to the community will not be forgotten.

NOTICE

If you own real estate lots that were involuntarily merged by municipal action, you may be able to have those lots restored to their pre-merger status.

You may qualify if two or more lots were merged for zoning, assessing, or taxation purposes and the merger occurred:

- During your ownership, without your consent; or
- Prior to your ownership, if no previous owner consented to the merger.

To restore your property to pre-merger status, you must:

• Make a request to the local governing body no later than December 31, 2016

Once restored:

• Your properties will once again become separate lots; however, they must still conform to applicable land use ordinances. Restoration does not cure non-conformity.

This notice must be:

- Posted continuously in a public place from January 1, 2012 until December 31, 2016 and
- Published in the 2011 through 2015 Annual Report

Read the full statute at RSA 674:39-aa Restoration of Involuntarily Merged Lots.

REPORT OF THE SELECT BOARD

The year 2015 has passed and much has been accomplished in Hancock. Front and center, our Meeting House Restoration project transitioned from a planned implementation stage to a reality. After a 31 year hiatus, it became the venue once again commencing with the 2015 Town Meeting. With pledged donations exceeding \$306,000 through the Hancock Improvement Association (HIA), the tax payer burden has been significantly reduced. Additional Window Preservation efforts totaling \$82,886 took place with the successful award of a Land & Community Heritage Investment Program (LCHIP) grant (\$69,267.00), HIA Capital Campaign Grant (\$16,464) and a grant (\$4,930) from Citizens Bank/Grant Foundation. Other local donations supported improvements ranging from enhanced telecommunication capabilities to the hanging of a historic theater curtain backdrop. Much gratitude and thanks goes out to the team(s) and their diligent work that made this possible.

Hancock became more *Digitally Orientated* with innovations and upgrades to our town website: www.hancock.org. Spearheaded by long time webmaster Nahida Sherman, we transitioned from a "home-based" operation to a commercially hosted product that serves as our primary communication platform for public information. Our new Tax Collector, Ann Charbonneau, helped us implement the Tax Kiosk that not only provides on-line tax information, but for the first time allows residents to pay their taxes electronically by ACH or credit card.

Prudent tax supported capital investments in infrastructure projects and equipment purchases continued to keep our town resources and assets at a maintenance level we have come to expect. Warrant Articles supported the replacement of our aging Dump/Plow Truck, replacement of our deteriorated Salt & Sand Pole Barn, and the upgrade of our Firehouse driveway/parking lot. Additionally winter safety drainage issues along Main Street were addressed.

Norway Pond was a focus of our attention for a time with efforts to preserve town based summer recreation activities. Geese mitigation efforts ranging from deploying predator decoys to passing a Town Ordinance on the PROHIBITION OF AQUATIC BIRD FEEDING were enacted. A brief closure of the pond for swimming activities occurred when we experienced a *cyanobacteria* bloom. Future efforts will be explored to ensure that this resource remains a viable asset to our community.

The Nubanusit Boat landing was upgraded to a concrete ramp structure this fall making the town managed public access to this local treasure both safe and functional for residents and visitors alike.

Public safety resources were sublimated with the Selectboard approving the hiring and training of Hancock's newest part-time police officer: Shane (Joey) Sweeney.

VOLUNTEERING continues to be a great way to give back to our community and build social relationships with our fellow residents. Many of our strengths and achievements have come about through volunteering efforts. Our sincere appreciation goes out to the many volunteers who make Hancock the wonderful community it is. Consider volunteering for a committee. Openings develop year round. Express your interest to our Town Administrator (Diane Kendall) at 525-4441. For a list of the various committees, go to our website at: Boards and Commissions - Hancock NH.

SUMMARY OF 2015 TOWN MEETING MINUTES

- **ARTICLE 1:** Town officers were elected by ballot on March 10th, 2015. Moderator Haskins read the results of the March 10th, 2015 election.
- **ARTICLE 2:** Voted by **VOICE** to see if the Town of Hancock would vote to raise and appropriate up to two million seventy six thousand three hundred sixty one dollars (\$2,076,361.00) which represents the operating budget inclusive of the Water Department operations. The Article **PASSED** unanimously.
- **ARTICLE 3:** Voted by **VOICE** vote to see if the Town of Hancock would vote to raise and appropriate up to ninety thousand four hundred and seven dollars (\$90,407.00) for the purpose of repair and restoration of the Meetinghouse windows. This amount is to be offset by grants and no amount to be raised by taxation. The Article **PASSED** unanimously.
- ARTICLE 4: Voted by VOICE vote to see if the Town of Hancock would vote to authorize the Selectmen to enter into a six year lease agreement in the amount of up to one hundred fifty five thousand dollars (\$155,000.00) for the purpose of leasing a 6-wheel dump truck to replace the 2005 International 6-wheel dump truck and to raise and appropriate the sum up to twenty nine thousand dollars (\$29,000.00) for the first year's payment for that purpose. This amount to be offset by unassigned fund balance and no amount to be raised by taxation. The Article PASSED unanimously.
- ARTICLE 5: Voted by VOICE vote to see if the Town of Hancock would vote to raise and appropriate the sum of twenty three thousand nine hundred dollars (\$23,900.00) for the purpose of paving and repairing the Hancock Fire Station parking and driveway area. This amount is to be offset by unassigned fund balance and no amount to be raised by taxation. The Article PASSED unanimously.
- ARTICLE 6: Voted be VOICE vote to see if the Town of Hancock would vote to raise and appropriate the sum of eighteen thousand dollars (\$18,000.00) for the purpose of replacing the pole barn structure for storage of salt and sand. This amount is to be offset by unassigned fund balance and no amount to be raised by taxation. The Article PASSED unanimously.
- ARTICLE 7: Voted by VOICE vote to see if the Town of Hancock would vote to raise and appropriate the sum of five thousand dollars (\$5,000.00) for the purpose of adjustments and repairs to the drainage along the parking areas on Main Street in front of the Hancock Library and the Hancock Inn. This amount to be offset by unassigned fund balance and no amount to be raised by taxation. The Article PASSED unanimously.
- ARTICLE 8: Voted by VOICE vote to see if the Town of Hancock would raise and

SUMMARY OF 2015 TOWN MEETING MINUTES – PAGE 2

Appropriate the sum of up to two thousand five hundred dollars (\$2,500.00) for the purpose of funding a fireworks display on or about July 6th, 2015. This amount to be offset by unassigned fund balance and no amount to be raised by taxation. The Article **PASSED** unanimously.

- **ARTICLE 9:** Voted by **VOICE** vote to see if the Town of Hancock would raise and appropriate the sum of five thousand dollars (\$5,000.00) for the purpose of funding The Grapevine Family & Community Resource Center programs and services for the people of Antrim, Hancock, Bennington, and Francestown. This amount represents the Town of Hancock's portion of the funds needed to support the Grapevine, a nonprofit service organization. The Article **PASSED** unanimously.
- **ARTICLE 10:** Voted by **VOICE** vote to see if the Town of Hancock would raise and appropriate the sum of five thousand dollars (\$5,000.00) to be added to the Meetinghouse Capital Reserve Fund previously established in 2010. The Article **PASSED** by majority vote.
- **ARTICLE 11:** Voted by **VOICE** vote to see if the Town of Hancock would raise and appropriate ten thousand dollars (\$10,000.00) to be added to the Bridge Capital Reserve Fund previously established in 2007. The Article **PASSED** unanimously.
- ARTICLE 12: Voted by VOICE vote to see if the Town of Hancock would vote to raise and appropriate up to six hundred twenty nine dollars (\$629.00) for the purpose of purchasing baseball equipment and doing maintenance and repairs to the ball fields with said funds to come from the Baseball Special Revenue Fund established in 2007. The Article PASSED unanimously.
- ARTICLE 13: Voted by VOICE vote to see if the Town of Hancock would vote to raise and appropriate the sum of three thousand eighty-one dollars (\$3,081.00) for the purpose of repairs and replacement of recreational facilities with said funds to come from the Hancock Recreation Special Revenue Fund established in 1993. The Article PASSED unanimously.
- **ARTICLE 14:** Voted by **VOICE** vote to see if the Town of Hancock would vote to raise and appropriate the sum of two thousand two hundred and nine dollars (\$2,209.00) for the purpose of repairs and replacement of town highway equipment with said funds to come from Hancock Highway Special Revenue Fund established for this purpose at the 1999 Town meeting. The Article **PASSED** unanimously.
- **ARTICLE 15:** Voted by **VOICE** vote to see if the Town of Hancock would vote to raise and appropriate the sum of two thousand three hundred sixty six dollars (\$2,366.00) for the purpose of repairs and replacement of police equipment with said funds to come from


SUMMARY OF 2015 TOWN MEETING MINUTES 2015 – PAGE 3

Hancock Police Equipment Special Revenue Fund established for this purpose at the 1993 Town Meeting. The Article **PASSED** unanimously.

ARTICLE 16: Voted by VOICE to see if the Town would vote to raise and appropriate the sum of three thousand three hundred eighteen dollars (\$3,318.00) for the purpose of preservation and storage of the town's archival records with said funds to come from the Hancock History Special Revenue Fund established for this purpose at the 1993 town meeting. The Article PASSED unanimously.

ARTICLE 17: Voted to see if the Town of Hancock would vote to authorize the Selectboard to accept the reports of auditors and committees as printed in the Town Report. Clerk Joan Joseph moved to amend the town meeting minutes as published on the town website by adding a paragraph to correct where the minutes stated "the issuance of not more than eight hundred seventeen thousand four hundred twelve dollars (\$817,412) of long term notes or bonds to the amended amount of eight hundred fourteen thousand four hundred twelve (\$814,412) of long term notes of bonds. The AMENDMENT PASSED unanimously. The Article as AMENDED PASSED unanimously.

ARTICLE 18: There being no further business, a motion to adjourn the meeting was made and seconded. The motion passed by **VOICE** unanimously. The meeting adjourned at 11:26 a.m.



2016 MS-636

Budget of the Town of Hancock

Form Due Date: 20 Days after the Town Meeting

This form was posted with the warrant on:	
For Assistance Please Contact: NH DRA Municipal and Property Division Phone: (603) 230-5090 Fax: (603) 230-5947 http://www.revenue.nh.gov/mun-prop/	

GOVERNING BODY CERTIFICATION

Under penalties of perjury, I declare that I have examined the information contained in this form and to the best of my belief it is true, correct and complete.

Governing Body Certifications					
Printed Name	Position	Signature			
Eall Spitzborth	SELECTMAN SELECTMAN	Smitall			
JOHN JORDAN	SELECTMAN	On to The			
TOM SHEVENELL	SELECTMAN	This Smill			
		// 3			
		,			

A hard-copy of this signature page must be signed and submitted to the NHDRA at the following address:

NH DEPARTMENT OF REVENUE ADMINISTRATION MUNICIPAL AND PROPERTY DIVISON P.O.BOX 487, CONCORD, NH 03302-0487

Α	n	n	rc	ı'n	rı	2	tı	n	ne	
	μ	μ	,,	′μ	•	а	u	u	ns	

		, , , , ,	ropriations			
Account Code	Purpose of Appropriation	Warrant Article #	Appropriations Prior Year as Approved by DRA	Actual Expenditures	Appropriations Ensuing FY (Recommended)	Appropriations Ensuing FY (Not Recommended)
	overnment					′
0000-0000	Collective Bargaining		\$0	\$0	\$0	\$
4130-4139	Executive	02	\$186,892	\$189,930	-	\$
4140-4149			\$22,632	\$21,697	\$23,440	\$
4150-4151	Financial Administration	02	\$15,050	\$11,678	\$13,100	\$
4152	Revaluation of Property		\$0	\$0	\$0	\$
4153	Legal Expense	02	\$9,600	\$109,763	\$30,600	\$
4155-4159	Personnel Administration	02	\$289,237	\$272,453	\$308,697	\$
4191-4193	Planning and Zoning	02	\$1,810	\$2,949	\$3,160	\$
4194	General Government Buildings	02	\$83,063	\$66,512	\$93,373	\$
4195	Cemeteries	02	\$12,923	\$7,866	\$13,753	\$
4196	Insurance	02	\$30,129	\$29,682	\$30,348	\$
4197	Advertising and Regional Association	02	\$1,814	\$1,814	\$1,810	\$
4199	Other General Government		\$0	\$0	\$0	\$
Public Safe	ty with the same of the same o					
4210-4214	Police	02	\$251,892	\$251,040	\$249,823	\$
4215-4219	Ambulance	02	\$24,413	\$24,413	\$42,104	\$
4220-4229	Fire	02	\$91,807	\$88,717	\$95,514	\$
4240-4249	Building Inspection	02	\$5,450	\$5,018	\$5,760	\$
4290-4298	Emergency Management	02	\$150	\$0	\$150	\$
4299	Other (Including Communications)		\$0	\$0	\$0	\$1
	lation Center		, , , , , , , ,			
4301-4309	Airport Operations		\$0	\$0	\$0	\$(
	and Streets					
4311	Administration	02	\$84,609	\$83,185	\$88,062	\$(
4312	Highways and Streets	02	\$424,021	\$423,897	\$414,929	\$1
4313	Bridges	02	\$430	\$600	\$535	\$(
4316	Street Lighting	02	\$2,500	\$2,134	\$2,500	\$(
4319	Other	02	\$81,539	\$69,255	\$84,240	\$(
Sanitation			7	¥,	100	
4321	Administration		\$0	\$0	\$0	\$(
4323	Solid Waste Collection		\$0	\$0	\$0	\$(
1324	Solid Waste Disposal	02	\$106,987	\$110,946	\$98,668	\$(
1325	Solid Waste Cleanup		\$0	. \$0	\$0	\$(
	Sewage Collection and Disposal		\$0	\$0	\$0	\$(
1329	Other Sanitation	02	\$1,702	\$2,823	\$2,125	\$0
	ibution and Treatment	02	42,702	42,023	42,123	,
1331	Administration		\$0	\$0	\$0	\$0
	Water Services		\$0	\$0	\$0	\$0
	Water Treatment		\$0	\$0	\$0	\$0
	Water Conservation and Other			\$0		
	water Conservation and Other		\$0	\$0	\$0	\$0
Electric	Administration and Congretica		40	<u> </u>	401	<u> </u>
	Administration and Generation		\$0	\$0	\$0	\$0
1353	Purchase Costs		\$0	\$0	\$0	\$0

MS-636: Hancock 2016

Account Code	Purpose of Appropriation	Warrant Article #	Appropriations Prior Year as Approved by DRA	Actual Expenditures	Appropriations Ensuing FY (Recommended)	Appropriations Ensuing FY (Not Recommended)
4354	Electric Equipment Maintenance		\$0	\$0	\$0	\$0
4359	Other Electric Costs		\$0	\$0	\$0	\$0
Health						
4411	Administration		\$0	\$0	\$0	\$0
4414	Pest Control		\$0	\$0	\$0	\$0
4415-4419	Health Agencies, Hospitals, and Other	02	\$9,668	\$9,578	\$5,738	\$0
Welfare						
4441-4442	Administration and Direct Assistance	02	\$950	\$900	\$950	\$0
4444	Intergovernmental Welfare Payments		\$0	\$0	\$0	\$0
4445-4449	Vendor Payments and Other	02	\$13,000	\$12,797	\$13,000	\$0
Culture and	d Recreation				, y	
4520-4529	Parks and Recreation	02	\$32,354	\$29,269	\$27,853	\$0
4550-4559	Library	02	\$81,062	\$78,932	\$81,063	\$0
4583	Patriotic Purposes	02	\$8,700	\$8,446	\$6,200	\$0
4589	Other Culture and Recreation		\$3,318	\$0	\$0	\$0
Conservati	on and Development					
4611-4612	Administration and Purchasing of Natural Resources	. 02	\$1,450	\$1,102	\$1,450	\$0
4619	Other Conservation		\$0	\$0	\$0	\$0
4631-4632	Redevelopment and Housing		\$0	\$0	\$0	\$0
4651-4659	Economic Development		\$0	\$0	\$0	\$0
Debt Servi	ce					
4711	Long Term Bonds and Notes - Principal	02	\$214,765	\$206,086	\$168,052	\$0
4721	Long Term Bonds and Notes - Interest	02	\$14,695	\$14,097	\$19,510	\$0
4723	Tax Anticipation Notes - Interest		\$0	\$0	\$0	\$0
4790-4799	Other Debt Service		* \$0	\$0	\$0	\$0
Capital Out	lay have the second of the second of					
4901	Land		\$0	\$0	\$0	\$0
4902	Machinery, Vehicles, and Equipment		\$29,000	\$26,699	\$0	\$0
4903	Buildings		\$108,407	\$39,231	\$0	\$0
4909	Improvements Other than Buildings		\$28,900	\$12,064	\$0	\$0
Operating 7	Transfers Out					
4912	To Special Revenue Fund		\$0	\$0	\$0	\$0
4913	To Capital Projects Fund		\$0	\$0	\$0	\$0
4914A	To Proprietary Fund - Airport		\$0	\$0	\$0	\$0
4914E	To Proprietary Fund - Electric		\$0	\$0	\$0	\$0
49140	To Proprietary Fund - Other		\$0	\$0	\$0	\$0
49145	To Proprietary Fund - Sewer		\$0	\$0	\$0	\$0
4914W	To Proprietary Fund - Water	02	\$71,689	\$81,679	\$76,713	\$0
4918	To Non-Expendable Trust Funds		\$0	\$0	\$0	\$0
4919	To Fiduciary Funds		\$0	\$0	\$0	\$0
Total Propo	sed Appropriations		\$2,346,608	\$2,297,252	\$2,190,288	\$0

Special Warrant Articles

Account Code	Purpose of Appropriation	Warrant Article #	Appropriations Prior Year as Approved by DRA	Actual Expenditures	Appropriations Ensuing FY (Recommended)	Appropriations Ensuing FY (Not Recommended)	
4916	To Expendable Trust Fund		\$0	\$0	\$0	\$0	
4917	To Health Maintenance Trust Fund		\$0	\$0	\$0	\$0	
4120 4130	Executive	08	\$0	\$0	\$5,000	\$0	
4130-4139	Purpose:	Compensati	on Analysis and Plan				
44.50	Revaluation of Property	05	\$0	\$0	\$38,000	\$0	
4152	Purpose:	2016 Statist	ical Revaluation				
4404	General Government Buildings	07	\$0	\$0	\$9,200	\$0	
4194	Purpose:	Meetinghou	se Landscape				
	Police	19	\$0	\$0	\$3,689	\$0	
4210-4214	Purpose:	Hancock Po	lice Equipment Speci	al Revenue			
	Other	18	\$0	\$0	\$6,102	\$0	
4319	Purpose: Hancock Highway Special Revenue						
	Vendor Payments and Other	13	\$0	. \$0	\$500	\$0	
4445-4449	Purpose:	Contoocook	Valley Transportatio	n			
4500 4500	Parks and Recreation	16	\$0	\$0	\$223	\$0	
4520-4529	Purpose: Baseball Special Revenue						
4500 4500	Parks and Recreation	17	\$0	\$0	\$2,496	\$0	
4520-4529	Purpose:	Hancock Re	creation Special Reve	enue			
4500	Other Culture and Recreation	20	\$0	. \$0	\$3,588	\$0	
4589	Purpose:	Hancock His	tory Special Revenue	e			
4000	Machinery, Vehicles, and Equipment	04	\$0	\$0	\$150,000	\$0	
4902	Purpose:	Replace 198	7 CAT IT-28 Front E	nd Loader			
	Buildings	06	\$0	\$0	\$25,000	\$0	
4903	Purpose:	Repaint the	Post Office and Hors	e Sheds			
	Improvements Other than Buildings	03	\$0	\$0	\$390,000	\$0	
4909	Purpose:	2016 Road F	Reconstruction				
1015	To Capital Reserve Fund	09	\$0	\$0	\$10,000	\$0	
4915	Purpose:	Bridge Capit	al Reserve				
	To Capital Reserve Fund	10	\$0	\$0	\$5,000	\$0	
4915	Purpose:	Meetinghous	se Capital Reserve				
Special Arti	icles Recommended		\$0	\$0	\$648,798	\$0	

Individual Warrant Articles

Account Code	Purpose of Appropriation	Warrant Article #	Appropriations Prior Year as Approved by DRA	Actual Expenditures	Appropriations Ensuing FY (Recommended)	Appropriations Ensuing FY (Not Recommended)		
4415-4419	Health Agencies, Hospitals, and Other	11	\$0	\$0	\$5,000	\$0		
4415-4419	Purpose: Grapevine Family and Community Center							
4500	Patriotic Purposes	12	. \$0	\$0	\$2,500	\$0		
4583	Purpose: 4th of July Fireworks Display							
Individual	Articles Recommended		\$0	\$0	\$7,500	\$0		

A	Revenues								
Account	Source of Boundary	Warrant	PY Estimated Revenues	DV Actual Devenue	Estimated Revenues				
Code	Source of Revenue	Article #	PY Estimated Revenues	PY Actual Revenues	Ensuing Fiscal Year				
Taxes		- 02	+6.04G	45.522	+4.200				
3120	Land Use Change Tax - General Fund	02	\$6,916	\$5,527	\$4,360				
3180	Resident Tax	02	\$0	\$0	\$0				
3185	Yield Tax	02	\$11,531	\$13,912	\$7,880				
3186	Payment in Lieu of Taxes	02	\$32,500	\$32,627	\$32,625				
3187	Excavation Tax		\$0	\$0	\$0				
3189	Other Taxes		\$0	\$0	\$0				
3190	Interest and Penalties on Delinquent Taxes	02	\$23,600	\$26,970	\$26,650				
9991	Inventory Penalties		\$0	\$0	\$0				
20.00.00.00.00.00.00.00.00.00	rmits, and Fees								
3210	Business Licenses and Permits	02	\$11,000	\$12,912	\$12,900				
3220	Motor Vehicle Permit Fees	02	\$300,000	\$311,571	\$311,500				
3230	Building Permits	02	\$6,050	\$11,541	\$5,840				
3290	Other Licenses, Permits, and Fees	02	\$2,300	\$2,207	\$2,300				
3311-3319	From Federal Government		\$0	\$8,589	\$0				
State Source					(5)				
3351	Shared Revenues		\$0	\$0	\$0				
3352	Meals and Rooms Tax Distribution	02	\$79,106	\$79,106	\$79,100				
3353	Highway Block Grant	02	\$84,800	\$85,532	\$84,240				
3354	Water Pollution Grant		\$0	\$0	\$0				
3355	Housing and Community Development		\$0	\$0	\$0				
3356	State and Federal Forest Land Reimbursement		\$0	\$0	\$0				
3357	Flood Control Reimbursement	02	\$6,387	\$6,387	\$5,100				
3359	Other (Including Railroad Tax)		\$69,267	\$34,634	\$0				
3379	From Other Governments		. \$0	\$0	\$0				
Charges for	Services								
3401-3406	Income from Departments	02	\$50,438	\$68,938	\$39,876				
3409	Other Charges		\$0	\$0	\$0				
Miscellaneou	is Revenues								
3501	Sale of Municipal Property	. 02	\$23,000	\$22,000	\$11,000				
3502	Interest on Investments	02	\$620	\$717	\$620				
3503-3509	Other	02, 07	\$135,588	\$144,322	\$63,897				
Interfund Op	perating Transfers In								
3912	From Special Revenue Funds	02, 19, 18, 16, 17, 20	\$11,603	\$2,540	\$32,196				
3913	From Capital Projects Funds		\$0	\$0	\$0				
3914A	From Enterprise Funds: Airport (Offset)		\$0	\$0	\$0				
3914E	From Enterprise Funds: Electric (Offset)		\$0	\$0	\$0				
39140	From Enterprise Funds: Other (Offset)		\$0	\$0	\$0				
39145	From Enterprise Funds: Sewer (Offset)		\$0	\$0	\$0				
	From Enterprise Funds: Water (Offset)	02	\$86,009	\$85,773	\$98,300				
3915	From Capital Reserve Funds		\$0	\$0	\$0				
	From Trust and Fiduciary Funds	02	\$8,307	\$12,158	\$12,158				
	From Conservation Funds		\$0	\$0	\$0				
Other Financ					7				
	Proceeds from Long Term Bonds and Notes	04, 03	\$10,000	\$10,000	\$540,000				
	Amount Voted from Fund Balance	05	78,400	\$72,207	\$38,000				
	Fund Balance to Reduce Taxes	03	\$0	\$0	\$30,000				
	ted Revenues and Credits		\$959,022	\$1,043,783	\$1,408,542				
- ottal Estimal	tee revenues and creates		7757,022	31,043,783	¥1,4U0,342				

Budget Summary						
Item	Prior Year	Ensuing Year				
Operating Budget Appropriations Recommended	\$2,076,361	\$2,190,288				
Special Warrant Articles Recommended	\$26,603	\$648,798				
Individual Warrant Articles Recommended	\$173,807	\$7,500				
TOTAL Appropriations Recommended	\$2,276,771	\$2,846,586				
Less: Amount of Estimated Revenues & Credits	\$976,137	\$1,408,542				
Estimated Amount of Taxes to be Raised	\$1,300,634	\$1,438,044				

Town of Hancock New Hampshire Warrant and Budget 2016

To the inhabitants of the town of Hancock in the County of Hillsborough in the state of New Hampshire qualified to vote in town affairs are hereby notified and warned to meet for the at the Hancock Town Office on Tuesday the eighth (8th) day of March, 2016 at eight of the clock in the forenoon of until seven of the clock in the afternoon for Annual Town Meeting to vote on ballot of the Town Officers and all other matters requiring ballot vote; and, to meet at the Hancock Meetinghouse in said Hancock, on Saturday, the twelfth (12th) day of March, 2016 at nine of the clock in the forenoon to act upon the following subjects:

Date:

March 8, 2016

Time: 8:00am to 7:00pm

Location: Hancock Town Office 50 Main St Hancock NH

Details: Vote on ballot of town officers an all other matters requiring ballot vote

Date:

March 12, 2016

Time:

9:00am

Location: Hancock Meetinghouse 47 Main St Hancock NH

Details: Annual Town Meeting

rticle 01: Chose Town Officers for the year ensuing	
To choose all necessary Town Officers for the year ensuing.	
Yes No	
rticle 02: Operating Budget	
To see if the town will vote to raise and appropriate the sum of \$2,190,288 for general municipal operations in of Water Department operations. This article does not include appropriations contained in special or individuanticles addressed separately. Select Board recommends. (Majority vote required)	
Yes No	
rticle 03: 2016 Road Reconstruction	
To see if the Town of Hancock will vote to raise and appropriate the sum of \$390,000 for the purpose of road reconstruction, and to authorize the issuance of not more than \$390,000 of bonds or notes in accordance with provisions of the Municipal Finance Act (RSA 33) and to authorize the municipal officials to issue and negotial bonds or notes and to determine the rate of interest thereon; Select Board Recommends(2/3 ballot vote requirements)	h the ate such
Yes No	

Article 04: Replace 1987 CAT IT-28 Front End Loader

To see if the Town of Hancock will vote to raise and appropriate the sum of up to \$150,000 for the purpose of
replacing highway equipment 1987 CAT IT-28 Front End Loader, and to authorize the issuance of not more than \$150,000 of bonds or notes in accordance with the provisions of the Municipal Finance Act (RSA 33) and to authorize the municipal officials to issue and negotiate such bonds or notes and to determine the rate of interest thereon; Select Board recommends. (2/3 ballot vote required)
Yes No
Article 05: 2016 Statistical Revaluation
To see if the Town of Hancock will vote to raise and appropriate the sum of \$38,000 for the purpose of conductin Statistical Revaluation Update. This special warrant article will be a non-lapsing appropriation per RSA 32:7, VI a will not lapse until the Statistical Revaluation Update Agreement is completed or by December 31,2020, whicheve sooner. This amount to be offset by unassigned fund balance and no amount to be raised by taxation. Select Borecommends. (Majority vote required).
☐ Yes ☐ No
Article 06: Repaint the Post Office and Horse Sheds
To see if the Town of Hancock will vote to raise and appropriate the sum of \$25,000 for the purpose of repainting Post Office and Horse Sheds. This special warrant article will be a non-lapsing appropriation per RSA 32:7, VI as will not lapse until the repainting project is completed or by December 31, 2017, whichever is sooner. Select Boarecommends. (Majority vote required).
☐ Yes ☐ No
Article 07: Meetinghouse Landscape
To see if the Town of Hancock will vote to raise and appropriate the sum of \$9,200 for the purpose of Landscaping the Meetinghouse grounds. This special warrant article will be a non-lapsing appropriation per RSA 32:7, VI and not lapse until the Landscape Project is completed or by December 31, 2017, whichever is sooner. The amount be offset by grants and deferred revenue for the purpose and no amount to be raised by taxation. Select Board recommends.(Majority vote required).
☐ Yes ☐ No
Article 08: Compensation Analysis and Plan
To see if the Town of Hancock will vote to raise and appropriate the sum of \$5,000 for the purpose of conducting employee compensation analysis and plan. This special warrant article will be a non-lapsing appropriation per R32:7, VI and will not lapse until the analysis and plan is completed or by December 31, 2017, whichever is soone Select Board recommends. (Majority vote required).
Yes No
Article 09: Bridge Capital Reserve
To see if the Town of Hancock will vote to raise and appropriate the sum of \$10,000 to be added to the Bridge Capital Reserve Fund previously established in 2007. Select Board recommends. Majority vote required.
Yes No

ticle 10: Meetinghouse Capital Reserve
To see if the Town of Hancock will vote to raise and appropriate the sum of \$5,000 to be added to the Meetinghouse Capital Reserve Fund previously established in 2010. Select Board recommends. (Majority vote required.)
Yes No
ticle 11: Grapevine Family and Community Center
To see if the Town of Hancock will vote to raise and appropriate the sum of \$5,000 for the purpose of funding The Grapevine Family and Community Resource Center programs and services for the people of Hancock, Antrim, Bennington and Francestown. This amount represents the Town of Hancock's portion of funds needed to support The Grapevine, a nonprofit service organization; or take any other action relating thereto. Select Board recommends. (Majority vote required)
Yes No
ticle 12: 4th of July Fireworks Display
To see if the Town of Hancock will vote to raise and appropriate the sum of \$2,500 for the purpose of funding a fireworks display on or about July 2, 2016. Select Board recommends. (Majority vote required)
Yes No
ticle 13: Contoocook Valley Transportation
To see if the Town of Hancock will vote to raise and appropriate the sum of \$500 for the purpose of funding The Contoocook Valley Transportation Company programs and services for the people of Hancock and the Greater Contoocook Valley area. This amount represents the Town of Hancock's portion of the funds needed to support Contoocook Valley Transportation Company, a nonprofit service organization; or take any other action relating thereto. This special article is a petition warrant article per RSA 32:3 VI (d) and RSA 32:7 V. Select Board recommends. (Majority vote required).
Yes No
ticle 14: Police Special Detail Revolving Fund
To see if the town will vote to establish a revolving fund pursuant to RSA 31:95-h, for the purpose of police special details. All revenues received for the purpose of police special details from fees, charges, or other income derived from the activities or services supported by the fund will be deposited into the fund, and the money in the fund shall be allowed to accumulate from year to year, and shall not be considered part of the town's general fund balance. The town treasurer shall have custody of all moneys in the fund, and shall pay out the same only upon order of the governing body and no further approval is required by the legislative body to expend. Such funds may be expended only for the purpose for which the fund was created. (Majority vote required)
Yes No
ticle 15: Recreation Revolving Fund
To see if the town will vote to establish a revolving fund pursuant to RSA 31:95-h, for Recreation purposes. All revenues received for recreation purposes from fees, charges, or other income derived from the activities or services supported by the fund will be deposited into the fund, and the money in the fund shall be allowed to accumulate from year to year, and shall not be considered part of the town's general fund balance. The town treasurer shall have custody of all moneys in the fund, and shall pay out the same only upon order of the governing body and no further approval is required by the legislative body to expend. Such funds may be expended only for the purpose for which the fund was created. (Majority vote required)
Yes No

Ar	rticle 16: Base	eball Spec	ial Revenue	
	equipment a	ind doing n	vote to raise and appropriate the sum of \$233 for the purpose of purchasing basebanaintenance and repairs to the ball fields; with said funds to come from the Basebalahed for this purpose at the 1997 Town Meeting. Select Board recommends. (Majo	II Special
	Yes		No No	
٩r	ticle 17: Hand	cock Recr	eation Special Revenue	
	recreational	facilities w	rote to raise and appropriate the sum of \$2,496 for the purpose of repairs and replain the said funds to come from the Hancock Recreation Special Revenue Fund establish town meeting. Select Board recommends. (Majority vote required)	
	Yes		No	
٩n	ticle 18: Hanc	ock High	way Special Revenue	
	town highway	y equipme	rote to raise and appropriate the sum of \$6,102 for the purpose of repairs and replaint with said funds to come from the Highway Special Revenue Fund established for meeting. Select Board recommends. (Majority vote required)	
	Yes		No	
۱۲	ticle 19: Hanc	ock Polic	e Equipment Special Revenue	
	replacement	of police e	ancock will vote to raise and appropriate the sum of \$3,689 for the purpose of repa quipment with said funds to come from the Police Special Revenue Fund establish vn meeting. Select Board Recommends. (Majority vote required)	
	Yes		No	
۱rt	ticle 20: Hanc	ock Histo	ry Special Revenue	
	and storage	of the town	ancock will vote to raise and appropriate the sum of \$3,588 for the purpose of prese's archival records with said funds to come from the Hancock History Special Reveouse at the 1993 town meeting. Select Board recommends. (Majority vote required	nue Fund
	Yes		No	
۱rt	ticle 21: Modif	fy The Eld	erly Exemptions From Property Tax	
	Shall the tow Hancock, bas years, \$35,00 To qualify, the estate individ each other fo \$22,500 or, if	n MODIFY sed on ass 20; for a person no lually or joing at least 5 married, as	the provisions of RSA 72:39-a for elderly exemption from property tax in the Town essed value, for qualified taxpayers, to be as follows: for a person 65 years of age erson 75 years of age up to 80 years,\$47,500; for a person 80 years of age or older nust have been a New Hampshire resident for at least 3 consecutive years, own the ntly, or if the real estate is owned by such person's spouse, they must have been made consecutive years. In addition, the taxpayer must have a net income of not more a combined net income of less than \$31,000; and own net assets not in excess of \$ the person's residence and residential real estate not in excess of 4 acres. (Majority	up to 75 \$75,000. e real narried to than 53,000
	Yes		No	
ırt	ticle 22: Acce	pt the rep	orts of auditors and committees	
	To see if the as printed in		ancock will vote to authorize the Selectboard to accept the reports of auditors and c Report.	committees
	Yes		No	

Article 23: Transact any other business that may legally come To transact any other business that may legally come before said meeting. Yes No Given under our hands, February 12, 2016 We certify and attest that on or before February 22, 2016, we posted a true and attested copy of the within Warrant at the place of meeting, and like copies at Hancock Town Office, and delivered the original to the Hancock Town Clerk Printed Name Position Signature FIRE Spitzbath JOHN JOEDAN SELECTMAN



PLODZIK & SANDERSON

Professional Association/Accountants & Auditors

193 North Main Street • Concord • New Hampshire • 03301-5063 • 603-225-6996 • FAX 603-224-1380

INDEPENDENT AUDITOR'S REPORT

To the Members of the Board of Selectmen Town of Hancock Hancock, New Hampshire

Report on the Financial Statements

We have audited the accompanying financial statements of the governmental activities, each major fund, and aggregate remaining fund information of the Town of Hancock as of and for the year ended December 31, 2014, and the related notes to the financial statements, which collectively comprise the Town's basic financial statements as listed in the table of contents.

Management's Responsibility for the Financial Statements

Management is responsible for the preparation and fair presentation of these financial statements in accordance with accounting principles generally accepted in the United States of America; this includes the design, implementation, and maintenance of internal control relevant to the preparation and fair presentation of financial statements that are free from material misstatement, whether due to fraud or error.

Auditor's Responsibility

Our responsibility is to express opinions on these financial statements based on our audit. We conducted our audit in accordance with auditing standards generally accepted in the United States of America. Those standards require that we plan and perform the audit to obtain reasonable assurance about whether the financial statements are free of material misstatement.

An audit involves performing procedures to obtain audit evidence about the amounts and disclosures in the financial statements. The procedures selected depend on the auditor's judgment, including the assessment of the risks of material misstatement of the financial statements, whether due to fraud or error. In making those risk assessments, the auditor considers internal control relevant to the Town's preparation and fair presentation of the financial statements in order to design audit procedures that are appropriate in the circumstances, but not for the purpose of expressing an opinion on the effectiveness of the Town's internal control. Accordingly, we express no such opinion. An audit also includes evaluating the appropriateness of accounting policies used and the reasonableness of significant accounting estimates made by management, as well as evaluating the overall presentation of the financial statements.

We believe that the audit evidence we have obtained is sufficient and appropriate to provide a basis for our adverse and unmodified audit opinions.

Basis for Adverse Opinion on Governmental Activities

As discussed in Note 20 to the financial statements, management has not recorded the long-term costs of retirement health care costs and obligations for other postemployment benefits in the governmental activities. Accounting principles generally accepted in the United States of America require that those costs be recorded, which would increase the liabilities, decrease the net position and increase the expenses of the governmental activities. The amount by which this departure would affect the liabilities, net position, and expenses on the governmental activities is not readily determinable.

Adverse Opinion

In our opinion, because of the significance of the matter described in the "Basis for Adverse Opinion on Governmental Activities" paragraph, the financial statements referred to above do not present fairly the financial position of the government-wide financial statements of the Town of Hancock, as of December 31, 2014, or the changes in financial position thereof for the year then ended in accordance with accounting principles generally accepted in the United States of America.

Town of Hancock Independent Auditor's Report

Unmodified Opinions

In our opinion, the financial statements referred to above present fairly, in all material respects, the respective financial position of each major fund and the aggregate remaining fund information of the Town of Hancock, as of December 31, 2014, and the respective changes in financial position and the respective budgetary comparisons for the general fund, water fund, and capital project fund, for the year then ended in accordance with accounting principles generally accepted in the United States of America.


Other Matters

Required Supplementary Information - Accounting principles generally accepted in the United States of America require that the Management's Discussion and Analysis (pages 3 through 9) be presented to supplement the basic financial statements. Such information, although not a part of the basic financial statements, is required by the Governmental Accounting Standards Board, who considers it to be an essential part of financial reporting for placing the basic financial statements in an appropriate operational, economic, or historical context. We have applied certain limited procedures to the required supplementary information in accordance with auditing standards generally accepted in the United States of America, which consisted of inquiries of management about the methods of preparing the information and comparing the information for consistency with management's responses to our inquiries, the basic financial statements, and other knowledge we obtained during our audit of the basic financial statements. We do not express an opinion or provide any assurance on the information because the limited procedures do not provide us with sufficient evidence to express an opinion or provide any assurance.

Other Information - Our audit was conducted for the purpose of forming opinions on the financial statements that collectively comprise the Town of Hancock's basic financial statements. The combining and individual fund financial schedules are presented for purposes of additional analysis and are not a required part of the basic financial statements.

The combining and individual fund financial schedules are the responsibility of management and were derived from and relate directly to the underlying accounting and other records used to prepare the basic financial statements. Such information has been subjected to the auditing procedures applied in the audit of the basic financial statements and certain additional procedures including comparing and reconciling such information directly to the underlying accounting and other records used to prepare the basic financial statements or to the basic financial statements themselves, and other additional procedures in accordance with auditing standards generally accepted in the United States of America. In our opinion, the combining and individual fund financial schedules are fairly stated, in all material respects, in relation to the basic financial statements as a whole.

September 11, 2015



SCHEDULE 1 TOWN OF HANCOCK, NEW HAMPSHIRE

Major General Fund

Schedule of Estimated and Actual Revenues (Non-GAAP Budgetary Basis) For the Fiscal Year Ended December 31, 2014

			Variance Positive
	Estimated	Actual	(Negative)
Taxes:			
Property	\$ 1,301,862	\$ 1,305,207	\$ 3,345
Land use change	6,637	6,637	•
Timber	8,000	6,312	(1,688)
Excavation		6	6
Payment in lieu of taxes	32,500	32,500	-
Interest and penalties on taxes	23,000	27,744	4,744
Total from taxes	1,371,999	1,378,406	6,407
Licenses, permits, and fees:			
Business licenses, permits, and fees	11,000	11,878	878
Motor vehicle permit fees	270,000	303,630	33,630
Building permits	5,000	4,833	(167)
Other	900	2,876	1,976
Total from licenses, permits, and fees	286,900	323,217	36,317
Intergovernmental: State:			
Meals and rooms distribution	79,500	79,500	-
Highway block grant	79,013	76,030	(2,983)
Flood control reimbursement	4,733	9,007	4,274
Federal:			
FEMA	-	500	500
Total from intergovernmental	163,246	165,037	1,791
Charges for services:			
Income from departments	50,050	56,958	6,908
Miscellaneous:			
Sale of municipal property	2,500	2,866	366
Interest on investments	620	600	(20)
Other	48,343	66,903	18,560
Total from miscellaneous	51,463	70,369	18,906
Other financing sources:			
Transfers in	6,867	4,881	(1,986)
Total revenues and other financing sources	1,930,525	\$ 1,998,868	\$ 68,343
Unassigned fund balance used to reduce tax rate	232,303		
Total revenues, other financing sources, and use of fund balance	\$ 2,162,828		

SCHEDULE 2 TOWN OF HANCOCK, NEW HAMPSHIRE

Major General Fund

Schedule of Appropriations, Expenditures, and Encumbrances (Non-GAAP Budgetary Basis)
For the Fiscal Year Ended December 31, 2014

	Encumbered from Prior	A	Comment:	Encumbered to Subsequent	Variance Positive
Current:	Year	Appropriations	Expenditures	Year	(Negative)
General government:					
Executive	\$ -	\$ 185,707	\$ 192,922	\$ -	\$ (7,215)
Election and registration	φ -	21,843	22,353		(510)
Financial administration		15,251	17,928		(2,677)
Legal		8,100	9,238		(1,138)
Personnel administration		298,133	277,021		21,112
Planning and zoning		1,750	1,810		(60)
General government buildings		70,722	71,700	5,539	(6,517)
Cemeteries		11,414	10,384	5,557	1,030
Insurance, not otherwise allocated		25,810	26,923	_	(1,113)
Advertising and regional associations	_	1,814	1,814		(1,113)
Total general government		640,544	632,093	5,539	2,912
		040,344	032,073	3,337	2,712
Public safety:					
Police	-	238,151	225,107	-	13,044
Ambulance	•	15,286	15,286	-	-
Fire	-	86,504	77,075	-	9,429
Building inspection	-	4,550	5,075	-	(525)
Emergency management	-	150	-		150
Total public safety	-	344,641	322,543		22,098
Highways and streets:					
Highways and streets	13,540	467,915	462,360	-	19,095
Bridges	-	535	47,219	-	(46,684)
Street lighting	-	2,220	2,452	-	(232)
Other	-	78,540	70,229	-	8,311
Total highways and streets	13,540	549,210	582,260	-	(19,510)
Sanitation:					
Solid waste disposal		107,894	102,359	4,000	1,535
Other		1,250	1,224	4,000	26
Total sanitation		109,144	103,583	4,000	1,561
		,,,,,	100,000		1,501
Health:					
Health agencies		10,368	9,617		751
Welfare:					
Administration	•	12,800	14,175		(1,375)
Culture and recreation:					
Parks and recreation		33,657	27,346		6,311
Library	-	76.048	73,926	-	2,122
Patriotic purposes	•	13,198	12,935		263
Other	-	500	500	•	203
Total culture and recreation		123,403	114,707		8.696
	-				
Conservation	-	1,410	580		830
Debt service:					
Principal of long-term debt	•	265,432	265,925		(493)
Interest on long-term debt	-	12,876	12,749	-	127
Total debt service	-	278.308	278,674	-	(366)

SCHEDULE 2 (Continued) TOWN OF HANCOCK, NEW HAMPSHIRE

Major General Fund

Schedule of Appropriations, Expenditures, and Encumbrances (Non-GAAP Budgetary Basis)
For the Fiscal Year Ended December 31, 2014

	Encumbered from Prior	Appropriations	Expenditures	Encumbered to Subsequent Year	Variance Positive (Negative)
Capital outlay		83,000	71,947	_	11,053
Other financing uses: Transfers out		10,000	10,000		
Total appropriations, expenditures, other financing uses, and encumbrances	\$ 13,540	\$ 2,162,828	\$ 2,140,179	\$ 9,539	\$ 26,650

SCHEDULE 3 TOWN OF HANCOCK, NEW HAMPSHIRE

Major General Fund

Schedule of Changes in Unassigned Fund Balance For the Fiscal Year Ended December 31, 2014

Unassigned fund balance, beginning (Non-GAAP Budgetary Basis)		\$ 680,926
Changes:		
Unassigned fund balance used to reduce 2014 tax rate		(232,303)
2014 Budget summary:		
Revenue surplus (Schedule 1)	\$ 68,343	
Unexpended balance of appropriations (Schedule 2)	26,650	
2014 Budget surplus		94,993
Increase in nonspendable fund balance		(17,916)
Increase in restricted fund balance		(1,167)
Unassigned fund balance, ending (Non-GAAP Budgetary Basis) (Exhibit D)		524,533
Reconciliation of Non-GAAP Budgetary Basis to GAAP Basis:		
To record deferred property taxes not collected within 60 days of the fiscal year-end, not recognized on a budgetary basis		(46,074)
Unassigned fund balance, ending, GAAP basis (Exhibit C-1)		\$ 478,459

SCHEDULE 4 TOWN OF HANCOCK, NEW HAMPSHIRE

Nonmajor Governmental Funds Combining Balance Sheet December 31, 2014

					Sp	ecial	Revenue	Fun	ds					
			Police							Cor	servation	La	ind Use	
	History	Ec	quipment	Base	eball	Rec	reation	Hi	ghway	Co	mmission		hange	 Total
ASSETS														
Cash and cash equivalents	\$ 3,318	\$	2,366	\$	629	\$	3,081	\$	141	\$	5,499	\$	13,755	\$ 28,789
LIABILITIES														
Interfund payable	\$ -	\$	-	\$	-	\$	1,119	\$	•	\$	-	\$	-	\$ 1,119
FUND BALANCES														
Committed	3,318		2,366		629		1,962		141		5,499		13,755	 27,670
Total liabilities and fund balances	\$ 3,318	\$	2,366	\$ (629	\$	3,081	\$	141	\$	5,499	\$	13,755	\$ 28,789

EXHIBIT A TOWN OF HANCOCK, NEW HAMPSHIRE

Statement of Net Position December 31, 2014

	G	overnmental Activities
ASSETS		
Cash and cash equivalents	\$	2,303,744
Investments		1,784,295
Accounts receivable		59,653
Taxes receivable		257,391
Voluntary tax liens		2,475
Voluntary tax liens reserved until collected		(2,475)
Prepaid items		12,063
Restricted assets:		
Cash and cash equivalents		60,553
Capital assets:		
Land and construction in progress		1,980,467
Other capital assets, net of depreciation		4,436,244
Total assets		10,894,410
LIABILITIES		
Accounts payable		49,220
Contracts payable		60,553
· Due to other governments		1,894,089
Accrued interest payable		3,246
Retainage payable		20,000
Escrow and performance bonds		11,169
Long-term liabilities:		
Due within one year		154,300
Due in more than one year		1,028,086
Total liabilities		3,220,663
DEFERRED INFLOWS OF RESOURCES		
Unavailable revenue - Property taxes		103
Unavailable revenue - Funding received in advance		61,003
Total deferred outflows of resources		61,106
NET POSITION		
Net investment in capital assets		5,351,192
Restricted		1,503,679
Unrestricted		757,770
Total net position	\$	7,612,641

EXHIBIT B TOWN OF HANCOCK, NEW HAMPSHIRE

Statement of Activities
For the Fiscal Year Ended December 31, 2014

			Program Revenue	ës	Net (Expense)
		Charges	Operating	Capital	Revenue and
		for	Grants and	Grants and	Change In
	Expenses	Services	Contributions	Contributions	Net Position
General government	\$ 646,909	\$ 7,571	\$ 9,007	\$ -	\$ (630,331)
Public safety	412,712	12,095	500	-	(400,117)
Highways and streets	801,307	287	76,030	-	(724,990)
Sanitation	111,336	27,197	•	-	(84,139)
Water distribution and treatment	57,454	73,532		~	16,078
Health	9,617	**		-	(9,617)
Welfare	14,175	-	-	-	(14,175)
Culture and recreation	169,035	15,961		•	(153,074)
Conservation	2,320	-	-	•	(2,320)
Interest on long-term debt	13,170	-	-	•	(13,170)
Capital outlay	8,827	-	-	254,997	246,170
Total governmental activities	\$ 2,246,862	\$ 136,643	\$ 85,537	\$ 254,997	(1,769,685)
General revenues:					
Taxes:					
Property					1,305,207
Other					73,199
Motor vehicle per	mit fees				303,630
Licenses and other	r fees				19,587
Grants and contril	outions not restricte	ed to specific pro	grams		79,500
Contributions to p	ermanent funds				3,650
Unrestricted inves	tment earnings				115,324
Miscellaneous					85,067
Total general	revenues				1,985,164
Change in net positi	on				215,479
Net position, beginn	ing				7,397,162
Net position, ending	3				\$ 7,612,641

EXHIBIT C-3 TOWN OF HANCOCK, NEW HAMPSHIRE

Governmental Funds

Statement of Revenues, Expenditures, and Changes in Fund Balances For the Fiscal Year Ended December 31, 2014

			Capital Project		Other Governmental	Total Governmental
	General	Water	Meetinghouse	Permanent	Funds	Funds
REVENUES						
Taxes	\$ 1,378,119	\$ -	\$ -	\$ -	\$ -	\$ 1,378,119
Licenses and permits	323,217	-	-	-	-	323,217
Intergovernmental	165,037	-	-	-	-	165,037
Charges for services	56,958	73,532	-	-	6,153	136,643
Investment earnings	22,702	33	•	92,589	-	115,324
Miscellaneous	84,839	229	254,997	3,649	-	343,714
Total revenues	2,030,872	73,794	254,997	96,238	6,153	2,462,054
EXPENDITURES			•			
Current:						
General government	632,093	-	-	-	-	632,093
Public safety	322,543	-	-	17,516	3,403	343,462
Highways and streets	582,260	-	-	-	2,571	584,831
Water distribution and treatment	-	151,131	-	-	-	151,131
Sanitation	103,583	-	-	-	-	103,583
Health	9,617	-	-	-	-	9,617
Welfare	14,175	-	-	•	-	14,175
Culture and recreation	143,315	-	-	•	3,666	146,981
Conservation	580	-	-	•	1,740	2,320
Debt service:						
Principal	265,925	11,792	•	•	-	277,717
Interest	12,749	4,570	-	-	-	17,319
Capital outlay	71,947	183,494	822,946			1,078,387
Total expenditures	2,158,787	350,987	822,946	17,516	11,380	3,361,616
Excess (deficiency) of revenues						
over (under) expenditures	(127,915)	(277,193)	(567,949)	78,722	(5,227)	(899,562)
OTHER FINANCING SOURCES (USES)						
Transfers in	14,626	-	-	-	-	14,626
Transfers out	~	-	-	(14,626)	-	(14,626)
Note proceeds	-	-	630,000	-	-	630,000
Total other financing sources (uses)	14,626		630,000	(14,626)	-	630,000
Net change in fund balances	(113,289)	(277,193)	62,051	64,096	(5,227)	(269,562)
Fund balances, beginning,						
as restated (see Note 18)	1,098,501	292,188		1,189,803	32,897	2.613,389
Fund balances, ending	\$ 985,212	\$ 14,995	\$ 62,051	\$ 1,253,899	\$ 27.670	\$ 2,343.827

EXHIBIT D-1 TOWN OF HANCOCK, NEW HAMPSHIRE

Statement of Revenues, Expenditures, and Changes in Fund Balance Budget and Actual (Non-GAAP Budgetary Basis) General Fund

For the Fiscal Year Ended December 31, 2014

				Variance
	Budgete	d Amounts		Positive
	Original	Final	Actual	(Negative)
REVENUES				
Taxes	\$ 1,371,999	\$ 1,371,999	\$ 1,378,406	\$ 6,407
Licenses and permits	286,900	286,900	323,217	36,317
Intergovernmental	163,246	163,246	165,037	1,791
Charges for services	50,050	50,050	56,958	6,908
Investment earnings	620	620	600	(20)
Miscellaneous	42,210	50,843	69,769	18,926
Total revenues	1,915,025	1,923,658	1,993,987	70,329
EXPENDITURES				
Current:				
General government	640,544	640,544	637,632	2,912
Public safety	344,641	344,641	322,543	22,098
Highways and streets	549,210	549,210	568,720	(19,510)
Sanitation	109,144	109,144	107,583	1,561
Health	10,368	10,368	9,617	751
Welfare	12,800	12,800	14,175	(1,375)
Culture and recreation	114,517	123,403	114,707	8,696
Conservation	1,410	1,410	580	830
Debt service:				
Principal	265,432	265,432	265.925	(493)
Interest	12,876	12,876	12,749	127
Capital outlay	83,000	83,000	71,947	11,053
Total expenditures	2,143,942	2,152,828	2,126,178	26,650
Excess (deficiency) of revenues				
over (under) expenditures	(228,917)	(229,170)	(132.191)	96,979
OTHER FINANCING SOURCES (USES)				
Transfers in	6,614	6,867	4.881	(1,986)
Transfers out	(10,000)	(10,000)	(10,000)	
Total other financing sources (uses)	(3,386)	(3,133)	(5,119)	(1,986)
Net change in fund balances	\$ (232,303)	\$ (232.303)	(137.310)	\$ 94.993
Increase in nonspendable fund balance			(17,916)	
Increase in restricted fund balance			(1,167)	
Unassigned fund balance, beginning			680.926	
Unassigned fund balance, ending			\$ 524,533	
omassigned rand varance, ending			324,333	

Long Term Debt Schedule As of December 31, 2015 Town of Hancock

TOTAL	55,350.45	51,901.28	312,383.95		980 76	1 303 05	1 495 00	49 760 78	53,530.51		56 331 21	49 130.85	53 387 20	207.065.20	365,914.46
	ss s	, v, v			v	+ v	·	* 47	S		v	· «	· •/1	· 40	S
2021		43 024.62	43,024.62					8.741.68	8,741.68					51,766.30	51,766.30
		√s	S					5	S					\$	S
2020	,	41.843.07 \$	41,843.07					9,923.23 \$	9,923.23					51,766.30 \$	51,766.30
		√	S					·s	S					S	\$
2019		40,727.08 \$	40,727.08					11,039.22	11,039.22			•	•	51,766.30 \$	51,766.30
		·s	S					s	S			S	S	S	\$
2018	17,586.99	17,586.99	74,803.75			186.98	214.66	12,136.53 \$	12,538.17		•	17,773.97	17,801.65	51,766.30	87,341.92
	·	s s	5			45	S	S	S		s	s	s	\$	\$
2017	15,242.76	17,295.92	71,117.01		٠	435.68	496.86	13,187.97	14,120.51		•	15,678.44	17,792.78	51,766.30	85,237.52
	s	\$ \$	8		s	s	S	\$	s		47	V).	s	S	S
2016	55,350.45 14,998.05	17,018.37 38,369.24	125,736.11		980.76	680.39	774.40	13,397.06 \$	15,832.61		56,331.21	15,678.44	17,792.77	51,766.30	141,568.72
	s s	5 50	S		v	s	s	S	w		\$	٧,	s	S	S
Principal	Prospect Hill Road Project (2.5%) Replacement of Ford F-550 Truck (1.625%)	Transfer Station Addition (1.625%) x Meetinghouse Restoration (2.75%)	TOTAL PRINCIPAL	Interest	Prospect Hill Road Project (2.5%)	Replacement of Ford F-550 Truck (1.625%)	Transfer Station Addition (1.625%)	Meetinghouse Restoration (2.75%)	TOTAL INTEREST	Total Principal & Interest	Prospect Hill Road Project (2.5%)	Replacement of Ford F-550 Truck (1.625%)	Transfer Station Addition (1.625%)	Meetinghouse Restoration (2.75%)	TOTAL PRINCIPAL & INTEREST

Prospect Hill Land Purchase debt fuly paid off in 2014

Prospect Hill Road Project loan fo \$355,000 secured through Lake Sunapee Bank in 2011; 5 year term Transfer Station Addition loan for \$85,000 secured through Lake Sunapee Bank; 5 year term

Replacement Truck loan for \$75,000 secured through Lake Sunapee Bank; 5 year term

Meetinghouse loan secured through Lake Sunapee Bank in 2014, final loan amount \$640,000, 15 year term. Because of 2 additional payments of principal during 2015 (\$70,113.33), the payoff period has been reduced to 13 years. A final payment of \$1,559.08 is due in Jan 2028.

Hancock Water System Upgrade Project (Payments to be made by the Water De

	74 446 98	23,725.26	98,172.24
	v	1/1	5
	13.270.21	3,091.83	16,362.04
	€/S	· v	S
	12.912.67	3,449.37	16,362.04
	v	· •	5
	12,564.77	3,797.27	16,362.04
	45	S	s
	12,226.23	4,135.81	16,362.04 \$
2115	475	s	s
חופו הכחתונווו	11,896.82	4,465.22 \$	16,362.04
	S	S	S
200000000000000000000000000000000000000	11,576.28	4,785.76 \$	16,362.04
	₩.	S	s
	rincipal	nterest	otal Principle & Interest (1)

(1) \$200,000 Approved, Final Loan \$188,166.22 @ 2.75% Interest

Respectfully Submitted:

Cleare A D Mc Diane Loomis, Treasurer

Town of Hancock
Report of the Treasurer
Statement of Town Funds (Page 1 of 2)
As of December 33, 2015
unwwomp

<u>-</u> .	\$ 140.55 Ending Balance as of 12/31/2014 \$ 2,144.38 Deposits \$ 2,284.93 Ending Balance as of 12/31/2015	History Fund Ending Balance as of 12/31/2014 \$ 628.64 Ending Balance as of 12/31/2014 \$ (1,361.00) Expenses \$ 222.64 Ending Balance as of 12/31/2015
12/31/2015 1,934,383.33 90,419.24 6,288.57 203,101.77 33,592.67 14.3 31,819.33 2,299,606.34	Highway Department Ending Balance as of 12/31/2014 Deposits Expenses Ending Balance as of 12/31/2015	Baseball Fund Ending Balance as of 12/31/2014 Deposits Expenses Ending Balance as of 12/31/2015
\$ 2,378,837.77 \$ 6,445,298.70 \$ (6,525,243.90) \$ 2,729,604.78 \$ 2,114,808.71 \$ 2,114,808.71 \$ 2,114,808.71 \$ 3,971.58 \$ 3,971.58 \$ 26,63.08 \$ 28,787.18 \$ 5 28,787.77 \$ 5 28,787.77 \$ 5 28,787.77	\$ 2,365.87 \$ 2,896.80 \$ (1,399.03) \$ 3,863.64	\$ 3,080.69
General Fund Total Balance as of 12/31/2014 Interest Earned Income from all sources Select Board orders paid Balance as of 12/31/2015 Location of Funds: People's United Bank Main Account People's United Bank Water Project Account (1) Lake Sunapee Bank Water Project Account (2) NH Public Deposit Invest Pool (General) People's United Bank Water Account NH Public Deposit Invest Pool (Water) Special Revenue Accounts (Fund Detail Below)	Special Revenue Funds by Account: Police Equipment Fund Ending Balance as of 12/31/2014 Deposits Expenses Ending Balance as of 12/31/2015	Recreation Fund Ending Balance as of 12/31/2014 Deposits Expenses Ending Balance as of 12/31/2015

\$ 5,499.09 \$ 38.00 \$ (242.00) \$ 5,295.09 \$ 3,317.78

Respectfully Submitted:

\$ 13,754.56 \$ \$ \$ 13,754.56

> Deposits Expenses Ending Balance as of 12/31/2015

LUCT (Land Use Change Tax) Ending Balance as of 12/31/2014 Lane forme

Statement of Escrow Funds Held by the Town (Page 2 of 2) As of December 31, 2015 Report of the Treasurer Town of Hancock UNAUDITED

Escrow Funds Held by the Town During the Year 2015:

s (People's United Ba	1-2014 \$ 50	S	S	S pa	1-2015
NE Forestry Consultants (People's United Bank	Balance as of 01-01-2014	Interest Earned	Funds Added	Funds Returned	Balance as of 12-31-2015
					\$ 9,672.27
	9,667.43	4.84		٠	
Sarrik)	S	\$	S	S	
John C. Hill (People's United Bank)	Balance as of 01-01-2014	Interest Earned	Funds Added	Funds Returned	Balance as of 12-31-2015

					500.96
Bank)	500.81	0.15	•	٠	
United	s	s	s	S	
NE Forestry Consultants (People's United Bank)	Balance as of 01-01-2014	Interest Earned	Funds Added	Funds Returned	Balance as of 12-31-2015

Respectfully Submitted: Diane Loomis, Treasurer Ricane

	Budget	Actual		Budget	Actual
General Government Executive	•		Legal Expense		
Selectmen Salaries	7,200	7,200	Planning Board	500	0
Town Administrator Salary	48,610	49,629	Zoning Board of Adjustments	100	0
Executive Secretary Wages	37,992	39,029	Selectboard - Other	9,000	109,763
Bookkeeper Wages	14,571	11,957	Selectional de Other	9,600	109,763
Meetings & Seminars	1,000	861	Personnel Administration	3,000	103,703
Audit	15,000	19,000	Health Insurance	162,071	144,729
Appraiser - Property	17,000	18,061	Flu Shots Fire Dept	425	425
Appraiser - Utility	9,000	10,508	Life Insurance	1,411	1,218
Registry Filings .	60	0	Short Term Disabilty	1,000	0
Telecommunications	2,600	2,947	Long Term Disabity	2,743	2,499
Tax Maps	1,200	1,200	Town Share FICA	37,048	37,192
Payroll Processing	3,000	2,447	Town Share Med Fica	11,100	11,164
Advertisements	800	858	Town Share Police NHRS	43,189	48,163
Printing	1,200	1,198	Town Share ICMA 457 Plan	7,812	5,073
Dues	2,000	1,836	NH Unemployment Compenstation	2,149	2,149
Town Clerk Expenses	3,400	4,637	Workers Compensation Insurance	18,879	18,879
Tax Collector Expenses	5,825	4,997	Medical Evaluations	800	0
Treasurer Expense	900	637	Drug & Alchohol Testing	710	762
Office Supplies	3,500	3,700	Pre-Employment Reports	325	200
01-4130-625-01 POBox Rent	84	88		289,662	272,453
01-4130-625 Postage - Other	400	601	Planning, Zoning and Historic District	200,002	
Postage	484	689	ZBA Advertisments	400	1,384
Miscellaneous	400	375	ZBA Postage	100	441
Equipment	4,000	1.514	ZBA Misc.	100	0
Equipment Repair	250	0		600	1,825
Software & IT Support	6,900	6,590	PB Registry Recording	100	196
	187,376	190,618	PB Advertisments	350	318
Election, Registration, Vital Statistics		·	PB Postage	150	157
Town Clerk Wages	15,145	15,084	PB Misc. Exp.	350	374
Deputy Clerk Wages	7,042	6,133		950	1,045
Advertisements	270	226	Historic District	260	79
Ballots	175	0			
Miscellaneous	0	10			
Equipment	0	245			
	22,632	21,697			
Financial Administration					
Deputy Tax Collector Wages	1,500	1,500			
Treasurer Stipend	2,000	2,000			
Deputy Treasurer Stipend	500	375			
Tax Collect. Salary	11,050	7,803			
	15,050	11,678			

	Budget	Actual		Budget	Actual
Government Buildings			Public Safety		
GB Wages	28,251	24,097	Police		
Clock Wages	700	700	Chief Salary	68,713	71,685
Mileage	0	0	Full Time Wages	88,499	92,412
Security System	3,470	2,737	Part Time Wages	21,640	23,637
Heating	15,750	10,458	Overtime Wages	6,000	5,381
Electric Utility	6,500	5,872	Special Detail Wages	500	0
Water Utility	890	727	Training	2,000	1,859
Propane	0	0	Telecommunication	2,800	2,470
General Repairs	1,065	619	Vehicle Maintenance and Repairs	3,000	2,810
Meetinghouse Maintenance and Repair	750	1,088	Vehicle Tires	1,500	1,476
Town Office Maintenance and Repair	2,915	2,588	Radio and Radar Maintenance	480	320
Police Station Maintenance and Repair	1,200	1,310	Law Publications	200	0
Post Office Maintenance and Repair	300	319	Public Relations	1,200	926
Horse Sheds Maintenance and Repair	2,550	600	Office Supplies	2,000	1,505
Bandstand Maintenance and Repair	0	0	Annual Contracts	2,400	2,715
TB Fire Station Maintenance and Repair	2,345	840	Vehicle Fuel - Gasoline	9,100	6,026
Moose Brook Park Maintenance and Repa	4,650	4,278	Uniforms	2,000	1,835
Custodial Supplies	1,010	1,394	Miscellaneous	1,000	575
Lime, Fertilizer	1,911	0	Equipment	4,000	3,564
Cleaning Service	7,476	7,178	Client Software	500	235
Trash Pickup, Disposal	1,330	1,157	Dispatch Service	17,505	16,670
Miscellaneous	0	552	Animal Control	300	156
	83,063	66,512	Special Details	14,189	14,189
Cemeteries				180,813	250,446
Sexton Wages	1,500	1,500	Police Special Equipment Repair Replace	2,209	594
Mowing and Maintenance Wages	6,528	4,756	Ambulance	24,413	24,413
Hillsborugh County Work Crew	1,000	1,000	Fire		
Utilities	53	0	Wages and Salaries	37,135	40,471
Backhoe	562	0	Mileage	275	278
Landscaping	0	2,109	Telecommunications	1,344	1,559
Repairs and Maintenance	2,930	0	Water	910	760
Loam and Seed	350	0	Equipment Maintenance	6,770	5,875
	12,923	9,366	Vehicle Fuel	1,600	1,397
Insurance			First Aid	1,000	899
Property and Liability	29,129	29,129	Miscellaneous	500	112
Insurance Deductible	1,000	553	Training	6,200	4,170
	30,129	29,682	Prevention	150	0
SW Regional Planning Association	1,814	1,814	Equipment	1,000	648
Public Safety	,,,,,	.,	Mutual Aid	23,373	22,398
Building Inspection			Hydrants Water Utilility	11,550	10,150
Building Inspector Wages	4,700	4,531		91,807	88,717
Supplies and MiscellaneousMisc.	750	487	Emergency Management	150	00,717
Cappiles and Missellaneousiviise.	5,450	5,018	Emorgency management	130	J

	Budget	Actual		Budget	Actual
lighways and Streets			Sanitation		
Administration			Solid Waste Disposal		
DPW Director Salary	73,070	74,747	Wages	37,192	35,349
Administrative Assistant Wages	7,526	5,586	Telephone	432	428
Telecommunications	2,343	1,882	Hauling	33,250	33,420
Electric Utility	480	428	Tire Removal	350	635
Office Supplies and Equipment	1,190	543	Recycling Expense	5,861	10,612
	84,609	83,185	Baler	5,535	9,246
Highways and Streets			Electronics Disp	2,400	3,491
Wages	150,733	144,804	Electric Utility	550	1,090
Overtime Wages	24,590	20,493	Water Utility	112	112
Radio, Pagers, Phones	998	1,368	Waste Oil	1,650	105
Tree Cutting	2,400	1,340	General Expenses	4,515	4,281
Beaver Control	320	0	Equipment Maintenance	3,450	1,808
Maintenance and Repairs	47,720	53,720	Hazardous Waste	2,050	1,800
Tires	6,190	2,693	Demolition	6,700	5,854
Lube and Grease	2,735	2,230	Forklift Fuel	360	417
Hired Mower	5,885	6,190	Miscellaneous	300	16
Street Sweeping	1,490	1,585	Dump Well Monitor	2,280	2,284
Catch Basin	855	12,010		106,987	110,946
Summer General Expense	2,775	2,467	Other Sanitation		
Winter General Expense	5,293	3,657	Bioremediation Recreation Area	1,702	2,823
Meetings and Seminars	550	1,005	Health		
Signs and Posts	2,174	373	Home Healthcare	1,800	1,800
Shop Supplies	2,850	1,972	Monadnock Family Services	2,068	2,068
Gasoline	1,400	1,801	Meals on Wheels	750	675
Diesel	31,500	26,353	Grapevine	5,000	5,000
Building Maintenance	1,230	1,842	Health Miscellaneous	50	35
Uniforms	5,054	4,040		9,668	9,578
Gravel	32,637	40,527	Welfare		
Salt	18,100	13,029	Welfare Agent Wages	900	900
Patch	5,875	2,299	Miscellaneous	50	30
Tar	35,714	34,214	General Assistance	13,000	12,767
Culverts	4,828	12,978		13,950	13,697
Sand	11,240	11,434	Conservation and Development		
Magnesium Chloride	16,310	17,589	Lake Host Program	500	500
Miscellaneous	1,500	623	Dues	250	242
Safety Equipment	1,075	1,263	Education Workshop	100	0
	424,021	423,897	Supplies	100	0
Highway Special Equipment Fund	2,209	0	NHDES Water Testng	400	360
Bridges	430	600	Miscellaneous Expense	100	0
Street lighting	2,500	2,134		1,450	1,102
Other - Block Grant	79,330	69,255			

	Budget	Actual		Budget	Actual
Culture and Recreation	_		Debt Service		
Parks and Recreation			Long Term Bonds and Notes - Principal		
Beach Wages	8,200	9,024	Note #533 Prospect Hill Rd	71,000	71,000
Tennis Wages	600	750	Note #609 Truck	14,757	14,691
Summer Program Wages	4,300	4,010	Note #856 Transfer Station	17,018	8,405
Telephone	130	119	Note #147 Meetinghouse	111,990	111,990
Water Testing	120	120		214,765	206,086
Water Utility	120	0	Long Term Bonds and Notes - Interest		
Port-o-lets	1,050	1,410	01-4721-980-02 Note #533 PHR	3,110	2,728
Beach Grooming	500	0	01-4721-980-03 Note #609 Truck	921	987
Beach Supplies	400	0	01-4721-980-04 Note #856 TS	774	491
Moose Brook	500	500	01-4721-980-05 Note Meetinghouse	9,890	9,890
Summer Supplies	200	181		14,695	14,097
Beach Equipment	250	96	Capitol Outlay		
Dumpster	200	225	Machinery, Vehicles, and Equipment		
Training and Certification	250	163	2015 WA #4 DPW Vehicle Lease	29,000	26,699
Newsletter	7,100	6,811	Buildings		
Baseball	629	1,361	2015 WA #3 Meethouse Windows	90,407	24,055
Special Equipment Repair Replace	3,081	585	2015 WA #6 DPW Salt Shed	18,000	15,176
Miscellaneous	350	561		108,407	39,231
	27,980	25,915	Improvements Other Than Buildings		
Common			2015 WA #7 Main St Water Drainage	5,000	2,869
Electricity	369	390	2015 WA #5 Fire Station Parking Lot	23,900	9,195
Fountain Maintenance	338	38		28,900	12,064
Landscaping	1,010	756	Operating Transfers Out		
Fertilizer and Seed	985	1,538	Water Commission	71,689	81,679
Tree Work	500	0	Capital Rerserve		
Bandstand	300	0	Meetinghouse Capital Reserve	5,000	5,000
Flag Pole Maintenance	620	632	Bridge Capital Reserve	10,000	10,000
	4,122	3,354		15,000	15,000
Hancock Engergy Advisory Team	250	0	2014 Capital Outlay Encumber to 2015		
Library			Buildings		
Library Director	46,676	47,470	Meetinghouse Restoration Project		4,702
Wages	27,386	24,462	Meetinghouse Curtains		750
Buildings and Grounds Appropriation	7,000	7,000	Meeting House Chairs		5,601
	81,062	78,932		-	11,053
Patriotic Purposes		,	Improvements Other Than Buildings		,
Memorial Day	1,200	1,312	Repair Boat Landing		15,768
Old Home Day	5,000	4,634			,
4th of July Fireworks	2,500	2,500			
	8,700	8,446			
Culture - Other	5,100	0,			
History Archives Special Revenue	3,318	0			
Thought to the opening the vertice	0,010	•			

	Estimated	Actual		Estimated	Actual
Taxes (excluding property)			Charges for Service Continued		
LUCT (land use change tax)	6,916	5,527	Dump Metal Revenue	3,000	3,618
Gravel Tax Yield	31	32	Dump Demo Debris	5,000	5,985
Timber Tax Yield	11,500	13,880	Dump Freon Disposal	400	690
Payment In Lieu of Taxes	32,500	32,627	Other Miscellaneous	2,088	0
Interest on Property Taxes	10,000	10,998		50,438	68,938
Interest on Liens	11,500	13,795	Miscellaneous Revenues		
Excavation Tax	50	0.00	Sale of Property	22,000	22,000
Penalties on Liens	950	1,031	Sale of Cemetery Lot	1,000	0
Penalties on Property Tax	1,100	1,147	Checking Interest	500	563
Penalties on Timber Tax	0	0	Savings Interest	50	5
	74,547	79,037	PDIP Interest	70	150
Licenses, Permits and Fees			Rental Income		
Cable Franchise Fee	11,000	12,912	Post Office	28,248	25,894
Motor Vehicle Tax	300,000	311,571	Meetinghouse	800	365
Building Permits	6,050	11,541	Horse Sheds	200	0
Dog Licenses	1,800	1,755	Town Office Facilities	500	900
Town Clerk Fees	500	452	Moose Brook	1,000	1,020
From Federal Government - FEMA	O	8,589	Reimbursable Expense HFCC	528	1,024
	319,350	346,820	Miscellaneous Refunds	2,430	2,429
State Sources			Health Trust Member Return	15,778	15,778
NH Meals & Rooms Distribution	79,106	79,106	Primex Premium Holiday	11,265	11,265
Highway Block Grant	84,800	85,532	HIA Meetinghouse Grant	57,306	68,113
Flood Control Reimbursement	6,387	6,387	HIA Meetinghouse Grant Curtain	747	747
LCHIP Grant Meetinghouse Windows	69,267	34,634	HIA Grant Meetinghouse Windows	13,619	13,619
	239,560	205,660	NE Resource Recovery Grant - Baler	1,750	1,750
Charges for Services		,	NH the Beautiful - Baler	1,418	1,418
Sale of Solar Credit	400	920		159,209	167,040
Copier Use Fee	150	212	Interfund Transers In	100,200	107,040
Planning Board Application Fees	950	1,112	From Special Revenue Funds	11,603	2,540
Historic District Application Fees	200	137	From Enterprise Fund Water	86,009	85,773
Zoning Board Application Fees	1,830	2,542	From Trust and Fiduciary Funds	8,307	
Police Department Pistol Permits	0	200	Trom Trust and Fiduciary Funds	105,919	12,158
Police Department Special Detail Fees	9,300	25,913	Other Financing Sources	105,515	100,471
				40.000	40.000
Highaway Miscellaneous Revenue	0	20	Meetinghouse Loan Proceeds	10,000	10,000
Recreation Summer Program	3,400	3,495	2015 Warrant Article From Fund Balanc		72,207
Recreation Swimming Program	590	590	2015 Est Legal From Fund Balance	0	30,000
Recreation Tennis Program	200	200		88,400	112,207
Hancock Happenings Advertising	6,000	5,792			
Old Home Day Revenue	1,320	1,354			
Sale of Computer Lists	350	375			
Burials	4,800	5,125			
Miscellaneous Revenue	110	194			
Sale of Recyclables	10,000	9,989			
Dump Tire Revenue	350	475			

SCHEDULE OF TOWN PROPERTY

December 31, 2015

Town hall, office lands and buildings U9-11, U9-18, U4-19	2,666,100
Furniture and equipment	100,000
Library, lands and buildings U4-6, 8, 8A	625,700
Contents	400,000
Highway Department, lands and buildings U6-10	149,300
Equipment	421,425
Supplies and materials	30,000
Fire Department, lands and buildings U4-73; U5-2	319,800
Equipment	210,000
Recycling/Transfer, land, buildings, equipment	92,300
Water Supply facilities R3-19, 20, 21	244,900
Land around school	202,400
Camp Guild	119,900
Parks and commons	1,831,900
R1-8, 12A, 17, 39A; R4-9A; R8-10, 19, 79B; R9-16, 28,50, R9-70; R11-34A, 68; U2-2; U5-1; U6-2A; U7-4A; U13-3; U9-4,12,1	3,17

SUMMARY INVENTORY OF VALUATION

This is to certify that the information contained in this report was taken from official records and is correct to the best of our knowledge and belief. RSA 21-J:34. Dated September 1st, 2015.

Erik Spitzbarth
John Jordan
Thomas Shevenell
Select Board of Hancock

	Acres	Valuation
Value of land under Current Use	14,216.96	967,522
Value of residential land	2,997.51	83,262,900
Value of commercial land	29.31	1,017,700
Total of taxable land	17,243.78	85,248,122
Tax exempt and non-taxable land (4,48	37,200) 1,329.28	
Manufactured Housing		421,000
Value of residential buildings		148,080,400
Value of commercial buildings		4,650,800
Total of taxable buildings		153,153,100
Total tax exempt and non-taxable build	ings (8,348,100)	
Public Utilities - Electric		8,053,500
TOTAL VALUATION BEFORE EXE	MPTIONS	246,454,722
NET VALUATION ON WHICH TAX COUNTY & LOCAL EDUCATION T.		246,249,722
		, ,
NET VALUATION WITHOUT UTILI	TIES ON WHICH STATE	
EDUCATION TAX IS COMPUTED		238,196,222
Number of Elderly Exemptions granted	for 2015 5	175,000
Number of Blind Exemptions granted for		30,000

CURRENT USE REPORT

CATEGORY	TOTAL ACRES	TOTAL ASSESSMENT
Farm Land	673.8	258,237
Forest Land	12,846.15	697,183
Unproductive Land	109.8	1,971
Wet Land	587.21	10,131
Total acreage taxed under Current Use	14,216.96	967,522

DEPARTMENT OF REVENUE ADMINISTRATION 2015 TAX RATE CALCULATION

Town/City: Hancock			
Gross Appropriations	2,276,771		
Less: Revenues	959,022		
Less: Shared Revenues	-0-		
Add: Overlay	19,929		
War Service Credits	31,900		
Net Town Appropriation	1,291,178		
Special Adjustment	-0-		
Approved Town Tax Effort	1,291,178		TOWN RATE
			5.24
School Portion			
Net Local School Budget	-0-		
Regional School Apportionment	4,068,150		
Less: Adequate Education Grant	(233,231)		
State Education Taxes	(592,558)		LOCAL SCHOOL
Approved School(s) Tax Effort	3,242,361		RATE
			13.17
State Education Taxes			Cities & repairs
Equalized Valuation (no utilities) x			STATE SCHOOL RATE
246,249,722 Divide by Local Assessed Valuatio	592,558		2.49
238,196,222	ii (iio utilities)		2.49
Excess State Education Taxes to be	Remitted to State		-0-
Excess State Education Taxes to be	Remitted to State		
County Portion			
Due to County	318,132		
Less: Shared Revenues	-0-	(COUNTY RATE
Approved County Tax Effort	318,132		1.29
7	,		
T	OTAL RATE		22.19
Total Property Taxes Assessed	5,444,229		
Less: War Service Credits	(31,900)		
Total Property Tax Commitment	5,412,329		
D. C.CD.			
Proof of Rate	.•	T D (
Net Assessed Valuat		Tax Rate	Assessment
State Education Tax (no utilities)	238,196,222	2.49	593,108.59
All Other Taxes	246,249,722	19.90	4,851,119.52
			5,444,228.11

REPORT OF THE TOWN TAX COLLECTOR

2015 was my first year serving as your Tax Collector. It was a pleasure to meet many of you, and I look forward to seeing you again and meeting more of you in 2016!

In November of 2015 the Town of Hancock began offering our residents the option to pay their property taxes online at www.nhtaxkiosk.com or via the link available on our town website www.hancocknh.org. You may also subscribe to e-billing via the website, emailing or calling me.

My office hours are Mondays from 3:30 PM to 6:30 PM, or by appointment. I schedule additional office hours during the two tax billing months, which will be posted on the town website and on the issued bill.

Please free to call or e-mail me at any time with questions or concerns relative to the payment and collection of property, timber yield, current use change, and excavation taxes. General information related to property taxes is posted on the town website for your convenience.

The 2015 property tax rate set by the Department of Revenue was apportioned as follows:

Town \$ 5.24 Local School \$13.17 State School \$ 2.49 County \$ 1.29

Total Tax Rate \$22.19 per \$1000.00 of assessed property value

Our town sends out bills semi-annually; the first bill is typically due July 1 and the second bill is due December 1 to cover the tax fiscal year of April 1 – March 31. The first property tax bill is an estimated bill based on the previous year's tax rate. The second bill generated is based on the new tax rate set by the Department of Revenue in the fall. This new rate is applied to the current assessed value of your property as of April 1st.

Respectfully submitted, Ann Charbonneau

DEBITS

TOTAL CREDITS

UNCOLLECTED TAXES AT THE BEGINNING OF THE YEAR		
Property Taxes Timber Yield Taxes	\$ - \$ - \$ (3.444.0	LEVY for 201 4 \$203,515.71 \$ -
Property Tax Credit Balance	\$ (3,444.0	· ·
TAXES COMMITTED THIS FISCAL YEAR Property Taxes Land Use Change Taxes	\$ 5,416,882.0 \$ 6,907.7	
Timber Yield Taxes Excavation Tax	\$ 15,219.4 \$ 31.8	3 \$ 66.00
OVERPAYMENT REFUNDS Credits Refunded	\$ -	\$ -
Interest-Late Tax	\$ 2,457.1	
TOTAL DEBITS	\$5,438,054.1	6 \$213,285.52
CREDITS		
REMITTED TO TREASURER		
Property Taxes Land Use Change Taxes	\$ 5,250,792.8 \$ 5,511.0	
Timber Yield Taxes	\$ 13,735.2	6 \$ 66.00
Interest & Penalties Excavation Tax	\$ 2,457.1 \$ 31.8 \$ - \$ -	
Converted to Liens (Principal only)	\$ -	\$ 68,578.84
Prior Year Overpayments Assigned	\$ -	\$ -
ABATEMENTS MADE		
Property Taxes	\$ 4,548.0	0 \$ 633.85
CURRENT LEVY DEEDED	\$ -	\$ -
UNCOLLECTED TAXESEND OF YEAR	¢ 464.000.0	o •
Property Taxes Timber Yield Taxes	\$ 164,823.2 \$ 78.8	
Property Tax Credit Balance	\$ (6,725.0	

\$ 5,438,054.16 \$ 213,285.52

SUMMARY OF TAX LIEN ACCOUNTS						
	LI	EVY for 2014	LE	VY for 2013	LE	VY for 2012
UNREDEEMED & EXECUTED LIENS (DEBITS)						
Unredeemed Liens Beginning of FY	\$		\$	32,242.27	\$	21,632.73
Liens Executed During Fiscal Year	\$	73,819.08	\$	-	\$	-
Interest & Costs Collected	\$	1,635.44	\$	4,566.07	\$	8,624.44
TOTAL LIEN DEBITS	\$	75,454.52	\$	36,808.34		\$30,257.17
REMITTED TO TREASURER (CREDITS)						
Redemptions	\$	24,014.25	\$	19,439.59	\$	19,612.57
Interest & Costs Collected	\$	1,635.44	\$	4,566.07	\$	8,624.44
Abatement of Unredeemed Liens	\$	-	\$	-	\$	-
Liens Deeded to Municipality	\$	-	\$	-	\$	-
Unredeemed Liens End of FY	\$	49,804.83	\$	12,802.68	\$	2,020.16
TOTAL LIENS CREDITS	\$	75.454.52	\$	36.808.34	\$	30.257.17

Respectfully submitted 1/26/2016 by: Ann M. Charbonneau, Tax Collector

REPORT OF THE HANCOCK	1		:	
WATER RENT COLLECTOR				
01/01/2015 - 12/31/2015				
		2015		2014
Uncollected Water Rent Fees Beginning of Year	\$	235.80	\$	1,180.44
Over Payments	\$	211.41		
Water Rent Committed This Year				
Water Rent	\$	85,989.00	\$	73,521.32
Total Debits	\$	86,436.21	\$	74,701.76
Remitted to the Treasurer	\$	84,635.21	\$	74,465.96
<u>Abatements</u>	\$	231.00		
Uncollected Taxes End of Year	\$	1,570.00		
Water Rent			\$	235.80
Total Credits	\$	86,436.21	\$	74,701.76
Linda Coughlan Water Rent Collector				
Unaudited				

REPORT OF THE TRUSTEES OF TRUST FUNDS

In 2015 the trust funds for the town maintained their value along with the average stock market trends. For the year, the combined performance for the Common Funds and the Expendable Funds was just under 1% reflecting a difficult year for investments. By statute the Capital Reserve Funds must be invested in short term cash resulting in a minmal return.

The conservative investment asset allocation of approximately 40% equities and 60% bonds and cash should insure that two long standing goals will be met over time; the portfolio value will fluctuate less than the overall stock market and the portfolio will provide stable long-term income for the beneficiaries of the trust funds.

The request for distribution from the funds have been fairly consistent this year as in the past several years. The elementary school, library, cemeteries and fire department are the main beneficiaries of the trust funds each year. The Hancock Elementary School requested funds for the annual New Hampshire Dance Institute program that benefits students in all grades. The school trust funds supported the year end school trip and transportation costs to the Montshire Museum. The Library requested their monthly withdrawal from the trust funds to help offset operating expenses while the cemetery trust funds once again supported the annual maintenance cost of the cemeteries. The Thomas and Eleanor Manning Scholarship granted \$700 to a student pursuing a post-secondary educational career as defined by the bequest.

The Fire Department used money from the Helen Brown Funds to purchase four sets of turnout gear (helmet,coat, pants, boots) as part of the ongoing process to keep the firefighters in safe, updated turnout gear. The largest purchase by the fund in many years was for a new ZOLL 12-lead heart moniter. This unit is the same as those used by the Peterborough Fire Department ambulance and is capable of wireless data transmission directly to the ambulance or the hospital. By using the Helen Brown Funds to purchase replacement safety gear as well as other needed equipment these recurring costs do not affect the town tax rate.

The Fireworks Capital Reserve Fund was used to complement funding of the annual fireworks display at Norway Pond. The Concert Capital Reserve Fund also helped to fund a small portion of the summer bandstand concert series.

Hancock residents have been generous in the past by making bequests to the town for the benefit of the town and its residents. Without the support of the trust funds either taxes would be higher or certain needs would go unanswered.

The trustees would like to thank the Selectboard, the Town Office staff as well as the other boards, commissioners and town departments for the cooperative way that all decisions regarding these funds are reached every year.

Leonard H. Dowse, Jr. Chair David S. Huntington, Jr. Paul W. Faber Trustees of Trust Funds

					0	PRINCIPAL				INCOME			2016	2016 YTD TOTALS	I
TE OF		BIIDDOCE OF	MON	34/30/3044	AND	GAINS OR	4404144144			200000	4	BALANCE			
CREATION	TRUST FUND	TRUST FUND	9	BOOK VALUE	FIMDS	OF SECTIONIES BOOK VALUE	BOOK VALUE	POOK VALUE	70	FADMED	INCOME	+	The Coast	CARAGO	Capteral
					П				0.00%		THOOM:	BOOK ANTOE	THOOME .	EAFERD	GAINS
1986	CEMETERY FUNDS	CARE OF LOTS	COM TRIEST	72 030 OR	8	22.32	72 006 20		272044064		000	\perp			
		IAL		72,930.96	0.00	33.32	72,964.30	9,395.80	6.739440%	332.60	00.0	9,728.40	2,258.82	6,263.00	1,072.54
1952	TENNEY FIND	IRPARY	TOIN TRIET	38.008	000	0.00	90000	20.77	o o spector	2.62	40.0				
1984	JOHNSON HERBERT		COM TRUST	306.67	80	870	306.94	26.47	0.0342578	787	000		19 50	22.20	9.26
296	BABBIT GEORGE KING		COM TRIET	230 OF	900	0 0	380 63	30 00	0.0050000	101	000	1801	12.29	13.99	5.83
982	JOHNSON MARY MILLER		COM TRUST	6 286 73	8 6	2 88	A 200 R1	16 82	0.40563394	28.72	000		25 85	28 43	1227
1952	EMERSON, RICHARD & HANNAH		COM TRUST	3.461.16	000	1.56	3.462.74	78.54	0.272382%	15.78	000		407 20	10000	82.00
974	LYON, ALBERT M		COM TRUST	1,582.05	000	0 72	1.582 77	35.89	0 124502%	721	000		49.00	54.78	24.27
1938	GIPSON, EMMA WHITTIMORE		COM TRUST	216,966 73	000	99 13	217,065 86	4,923.15	17 074604%	969 47	000	8	6.719.91	7.650 12	3 190 77
1946	WARE, EBENEZAR & MARTHA		COM TRUST	41,144.91	0.00	18.80	41,163.71	933 61	3.237976%	187.64		L	127434	1.450.75	805 09
1969	HANCOCK TOWN FUND	LIBRARY	COM TRUST	3,090 84	00 0	1.41	3,092 25	7011	0 243239%	14 10			95.73	108 98	45.45
828	STEARNS, M LOUISE		COM TRUST	229 90	000	0.11	230 01	521	0.018093%	1.05			7 12	8 11	3 38
952	DAVIS, HEBER J		COM TRUST	2,786 27	000	1.27	2,787 54	63 23	0 219271%	12.71	000		86 30	98 24	40 98
1969	THACHER, GRACE HALL		COM TRUST	16,091 82	000	7.35	16,099 17	365 13	1 266376%	73 39			488 40	567 39	236 65
889	WHITCOMB LEGACY		COM TRUST	41,909.17	000	19.15	41,928 32		3 298121%	191 13	000	1,142.08	1,298.01	1,477 69	616 33
1881	MARL G UPTON		COM INUST	21,330 72	0000	975	21,340 47	484 01	1 678661%	97.28			99 099	752 11	313.70
1052	THACKED TOTHER	LIBRARY	COM TRUST	1,607 82	0000	073	1,608 55		0.126530%	7 33			49 80	99 99	23 64
1993	MEMORIAL FUND		COM TRUST	2 460 02	8 6	1 42	2 481 14	50 / 50	0 10350697	13	800	1874	76 40	30.51	23 15
1993	ROMNEY WESTON		COM TRUST	9 579 08	000	A 38	9 583 46	217.35	0.753844%	43.89	900		206.68	L	440 87
67	TUDOR, JOHN	OKS	COM TRUST	5,586 24	000	2.55	5,588 79	126 76	0 439619%	25.48	000	152 24	173 02	196 97	82 15
1976	EUSTIS		COM TRUST	1,730 05	00 0	620	1,730 84	39 27	0 136149%	7.89	00 0		53.58		25.4
621	HARDLEY LEGACY		COM TRUST	1,574.21	000	072	1,574.93		0 123885%	7 18	00 0		48 76	55 51	23.15
1914	BROOKS, ROSAMOND	Т	COM TRUST	157 40	000	200	157 47	3.57	0.012387%	0.72	000		4.87		2 31
1968	RUSS, A BAYNRO	Т	COM TRUST	258 69	0000	0 12	258.81	5.87	0 020358%	1.18	000		801	9 12	3.80
1977	TOUMANOFF, ALEXANDRA	LIBRARY BOOKS	COM TRUST	10,119 80	000	4 62	10,124 42	229 63	0 796396%	46 15	0.00		313 43	356 82	148 82
1000	WATEROUNT, HANKE D		COM IRUSI	01/8/	000	98.0	787.46	17.85	0.061942%	3 28	0000		24 38	27 75	11.58
88	MCNNLET, BOB	WALL ST JOURNAL	COM INUST	4,67103	000	2 23	4,873.26	11049	0 383335%	22.21	000	1	150 87	171.75	71.63
		70000		40.000	8.0	101.61	381,436.33	20,000,0	21.24/ Jan. 16	1,610.78	00.0	10,620.32	12,00/.06	14,000.01	5,839.24
1889	WHITCOMB LEGACY	CARE OF COMM	COM	7,081 91	000	3.24	7,085 15	3,263 70	0 557325%	32 30	000	3,296 00	219.34	000	104 15
983	HILLS, SALINA	SUNDAY SCHOOL LIB	COM	313.46	00.00	0 14	313 60		0.024668%	143	00'0		971	000	461
1896	GORDON, ASA	9	COM TRUST	156 75	00:00	200	156 82	160 17	0.012336%	071	00.00	160 88	4 85	00.0	23
951	THACHER, DELLA		COM TRUST	14,841.87	00:00	678	14,848 65	25,668 78	1 168009%	69 29	00.00	25	459.68	00.00	218 27
	HENSLEY FUND	П	COM TRUST	313 46	000	0.14	313 60	320 34	0 024668%	143	00.00		971	000	4.61
7/5	HUBBARD LEGACY	HOWN FOOK	COM IRUSI	1,567 61	000	0 72	1,568 33	1,601 67	0 123366%	7.15	000		48.55	00.00	23.05
2000	HELEN W BROWN		COM TRUSI	777.624.17	0000	126 84	277,748 01	54,509 30	21 847919%	1,286 08	0.00	1	8,598.50	18,297 94	4.082 77
3	Merch W Shown	TOTAL	ISON HOS	11 120,112	000	120 021	277,748.01	24,509.30	2184/91978	1,266 08	000		8,598.50	18,297,94	4,082 77
					8	11:407	11701'010	140,303.00	40.000000	6,046.07	8.5		17,000	06,080.06	6,526.0
1973	MANNING, THOMAS & ELEANOR	SCHOLARSHIPS	COM TRUST	18,291.67	000	98 9	18,300.23	1,318.54	1 439513%	83.42	00.00	1,40196	586.54	000	269 01
		SUBTOTAL		18,291.87	0.00	8.36	18,300.23	1,318.54	1.439513%	63.42	00.00		866.54	0.00	269.0
934	FOSTER, ELWIN C	SCHOOLS	COM TRUST	80,695 16	0000	36 83	80,731,99	16.050 44	6 350454%	368 01	0.00	16.418.74	2.489.29	181382	1 188 72
1937	HAYWARD, KATTIE M		COM TRUST	57,034 56	000	26.06	57,060.62	11,344.52	4 488442%	260 10	000	L	1,766 48		77 8638 77
	FOSTER, ANNA M.B.		COM TRUST	57,429.25	0000	26 24	57,455.49	11,42117	4 519503%	26190	000	L	1,778 70	1	844.57
1957	FOGG	SCHOOLS	COM TRUST	1,193.95	00 0	0.55	1,194 50	237.63	0 093980%	5.45	000		36.98		17 56
	DAVIS		COM TRUST	1,454 18	000	990	1,454 84	289 64	0 114439%	6 63	00 0		45 04	32 69	21 39
2013	HANCOCK, DEBORAH		COM TRUST	5,094 22	000	2 33	5,096 55	235 04	0.400839%	23.23	000		157 78	114.51	74.92
		SUBTOTAL		202,901.32	0000	92.67	202,993.99	39,578.44	15.967669%	925.32	0.00	40,503.76	6,284.27	4,560.96	2,963.93

Ł
Report
ž
Ē
Š
15
20:
ĕ
e _B
Dec
ts/
ğ
æ
Ē
0
≥
201
4
0
8
0
NO.
Α.
8
Ę
⋛
i te
e T
2
4
Ints
8
Š
3
2
7/0
7/7

	Expendable Funds					PRINCIPA	PRINCIPAL AND INCOME				12	2016 YTD TOTALS	60
				11/30/2015					12/31/2015				
DATE OF	- NAME OF	PURPOSE OF	HOW	PRIN & INC	NEW		GAINALOSS		PRIN & INC				CAPITAL
CREATION	N TRUST FUND	TRUST FUND	INVESTED	BOOK VALUE	FUNDS	EXPENDED	SALES	INCOME	BOOK VALUE	******	INCOME	EXPENDED	GAINS
various	Cemetery Maintenance Fund		AM4557	38,245.68			65.63	231.74	38,543.05	18.99%	737.35	11,333.08	225.10
various	Brooks Library Fund		AM4557	114 092 09	•		195 77	691 32	114 979 18	7.6. G.50.	2 418 74		207 60
								3		20.00	2,011,2	1	66.133
various	Library Improvement Fund		AM4557	49,059.43		,	84.18	297.27	49,440.88	24.36%	910.22		97.84
		GRAND TOTAL		201,397.20			346.68	1,220.33	202,963.11	100.00%	3,764.28	11,333.08	550.47
wn of I	Town of Hancock: December 2015												
						PR	PRINCIPAL				2	2015 YTD TOTALS	S
				11/30/2015					12/31/2016				
DATE OF	- NAME OF	PURPOSE OF	МОН	PRIN & INC	NEW		GAINALOSS		PRIN & INC				CAPITAL
CREATION	N TRUST FUND	TRUST FUND	INVESTED	BOOK VALUE	FUNDS	EXPENDED	SALES	INCOME	BOOK VALUE	*****	INCOME	EXPENDED	GAINS
various	Concert Fund		AM4613	5,268.55		1		0.44	5,268.99	4.93%	3.25		
vanous	Fireworks Fund		AM4613	3,042.71	,			0.26	3,042.97	2.85%	1.87		
Various	British Control		AMAR13	50 204 00				1					

25.53

42.33%

45,205.18

3.79

45,201.39

AM4613

various Meeting House Reserve Fund

GRAND TOTAL

8.96 106,786.21 100.00%

REPORT OF THE TOWN CLERK

REMITTED TO TREASURER:

Motor Vehicle and Trailer Registrations	\$311,570.58
Town Fees**	452.00
Dog & Kennel Licenses	1,755.00
Cemetery Lots	3,850.00
Burial Fees	5,125.00
State Fees	618.00

\$323,370.58

Marriage Licenses, UCC Filings, Certified Copies, Filing Fees, Wetlands Application Fees

	<u>2014</u>	2015
Motor Vehicle Registrations Issued	2602	2549
Dog Licenses Issued	456	349
Certified Copies Issued	37	45
Vital Records Filed	14	10

Registered Voters as of December 31, 2015

Democrats	326
Republicans	324
Undeclared	559

Total 1209

Joan Joseph, Town Clerk Elizabeth GrosJean, Deputy Town Clerk

^{**}Town Fees include:

MARRIAGES - 2015

DATE	GROOM/SPOUSE	BRIDE/SPOUSE	RESIDENCE
06/01/2015	Frank Lord	Lacy Lamb	Hancock
06/20/2015	Drew Grandmont	Stephanie Ferrell	Rindge
08/08/2015	Ross Miranti	Sarah Greene	New York
08/15/2015	Alexander Bishop	Francesca Merwin	Rhode Island
10/10/2015	Christopher Stahl	Stephanie Hutchinson	Hancock
10/31/2015	Zachary Halvonik	Tara Guillemette	Hancock

BIRTHS - 2015

DATE	CHILD'S NAME	FATHER'S NAME	MOTHER'S NAME
03/12/2015	Noah William	Spencer Thompson	Kathleen Thompson
05/03/2015	Tobias Wilder	Phillip Malone	Erica Fayrie-Malone
05/22/2015	Kaiden Anthony		Christina Berry
O7/17/2015	Nevaeh Marie	Alex Mills	Katie Wynott
07/18/2015	Melody Sophia	Keith Hill	Sabrina De Bem
08/23/2015	Conley Lauren	Brian Kenney	Allie Kenney
10/29/2015	Wilder Flynn	Seth Brady	Robyn Brady

DEATHS - 2015

DATE	<u>NAME</u>	PLACE OF DEATH
01/07/2015	William Weston	Peterborough
01/11/2015	Jeffrey Dixson	Hancock
01/19/2015	Beatrice Gustavson	Peterborough
01/26/2015	Jean Clason	Peterborough
02/02/2015	Lorraine Harrington	Manchester
02/06/2015	John Evans	Goffstown
02/13/2015	Edward Coughlan, Jr.	Hancock
02/21/2015	Theresa Benoit	York, ME
02/26/2015	Edwin Eldred, Jr	Peterborough
03/02/2015	Robert Kilpatrick	Hancock
03/10/2015	Stephen Tarr	Peterborough
03/20/2015	Mark Barry	Hancock
03/22/2015	Lorraine Cantando	Peterborough
04/19/2015	Martha Wilder	Hillsborough
04/20/2015	David Wagner	Chicago, IL
05/03/2015	Luella Dunbar	Hancock
05/12/2015	Ronald Goodridge	Hancock
07/31/2015	Helen Pierce	Hancock
09/01/2015	James Chenoweth	Peterborough
10/14/2015	Robert Larson	Hancock

DEATHS - 2015

DATENAMEPLACE OF DEATH10/18/2015Charles StevensPeterborough10/30/2015Richard AmidonHillsborough11/01/2015Glenn HertzlerHancock

BROUGHT TO HANCOCK FOR BURIAL

<u>DATE</u> <u>NAME</u> <u>PLACE OF DEATH</u>
05/19/2015 David Kelley Sarasota, FL

REPORT OF THE HANCOCK CONSERVATION COMMISSION

The Town of Hancock's Conservation Commission is a dedicated group of active volunteers whose responsibilities include the managing of the town's Natural Resources Inventory, monitoring conservation easements, and reviewing wetland and timber permits. These and all other additional duties assigned by the board of selectmen or required by RSA 36-A are the work of the commission.

In 2015, the commission continued to monitor the periodic water quality testing of Norway Pond. The Conservation Commission's annual budget includes the fees to cover these important costs, ensuring the health of the pond. The budget also includes an annual contribution to the Nubanusit Lake Host Program. The program inspects each boat before launching into the lake. The lake host personnel have been trained to detect aquatic invasive species. With the new boat launch in place, it's inevitable that we will see increased boat traffic in the future.

Once again, the commission sponsored the annual roadside cleanup coinciding with Earth Day in April. We are always grateful to see young and old alike join us for this event and enthusiastically rummage the roads for the most interesting trash. Fiddleheads donated cakes to the top-prize winners and the Hancock Market supplied ice cream treats.

Looking ahead, the commission will continue its work on updating the Natural Resource Inventory. The commission's greatest interest is to engage townspeople to enjoy and use the large amount of diverse conserved acreage in town.

The Conservation Commission has seen a number of committed volunteers contribute to the ongoing work of the Commission and conservation in Hancock. This year, the commission says goodbye to David Westaway. David has served the commission for two terms and contributed to the ongoing business of the commission and enjoyed trail maintenance. His craftsmanship provided the birdhouses in Kepner Meadow that will be enjoyed by townspeople and birds alike. Thank you, David.

Respectfully Submitted,

Roberta LaPlante, Chairperson Phil Brown, Secretary Jim Musarra David Westaway Lynn Estep-Goodridge Harry Pollock Nina Pollock Jack McWhorter, Alternate

REPORT OF THE HANCOCK CEMETERY TRUSTEES

This past year will be remembered by the Trustees as the year of the tour.

When we were approached by Bobbie Nylander of the Historical Society to consider conducting a tour of Pine Ridge Cemetery on May 16th, we were both excited and nervous. Since this was a first for Hancock, we had no idea where to begin or what to expect. However, with Bobbie's guidance and "The Book of Inscriptions on Gravestones in the Old Cemetery" along with Hayward's "The History of Hancock 1764-1869", we soon had a good handle on how to proceed. We also had plenty of help in getting Pine Ridge ready to be seen. Kurt's crew did an excellent clean-up of the winter debris, and the veterans volunteered to replace all the flags on the graves of the veterans much sooner than usual. A hats off again to all that helped out.

On the day of the tour, we had a gathering of more than 70 people including our former Chairman of the Trustees, Jarvis Coffin, Sr. Although confined to a wheelchair, Jarvis Coffin, Jr. and a host of volunteers made sure that our former Chairman participated fully in the tour. Most inspirational.

We visited 28 graves on this spring day and talked about some tragedies, unique events, and learned about our veterans who fought in the French and Indian Wars, the Revolution, the War of 1812, and the Civil War. We also learned about those that first settled here and those that helped Hancock grow into the wonderful place it is today. A day to remember by all who attended.

One of the off shoots of the tour was a realization that we should take a look at the inscriptions on the gravestones in Norway Plain Cemetery. This plot of land was put to use as a cemetery in 1872 and has a good number of early settlers and soldiers buried there whose gravestones are fading with time. We hope to tackle this project in 2016. If you'd like to help out, please get in touch.

In June, Ken Chester vacated his positon as a Cemetery Trustee to move up to Lancaster in the White Mountains along with his wife Heidi to enjoy that part of N.H. Ken will be missed since he had such a vast wealth of knowledge regarding all things historical. Plus he is a really good guy. However, we were very fortunate that another good guy, Dennis Rossiter, volunteered to take Ken's place. Consequently, we have not missed a beat. However, Dennis will also be leaving after the upcoming Town Meeting to deal with a family member who needs his help so we will be looking for an able replacement for Dennis.

Other issues that took place this past year include the continuing battle with the grubs that caused the turkeys to invade Pine Ridge Cemetery in 2014 and to a lesser degree, Norway Plain Cemetery, ripping up the grass and making a mess. We are on a long-term care plan that includes exterminating the grubs and reseeding the patchy areas and so far the results are encouraging.

We received an offer from a Hancock couple that wanted to donate 2 ornamental granite cranes to the cemeteries. After much deliberation and discussion we decided they were just not appropriate for inclusion. Only annual or perennial in ground plantings are acceptable. All objectionable decorations will be removed without notice. The clean, neat, uncluttered look of the cemeteries is paramount.

REPORT OF THE HANCOCK CEMETERY TRUSTEES - PAGE TWO

Due to the grub problem we faced in 2014, we had to put off repairs to the gravestones in Pine Ridge until this year. We are glad to say that John Kaufhold of Peterborough Marble and Granite Works has repaired the majority of the stones and will repair the few remaining stones this year. We were also planning on removing the remaining threatening pine trees along Route 123 in 2015 but have held off until sometime this winter.

During the course of the past summer, you may have noticed some fellows in uniforms working in the cemeteries doing clean up and general maintenance work. Kurt is utilizing the Hillsborough Department of Corrections work crew again and it seems to be going quite well. So much so that they will be back again in 2016 with an expanded schedule.

2015 produced the following: 2 full interments and 14 cremation interments. We sold 11 full interment plots and 0 cremation plots. Also, as it has been for the past 15 years, we have not used any town tax money for the care and maintenance of the cemeteries and we finished the year under budget to boot.

Respectfully submitted,

Cemetery Trustees

John Hayes, Chair Sandra Weston Dennis Rossiter Kurtis Grassett, Sexton

REPORT OF THE CODE OFFICER

Once again, please number your house, mailbox, or a post at the end of your driveway.

As you can see by the figures below, this year was twice as busy as last year, and projects governed by permits have increased property values by over two and a half million dollars.

Photo voltaic arrays (PVA's), more commonly known as solar power, were a large part of my inspection job this year and quite a learning curve for me. I have attended classes dealing with their installation, which have been helpful, but I find the informal hands-on instruction by installers to be of greater value.

The functioning of PVA's is interesting, but as always, my main concern is the safety of the homeowner and any technical or emergency personnel who may have to come in contact with the array. To that end, I attended a class on January 13th, which was sponsored by the N.H. Building Officials' Association of which I am a member and was presented by a structural engineer who is the owner of Emanuel Engineering Company. It dealt mainly with the structure of the roof on which a PVA is to be erected. Many of the houses or out buildings being suggested for PVA's were built long before there were building codes and are not suitable for use as solar platforms. As it stands now, there is the probability that I will require an inspection by a structural engineer before I issue a permit. This step will protect everyone concerned with the project.

The engineer who presented the class suggested that, since the life of a PVA and an asphalt roof are approximately the same, the homeowner should consider new shingles at the same time the PVA is installed. The cost of removing a PVA in order to replace shingles adds a great deal to the cost, as you might imagine. If the roof and the PVA wear out at the same time, the homeowner could kill two birds with one very large stone.

If you have questions, please do not hesitate to call me. The answer might not be on the tip of my tongue, but I promise I'll get back to you A.S.A.P.

As always, I'd like to thank the tradesmen and women I work with for their cooperation and instruction and the town staff, especially Linda, Diane and Kurt for their help and their collective sense of humor.

Respectfully submitted,

Charles D. Stevenson Building Inspector

TYPE OF PERMIT	NUMBER OF PERMITS			ESTIMATED COST OF CONSTRUCTION	
	2014	2015	2014	<u>2015</u>	
New Homes	1	4	400,000	2,400,000	
Renovations	9	11	581,600	992,000	
Garages	1	4	24,600	109,000	
Porches	1	4	4,000	34,000	
Storage Buildings		1		6,000	
Barns		3		115,000	
Swimming Pool	1		80,000		
In-Law Apartment	2		400,600		
Decks	1	2	2,000	7,000	
Studio		1		50,000	
Fotal Estimated Constru	action Cost		1,492,800	3,713,000	

REPORT OF THE HANCOCK COMMON COMMISSION

It has been a quiet year for the Common Commission. We meet every other month on the third Thursday until further notice.

Our job, for the most part, is to oversee everything growing and green that enhance the beauty of Main Street and the common.

Again this past year we walked Main Street with Jonathan Nute, our Hillsborough County forester, and Dan Tremblay of Broad Oak Tree and Shrub Care. They evaluated each tree for general health, pruning, mulching or removal and made recommendations going forward.

It's been 5 years since many trees were planted as part of the street redevelopment project. Most have done well; Jonathan and Dan made recommendations on pruning of these trees to establish their shape and form into maturity.

We have a good variety of crab apple, hornbeam, zelkova, ginko, linden, red maple, sugar maple, Norway maple, red oak, pin oak, and hawthorn.

We have a fertilizer program for the lawn on the common. Portions of the lawn around the bandstand were doing poorly by fall and will need special attention in spring.

A Rose of Sharon tree donated by Nancy Driscoll in memory of her father has been planted near the millstone on the Dublin Rd. side of Town Hall.

We always welcome donations in memory of or in honor of loved ones.

The Common Commission and Hancock Woman's Club share the cost of flowers for the post office window boxes, raised bed and horse trough in spring...for pumpkins in the fall and winter decorating. Members of Hancock Woman's Club are responsible for all selection and care.

We're grateful to Kurt and his town employees for all they do and to those, as well, who remain anonymous contributing to the beauty of our common and Main Street in all seasons.

Respectfully submitted, Sonja Mucha

HANCOCK HAPPENINGS - 2015 TOWN REPORT

Before I became Editor of Hancock Happenings, I did not realize all that went into producing a town newsletter each month. This past year opened my eyes to the time and effort necessary. Putting the Hancock Happenings together is hard work and takes many hours, but I really enjoy doing it. However, it is definitely not a one-woman show. It is only possible through the cooperation of all the contributors, who take the time to write their articles each month and email them to me on time. The income from the advertisers pays for the printing costs and editor's stipend. Hope Pettegrew and the volunteers who distribute the issues every month, Linda, Diane and Sheila in the Town Office work with me on the accounting side of things. And of course, I could not have done anything without the guidance and advice from the previous editors, Nahida Sherman and Nancy Adams.

There was a loss in 2015, as expenses exceeded income by \$866 (Revenue \$5,945, expenses \$6,811). This was anticipated due to the new line item for the editor's stipend and budgeted as such by the Selectboard. In previous years there have been surpluses. So that there is not a loss this year, I am trying to keep expenses down by printing slightly fewer issues each month. If you find the receptacles empty at all the locations (dump, Fiddleheads, Hancock Inn, Library, Market, Post Office), you can find Hancock Happenings on the town's website www.hancock.org.

I know residents appreciate having a town newsletter to stay up to date and informed because of all the positive feedback I have received. Please keep calling, emailing and letting me know more your thoughts in 2016.

Very truly yours, Jaime Donovan, Editor

REPORT OF THE PUBLIC WORKS DIRECTOR

2015 was a year of maintenance for the DPW department. We had a few smaller projects, but overall we spent some time catching up on shoulder work, gravel replacement and brush cutting. Many people have commented on the brutal winter of 2015, we tended to think it was real intense 6-8 week period. We only logged 14 real storms for 2015, but 12 of them came in January and February.

Once we broke out of the winter the spring seemed to drag on, not really getting here until May this year. We began sweeping in mid-April, but we were not able to get into full grading mode until late April, early May. In May the grass started growing again, and we spent about 32 hours a week mowing the lawns and ballfields. We also screened our winter sand and made some repairs to culverts and catch basins that had been damaged over the winter.

In early June we began the replacement of the Fire Station driveway. We excavated the old material, installed some stabilization fabric and new gravel. We also added some drainage to help keep the water and ice away from the front of the building.

We spent time this summer installing more drainage pipe and basins along the side of Evergreen Hill Road. We were able to utilize FEMA funds to complete this project during 2015.

July, August and most of September were spent on summer maintenance projects. We applied over 2500 yards of gravel to some of our gravel roads. We continue to work on our 10 year graveling program each year. We applied chip Seal to portions of Old Dublin Road and Norway Hill Road. We applied asphalt shim to sections of Prospect Hill Road, Norway Hill Road and Jaquith Road. Later in September we applied sand seal on portions of Norway Hill Road and Carriage Hill Road.

In July we made some adjustments to the drainage along Main Street in front of the Inn. We are experimenting with a porous pavement to aid in draining that area during the wet months. Porous pavement is only viable until the pores fill, so we will be watching closely to see what type of longevity we can anticipate. In September we took delivery of our new 6 wheel dump truck; we were able to sell the old truck in late December. In late October we were able to install the much awaited boat ramp at Lake Nubanusit. After all the hoops that NH DES and NH Fish and Game made us jump through (and added a significant cost) not one agency official has stopped or commented. Maybe someday our state agencies will again become helpful instead of creating roadblocks.

October and November were spent getting ready for another New England winter, only to be surprised by an unusually warm December. The warm spell allowed us to get a jump on some ditch work for 2016. We spent a little over a week on Antrim Road, the section from Birch to the Antrim town line. This road gets a tremendous amount of summer traffic and has not been touched in years. We were scheduled for re-graveling in 2016, but we needed to make drainage and safety improvements before we added the gravel. We still have a quaint country road, we just have some improved drainage and a little more width to work with.

REPORT OF THE PUBLIC WORKS DIRECTOR - PAGE TWO

During the year we also assisted the water department with hydrant flushing, water breaks and daily operations. We also assisted the Cemetery with 2 full interments and 14 cremation interments.

Our Building and Grounds continue to work gathering data and getting our fixed assets onto maintenance schedules and timelines for capitol repairs. This allows us to manage our buildings with as much preventive maintenance as possible, in the hopes of extending the useful life of the major components.

Funding continues to be an ongoing challenge. State Aid to Highways, through block grants and bridge aid, is still below inflation adjusted historical amounts. Even after increasing the gas tax, the state continues to cut these programs to local municipalities. In 2002, we received \$75,500 in highway Block grant, adjusted for inflation that would have been the equivalent of \$99,500 in 2015. In 2016 we are only slated to receive roughly \$84,250. We have not kept pace with inflation, and we were hit hard during the oil run up of the last several years. As we continue to adjust we know we are not getting the longevity we would like, but we seem to be holding our own for now.

We really don't even want to talk about bridge aid, but we need to. In the 2014 state budget there was 12 million dollars for bridge aid funding, a 100% increase (as promised if the gas tax were to be passed). In the 2015 budget the bridge aid funding was reduced back to 6 million dollars by the Governor and approved by the house and Senate (how short the memories are). How does that affect you? Glad you asked. ©

The bridge over Moose Brook at Longview Road is our last red listed bridge. We did some preliminary engineering in 2014 to determine the best replacement strategy. The replacement cost (in today's dollars) is around \$500,000. With the lack of increased funding, the earliest we can see the state's 80% share of that cost (\$400,000) is around 2026. That bridge will not last that long! We will be faced with spending around \$40,000 just to perform repairs to get the bridge to last until 2026, or we will need to spend the \$500,000 on our own. When you see your state representatives tell them to quit downshifting costs on the town, we can't afford it any more. OK, Rant over......

I would like to thank the Town Office staff, the Police, and Fire Department for their help and assistance throughout the year. I would to thank the Selectboard for their guidance and support and especially the townspeople for the continued support throughout the year. I want to personally thank my staff for their professionalism and dedication to the Town of Hancock. I cannot stress enough how dedicated employees are the main reason we can continue to operate efficiently and as productively as we do.

Respectfully submitted, Kurtis J. Grassett

REPORT OF THE HANCOCK FIRE DEPARTMENT

This past year was a busy one for us – we had over 210 calls, which is a big uptick from our normal call volume. There were at least six First Alarm tones sounded for Hancock in 2015. Thankfully, three of these were relatively minor "smoke in the residence" calls, caused by problems with wood stoves or heaters, and we were able to clear out quickly.

On a very cold night in February (minus 13 degrees) we dealt with a house fire on Knight Farm Road. This was started by a chimney fire that overheated the steel cleanout doors and spread through combustibles to start a basement fire. We were fortunate that a plastic water pipe burst over the fire and acted as a sprinkler until we could get crews downstairs. Despite extensive damage, the house was able to be refurbished.

In April, we dealt with a fire on the roof of a Lake Nubanusit property. We believe that chimney embers landed on piles of pine needles built up in a roof valley and caught the roof and dormer on fire. It can't be fun to own a million dollar house and come home to find a dozen firefighters on your roof, armed with axes, chainsaws and hoses. However, the fire was primarily contained to the exterior, and with some big blue tarps, the house remained habitable.

Later in the summer we had a call that came in as a barn fire on Old Dublin Road. It turned out to be a garage fire, started by a weed-burning torch. By the time we arrived, the building and its contents were mostly on the ground. As I stated in Hancock Happenings, be very careful with any type of torch around combustibles. I won't get into the pros and cons of herbicides for weed control; I got my ass chewed in that issue.

We were happy to have other local fire departments show up on our First Alarm calls to help us out. We paid back to those towns in 2015 by responding to twelve Mutual Aid calls for 1st or 2nd alarms to Bennington, Dublin, Peterborough, Francestown and Antrim. Sadly, two of those calls involved a fire fatality. We also had multiple calls for Cover Trucks, to staff a neighboring town's station while they dealt with an incident.

Hancock had its share of odd calls this past year. One guy got his hand stuck in a snow-blower and we had another person blast their car right through the back wall of a garage. Second time in one year..... We had our usual car crashes, thankfully without any serious injuries this year. At least one car went up in flames on Route 202 in March. We bandaged up a young girl from North Caroline with a badly cut foot at the Hancock Inn – I thought we were going to have to bring in a translator to go between our "New Hampsha" and her "Southern" accent. We had our first incident involving the crash of a Jazzy mobility scooter. 2015 was the first time that one of our EMT's has been punched in the face during a call. The police put that inebriated young woman on the ground in a heartbeat.

We had more than our normal amount of "trees and wires down" calls, and quite a few automatic fire alarm calls.

In December, we sent a crew to Keene for their propane emergency that shut down all of the downtown area. Firefighters had to go door-to-door checking gas and carbon monoxide levels

REPORT OF THE HANCOCK FIRE DEPARTMENT - PAGE TWO

after a failure in the propane pumping station. We put in quite a few hours on that call, but the town will be reimbursed by the propane company.

After the passage of a Town Meeting warrant article in March, the paved aprons on both sides of the fire station were torn up and re-done. Thanks to the DPW for their help with drainage culverts and catch basins, and the new base gravel under the new pavement. In the fall, Glenn Stahl painted new lines on the apron to help back in our big trucks, and would not take any payment.

We took on two new younger members in 2015. Garrett Cassidy and Nicole Whitney joined us in January and rapidly became productive parts of our team. David Small retired this year, as he and Andrea have moved deep into Vermont.

Our three Captains usually run our training sessions. This year, we got to work on cutting up old cars, and had the opportunity to work on drills inside two old houses slated for demolition. There is no better training for members, new and old, then to train inside a building like that.

This winter we put in a state of the art Zoll defibrillator 12 lead heart monitor into service, purchased by the Fire Dept. Association. This is a fantastic diagnostic tool and we have already had occasion to use it.

In closing, I have to extend my thanks to the hard-working and dedicated members of this department. Also Thank You to the Town Office Staff, the Police Department, and the Hancock DPW for their help.

Respectfully submitted, Nevan Cassidy HFD Chief

REPORT OF THE STATE FIRE WARDEN

As you may know, any "outside" fire (not a structure fire or a vehicle fire) is considered the business of the NH Division of Forests and Lands, or the Fire Rangers. Unless there is a significantly large brush fire, they are usually happy to let the local fire departments deal with the situation. Our incident command structure may be a bit different however, as we operate under State Wardens and Deputy Wardens, not Chiefs and Captains. We, and many other towns, have Wardens that are not members of the Fire Department.

We are appreciative of the fact that there have been no man-made brush fires in Hancock for the past several years. However, Mother Nature can stir up trouble – either a wind storm that topples trees onto power lines, or lightning strikes. That was the situation back in August when a lightning storm blew up a dead pine tree on a remote hill and started a good sized fire. We didn't even know about it for about it for two days, so it had gotten a good start by then. We had to bring our equipment and manpower up to Hayward Road; a class 6 trail that runs between Windy Row and Bonds Corner Road. Then it was a long hike uphill to the fire scene. We got help from multiple other local departments to knock down the worst of the fire, but still had to go back three more times over four days to insure that the fire was totally out. It involved a great deal of hand tool work to get down through the "duff" to find all the last embers. I thank all the members who made the hike and took care of this incident.

Over the year, we also sent crews to brush fires in Stoddard, Antrim and Lyndeborough. We also sent a crew on foot into the woods to deal with the remains of a bonfire on a back road; it turns out we were in Antrim by the time we found it. Antrim owes us one.

If you are planning to burn brush on your property, you need to know the rules. Adequate snow cover on the ground means you do not need a written permit; however we would appreciate a heads-up call. Otherwise, you need to call in for a permit. Sometimes it gets too dry to burn outdoors. This is all regulated by the State; they post the Fire Danger Index every day, Class1 through 5. Burning is only allowed on Class 1 or 2 days. Please don't ask us to bend these rules. There is more information available on the HFD link on the town website.

Respectfully submitted,

Nevan Cassidy State Fire Warden

REPORT OF THE HANCOCK PLANNING BOARD

Due to a slow housing market and curtailment of building activity, the Planning Board had another very slow year.

During the year, Bobbi Nylander and Mark Stevens resigned. Both had served on the Board for many years and made valuable contributions to its work for which we thank them. Carolyn Boland moved from being an alternate to being a full member and Joe Cummings and Nathaniel Peirce were appointed to the Board as alternates; Joe was later confirmed as a full member.

The Board processed one minor subdivision application and three boundary line adjustments. At the end of the year, a further boundary line adjustment was still pending. It also met with land owners and others to discuss preliminary planning proposals and to advise on questions concerning the application of the zoning ordinance. It also processed one voluntary merger with another pending at year's end.

Throughout the year the Board met on several occasions to deal with administrative matters and to discuss proposed amendments to the Zoning Ordinance.

Toward the end of the year, the Board recommended an amendment to the Zoning Ordinance for decision at Town Meeting.

Respectfully submitted,

Stephen Froling, Chairman Tom Bates, Vice Chairman Rich LeFebvre, Secretary Carolyn Boland Joe Cummings Nathaniel Peirce, Alternate Erik Spitzbarth, ex officio Ellena Weston Zimmermann

REPORT OF THE HANCOCK LIBRARY TRUSTEES

Last winter the water line into the library froze solid. We spent a fair amount of time in the library basement trying to figure out how to thaw the pipes. It turned out that nature had the upper hand and the pipes didn't thaw until temperatures moderated. Thanks to Amy's creativity and determination, along with help from the Highway Department, the library continued to operate for about five weeks without any running water. Despite our failure at thawing the pipes, moving through different parts of the basement and following the pipeline was an interesting history lesson in how the library has grown over the years. The original foundation and building built in 1882 – now the upper reading and computer area; the 1925 addition- currently the children's room; the 1988 addition – which houses our adult collections, circulation desk, reading area and Daniels Room. Each of these additions met the needs of a growing and changing community and was made possible largely through donations from individual donors. These donors set a tone of generosity and support for the library that spans 3 centuries. The spirit of generosity embodied in the building has continued as others have included the library in their estate planning and made substantial bequests to the library. The bequests are managed as trust funds and generate about 12% of the operating income for the library.

Some bequests have been made to the town for the benefit of the library and others have been made directly to the library. Bequests to the town for the library's benefit are managed by the town's Trustees of Trust Funds. Funds given directly to the library are overseen by the Library Trustees. For many years the Library Trustees worked with US Trust to manage the funds. This year US Trust informed the trustees that they were no longer managing municipal library accounts and we needed to find a new manager for our account. After interviewing several firms, the trustees selected MillRiver Wealth Advisors from Concord to handle our account. We look forward to working with MillRiver, continuing the responsible investment of our funds in such a manner as to maintain principal and generate income for future projects. We are grateful for those who have made bequests and welcome others to consider continuing this tradition of generous support. It is these investments that will help the library meet the needs of future generations.

Special thanks to Mary Garland who served for ten years as a library trustee. Mary stepped down as trustee this fall and now serves as the library's first Trustee Emeritus. We thank Mary for years of service as trustee and especially appreciated the wisdom and inspiration she brought to many programs, her input on interior design and many hours spent as Treasurer.

This report would not be complete without thanking the staff, volunteers, Friends of the Hancock Town Library, Hancock Women's Club, and individual donors for the many ways they make the library a vibrant and welcoming part of the community. Donations from the Friends provide expanding programming for children and adults, computer software and numerous other services such as museum passes. The Hancock Women's Club provides funding in support of the Summer Reading program. Volunteers help in all ways from maintenance projects to shelving and checking out books. Thanks to you all for helping the Hancock Town Library meet the needs of the community.

Respectfully submitted,

Laurie Bryan, Suzie Shevenell, Lexy Heatley

HANCOCK TOWN LIBRARY TREASURER'S ANNUAL REPORT DECEMBER 31, 2015

Statement of Revenues	Revenue and Expenses		
	Transferred from Trust Funds	\$	14,000.00
	Town of Hancock - Payroll Funds	\$	71,932.29
	Town of Hancock - Operating Funds	\$	7,000.00
	Gifts	\$	16,944.92
	Sundry	\$	2,421.03
	Total Revenues	\$	112,298.24
Expenses			
•	Payroll	\$	71,932.29
	Books	\$	8,966.95
	Computer Expenses	\$	2,845.75
	Periodicals	\$	471.44
	Audio Visual Media	\$	2,389.26
	Supplies	\$	1,018.34
	Utilities	\$	6,536.93
	Buildings & Grounds	\$	2,794.18
	Dues & Education	\$	696.28
	Programs	\$	5,891.49
	Equipment Maintenance	\$	349.18
	Furniture & Equipment	\$	-
	Miscellaneous	\$	727.90
	Postage	\$	196.07
	Volunteers	\$	592.94
	Bank Service Charges	\$ -	-
	Total Expenses	\$	105,409.00
	Net Revenues (Expenses)	\$	6,889.24
Statement of	Assets and Fund Balance		
	ASSETS		
	Checking Account	\$	8,861.77
	Investment Account - Trustee Controlled (Mill River)	\$	181,031.23
	Total Assets	\$	189,893.00
	PUNID DAL ANGEG		
	FUND BALANCES	•	106 111 02
	Beginning of Year (Investment & Checking Accounts)	\$	186,441.82
	Change In Investments - YTD (Decrease)	\$	(3,438.06)
	Net Operating Revenues - YTD	\$	6,889.24
	Total Fund Balance	\$	189,893.00

REPORT OF THE HANCOCK LIBRARY DIRECTOR

"Libraries are the thin red line between civilization and barbarism" -- Neil Gaiman

2015 has been another busy year for the Hancock Town Library, holding that line between civilization and barbarism for the town of Hancock. But we were up to the task! The Daniels Room was used 134 times by 15 different (non-library) groups serving 1,598 people. The library hosted 41 programs for adults which met 80 times over the course of the year with 1,353 people in attendance. We did even more for the children and teens in town. There were 154 children's programs with 1,593 attending and 7 teen programs with 26 attending. This year 81 children and teens signed up for our Summer Reading Program with great success. Many thanks to the Woman's Club for their generous donation toward a wonderful series of art programs led by Melody Russell during the Summer Reading Program. And in the summer contest between children/teen readers and adult readers, the children and teens eked out a victory reading 1,186 hours to the adult hours of 1,176. The adults want a rematch in 2016.

The library has 1,544 card-carrying members, 80 of which are non-residents who pay a small fee to join our library.

The library owns 19,600 materials with 990 items added to the collection in 2015 and 1,673 weeded.

We circulated 23,457 items in 2015 which includes 1,079 via interlibrary loan (we received 817 from other libraries for Hancock patrons and loaned 262 to other libraries around the state). 575 eBooks, 821 audiobooks, and 52 digital magazines were downloaded by Hancock Town Library patrons through our membership with Overdrive (http://nh.lib.overdrive.com). Many thanks to the Friends of the Hancock Town Library for funding this and to the NH State Library for coordinating the consortium for libraries throughout New Hampshire. Hancock Town Library patrons also made use of our online databases; 142 searches were run on Ancestry.com, 9,863 searches on HeritageQuest, and 85 searches on EBSCO.

The continued support of our Friends of the Hancock Town Library made all the difference in what could be offered in 2015. Programming for adults and children, DVDs, audiobooks, technical support, downloadable eBooks and audiobooks, access to databases, the Baby Book Bag service, and the book sale are some of the things the Friends funded this year. Speaking of the book sale, kudos again goes to the spectacular team of Donna Geer and Jane Richards-Jones who lead the army of volunteers who worked on another very successful sale.

A heartfelt thank you to all who volunteer to help the library in so many ways over the course of a year. Whether at the front desk, covering books, serving as a trustee, helping with the book sale, making posters or just doing whatever it is the staff needs done that day, the library couldn't function without you. We are fortunate to have such an active and supportive

REPORT OF THE HANCOCK LIBRARY DIRECTOR - PAGE TWO

community here in Hancock.

Late in 2015 we welcomed Lexy Heatley as a new library trustee. Her experience as an educator and administrator will be put to good use here and we look forward to working with her in the years to come.

Finally, a word about a retiring trustee, Mary Garland served for nine years as library trustee and throughout those nine years has been one of the library's most vocal and enthusiastic supporters. She balanced our books as Treasurer. She attended countless programs, setting up and putting away what must be hundreds of chairs over the years, sometimes hosting the speaker and guests at her lovely home after an event. She spread the word far and wide about our library and the work we do here. In short, she was our ambassador and booster and ball of fire. She is now our Trustee Emeritus and our best patron, in all the meanings of that word. Thank you, Mary for everything.

Respectfully submitted,

Amy Markus Library Director

REPORT OF THE HANCOCK POLICE DEPARTMENT

It has been a challenging year for the police department. As in other communities throughout New Hampshire, we have seen a significant increase in reported scam calls and attempted fraud. The majority of these scam calls have been targeted toward the older population here in town. Unfortunately, some people have fallen victim to these calls. We have tried to be proactive with these types of reports by putting notices and links on our web page, our Facebook page and in the local newspapers. We encourage people to report these incidents to us as well as take steps in reporting them through the links on our web page.

We continue to partner with Federal, State, County and other local agencies in a united front to fight the criminal activity in our area. Hancock is not immune to these issues. We have investigated significant drug related cases in our community and have made several arrests. During one car stop, the investigation lead to the vehicle being seized, a search warrant was granted for the vehicle and a significant amount of drugs were found in the vehicle. The driver was later arrested and charged with possession with the intent to distribute the drugs. We also assisted in a robbery investigation in Greenfield where a subject entered a house near the town line and held the residents at gunpoint and fled with money. The investigation directed us to a Dublin residence where the suspect lived. The Greenfield and Hancock Police, along with the US Marshalls Fugitive unit raided the residence taking the suspect into custody. It was later determined that the suspect completed a similar crime in Dublin hours before the Greenfield incident. The subject is currently awaiting trial.

We also have worked with our neighboring agencies to assist in solving a multitude of criminal activity. There have been burglary investigations in these towns that have bled over to our community. One such event occurred in April when a fight was reported involving multiple people at a residence on Bennington Road. When our officers arrived, the fight was over. One of the subjects that lived at the residence was wanted in connection to burglaries in Antrim, Bennington and Greenfield. That suspect was taken into custody before being treated at MCH for injuries sustained during the brawl. Three suspects that were involved in the brawl were later arrested in connection to the fight.

In December we received a call from a concerned citizen advising that a brother was suicidal and stuck in the mud at ConVal. The officer notified the Peterborough Police and headed toward the town line. Peterborough Police requested assistance for a subject with a handgun. During the interaction, the suspect fired the weapon. After negotiating with the man, he was separated from the gun at which time he began a physical altercation and wrestled with the Peterborough officers. Our officers were able to assist and Taser the suspect allowing him to be taken into custody and arrested.

We also investigated a significant burglary at a residence in town. Officers processed the scene and interviewed the residence. The extent of the burglary was in excess of \$10,000. The case is still under investigation.

REPORT OF THE HANCOCK POLICE DEPARTMENT - PAGE TWO

Our efforts to engage the community continue to prove successful. We have had great success with the children and building a bond with them. We have opened the Police Department up on Halloween giving away candy and glow sticks. We visit HES frequently and have had several classes visit us at the police department where we talk about safety. The children seem to enjoy climbing through the police cruisers, working the lights and sirens. It gets a lot of attention on Main Street when the sirens are sounding for a time but the kids love it.

We added Joey Sweeney as a part-time officer in July. Joey grew up in Peterborough. His grandparents live here in Hancock. Joey was a ConVal intern with us a few years ago. He went on to earn an Associate's Degree in Criminal Justice while continuing to run his own landscaping business. Joey has also move into Hancock and is now a resident.

Our staff has attended a multitude of training throughout the year. I have been certified as a National Child Passenger Safety Technician. This will allow me to inspect child safety seat installation and educate parents on the proper use and installation of these seats as well as assist with making the safest choice for seats. Officer Shea attended several instructor programs to include becoming an instructor to train officers on how to deal with an event of an "Active Shooter". These events could take place in a multitude of facilities or camps and we want to be proactive. Ashley, our Administrative Assistant, continues to be very proficient. She has received certification with the State Police as a State Police Online Terminal (SPOTS) operator. She has been tasked with completing press reports, completing pistol permit background checks, making improvements on records management and ordering. She has also been given multiple projects throughout the year.

Our enforcement of traffic laws continues to be a definite influence on the type and amount of criminal activity we see in Hancock. We are very proactive in residential patrols and providing vacant property checks to our residents as well. It is my belief that criminals are less likely to commit criminal activity if there is a strong police presence in the community.

We have been diligent again this year with parking enforcement on Main Street, surrounding areas as well as other areas of town. We have had much success with these efforts and continue to see a significant change in the parking behaviors of drivers.

I would like to thank all of the town employees and department heads for their collegiality that they have shown throughout the entire year. I am very proud of the officers here and thank them for all their hard work. I look forward to the coming year and continued support of the citizens of Hancock.

Respectfully submitted

Andrew M. Wood, Police Chief

Statistical Information for the last 6 years							
Years	2010	2011	2012	2013	2014	2015	
Total Incidents	88	102	68	66	109	90	
Total Arrests	66	46	44	23	50	40	
Total Citations/Warnings	886	1254	1257	1331	1456	1160	
Accidents	32	46	44	43	50	36	
Parking Tickets	34	41	59	20	22	7	
Field Interviews/Calls for Service	1921	1878	1675	1743	2384	2182	
Warrants	8	7	7	5	5	10	
C	ase Activ	ity Stat	istics				
Total Offenses Committed	167	159	135	104	204	154	
Total Felonies	18	14	12	10	24	14	
Total Crime Related Incidents	87	99	62	63	101	88	
Total Non Crime Related Incidents	0	3	6	3	8	1	
Total Arrests (On View)	45	19	17	10	27	15	
Total Arrests (Incidents/Warrants)	10	20	19	8	14	14	
Total Summons Arrests	11	7	8	5	9	11	
Total Arrests (Unspecified Type)	0	0	0	0	0	0	
Total Arrests	66	46	44	23	50	40	
Total Protective Custody	34	6	3	1	1	2	
Total Juvenile Arrests	14	6	4	2	7	4	
Total Juvenile Handled (Arrests)	7	1	1	0	3	2	
Total Juvenile Referred (Arrests)	7	5	3	2	4	2	
Total Hearings	0	0	0	0	0	0	
Total Summons	139	137	332	255	218	130	
Total Warnings	747	1117	925	1076	1238	1030	
Total Restraining Orders	8	2	1	0	3	5	

THE OFFICIAL WEBSITE OF THE TOWN OF HANCOCK - hancocknh.org

On March 6, 2015, the new website was officially launched. It was designed and is hosted by Virtual Towns & Schools (VTS) of Boxborough, Massachusetts. It is a professional-looking website which is easy to navigate. User-friendly, it allows Town residents to retrieve any desired information with relative ease. Since its launch, the website has experienced no downtime. When help is needed, the two designated Town representatives receive prompt replies from VTS to any requests they make for modifications, and administrative or operational questions they have, that can only be made by VTS.

VTS's cloud-based solution offers direct access to the website on the Internet by a few Town Officials who are able to continue the timely upload of Town information from any computer. We created web sections for each Town entity, and it is the responsibility of each entity to ensure that its section is up-to-date.

Since the Town switched to the new mail host (GoDaddy.com) at the end of 2012, there have been no disruptions, and no downtime for email service.

In December 2010, based on RSA 91-A (Right-to-Know-Law) authority, the Selectboard approved the Town's Internet website as an official site to post minutes, and meetings and hearing notices in compliance with 91-A Public Meetings and Notices. All minutes, notices, decisions, RFP's, special reports and other documents of the various boards, commissions, committees, trustees and Town of Hancock departments are posted to the website.

In early November 2015, the Webmaster indicated to the Town that she would be relinquishing the webmaster duties at the end of January, 2016. The Webmaster will turn over the reins to the Town Administrator and any personnel designated to handle web section maintenance and uploads.

Respectfully submitted, Nahida C. Sherman, Webmaster

REPORT OF THE HANCOCK HISTORIC DISTRICT COMMISSION

During the year 2015, the Hancock Historic District Commission deliberated eight applications presented to the Commission for consideration. The Commission's decisions are structured on the basis of current ordinances and stated criteria. The decisions of the Commission are influenced as well by the desire to preserve the overall historic vision of the Historic District while trying to balance what is appropriate and what has the possibility to disrupt that vision. The Commission's deliberations are also guided by best practices as presented in the Secretary of the Interior's Standards for the treatment of Historic Properties including preserving, rehabilitation, restoring and reconstruction.

Of the eight applications presented during 2015: five approved projects have been completed; three approved projects have not been completed to date; one application will need to reapply at a later date.

The Hancock Historic District Commission developed, disseminated, and collated a town wide survey. The results will be used to influence projects taken up by the Commission in 2016 in order to increase the knowledge base of residents concerning the work of the Commission. The results will also be used to support decisions made by the Commission as it takes into consideration town residents' overall vision of the town and its Historic District when deliberating applications.

Hancock Historic District Commission survey results showed that 1) the Meetinghouse House, the John Hancock Inn, and the Historical Society rated highest as representing significant elements of the town's cultural, economic, political and architectural history; 2) front doors and surrounding treatments, the fountain, and wooden fences rates highest as examples of unique historic features to be preserved within the village center. A compilation of the survey results is available at the town office.

Nancy E. Macalaster, Historic District Commission Chair

Members: Nancy Macalaster, Chair, Tom Shevenell, for the Select Board, Nathaniel Peirce for Planning Board, Marcia Coffin, John McWhorter, Fred Heyliger

REPORT OF THE HANCOCK DUMP COMMITTEE

Our annual trash talk.

2015 saw the slowing of the global economy, and as a result saw the falling prices in our recycling markets. The supplier we have been using for a number of years was not able to sustain the financial pressure and we lost that avenue in 2015. We are continuing to work hard to provide a decent revenue stream for our recyclables and so far we have been successful, but it is a challenging time and it should continue through most of 2016.

In 2015 we collected 345 tons of household trash (compactor) and we processed 232 tons of recyclables. This is a slight drop (48 tons) over the 2014 totals; the entire drop is in the recyclables (50 ton). Overall our recycling rate dropped to 40%. Still a great recycling rate, but down about 3% over last year. We generated about \$24,500 in revenue to offset the cost of operations.

In 2015 we installed a second baler and have that up and running. This has allowed us to process our paper and cardboard faster and more efficiently then we have been able to do in the past. With the loss of Empire recycling we had to re-think how we store our bales and equipment. We repurposed the 2 trailers that were on site and set them on the ground for storage trailers.

We continue to market our recyclables through the Northeast Resource and Recovery Association (NRRA) but with the changes in the ability to market our items we are also looking to market through Casella Waste. We will continue to strive for the best return for our recyclables as this market goes through another set of changes and fluctuations.

Recycling continues to be our best way to manage out costs at the Transfer Station. For every ton we recycle we are avoiding paying \$95 per ton and we can generate revenue from almost all of our recyclables, which add to the benefits of recycling.

We would like to take this time to thank our employees; they keep this place running smoothly and make the visit to the dump enjoyable. We also need to thank our loyal volunteers at the swap shop; these ladies work hard in the cold of winter and the heat of summer making our swap shop one of the best in the area. The Selectman, Town Office staff and DPW personnel are always ready to support and assist us when needed. And last, but not least, you the customers who continue to support us and our staff throughout the year.

Respectfully submitted,

Hancock Dump Committee

Clay Sherman John Jordan, Selectman

Denny Caldwell Kurt Grassett, DPW Director

George Salazar Karlene Embler



Northeast Resource Recovery Association, 2101 Dover Road, Epsom, NH 03234 Telephone: (603) 736-4401 or 1-800-223-0150 E-mail: info@nrra.net

Fax: (603) 736-4402 Web Site: www.nrra.net

Town of Hancock, NH

Congratulations for being such active recyclers!

Below please find information on the positive impact this recycling has had on your environment.

The recyclable materials listed below were sent to market to be remanufactured into new products through your non-profit recycling organization, the Northeast Resource Recovery Association.

Recyclable Material	Amount Recycled In 2015	Environmental Impact! Here is only one benefit of using this recycled material rather than natural resources (raw materials) to manufacture new products.
Aluminum Cans	6131 lbs.	Conserved enough energy to run a television for 624,135 hours!
Paper	119.08 tons	Saved 2024 trees!
Plastics	22660 lbs.	Conserved 16995 gallons of gasoline!
Steel Cans	3.9 gross tons	Conserved enough energy to run a 60 watt light bulb for 229,034 hours!
Tires	3.2 tons	Conserved 3.2 barrels of oil!

REPORT OF THE RECREATION COMMITTEE

In February 2015 the committee sponsored the Hancock Winter Frolic which included favorites such as sled box races and broomball. The weather was perfect, with plenty of snow for sledding. The Frolic also featured wonderful food and beverages from our local merchants – Fiddleheads, the Hancock Inn, The Hancock Market and the Church. Unfortunately, the 2016 Winter Frolic was cancelled due to a lack of winter. It's hard to run a box sled in the mud, although that would be fun.

Hancock Cal Ripken Youth Baseball enjoyed another fine season at Moose Brook field. Our Hancock youth combined with other ConVal players fielded four youth baseball teams this year from T-Ball to Majors, with ages ranging from 5 years old to 12 years old. Many volunteer coaches made this happen. We'd like to thank Melinda Houle, Jenn Sutton and John Reitnauer in particular for their time and energy this past season.

Summer Recreation camp was led again this year by Karen Plourde –thank you Karen! Attendance was somewhat improved over the prior year, but still low compared to what we've seen in the past. Low attendance is due to 'competition' from other towns, full day camps, and so many choices for children during the summer months. We'll continue to explore ways to improve its camp offerings.

Participation in our swim lessons at Norway Pond continues to be low, as well as overall attendance at the beach area. The geese didn't appear until later summer, so we can't blame them entirely. We are exploring ways to make Norway a more enjoyable place to come swim – looking at new docks, a new raft, getting some actual beach sand in there.

Hancock adult co-ed Softball had another fun season this year at Moose Brook field. The aging *Hancock Sledge Hammers* took the field most Friday nights through July and August and played until dark or until the mosquitos became unbearable. In all, there were about 25 different players that attended one game or another. Come on out and re-live your youth – games will start in early July, every Friday night.

In August, the committee sponsored several Old Home Day events, including a youth World Cup soccer game at Moose Brook and the 3 on 3 basketball tournament at HES. The friends of Hancock Baseball also grilled up Sausages, peppers and onions. Thank you Steve Coty, Matt Harris, Ed Suchocki and Dan Harper. And a special than you to the Daniels family for the opendoor policy to their house – we raided the kitchen for supplies that we forgot to bring...like butter, utensils, bowlsminor details..

Tennis Lessons were held at the Moose Brook courts again this year. Thank you to Emily Daniels and Kristen Harris for getting this great idea off the ground! Lessons were for adults this year, and we hope to expand on this program in 2016.

We plan on having lots of new activities in 2016 so please check the Recreation page on the Hancock website as well as the Hancock Happenings for more information. If you have any questions about the Hancock Recreation Committee or feedback on any of the programs please contact us at Recreation@Hancock.org.

REPORT OF THE WELFARE OFFICER

In New Hampshire, every town is required to have a welfare officer that is governed by state statute. The basic local welfare duty is described in RSA 165:1. Administering local welfare is a challenging endeavor with applicants seeking financial help with things such as stopping an eviction, keeping the lights and heat on, putting food on the table and many other basic needs. The applicants are required to complete an application form and provide all necessary information needed to make a determination of eligibility that is consistent with the town's welfare guidelines. The application process is very thorough assisted by the applicant's signed release form allowing for verification of the information provided. Any cash, real property and personal property as well as future assets (IRA's, retirement funds etc.) are included in consideration of the application. These assets must be depleted before any assistance is provided. Job searches are also required for those determined able to work. Local guidelines contain a standard of need which is a calculation of what the municipality determines is the actual cost of the basic necessities of life. In this way the needy of the community are assisted according to the law and the welfare budget is prudently managed.

In 2015, a total of \$13,697 was expended for welfare on behalf of qualified applicants. The budgeted figure was \$13,950 so the expenditures were under budget by \$253.00. Continued unemployment and under employment along with increases in fuel and utility costs have contributed to hardships for residents. RSA 165:28 requires that a lien is placed on real estate owned by any applicant covering the amount of any general assistance received when the property is sold. This year, the majority of assistance went towards housing. To apply for help with utility and heating costs, you can call Southern New Hampshire Services at the Peterborough office at 924-2243. For information regarding what other state or local resources are available or to request an application for assistance, you may contact the Town Office.

The Grapevine in Antrim and the River Center in Peterborough offer community members the opportunity of applying for any of the Family Assistance Programs (Food Stamp Benefits, Cash Assistance, Child Care Assistance, and Medical Assistance including Healthly Kids and Medical Coverage for Pregnant Women, Medicare Buy-In) and NH Department of Health and Human Services. NH EASY allows Internet access to trained and certified people at both locations. They will submit completed applications electronically to the Keene District Office along with a faxed or mailed signature page from the applicant. For additional information you can call the Grapevine at 588-2620 or the River Center at 924-6800.

Another initiative led by United Ways of New Hampshire is 2-1-1 NH which is an easy to remember telephone number that connects callers, at no cost, to information about critical health and human services available in their community. Residents in NH can contact 2-1-1 NH toll-free by dialing 2-1-1. This information is also available on our town website by clicking on Emergency Management.

Helping Hands is an important resource for anyone in town who needs assistance, but may not qualify for welfare under the Hancock Welfare Guidelines. The fund expends monies to help Hancock residents with food, rent, fuel oil electricity, repairs, Christmas gifts, medication and other expenses. A special thank you to the Hancock Woman's Guild, the Hancock Woman's Club, and to all of the over very kind donors who have given so generously to the Hancock

REPORT OF THE WELFARE OFFICE - PAGE TWO

Helping Hands Fund during the year. I would also like to thank the Divine Mercy Parish for all of their work in providing Easter and Thanksgiving Baskets to less fortunate Hancock residents and to the Hancock Market for their help throughout the year. Their generosity helped to make holidays better for some of our less fortunate Hancock families. Our community continues to be a place of caring and compassion.

Respectfully submitted,

Linda Coughlan Welfare Officer

REPORT OF THE HEALTH OFFICER

I would like to remind you of the town website under "Emergency Management" for which Jon Grosjean is the Director. Our Webmaster, Nahida has done a wonderful job compiling this website. You will also find many helpful and interesting topics such as "A Citizen's Guide to Best Practices of the 9-1-1 System", "Generator Safety", "211 New Hampshire", "Lyme Disease", and information on FEMA relative to preparing for emergencies. The Greater Monadnock Public Health Network (GMPHN) can also be found on the website. GMPHN is now using a free electronic messaging system called Nixle which allows direct communication with people who sign up to receive alerts via text message and/or email. The GMPHN started utilizing Nixle during Hurricane Irene to inform Monadnock residents about flood warnings in the region. They will also send alerts about other conditions in the area such as a tornado warning, public health emergency, shelters open during snow storms, etc.

Water testing kits can be requested at the DES website <u>www.des.nh.gov</u>. If you have difficulty working the website or don't have access to a computer, just stop by the office or give me a call and I would be happy to assist you in obtaining a test kit.

Again, I would like to thank the Deputy Health Officer, Charlie Stevenson, for always being cheerfully responsive to any requests that are made of him. We are very fortunate to have his services.

Respectfully submitted, Linda Coughlan, Health Officer

REPORT OF THE ZONING BOARD OF ADJUSTMENT

The Board of Adjustment is authorized to hear applications in the areas of: Special Exceptions, as specified in the Hancock Zoning Ordinance, Variances and Appeals from Administrative Decisions.

In 2015, the following appeals were heard at a public hearing:

Special Exce	eptions Granted:
Jean-Pierre Bernier Article 15.6.9 Home Based Business	February 11 th , 2015
Lisa Mann	
Richard Clason	April 8 th , 2015
Joe and Elaine Cummings	July 8 th , 2015
Albert E.Pels, James D. Pels and Diane Systro Article 15.6.8.1 Frontage	
Peter Cummings. Article 5.6.3.2 Side and Rear Setback in the R	es Granted:
Richard Clason	April 8 th , 2015 Accessory Apartment
Sharon Cargill-Tyniec	May 13 th , 2015
Peter and Ann Coffin	August 26 th , 2015 and Rear Setbacks in the Rural District
Marie and Bob Fogg	
Equitable Waiver of D	imensional Requirements
Leonard and Sara Dowse	July 29 th , 2015
Alison Rossiter, Chair	Jon Grosjean
Hunt Dowse, Vice-Chair	Jeff Reder
Dave Carney, Alt	Linda Renna

Thomas Shevenell, Select Board Liaison

Laurie Bryan, Alt

REPORT OF HCS – HOME HEALTHCARE, HOSPICE & COMMUNITY SERVICES TO THE TOWN OF HANCOCK

In 2015, Home Healthcare, Hospice and Community Services (HCS) continued to provide home care and community services to the residents of Hancock. The following information represents HCS's activities in your community over the past twelve months.

Service Report

Services Offered	Services Provided
Nursing	477 Visits
Physical Therapy	164 Visits
Occupational Therapy	45 Visits
Medical Social Work	72 Visits
Outreach	1 Visit
Home Health Aide	113 Visits
Chronic Care	311 Hours
Health Promotion Clinics	3 Clinics

Total Unduplicated Residents Served with home care services: 69

Hospice services, Healthy Starts, prenatal and well child services and geriatric care management services are also available to residents. Town funding partially supports these services.

Financial Report

The actual cost of all services provided in 2015 with all funding sources is \$171,652.00. These services have been supported to the greatest extent possible by Medicare, Medicaid, other insurances, grants and patient fees. Services that were not covered by other funding have been supported by your town.

For 2016, we recommend an appropriation of \$2,500.00 to continue to be available for home care services in Hancock.

Thank you for your consideration and support of home care health services.

For information about services, residents may call (603)532-8353 or visit www.HCSservices.org.

REPORT OF MONADNOCK FAMILY SERVICES For the year ended June 30th, 2015

Monadnock Family Services provided the following services to your town's residents this last

Number of residents treated:	19
Children:	4
Adults:	11
Seniors:	4
Total number of appointments provided for the above residents:	241
Percentage of payments received for services:	65%
Discounts based on a resident's ability to pay and other discounts:	\$8,531.00
In addition to the above discounts,	
Current outstanding and uncollectible resident balances:	\$6,491.00

			Land		Building	Total
Property Owner	Map & Lot	Acres	Value		Value	Assessment
10 SUNSET LANE IRR.TRUST	U02-0015-0000	1.800	56,600		218,300	274,900
17 MAIN STREET, LLC	U04-0010-0000	0.400	95,000		219,100	314,100
ABORN, RICHARD M.	R03-0007-0000	5.000	63,000		119,600	182,600
ACHILLE FAMILY GST EXEM TRST	R07-0015-0000	13.000	3,778	CU	Ō	3,778
ADAMS, EDWIN E. & NANCY D.	U08-0016-0000	3.000	334,000		206,600	540,600
ADAMS, ERNEST A. & NANCY P.	R09-095B-0000	5.820	64,600		105,400	170,000
ADAMS, ERNEST A. & NANCY P.	R15-0030-0000	64.060	89,358	CU,REC	106,400	195,758
ADAMS, ERNEST A. & NANCY P.	R15-030A-0000	4.330	100	CU,REC	0	100
ADAMS, ERNEST A. & NANCY P.	R15-030B-0000	4.030	93	CU,REC	0	93
ADAMS, ERNEST A. & NANCY P.	R15-030C-0000	4.070	94	CU,REC	0	94
ADAMS, III CHRISTOPHER H	U04-0055-0000	0.900	54,600		122,400	177,000
ADAMS, NANCY P. & ERNEST A.	U04-0076-0000	0.740	107,200		374,500	481,700
ADAMS, RICHARD & MARIANNE	R15-030D-0000	6.902	64,100		97,400	161,500
AINSLIE, JASPER & MARCY	R09-0042-0000	3.270	59,500		232,900	292,400
AKERLEY, KEITH	U02-0022-0000	2.000	98,300		284,500	382,800
AKERLEY, KEITH	U05-008A-0000	0.920	49,200		0	49,200
ALDRICH, ERIC & ADINE	R03-0009-0000	5.140	63,300		129,100	192,400
AMES, DOREEN J. TRUST	R11-0061-0000	4.000	61,000		312,400	373,400
ANDERSON, DAVID R. & KATHERINE	U03-0007-0000	0.600	50,700		177,800	228,500
ANDERSON, PETER & SARAH	U10-0003-0000	2.000	54,300		325,500	379,800
ANGHINETTI, DAVID P.	R06-0047-0000	5.170	63,300		60,600	123,900
APPLE ROCK TRUST	R06-0011-0000	10.800	1,101	CU.CE	0	1,101
APPLE ROCK TRUST	R06-0049-0000	18.420	61,151	CU,REC,CE	222,400	283,551
AUDUBON SOCIETY OF NH	R14-006A-0000	60.800	2,941	CU,CE	0	2,941
AUDUBON SOCIETY OF NH	R14-013A-0000	46.700	2,359	CU,CE	0	2,359
AUTH, MARGARET L.	U03-0014-00B1	1.000	24,800	00,02	111,700	136,500
AUTH, MARY ANN AUTH TRUSTEE	R02-0051-0000	8.371	64,100		241,800	305,900
BACON, MICHAEL & MORAN, JUDY	R10-0013-0000	12.000	52,915	CU,REC	115,200	168,115
BADDOUR, FREDERICK & ANNETTE	U16-0005-0000	1.300	68,100	00,1120	247,500	315,600
BADDOUR, RAYMOND F. & ANNE B.	U16-0009-0000	0.900	758,300		216,600	974,900
BAIRD, KAREN R. REV TRUST	R01-040B-0000	2.100	57,200		139,400	196,600
BAKER, DUDLEY M.	U09-0020-0000	12.710	61,200		101,400	162,600
BAKER, DUDLEY M., III & JEANET	R02-001A-0000	3.400	54,800		0	54,800
BAKER, DUDLEY M., III & JEANET	R02-002A-0000	19.060	122,392	CU	232,200	354,592
BAKER, DUDLEY M., III & JEANET	R06-0007-0000	27.000	57,292	CU	9,000	66,292
BAKER, DUDLEY M., III & JEANET	R08-027A-0000	4.000	92,900		31,900	124,800
BALL, MIKE AND LORETTA	R10-0010-0023	0.000	02,000		3,300	3,300
BALL, THOMAS W. & MARY M.	U04-0015-0000	0.600	53,400		206,000	259,400
BALLARD, MELISSA D.	U08-0009-0000	1.480	56,000		84,000	140,000
BAMFORD, THOMAS L.	R02-0019-0000	4.100	1,746	CU	04,000	1,746
BAMFORD, THOMAS L.	R02-0013-0000	8.000	1,075	CU	0	1,075
BAMFORD, THOMAS L.	R02-0026-0000	14.000	65,059	CU	320,800	385,859
BAMFORD, THOMAS L.	R02-0027-0000	1.100	49	CU	0	49
BAMFORD, THOMAS L.	R02-0027-0000	74.000	63,110	CU	92,200	155,310
BARILANI, KAREN	R09-0094-0000	4.100		CO	192,200	250,700
	R02-0094-0000		58,500			
BARNES, CHRISTOPHER & KATHARINE		8.300	66,800		154,300	221,100
BARRETT, ELAINE REV TRUST	R09-0040-0000	3.600	60,200		239,400	299,600
BARRY, MARK D. & ALBRIGHT, C.	U06-0009-0000	3.090	14,600	CHEC	190,000	14,600
BARRY, MARK D. & ALBRIGHT, C.	U07-011A-0000	11.000	57,766	CU,REC	180,000	237,766
BATES, THOMAS F. & MARYANNE	R09-0044-0000	3.513	60,000		215,800	275,800
BEAME, JULIA A. & COPE, DAVID	R11-0032-0000	4.500	62,000		208,700	270,700
BEARSE, FRANCIS REV LIV TRUST	R07-0002-0004	5.400	61,100		26,700	87,800
BEDARD, DAVID L. & KERRY LOCKE	R11-0021-0000	7.700	68,400		283,800	352,200

			Land		Building	Total
Property Owner	Map & Lot	Acres	Value		Value	Assessment
BEDARD, MEGHAN & ERIC	R07-0033-0000	0.900	54,500		74,100	128,600
BEESON, ROBERTA J.	R06-0050-0000	2.000	57,000		98,700	155,700
BEGUIN, ELLEN K.	R01-0050-0000	4.073	61,100		134,300	195,400
BELAND, GERRY	R10-0010-0013	0.000	0		7,000	7,000
BELL, BENJAMIN F., TRUSTEE	U01-0031-0000	1.500	56,000		194,800	250,800
BELL, BENJAMIN F., TRUSTEE	U14-0004-0000	2.700	770,300		77,500	847,800
BELL, RICHARD B.& ROBERTA I.	R08-0025-0000	2.200	84,200		87,700	171,900
BELTZ, GERALD A. & BARBARA S.	U10-0008-0000	4.400	61,800		193,800	255,600
BENNETT, DEAN W. & JEAN E.	R11-0042-0000	3.989	61,000		153,200	214,200
BENNETT-TRUSTEE, NANCY	R11-0019-0000	4.300	61,600		149,300	210,900
BERNIER, JEAN-PIERRE & KRISTEN	R11-0046-0000	5.790	64,600		116,800	181,400
BERNIUS, LYLE D.	R07-0049-0000	4.400	103,100		252,900	356,000
BERRY, ELIZA & JUSTIN	R15-0011-0000	1.100	55,200		112,100	167,300
BERUBE, JOSEPH & SUSAN	R09-019A-0013	3.800	80,600		0	80,600
BICKFORD, LAWRENCE A. & HELENE	R11-005A-0000	4.500	62,000		141,600	203,600
BILLINGS, BENJAMIN WILLARD	R06-004B-0000	1.600	38,700		8,200	46,900
BILLINGS, PETER FAYSSOUX	U04-0044-0000	1.200	55,400		169,600	225,000
BLAIR, DAVID H. & LINDA M.	R03-0011-0000	0.600	26	CU,REC,CE	0	26
BLAIR, DAVID H. & LINDA M.	R03-0032-0000	48.900	1,411	CU,REC,CE	0	1,411
BLANCHETTE, ALBERT & VIRGINIA	U02-0009-0000	1.300	55,600		154,100	209,700
BLANCHETTE, MICHAEL & HOLLY	R09-0021-0000	4.000	61,000		261,500	322,500
BLANCHETTE, SUSAN & DAVID.	R07-0028-0000	4.400	61,800		121,200	183,000
BLEICKEN, KURT D. & JANET H.	R11-0037-0000	4.600	62,200		246,900	309,100
BLICKER, CARL V. & LINDA B.	R10-030A-0000	5.250	230	CU,REC	0	230
BLICKER, CARL V. & LINDA B.	U05-0014-0000	9.880	100,078	ĊU	405,700	505,778
BOHN, RUTH TRUSTEE	R11-0062-0000	4.000	61,000		215,200	276,200
BOLAND, CAROLYN G.	U07-0004-0000	3.800	55,600		0	55,600
BOLDUC, PHILLIP & SUZANNE	U10-0009-0000	0.750	53,800		77,700	131,500
BOLTON, WILLIAM W. & DIANNE C.	R08-0044-0000	0.700	23,700		0	23,700
BOLTON, WILLIAM W. & DIANNE C.	R08-0071-0000	2.000	57,000		189,500	246,500
BONVIE FAMILY REVOCABLE TRUST	R07-0018-0000	7.260	62,500	CU	22,100	84,600
BONVIE FAMILY REVOCABLE TRUST	R07-0019-0000	5.552	56,423	CU	321,300	377,723
BONVIE FAMILY REVOCABLE TRUST	R07-019A-0000	56.508	53,424	CU,REC	0	53,424
BOOTH, JENNIFER	R11-0067-0000	5.300	63,600		162,900	226,500
BORESKE-JR., JOHN R. & SIRI	R12-0003-0000	7.100	67,200		216,000	283,200
BOSTON & MAINE RAILROAD	R03-0005-0000	1.000	12,500		0	12,500
BOSTON & MAINE RAILROAD	R03-0040-0000	9.000	14,100		0	14,100
BOSTON & MAINE RAILROAD	R09-0006-0000	10.000	17,000		0	17,000
BOSTON & MAINE RAILROAD	R09-0080-0001	7.770	15,500		0	15,500
BOSTON & MAINE RAILROAD	U07-0013-0000	2.700	13,400		0	13,400
BOSTON AND MAINE RAILROAD	R03-0080-0001	7.770	50,000		0	50,000
BOSTON UNIVERSITY	R02-0039-0000	127.000	176,000		0	176,000
BOSTON UNIVERSITY	R02-0040-0000	37.000	117,600		1,521,000	1,638,600
BOSTON UNIVERSITY	R02-0041-0000	27.000	102,800		319,200	422,000
BOSTON UNIVERSITY	R02-0043-0000	197.000	206,800		0	206,800
BOSTON UNIVERSITY	R02-039A-0000	0.000	0		107,300	107,300
BOTT, DAVID R., JR.	R02-0032-0000	30.000	764	CU,REC	0	764
BOTT, DAVID R., JR.	R02-0047-0000	4.000	58,300	·	80,400	138,700
BOTT, PETER	U02-0024-0000	0.700	94,200		141,500	235,700
BOWEN, DOUGLAS & BARBARA	R09-086C-0000	6.650	66,300		58,600	124,900
BOWERS, DAVID W., TRUSTEE	U01-0030-0000	2.187	57,400		214,700	272,100
BRADLEY, JOHN H.	U02-025A-0000	2.860	91,200		0	91,200
BRADY, SETH R. & ROBYN M.	R01-0029-0000	2.600	58,200		197,600	255,800
			, ,		.,	

Proporty Owner	Man 9 Let	Aoroa	<u>Land</u> Value		Building	Total
Property Owner BREWSTER, ANNE C.	Map & Lot R10-0011-0000	<u>Acres</u> 20.000	867	CU,REC	<u>Value</u> 0	Assessment 867
BRIGGS, ELEANOR	R04-0007-0000	19.000	594	CU	0	594
BRIGGS, ELEANOR	R04-0010-0000	40.000	1,000	CU,REC	0	1,000
BRIGGS, ELEANOR	R04-0013-0000	26.000	742	CU	0	742
BRIGGS, ELEANOR	R04-0015-0000	175.000	5,843	CU,REC	0	5,843
BRIGGS, ELEANOR	R04-0016-0000	7.500	188	CU,REC	0	188
BRIGGS, ELEANOR	R05-0001-0000	66.000	4,396	CU	0	4,396
BRIGGS, ELEANOR	R05-0002-0000	24.000	577	CU	0	577
BRIGGS, ELEANOR	R05-0003-0000	62.000	1,914	CU	0	1,914
BRIGGS, ELEANOR	R05-0004-0000	47.000	1,258	CU	0	1,258
BRIGGS, ELEANOR	R05-0005-0000	73.000	2,268	CU	0	2,268
BRIGGS, ELEANOR	R05-0006-0000	81.000	2,410	CU	0	2,410
BRIGGS, ELEANOR	R05-0008-0000	102.000	2,024	CU	0	2,024
BRIGGS, ELEANOR	R05-0009-0000	119.000	2,361	CU	0	2,361
BRIGGS, ELEANOR	R05-0010-0000	47.000	2,235	CU	0	2,235
BRIGGS, ELEANOR	R05-0011-0000	120.000	2,559	CU	0	2,559
BRIGGS, ELEANOR	R05-0012-0000	145.000	3,647	CU	0	3,647
BRIGGS, ELEANOR	R05-0013-0000	100.000	3,219	CU	0	3,219
BRIGGS, ELEANOR	R05-0014-0000	40.000	1,822	CU	0	1,822
BRIGGS, ELEANOR	R06-0034-0000	1.100	47,000	CU	75,200	122,200
BRIGGS, ELEANOR	R06-0034-000A	15.000	57,306		521,600	578,906
BRIGGS, ELEANOR	R06-0037-0000	18.000	562	CU	0	562
BRIGGS, ELEANOR	R06-0041-0000	15.000	839	CU	0	839
BRIGGS, ELEANOR	R11-0002-0000	171.000	4,935	CU,REC	0	4,935
BRIGGS, ELEANOR	R11-0003-0000	47.000	1,031	CU	0	1,031
BRIGGS, ELEANOR	R11-0004-0000	42.000	1,313	CU	0	1,313
BRIGGS, ELEANOR	R12-0001-0000	121.400	3,211	CU	0	3,211
BRIGGS, ELEANOR	R12-0006-0000	1.300	121	CU	0	121
BRIGGS, ELEANOR	R12-0012-0000	49.000	1,735	CU	0	1,735
BRIGGS, ELEANOR	R12-0013-0000	118.000	3,634	CU	0	3,634
BRIGGS, ELEANOR	R12-0014-0000	44.000	2,687	CU	0	2,687
BRIGGS, ELEANOR	R12-0015-0000	215.000	5,336	CU	0	5,336
BRIGGS, ELEANOR	R12-0016-0000	91.000	2,583	CU	0	2,583
BRIGGS, ELEANOR	R12-0018-0000	89.000	2,568	CU	4,400	6,968
BRIGGS, ELEANOR	U11-0001-0000	11.800	9,126	CU	15,900	25,026
BRIGGS, ELEANOR	U11-0002-0000	34.000	1,226	CU	0	1,226
BRIGGS, ELEANOR	U12-0003-0000	44.000	1,482	CU	0	1,482
BRIGGS, ELEANOR	U13-0015-0000	131.000	4,350	CU	0	4,350
BRIGGS, ELEANOR	U14-0008-0000	62.100	4,125	CU	0	4,125
BRIGGS, ELEANOR	U15-0001-0000	46.300	780,730	CU	138,100	918,830
BRIGGS, ELEANOR	U16-0001-0000	17.000	1,584	CU	0	1,584
BRIGGS, ELEANOR	U16-0013-0000	0.200	253,300		0	253,300
BRIGGS-TRUST, PATRICIA A.	R07-0020-0000	0.700	53,500		201,300	254,800
BRINGOLF-TRST., REGINA	U09-0006-0000	0.300	101,200		153,000	254,200
BRITTON, ROBERT E., TRUSTEE	R09-058A-0000	4.010	61,000		280,600	341,600
BRODERICK, RICHARD E.& DEBRA A	R09-0051-0000	4.493	62,000		138,500	200,500
BROOKS FOREST LLC.	R08-0070-0000	8.500	69,900		0	69,900
BROOKS, BARRY C.	U04-0028-0000	0.300	90,000		266,000	356,000
BROOKS, ROBERT S. & SANDRA	R09-0073-0000	2.000	57,000	011577	113,100	170,100
BROOKS, ROBERT S. & SANDRA	R09-0074-0000	10.300	274	CU,REC	0	274
BROWN, JEFFREY S.	R09-0092-0000	1.270	50,500		0	50,500
BROWN, JEFFREY S.	U01-0024-0000	23.500	129,828	CU,REC	219,400	349,228
BROWN, JEFFREY S.	U01-0027-0000	0.700	38	CU,REC	0	38
BROWN, JULIE T. & PHILLIP A.	R09-004A-0000	22.100	59,494	CU,REC	171,900	231,394

			Land		Building	Total
Property Owner	Map & Lot	Acres	Value		Value	Assessment
BROWN, LEE & DUBERSTEIN, LARRY	R15-0014-0000	0.070	1,100		0	1,100
BROWN, LEE & DUBERSTEIN, LARRY	R15-0029-0000	7.000	108,300		97,800	206,100
BROWN, LONNY J. & PALI, PADMA	R06-0002-0000	31.500	58,214	CU	143,800	202,014
BROX INDUSTRIES, INC.	R13-0011-0000	19.000	73,900		0	73,900
BROX INDUSTRIES, INC.	R13-0012-0000	9.000	65,800	•	0	65,800
BROX INDUSTRIES, INC.	R13-0021-0000	45.000	101,700		0	101,700
BRUDER, CHARLES F. & RITA	R11-0063-0000	4.000	102,300		246,600	348,900
BRYAN, ARTHUR L.& ISABEL	R09-0001-0000	26.050	95,863	CU,REC,CE	36,000	131,863
BRYAN, ARTHUR L.& ISABEL	R10-0029-0000	22.650	59,899	CU,REC,CE	306,100	365,999
BRYER, AARON	R07-0002-0001	43.900	55,298	CU,REC	98,700	153,998
BRYER, AARON & CHRISTINE	R07-0002-0003	5.200	49,700		125,300	175,000
BRYER, ROBERT & JERILYN	R07-055A-0000	6.730	66,500		214,000	280,500
BUNCE, JOHN, & REED, BAUER	R12-0007-0000	5.000	90,500		140,000	230,500
BUNKER, CYNTHIA	R01-0049-0000	2.400	57,100		84,300	141,400
BUONANNO, JANET A.	R08-0041-0000	1.200	55,400		90,300	145,700
BURCHARD, GAYLE B.	R04-0003-0000	1.700	51,400		202.700	51,400
BURKE, KEITH R. & SUSAN J	R08-0031-0000	4.300	102,900		202,700	305,600
BURKE, MIKE AND KELLY	R10-OO10-0039	0.000	0	OH	6,500	6,500
BURT, JAMES H.	R13-0003-0000	51.828 1.500	2,424	CU	203,900	2,424
BUTLER, LISA, TRUSTEE	U04-0017-0000		166,000			369,900
BYRNES, LUCILLE	R07-0014-0000 R09-020A-0000	3.500	60,000		134,700	194,700 196,900
CALMED CATHLEEN & MEDDITT B		7.140 22.000	67,300	CLUBEC	129,600	•
CALMER, CATHLEEN & MERRITT, P. CAMBAL-HAYWARD, FRED & CATHERI	R12-0022-0000 R11-0059-0000	4.000	55,990 56,000	CU,REC	134,400	190,390 56,000
CAMBAL-HAYWARD, FRED & CATHERI	R11-0059-0000	4.000	102,300		325,700	428,000
CAMPBELL-TRUST, BARBARA A.	R15-0016-0000	19.000	61,692	CU	274,600	336,292
CAMPBELL-TRUST, BARBARA A.	R15-0018-0000	252.300	8,002	CU,REC	0	8,002
CAMPBELL-TRUST, BARBARA A.	R15-0019-0000	39.500	1,734	CU,CE	0	1,734
CAMPBELL-TRUST, BARBARA A.	R15-0021-0000	3.200	115	CU	0	115
CARLSON, JOHN, JR. ET AL	R09-0039-0000	3.700	60,400	00	201,400	261,800
CARNEY, DAVID M. & H. LAUREN	U01-0003-0000	3.000	94,800		358,500	453,300
CARR, CHRISTOPHER J. & CATHY	R09-020B-0000	6.860	66,700		131,400	198,100
CARTMELL, JANE T.	R07-0031-0000	9.800	4,173	CU	0	4,173
CARTMELL, JANE T.	R07-0036-0000	12.100	126,941	CU	260,100	387,041
CASKEY, JANICE E.	U01-0026-0000	0.690	120,300		330,200	450,500
CASS, ERNEST C. & NATALIE W.	U03-0001-0000	0.400	51,800		130,400	182,200
CASS-HEATLEY REVOCABLE TRUST	U04-0077-0000	0.500	100,000		177,000	277,000
CASSIDY, NEVAN P.	R09-0049-0000	5.289	58,600		0	58,600
CASSIDY, NEVAN P.	R09-020G-0000	8.100	63,700		231,900	295,600
CATON, EVA.C.	R06-0059-0000	1.100	55,200		126,600	181,800
CAVERLY, RALPH A. & BARBARA E.	R09-0088-0000	3.000	53,500		220,500	274,000
CAVERLY, RALPH A. & BARBARA E.	R09-088A-0000	7.930	62,500		5,900	68,400
CECIL B. LYON IRREVOCABLE TRST	R06-0025-0000	1.300	35,600		0	35,600
CECIL B. LYON IRREVOCABLE TRST	R06-0029-0000	16.600	299	CU	0	299
CERNOTA, ARTHUR J., TRUSTEE	R09-0075-0000	72.000	72,031	CU	158,400	230,431
CERNOTA, ARTHUR J., TRUSTEE	R09-0076-0000	33.630	54,439	CU	100,200	154,639
CERNOTA, ARTHUR J., TRUSTEE	R09-0082-0000	62.000	4,074	CU	0	4,074
CHABOT, PIERRE & DEBORAH	R10-001A-0000	15.900	57,831	CU,REC	187,900	245,731
CHAMBERLAIN, EDWARD & LOUIS	R01-0025-0000	9.000	70,800		14,000	84,800
CHAMBERLAIN, EDWARD, JR.	R01-0026-0000	1.000	55,000		25,100	80,100
CHAMBERLIN, DAVID E.& MUNRO, J	R06-0054-0000	4.000	61,000		139,800	200,800
CHANDLER, ALAN & SHIRLEY	R02-0002-0000	8.580	136,000		303,100	439,100
CHANDLER, MARSHALL & KIMBERLY	R11-0020-0000	4.300	61,600		143,000	204,600

			Land		Building	Total
Property Owner	Map & Lot	Acres	<u>Value</u>		Value	Assessment
CHANDLER/LESLIE HARTWELL, JOEL	R06-0001-0000	2.000	46,000		93,700	139,700
CHARRON, JEREMY & SIOBHAN	R08-079A-0000	3.640	60,300		226,400	286,700
CHENOWETH, JAMES H. & DENISE	R09-0048-0000	5.345	105,000		161,000	266,000
CHERWIN, DAVID & DIANE	R10-0004-000A	35.420	60,629	CU	229,900	290,529
CHEVIOT, ROBERTA	U03-008B-0000	0.240	46,200		206,300	252,500
CHEVIOT, TIMOTHY & ROBERTA	R11-0058-0000	3.920	121,300		323,500	444,800
CHICKERING, PERI A	R11-0012-0000	54.000	58,346	CU	205,700	264,046
CHIQUOINE, KENNETH & SELINDA	U16-0014-0000	0.700	725,000		199,900	924,900
CHISLETT, MYLES G. & LORRAINE	R09-0012-0000	0.170	29,400		64,500	93,900
CHOATE, TERRY L. & CYNTHIA S.	R09-059A-0000	5.300	63,600		192,000	255,600
CHRISTGAU, BENJAMIN & JUNIPER	R07-055D-0000	13.750	52,091	CU,REC	126,400	178,491
CHRISTOPHERS, ROBERT	R10-0010-0047	0.000	0		1,300	1,300
CHRISTOPHERS, SCOTT & KERRY	R10-0010-0000	50.000	87,336	CU,REC	401,100	488,436
CHURCHFIELD, ROBERT, JR.	R03-0039-0000	20.000	54,903	CU	124,600	179,503
CIARDELLI, MATTHEW TRUSTEE	U16-0010-0000	1.000	775,000		83,300	858,300
CIVITELLA, JENNIFER & ANTHONY	R02-046A-0000	22.620	49,286	CU	226,500	275,786
CLAFLIN, KERNAN M. & DEBORAH A	R09-085C-0000	5.850	62,000		158,400	220,400
CLARK, FRANCELIA MASON	R12-0008-0000	5.700	91,900		176,000	267,900
CLARK, FRANCELIA MASON	R12-0010-0000	66.000	5,180	CU,CE	0	5,180
CLASON, RICHARD C. & JEAN H.	U04-0053-0000	0.800	54,200		161,900	216,100
CLAY, BERNARD J., JR.	U06-0001-0000	4.000	44,600		91,200	135,800
CLEMENT, KAREN	U13-0014-0000	9.300	967,500		127,800	1,095,300
CLEVELAND, TODD D & MORGAN P.	R07-0034-0000	3.600	60,200		234,400	294,600
CLOSTER, CATHERINE C.	R10-0028-0000	2.590	58,200		239,600	297,800
COCHRANE, DOUGLAS G. & ELEANOR	R01-0011-0000	12.000	58,720	CU	228,800	287,520
COCHRANE, DOUGLAS G. & ELEANOR	R01-0034-0000	25.000	3,882	CU	0	3,882
CODMAN, MICHAEL	R13-0015-0000	4.300	56,100		87,900	144,000
CODMAN, ROBERT & LAWLER, JILL	R06-0060-0000	0.700	53,500		114,200	167,700
COFFIN, JARVIS G. III & MARCIA	R12-010A-0000	4.010	80,300		174,400	254,700
COFFIN, PETER B. & ANN R.	U07-0015-0000	0.060	1,200		0	1,200
COFFIN, PETER B. & ANN R.	U07-0017-0000	1.100	55,200		235,400	290,600
COFFINN VENTURES,LLC	U04-0001-0000	0.800	109,000		973,200	1,082,200
COLE, PHILIP B. & DONNA M.	U07-0006-0000	11.930	57,893	CU	137,300	195,193
COLL, MATTHEW P. & JAMIE	R01-046A-0000	7.440	67,900		140,200	208,100
COLLARD, CYNTHIA & MARCEL	R01-0027-0000	14.000	1,218	CU,CE	0	1,218
COLLARD, CYNTHIA & MARCEL	R01-0030-0000	11.500	311	CU,CE	0	311
COLLARD, CYNTHIA & MARCEL	R01-0031-0000	0.900	24	CU,CE	0	24
COLLARD, CYNTHIA & MARCEL	R01-0032-0000	7.800	211	CU,CE	1,200	1,411
COLLARD, CYNTHIA & MARCEL	R01-0033-0000	63.500	62,864	CU,CE	168,700	231,564
COLLINS, JOHN & NILFA	R07-0006-0000	4.100	61,200		187,000	248,200
COLWELL, CHRISTOPHER & SUSAN	U16-0004-0000	1.400	63,300		1,000	64,300
COMSTOCK/V.ASLAN-TRSTS., D.L.	U16-0016-0000	0.910	760,000		145,000	905,000
CONDON, SCOTT W.	R08-034A-0000	5.080	55,000		74,300	129,300
CONNOLLY, MICHAEL J. & DIANNE	R10-0024-0000	6.630	66,300		226,400	292,700
CONNOLLY, MICHAEL J. & DIANNE	R10-024A-0000	2.620	5,200		0	5,200
CONREY, CATHERINE	R08-0081-0000	1.600	56,200		133,100	189,300
CONSTANTINE, LAURA TRUSTEE	R08-0084-0000	16.629	55,789	CU,REC	4,200	59,989
COOKE, MICHAEL C.	R07-0040-0000	8.000	69,000		248,000	317,000
COPELAND, JUDITH	U01-0033-0000	1.570	97,400		199,000	296,400
COPELAND, JUDITH	U02-0025-0000	0.610	43,800		200	44,000
CORDATOS, JULIE A.	R09-095A-0000	2.050	54,400		68,300	122,700
CORDELLE, GUY & DIANE M.	R07-029A-0000	4.000	58,300		159,100	217,400

			Land		Building	Total
Property Owner	Map & Lot	Acres	Value		Value	Assessment
COTY, STEVEN J.& STEELE, DONNA	R16-0020-0000	6.000	62,300		108,200	170,500
COUGHLAN, LINDA E:	U02-0007-0000	2.000	57,000		87,000	144,000
COUSINS, KATHERINE R.	U04-0048-0000	0.900	54,600		117,400	172,000
COVINGTON, MARY W.	U04-0038-0000	0.740	51,300		182,900	234,200
COYNE, JONATHAN M. & DEBRA WHI	R09-0018-0000	2.000	48,800	0.1	249,100	297,900
CROSS, CHAD G.	R15-002B-0000	17.490	57,878	CU	206,500	264,378
CROWELL, JOHN T.	R11-0048-0000	4.000	61,000		128,700	189,700
CUMMINGS, JOSEPH D. & ELAINE A	U04-0033-0000	0.400	95,000		174,100	269,100
CUMMINGS, PETER C.	U03-0012-0000	0.600	50,700		66,700	117,400
CUNNINGHAM, DAVID A. & JOAN L.	U01-008A-0000	1.750	56,500	CH BEC CE	140,300	196,800
CUNNINGHAM, J. SCOTT & KIM W.	R04-0005-0000	153.000 6.800	59,393	CU,REC,CE	178,300	237,693
CURRAN, JAMES C. & MARY G.	R06-0024-0000	0.700	61,100		174,100	235,200
CUTTER, DAVID CUTTER, TERRY S. & SHELLEY T.	R07-0035-0000 R14-0015-0000	36.000	11,900 1,983	CU	0	11,900 1,983
CYPHER, ROBERT M. & MARIBEL A.	R08-0055-0000	30.000	127,211	CU,REC	290,700	417,911
CZARKOWSKI, NANCY	R06-044A-0000	4.090	61,200	CO,REC	127,300	188,500
CZEKANSKI, ANTOINETTE	U16-0017-0000	2.800	811,000		91,300	902,300
DALOZ, CHARLES R.	R01-0036-0000	28.000	1,254	CU,REC	0	1,254
DALRYMPLE, KEITH P. & HEATHER A	R02-0049-0000	4.000	61,000	00,1120	247,400	308,400
DALTON, WILLIAM K. & ELLEN M.	R09-0056-0000	2.800	53,600		247,400	53,600
DALTON, WILLIAM K. & ELLEN M.	R09-056A-0000	1.600	56,200		246,600	302,800
DALY LAND TRUSTS	R07-0011-0000	5.898	793	CU	0	793
DALY LAND TRUSTS	U10-012A-0000	56.400	8,759	CU	0	8,759
DAMATA, MARK P. & HEATHER L.	R08-0037-0000	1.140	55,300		95,900	151,200
DANIEL WEBSTER COUNCIL	U07-0005-0000	3.000	6,000		0	6,000
DANIELS, EMILY & SCOTT	U04-0078-0000	0.300	90,000		289,800	379,800
DANIELS, JR. ALEXANDER E. & PAU	R02-0014-000A	5.240	58,000		245,100	303,100
DANIELS-TRUSTEE, DELIA N.	U01-0015-0000	2.200	57,400		144,400	201,800
DAVENPORT, GLENN SUYDAM, TRUST	R13-0004-0000	1.200	149	CU,REC,CE	0	149
DAVENPORT, GLENN SUYDAM, TRUST	R13-0010-0000	10.000	1,289	CU,REC,CE	0	1,289
DAVENPORT, GLENN SUYDAM, TRUST	R13-0023-0000	39.000	62,754	CU,REC,CE	114,600	177,354
DAVIS, KENNETH H. SR.	U07-001A-0000	2.000	57,000		58,300	115,300
DAVIS, SUSAN & ALLGOOD, DONALD	U02-0012-0000	1.860	56,700		130,300	187,000
DAVISON, JEFFREY T. & TARA B.	R01-015C-0000	6.860	66,700		242,000	308,700
DAVY, JOHN L.	R01-0013-0000	15.000	82,200		143,200	225,400
DEAN, MAYBELLE, REV TRUST	R07-0054-0000	2.300	57,600		295,800	353,400
DEBEM, ELIZABETH	R07-0027-0000	14.450	59,892	CU,REC	923,700	983,592
DELL, PAUL & JENNIFER	R09-085B-0000	6.490	121,000		668,200	789,200
DELUCIA, JOHN & JOANNE	R06-0046-0000	4.000	61,000		370,900	431,900
DEVLIN, ADAM	R15-0025-0000	6.670	50,381	CU	123,600	173,981
DEVLIN, ADAM	R15-0025-0001	6.870	1,067	CU	0	1,067
DEXTER, JUDSON CAMERON & EMILY	U04-0021-0000	0.330	51,000		157,600	208,600
DICICCO, HARRIET F.C.K.	R07-0056-0002	4.000	61,000		173,600	234,600
DILLON, ANN TRUSTEE	R01-0014-0000	1.800	51,600		0	51,600
DILLON, ANN TRUSTEE	R01-0019-0000	6.800	473	CU,REC	0	473
DILLON, ANN TRUSTEE	R01-0020-0000	20.100	61,860	CU,REC	128,300	190,160
DILLON, ANN TRUSTEE	R01-020A-0000	1.400	300	011.050	0	300
DILLON, ANN TRUSTEE	R01-020B-0000	23.240	458	CU,REC	0	458
DILLON, ANN TRUSTEE	R01-020C-0000	98.870	1,997	CU,REC	0	1,997
DILLON, ANN TRUSTEE	R01-020D-0000	1.100	22	CU,REC	151 600	22
DINERSTEIN, ELLEN	R01-051E-0000	4.060	61,100		151,600	212,700
DIXON, JEFFREY & MARSHA DODGE, PHILIP & MEGAN	R02-050A-0000	5.610	64,200		325,400	389,600
DODGE, FRILIP & WIEGAN	R09-0025-0000	4.500	60,600		169,100	229,700

Property Owner				Land		Building	Total
DOMINGUE MICHAEL & CAROL H				Value			
DONOVAN, JAIME	DOMINGUE, MICHAEL A. & CAROL H						•
DORAN, DALE E. & DONNA L.	•						
DOW, EVERETT L. U02-0004-0000 1-500 56,000 99,200 155,200 DOW, EVER LEONARD H. JR. & SARA B ROP-0102-0000 3-900 1-661 CU 0 1.066 DOWSE, LEONARD H. JR. & SARA B ROP-0102-0000 3-900 1-661 CU 0 1.066 DOWSE, LEONARD H. JR. & SARA B ROP-0103-0000 7-766 CU 0 1.066 CU 0 1.066 DOWSE, LEONARD H. JR. & SARA B ROP-0103-0000 7-766 CU 0 1.066 CU 0 1.066 DOWSE, LEONARD H. JR. & SARA B ROP-0103-0000 7-766 CU 0 1.066 CU 0 1.066 DOWSE, LEONARD H. JR. & SARA B ROP-0103-0000 3-200 1-661 CU 0 1.066 DOWSE, LEONARD H. JR. & SARA B ROP-0103-0000 3-200 1-64 CU 0 1-44 DOWSE, LEONARD H. JR. & SARA B ROP-0103-0000 3-200 1-44 CU 0 1-44 DOWSE, LEONARD H. JR. & SARA B ROP-0103-0000 3-200 1-44 CU 0 1-44 DOWSE, LEONARD H. JR. & SARA B ROP-0103-0000 3-200 1-40 CU 0 1-44 DOWSE, LEONARD H. JR. & SARA B ROP-0103-0000 3-2	·						
DOWNELLEONARD H_J.R. & SARA B R09-0102-0000	DORAN, DALE E. & DONNA L.						
DOWSE, LEONARD H.J.R. & SARA B R09-0102-0000 3.900 1,661 CU 0 1,661 DOWSE, LEONARD H.J.R. & SARA B R10-0032-0000 6.380 57,168 CU 193,400 250,568 DRAKE, PETER P. R06-0024-0000 3.200 44,996 CU 366,100 416,096 DRAKE, PETER P. R06-024-0000 3.200 144 CU 0 144 DRAPER, THOMAS B. & ELLEN P. U15-0002-0000 1,400 744,300 309,200 1,053,500 DRASBA, DAVID & GARRE, COLLEEN P. R08-0023-0000 6.000 65,000 95,500 174,300 259,700 259,700 DRUMMOND, BONNIE W. U15-0008-0000 1,500 65,000 194,700 259,700 DRUMMOND, BONNIE W. U10-0008-0000 1,500 36,500 0 38,500 0							
DOWSE, LEONARD H.,JR. & SARA B R09-0103-0000 7.060 1.096 CU 0 1.096 CU 0 1.096 CDWSE, LEONARD H.,JR. & SARA B R10-0032-0000 6.300 57.168 CU 366,100 416,096 CDRAKE, PETER P. R06-0224-0000 1.200 1.444 CU 0 1.44 CU 0 1.44 CDRAKE, PETER P. R06-0224-0000 1.400 744,300 309,200 1.053,500 CDRAKE, PETER P. R08-0224-0000 1.400 51,800 95,500 147,300 CDRAKE, PETER P. R08-0032-0000 6.000 65,000 95,500 147,300 CDRAKE, PETER P. DRASBA, DAVID & GARRE, COLLEEN DU4-0022-0000 6.000 65,000 95,500 147,300 CDRAKE, PETER P. DRASBA, DAVID & GARRE, COLLEEN DU4-0022-0000 6.5000 65,000 95,500 147,300 CDRAKE, PETER P. DRASBA, DAVID & GARRE, COLLEEN DU3-0004-0000 7.190 67,400 259,300 326,700 CDRAKE, PETER P. DRASBA, DAVID & GARRE, PETER P. DRASBA, DAVID & GARRE						217,700	
DOWSE, LEONARD H.,JR. & SARA B R10-0032-0000 5.380 57,168 CU 394,000 250,568 CRAKE, PETER P. R06-0023-0000 12,000 49,996 CU 366,100 416,096 CU BAKE, PETER P. R06-0234-0000 3.200 144 CU 0 144 CU 0 144 CU 0 144 CU CU 144 CU CU 144 CU CU CU CU CU CU CU	DOWSE, LEONARD H.,JR. & SARA B	R09-0102-0000					
DRAKE, PETER P. R06-0023-0000 12 000 449,996 CU 366,100 416,096 DRASBA, DAVID & GARRE, COLLEEN U15-0002-0000 1,400 744,300 309,200 1,053,500 DRASBA, DAVID & GARRE, COLLEEN U04-0022-0000 0,400 51,800 95,500 147,300 DRISCOLI, NANCY M. & MICHAEL J. U03-0004-0000 7,190 67,400 259,300 326,700 DRURY, HENRY W. U01-0008-0000 5,500 38,500 0 38,500 DUBGGAN, SUSAN R10-016A-0000 5,000 59,000 64,700 123,700 DUNCAN, NOEL H. & PAULA S. R10-0016-0000 1,400 55,800 87,800 143,800 DUNNLAP, JOHN, JR. R15-0010-0000 7,460 109,200 442,100 551,300 DUNNLAP, JOHN, JR. R15-0010-0000 7,460 109,200 442,100 551,300 DUNNLAP, JOHN, JR. R15-0010-0000 1,300 55,600 114,100 169,700 DUNNLAP, JOHN, JR. R10-0010-0018 0,000 0 6,200 6,200 <td>DOWSE, LEONARD H.,JR. & SARA B</td> <td></td> <td></td> <td></td> <td></td> <td></td> <td></td>	DOWSE, LEONARD H.,JR. & SARA B						
DRAMER, PETER P. R06-024A-0000 3.200 144 CU 0 144 DRAPER, THOMAS B. & ELLEN P. U15-0002-0000 0.400 744,300 309,200 1,953,500 DRISCOLI, NANCY M. & MICHAEL J. R08-0032-0000 6,000 65,000 194,700 259,700 DRISCOLI, NANCY M. & MICHAEL J. R08-0032-0000 6,000 66,000 194,700 259,700 DRISCOLI, NANCY M. & MICHAEL J. R08-0032-0000 1,500 38,500 0 38,500 DUBECK, WILLIAM H. & GAIL C. R01-0048-0000 5,000 59,000 64,700 123,700 DUMGAN, SUSAN R10-016A-0000 5,700 64,400 115,800 180,200 DUNBAR, TRUSTEE, LUELLA F. R02-0012-0000 1,400 55,800 87,800 42,100 513,300 DUNCAN, NOEL H. & PAULA S. R10-001-00001 1,000 55,500 42,100 513,300 DUNNI-GRAVIN, EILEEN U07-0001-0000 1,000 55,000 101,100 156,000 DUNNINIGA, BRUCE E. & ELIZABETH R09-0063-0000 5,000	DOWSE, LEONARD H.,JR. & SARA B						
DRASPER, THOMAS B. & ELLEN P. DIS-0002-0000 1.400 744,300 309,200 1.053,500 DRASBA, DAVID & GARRE, COLLEEN DRASBA, DAVID & 60,000 51,000 51,000 314,700 259,700 259,700 259,700 259,700 269,700 279,700	· · · · · · · · · · · · · · · · · · ·						
DRASSA, DAVID & GARRE, COLLEEN U04-0022-0000 0.400 51,800 95,500 147,300 259,700 DRISCOLL, NANCY M. & MICHAEL J R08-0032-0000 6.000 65,000 194,700 259,700 DRURM, BONNIE W. U01-0008-0000 7.190 67,400 259,300 326,700 DUBECK, WILLIAM H. & GAIL C. R01-0048-0000 5.000 59,000 64,700 123,700 DUGGAN, SUSAN R10-0164-0000 5.700 64,400 115,800 180,200 DUNLER, ANN M. U04-0063-0000 0.300 90,000 213,300 303,300 DUNDAR, TISTEE, LUELLA F. R02-0012-0000 7.460 109,200 424,100 551,300 DUNLAP, JOHN, J.R. R15-0010-0000 7.460 109,200 424,100 551,300 DUNNIGAN, ALAN AND CAROLYN R10-0010-0000 1.000 55,600 111,010 169,700 DUNNIGAN, BRUCE E. & ELIZABETH R09-0063-0000 56,730 58,574 CU,REC 78,800 137,374 DURLAD, LINDA R10-0010-0000 1.000 55,400 </td <td>•</td> <td>R06-024A-0000</td> <td></td> <td></td> <td>CU</td> <td></td> <td></td>	•	R06-024A-0000			CU		
DRIJECOLL, NANCY M. & MICHAEL J R08-0032-0000 65,000 65,000 194,700 259,700 194,700 259,700 194,700 259,300 326,700 194,700 259,300 326,700 194,700 259,300 326,700 194,700 259,300 326,700 194,700 194,700 259,300 326,700 194,700 194,700 259,300 326,700 194,70	DRAPER, THOMAS B. & ELLEN P.						
DRUMMOND, BONNIE W. DRURY, HENRY W. DU10-008-0000 1.500 38,500 0 38,500 DUBECK, WILLIAM H. & GAIL C. R01-0048-0000 5.000 59,000 64,400 115,800 180,200 DUGGAN, SUSAN R10-016A-0000 5.700 64,400 115,800 180,200 DUMLER, ANN M. DU40-0063-0000 0.300 90,000 213,300 303,300 DUNBAR, TRUSTEE, LUELLA F. R02-0012-0000 1.400 55,800 87,800 143,600 DUNCAN, NOEL H. & PAULA S. R10-0031-0000 7.460 109,200 442,100 551,300 DUNLAP, JOHN, JR. R15-0010-0000 1.300 55,600 114,100 169,700 DUNN-GRAVLIN, EILEEN U07-0010-0000 1.300 55,600 114,100 169,700 DUNNIGAN, ALAN AND CAROLYN R10-0010-0001 55,000 55,000 101,000 156,000 DUNNIGAN, ALAN AND CAROLYN R09-0063-0000 56.730 58,574 CU,REC 78,800 137,374 DURLAND, MARY R08-0422-0000 5.000 57,500 1.000 10,800 12,800 EARLE, THERESA S. U01-0002-0000 1.200 55,400 191,400 2246,800 EATON, THOMAS R. R02-0007-0000 3.400 41,464 CU 3,800 45,264 EATON, THOMAS R. R02-0007-0000 1.600 56,200 27,500 83,700 EDWARDS, DANIEL & MEGAN U04-0014-0000 1.000 56,200 27,500 83,700 EDWARDS, DANIEL & MEGAN U04-0014-0000 1.000 56,200 27,500 83,700 EDWARDS, DANIEL & MEGAN U04-0014-0000 1.700 56,200 135,800 135,800 195,700 EKLUND, JANE & BAUHAN, SARAH R09-0052-0000 5,000 56,200 27,500 83,700 EKLUND, JANE & BAUHAN, SARAH R09-0052-0000 5,000 54,300 17,300 129,900 230,000 ELLIOTT, WILLIAM & EILEEN R15-0006-0000 1,000 5,000 53,000 10,000 10,000 239,100 ENBLER, KARLENE R07-0558-0000 5,000 5,000 1,370 CU,REC 0 1,3366 ENGLISH, HELEN PENELOPE R06-0016-0000 1,000 5,000 1,372 CU,REC 0 1,372 EMBLER, KARLENE R06-0015-0000 1,000 5,000 1,372 CU,REC 0 1,372 ENGLISH, HELEN PENELOPE R06-0016-0000 1,000 5,000 1,372 CU,REC 0 1,372 ENGLISH, HELEN PENELOPE R06-0016-0000 1,000 24,800 134,000 190,000 19	DRASBA, DAVID & GARRE, COLLEEN	U04-0022-0000					
DRURY, HENRY W DUBGEK, WILLIAM H. & GAIL C. R01-0048-0000 DUBGEK, WILLIAM H. & GAIL C. R01-0048-0000 DUBGEN, SUSAN R10-016A-0000 DUMBAR, TRUSTEE, LUELLA F. R02-0012-0000 R01 H. & PAULA S. R02-0012-0000 R01 H. & PAULA S. R10-0031-0000 R01 H. & PAULA S. R10-0010-0001 R01 H. & PAULA S. R02-0010-0000 R01 H. & R02-0010-0001 R01 H. & R02-0010-000	DRISCOLL, NANCY M. & MICHAEL J	R08-0032-0000					
DUBECK, WILLIAM H. & GAIL C. R01-0048-0000 5,000 64,700 123,700 DUGGAN, SUSAN R10-016A-0000 5,700 64,400 115,800 180,200 DUMLER, ANN M. U04-0063-0000 0,300 90,000 213,300 303,300 DUNCAN, NOEL H. & PAULA S. R10-0031-0000 7,460 109,200 442,100 551,300 DUNLAP, JOHN, JR. R15-0010-0000 1,300 55,600 114,100 169,700 DUNNIAR, JOHN, JR. R15-0010-0000 1,000 55,600 101,000 156,000 DUNNIGAN, ALAN AND CAROLYN R10-0010-0001 0,000 0 6,200 6,200 DUNNIGAN, BRUCE E. & ELIZABETH R09-0063-0000 56,730 58,574 CU,REC 78,800 137,374 DUVAL, LINDA R10-0010-0018 0,000 0 1,080 18,800 12,300 EARLE, THERESA S. U01-002-0000 1,200 55,400 191,400 246,800 10,800 EAVES, RAY D. & ROSANNA B. R02-0016-000 16,000 57,017 CU	DRUMMOND, BONNIE W.	U03-0004-0000					
DUGGAN, SUSAN R10-016A-0000 5.700 64,400 115,800 180,200 DUMBAR, TRUSTEE, LUELLA F. R02-0012-0000 1.400 55,800 87,800 143,600 DUNCAN, NOEL H. & PAULA S. R10-0031-0000 7.460 109,200 442,100 551,300 DUNLAP, JOHN, JR. R15-0010-0000 1.300 55,600 111,100 169,700 DUNNIGAN, ALAN AND CARCLYN R10-0010-00081 0.000 0 6,200 6,200 DUNNING, BRUCE E. & ELIZABETH R09-0063-0000 56,730 58,574 CU,REC 78,800 137,374 DURAND, MARY R08-042A-0000 5,000 57,500 1,400 58,900 DUVAL, LINDA R10-0010-0018 0.000 0 1,800 19,800 EATON, THOMAS R. R02-0007-0000 3,400 41,464 CU 3,800 45,264 EATON, THOMAS R. R02-0016-0000 16,000 57,017 CU 174,000 231,017 EAVES, RAY D. & ROSANNA B. R08-0058-0000 1,500 135,800 285,000	DRURY, HENRY W.						
DUMLER, ANN M. U04-0063-0000 0.300 90,000 213,300 303,300 DUNBAR, TRUSTEE, LUELLA F. R02-0012-0000 7,460 109,200 442,100 551,300 DUNCAN, NOEL H. & PAULA S. R10-0031-0000 7,460 109,200 442,100 551,300 DUNN-GRAVLIN, EILEEN U07-0001-0000 1,000 55,600 101,000 156,000 DUNNIGAN, ALAN AND CAROLYN R10-0010-00081 0,000 0 6,200 6,200 DUNNING, BRUCE E. & ELIZABETH R09-0063-0000 56,730 58,574 CU,REC 78,800 137,374 DURLAND, MARY R08-042A-0000 50,000 57,500 1,400 58,900 DUVAL, LINDA R10-0010-0018 0,000 55,400 191,400 26,800 EATON, THOMAS R. R02-0007-0000 1,200 55,400 191,400 26,800 EATON, THOMAS R. R02-0016-0000 16,000 57,017 CU 174,000 231,017 EAVES, RAY D. & ROSANNA B. R08-0082-0000 1,600 56,200 27,500	DUBECK, WILLIAM H. & GAIL C.	R01-0048-0000					
DUNBAR, TRUSTEE, LUELLA F. R02-0012-0000 1.400 55,800 87,800 143,600 DUNCAN, NOEL H. & PAULA S. R10-0031-0000 7,460 192,200 442,100 551,300 DUNLAP, JOHN, JR. R15-0010-0000 1,000 55,600 114,100 169,700 DUNNINGAN, ALIAN AND CAROLYN R10-0010-0001 0.000 0 6,200 6,200 DUNNINGAN, ALIAN AND CAROLYN R10-0010-0001 0.000 0 6,200 6,200 DUNNINGAN, ALIAN AND CAROLYN R10-0010-0001 56,300 55,500 1,400 58,900 DUNAL, LINDA R08-042A-0000 5,000 57,500 1,400 58,900 DUVAL, LINDA R10-0010-0018 0.000 55,400 191,400 266,800 EATON, THOMAS R. R02-0017-0000 3,400 41,464 CU 3,800 45,264 EAVES, RAY D. & ROSANNA B. R08-0082-0000 1,600 56,200 27,500 83,700 EGUWSTEIN, HOWARD M. R08-0082-0000 1,600 56,200 275,000 339,000 <td>DUGGAN, SUSAN</td> <td>R10-016A-0000</td> <td></td> <td></td> <td></td> <td></td> <td></td>	DUGGAN, SUSAN	R10-016A-0000					
DUNCAN, NOEL H. & PAULA S. R10-0031-0000 7.460 109,200 442,100 551,300 DUNLAP, JOHN, JR. R15-0010-0000 1.300 55,600 114,100 169,700 DUNNIGAN, ALAN AND CAROLYN R10-0010-00B1 0.000 0 6,200 6,200 DUNNING, BRUCE E. & ELIZABETH R09-0063-0000 55,730 58,574 CU,REC 78,800 137,374 DUVAL, LINDA R10-0010-0018 0.000 5,000 10,800 10,800 10,800 EATON, THOMAS R. R02-0007-0000 1,200 55,400 191,400 246,800 EATON, THOMAS R. R02-0007-0000 1,600 57,017 CU 174,000 231,017 EAVES, RAY D. & ROSANNA B. R08-0082-0000 1,600 55,200 27,500 83,700 EDUWARDS, DANIEL & MEGAN U04-0014-0000 0,700 53,800 285,200 339,000 ELLINGY, JANE & BAUHAN, SARAH R09-0052-0000 4,418 61,800 177,300 239,100 ELLIOTT, WILLIAM & EILEEN R15-0006-0000 25,600 <td< td=""><td></td><td>U04-0063-0000</td><td></td><td></td><td></td><td></td><td></td></td<>		U04-0063-0000					
DUNILAP, JOHN, JR. R15-0010-0000 1.300 55,600 114,100 169,700 DUNN-GRAVLIN, EILEEN U07-001-0001 1.000 55,000 101,000 156,000 DUNNIGAN, ALAN AND CAROLYN R10-0010-0081 0.000 0 6,200 6,200 DUNNING, BRUCE E. & ELIZABETH R09-063-0000 56,730 58,574 CU,REC 78,800 137,374 DUVAL, LINDA R10-010-0018 0.000 0 1,800 10,800 EATE, THERESA S. U01-0002-0000 1.200 55,400 191,400 246,800 EATON, THOMAS R. R02-0016-0000 16,000 57,017 CU 174,000 231,017 EAVES, RAY D. & ROSANNA B. R08-0082-0000 1,600 56,200 27,500 83,700 EGLOWSTEIN, HOWARD M. R08-0079-0000 3,470 59,900 135,800 195,700 EKLUND, JANE & BAUHAN, SARAH R09-052-0000 4,418 61,800 177,300 239,100 ELLIOTT, WILLIAM & EILEEN R15-0066-0000 25,600 67,100 162,900	DUNBAR,TRUSTEE, LUELLA F.	R02-0012-0000					
DUNNI-GRAVLIN, EILEEN U07-0001-0000 1.000 55,000 101,000 156,000 DUNNIGAN, ALAN AND CAROLYN R10-0010-0081 0.000 0 6,200 6,200 DUNNING, BRUCE E. & ELIZABETH R09-0063-0000 56,730 58,574 CU,REC 78,800 137,374 DURLAND, MARY R08-042A-0000 5.000 57,500 1,400 58,900 DUVAL, LINDA R10-0010-0018 0.000 0 10,800 10,800 EARLE, THERESA S. U01-0002-0000 1.200 55,400 191,400 246,800 EATON, THOMAS R. R02-0007-0000 1.600 57,017 CU 174,000 231,017 EAVES, RAY D. & ROSANNA B. R08-0082-0000 1.600 57,017 CU 174,000 231,017 EAVES, RAY D. & ROSANNA B. R08-0082-0000 1.600 56,200 27,500 83,700 EGLOWSTEIN, HOWARD M. R08-0079-0000 3.470 59,900 135,800 195,700 ELLIOTT, WILLIAM & EILEEN R15-0006-0000 25,600 47,566 C	DUNCAN, NOEL H. & PAULA S.	R10-0031-0000	7.460				551,300
DUNNIGAN, ALAN AND CAROLYN R10-0010-00B1 0.000 0 6,200 6,200 DUNNING, BRUCE E. & ELIZABETH R09-0063-0000 56,730 58,574 CU,REC 78,800 137,374 DUNAL, LINDA R10-0010-0018 0.000 0 10,800 10,800 EARLE, THERESA S. U01-0002-0000 1,200 55,400 191,400 246,800 EATON, THOMAS R. R02-0007-0000 3,400 41,464 CU 3,800 45,264 EATON, THOMAS R. R02-0016-0000 16,000 57,177 CU 174,000 231,017 EAVES, RAY D. & ROSANNA B. R08-0082-0000 1,600 56,200 27,500 83,700 EGLOWSTEIN, HOWARD M. R08-0079-0000 3,470 59,900 135,800 195,700 ELLINGWOOD, MARK & SUSAN D. R09-0852-0000 4,418 61,800 177,300 239,100 ELLIS, GORDON M. & BARBARA J V10-0004-0000 2,000 54,500 254,500 308,800 EMBLER, KARLENE R07-0055-0000 24,100 54,057 <td< td=""><td>DUNLAP, JOHN, JR.</td><td>R15-0010-0000</td><td></td><td></td><td></td><td></td><td></td></td<>	DUNLAP, JOHN, JR.	R15-0010-0000					
DUNNING, BRUCE E. & ELIZABETH R09-0063-0000 56.730 58,574 CU,REC 78,800 137,374 DURLAND, MARY R08-042A-0000 5.000 57,500 1,400 58,900 DUVAL, LINDA R10-0010-0018 0.000 0 10,800 10,800 EATON, THOMAS R. R02-0007-0000 3.400 41,464 CU 3,800 45,264 EATON, THOMAS R. R02-0016-0000 16,000 57,017 CU 174,000 231,017 EAVES, RAY D. & ROSANNA B. R08-0082-0000 1,600 56,200 27,500 83,700 EDWARDS, DANIEL & MEGAN U04-0014-0000 0,700 53,800 285,200 339,000 EKLUND, JANE & BAUHAN, SARAH R09-0052-0000 4,418 61,800 177,300 239,100 ELLINGWOOD, MARK & SUSAN D. R09-085A-0000 7,050 67,100 162,900 230,000 ELLIS, GORDON M. & BARBARA J U10-0004-0000 2,000 54,500 254,500 308,800 EMBLER, KARLENE R07-0558-0000 5,650 286 <	DUNN-GRAVLIN, EILEEN	U07-0001-0000	1.000	55,000			
DURLAND, MARY R08-042A-0000 5,000 57,500 1,400 58,900 DUVAL, LINDA R10-0010-0018 0.000 0 10,800 10,800 EARLE, THERESA S. U01-0002-0000 1,200 55,400 191,400 246,800 EATON, THOMAS R. R02-0016-0000 16,000 57,017 CU 174,000 231,017 EAVES, RAY D. & ROSANNA B. R08-0082-0000 1,600 56,200 27,500 83,700 EDWARDS, DANIEL & MEGAN U04-0014-0000 0.700 53,800 225,200 339,000 EGLOWSTEIN, HOWARD M. R08-0079-0000 3.470 59,900 135,800 195,700 EKLUND, JANE & BAUHAN, SARAH R09-0052-0000 4.418 61,800 177,300 239,100 ELLINGWOOD, MARK & SUSAN D. R09-085A-0000 7.050 67,100 162,900 230,000 ELLIS, GORDON M. & BARBARA J U10-0004-0000 2.5600 47,566 CU 88,300 135,866 ELLIS, GORDON M. & BARBARA J U10-0004-0000 2.500 53,000 254,500 </td <td>DUNNIGAN, ALAN AND CAROLYN</td> <td></td> <td></td> <td></td> <td></td> <td></td> <td></td>	DUNNIGAN, ALAN AND CAROLYN						
DUVAL, LINDA R10-0010-0018 0.000 0 10,800 10,800 EARLE, THERESA S. U01-0002-0000 1.200 55,400 191,400 246,800 EATON, THOMAS R. R02-0016-0000 16,000 57,017 CU 174,000 231,017 EAVES, RAY D. & ROSANNA B. R08-0082-0000 1.600 56,200 27,500 83,700 EDWARDS, DANIEL & MEGAN U04-0014-0000 0.700 53,800 285,200 339,000 EGLOWSTEIN, HOWARD M. R08-0079-0000 3.470 59,900 135,800 195,700 EKLUND, JANE & BAUHAN, SARAH R09-0052-0000 4.418 61,800 177,300 239,100 ELLINGWOOD, MARK & SUSAN D. R09-085A-0000 7.050 67,100 162,900 230,000 ELLIS, GORDON M. & BARBARA J U10-0004-0000 2.5600 47,566 CU 88,300 135,866 ELIS, GORDON M. & BARBARA J U10-0004-0000 2.4100 54,300 254,500 308,800 EMBLER, KARLENE R07-055B-0000 24,100 54,057 CU,	DUNNING, BRUCE E. & ELIZABETH	R09-0063-0000	56.730	58,574	CU,REC		
EARLE, THERESA S. U01-0002-0000 1.200 55,400 191,400 246,800 EATON, THOMAS R. R02-0007-0000 3.400 41,464 CU 3,800 45,264 CATON, THOMAS R. R02-0016-0000 16.000 57,017 CU 174,000 231,017 EAVES, RAY D. & ROSANNA B. R08-0082-0000 1.600 56,200 27,500 83,700 EDWARDS, DANIEL & MEGAN U04-0014-0000 0.700 53,800 285,200 339,000 EGLOWSTEIN, HOWARD M. R08-0079-0000 3.470 59,900 135,800 195,700 EKLUND, JANE & BAUHAN, SARAH R09-0052-0000 4.418 61,800 177,300 239,100 ELLINGWOOD, MARK & SUSAN D. R09-085A-0000 7.050 67,100 162,900 230,000 ELLIOTT, WILLIAM & EILEEN R15-0006-0000 25.600 47,566 CU 88,300 135,866 ELLIS, GORDON M. & BARBARA J U10-0004-0000 2.000 54,300 254,500 308,800 EMBLER, KARLENE R07-055B-0000 24,100 54,057 CU,REC,CE 145,600 199,657 EMBLER, KARLENE R07-055B-0000 5.650 286 CU,REC,CE 0 286 ENG, HOWARD & ANN R13-0019-0000 2.500 53,000 142,100 207,100 ENGLISH, HELEN PENELOPE R06-0014-0000 17,000 10,372 ENGLISH, HELEN PENELOPE R06-0015-0000 38,000 97,665 CU,REC 23,500 103,566 ENGLISH, HELEN PENELOPE R06-0015-0000 93,000 97,665 CU,REC 23,500 103,566 ENGLISH, HELEN PENELOPE R06-0015-0000 5.000 129,000 20,000 134,000 190,000 ENGLISH, HELEN PENELOPE R06-0015-0000 93,000 97,665 CU,REC 207,500 304,100 ENGLISH, HELEN PENELOPE R06-0017-0000 93,000 97,665 CU,REC 207,500 305,165 ENGLISH, HELEN PENELOPE R06-0017-0000 93,000 97,665 CU,REC 207,500 305,165 ENGLISH, HELEN PENELOPE R06-0017-0000 15,000 129,000 20,500 305,165 ENGLISH, HELEN PENELOPE R06-0017-0000 15,000 129,000 20,500 305,165 ENGLISH, HELEN PENELOPE R06-0017-0000 15,000 24,800 124,500 194,300 190,000 ENDANN, PAMELA U03-0014-0082 1.000 24,800 124,500 194,300 190,000 ENDANN, PAMELA U03-0014-0082 1.000 24,800 124,500 194,300 190,000 EVA, WILLIAM D. & CAROL B. R15-0005-0000 15,860 CU,REC 0 39 EVA, WILLIAM D. & CAROL B. R15-0005-0000 15,860 CU,REC 0 122 EVA, WILLIAM D. & CAROL B. R15-0005-0000 15,860 CU,REC 0 122 EVA, WILLIAM D. & CAROL B. R15-0005-0000 15,860 CU,REC 177,600 250,849	DURLAND, MARY	R08-042A-0000	5.000	57,500			
EATON, THOMAS R. R02-0007-0000 3.400 41,464 CU 3,800 45,264 EATON, THOMAS R. R02-0016-0000 16.000 57,017 CU 174,000 231,017 EAVES, RAY D. & ROSANNA B. R08-0082-0000 1.600 56,200 27,500 83,700 EDWARDS, DANIEL & MEGAN U04-0014-0000 0.700 53,800 285,200 339,000 EGLOWSTEIN, HOWARD M. R08-0079-0000 3.470 59,900 135,800 195,700 EKLUND, JANE & BAUHAN, SARAH R09-0052-0000 4.418 61,800 177,300 239,100 ELLINGWOOD, MARK & SUSAN D. R09-085A-0000 7.050 67,100 162,900 230,000 ELLIOTT, WILLIAM & EILEEN R15-0006-0000 25.600 47,566 CU 88,300 135,866 ELLIS, GORDON M. & BARBARA J U10-0004-0000 2.000 54,300 254,500 308,800 EMBLER, KARLENE R07-055B-0000 5.650 286 CU,REC,CE 145,600 199,657 EMBLER, KARLENE R07-055B-0000 5.650 286 CU,REC,CE 0 286 ENG, HOWARD & ANN R13-0019-0000 2.500 53,000 0 0.0 53,000 ENG, HOWARD & ANN R13-0020-0000 65,000 142,100 207,100 ENGLISH, HELEN PENELOPE R06-0015-0000 38,000 80,066 CU,REC 23,500 103,566 ENGLISH, HELEN PENELOPE R06-0015-0000 5.000 129,000 205,200 304,200 ENGLISH, HELEN PENELOPE R06-0015-0000 5.000 129,000 205,200 334,200 ENGLISH, HELEN PENELOPE R06-0017-0000 5.000 129,000 205,200 334,200 ENGLISH, HELEN PENELOPE R06-0017-0000 93,000 97,665 CU,REC 207,500 305,165 ENGLISH, HELEN PENELOPE R06-0017-0000 15,000 129,000 205,200 334,200 ENDISH, HELEN PENELOPE R06-0017-0000 93,000 97,665 CU,REC 207,500 305,165 ENGLISH, HELEN PENELOPE R06-0017-0000 15,000 129,000 205,200 334,200 ENDISH, HELEN PENELOPE R06-0017-0000 93,000 97,665 CU,REC 207,500 305,165 ENGLISH, HELEN PENELOPE R06-0017-0000 5,000 129,000 205,200 334,200 ENDISH, HELEN PENELOPE R06-0017-0000 93,000 97,665 CU,REC 207,500 305,165 ENGLISH, HELEN PENELOPE R06-0017-0000 5,000 129,000 205,200 334,200 ENDISH, HOMAS F. JR & PATRICIA U02-0008-0000 1.500 56,000 134,000 190,000 ERDMANN, PAMELA U03-0014-0082 1.000 24,800 124,500 134,000 190,000 ENDMANN, PAMELA U03-0014-0082 1.000 24,800 124,500 205,100 259,600 EVA, WILLIAM D. & CAROL B. R15-0005-0000 15.860 73,249 CU,REC 0 132 EVA, WILLIAM D. & CAROL B. R15-0005-0000 15.860 73,249 CU,REC 177,600 250,8	DUVAL, LINDA	R10-0010-0018	0.000	0			
EATON, THOMAS R. EAVES, RAY D. & ROSANNA B. EAVES, RAY D. & ROSANNA B. EDWARDS, DANIEL & MEGAN EGLOWSTEIN, HOWARD M. EGLOWSTEIN, HOWARD M. EKLUND, JANE & BAUHAN, SARAH ELLINGWOOD, MARK & SUSAN D. ELLINGT, WILLIAM & EILEEN ELLIS, GORDON M. & BARBARA J ELLIS, GORDON M. & BARBARA J EMBLER, KARLENE ENG, HOWARD & ANN ENGLISH, HELEN PENELOPE ENGLISH	EARLE, THERESA S.	U01-0002-0000	1.200	55,400			246,800
EAVES, RAY D. & ROSANNA B. RO8-0082-0000 1.600 56,200 27,500 83,700 EDWARDS, DANIEL & MEGAN U04-0014-0000 0.700 53,800 285,200 339,000 EGLOWSTEIN, HOWARD M. R08-0079-0000 3.470 59,900 135,800 195,700 EKLUND, JANE & BAUHAN, SARAH R09-0052-0000 4.418 61,800 177,300 239,100 ELLINGWOOD, MARK & SUSAN D. R09-085A-0000 7.050 67,100 162,900 230,000 ELLIOTT, WILLIAM & EILEEN R15-0006-0000 25.600 47,566 CU 88,300 135,866 ELLIS, GORDON M. & BARBARA J U10-0004-0000 2.000 54,300 254,500 308,800 EMBLER, KARLENE R07-0055-0000 24,100 54,057 CU,REC,CE 145,600 199,657 EMBLER, KARLENE R07-055B-0000 5.650 286 CU,REC,CE 0 286 ENG, HOWARD & ANN R13-0019-0000 2.500 53,000 0 53,000 ENG, HOWARD & ANN R13-0019-0000 2.500 53,000 142,100 207,100 ENGLISH, HELEN PENELOPE R06-0014-0000 17,000 1,372 CU,REC 0 1,372 ENGLISH, HELEN PENELOPE R06-0015-0000 38.000 80,066 CU,REC 23,500 103,566 ENGLISH, HELEN PENELOPE R06-0015-0000 5.000 129,000 205,200 334,200 ENNIS, THOMAS F. JR & PATRICIA U02-0008-0000 1.500 129,000 205,200 334,200 ENNIS, THOMAS F. JR & PATRICIA U03-0014-0002 1.000 24,800 124,500 124,500 190,000 EVA, WILLIAM D. & CAROL B. R15-0005-0000 1.076 39 CU,REC 0 39 EVA, WILLIAM D. & CAROL B. R15-0005-0000 1.076 39 CU,REC 0 132 EVA, WILLIAM D. & CAROL B. R15-0005-0000 15.860 73,249 CU,REC 177,600 250,849	EATON, THOMAS R.	R02-0007-0000	3.400				
EDWARDS, DANIEL & MEGAN U04-0014-0000 0.700 53,800 285,200 339,000 EGLOWSTEIN, HOWARD M. R08-0079-0000 3.470 59,900 135,800 195,700 EKLUND, JANE & BAUHAN, SARAH R09-0082-0000 4.418 61,800 177,300 239,100 ELLINGWOOD, MARK & SUSAN D. R09-085A-0000 7.050 67,100 162,900 230,000 ELLIOTT, WILLIAM & EILEEN R15-0006-0000 2.5600 47,566 CU 88,300 135,866 ELLIS, GORDON M. & BARBARA J U10-0004-0000 2.000 54,300 254,500 308,800 EMBLER, KARLENE R07-0055-0000 24.100 54,057 CU,REC,CE 145,600 199,657 EMBLER, KARLENE R07-055B-0000 5.650 286 CU,REC,CE 0 286 ENG, HOWARD & ANN R13-0019-0000 2.500 53,000 0 53,000 ENG, HOWARD & ANN R13-0020-0000 6.500 65,000 142,100 207,100 ENGLISH, HELEN PENELOPE R06-0016-0000 38,000 80,66<	EATON, THOMAS R.	R02-0016-0000	16.000	57,017	CU		
EGLOWSTEIN, HOWARD M. R08-0079-0000 3.470 59,900 135,800 195,700 EKLUND, JANE & BAUHAN, SARAH R09-0052-0000 4.418 61,800 177,300 239,100 ELLINGWOOD, MARK & SUSAN D. R09-085A-0000 7.050 67,100 162,900 230,000 ELLIS, GORDON M. & BARBARA J R15-0006-0000 25,600 47,566 CU 88,300 135,866 ELLIS, GORDON M. & BARBARA J U10-0004-0000 2.000 54,300 254,500 308,800 EMBLER, KARLENE R07-0555-0000 24,100 54,057 CU,REC,CE 145,600 199,657 EMBLER, KARLENE R07-055B-0000 5.650 286 CU,REC,CE 0 286 ENG, HOWARD & ANN R13-0019-0000 2.500 53,000 0 53,000 ENGLISH, HELEN PENELOPE R06-0014-0000 17.000 1,372 CU,REC 0 1,372 ENGLISH, HELEN PENELOPE R06-0015-0000 38.000 80,066 CU,REC 23,500 103,566 ENGLISH, HELEN PENELOPE R06-0017-000	EAVES, RAY D. & ROSANNA B.	R08-0082-0000	1.600	56,200		27,500	83,700
EKLUND, JANE & BAUHAN, SARAH R09-0052-0000 4.418 61,800 177,300 239,100 ELLINGWOOD, MARK & SUSAN D. R09-085A-0000 7.050 67,100 162,900 230,000 ELLIOTT, WILLIAM & EILEEN R15-0006-0000 25.600 47,566 CU 88,300 135,866 ELLIS, GORDON M. & BARBARA J U10-0004-0000 2.000 54,300 254,500 308,800 EMBLER, KARLENE R07-0555-0000 24.100 54,057 CU,REC,CE 145,600 199,657 EMBLER, KARLENE R07-0558-0000 5.650 286 CU,REC,CE 0 286 ENG, HOWARD & ANN R13-0019-0000 2.500 53,000 0 53,000 ENGLISH, HELEN PENELOPE R06-0014-0000 17.000 1,372 CU,REC 0 1,372 ENGLISH, HELEN PENELOPE R06-0015-0000 38.000 80,066 CU,REC 23,500 103,566 ENGLISH, HELEN PENELOPE R06-0017-0000 5.700 120 CU,REC 0 120 ENGLISH, HELEN PENELOPE R0	EDWARDS, DANIEL & MEGAN	U04-0014-0000	0.700			285,200	339,000
ELLINGWOOD, MARK & SUSAN D. R09-085A-0000 7.050 67,100 162,900 230,000 ELLIOTT, WILLIAM & EILEEN R15-0006-0000 25.600 47,566 CU 88,300 135,866 ELLIS, GORDON M. & BARBARA J U10-0004-0000 2.000 54,300 254,500 308,800 EMBLER, KARLENE R07-0055-0000 24.100 54,057 CU,REC,CE 145,600 199,657 EMBLER, KARLENE R07-055B-0000 5.650 286 CU,REC,CE 0 286 ENG, HOWARD & ANN R13-0019-0000 2.500 53,000 0 53,000 ENG, HOWARD & ANN R13-0020-0000 6.000 65,000 142,100 207,100 ENGLISH, HELEN PENELOPE R06-0014-0000 17.000 1,372 CU,REC 0 1,372 ENGLISH, HELEN PENELOPE R06-0015-0000 38.000 80,066 CU,REC 23,500 103,566 ENGLISH, HELEN PENELOPE R06-0017-0000 93.000 97,665 CU,REC 207,500 305,165 ENGLISH, HELEN PENELOPE <td< td=""><td>EGLOWSTEIN, HOWARD M.</td><td>R08-0079-0000</td><td>3.470</td><td></td><td></td><td></td><td>195,700</td></td<>	EGLOWSTEIN, HOWARD M.	R08-0079-0000	3.470				195,700
ELLIOTT, WILLIAM & EILEEN R15-0006-0000 25.600 47,566 CU 88,300 135,866 ELLIS, GORDON M. & BARBARA J U10-0004-0000 2.000 54,300 254,500 308,800 EMBLER, KARLENE R07-0055-0000 24.100 54,057 CU,REC,CE 145,600 199,657 EMBLER, KARLENE R07-055B-0000 5.650 286 CU,REC,CE 0 286 ENG, HOWARD & ANN R13-0019-0000 2.500 53,000 0 53,000 ENGLISH, HELEN PENELOPE R06-0014-0000 17.000 1,372 CU,REC 0 1,372 ENGLISH, HELEN PENELOPE R06-0015-0000 38.000 80,066 CU,REC 23,500 103,566 ENGLISH, HELEN PENELOPE R06-0016-0000 5.700 120 CU,REC 0 120 ENGLISH, HELEN PENELOPE R06-0017-0000 93.000 97,665 CU,REC 0 305,165 ENGLISH, HELEN PENELOPE R06-0017-0000 5.000 129,000 205,200 334,200 ENNIS, THOMAS F. JR & PATRICIA </td <td>EKLUND, JANE & BAUHAN, SARAH</td> <td>R09-0052-0000</td> <td>4.418</td> <td>61,800</td> <td></td> <td></td> <td></td>	EKLUND, JANE & BAUHAN, SARAH	R09-0052-0000	4.418	61,800			
ELLIS, GORDON M. & BARBARA J U10-0004-0000 2.000 54,300 254,500 308,800 EMBLER, KARLENE R07-0055-0000 24.100 54,057 CU,REC,CE 145,600 199,657 EMBLER, KARLENE R07-055B-0000 5.650 286 CU,REC,CE 0 286 ENG, HOWARD & ANN R13-0019-0000 2.500 53,000 0 53,000 ENGLISH, HELEN PENELOPE R06-0014-0000 17.000 1,372 CU,REC 0 1,372 ENGLISH, HELEN PENELOPE R06-0015-0000 38.000 80,066 CU,REC 23,500 103,566 ENGLISH, HELEN PENELOPE R06-0017-0000 5.700 120 CU,REC 0 120 ENGLISH, HELEN PENELOPE R06-0017-0000 93.000 97,665 CU,REC 0 305,165 ENGLISH, HELEN PENELOPE R06-0027-0000 5.000 129,000 205,200 334,200 ENNIS, THOMAS F. JR & PATRICIA U02-0008-0000 1.500 56,000 134,000 190,000 ENDMANN, PAMELA U03-0014-0082<	ELLINGWOOD, MARK & SUSAN D.	R09-085A-0000		67,100			
EMBLER, KARLENE R07-0055-0000 24.100 54,057 CU,REC,CE 145,600 199,657 EMBLER, KARLENE R07-055B-0000 5.650 286 CU,REC,CE 0 286 ENG, HOWARD & ANN R13-0019-0000 2.500 53,000 0 53,000 ENG, HOWARD & ANN R13-0020-0000 6.000 65,000 142,100 207,100 ENGLISH, HELEN PENELOPE R06-0014-0000 17.000 1,372 CU,REC 0 1,372 ENGLISH, HELEN PENELOPE R06-0015-0000 38.000 80,066 CU,REC 23,500 103,566 ENGLISH, HELEN PENELOPE R06-0017-0000 93.000 97,665 CU,REC 0 120 ENGLISH, HELEN PENELOPE R06-0027-0000 5.000 129,000 205,200 305,165 ENGLISH, HELEN PENELOPE R06-0027-0000 5.000 129,000 205,200 334,200 ENNIS, THOMAS F. JR & PATRICIA U02-0008-0000 1.500 56,000 134,000 190,000 ERDMANN, PAMELA U03-0014-0082 1.000 <td>ELLIOTT, WILLIAM & EILEEN</td> <td>R15-0006-0000</td> <td>25.600</td> <td>47,566</td> <td>CU</td> <td>88,300</td> <td>135,866</td>	ELLIOTT, WILLIAM & EILEEN	R15-0006-0000	25.600	47,566	CU	88,300	135,866
EMBLER, KARLENE R07-055B-0000 5.650 286 CU,REC,CE 0 286 ENG, HOWARD & ANN R13-0019-0000 2.500 53,000 0 53,000 ENG, HOWARD & ANN R13-0020-0000 6.000 65,000 142,100 207,100 ENGLISH, HELEN PENELOPE R06-0014-0000 17.000 1,372 CU,REC 0 1,372 ENGLISH, HELEN PENELOPE R06-0015-0000 38.000 80,066 CU,REC 23,500 103,566 ENGLISH, HELEN PENELOPE R06-0017-0000 93.000 97,665 CU,REC 0 120 ENGLISH, HELEN PENELOPE R06-0027-0000 93.000 97,665 CU,REC 207,500 305,165 ENGLISH, HELEN PENELOPE R06-0027-0000 5.000 129,000 205,200 334,200 ENNIS, THOMAS F. JR & PATRICIA U02-0008-0000 1.500 56,000 134,000 190,000 ERDMANN, PAMELA U03-0014-0082 1.000 24,800 124,500 149,300 EVA, WILLIAM D. & CAROL B. R10-0015-0000 1	ELLIS, GORDON M. & BARBARA J	U10-0004-0000					
ENG, HOWARD & ANN R13-0019-0000 2.500 53,000 0 53,000 ENG, HOWARD & ANN R13-0020-0000 6.000 65,000 142,100 207,100 ENGLISH, HELEN PENELOPE R06-0014-0000 17.000 1,372 CU,REC 0 1,372 ENGLISH, HELEN PENELOPE R06-0015-0000 38.000 80,066 CU,REC 23,500 103,566 ENGLISH, HELEN PENELOPE R06-0016-0000 5.700 120 CU,REC 0 120 ENGLISH, HELEN PENELOPE R06-0017-0000 93.000 97,665 CU,REC 207,500 305,165 ENGLISH, HELEN PENELOPE R06-0027-0000 5.000 129,000 205,200 334,200 ENGLISH, HELEN PENELOPE R06-0027-0000 5.000 129,000 205,200 334,200 ENNIS, THOMAS F. JR & PATRICIA U02-0008-0000 1.500 56,000 134,000 190,000 ERDMANN, PAMELA U03-0014-0082 1.000 24,800 124,500 149,300 EVA, WILLIAM D. & CAROL B. R10-0015-0000 1.076	EMBLER, KARLENE	R07-0055-0000	24.100			145,600	
ENG, HOWARD & ANN R13-0020-0000 6.000 65,000 142,100 207,100 ENGLISH, HELEN PENELOPE R06-0014-0000 17.000 1,372 CU,REC 0 1,372 ENGLISH, HELEN PENELOPE R06-0015-0000 38.000 80,066 CU,REC 23,500 103,566 ENGLISH, HELEN PENELOPE R06-0016-0000 5.700 120 CU,REC 0 120 ENGLISH, HELEN PENELOPE R06-0017-0000 93.000 97,665 CU,REC 207,500 305,165 ENGLISH, HELEN PENELOPE R06-0027-0000 5.000 129,000 205,200 334,200 ENNIS, THOMAS F. JR & PATRICIA U02-0008-0000 1.500 56,000 134,000 190,000 ERDMANN, PAMELA U03-0014-0082 1.000 24,800 124,500 149,300 ESTEP, LYNN R07-027B-0001 2.090 54,500 205,100 259,600 EVA, WILLIAM D. & CAROL B. R15-0004-0000 2.600 132 CU,REC 0 39 EVA, WILLIAM D. & CAROL B. R15-0005-0000 <	EMBLER, KARLENE	R07-055B-0000	5.650	286	CU,REC,CE	0	
ENGLISH, HELEN PENELOPE R06-0014-0000 17.000 1,372 CU,REC 0 1,372 ENGLISH, HELEN PENELOPE R06-0015-0000 38.000 80,066 CU,REC 23,500 103,566 ENGLISH, HELEN PENELOPE R06-0017-0000 5.700 120 CU,REC 0 120 ENGLISH, HELEN PENELOPE R06-0017-0000 93.000 97,665 CU,REC 207,500 305,165 ENGLISH, HELEN PENELOPE R06-0027-0000 5.000 129,000 205,200 334,200 ENNIS, THOMAS F. JR & PATRICIA U02-0008-0000 1.500 56,000 134,000 190,000 ERDMANN, PAMELA U03-0014-00B2 1.000 24,800 124,500 149,300 ESTEP, LYNN R07-027B-0001 2.090 54,500 205,100 259,600 EVA, WILLIAM D. & CAROL B. R10-0015-0000 1.076 39 CU,REC 0 39 EVA, WILLIAM D. & CAROL B. R15-0004-0000 2.600 132 CU,REC 0 132 EVA, WILLIAM D. & CAROL B. R15-0005-	ENG, HOWARD & ANN	R13-0019-0000					
ENGLISH, HELEN PENELOPE R06-0015-0000 38.000 80,066 CU,REC 23,500 103,566 ENGLISH, HELEN PENELOPE R06-0016-0000 5.700 120 CU,REC 0 120 ENGLISH, HELEN PENELOPE R06-0017-0000 93.000 97,665 CU,REC 207,500 305,165 ENGLISH, HELEN PENELOPE R06-0027-0000 5.000 129,000 205,200 334,200 ENNIS, THOMAS F. JR & PATRICIA U02-0008-0000 1.500 56,000 134,000 190,000 ERDMANN, PAMELA U03-0014-00B2 1.000 24,800 124,500 149,300 ESTEP, LYNN R07-027B-0001 2.090 54,500 205,100 259,600 EVA, WILLIAM D. & CAROL B. R10-0015-0000 1.076 39 CU,REC 0 39 EVA, WILLIAM D. & CAROL B. R15-0004-0000 2.600 132 CU,REC 0 132 EVA, WILLIAM D. & CAROL B. R15-0005-0000 15.860 73,249 CU,REC 177,600 250,849	ENG, HOWARD & ANN	R13-0020-0000	6.000	65,000		142,100	207,100
ENGLISH, HELEN PENELOPE R06-0016-0000 5.700 120 CU,REC 0 120 ENGLISH, HELEN PENELOPE R06-0017-0000 93.000 97,665 CU,REC 207,500 305,165 ENGLISH, HELEN PENELOPE R06-0027-0000 5.000 129,000 205,200 334,200 ENNIS, THOMAS F. JR & PATRICIA U02-0008-0000 1.500 56,000 134,000 190,000 ERDMANN, PAMELA U03-0014-00B2 1.000 24,800 124,500 149,300 ESTEP, LYNN R07-027B-0001 2.090 54,500 205,100 259,600 EVA, WILLIAM D. & CAROL B. R10-0015-0000 1.076 39 CU,REC 0 39 EVA, WILLIAM D. & CAROL B. R15-0004-0000 2.600 132 CU,REC 0 132 EVA, WILLIAM D. & CAROL B. R15-0005-0000 15.860 73,249 CU,REC 177,600 250,849	ENGLISH, HELEN PENELOPE	R06-0014-0000	17.000	1,372	CU,REC	_	
ENGLISH, HELEN PENELOPE R06-0017-0000 93.000 97,665 CU,REC 207,500 305,165 ENGLISH, HELEN PENELOPE R06-0027-0000 5.000 129,000 205,200 334,200 ENNIS, THOMAS F. JR & PATRICIA U02-0008-0000 1.500 56,000 134,000 190,000 ERDMANN, PAMELA U03-0014-00B2 1.000 24,800 124,500 149,300 ESTEP, LYNN R07-027B-0001 2.090 54,500 205,100 259,600 EVA, WILLIAM D. & CAROL B. R10-0015-0000 1.076 39 CU,REC 0 39 EVA, WILLIAM D. & CAROL B. R15-0004-0000 2.600 132 CU,REC 0 132 EVA, WILLIAM D. & CAROL B. R15-0005-0000 15.860 73,249 CU,REC 177,600 250,849	ENGLISH, HELEN PENELOPE	R06-0015-0000	38.000	80,066	CU,REC	23,500	103,566
ENGLISH, HELEN PENELOPE R06-0027-0000 5.000 129,000 205,200 334,200 ENNIS, THOMAS F. JR & PATRICIA U02-0008-0000 1.500 56,000 134,000 190,000 ERDMANN, PAMELA U03-0014-00B2 1.000 24,800 124,500 149,300 ESTEP, LYNN R07-027B-0001 2.090 54,500 205,100 259,600 EVA, WILLIAM D. & CAROL B. R10-0015-0000 1.076 39 CU,REC 0 39 EVA, WILLIAM D. & CAROL B. R15-0004-0000 2.600 132 CU,REC 0 132 EVA, WILLIAM D. & CAROL B. R15-0005-0000 15.860 73,249 CU,REC 177,600 250,849	ENGLISH, HELEN PENELOPE	R06-0016-0000	5.700	120	CU,REC	Ō	120
ENNIS, THOMAS F. JR & PATRICIA U02-0008-0000 1.500 56,000 134,000 190,000 ERDMANN, PAMELA U03-0014-00B2 1.000 24,800 124,500 149,300 ESTEP, LYNN R07-027B-0001 2.090 54,500 205,100 259,600 EVA, WILLIAM D. & CAROL B. R10-0015-0000 1.076 39 CU,REC 0 39 EVA, WILLIAM D. & CAROL B. R15-0004-0000 2.600 132 CU,REC 0 132 EVA, WILLIAM D. & CAROL B. R15-0005-0000 15.860 73,249 CU,REC 177,600 250,849	ENGLISH, HELEN PENELOPE	R06-0017-0000	93.000	97,665	CU,REC	207,500	305,165
ERDMANN, PAMELA U03-0014-00B2 1.000 24,800 124,500 149,300 ESTEP, LYNN R07-027B-0001 2.090 54,500 205,100 259,600 EVA, WILLIAM D. & CAROL B. R10-0015-0000 1.076 39 CU,REC 0 39 EVA, WILLIAM D. & CAROL B. R15-0004-0000 2.600 132 CU,REC 0 132 EVA, WILLIAM D. & CAROL B. R15-0005-0000 15.860 73,249 CU,REC 177,600 250,849	ENGLISH, HELEN PENELOPE	R06-0027-0000	5.000	129,000		205,200	334,200
ESTEP, LYNN R07-027B-0001 2.090 54,500 205,100 259,600 EVA, WILLIAM D. & CAROL B. R10-0015-0000 1.076 39 CU,REC 0 39 EVA, WILLIAM D. & CAROL B. R15-0004-0000 2.600 132 CU,REC 0 132 EVA, WILLIAM D. & CAROL B. R15-0005-0000 15.860 73,249 CU,REC 177,600 250,849	ENNIS, THOMAS F. JR & PATRICIA	U02-0008-0000	1.500	56,000		134,000	190,000
EVA, WILLIAM D. & CAROL B. R10-0015-0000 1.076 39 CU,REC 0 39 EVA, WILLIAM D. & CAROL B. R15-0004-0000 2.600 132 CU,REC 0 132 EVA, WILLIAM D. & CAROL B. R15-0005-0000 15.860 73,249 CU,REC 177,600 250,849	ERDMANN, PAMELA	U03-0014-00B2	1.000	24,800		124,500	149,300
EVA, WILLIAM D. & CAROL B. R10-0015-0000 1.076 39 CU,REC 0 39 EVA, WILLIAM D. & CAROL B. R15-0004-0000 2.600 132 CU,REC 0 132 EVA, WILLIAM D. & CAROL B. R15-0005-0000 15.860 73,249 CU,REC 177,600 250,849	ESTEP, LYNN	R07-027B-0001				205,100	259,600
EVA, WILLIAM D. & CAROL B. R15-0004-0000 2.600 132 CU,REC 0 132 EVA, WILLIAM D. & CAROL B. R15-0005-0000 15.860 73,249 CU,REC 177,600 250,849		R10-0015-0000			CU,REC	0	39
EVA, WILLIAM D. & CAROL B. R15-0005-0000 15.860 73,249 CU,REC 177,600 250,849		R15-0004-0000				0	132
		R15-0005-0000				177,600	
	EVA, WILLIAM D. & CAROL B.	R15-0008-0000	95.000		CU,REC	130,700	193,865

	14 0 1 -4	A	Land		Building	Total
Property Owner EVANS, D. ERIC	Map & Lot R09-086A-0000	<u>Acres</u> 17.720	<u>Value</u> 52,903	CU,REC,CE	<u>Value</u> 100,500	Assessment 153,403
	R09-086B-0000	0.880	52,903 40	CU,REC,CE	100,500	155,405
EVANS, D. ERIC EVANS, MATTHEW D.	R08-0039-0000	1.650	50,800	CO	92,300	143,100
EVERSOURCE ENERGY	R01-003A-0000	0.000	0		8,053,500	8,053,500
FABER, MICHAEL B.	R13-0023-00A2	11.920	1,335	CU,REC	0,055,500	1,335
·	R14-0013-0000	19.910	67,030	CU	138,300	205,330
FABER, MICHAEL B.	R11-0050-0000	18.397	91,679	CU,REC	156,600	248,279
FABER, PAUL W. & SANDRA J. FABER, SUSANNA & THOMAS	R04-0017-0000	4.070	61,100	CO,REC	130,200	191,300
FAILLA, MARYBETH F REV. TRUST	R09-0037-0000	4.618	57,200		130,200	57,200
FAILLA, MARYBETH F REV. TRUST	R09-0038-0000	3.700	60,400		301,700	362,100
FAIRPOINT COMMUNICATIONS	00FAIR	0.000	00,400		1,212,900	1,212,900
FALCON, ELEANOR D TRUSTEE	R09-0024-0000	4.302	61,600		188,300	249,900
FALLON, KEVIN & STEPHANIE	R11-0035-0000	4.302	61,400		326,300	387,700
•		18.300	61,163	CLLBEC		
FATH, GAIL A., TRUSTEE	R01-0028-0000 R02-0023-0000	11.000		CU,REC CU	315,100	376,263
FELDSTEIN, LEWIS M.		11.170	56,004 322		188,000	244,004 322
FELSMAN, J. KIRK & IRENE C. FERENC, CHRISTIE T. & THOMAS E	R07-027B-0003	1.000		CU,REC	179 700	
•	U04-0049-0000		55,000 403	CLLDEC	178,700	233,700
FERRISI, MATTHEW J.	R09-019A-0010	12.360		CU,REC	205 600	403
FERRISI, MATTHEW J. FILLEBROWN-REV TRST, STEPHEN M	U01-0028-0000	12.120	123,337	CU,CE	305,600	428,937
•	R11-0014-0000	4.700	98,200	CLUBEC	233,400	331,600
FINCHER, HOLLY J.	R06-0012-0000	3.900	807	CU,REC	_	807
FINCHER, HOLLY J. FIRST CONGREGATIONAL CHURCH	R06-0013-0000	8.700 0.250	54,993	CU,REC,CE	234,400	289,393 472,300
FISHER, WAYNE L, TRUSTEE	U09-011A-0000		87,500		384,800	
FLAMINO, LANCE & SULLIVAN ASHL	R09-0101-0000	1.340 12.090	55,700	CU	129,200	184,900
•	R13-0003-000B	3.800	55,500	CU	121,700	177,200
FLEMING, DONALD W. & MARY ANN FOGG, ROBERT A. & MARIE E.	R09-0029-0000 U01-0016-0000	2.180	60,600 57,400		176,700 141,300	237,300
FOGG, ROBERT A. JR.	U07-0008-0000	3.100	6,200		141,300	198,700
FORD, DESMOND M. & JANICE F.	U14-0015-0000	2.100	57,200		196,700	6,200 253,900
FORSTEN, CHARLENE A.	R10-0017-0000	4.030	58,400		97,900	156,300
FORTUNE, GREGORY B. & EVELYN A	R09-0004-0000	111.490	105,284	CU	523,000	628,284
FOWLE, STEPHEN & ELIZABETH	U10-0005-0000	3.940	60,900	CO	238,900	299,800
FRANCIS, SUSAN	U05-0007-0000	1.100	55,200		122,700	177,900
FRASER, CRAIG W.	U16-0012-0000	0.500	641,300		103,000	744,300
FRAZIER, RICHARD	R11-0052-0000	4.300	61,600		199,200	260,800
FREHNER, PAUL W.	R08-041A-0000	12.130	74,100		252,200	326,300
FRIGULIETTI-TRSTS, D.G.& J.H.	U04-0056-0000	3.100	59,200		246,100	305,300
FROAN REALTY TRUST	R07-0042-0000	2.300	979	CU	240,100	979
FROAN REALTY TRUST	R07-0042-0000	14.000	1,916	CU	0	1,916
FROLING, STEPHEN & PATRICIA	R04-0002-0000	2.200	41,224	CU	21,100	62,324
FROLING, STEPHEN & PATRICIA	R04-0005-0000	6.790	265	CU	21,100	265
FROLING, STEPHEN & PATRICIA	R04-005A-0000	4.307	57,300	CU	329,800	387,100
FULTON, JOSHUA & VIRGINIA	R09-0023-0000	4.000	61,000	00	183,000	244,000
GAGNE, DEODA AND JENNIFER	R10-0010-00M3	0.000	01,000		2,900	2,900
GAGNON, CHRISTOPHER N.	U08-005A-0000	1.240	52,800		165,200	218,000
GALLAGHER, JAMES & CATHY J.	R07-0017-0000	17.740	62,129	CU	335,700	397,829
GANDHI-SCHWATLO, ROY & NILA	R09-0043-0000	3.520	60,000	CO	172,000	232,000
GARAND, B.A./B.J.	U07-0012-0000	2.400	57,800		158,000	
GARAND, B.A./B.J.	U07-0012-0000	0.800	33,600		158,000	215,800 33,600
GARCIA-JR., JOSEPH	R07-0014-0000	1.200	55,400		71,000	126,400
GARDNER CONSTRUCTION COMPANY	R01-045B-0000	4.000	484	CU	71,000	484
GARDNER CONSTRUCTION COMPANY	R02-0018-0000	2.000	310	CU	0	310
GARDNER CONSTRUCTION COMPANY	R02-0078-0000	25.000	97,044	CU		
CALL DITE TO THOU THOU TO WAR ANT	1102-0020-0000	25.000	37,044		93,100	190,144

			Land		Building	Total
Property Owner	Map & Lot	Acres	Value		Value	Assessment
GARDNER CONSTRUCTION COMPANY	R02-0024-0000	14.000	2,134	CU	0	2,134
GARDNER, HERBERT S. JR.	U10-0007-0000	2.100	57,200		118,600	175,800
GARLAND, MARY T.	U04-0004-0000	2.000	200,000		208,400	408,400
GARLAND-HOCH, SARAH	R06-0020-0000	59.000	133,844	CU,REC,CE	404,800	538,644
GARRE, COLLEEN W.	U04-0020-0000	0.400	51,800	, ,	205,000	256,800
GAUDREAU, PATRICIA	R10-0010-0052	0.000	0		10,100	10,100
GAUFFIN, DAVID A. & JOAN C.	R09-0034-0000	3.887	60,800		218,100	278,900
GAWLIK, PAUL AND HELEN	R10-0010-0009	0.000	0		2,300	2,300
GAYLOR, EDWARD & PATRICIA	U01-0013-0000	2.200	51,900		37,500	89,400
GEER, BRADFORD AND SUSAN	R10-031A-0000	5.790	64,600		230,500	295,100
GEER, FRED L. & DONNA K.	R01-045A-0000	4.000	61,000		301,900	362,900
GEORGE, JASON & DIANA	R08-0059-0000	6.300	62,900		161,500	224,400
GERVASIO, NICHOLAS & SARA	R01-015A-0000	6.390	65,800		223,400	289,200
GESSNER, JUDY E.	R08-0028-0000	4.300	102,900		53,600	156,500
GILLIS, ROBERT T. & NOEL A.	U06-0003-0000	4.610	62,200		107,700	169,900
•						
GILMAN, LEWIS E. JR.	R01-0046-0000	4.040	60,500		200,400	260,900
GILMET, DAVID B. & AMY J.	U04-0051-0000	0.700	53,800		123,600	177,400
GLOUDEMANS, THOMAS R.	R09-0060-0000	4.000	61,000		205,100	266,100
GNADE, JANE E.& WILLIAM	U06-0006-0000	7.000	63,100		114,800	177,900
GOODRICH, ROBERT L. & NANCY N.	R10-030B-0000	5.630	64,300		296,000	360,300
GOODRICH, ROBERT L. & NANCY N.	R10-030C-0000	5.240	58,500		0	58,500
GOODRICH, SCOTT T. TRUSTEE	R08-0077-0000	108.418	242,863	CU,REC	883,600	1,126,463
GORDON, WAYNE R. & SHARON	U03-014A-0000	0.840	24,500		117,800	142,300
GORDON, WAYNE R. & SHARON	U03-014A-00A2	0.840	24,500		129,000	153,500
GOVATOS, JEAN C.	R11-0043-0000	4.000	59,200		224,000	283,200
GOVE, PAUL & LISA	R03-0027-0000	62.700	18,863	CU,REC	22,800	41,663
GRAHAM, MARGOT J.	R09-0059-0000	12.900	58,693	CU	180,300	238,993
GRASSETT, KURTIS J. & JENNIFER	U01-0022-0000	2.010	57,000		177,700	234,700
GRAY, CONSTANCE D.	R01-0045-0000	5.530	53,100		164,100	217,200
GRAY, CONSTANCE D.	R02-0025-0000	24.000	1,941	CU	0	1,941
GRAY, EDWARD C	R06-0033-0000	24.840	103,392	CU,CE	227,200	330,592
GRAY-JR., JOHN C.	R06-033A-0000	100.000	4,509	CU	0	4,509
GREENE-TRSTS, JANE P. & N.B.JR	R04-011B-0000	32.400	4,025	CU,REC	0	4,025
GREGG, ROBERT E. JR.	R06-0005-0000	3.700	60,400		73,900	134,300
GROSJEAN, JON P.& ELIZABETH A.	R10-013D-0000	14.400	121,483	CU,REC	276,500	397,983
GUITMAN, VADIM & RENAUD, KAREN	R02-0013-0000	16.000	57,405	ĊU	217,300	274,705
GUNN, TIMOTHY & ANN MARIE .	U04-0066-0000	0.580	102,400		126,300	228,700
GURWELL, KIT & BARBARA	R09-0026-0000	4.400	61,800		208,700	270,500
HAFELA, GROVE M. & BLANDINE	R01-0007-0000	81.000	60,765	CU	119,600	180,365
HAGER, NICOLE & KENYON, SARAH	R08-031A-0000	2.300	98,900		120,000	218,900
HAJJAR, DAVID & MOLLY	U02-0021-0000	0.700	59,200		198,200	257,400
HALE, MATTHEW R.& SARAH E.	U04-0057-0000	1.030	55,100		218,100	273,200
HALL, DONALD S. & JUNE C.	R08-0038-00A1	1.180	27,700		93,800	121,500
HALL, DONALD S. & JUNE C.	R08-0038-00A1	1.180	27,700		93,800	121,500
HALL, JAMES K. & PAMELA A.	U04-0047-0000	0.750	54,000		172,500	226,500
HALL, D. GREGORY & LISA-MARIE				CLUBEC		
•	R09-0079-0000	16.000	55,541	CU,REC	258,400	313,941
HALLIDAY, MICHAEL & SARAH	R09-0093-0000	1.970	56,900	CHEC	241,300	298,200
HALVONIK, BRIAN J.	R14-0004-0000	10.000	506	CU,REC	0	506
HALVONIK, ELIZABETH P.	R07-0053-0000	22.580	56,885	CU,REC,CE	208,800	265,685
HAMBLET-JR., JOHN B	U13-0009-0000	1.200	42,900		0	42,900
HAMBLET-TRST, JOHN B.	U13-0005-0000	1.100	738,300		82,500	820,800
HAMBLET-TRST, JOHN B.	U13-0008-0000	1.100	42,700		0	42,700
HAMBLET-TRST., HOPE G.	U13-0004-0000	0.800	630,400		55,500	685,900

			Land		Building	Total
Property Owner	Map & Lot	Acres	Value		Value	Assessment
HAMLIN-JR., JAMES H. & ELAINE	R10-013A-0000	4.030	58,400		136,600	195,000
HANCOCK DEPOT ASSOCIATION	U08-0015-0000	15.000	291,200		124,000	415,200
HANCOCK ROAD REALTY TRUST	R07-0022-0000	23.000	1,687	CU,REC	0	1,687
HANEY, SANDRA P.	R09-0017-0000	1.500	47,800		102,100	149,900
HANLEY, EDWARD J. & CATHERINE	R11-0028-0000	4.000	96,800		127,200	224,000
HANSEL JR., JOHN P & SARAH H.	U15-0005-0000	1.400	744,300		73,100	817,400
HANSEN, PAUL & CHERYL	R02-049B-0000	11.020	56,076	CU	498,200	554,276
HANSON FAMILY TRUST	U04-0070-0000	0.100	80,000		101,700	181,700
HANSON-REV TRUSTEE, ELIZABETH	R08-0046-0000	5.010	778	CU	0	778
HANSON-REV TRUSTEE, ELIZABETH	R08-046A-0000	16.970	2,635	CU	0	2,635
HANSON-REV TRUSTEE, ELIZABETH	R08-046B-0000	16.660	126,099	CU	443,900	569,999
HANSON-REV TRUSTEE, ELIZABETH	R08-046C-0000	5.710	887	CU	0	887
HARDWICK, LAURIE N.	R10-013B-0000	13.900	55,814	CU	183,400	239,214
HARPER, LENTRICCHIA DAN& PAT	U09-0003-0000	5.000	125,000		144,100	269,100
HARRINGTON, RICHARD V. & LORRAINE	R08-027C-0000	11.200	71,383	CU	111,200	182,583
HARRIS CENTER	R03-0002-0000	78.000	2,632	CU,REC,CE	0	2,632
HARRIS CENTER	R03-0003-0000	190.000	4,548	CU,REC	0	4,548
HARRIS CENTER	R03-0045-0000	11.000	254	CU,REC,CE	0	254
HARRIS CENTER	R04-0008-0000	69.100	4,362	CU	0	4,362
HARRIS CENTER	R04-0009-0000	185.000	9,535	CU,REC	0	9,535
HARRIS CENTER	R04-0011-0000	99.800	3,177	CU,REC	0	3,177
HARRIS CENTER	R04-001B-0000	59.000	1,045	CU,REC	0	1,045
HARRIS CENTER	R04-009B-0000	3.400	78	CU,REC	0	78
HARRIS CENTER	R05-0007-0000	12.000	346	CU	0	346
HARRIS CENTER	R06-0032-0000	20.000	575	CU,REC	0	575
HARRIS CENTER	R06-0038-0000	8.130	138,100		850,100	988,200
HARRIS CENTER	R06-0039-0000	7.000	969	CU	0	969
HARRIS CENTER	R06-0040-0000	67.000	1,986	CU	0	1,986
HARRIS CENTER	R06-044B-0000	131.650	4,361	CU	0	4,361
HARRIS CENTER	R11-0001-0000	9.000	281	CU	0	281
HARRIS CENTER	R11-0005-0000	23.600	1,135	CU,REC	0	1,135
HARRIS CENTER	R11-0008-0000	7.000	236	CU	0	236
HARRIS CENTER	R13-0006-0000	98.000	1,928	CU,REC	0	1,928
HARRIS CENTER	R13-0007-0000	56.300	CU	CU	0	1,698
HARRIS CENTER	R13-0008-0000	24.600	950	CU	0	950
HARRIS CENTER FOR CONSERVATION		57.300	2,584	CU	0	2,584
HARRIS, MATTHEW R & KRISTIN D	R06-0045-0000	4.190	58,700		154,100	212,800
HARRISON FAMILY TRUST	R06-0036-0000	21.120	57,762	CU	230,100	287,862
HART, JOSEPH S. & LINDA C.	U16-0008-0000	0.800	741,700		272,500	1,014,200
HARTWELL, PETER	R10-0010-00M4	0.000	0		2,400	2,400
HASKINS, RICHARD M. & LOIS G.	U04-0080-0000	1.400	55,800		132,000	187,800
HASKINS, RICHARD M. & LOIS G.	U08-0011-0000	5.800	64,600		293,400	358,000
HATAB, JOHN O & KATHLEEN K	U04-0011-0000	0.400	95,000	•	292,600	387,600
HAVEY, MICHAEL D. & YASVIN, K	R07-0030-0000	2.400	54,400		261,500	315,900
HEATLEY, CAROLINE W.	U04-0005-0000	0.800	54,200		224,700	278,900
HECHT, BERNARD & JANET O.	U01-0007-0000	1.200	55,400		126,400	181,800
HEISSENBERGER, BRIGETTE S.	R11-0049-0000	4.130	61,300		188,800	250,100
HENNESSY, GALE	U08-0008-0000	0.500	53,000		120,100	173,100
HENNESSY, GALE	U08-0010-0000	4.940	62,900		127,100	190,000
HENRY, KIT & SANDERS, HENRY G	R06-0022-0000	23.800	63,060	CU,REC	177,200	240,260
HENSEL, NORMAN & HAZEL TRUSTEE	R11-0027-0000	4.000	96,800		240,000	336,800
HERR, DOROTHY R.	U14-0006-0000	1.920	793,400		109,500	902,900
HERTNEKY, PAUL B. & ROBBIE P.	R12-0009-0000	3.400	87,300		127,000	214,300

		_	Land		Building	Total
Property Owner	Map & Lot	Acres	<u>Value</u>		Value	Assessment
HERTZLER, GARY W. & JUDY B.	R02-0014-0000	21.635	74,400		279,300	353,700
HEYLIGER, FREDERICK & JUDITH	U02-0020-0000	0.700	53,800		173,800	227,600
HIGGINS, WILLIAM F.	R07-0002-0002	5.000	60,300		29,600	89,900
HIGLEY, JONATHAN D. & SHEA D.	R10-013D-0001	8.900	125,600		0	125,600
HIGLEY, JONATHAN D. & SHEA D.	U04-0037-0000	0.800	54,200		199,200	253,400
HILL, JACQUELINE & CAROLYN	R09-0061-0000	25.600	58,148	CU	76,700	134,848
HILL, JOHN C. & JANE D.	R07-0023-0000	4.020	57,126	CU	130,000	187,126
HILL, JOHN C. & JANE D.	R07-0024-0000	26.700	53,762	CU	0	53,762
HILLSBOROUGH CHRISTIAN	R09-076A-0000	5.323	63,600		417,900	481,500
HIRD, DOROTHY	R03-009A-0000	9.230	71,300		145,300	216,600
HIRD, DOROTHY	R03-009B-0000	0.260	9,000		0	9,000
HISTORICAL SOCIETY	U04-0026-0000	0.570	102,100		356,000	458,100
HIXSON, ARTHUR L. & LOIS A.	R08-027E-0000	6.500	97,900		139,400	237,300
HIXSON, RODNEY A. & CYNTHIA J.	R08-027D-0000	4.500	81,300		197,300	278,600
HODGE, GLEN R. & MARJORIE J.	R09-0096-0000	3.100	59,200		77,500	136,700
HOLBROOK, MATT AND MEGAN	R10-0010-00M2	0.000	0		1,100	1,100
HOLCOMB, GERALD W. & LAURA H.	R09-0036-0000	5.000	63,000		181,600	244,600
HOLFELNER, KEVIN ET AL	R07-0025-0000	9.280	71,400		204,800	276,200
HOLIAN, HILLARY & MATTHEW	U14-0009-0000	1.900	793,000		70,100	863,100
HOLMBERG, BROOK E.	U09-0002-0000	1.700	116,800		237,000	353,800
HOLT, ISAAC K.& SUSAN	R09-0099-0000	2.500	56,632	CU	101,500	158,132
HOLT, ISAAC K.& SUSAN	R09-100A-0000	9.300	510	CU	0	510
HOOTOR FARM, LLC.	R14-007A-0000	11.050	559	CU,REC	0	559
HOOTOR FARM, LLC.	R14-012A-0000	21.340	1,090	CU,REC	Ö	1,090
HOOTOR, FARM LLC	R14-0012-0000	10.660	53,805	CU,REC	139,100	192,905
HORTON, BILLY & GREGG, ROBIN	R07-0052-0000	1.000	55,000		231,600	286,600
HOWARD, DONNA	R10-0034-0000	0.000	0		9,500	9,500
HUBER-TRST., HENRY J.& JOAN E.	R02-0044-0000	62.000	1,789	CU	Ō	1,789
HUBER-TRST., HENRY J.& JOAN E.	R02-0046-0000	32.450	86,717	CU,REC	325,300	412,017
HUFNAGEL, JULIE	R10-0018-0000	4.200	56,400		0	56,400
HULICK FAMILY, LLC	U14-0012-0000	1.500	746,300		160,300	906,600
HULL, GERALD B. & REBECCA J.	U07-0009-0000	0.710	4,700		0	4,700
HULL, GERALD B. & REBECCA J.	U07-0010-0000	0.030	600		0	600
HULL, GERALD B. & REBECCA J.	U07-0018-0000	4.650	59,600		244,300	303,900
HUME, DAVID R.	U02-0011-0000	3.100	59,200		184,500	243,700
HUNTINGTON SAM & KLEIN RACHEL	R09-0083-0000	11.130	° 69,400		231,500	300,900
HUNTINGTON, DAVID S.&CHRISTINE	U08-0014-0000	0.600	53,400		309,300	362,700
HUNTLEY, GAIL E.	U03-0005-0000	5.460	63,900	011.05	130,500	194,400
HUNTLEY, ROBERT S.	U10-009A-0000	3.840	69	CU,CE	0	69
HUNTLEY, ROBERT S.	U10-009B-0000	6.730	121	CU,CE	0	121
HUNTLEY, ROBERT S. & GAIL E.	U10-0002-0000	4.200	57,749	CU,REC	199,000	256,749
HUTCHINSON, STEPHANIE	R02-049A-0000	5.010	63,000		211,300	274,300
INGALLS, CHRIS	R02-0022-0000	3.000	59,000		118,400	177,400
JACKSON, SANDRA V. TRUSTEE	U04-0013-0000	0.600	53,400		240,100	293,500
JACKSON, CHRISTOPHER	U01-0032-0000	1.300	55,600		115,600	171,200
JACKSON, ROBBYN & PRZYGOCKI T	U08-005B-0000	1.010	52,300	011.050	156,700	209,000
JACOBS, DIANA	R09-0001-0001	11.540	47,180	CU,REC	115,200	162,380
JACOBSON, CHRISTOPHER	R08-042C-0000	13.070	52,333	CU	243,300	295,633
JACOBSON, CHRISTOPHER & DARLEN	R08-0042-0000	6.188	56,800		156,600	213,400
JAQUITH, PETER & LINDA	R09-019A-0000	3.840	85,900		319,900	405,800
JARAMILLO, NELSON & MICHELLE	R02-0029-0000	1.100	55,200		241,400	296,600
JAREST, GRACE & MULHALL, ED	R01-0009-0000	3.600	3,600		0	3,600
JAREST, LORI J.	U05-0009-0000	1.300	55,600		124,800	180,400

Property Owner			-	Land		Building	Total
JEM HANDOCK REALTY, LLC U04-0072-0000 JOHNSON, COURTLAND M. & JANL JOHNSTON, DANIEL & JILL U14-0005-0000 JONES, GREGORY S. & KRISTINA M JONES, PHILIP & JANE U02-0031-0000 JOSEPH, BROCKE P. RO7-0032-0000 JOSEPH, BROCKE P. RO7-0032-0000 JOSEPH, BROCKE P. RO7-0032-0000 JOSEPH, LINDEN TRUSTEE U16-0015-0000 JOSEPH, LINDEN TRUSTEE U16-0015-0000 JOSEPH, LINDEN TRUSTEE U16-0015-0000 JOSEPH, LINDEN TRUSTEE U16-0015-0000 JOSEPH, TODD M. & JOAN C. R10-0001-0001 ROSPH, TODD M. & JOAN C. R10-0001-0001 RANNER, WERNER & GERTRUDE KASSARJIAN-TRUSTEES, J.B. & M.C. KASSARJIAN-TRUSTEES, J.B. & M.C. R10-0003-0000 KASSARJIAN-TRUSTEES, J.B. & M.C. R10-0003-0000 KASSARJIAN-TRUSTEES, J.B. & M.C. R10-0003-0000 RASSARJIAN-TRUSTEES, J.B. & M.C. R10-0003-0000 RANNER, WERNER & GERTRUDE R01-0040-00000 RASSARJIAN-TRUSTEES, J.B. & M.C. R10-0003-0000 R06-0051-00000 RELL, ROBERT F. & CYNTHIA R06-0051-0000 RENNEDY, ROBERT T. & MURIEL R11-0006-00000 RENNEDY, ROBERT T. & MURIEL R11-0006-00000 RENNEDY, ROBERT T. & MURIEL R11-0006-00000 RENNEDY, ROBERT T. & MURIEL R11-0006-000000 RENNEDY, ROBERT T. & MURIEL R11-0006-00000000 RENNEDY, ROBERT T. & MURIEL R11-0006-0000000 RENNEDY, ROBERT T. & MURIEL R11-0006-0000000 RENNEDY, ROBERT T. & MURIEL R11-0006-000000000 RENNEDY, ROBERT T. & MURIEL R11-0006-000000000 RENNEDY, ROBERT T. & MURIEL R11-0006-000000000 RENNEDY, ROBERT T. & MURIEL R11-0006-0000000000000000000000000000000	Property Owner	Map & Lot	Acres	Value			Assessment
JOHNSTON, DANIEL & JULE 14-0005-0000 1-900 7-93,000 7-93	JAREST, TED & MELISSA CHARRON-JA	AF U02-0029-0000	0.921	54,700		196,800	251,500
JOHNES, GREGORY S. & KRISTINA M U74-0005-0000 5.040 5.040 410,700 473,800 JONES, PHILIP & JANE U72-013-0000 5.040 55.200 146,800 202,000 JOSEPH, BROCKE P. R05-0038-0000 3.000 58,800 91,400 150,200 JOSEPH, INDEN TRUSTEE U16-0015-0000 2.000 77,000 378,700 120,400 JOSEPH, LINDEN TRUSTEE U16-0015-0000 2.000 77,000 378,700 120,400 JOSEPH, TODD M. & JOAN C. R10-0001-0001 2.000 75,700 379,300 454,300 JOSEPH, TODD M. & JOAN C. R10-0001-0001 2.000 2.700 75,800 141,800 199,600 L2,700 L	JEM HANCOCK REALTY, LLC	U04-0072-0000	0.200	85,000		98,500	183,500
JONES PHILIP & JANE JONES PHILIP & JANE JONES PHILIP & JANE JOSEPH, BROCKE P. JOSEPH, INDEN TRUSTEE JOSEPH, TODD M. & JOAN C. R10-0001-0000 JORD M. & JOAN C. R10-0001-0000 JORD M. & JOAN C. R10-0001-0000 JORD M. & JOAN C. R10-0001-0000 JOSEPH, TODD M. & JOAN C. RNINER, WERNER & GERTRUDE KASSARJIAN-TRUSTEES, J.B. & M.C. KASSARJIAN-TRUSTEES, J.B. & M.C. KASSARJIAN-TRUSTEES, J.B. & M.C. KEENE STATE COLLEGE KEENE STATE COLLEGE R13-0001-0000 RELLEHER, REGINA M. RELIR, ROBERT F. & GVYTHIA RENNEDY, ROBERT T. & MURIEL R10-005-0000 RENNEDY, ROBERT T. & MURIEL R11-0006-0000 RENNEDY, ROBERT T. & MURIEL R12-0021-0000 RENDEY, ROBERT T. & MURIEL R12-0021-0000 R12-0000 R12-0000 R12-0000 R12-0000 R12-0000 R12-0000 R12-0000 R12-0000 R12-0000 R12-00000 R12-00000 R12-0000 R12-00000 R12-00000 R12-0000 R12-0000 R12-00000 R12-00000	JOHNSON, COURTLAND M.& JAN L.	R06-0028-0000	22.560	56,463	CU	382,000	438,463
JORDAN, JOHN R07-0032-0000 JORDAN, JOHN R07-0032-0000 JOSEPH, BROCKE P. R03-0038-0000 R07-0032-0000	JOHNSTON, DANIEL & JILL	U14-0005-0000	1.900	793,000		708,300	1,501,300
JOSEPH, BROOKE P	JONES, GREGORY S. & KRISTINA M	R12-021A-0000	5.040	63,100		410,700	473,800
JOSEPH, IDNOEN TRUSTEE 16-0015-0000	JONES, PHILIP & JANE	U02-0031-0000	1.100	55,200		146,800	202,000
JOSEPH, INDEN TRUSTEE	JORDAN, JOHN	R07-0032-0000	10.730	71,400		189,200	260,600
JOSEPH, TODD M. & JOAN C. R10-0001-0000 2.900 57,000 297,000 297,000 12,700 12,700 12,700 12,700 141,800 199,600 12,700 141,800 199,600 12,700 141,800 199,600 141,800 199,600 141,800 199,600 141,800 199,600 141,800 199,600 141,800 199,600 141,800 199,600 141,800 199,600 141,800 199,600 141,800 199,600 141,800 199,600 141,800 199,600 141,800 199,600 141,800 199,600 141,800 199,600 141,800 199,600 141,800	JOSEPH, BROOKE P.	R03-0038-0000	3.000	58,800		91,400	150,200
JUDD, THOMAS W. JR. KANNER, WERNER & GERTRUDE KASSARJIAN-TRUSTEES, J.B. & M.C. KENER, STATE COLLEGE R13-0001-0000 REIL, ROBERT F. & CYNTHIA R06-0051-0000 RENLE, ROBERT F. & CYNTHIA R08-0022-0000 RENLED, ROBERT T. & MURIEL R11-0069-0000 RENNEDY, ROBERT T. & MURIEL R11-0069-0000 RENNEDY, ROBERT T. & MURIEL R12-0020A-0000 RENNEDY, ROBERT T. & MURIEL R12-0020A-0000 RENNEDY, ROBERT T. & MURIEL R12-0020A-0000 RENNEDY, ROBERT T. & MURIEL R12-0040-0000 RENNEDY, ROBERT T. & MURIEL R14-0050-0000 RENNEDY, ROBERT T. & MURIEL	JOSEPH, LINDEN TRUSTEE	U16-0015-0000	0.800	741,700		378,700	1,120,400
JUDD, THOMAS W. J.R.	JOSEPH, TODD M. & JOAN C.	R10-0001-0000	2.000	57,000		397,300	454,300
KANNER, WERNER & GERTRUDE R01-0040-0000 2.100 57,200 195,700 252,900 KASSARJIAN-TRUSTEES,J.B.& M.C. R10-0003-0000 43.000 51,515 CU 0 613 CU,CE 0 613 CU,CE 312,000 368,263 CU,CE 312,000 CU,CE C	JOSEPH, TODD M. & JOAN C.	R10-0001-0001	1.000	12,500			12,700
KASSARJIAN-TRUSTEES,J.B.& M.C. R10-0003-0000 43,000 51,515 CU 0 613 CU,CE	JUDD, THOMAS W. JR.	U05-0010-0000	2.400	57,800		141,800	199,600
KASSARJIAN-TRUSTEES, J.B.& M.C. RIO-0009-0000 19,000 613 CU/CE 0 613 KASSARJIAN-TRUSTEES, J.B.& M.C. U08-0013-0000 56,400 195 CU 0 195 KEENE STATE COLLEGE R13-0001-0000 86,000 1,701,500 0 1,701,500 KEELR, REGINA M. R06-0021-0000 6.163 106,600 197,900 304,500 KENNEDY, ROBERT T. & MURIEL R11-0006-0000 36.300 37,190 CU 155,600 217,990 KENNEDY, ROBERT T. & MURIEL R12-0202-0000 10.000 361 CU 0 37,190 KENNEDY, ROBERT T. & MURIEL R12-0202-0000 1.500 56,000 125,500 181,500 KENNEDY, ROBERT T. & MURIEL R12-0204-0000 1.500 56,000 125,500 181,500 KENNEDY, ROBERT T. & MURIEL R12-0204-0000 1.500 56,000 125,500 181,500 KENNEDY, ROBERT T. & MURIEL R12-0204-0000 1.500 56,000 125,500 181,500 KENNEDY, ROBERT T. & MURIEL R12-0204-0000 <td>KANNER, WERNER & GERTRUDE</td> <td>R01-0040-0000</td> <td>2.100</td> <td>57,200</td> <td></td> <td>195,700</td> <td>252,900</td>	KANNER, WERNER & GERTRUDE	R01-0040-0000	2.100	57,200		195,700	252,900
KASSARJIAN-TRUSTEES, J.B. & M.C. U08-0012-0000 36,000 56,263 CU CE 312,000 368,263 KASSARJIAN-TRUSTEES, J.B. & M.C. U08-0013-0000 5,400 195 CU 0 0 1,701,500 KEEINE STATE COLLEGE R13-0001-0000 86,000 1,701,500 0 1,701,500 KEIL, ROBERT F. & CYNTHIA R06-0051-0000 1,900 56,800 197,900 304,500 KEILHER, REGINAM R08-0023-0000 6,163 106,600 197,900 304,500 KENNEDY, ROBERT T. & MURIEL R11-0006-0000 36,300 37,190 CU,REC 0 37,190 KENNEDY, ROBERT T. & MURIEL R12-0021-0000 61,000 57,191 CU 153,600 210,791 KENNEDY, ROBIN & BENET P. R06-0052-0000 1,500 56,000 186,500 242,300 KERWIN, ALLISON E. R06-0052-0000 47,165 57,817 CU 179,900 237,717 KERWIN, CHARLES M. R06-0058-0000 36,510 53,901 CU 173,100 298,497 KERYIN, CHAR	KASSARJIAN-TRUSTEES,J.B.& M.C.	R10-0003-0000	43.000	51,515	CU	0	51,515
KASSARJIAN-TRUSTEES, J.B. & M.C. U08-0013-0000 5.400 195 CU 0 195 KEENE STATE COLLEGE R13-0001-0000 86.000 1,701,500 167,800 224,600 KEIL, ROBERT F. & CYNTHIA R06-0051-0000 1.900 56,800 167,800 224,600 KENNEDY, ROBERT T. & MURIEL R11-0006-0000 36.300 37,190 CU,REC 0 37,190 KENNEDY, ROBERT T. & MURIEL R12-0021-0000 6.100 57,191 CU 153,600 210,791 KENNEDY, ROBERT T. & MURIEL R12-0020-0000 10.000 361 CU 0 361 KENNEDY, ROBERT T. & MURIEL R12-0020-0000 1.500 56.000 125,500 181,500 KENNEY, ANNE TRUSTEE R06-0062-0000 47.165 57,817 CU 179,900 237,717 KERWIN, CHARLES M. R06-0065-0000 36.510 53,901 CU 138,900 192,801 KERWIN, SEAN & KIMBERLY R06-0068-0000 41.917 125,397 CU 173,100 298,497 KEVAN,	KASSARJIAN-TRUSTEES,J.B.& M.C.	R10-0009-0000	19.000	613	CU,CE	0	613
KEELR STATE COLLEGE R13-0001-0000 86.000 1,701,500 KEIL, ROBERT F. & CYNTHIA R06-0051-0000 1.900 56,800 167,800 224,600 KELLEHER, REGINA M. R08-0023-0000 6.163 106,600 197,900 304,500 KENNEDY, ROBERT T. & MURIEL R11-0006-0000 36.300 37,190 CU, REC 0 37,190 KENNEDY, ROBERT T. & MURIEL R12-0220-0000 10.000 361 CU 0 361 KENNEDY, ROBERT T. & MURIEL R12-02020-0000 1.500 56,000 125,500 181,500 KENNEDY, ROBERT T. & MURIEL R12-0204-0000 1.500 56,000 125,500 181,500 KENNEY, ANNE TRUSTEE R06-0052-0000 47.165 57,817 CU 179,900 237,717 KERWIN, CHARLES M. R06-0052-0000 36.510 53,901 CU 138,900 192,801 KERWIN, SEAN & KIMBERLY R06-0058-0000 41.917 125,397 CU 173,100 298,497 KETCHUM, PETER C. & SUZANNE P. R11-018-0000 52.00	KASSARJIAN-TRUSTEES,J.B.& M.C.	U08-0012-0000	36.000	56,263	CU,CE	312,000	368,263
KEIL, ROBERT F. & CYNTHIA R06-0051-0000 1.900 56,800 167,800 224,600 KELLEHER, REGINA M. R08-0023-0000 6.163 106,600 197,900 304,500 KENNEDY, ROBERT T. & MURIEL R11-0006-0000 36.300 37,190 CU,REC 0 37,190 KENNEDY, ROBERT T. & MURIEL R12-0021-0000 6.100 57,191 CU 153,600 210,791 KENNEDY, ROBERT T. & MURIEL R12-020A-0000 10.000 361 CU 0 361 KENNEDY, ROBERT T. & MURIEL R12-020A-0000 10.000 361 CU 0 361 KENNEDY, ROBERT T. & MURIEL R12-020A-0000 15.00 56,000 125,500 181,500 KENNEDY, ROBERT T. & MURIEL R12-020A-0000 1.500 56,000 125,500 181,500 KENNEY, ANNE TRUSTEE R07-0041-0000 1.400 55,800 186,500 223,717 KERWIN, CHARLES M. R06-0052-0000 24,165 57,817 CU 179,900 237,110 KERWIN, SEAN & KIMBERLY R06-0061-000	KASSARJIAN-TRUSTEES,J.B.& M.C.	U08-0013-0000	5.400	195	CU	0	195
KELLEHER, REGINA M. R08-0023-0000 61-63 106,600 197,900 304,500 KENNEDY, ROBERT T. & MURIEL R11-0006-0000 36.300 37,190 CU,REC 0 37,190 KENNEDY, ROBERT T. & MURIEL R12-0021-0000 6.100 57,191 CU 153,600 210,791 KENNEDY, ROBERT T. & MURIEL R12-0220A-0000 10.000 361 CU 0 361 KENNEDY, ROBIR S BENET P. R06-0052-0000 1.500 56,000 125,500 181,500 KENNEY, ANNE TRUSTEE R07-0041-0000 1.400 55,800 186,500 242,300 KERWIN, ALLISON E. R06-0062-0000 47,165 57,817 CU 179,900 237,717 KERWIN, CHARLES M. R06-0064-0000 24,457 1,103 CU 0 1,103 KERWIN, SEAN & KIMBERLY R06-0058-0000 41,917 125,397 CU 173,100 298,497 KETCHUM, PETER C. & SUZANNE P. R11-0018-0000 5.206 63,400 162,400 225,800 KEDD, ELLEN D. U04-	KEENE STATE COLLEGE	R13-0001-0000	86.000	1,701,500		0	1,701,500
KENNEDY, ROBERT T. & MURIEL R11-0006-0000 36.300 37,190 CU,REC 0 37,190 KENNEDY, ROBERT T. & MURIEL R12-0021-0000 6.100 57,191 CU 153,600 210,791 KENNEDY, ROBERT T. & MURIEL R12-020A-0000 10.000 361 CU 0 361 KENNEDY, ROBERT T. & MURIEL R12-020A-0000 1.500 56,000 125,500 181,500 KENNEY, ANNE TRUSTEE R06-0062-0000 1.400 55,800 186,500 242,300 KERWIN, ALLISON E. R06-0062-0000 47.165 57,817 CU 179,900 237,717 KERWIN, CHARLES M. R06-0064-0000 47.165 57,901 CU 138,900 192,801 KERWIN, SEAN & KIMBERLY R06-0064-0000 15.096 681 CU 0 681 KETCHUM, PETER C. & SUZANNE P. R01-0012-0000 5.200 63,400 162,400 225,800 KIDD, ELLEN D. U04-0023-0000 0.180 40,700 188,600 229,300 KIEPATRICK, KEITH R11-0054-00	KEIL, ROBERT F. & CYNTHIA	R06-0051-0000	1.900	56,800		167,800	224,600
KENNEDY, ROBERT T. & MURIEL R12-0021-0000 6.100 57,191 CU 153,600 210,791 KENNEDY, ROBERT T. & MURIEL R12-020A-0000 10.000 361 CU 0 361 KENNEDY, ROBIN & BENET P. R06-0052-0000 1.500 56,000 125,500 181,500 KENNEY, ANNE TRUSTEE R07-0041-0000 1.400 55,800 186,500 242,300 KERWIN, ALLISON E. R06-0052-0000 47,165 57,817 CU 179,900 237,717 KERWIN, CHARLES M. R06-0055-0000 36,510 53,901 CU 138,900 192,801 KERWIN, SEAN & KIMBERLY R06-0056-0000 14,1917 125,397 CU 173,100 298,497 KETCHUM, PETER C. & SUZANNE P. R11-0018-0000 5,200 63,400 162,400 225,800 KEZOHN, THOMAS D. U01-0021-0000 2,250 57,500 163,000 220,500 KIDD, ELLEN D. U04-0023-0000 1,260 330,500 216,800 547,300 KIERSTEAD, MARILLYN U04-0032-0000	KELLEHER, REGINA M.	R08-0023-0000	6.163	106,600		197,900	304,500
KENNEDY, ROBERT T. & MURIEL R12-020A-0000 10.000 361 CU 0 361 KENNEDY, ROBERT P. R06-0052-0000 1.500 56,000 125,500 181,	KENNEDY, ROBERT T. & MURIEL	R11-0006-0000	36.300	37,190	CU,REC		
KENNEDY, ROBERT T. & MURIEL R12-020A-0000 10.000 361 CU 0 361 KENNEDY, ROBERT P. R06-0052-0000 1.500 56,000 125,500 181,	KENNEDY, ROBERT T. & MURIEL	R12-0021-0000	6.100	57,191	CU	153,600	
KENNEY, ANNE TRUSTEE R07-0041-0000 1.400 55,800 186,500 242,300 KERWIN, ALLISON E. R06-0062-0000 47.165 57,817 CU 179,900 237,717 KERWIN, CHARLES M. R06-0065-0000 36,510 53,901 CU 138,900 192,801 KERWIN, CHARLES M. R06-0064-0000 24,457 1,103 CU 0 1,103 KERWIN, SEAN & KIMBERLY R06-0061-0000 15,096 681 CU 0 681 KETCHUM, PETER C. & SUZANNE P. R11-0018-0000 5,200 63,400 162,400 225,800 KEVAN, THOMAS D. U01-0021-0000 2,250 57,500 163,000 220,500 KIDD, ELLEN D. U04-0023-0000 0.180 40,700 188,600 229,300 KIDR, EGENGE JR & DIANE M U09-0094-0000 1,260 330,500 216,800 547,300 KILERSTEAD, MARILYN U04-0052-0000 0.700 53,800 207,900 261,700 KILENA, FIRACY L. R09-0019-0000 51,20 63,200		R12-020A-0000	10.000	361	CU		
KERWIN, ALLISON E. R06-0062-0000 47.165 57,817 CU 179,900 237,717 KERWIN, CHARLES M. R06-0055-0000 36.510 53,901 CU 138,900 192,801 KERWIN, CHARLES M. R06-0064-0000 24.457 1,103 CU 0 0 1,103 KERWIN, SEAN & KIMBERLY R06-0058-0000 41.917 125,397 CU 173,100 298,497 KERWIN, SEAN & KIMBERLY R06-0061-0000 15.096 681 CU 0 681 KETCHUM, PETER C. & SUZANNE P. R11-0018-0000 5.200 63,400 162,400 225,800 KEVAN, THOMAS D. U04-0023-0000 0.180 40,700 188,600 229,300 KIDD, ELLEN D. U04-0023-0000 1.260 330,500 216,800 547,300 KIERSTEAD, MARILYN U04-0052-0000 1.260 330,500 216,800 547,300 KIERSTEAD, MARILYN U04-0052-0000 12.200 57,681 CU 121,600 179,281 KINNEY, TRACY L. R09-0019-0000 <td>KENNEDY, ROBIN & BENET P.</td> <td>R06-0052-0000</td> <td>1.500</td> <td>56,000</td> <td></td> <td>125,500</td> <td>181,500</td>	KENNEDY, ROBIN & BENET P.	R06-0052-0000	1.500	56,000		125,500	181,500
KERWIN, CHARLES M. R06-0055-0000 36.510 53,901 CU 138,900 192,801 KERWIN, CHARLES M. R06-0064-0000 24.457 1,103 CU 0 1,103 KERWIN, SEAN & KIMBERLY R06-0058-0000 41.917 125,397 CU 173,100 298,497 KERWIN, SEAN & KIMBERLY R06-0061-0000 15.096 681 CU 0 681 KETCHUM, PETER C. & SUZANNE P. R11-0018-0000 5.200 63,400 162,400 225,800 KEVAN, THOMAS D. U01-0021-0000 2.250 57,500 163,000 220,500 KIDD, ELLEN D. U04-0023-0000 1.260 330,500 216,800 547,300 KIDR, GEORGE JR & DIANE M U09-0094-0000 1.260 330,500 20,7900 261,700 KILERSTEAD, MARILYN U04-0052-0000 0.700 53,800 207,900 261,700 KLEIN, ELIZABETH B. R11-0054-0000 12.200 57,681 CU 121,600 179,281 KINNEY, TRACY L. R09-0019-0000 5.120	KENNEY, ANNE TRUSTEE	R07-0041-0000	1.400	55,800		186,500	242,300
KERWIN, CHARLES M. R06-0055-0000 36.510 53,901 CU 138,900 192,801 KERWIN, CHARLES M. R06-0064-0000 24.457 1,103 CU 0 1,103 KERWIN, SEAN & KIMBERLY R06-0058-0000 41.917 125,397 CU 173,100 298,497 KERWIN, SEAN & KIMBERLY R06-0061-0000 15.096 681 CU 0 681 KETCHUM, PETER C. & SUZANNE P. R11-0018-0000 5.200 63,400 162,400 225,800 KEVAN, THOMAS D. U01-0021-0000 2.250 57,500 163,000 220,500 KIDD, ELLEN D. U04-0023-0000 1.80 40,700 188,600 229,300 KIDD, GEORGE JR & DIANE M U09-009A-0000 1.260 330,500 216,800 547,300 KIERSTEAD, MARILYN U04-0052-0000 0.700 53,800 207,900 261,700 KLEIN, ELIZABETH B. R11-0054-0000 12.200 57,681 CU 121,600 179,281 KINNEY, TRACY L. R09-0019-0000 5.120 <	KERWIN, ALLISON E.	R06-0062-0000	47.165	57,817	CU	179,900	237,717
KERWIN, CHARLES M. R06-0064-0000 24.457 1,103 CU 0 1,103 KERWIN,SEAN & KIMBERLY R06-0058-0000 41.917 125,397 CU 173,100 298,497 KERWIN,SEAN & KIMBERLY R06-0061-0000 15.096 681 CU 0 681 KETCHUM, PETER C. & SUZANNE P. R11-0018-0000 5.200 63,400 162,400 225,800 KEVAN, THOMAS D. U01-0021-0000 2.250 57,500 163,000 220,500 KIDD, GEORGE JR & DIANE M U09-009A-0000 1.260 330,500 216,800 547,300 KIERSTEAD, MARILYN U04-0052-0000 0.700 53,800 207,900 261,700 KILPATRICK, KEITH R11-0054-0000 12.200 57,681 CU 121,600 179,281 KINNEY, TRACY L. R09-0019-0000 5.120 63,200 170,900 234,100 KLEIN, ELIZABETH B. R02-018A-0000 1.620 26,200 0 26,200 KLEIN, ELIZABETH B. R08-0004-0000 217.000 9,784 <	KERWIN, CHARLES M.	R06-0055-0000	36.510	53,901	CU	138,900	
KERWIN,SEAN & KIMBERLY R06-0058-0000 41.917 125,397 CU 173,100 298,497 KERWIN,SEAN & KIMBERLY R06-0061-0000 15.096 681 CU 0 681 KETCHUM, PETER C. & SUZANNE P. R11-0018-0000 5.200 63,400 162,400 225,800 KEVAN, THOMAS D. U01-0021-0000 2.250 57,500 163,000 220,500 KIDD, ELLEN D. U04-0023-0000 0.180 40,700 188,600 229,300 KIDD, GEORGE JR & DIANE M U09-009A-0000 1.260 330,500 216,800 547,300 KIERSTEAD, MARILYN U04-0052-0000 0.700 53,800 207,900 261,700 KILPATRICK, KEITH R11-0054-0000 12.200 57,681 CU 121,600 179,281 KINNEY, TRACY L. R09-0019-0000 5.120 63,200 170,900 234,100 KLEIN, ELIZABETH B. R02-0030-0000 7.850 68,700 198,400 267,100 KLEIN, ELIZABETH B. R08-0004-0000 1,620 26,200 0	KERWIN, CHARLES M.	R06-0064-0000	24.457		CU	0	
KERWIN,SEAN & KIMBERLY R06-0061-0000 15.096 681 CU 0 681 KETCHUM, PETER C. & SUZANNE P. R11-0018-0000 5.200 63,400 162,400 225,800 KEVAN, THOMAS D. U01-0021-0000 2.250 57,500 163,000 220,500 KIDD, ELLEN D. U04-0023-0000 0.180 40,700 188,600 229,300 KIDD, GEORGE JR & DIANE M U09-009A-0000 1.260 330,500 216,800 547,300 KIERSTEAD, MARILYN U04-0052-0000 0.700 53,800 207,900 261,700 KILPATRICK, KEITH R11-0054-0000 12.200 57,681 CU 121,600 179,281 KINNEY, TRACY L. R09-0019-0000 5.120 63,200 170,900 234,100 KLEIN, ELIZABETH B. R02-0030-0000 7.850 68,700 198,400 267,100 KLEIN, ELIZABETH B. R08-0040-0000 1.620 26,200 0 26,200 KLEIN, ELIZABETH B. R08-0020-0000 3.100 481 CU 0 9,7	KERWIN,SEAN & KIMBERLY	R06-0058-0000	41.917		CU	173,100	
KEVAN, THOMAS D. U01-0021-0000 2.250 57,500 163,000 220,500 KIDD, ELLEN D. U04-0023-0000 0.180 40,700 188,600 229,300 KIDD, GEORGE JR & DIANE M U09-009A-0000 1.260 330,500 216,800 547,300 KIERSTEAD, MARILYN U04-0052-0000 0.700 53,800 207,900 261,700 KILPATRICK, KEITH R11-0054-0000 12.200 57,681 CU 121,600 179,281 KINNEY, TRACY L. R09-0019-0000 5.120 63,200 170,900 234,100 KLEIN, ELIZABETH B. R02-0030-0000 7.850 68,700 198,400 267,100 KLEIN, ELIZABETH B. R02-018A-0000 1.620 26,200 0 26,200 KLEIN, ELIZABETH B. R08-0004-0000 217.000 9,784 CU 0 9,784 KLEIN, ELIZABETH B. R08-0020-0000 3.100 481 CU 0 483 KLEIN, ELIZABETH B. R08-0089-0000 1.000 41,300 46,300 87,600 <	KERWIN, SEAN & KIMBERLY	R06-0061-0000	15.096		CU		
KIDD, ELLEN D. U04-0023-0000 0.180 40,700 188,600 229,300 KIDD, GEORGE JR & DIANE M U09-009A-0000 1.260 330,500 216,800 547,300 KIERSTEAD, MARILYN U04-0052-0000 0.700 53,800 207,900 261,700 KILPATRICK, KEITH R11-0054-0000 12.200 57,681 CU 121,600 179,281 KINNEY, TRACY L. R09-0019-0000 5.120 63,200 170,900 234,100 KLEIN, ELIZABETH B. R02-030-0000 7.850 68,700 198,400 267,100 KLEIN, ELIZABETH B. R02-018A-0000 1.620 26,200 0 26,200 KLEIN, ELIZABETH B. R08-004-0000 217.000 9,784 CU 0 9,784 KLEIN, ELIZABETH B. R08-0020-0000 3.100 481 CU 0 481 KLEIN, ELIZABETH B. R08-0089-0000 1.000 41,300 46,300 87,600 KLEIN, ELIZABETH B. R08-0089-0000 10.00 41,300 46,300 87,600 </td <td>KETCHUM, PETER C. & SUZANNE P.</td> <td>R11-0018-0000</td> <td>5.200</td> <td>63,400</td> <td></td> <td>162,400</td> <td>225,800</td>	KETCHUM, PETER C. & SUZANNE P.	R11-0018-0000	5.200	63,400		162,400	225,800
KIDD, ELLEN D. U04-0023-0000 0.180 40,700 188,600 229,300 KIDD, GEORGE JR & DIANE M U09-009A-0000 1.260 330,500 216,800 547,300 KIERSTEAD, MARILYN U04-0052-0000 0.700 53,800 207,900 261,700 KILPATRICK, KEITH R11-0054-0000 12.200 57,681 CU 121,600 179,281 KINNEY, TRACY L. R09-0019-0000 5.120 63,200 170,900 234,100 KLEIN, ELIZABETH B. R02-030-0000 7.850 68,700 198,400 267,100 KLEIN, ELIZABETH B. R02-018A-0000 1.620 26,200 0 26,200 KLEIN, ELIZABETH B. R08-004-0000 217.000 9,784 CU 0 9,784 KLEIN, ELIZABETH B. R08-0020-0000 3.100 481 CU 0 481 KLEIN, ELIZABETH B. R08-0089-0000 1.000 41,300 46,300 87,600 KLEIN, ELIZABETH B. R08-0089-0000 10.00 41,300 46,300 87,600 </td <td>KEVAN, THOMAS D.</td> <td>U01-0021-0000</td> <td>2.250</td> <td>57,500</td> <td></td> <td>163,000</td> <td>220,500</td>	KEVAN, THOMAS D.	U01-0021-0000	2.250	57,500		163,000	220,500
KIERSTEAD, MARILYN U04-0052-0000 0.700 53,800 207,900 261,700 KILPATRICK, KEITH R11-0054-0000 12.200 57,681 CU 121,600 179,281 KINNEY, TRACY L. R09-0019-0000 5.120 63,200 170,900 234,100 KLEIN, ELIZABETH B. R02-0030-0000 7.850 68,700 198,400 267,100 KLEIN, ELIZABETH B. R02-018A-0000 1.620 26,200 0 26,200 KLEIN, ELIZABETH B. R08-0004-0000 217.000 9,784 CU 0 9,784 KLEIN, ELIZABETH B. R08-0020-0000 3.100 481 CU 0 481 KLEIN, ELIZABETH B. R08-0075-0000 39.000 1,868 CU 0 1,868 KLEIN, ELIZABETH B. R08-0089-0000 1.000 41,300 46,300 87,600 KLEIN, JOSHUA B. R08-0090-0000 11.300 1,755 CU 0 1,755 KLEIN, JOSHUA B. R08-0087-0000 10.700 675 CU 0	KIDD, ELLEN D.	U04-0023-0000	0.180	40,700		188,600	229,300
KILPATRICK, KEITH R11-0054-0000 12.200 57,681 CU 121,600 179,281 KINNEY, TRACY L. R09-0019-0000 5.120 63,200 170,900 234,100 KLEIN, ELIZABETH B. R02-0030-0000 7.850 68,700 198,400 267,100 KLEIN, ELIZABETH B. R02-018A-0000 1.620 26,200 0 26,200 KLEIN, ELIZABETH B. R08-0004-0000 217.000 9,784 CU 0 9,784 KLEIN, ELIZABETH B. R08-0020-0000 3.100 481 CU 0 481 KLEIN, ELIZABETH B. R08-0075-0000 39.000 1,868 CU 0 1,868 KLEIN, ELIZABETH B. R08-0089-0000 10.000 41,300 46,300 87,600 KLEIN, JOSHUA B. R08-0090-0000 11.300 1,755 CU 0 1,755 KLEIN, JOSHUA B. R08-0087-0000 10.700 675 CU 0 675 KLIN, JOSHUA B. R08-0088-0000 2.200 57,400 136,600	KIDD, GEORGE JR & DIANE M	U09-009A-0000	1.260	330,500			
KILPATRICK, KEITH R11-0054-0000 12.200 57,681 CU 121,600 179,281 KINNEY, TRACY L. R09-0019-0000 5.120 63,200 170,900 234,100 KLEIN, ELIZABETH B. R02-0030-0000 7.850 68,700 198,400 267,100 KLEIN, ELIZABETH B. R02-018A-0000 1.620 26,200 0 26,200 KLEIN, ELIZABETH B. R08-0004-0000 217.000 9,784 CU 0 9,784 KLEIN, ELIZABETH B. R08-0020-0000 3.100 481 CU 0 481 KLEIN, ELIZABETH B. R08-0075-0000 39.000 1,868 CU 0 1,868 KLEIN, ELIZABETH B. R08-0089-0000 1.000 41,300 46,300 87,600 KLEIN, JOSHUA B. R08-0090-0000 11.300 1,755 CU 0 1,755 KLEIN, JOSHUA B. R08-0087-0000 10.700 675 CU 0 675 KLEIN, JOSHUA B. R08-0088-0000 2.200 57,400 136,600	KIERSTEAD, MARILYN	U04-0052-0000	0.700	53,800		207,900	261,700
KINNEY, TRACY L. R09-0019-0000 5.120 63,200 170,900 234,100 KLEIN, ELIZABETH B. R02-0030-0000 7.850 68,700 198,400 267,100 KLEIN, ELIZABETH B. R02-018A-0000 1.620 26,200 0 26,200 KLEIN, ELIZABETH B. R08-0004-0000 217.000 9,784 CU 0 9,784 KLEIN, ELIZABETH B. R08-0020-0000 3.100 481 CU 0 481 KLEIN, ELIZABETH B. R08-0075-0000 39.000 1,868 CU 0 1,868 KLEIN, ELIZABETH B. R08-0089-0000 1.000 41,300 46,300 87,600 KLEIN, ELIZABETH B. R08-0090-0000 11.300 1,755 CU 0 1,755 KLEIN, JOSHUA B. KOB-0088-0000 1.000 115,000 136,600 194,000 KLUG, DONALD & MARGARITA U04-0065-0000 1.000 115,000 263,500 378,500 KOKOSKI, EDWARD M. & LYNNE M. R02-0048-0000 3.000 53,500 199,300 252,800 KOKOSKI, MICHAEL & HANNAH R11-0047-0000 4.400 61,800 167,200 229,000 KOZAK, PAULA R07-055C-0000 65.560 51,563 CU,REC,CE 170,300 221,863	KILPATRICK, KEITH	R11-0054-0000	12.200	57,681	CU	121,600	
KLEIN, ELIZABETH B. R02-018A-0000 1.620 26,200 0 26,200 KLEIN, ELIZABETH B. R08-0004-0000 217.000 9,784 CU 0 9,784 KLEIN, ELIZABETH B. R08-0020-0000 3.100 481 CU 0 481 KLEIN, ELIZABETH B. R08-0075-0000 39.000 1,868 CU 0 1,868 KLEIN, ELIZABETH B. R08-0089-0000 1.000 41,300 46,300 87,600 KLEIN, ELIZABETH B. R08-0089-0000 11.300 1,755 CU 0 1,755 KLEIN, JOSHUA B. R08-0090-0000 10.700 675 CU 0 675 KLEIN, JOSHUA B. R08-0087-0000 10.700 675 CU 0 675 KLEIN, JOSHUA B. R08-0088-0000 2.200 57,400 136,600 194,000 KLUG, DONALD & MARGARITA U04-0065-0000 1.000 115,000 .263,500 378,500 KOKOSKI, MICHAEL & HANNAH R11-0047-0000 4.400 61,800 167,200	KINNEY, TRACY L.	R09-0019-0000	5.120	63,200		170,900	
KLEIN, ELIZABETH B. R08-0004-0000 217.000 9,784 CU 0 9,784 KLEIN, ELIZABETH B. R08-0020-0000 3.100 481 CU 0 481 KLEIN, ELIZABETH B. R08-0075-0000 39.000 1,868 CU 0 1,868 KLEIN, ELIZABETH B. R08-0089-0000 1.000 41,300 46,300 87,600 KLEIN, ELIZABETH B. R08-0099-0000 11.300 1,755 CU 0 1,755 KLEIN, JOSHUA B. R08-0090-0000 10.700 675 CU 0 675 KLEIN, JOSHUA B. R08-0087-0000 10.700 675 CU 0 675 KLEIN, JOSHUA B. R08-0088-0000 2.200 57,400 136,600 194,000 KLUG, DONALD & MARGARITA U04-0065-0000 1.000 115,000 263,500 378,500 KOKOSKI, EDWARD M. & LYNNE M. R02-0048-0000 3.000 53,500 199,300 252,800 KOSLOW, JOSEPH G.& BETTY J. R11-0017-0000 8.600 70,000	KLEIN, ELIZABETH B.	R02-0030-0000	7.850	68,700		198,400	267,100
KLEIN, ELIZABETH B. R08-0020-0000 3.100 481 CU 0 481 KLEIN, ELIZABETH B. R08-0075-0000 39.000 1,868 CU 0 1,868 KLEIN, ELIZABETH B. R08-0089-0000 1.000 41,300 46,300 87,600 KLEIN, ELIZABETH B. R08-0090-0000 11.300 1,755 CU 0 1,755 KLEIN, JOSHUA B. R08-0003-0000 26.100 57,009 CU 355,500 412,509 KLEIN, JOSHUA B. R08-0087-0000 10.700 675 CU 0 675 KLEIN, JOSHUA B. R08-0088-0000 2.200 57,400 136,600 194,000 KLUG, DONALD & MARGARITA U04-0065-0000 1.000 115,000 263,500 378,500 KOKOSKI, EDWARD M. & LYNNE M. R02-0048-0000 3.000 53,500 199,300 252,800 KOKOSKI, MICHAEL & HANNAH R11-0047-0000 4.400 61,800 167,200 229,000 KOZAK, PAULA R07-055C-0000 65.560 51,563 CU,	KLEIN, ELIZABETH B.	R02-018A-0000	1.620	26,200		0	26,200
KLEIN, ELIZABETH B. R08-0075-0000 39.000 1,868 CU 0 1,868 KLEIN, ELIZABETH B. R08-0089-0000 1.000 41,300 46,300 87,600 KLEIN, ELIZABETH B. R08-0090-0000 11.300 1,755 CU 0 1,755 KLEIN, JOSHUA B. R08-0003-0000 26.100 57,009 CU 355,500 412,509 KLEIN, JOSHUA B. R08-0087-0000 10.700 675 CU 0 675 KLEIN, JOSHUA B. R08-0088-0000 2.200 57,400 136,600 194,000 KLUG, DONALD & MARGARITA U04-0065-0000 1.000 115,000 263,500 378,500 KOKOSKI, EDWARD M. & LYNNE M. R02-0048-0000 3.000 53,500 199,300 252,800 KOKOSKI, MICHAEL & HANNAH R11-0047-0000 4.400 61,800 167,200 229,000 KOZAK, PAULA R07-055C-0000 65.560 51,563 CU,REC,CE 170,300 221,863	KLEIN, ELIZABETH B.	R08-0004-0000	217.000	9,784	CU	0	
KLEIN, ELIZABETH B. R08-0089-0000 1.000 41,300 46,300 87,600 KLEIN, ELIZABETH B. R08-0090-0000 11.300 1,755 CU 0 1,755 KLEIN, JOSHUA B. R08-0003-0000 26.100 57,009 CU 355,500 412,509 KLEIN, JOSHUA B. R08-0087-0000 10.700 675 CU 0 675 KLEIN, JOSHUA B. R08-0088-0000 2.200 57,400 136,600 194,000 KLUG, DONALD & MARGARITA U04-0065-0000 1.000 115,000 263,500 378,500 KOKOSKI, EDWARD M. & LYNNE M. R02-0048-0000 3.000 53,500 199,300 252,800 KOKOSKI, MICHAEL & HANNAH R11-0047-0000 4.400 61,800 167,200 229,000 KOZAK, PAULA R07-055C-0000 65.560 51,563 CU,REC,CE 170,300 221,863	KLEIN, ELIZABETH B.	R08-0020-0000	3.100	481	CU	0	481
KLEIN, ELIZABETH B. R08-0090-0000 11.300 1,755 CU 0 1,755 KLEIN, JOSHUA B. R08-0003-0000 26.100 57,009 CU 355,500 412,509 KLEIN, JOSHUA B. R08-0087-0000 10.700 675 CU 0 675 KLEIN, JOSHUA B. R08-0088-0000 2.200 57,400 136,600 194,000 KLUG, DONALD & MARGARITA U04-0065-0000 1.000 115,000 263,500 378,500 KOKOSKI, EDWARD M. & LYNNE M. R02-0048-0000 3.000 53,500 199,300 252,800 KOKOSKI, MICHAEL & HANNAH R11-0047-0000 4.400 61,800 167,200 229,000 KOZAK, PAULA R07-055C-0000 65.560 51,563 CU,REC,CE 170,300 221,863	KLEIN, ELIZABETH B.	R08-0075-0000	39.000	1,868	CU	0	1,868
KLEIN, ELIZABETH B. R08-0090-0000 11.300 1,755 CU 0 1,755 KLEIN, JOSHUA B. R08-0003-0000 26.100 57,009 CU 355,500 412,509 KLEIN, JOSHUA B. R08-0087-0000 10.700 675 CU 0 675 KLEIN, JOSHUA B. R08-0088-0000 2.200 57,400 136,600 194,000 KLUG, DONALD & MARGARITA U04-0065-0000 1.000 115,000 263,500 378,500 KOKOSKI, EDWARD M. & LYNNE M. R02-0048-0000 3.000 53,500 199,300 252,800 KOKOSKI, MICHAEL & HANNAH R11-0047-0000 4.400 61,800 167,200 229,000 KOZAK, PAULA R07-055C-0000 65.560 51,563 CU,REC,CE 170,300 221,863	KLEIN, ELIZABETH B.	R08-0089-0000	1.000	41,300		46,300	87,600
KLEIN, JOSHUA B. R08-0003-0000 26.100 57,009 CU 355,500 412,509 KLEIN, JOSHUA B. R08-0087-0000 10.700 675 CU 0 675 KLEIN, JOSHUA B. R08-0088-0000 2.200 57,400 136,600 194,000 KLUG, DONALD & MARGARITA U04-0065-0000 1.000 115,000 263,500 378,500 KOKOSKI, EDWARD M. & LYNNE M. R02-0048-0000 3.000 53,500 199,300 252,800 KOKOSKI, MICHAEL & HANNAH R11-0047-0000 4.400 61,800 167,200 229,000 KOSLOW, JOSEPH G.& BETTY J. R11-0017-0000 8.600 70,000 285,300 355,300 KOZAK, PAULA R07-055C-0000 65.560 51,563 CU,REC,CE 170,300 221,863	KLEIN, ELIZABETH B.	R08-0090-0000	11.300	1,755	CU	0	
KLEIN, JOSHUA B. R08-0087-0000 10.700 675 CU 0 675 KLEIN, JOSHUA B. R08-0088-0000 2.200 57,400 136,600 194,000 KLUG, DONALD & MARGARITA U04-0065-0000 1.000 115,000 263,500 378,500 KOKOSKI, EDWARD M. & LYNNE M. R02-0048-0000 3.000 53,500 199,300 252,800 KOKOSKI, MICHAEL & HANNAH R11-0047-0000 4.400 61,800 167,200 229,000 KOSLOW, JOSEPH G.& BETTY J. R11-0017-0000 8.600 70,000 285,300 355,300 KOZAK, PAULA R07-055C-0000 65.560 51,563 CU,REC,CE 170,300 221,863	KLEIN, JOSHUA B.	R08-0003-0000			CU	355,500	
KLEIN, JOSHUA B. R08-0088-0000 2.200 57,400 136,600 194,000 KLUG, DONALD & MARGARITA U04-0065-0000 1.000 115,000 263,500 378,500 KOKOSKI, EDWARD M. & LYNNE M. R02-0048-0000 3.000 53,500 199,300 252,800 KOKOSKI, MICHAEL & HANNAH R11-0047-0000 4.400 61,800 167,200 229,000 KOSLOW, JOSEPH G.& BETTY J. R11-0017-0000 8.600 70,000 285,300 355,300 KOZAK, PAULA R07-055C-0000 65.560 51,563 CU,REC,CE 170,300 221,863	KLEIN, JOSHUA B.	R08-0087-0000			CU		
KLUG, DONALD & MARGARITA U04-0065-0000 1.000 115,000 263,500 378,500 KOKOSKI, EDWARD M. & LYNNE M. R02-0048-0000 3.000 53,500 199,300 252,800 KOKOSKI, MICHAEL & HANNAH R11-0047-0000 4.400 61,800 167,200 229,000 KOSLOW, JOSEPH G.& BETTY J. R11-0017-0000 8.600 70,000 285,300 355,300 KOZAK, PAULA R07-055C-0000 65.560 51,563 CU,REC,CE 170,300 221,863	KLEIN, JOSHUA B.	R08-0088-0000				136,600	
KOKOSKI, EDWARD M. & LYNNE M. R02-0048-0000 3.000 53,500 199,300 252,800 KOKOSKI, MICHAEL & HANNAH R11-0047-0000 4.400 61,800 167,200 229,000 KOSLOW, JOSEPH G.& BETTY J. R11-0017-0000 8.600 70,000 285,300 355,300 KOZAK, PAULA R07-055C-0000 65.560 51,563 CU,REC,CE 170,300 221,863							
KOKOSKI, MICHAEL & HANNAH R11-0047-0000 4.400 61,800 167,200 229,000 KOSLOW, JOSEPH G.& BETTY J. R11-0017-0000 8.600 70,000 285,300 355,300 KOZAK, PAULA R07-055C-0000 65.560 51,563 CU,REC,CE 170,300 221,863							
KOSLOW, JOSEPH G.& BETTY J. R11-0017-0000 8.600 70,000 285,300 355,300 KOZAK, PAULA R07-055C-0000 65.560 51,563 CU,REC,CE 170,300 221,863							
KOZAK, PAULA R07-055C-0000 65.560 51,563 CU,REC,CE 170,300 221,863							
					CU,REC.CE		

			Land		Building	<u>Total</u>
Property Owner	Map & Lot	Acres	Value		Value	Assessment
KUCHINOS, JILL E.	U13-001A-0000	2.300	682,200		199,600	881,800
KUCHINOS, MICHAEL D.	R12-0020-0000	67.900	54,402	CU,REC	0	54,402
LACHANCE REVOCABLE TRUST	U08-0002-0000	0.400	51,800		132,400	184,200
LAENG-GILLIATT, STEFAN & SARAH	U09-0016-0000	1.239	115,600		316,900	432,500
LAMB, LACEY A.	R09-0045-0000	3.693	60,400		141,000	201,400
LANDRIANI, CHERYL A. & ROBERT	U10-0018-0001	1.330	50,700		0	50,700
LANGEVIN, ERIC & MARGERY	R07-0003-0000	17.500	57,347	CU,REC	190,700	248,047
LAPLANTE, ROBERTA & DANIEL J.	U09-0001-0000	34.293	68,408	CU,CE	432,200	500,608
LAPPEN, ALYSSA A.	U10-0006-0000	2.100	56,800		91,000	147,800
LARRABEE III, ROCKWELL & JANET	R11-0016-0000	20.586	93,873	CU	510,700	604,573
LASKEY-RIGROD, PIERCE	U01-0006-0000	1.050	12,600		0	12,600
LASKEY-RIGROD, PIERCE	U01-0019-0000	1.070	55,100		234,900	290,000
LATTI, MURRAY & BARBARA	R10-0014-0000	3.200	59,400		216,400	275,800
LAWLER, DANIEL & SHERRY	U02-027B-0000	11.280	712	CU	0	712
LEACH, EDWARD R.	R08-027B-0000	5.300	82,900		260,400	343,300
LEARY, PATRICK J.	R14-0009-0001	12.130	766	CU,REC	O	766
LEARY, PATRICK J. & JAN V.	R14-0009-0000	12.130	55,562	CU,REC	279,900	335,462
LEDOUX, MR.	R10-0010-0041	0.000	0		1,900	1,900
LEFEBVRE, DAVID N. & ANGELA M.	U07-0002-0000	3.650	60,300		91,500	151,800
LEFEBVRE,SARA	R01-002A-0000	41.860	71,289	CU	373,700	444,989
LEITH, ALBERT G. & DEBORAH A.	R09-0089-0000	4.200	61,400		125,900	187,300
LESSEY-JR., S. KENRIC	R10-0026-0000	83.000	73,904	CU	458,300	532,204
LESSEY-JR., S. KENRIC	R10-0027-0000	8.000	91,087	CU	20,200	111,287
LESSEY-JR., S. KENRIC	R10-026A-0000	4.960	770	CU	0	770
LESSEY-JR., S. KENRIC	R15-0003-0000	13.000	1,950	CU	0	1,950
LESTER, SCOTT R. & TAMMY L.	R09-0104-0000	5.430	63,900		197,700	261,600
LEVESQUE, SANDRA L.	R09-0027-0000	4.000	61,000		184,600	245,600
LEVESQUE, PAUL R. & CLAUDETTE	R08-0030-0000	0.530	92,100		120,100	212,200
LEWANDOWSKA, GRAZYNA & RACZEK,		8.360	69,600		219,300	288,900
LEWIS, GLENDA E.	R15-0022-0000	17.800	62,468	CU	205,200	267,668
LEWIS, GLENDA E.	R015-0022-0001	24.300	2,511	CU	0	2,511
LIVELLARA, KIMBERLY ALISON	R11-0056-0000	4.000	61,000		115,000	176,000
LOBACKI, JAMES E. & NANCY H.	R03-0036-0000	4.100	61,200		169,200	230,400
LOHMILLER, GEORGE	R09-0080-0000	3.230	13,600	011	0	13,600
LOHMILLER, GEORGE R.	R08-0005-0000	14.000	1,350	CU	0	1,350
LOHMILLER, GEORGE R.	R08-0006-0000	11.000	58,398	CU	115,100	173,498
LOHMILLER, GEORGE R.	R08-0007-0000	25.000	58,202	CU	189,500	247,702
LOHMILLER, GEORGE R.	R08-0008-0000	0.430	8	CU	0	8
LOHMILLER, GEORGE R.	R08-0009-0000	8.000	599	CU	000 500	599
LOMBARDI, MARK A. & TERRI A.	R08-0056-0000	4.400	61,800		269,500	331,300
LORD, TIMOTHY J. & LIJUAN	U04-0009-0000	1.300	115,800		542,800	658,600
LUBY, ROGER K.	R02-0008-0000	6.000	12,000	CLI	0	12,000
LUBY-TRUSTEE, NANCY J.	R02-0015-0000	11.000	55,451	CU	267,000	322,451
LUCE, KATHERINE	R07-0056-0003	8.390	62,300	CUIDEO	196,200	258,500
LUKER-ELLITHORPE, TENICE A.	R02-0010-0000	70.000	59,566	CU,REC	298,500	358,066
LUSSIER, DONALD & JESSICA	R07-0027-0001	4.010	72,000		211,000	283,000
LUSTED, GREGORY D. & MARCIA	R10-032A-0000	6.300	65,600		195,900	261,500
LYON, LILLA	R06-0042-0000	1.510	56,000		141,500	197,500
LYON, LILLA	R06-0043-0000	0.930	54,700	CHREC	296,000	350,700
LYON, LILLA	R06-0044-0000	17.100	617	CU,REC	2,000	617
LYONS, RAYMOND F. SR, TRUSTEE	R08-0036-0000	2.720	47,400		2,000	49,400
LYONS, RAYMOND F. SR, TRUSTEE	R08-0040-0000	7.310	62,100		192,100	254,200
MACADAM, MAUREEN	R11-067A-0000	4.344	61,700		169,600	231,300

Property Ownner Map & Lot Acres Value Value Assessmemt MACALASTER, NANCY R06-0006-0000 0.700 53,500 132,500 186,000 MACCARONE, ALFRED C. & COLEEN R13-0018-0000 2.000 54,300 98,900 153,200 MACFARLANE, ALEXANDER M.& JEAN U03-0002-0000 9.500 70,100 152,400 222,500 MACFARLANE, TRUSTEE, PATRICIA N R12-019A-0000 4.000 61,000 249,200 310,200 MACINTYRE, KAREN A. R09-077A-0000 6.600 66,200 204,700 270,900 MACK, RONALD & GOODMAN, DIANE R09-0058-0000 4.120 58,500 116,700 175,200 MACKAY, SCOTT U02-0006-0000 5.012 63,000 159,700 222,700
MACCARONE, ALFRED C. & COLEEN R13-0018-0000 2.000 54,300 98,900 153,200 MACFARLANE, ALEXANDER M.& JEAN U03-0002-0000 9.500 70,100 152,400 222,500 MACFARLANE, TRUSTEE, PATRICIA N R12-019A-0000 4.000 61,000 249,200 310,200 MACINTYRE, KAREN A. R09-077A-0000 6.600 66,200 204,700 270,900 MACK, RONALD & GOODMAN, DIANE R09-0058-0000 4.120 58,500 116,700 175,200 MACKAY, SCOTT U02-0006-0000 5.012 63,000 159,700 222,700
MACFARLANE, ALEXANDER M.& JEAN U03-0002-0000 9.500 70,100 152,400 222,500 MACFARLANE, TRUSTEE, PATRICIA N R12-019A-0000 4.000 61,000 249,200 310,200 MACINTYRE, KAREN A. R09-077A-0000 6.600 66,200 204,700 270,900 MACK, RONALD & GOODMAN, DIANE R09-0058-0000 4.120 58,500 116,700 175,200 MACK, HEIDI V. U08-0003-0000 5.430 55,700 75,900 131,600 MACKAY, SCOTT U02-0006-0000 5.012 63,000 159,700 222,700
MACFARLANE, TRUSTEE, PATRICIA N R12-019A-0000 4.000 61,000 249,200 310,200 MACINTYRE, KAREN A. R09-077A-0000 6.600 66,200 204,700 270,900 MACK, RONALD & GOODMAN, DIANE R09-0058-0000 4.120 58,500 116,700 175,200 MACK, HEIDI V. U08-0003-0000 5.430 55,700 75,900 131,600 MACKAY, SCOTT U02-0006-0000 5.012 63,000 159,700 222,700
MACINTYRE, KAREN A. R09-077A-0000 6.600 66,200 204,700 270,900 MACK, RONALD & GOODMAN, DIANE R09-0058-0000 4.120 58,500 116,700 175,200 MACK, HEIDI V. U08-0003-0000 5.430 55,700 75,900 131,600 MACKAY, SCOTT U02-0006-0000 5.012 63,000 159,700 222,700
MACK , RONALD & GOODMAN, DIANE R09-0058-0000 4.120 58,500 116,700 175,200 MACK, HEIDI V. U08-0003-0000 5.430 55,700 75,900 131,600 MACKAY, SCOTT U02-0006-0000 5.012 63,000 159,700 222,700
MACK, HEIDI V. U08-0003-0000 5.430 55,700 75,900 131,600 MACKAY, SCOTT U02-0006-0000 5.012 63,000 159,700 222,700
MACKAY, SCOTT U02-0006-0000 5.012 63,000 159,700 222,700
MACNEELY, PAUL & REBECCA U09-0015-0000 1.063 115,200 311,500 426,700
MALNATI, GILBERT F. & MICHELLE R15-0028-0000 9.340 112,800 349,400 462,200 MALONE, PHILLIP & ERICA FAYRIE-MAL(U02-0032-0000 1.500 56,000 125,200 181,200
MANN, LISA B. REVOCABLE TRUST R07-0038-0000 10.000 100,300 368,700 469,000
MANN, LISA B. REVOCABLE TRUST R07-0039-0000 11.410 4,859 CU 0 4,859
MANNING, SCOTT T. U04-0068-0000 0.753 102,200 125,900 228,100
MANSFIELD/S.MONTGOMERY,HOWARD R09-0007-0000 8.000 69,000 182,900 251,900
MARCHAND, KATHLEEN M. R11-0039-0000 4.000 56,000 0 56,000
MARCHUK, STEPHEN R07-0016-0000 3.700 60,400 150,700 211,100
MARIANI, BRUCE R04-0004-0000 4.600 59,500 108,700 168,200
MARKS, BILLIE R07-0026-0000 12.160 45,621 CU,REC 193,500 239,121
MARKUS, AMY S. R06-0056-0000 0.880 54,400 118,300 172,700
MARQUIS, BRIAN J. & ANNE M. R09-019A-0014 3.320 79,600 0 79,600
MARSHALL, CHARLES & MICHELLE R09-0090-0000 1.900 56,800 202,400 259,200
MARSHALL, CHRISTOPHER & JENN R15-0012-0000 2.700 13,400 0 13,400
MARSHALL, CHRISTOPHER & JENN R15-015A-0000 15.100 55,067 CU 443,000 498,067
MARSHALL, LOUIS J. & NANCY D U03-0009-0000 15.000 1,488 CU,REC 0 1,488
MARTIN, BRETT & STEPHANI R07-0045-0000 2.000 51,500 93,000 144,500
MARTIN, ROBERT W. & SIOBHAN R09-020C-0000 6.820 66,600 182,200 248,800
MARTIN, RODGER C. R09-020D-0000 7.750 68,500 133,200 201,700
MASCIS, PHILIP & DIANNE R08-0084-0001 23.084 1,457 CU 0 1,457
MASCIS, PHILIP R. & DIANNE M. R09-0055-0000 1.340 55,700 93,700 149,400
MASON, JAMES J. & LINDA C. R11-0038-0000 4.040 61,100 190,200 251,300
MASON, JAMES S. & KARIE A. U02-0014-0000 1.000 55,000 194,500 249,500
MASTERS, SUSAN R08-023A-0000 0.020 1 CU 0 1
MASTERS, SUSAN R08-085A-0000 12.030 55,696 CU 210,100 265,796
MASTERSON, ERIC & TRICIA BURT R16-0021-0000 2.700 58,400 123,700 182,100
MATHEWSON PROPERTIES, LLC R08-076A-0000 21.504 59,467 CU,REC 210,300 269,767
MATHEWSON PROPERTIES, LLC U04-0059-0000 0.800 109,000 93,200 202,200
MATHEWSON, LINDA REV TRUST R08-0002-0000 5.023 54,426 CU 160,400 214,826
MATHEWSON, LINDA REV TRUST R08-0091-0000 19.000 62,560 CU 285,600 348,160
MATHEWSON, OZIAS & TIFFANY R08-0002-0000 23.827 47,700 CU 243,500 291,200
MATHEWSON, PHILIP H. R14-0003-0000 109.000 134,195 CU,REC 447,700 581,895
MATTESON, MICHAEL R08-0072-0000 7.080 67,200 90,400 157,600
MAUER, PETER D. R08-042B-0000 5.000 57,500 98,400 155,900
MCCABE,IRREV TRUST, DONNA LEE R07-0010-0000 12.100 51,955 CU,CE 298,600 350,555
MCCORMACK, KAREN U04-0039-0000 3.000 64,500 155,800 220,300
MCCORMICK-TRSTS, W.F.JR.& M.R. R07-027A-0000 4.170 58,600 95,300 153,900
MCCULLOUGH, GARY J. & KIMBERLY R10-022B-0000 12.270 56,123 CU,REC 211,100 267,223
MCDOWELL/K.& P.BONGIOVANNI, D. R03-038B-0000 6.400 65,800 101,100 166,900

			Land		Building	Total
Property Owner	Map & Lot	Acres	Value		Value	Assessment
MCEWAN, JAMES & PATRICIA	R08-0062-0000	24.230	127,829	CU,REC	253,300	381,129
MCEWAN, LYNNE A.	R04-011A-0000	20.300	92,174	CU	200,500	292,674
MCGARVEY, ABIGAIL C.	R08-0047-0000	2.080	57,200		159,100	216,300
MCGLINCHEY, WILLIAM	R09-0053-0000	3.580	60,200		149,800	210,000
MCGUINESS, MATTHEW & EMILY	U10-0019-0000	1.500	50,500		213,800	264,300
MCKENNA, FRANCIS & MARCIA TRUST	U16-0011-0000	1.000	700,000		70,700	770,700
MCLEOD, MARGUERITE R. TRUSTEE	U03-0011-0000	0.890	88	CU,REC	0	88
MCLEOD, MARGUERITE R. TRUSTEE	U03-0016-0000	19.000	100,124	CU,REC	176,000	276,124
McMANUS, RUSSELL & ANN	R11-0033-0000	4.600	62,200		284,000	346,200
MCWHORTER, JOHN & KAREN	U04-0027-0000	0.300	90,000		286,000	376,000
MEHLENBACHER, HOLLY & JOEL	U01-0018-0000	0.900	54,500	011.550	152,500	207,000
MELLION, PAUL LEVINE	R10-0005-0000	64.500	99,323	CU,REC	127,200	226,523
MELTZER, JAMES	R15-0001-0000	25.600	57,651	CU	398,700	456,351
MELTZER, JAMES	R15-0034-0000	80.000	3,958	CU,REC	0	3,958
MELTZER, JAMES	R15-034A-0000	7.000	189	CU	0	189
MENDES, ANITA MAE	R01-0004-0000	1.000	55,000		84,500	139,500
MERCER, FLORENCE & NIGH, KAREN	U02-0033-0000	1.500	53,300		196,600	249,900
MERRIFIELD, GARY & SHELLY	U04-0062-0000	0.340	92,000	011.05	173,100	265,100
MERRILL, AMY, BRUCE, CATHERINE	R03-0006-0000	1.700	86	CU,CE	0	86
MERRILL, AMY, BRUCE, CATHERINE	R03-0041-0000	1.000	39	CU,CE	0	39
MERRILL, AMY, BRUCE, CATHERINE	R03-0042-0000	1.500	54	CU,CE	0	54
MERRILL, AMY, BRUCE, CATHERINE	R03-0043-0000	22.000	989	CU,CE	0	989
MERRILL, AMY, BRUCE, CATHERINE	R03-0044-0000	28.000	884	CU,CE	0	884
MERRILL, AMY, BRUCE, CATHERINE	R03-004A-0000	59.000	52,475	CU,CE	0	52,475
MERRILL, AMY, BRUCE, CATHERINE	R03-004B-0000	85.000	5,366	CU,CE	0	5,366
MERRILL, AMY, BRUCE, CATHERINE	R04-0006-0000	13.000	586	CU,CE	50,200	50,786
MERRILL, AMY, BRUCE, CATHERINE	R04-0014-0000	20.000	99,207	CU,CE	335,400	434,607
MERRILL, AMY, BRUCE, CATHERINE	R04-001A-0000	49.000	53,674	CU,CE	50,600	104,274
MESSINA, KEN & SUSAN	R08-0026-0000	0.699	0	011	4,500	4,500
MESSINA, KEN & SUSAN	R08-084A-0000	12.237	96,276	CU	353,300	449,576
METCALF, CATHERINE	R11-0034-0000	4.632	62,300	OLLDEO	170,300	232,600
MEYERS, MARY G.	R07-027B-0004	11.790	340	CU,REC	0	340
MEYERS, THOMAS H.	R07-027B-0000	13.890	130,763	CU	256,900	387,663
MEYERS, THOMAS H.	R07-027B-0002	4.070	159	CU	204 500	159
MILLER, KIRK J. & RENEE A.	U04-0029-0000	0.600	103,000		304,500	407,500
MILLER, RICHARD AND GAIL	R10-0010-0022	0.000	0 000		7,900 129,800	7,900 189,800
MILLER, ROBERT KIPP, TRUSTEE	R12-0002-0000	3.500	60,000	CLUBEC	363,700	420,200
MILLS, ROY A. & JUDITH I.	R09-0062-0000	13.720 6.040	56,500 806,900	CU,REC	35,400	842,300
MINER. R, BOWER H., & MULLEN C MITCHELL, JAMES & JACQUELINE	U12-0001-0000				170,100	231,700
MOFFAT, JAY P. & PAMELA D.	R09-0031-0000 R06-0026-0000	4.300 20.000	61,600 59,498	CUREC	347,200	406,698
	R06-0026-0000	5.100		CU,REC CU,REC	52,000	102,103
MOFFAT, JAY P. & PAMELA D.		3.100	50,103	CU,REC	169,900	229,100
MOGAVERO, FRANK & ADELE	R02-0036-0000		59,200			
MOLIER KENNETH L & ANN E	R09-0010-0000 R01-0010-0000	3.030 28.000	48,800 60,285	CU	147,200 273,900	196,000 334,185
MOLLER, KENNETH L. & ANN E.	R01-0035-0000	0.700	109	CU	273,900	109
MOLLER, KENNETH L. & ANN E. MOLLER, REVOCABLE TRUST	R01-0035-0000	18.000	812	CU	0	812
MOLLERS INC.	U04-0007-0000	0.050	41,300	CO	144,700	186,000
MOLNAR, KENNETH E.	R08-0018-0000	5.360	59,400		171,100	230,500
MONADNOCK MANAGEMENT, INC.	U03-0008-0000	0.230	42,600		144,000	186,600
MONADNOCK MANAGEMENT, INC.	U03-008A-0000	0.230			144,000	1,500
MONADNOCK MANAGEMENT, INC. MONADNOCK PAPER MILLS	R09-0057-0000	52.000	1,500 1,219	CU	0	1,219
MONADNOCK PAPER MILLS	R09-057A-0000	1.000	200,000	CO	0	200,000
WICHADINOCK FAFER WILLS	1703-037A-0000	1.000	200,000		U	200,000

			Land		Building	Total
Property Owner	Map & Lot	Acres	Value		Value	Assessment
MONADNOCK PAPER MILLS	R16-0009-0000	34.000	108,700		0	108,700
MONADNOCK PAPER MILLS	R16-0012-0000	30.000	148,500		514,600	663,100
MONADNOCK PAPER MILLS	R16-0013-0000	28.000	757	CU	0	757
MONADNOCK PAPER MILLS	R16-0014-0000	41.000	1,725	CU	4,300	6,025
MONADNOCK PAPER MILLS RE TRUST	R09-0066-0000	0.900	67	CU	0	67
MONADNOCK PAPER MILLS RE TRUST	R09-0067-0000	55.800	3,813	CU	0	3,813
MONADNOCK PAPER MILLS RE TRUST	R15-0023-0000	101.000	7,530	CU	0	7,530
MONADNOCK PAPER MILLS RE TRUST	R15-0026-0000	14.000	1,131	CU	0	1,131
MONADNOCK PAPER MILLS RE TRUST	R16-0002-0000	64.000	5,566	CU	0	5,566
MONADNOCK PAPER MILLS RE TRUST	R16-0003-0000	30.000	2,609	CU	0	2,609
MONADNOCK PAPER MILLS RE TRUST	R16-0004-0000	27.000	2,348	CU	0	2,348
MONADNOCK PAPER MILLS RE TRUST	R16-0005-0000	150.300	4,066	CU	0	4,066
MONADNOCK PAPER MILLS RE TRUST	R16-0006-0000	9.000	1,397	CU	0	1,397
MONADNOCK PAPER MILLS RE TRUST	R16-0016-0000	18.000	1,566	CU	0	1,566
MONADNOCK PAPER MILLS RE TRUST	R16-0017-0000	14.500	1,351	CU	0	1,351
MONADNOCK PAPER MILLS RE TRUST	R16-008A-0000	69.500	1,505	CU,REC	0	1,505
MONADNOCK PAPER MILLS RE TRUST	R16-008B-0000	41.000	3,566	CU	0	3,566
MONADNOCK PAPER MILLS RE TRUST		27.800	2,590	CU	500	3,090
MONADNOCK PAPER MILLS RE TRUST	R16-011A-0000	10.600	922	CU	0	922
MONKTON, MARK W. & BEVERLY A	U05-0008-0000	2.070	57,100		126,800	183,900
MOORE-III., H. CLYDE & KERRY	U04-0036-0000	0.200	43,300		149,400	192,700
MORAN, ELLEN K	R10-013C-0000	14.300	57,4 7 0	CU,REC	153,500	210,970
MORGENIER, ROBERT J. & ANNA M.	R07-009A-0000	5.500	71,500		0	71,500
MORRILL, RICHARD & SANDRA	R09-020F-0000	7.230	67,500		164,200	231,700
MORSE, KATHERINE S.	U04-0079-0000	0.200	85,000		137,900	222,900
MOSE, ROBIN TRUSTEE	R09-062A-0000	5.210	60,700		327,800	388,500
MOSER-TRUSTEE, VICTORIA	R03-0008-0000	5.000	55,253	CU	234,400	289,653
MOSER-TRUSTEE, VICTORIA	R03-0037-0000	10.000	506	CU,REC	0	506
MOSER-TRUSTEE, VICTORIA	R03-037A-0000	4.000	50,135	CU	21,200	71,335
MOUNTJOY, ALAN& MONTY	R07-032A-0000	5.010	60,300		165,800	226,100
MUCHA, SONJA S.	R08-0061-0000	4.240	61,500		346,200	407,700
MULLIN, KATHLEEN	U04-0069-0000	0.330	86,900		159,600	246,500
MUNRO, JO ANN	R11-0015-0000	4.300	130,400		365,100	495,500
MURPHY, KATHY	U10-0011-0000	4.380	61,800		72,000	133,800
MURPHY, THOMAS C.& WILLIAM J.	U04-0031-0000	8.000	54,000		0	54,000
MURPHY, WILLIAM & THOMAS	U04-0032-0000	0.900	112,000		153,100	265,100
MURRAY, WILLIAM M. & LAURA L.	R11-0044-0000	4.000	53,500		0	53,500
MUSARRA, JAMES & NANCY	R11-0036-0000	4.600	62,200		200,800	263,000
NAGLIE, BRIAN P. & ASHLEY B.	R09-0005-0000	16.260	4,284	CU	0	4,284
NAGLIE, BRIAN P. & ASHLEY B.	R10-0023-0000	5.630	58,633	CU	238,100	296,733
NAGLIE, BRIAN P. & ASHLEY B.	R10-023A-0000	10.150	4,323	CU	0	4,323
NASH, ROBERT & BRENDA	R09-0081-0000	13.000	50,041	CU,REC	173,200	223,241
NELSON, LANCE AND DOTTIE	R10-0010-0020	0.000	0		3,900	3,900
NELSON, TIMOTHY & BEAUCHEMIN, S	R11-0030-0000	6.000	65,000		145,900	210,900
NEVELL, RICHARD W.	R11-0040-0000	4.200	61,400		121,800	183,200
NEW ENGLAND FORESTRY	R06-0018-0000	65.000	144,800		0	144,800
NEW ENGLAND FORESTRY	R06-0019-0000	4.800	8,600		0	8,600
NEWBURY, THOMAS H. & DIANE L.	U08-0004-0000	1.200	55,400		85,500	140,900
NEWCOMB, PATRICIA E. REV TRUST	U06-0008-0000	2.400	2,600		0	2,600
NEWCOMB, PATRICIA E. REV TRUST	U06-0011-0000	7.000	67,000		110,500	177,500
NICHOLS-TRUSTEE, KATHLEEN P.	R03-0012-0000	193.000	6,129	CU	0	6,129
NICHOLS-TRUSTEE, KATHLEEN P.	R03-0013-0000	5.200	79	CU,REC	0	79
NIEDERHELMAN, BYRON & CYNTHIA	R02-051B-0000	5.160	63,300		218,800	282,100

CU=Current Use REC=Recreation CE=Conservation

			Land		Building	Total
Property Owner	Map & Lot	Acres	Value		Value	Assessment
NIERATKO, DONALD P.	R11-0051-0000	4.000	55,500		117,100	172,600
NORTHERN N.E. TELEPHONE OPER.	U04-0012-0000	0.300	90,000		77,400	167,400
NORTON, JOHN & SUSAN	R01-015B-0000	6.320	106,900		258,600	365,500
NOTT, PETER C. TRUSTEE	U08-0001-0000	0.120	32,700		98,100	130,800
NOVAD	U05-0012-0000	1.400	55,800		119,900	175,700
NUBANUSIT PROPERTIES, LLC	U13-0016-0000	1.100	69,000		93,400	162,400
NYE,MICHELLE	R10-022A-0000	4.010	116	CU,REC	0	116
NYE,MICHELLE	U07-0003-0000	9.330	269	CU,REC	0	269
NYLANDER, ROBERTA D. & RUSSELL	R09-0087-0000	20.030	1,012	CU	0	1,012
NYLANDER, ROBERTA D. & RUSSELL	U10-0012-0000	4.140	57,332	CU,REC	267,800	325,132
NYLANDER, ROBERTA D. & RUSSELL	U10-011A-0000	4.380	56,800		0	56,800
NYLANDER, RUSSELL & ROBERTA	U10-0013-0000	0.640	53,200		0	53,200
O'CONNELL, COLLEEN	R15-013A-0000	5.440	63,900		145,300	209,200
O'DELL, VIRGINIA CAROLYN	R11-0011-0001	7.210	46,800		0	46,800
OKSNER, ROBERT M. & JUDITH D.	R02-0045-0000	10.000	72,800		192,000	264,800
OLDER, JULIA & SHERMAN, STEVE	U04-0081-0000	0.100	30,000		81,700	111,700
OLDREAD, JEFFREY A. & BARBARA	R11-0057-0000	4.000	96,800		120,200	217,000
ONE COMCAST CENTER	000COM-0000	0.000	0		134,700	134,700
OPEN VIEW INVESTMENTS LLC.	R09-019A-0000	5.180	187	CU,REC	0	187
OPEN VIEW INVESTMENTS LLC.	R09-019A-0001	10.660	384	CU,REC	0	384
OPEN VIEW INVESTMENTS LLC.	R09-019A-0002	3.390	122	CU,REC	0	122
OPEN VIEW INVESTMENTS LLC.	R09-019A-0003	5.710	206	CU,REC	0	206
OPEN VIEW INVESTMENTS LLC.	R09-019A-0005	3.120	112	CU,REC	0	112
OPEN VIEW INVESTMENTS LLC.	R09-019A-0006	2.320	84	CU,REC	0	84
OPEN VIEW INVESTMENTS LLC.	R09-019A-0007	5.790	209	CU,REC	0	209
OPEN VIEW INVESTMENTS LLC.	R09-019A-0009	12.400	361	CU,REC	0	361
OPEN VIEW INVESTMENTS LLC.	R09-019A-0011	2.980	107	CU,REC	0	107
OPEN VIEW INVESTMENTS LLC.	R09-019A-0012	3.030	109	CU,REC	0	109
OPEN VIEW INVESTMENTS LLC.	F09-019A-0015	4.440	160	CU,REC	100 100	160
OSTERMAN, ANDREW PALMER	R11-0013-0000	4.400	61,800		100,100	161,900
OWEN, CAROL ANN & WILLIAM C.	U04-0050-0000	1.000	55,000		197,800	252,800
OWLER, WARREN AND MARGE	R10-0010-0027 R01-0012-0000	0.000	0	CLLCE	4,600	4,600
PANISH, MICHAEL & SHARON	R01-0033-000A	54.200 35.000	58,646 7,199	CU,CE CU	242,400 0	301,046 7,199
PANISH, MICHAEL & SHARON	U07-0007-0000	2.840	57,900	CO	153,200	211,100
PAQUETTE, RONALD E. & ELAINE M PAQUETTE, SHERI L. & FRANCIS J		14.410		CU.REC		
PAQUETTE, THOMAS	R09-0095-0000 R09-0013-0000	2.100	56,865 40,700	CU,REC	177,000 167,600	233,865 208,300
PAQUETTE, THOMAS PAQUETTE-JR., RONALD E & LINDA	R09-0014-0000	0.290	35,300		85,400	120,700
PARENT, JEFFREY & JENNIFER	R09-0086-0000	5.760	64,500		149,000	213,500
PARKER/D.L.BOUDREAU-PARKER, M.	R11-0025-0000	3.700	93,500		304,600	398,100
PARMENTER, ERNIE AND CLAUDETTE	R10-0010-0032	0.000	0		6,000	6,000
PARO, BARBARA & FREDERICK	U10-0017-0000	8.300	63,900		153,500	217,400
PARSONS, JEFFREY C. & JUDITH	R13-0013-0000	12.170	52,176	CU	177,500	229,676
PARSONS, JEFFREY C. & JUDITH	R13-013A-0000	4.000	53,500		0	53,500
PATTAVINA & M.ANTONUCCI, J.	R10-0030-0000	13.040	59,997	CU,REC	359,000	418,997
PATTEN, LANCE & BEVERLY	U06-0007-0000	1.400	50,300	OO,RLO	172,600	222,900
PATTON, EVELYN/RICHARD/LINDA	U09-0019-0000	0.800	54,200		95,700	149,900
PAYNE, DOUGLAS G.& PATRICIA	R11-0010-0000	0.570	4,600		0	4,600
PAYNE, DOUGLAS G.& PATRICIA	R11-0011-0000	5.430	63,900		120,500	184,400
PDM.FAMILY, LLC	R08-0054-0000	10.230	114,600		300,500	415,100
PEARCE, JUSTIN LEVI	R11-0024-0000	4.000	61,000		193,400	254,400
PEIRCE, NATHANIEL W. & ANNE G.	U04-0064-0000	0.410	95,500		245,300	340,800
PELS, JAMES D.	R10-022C-0000	7.980	991	CU,REC	0	991
LLO, or lineo o.	0220 0000	7.000	001	00,1120	9	001

			Land		Building	Total
Property Owner	Map & Lot	Acres	<u>Value</u>		Value	Assessment
PELS, JAMES D.	R10-022D-0000	15.840	1,968	CU,REC	0	1,968
PELS-III., ALBERT E.	R10-022E-0000	14.800	1,839	CU,REC	0	1,839
PENDLETON, ARTHUR L.	R07-0051-0000	4.500	62,000		84,700	146,700
PEOS, CHARLES D. & EVELYN L.	R08-0001-0000	24.780	96,540	CU	240,300	336,840
PERNER, GUENTHER H.	R10-0016-0000	5.800	64,600		135,400	200,000
PERRY, RODNEY B. & JOYCE W. TRUS		5.058	57,600		386,500	444,100
PETROV, PHILIPP & PETROVA, ANN	U01-0017-0000	3.280	59,600	OULDEO	145,000	204,600
PETROV, PHILIPP & PETROVA, ANN	U01-0023-0000	12.390	746	CU,REC	0	746
PETTEGREW, HOPE H. TRUSTEE	R02-051C-0001	8.400	69,700		328,600	398,300
PHILLIPS, HAROLD	R08-0073-0000	5.480	64,000	OULDEO	111,000	175,000
PICKERING, DANIEL & SANDRA	R13-0023-00A1	11.850	56,348	CU,REC	244,700	301,048
PIERCE-SETTLE, DEBORAH	U10-0018-0000	2.050	57,100		109,500	166,600
PINARD, FRANCIS AND JOANN	R10-0010-0035	0.000	0		3,800	3,800
PIOTROWSKI, WAYNE J. & ETHEL M	U09-0008-0000	0.300	101,200		250,100	351,300
PIOTROWSKI, WAYNE J. & ETHEL M	U09-008A-0000	0.050	7,500	CUREC	140.900	7,500
PIRKEY, JOHN J. & CYNTHIA L.	R15-0002-0000	12.240	57,515	CU,REC	140,800	198,315
PLATT, CARRIE	U04-0054-0000 R03-0033-0000	0.700	53,800		104,200 63,400	158,000
PLOURDE, SHAWN & JENNIFER	U05-0013-0000	5.000 2.000	59,000 57,000		202,800	122,400 259,800
PODGURSKI, SHARON L.	R02-0033-0000	7.000	80,800		216,900	297,700
POISSON, RANDY & AMY	U02-0033-0000	1.000	96,300		145,100	241,400
POLLARO, PAUL & LAURA	U04-0003-0000	1.700	199,400		320,000	519,400
POLLOCK, HARRY W. & NINA D. POLOVCHIK, JEAN	R11-005C-0000	5.200	85,400		90,200	175,600
POMERANZ, DIAN & JAMES	U12-0002-0000	2.650	769,300		101,700	871,000
POWELL, BILL AND THERESA	R10-0001-0026	0.000	703,300		4,100	4,100
POWERS, JOSHUA	R09-0015-0000	1.050	27,600		97,000	124,600
PRIEST, DEBORAH B.	U03-0003-0000	1.900	56,800		265,000	321,800
PRIEST-TRSTS, IRVING & THELMA	U14-0001-0000	1.900	754,300		149,800	904,100
PRIMIANO, DANA & KAREN L.	R09-0085-0000	15.520	60,777	CU	304,900	365,677
PROCTOR-JR., BARRETT H.& TAMMY	R08-0078-0000	1.600	56,200		187,700	243,900
PSNH INC.	R08-0067-0000	0.000	0		0	0
PUFFER, JOE AND DONNA	R10-0010-0036	0.000	0		3,100	3,100
PULIDO, NUMAEL	U04-0060-0000	0.500	53,000		96,800	149,800
QUAIL, JOHN M.	R03-0025-0000	41.600	58,900	CU	344,400	403,300
QUERY, KATHRYN	R15-0027-0000	0.630	53,200		90,400	143,600
QUINNELL, COLLEEN	U07-0011-0000	5.000	63,000		235,200	298,200
RABORG-LAW, MEDORA, TRUSTEE	U04-0067-0000	0.089	75,000		107,900	182,900
RAMSDEN, RUSSELL E. & ANGELA M	R09-0097-0000	2.200	57,400		130,000	187,400
RAMSDEN, RUSSELL E. & ANGELA M	R09-0098-0000	3.500	7,000		0	7,000
RANDOLPH, THOMAS F & REBECCA	R01-0006-0000	5.500	55,800		104,600	160,400
RANSON, JAMES & NANCY	R09-0084-0001	12.000	1,491	CU,REC	0	1,491
RANTA, JOHN	R03-0031-0000	10.530	50,497	CU	105,300	155,797
RAY, RICHARD A. & MARGARET A.	R09-0047-0000	3.630	60,300		214,000	274,300
REDER, JEFFREY & CAROLYN	R13-0022-0000	7.900	68,800		292,500	361,300
REED, JOSEPH W. & WIMPORY ROB	U03-0013-0000	0.300	48,100		93,400	141,500
REGAN, JANE R & JOHN III	R01-040A-0000	2.200	54,700		157,300	212,000
REGINE, BIRUTE & LEWIN, ROGER	R08-0029-0000	4.020	102,300		158,000	260,300
REITNAUER, JOHN & YOUNG, CAROL	R10-0019-0000	1.000	55,000		204,000	259,000
RENNA, LINDA C. TRUSTEE	U09-0005-0000	3.530	98,091	CU	456,600	554,691
RENNA, LINDA C. TRUSTEE	U09-0010-0000	2.000	532	CU,CE	0	532
RENNA, LINDA C. TRUSTEE	U09-005A-0000	1.320	53,312	CU	143,600	196,912
RENNA, LINDA C. TRUSTEE	U09-005B-0000	7.400	405	CU	0	405
RENNA, THEODORE C. TRUSTEE	U16-0007-0000	0.690	722,500		73,300	795,800

			Land		Building	Total
Property Owner	Map & Lot	Acres	Value		Value	Assessment
RICHARDSON, JOHN N.& LESLIE	R02-010A-0000	4.170	61,300		174,000	235,300
RIESELER, FREDERICK H.& NANCY	R15-015B-0000	13.800	57,910	CU	284,300	342,210
ROBBINS, KENNETH & RINGLAND, KAT	R09-0033-0000	4.100	61,200		153,200	214,400
ROBINSON, DAVID S.& NELLIE A	U13-0010-0000	5.400	797,900		93,600	891,500
ROBINSON, WINFIELD & VICTORIA	R10-001B-0000	15.800	57,336	CU	394,700	452,036
ROBITAILLE, PHILIP & VIRGINIA	U01-0011-0000	2.700	98,409	CU	613,400	711,809
ROBITAILLE, PHILIP & VIRGINIA	U01-0012-0000	2.200	341	CU	0	341
ROBITAILLE, PHILIP S.	U01-0001-0000	8.250	1,281	CU	0	1,281
RODAT, JOHN W. & CAROL A.	U04-0082-0000	0.130	34,000		83,400	117,400
RODAT/& MARY MILLER, ROBERT K.	R06-0021-0000	69.500	60,399	CU,REC	553,700	614,099
RODAT/& MARY MILLER, ROBERT K.	R06-021A-0000	4.100	148	CU,REC	0	148
RODAT/& MARY MILLER, ROBERT K.	U04-0083-0000	0.300	50,600		151,300	201,900
ROGOZINSKI, CRAIG L.	U02-0027-0000	5.949	133,700		300,500	434,200
ROGOZINSKI, CRAIG L.	U02-0028-0000	0.830	29,000		0	29,000
ROLAND, C. & LISTER J.	R14-0006-0000	19.500	71,742	CU	160,100	231,842
ROOSA, PAUL	R09-0020-0000	5.150	63,300		147,900	211,200
ROPER, JOHN K.	U04-0042-0000	1.300	50,600		0	50,600
ROPER, JOHN K. & SUSAN	R07-0029-0000	4.800	62,600		129,900	192,500
ROPER, JOHN K. & SUSAN	U04-0046-0000	0.700	51,100		150,000	201,100
ROSENZWEIG, MICHAEL	R14-0008-0001	16.700	51,809	CU	231,400	283,209
ROSSITER, ALISON F. & DENNIS L	R06-0035-0000	15.240	97,913	CU	304,100	402,013
ROSSITER, ALISON F. & DENNIS L	U14-0007-0000	2.500	867,500		157,000	1,024,500
ROUNDS, MARTIN P. & PAULA C.	U02-0019-0000	1.040	55,100		172,900	228,000
RUOFF, WILLIAM F.	R09-0046-0000	3.660	60,300		169,900	230,200
RUSSELL, PATRICIA	R10-0020-0000	11.000	69,600		0	69,600
RUSSELL, PATRICIA	R10-0021-0000	1.784	56,600		318,100	374,700
RUUTOPOLD, ALAR & EVA	U01-0010-0000	2.800	58,600		326,900	385,500
RYER, GARY A.	R09-0054-0000	3.513	60,000		155,200	215,200
RYNER, PETER C. & DORINE	R07-0007-0000	0.400	18	CU,REC	0	18
RYNER, PETER C. & DORINE	R07-0008-0000	12.300	444	CU,REC	0	444
S & M FOREST TRUST	R13-0002-0000	21.000	444	CU,REC	0	444
SALAZAR, GEORGE & ELIZABETH	R12-0019-0000	6.000	55,777	CU	252,500	308,277
SALAZAR, GEORGE & ELIZABETH	U14-0014-0000	6.000	2,555	CU	0	2,555
SALAZAR, GEORGE & ELIZABETH	U14-0016-0000	4.500	699	CU	0	699
SAMPSON, DEBORAH & CALDWELL, D	U02-0026-0000	1.000	55,000		142,500	197,500
SANDBACK, PETER & SARAH	U04-0024-0000	0.300	90,000		265,500	355,500
SANE REAL ESTATE COMPANY, LLC	R09-0077-0000	6.400	65,800		251,300	317,100
SASSEVILLE, ARLENE	R10-0010-0024	0.000	0		1,900	1,900
SASSEVILLE, TINA	R10-0010-0050	0.000	0		1,200	1,200
SCARANO, GERARD	R11-006A-0000	11.000	694	CU	0	694
SCARANO, GERARD	R11-006B-0000	11.400	83,805	CU,REC	196,200	280,005
SCHAAL, CAROLYN H.	R09-0041-0000	0.250	50,000		68,900	118,900
SCHAAL, MARK C. & CAROLYN H.	R07-0044-0000	9.000	53,542	CU	73,900	127,442
SCHAAL, MARK C. & CAROLYN H.	R07-046A-0000	5.800	901	CU	0	901
SCHAAL, MARK & CAROLYN	R08-073A-0000	0.150	8,000	CU	0	8,000
SCHAAL, MARK & CAROLYN	R16-0015-0000	51.230	127,718	CU,REC	235,200	362,918
SCHAAL, NATHAN	R09-0071-0000	0.250	300		0	300
SCHAAL, NATHAN	R09-0072-0000	9.000	70,800		105,700	176,500
SCHADEGG, JOHN A. TRUSTEE	R03-0014-0000	24.500	1,546	CU	4,800	6,346
SCHADEGG, JOHN A. TRUSTEE	R03-0022-0000	9.500	140,854	CU,REC	619,100	759,954
SCHADEGG, JOHN A. TRUSTEE	R03-0023-0000	34.000	1,730	CU,REC	Ö	1,730
SCHADEGG, JOHN A. TRUSTEE	R03-0030-0000	27.900	1,761	CU	0	1,761
SCHAEFER, JANET UDALL	R08-0001-000A	15.213	127,808	CU	645,500	773,308

			Land		Building	Total
Property Owner	Map & Lot	Acres	Value		Value	Assessment
SCHAEFER, JANET UDALL	R08-0001-000B	5.536	121,704	CU	158,100	279,804
SCHARFENBERGER, PAUL	R08-0083-0000	5.280	60,900		77,600	138,500
SCHILLING KIN	U01-0005-0000	0.530	50,000		116,400	166,400
SCHMIDT, CHARLES R. & JOAN C.	R15-0015-0000	13.600	57,817	CU	254,400	312,217
SCHMIDT, CHARLES R. & JOAN C.	R15-028A-0000	9.880	624	CU	0	624
SCHNECKENBURGER, BERNARD & MAR	R R10-001C-0000	15.900	53,436	CU,REC	250,800	304,236
SCHUCH, STEPHEN & WYZGA, MARILY	NR01-002B-0000	12.010	71,795	CU	206,500	278,295
SCHUUR, SHARON L. D.	U13-0001-0000	1.300	742,300		111,800	854,100
SCHWARTZ, LAWRENCE & MARCIA	R11-0031-0000	4.000	61,000		162,100	223,100
SCHWEIGERT, BARBARA J.	R01-0001-0000	2.700	85,900		88,400	174,300
SEDAT, REBECCA P.	R12-0011-0000	0.600	71,600		59,400	131,000
SEEGER-BACHRACH REV TRUST	U06-0005-0000	2.000	57,000		92,700	149,700
SELMER, TIMOTHY C. & CHRISTINE	R15-013B-0000	5.290	63,600		156,100	219,700
SENECHAL, DAVID R. & HELEN I.	R08-077B-0000	8.510	69,900		164,500	234,400
SHAFER, HEATHER	R14-009A-0000	19.900	56,905	CU	236,800	293,705
SHARPE, ROBERT & KAREN	R09-0091-0000	0.690	53,500		151,900	205,400
SHEA, DENNIS AND ANNE	R10-0010-0014	0.000	0		7,400	7,400
SHELDON CLUB	U13-0002-0000	1.000	813,800		57,300	871,100
SHELDON, KENNETH M & CHRISTINE	U03-0006-0000	0.400	49,200		193,200	242,400
SHERMAN, HOWARD & NAHIDA	R15-015C-0000	12.900	58,232	CU	277,900	336,132
SHERMAN, VAN A. & KAY E.	R02-0001-0000	5.240	63,500		248,500	312,000
SHEVENELL, THOMAS TRUSTEE	U04-0025-0000	0.300	90,000		243,300	333,300
SHIPPEE, LUCAS & GRETCHEN	R09-020E-0000	7.540	68,100		290,600	358,700
SHORT, ROBERT	R07-0009-0000	11.900	57,251	CU	206,300	263,551
SHUMWAY, KARY R. & DEBRA L.	R08-0065-0000	15.500	128,740	CU	299,400	428,140
SIBLEY, CLIFTON B.& ANN M. TRU	U16-0006-0000	1.000	74,300		95,000	169,300
SIMIELE, JOSEPH & STEPHANIE	R13-003A-0000	5.030	63,100		206,700	269,800
SIMONEAU, WILLIAM	R09-0100-0000	5.200	63,400		181,000	244,400
SIMPSON, DAVID S.& BETH A.	U04-0002-0000	0.600	53,400		112,300	165,700
SIMPSON, JOHANNA H & RICHARD C	U09-0014-0000	0.300	90,000	011	409,300	499,300
SIWINSKI, ROBERT & ELIZABETH	R03-0034-0000	22.000	911	CU	0	911
SIWINSKI, ROBERT & ELIZABETH	R03-0035-0000	14.000	32,109	CU	0	32,109
SKEATES, WINIFRED J.	R07-055E-0000	15.780	53,288	CU	222,000	275,288
SLAUGHTER, PATRICIA	R11-0023-0000	3.700	129,200		114,800	244,000
SMALL, DAVID C. & ANDREA	R11-0030-0000	6.000	65,000		145,900	210,900
SMALL, SARAH E. & JEFFERSON A.	U14-0013-0000	1.400 1.000	720,500		5,600	726,100
SMITH, KERRY D. & GAIL R.	U02-0030-0000 R08-0060-0000		55,000		96,000	151,000
SMITH, LAWRENCE E. & TERESA E.		2.890 26.200	58,800	CU	273,600	332,400
SMITH, MATTHEW C. & LORI J. SMITH, MATTHEW C. & LORI J.	R16-0007-0000 R16-0008-0000	61.400	62,087	CU	356,700	418,787
SMITH, MATTHEW C. & LORI J.	R16-0008-0000	24.500	2,738 135,282	CU	0 134,200	2,738 269,482
SMITH, MATTHEW C. & LORI J.	R16-0011-0000	4.200	652	CU	134,200	652
SMITH, MATTHEW C. & LORI J.	R16-009B-0000	90.000	12,502	CU	0	12,502
	R11-0064-0000			CU	-	· ·
SMITH, RICHARD D. & ARLENE G. SMITH, ROBIN T.	R15-0020-0000	4.000 19.900	61,000	CU,REC	231,900 168,200	292,900 226,004
			57,804	CU,REC		
SMITH, STEVEN & VIRGINIA SMITH, SUSAN R.	R10-013A-0001 U04-0035-0000	9.920	70,000		133,300	203,300
SMOGER, MARCI SELIG	R08-0024-0000	0.300 3.900	90,000 102,100		137,200	227,200
SMULLEN, BARBARA	R03-0010-0000	2.100	57,200		358,200	460,300
SOLARZANO/EDITH MOOERS, HELEN	R14-0001-0000	15.000	46,279	CU	136,800 41,100	194,000 87,379
SOMMERS, JOANNE F.	R08-0048-0000	9.000	1,397	CU,CE	41,100	1,397
SOMMERS, JOANNE F.	R08-0049-0000	7.000	126	CU,CE	0	1,397
COMMEND, SOMMET.	1100-0043-0000	7.000	120	CU,CE	U	120

			Land		Building	Total
Property Owner	Map & Lot	Acres	Value		Value	Assessment
SOMMERS, JOANNE F.	R08-0050-0000	28.000	4,349	CU,CE	0	4,349
SOMMERS, JOANNE F.	R08-0051-0000	14.000	252	CU,CE	0	252
SOMMERS, JOANNE F.	R08-0052-0000	1.000	124	CU,CE	0	124
SOMMERS, JOANNE F.	R08-0053-0000	1.500	124,800	011.05	187,700	312,500
SOMMERS, JOANNE F.	R08-0068-0000	4.140	643	CU,CE	0	643
SOMMERS, JOANNE F.	R08-0069-0000	0.400	62	CU,CE	0	62
SORENSEN, ANITRA A.	R14-010A-0000	0.230	400		0	400
SPALDING, PATRICIA J.	R12-0017-0000	0.500	111,000		300	111,300
SPALDING, PATRICIA J.	U16-0003-0000	1.600	63,700		0	63,700
SPENCER, JAMES F. TRUSTEE	R01-0015-0000	51.020	131,846	CU	440,600	572,446
SPINALE, MARC & MICHELE	R13-0024-0000	11.920	122,209	CU,REC	328,700	450,909
SPITZBARTH, ERIK & LOOMIS D.	R13-023A-0000	25.650	99,925	CU,REC	260,900	360,825
SPNHF	R11-0007-0000	247.000	11,871	CU,REC	0	11,871
SPNHF	R12-0004-0000	26.300	1,830	CU,REC	0	1,830
SPNHF	R14-0008-0002	120.300	3,767	CU,REC	0	3,767
SPONSLER, WARREN E. & LOIS J.	R08-0085-0000	14.910	54,644	CU,REC,CE	370,800	425,444
SPRAGUE, EUGENIE C.	U04-0016-0000	0.600	53,400		124,300	177,700
STACY, JAMES E & LAUREN M	R07-0056-0001	6.900	66,800		189,600	256,400
STAHL, G.R./S.M./F.A./E.	R08-077A-0000	5.200	63,400		230,500	293,900
STARKWEATHER, WALTER & LISA	R09-0064-0000	2.000	47,000		0	47,000
STARRATT, PRISCILLA E.	R08-0058-0000	4.300	61,600		134,000	195,600
STASCHKE, KEITH & WENDY	U01-0014-0000	6.000	55,000		57,600	112,600
STATE OF N.H.	R01-0039-0000	0.500	11,300		0	11,300
STATE OF N.H.	R09-0065-0000	0.690	100		0	100
STATE OF N.H.	R09-0068-0000	11.000	10,800		0	10,800
STATE OF N.H.	R09-0069-0000	4.500	900		0	900
STATE OF N.H.	R14-0002-0000	294.000	209,100		0	209,100
STATE OF N.H.	R15-0009-0000	109.700	136,700		0	136,700
STATE OF N.H.	U06-010A-0000	10.360	73,500	•	150,900	224,400
STEELE, TIMOTHY	R13-0005-0000	45.000	60,531	CU,REC	503,800	564,331
STEELE, TIMOTHY	R13-0009-0000	8.000	2,077	CU,REC	0	2,077
STEINBERG, SARAH ALIZA	R09-0105-0000	6.700	423	CU	0	423
STEINBERG, SARAH ALIZA	R09-105A-0000	4.000	53,708	CU	262,700	316,408
STETZER, RANDALL T.	R09-019A-0008	7.150	88,700		355,100	443,800
STEVENS, PAMELA T.	R09-0078-0000	1.820	56,600		81,000	137,600
STEVENS, GEORGE & FRANCES	R15-028B-0000	5.040	63,100		355,300	418,400
STEVENS, ROBERT W. & JOYCE M.	R07-0047-0000	1.800	56,600		144,800	201,400
STEVENS, TRACY G.	U04-0034-0000	4.300	123,300		480,500	603,800
STEVENS, CHARLES & KONO, MARSHA	R07-0050-0000	2.900	58,800		172,600	231,400
STIEFEL, VICKI	U04-0061-0000	3.950	57,300		107,300	164,600
STOCKWELL, STEPHEN & GRETCHEN	R02-0034-0000	5.000	63,000		191,600	254,600
STOCKWELL, STEPHEN & GRETCHEN	R09-095B-0001	4.088	45,900		95,200	141,100
STOCKWELL, STEPHEN & GRETCHEN	R09-095C-0000	11.590	418	CU,REC	0	418
STOKES, DONALD W. & LILLIAN Q.	R08-0022-0000	16.000	99,334	CU,CE	213,900	313,234
STOKES, DONALD W. & LILLIAN Q.	R08-023B-0000	22.347	6,992	CU,CE	0	6,992
STOKES, DONALD W. & LILLIAN Q.	R08-085B-0000	6.190	610	CU	0	610
STOOPS, MATTHEW	R09-0011-0000	2.400	49,600		97,000	146,600
STOUT, JUDITH, TRUSTEE	U08-0006-0000	0.800	54,200		125,400	179,600
STRAUSS, WILLIAM A III	U02-0003-0000	4.956	99,200		196,800	296,000
STREETER, CHRISTOPHER M.& DIANE	R10-032B-0000	5.100	63,200		195,400	258,600
STREETER, CHRISTOPHER M.& DIANE	U03-0010-0000	19.000	2,607	CU,REC	0	2,607
STROMBECK, TIANNE C.	R06-0010-0000	2.000	57,000		120,000	177,000
SUBERS, RUTH R.	R02-0050-0000	4.200	61,400		184,900	246,300

Property Cymner				Land		Building	Total
SULCHORN, EDWARD & SULBORSKIA R08-0033-0000 6.730 55,000 266,400 321,400 SULLIVAN, MARY E., REY TRUST U04-0058-0000 1.020 55,000 26,400 321,400 SUMMIT MEADOW FARM R07-013A-0000 66.110 49,073 CU.CE 0 1.728 SUMMIT MEADOW FARM R07-013B-0000 10.650 2.231 CU.CE 0 1.728 SUTHERLAND, DOUGLAS L. R10-0012-0000 1.060 55,000 CU.REC 78,500 130,300 SWEENEY, DENNIS R03-0001-0000 2.000 1,647 CU. REC 78,500 1,647 SWEENEY, SEAN B. & JANET E. R11-0045-0000 4.000 61,000 228,500 289,500 SYSYN, PEGGY I. U08-0003-0004 12.890 34,700 CU. 84,600 133,300 SYSYN, PEGGY I. R11-0045-0000 0.200 3,400 0 3,400 ATALIX, NINA R11-005-0006-0000 9.00 70,800 185,000 29,00 ATALIZ, RANDA R11-005-0006-0000 9.00 70,800				Value		Value	
SULLIVAN_MARY E_REV TRUST		R01-0018-0000				_	
SUMMIT MEADOW FARM R07-0013-0000 5.070 1.728 CU_CE 0 1.728 SUMMIT MEADOW FARM R07-0138-0000 5.070 1.728 CU_CE 0 1.728 SUMMIT MEADOW FARM R07-0138-0000 5.070 1.728 CU_CE 0 2.231 SUTHERLAND, DOUGLAS L. R10-0012-0000 2.000 1.647 CU_NEC 0 1.647 SWEENEY, DENNIS R03-0001-0000 22.000 1.647 CU_NEC 0 1.647 SWEENEY, SEAN B. & JANET E. R11-0045-0000 1.860 56,700 130,300 187,000 SYSVN-PEGGY I. U08-0003-000A 12.890 54,700 CU 84,600 139,300 SYSVN-PEGGY I. U08-0003-000A 12.890 54,700 CU 84,600 139,300 R37,000 SYSVN-PEGGY I. U08-0003-000A 12.890 54,700 CU 84,600 139,300 R37,000 R37,000 R37,000 R37,000 R37,000 R37,000 R37,000 R38,300 R37,000 R38,300 R37,000 R37,000 R38,300 R37,000 R37,000 R38,300 R37,000 R37,000 R37,000 R38,300 R37,000 R38,300 R37,000 R38,300 R37,000 R38,300 R37,000 R38,300 R37,000 R38,300 R37,000 R37,000 R38,300							
SUMMIT MEADOW FARM							
SUMMIT MEADOW PARM							
SUTHERLAND, DOUGLAS L. R10-0012-0000 1,000 55,000 CUREC 78,500 133,500 SWEENEY, DENNIS R03-0001-0000 29,000 1,647 CU, REC 0 1,647 SWEENEY, SEAN B. 8. JANET E. R11-0045-0000 4,000 61,000 228,500 289,500 SWEENEY, SHANE, JR U02-0012-0000 1,880 55,700 130,300 187,000 SYSYN, PEGGY I. U08-003-0000 12,890 54,700 CU 84,600 139,300 SYSYN, PEGGY I. R10-0002-0000 8,900 3,400 0 3,500 0 3,500							
SWEENEY, DENNIS R03-0001-0000 29,000 61,647 CU, REC 0 1,647 SWEENEY, SHANE, JR U02-0012-0000 4,000 61,000 228,500 228,500 289,500 SYSYN, PEGGYI. U08-0003-0000 1,860 56,700 CU 84,600 139,300 SYSYN, PEGGYI. U08-0003-0000 8,970 70,800 0 3,400 0 3,400 SZEHI, DAVID S R13-0016-0000 0 61,000 161,000 0 3,400 TALIX, NINA R11-0065-0000 4,000 61,000 188,300 249,300 TAR, ROBERT AND AMY R10-0014-0017 0,000 0 8,900 8,900 TAYLOR, SANDRA J. R07-037-0000 9,200 56,860 CU 176,300 233,160 TAYLOR, SANDRA J. R07-039-0000 5,900 65,860 CU 0 658 TAYLOR, SANDRA J. R07-039-0000 5,900 65,860 CU 176,300 233,160 TAYLOR, SANDRA J. R08-0018-0000 5,90							
SWEENEY, SEAN B. 8, JANET E. R11-0045-0000 4,000 61,000 228,500 289,500 SWEENEY, SHANE, JR U02-0012-0000 1,860 56,700 130,300 115,000 SYSYN, PEGLLY, KATHERINE R10-0002-0000 8,970 70,800 115,800 186,600 SZEHI, DAVID S R13-016-0000 0.200 3,400 0 3,400 TALIX, NINA R11-0065-0000 9.000 70,800 97,100 167,900 TARR, PETER A. U05-0006-0000 9.000 70,800 97,100 167,900 TAYLOR, SANDRA J. R07-0037-0000 9.000 5,860 CU 176,300 233,160 TAYLOR, SANDRA J. R07-0037-0000 5.000 65,86 CU 0 65,88 TAYLOR, SANDRA J. R07-0037-0000 5.000 65,86 CU 0 65,88 TAYLOR, SANDRA J. R07-0037-0000 5.300 65,860 CU 0 53,500 TERRILL, FICHITIFEMERSON LTD.E R08-0016-0000 5.300 5,600 3,500 0	•						
SWEENEY, SHANE, JR	· · · · · · · · · · · · · · · · · · ·				CU, REC		
SYSYN, PEGGY I U08-0003-000A 12.890 54,700 CU 84,600 133,30 SYSYN-REILLY, KATHERINE R10-0002-0000 0.200 3,400 0 3,400 ALIX, NINA R11-0065-0000 0.4000 61,000 188,800 249,300 TAILR, ROBERT AND AMY R10-0010-0017 0.000 0 8,900 8,900 TAYLOR, SANDRA J. R07-0037-0000 9.200 56,860 CU 176,300 233,160 TAYLOR, SANDRA J. R07-039A-0000 5.090 658 CU 0 658 TAYLOR, SANDRA J. R07-039A-0000 5.090 658 CU 0 658 TAYLOR, SANDRA J. R07-039A-0000 5.090 658 CU 0 658 TAYLOR, SANDRA J. R07-039A-0000 5.090 658 CU 0 658 TAYLOR, SANDRA J. R08-0016-0000 1.400 3.500 0 3,500 0 3,500 TERRILL, ROBINSON & CURTIS R08-0017-0000 3.200 13,600 <t< td=""><td></td><td></td><td></td><td></td><td></td><td></td><td></td></t<>							
SYSYN-REILLY,KATHERINE					011		· ·
SZEHI, DAVID S	· ·				CU		
TALIX, NINA R11-0065-0000 4.000 61,000 188,300 249,300 TARR, PETER A. U05-0006-0000 9.000 70,800 9.70,800 167,300 167,300 8,900 7AYLOR, SANDRA J. R07-0037-0000 9.200 56,860 CU 176,300 233,160 7AYLOR, SANDRA J. R07-0037-0000 5.090 658 CU 0 658 CU 0 658 TAYLOR-JR., JAMES G. & LOIS A. R08-0063-0000 5.340 96,200 438,800 535,000 TERRILL, ROBINSON & CURTIS R08-0017-0000 3.200 13,500 0 15,600 TERRILL, ROBINSON & CURTIS R08-0017-0000 3.200 13,500 0 15,600 TERRILL, ROBINSON & CURTIS R08-0017-0000 3.200 13,500 0 15,600 TERRILL, ROBINSON & CURTIS R08-0017-0000 3.200 13,500 0 0 15,600 TERRILL, ROBINSON & CURTIS R08-0017-0000 3.200 13,500 0 0 15,600 TERRILL, ROBINSON & CURTIS R08-0017-0000 3.200 13,500 0 0 15,600 TERRILL, ROBINSON & CURTIS R08-0017-0000 3.200 13,500 0 0 15,600 TERRILL, ROBINSON & CURTIS R08-0017-0000 3.200 13,500 0 0 15,600 TERRILL, ROBINSON & CURTIS R08-0017-0000 3.200 13,500 0 0 15,600 TERRILL, ROBINSON & CURTIS R08-0018-0000 15,000 902 CU 0 0 902 CU 0 902 CU 0 902 CU 0							
TATE, PETER A. U05-006-0000 9.000 70,800 97,100 167,900 TAYLOR, SANDRA J. R07-0037-0000 9.200 56,860 CU 176,300 233,160 TAYLOR, SANDRA A. R07-0037-0000 9.200 56,860 CU 176,300 233,160 TAYLOR, SANDRA R07-0398-0000 5.090 658 CU 0 658 TAYLOR, JAMES G. & LOIS A. R08-0063-0000 5.340 96,200 438,800 535,000 TERRILL, ROBINSON & CURTIS R08-0016-0000 1.400 3,500 0 13,500 TERRILL, ROBINSON & CURTIS R08-0017-0000 13,000 13,500 0 13,500 TERRILL, RITHTYMEMERSON LITD, E R08-0017-0000 15,000 902 CU 0 577 TERRILL, RIC, HITTYMEMERSON LITD, E R08-0018-0000 15,000 902 CU 0 902 TERRILL, RIC, HITTYMEMERSON LITD, E R08-0018-0000 15,000 902 THOMAS, ALICE PALMER U10-0016-0000 1,800 900 1,800 900 THOMAS, ALICE PALMER U10-0016-0000 1,800 900 1,800 900 THOMPSON, HORACE C. R08-0017-0000 1,800 900 149,000 147,300 198,400 THOMPSON, SPENCER & KATHLEEN R08-0048-0000 2,3100 0 23,100 TOMASZEWSKI, WALTER J & MARLEN R09-0002-0000 1,200 199,000 19							
TAYLOR, SANDRA J. R07-0037-0000 9.200 56,860 CU 176,300 233,160 TAYLOR, SANDRA J. R07-0037-0000 9.200 56,860 CU 176,300 233,160 TAYLOR, SANDRA R07-039A-0000 5.090 6658 CU 0 0 658 TAYLOR-JR., JAMES G. & LOIS A. R08-0063-0000 5.340 96,200 438,800 535,000 TERRILL, ROBINSON & CURTIS R08-0016-0000 1.400 3.500 0 13,600 TERRILL, ROBINSON & CURTIS R08-0017-0000 3.200 13,600 0 13,600 TERRILL, ROBINSON & CURTIS R08-0017-0000 15.200 5777 CU 0 5777 CU 0 5777 CRRILL, RC, HITT/EMERSON LTD.E R08-0011-0000 15.200 5777 CU 0 5902 TERRILL, RC, HITT/EMERSON LTD.E R08-0013-0000 15.000 902 CU 0 902 TERRILL, RC, HITT/EMERSON LTD.E R08-0013-0000 15.000 92,870 CU 235,500 328,370 TERRILL, RC, HITT/EMERSON LTD.E R08-0014-0000 5.000 365 CU 0 365 TERRILL, RC, HITT/EMERSON LTD.E R08-0014-0000 5.000 365 CU 0 365 TERRILL, RC, HITT/EMERSON LTD.E R08-0014-0000 5.000 365 CU 0 365 TERRILL, RC, HITT/EMERSON LTD.E R08-0014-0000 5.000 365 CU 0 365 TERRILL, RC, HITT/EMERSON LTD.E R08-0014-0000 5.000 3.85 CU 0 365 TERRILL, RC, HITT/EMERSON LTD.E R08-0014-0000 5.000 3.85 CU 0 365 TERRILL, RC, HITT/EMERSON LTD.E R08-0014-0000 5.000 3.85 CU 0 365 TERRILL, RC, HITT/EMERSON LTD.E R08-0014-0000 5.000 3.85 CU 0 365 TERRILL, RC, HITT/EMERSON LTD.E R08-0014-0000 5.000 3.85 CU 0 365 TERRILL, RC, HITT/EMERSON LTD.E R08-0014-0000 5.000 3.850 CU 0 3.800 0 3.							
TAYLOR, SANDRA J. R07-0037-0000 9.200 56,860 CU 176,300 233,160 TAYLOR, JR., JAMES G. & LOIS A. R08-0063-0000 5.340 96,200 438,800 535,000 TERRILL, ROBINSON & CURTIS R08-0016-0000 1.400 3,500 0 3,500 TERRILL, ROBINSON & CURTIS R08-0017-0000 3,200 13,600 0 1,3600 TERRILL, ROBINSON & CURTIS R08-0017-0000 1,3600 0 0 577 TERRILL, RC, HITT/EMERSON LTD,E R08-0011-0000 20,000 902 CU 0 902 TERRILL, RC, HITT/EMERSON LTD,E R08-0013-0000 15,000 92,870 CU 235,500 328,370 TERRILL, RC, HITT/EMERSON LTD,E R08-0014-0000 5,000 365 CU 0 365 TERRILL, RC, HITT/EMERSON LTD,E R08-0014-0000 0,000 1,800 0 1,800 THOMBAS, ALICE PALMER U10-0014-0000 0,700 51,100 147,300 198,400 THOMPSON, SPENCER & KATHLEEN R08-0074-0000 40,000 </td <td></td> <td></td> <td></td> <td></td> <td></td> <td>· ·</td> <td></td>						· ·	
TAYLOR,SANDRA R07-039A-0000 5.990 658 CU 0 658 TAYLOR,JAMES G. & LOIS A. R08-0063-0000 5.340 96,200 438,800 535,000 TERRILL, ROBINSON & CURTIS R08-0016-0000 1.400 3,500 0 3,500 TERRILL, ROBINSON & CURTIS R08-0017-0000 15,200 577 CU 0 577 TERRILL, RIC, HITT/EMERSON LTD,E R08-0012-0000 20,000 902 CU 0 902 TERRILL, RIC, HITT/EMERSON LTD,E R08-0013-0000 15,000 365 CU 0 365 TERRILL, RIC, HITT/EMERSON LTD,E R08-0015-0000 5,000 365 CU 0 365 TERRILL, RIC, HITT/EMERSON LTD,E R08-0015-0000 1,800 0 1,800 0 1,800 THODE, TIMOTHY N. U02-009A-0000 1,600 56,200 92,700 148,900 THOMBSON, BORNCER & KATHLEEN R08-0074-0000 40,000 50,063 CU,REC 50,100 199,400 TOMASZEWSKI, WALTER J & MARLEN				_	011		
TAYLORJR., JAMES G. & LOIS A. TERRILL, ROBINSON & CURTIS ROB-0016-0000 TERRILL, ROBINSON & CURTIS ROB-0017-0000 TERRILL, ROBINSON & CURTIS ROBINSON & CURTIS ROBINSON & CURTIS ROB-0017-0000 TERRILL, ROBINSON & CURTIS ROBINSON & CURTIS ROBINSON & CURTIS ROB-0017-0000 TERRILL, ROBINSON & CURTIS ROBINSON & CURTIS ROBINSON & CURTIS ROB-0017-0000 TERRILL, ROBINSON & CURTIS ROB-0017-0000 TERRILL, ROB-0017-0000 TERRILL, ROB-0017-0000 TERRILL, ROB-0017-0000 TERRILL, ROB-0017-0000 TERRILL, ROB-0017-0000 TOWN OF HANCOCK ROB-0017-0000 ROB-0017-0000 TOWN OF HANCOCK ROB-0017-0000 ROB-0017-0000 ROB-0017-00000 ROB-	•						
TERRILL, ROBINSON & CURTIS R08-0017-0000 1.400 3,500 0 3,500 TERRILL, ROBINSON & CURTIS R08-0017-0000 12,000 0 13,600 TERRILL, RIC, HITT/EMERSON LTD,E R08-0011-0000 15,200 577 CU 0 577 TERRILL, RIC, HITT/EMERSON LTD,E R08-0012-0000 20,000 902 CU 0 992 TERRILL, RIC, HITT/EMERSON LTD,E R08-0014-0000 5,000 365 CU 0 365 TERRILL, RIC, HITT/EMERSON LTD,E R08-0014-0000 5,000 365 CU 0 365 TERRILL, RIC, HITT/EMERSON LTD,E R08-0014-0000 1,600 56,200 92,700 148,900 THOME, TIMOTHY N. U02-009A-0000 1,600 56,200 92,700 148,900 THOMAS, ALICE PALMER U10-0016-0000 1,600 23,100 0 23,100 THOMPSON, SPENCER & KATHLEEN R08-0043-0000 2,900 53,300 133,400 186,700 TOMASZEWSKI, WALTER J & MARLEN R07-0001-0000 7,210 66,800	•				CU		
TERRILL, ROBINSON & CURTIS R08-0017-0000 3.200 13,600 0 13,600 TERRILL, R/C.HITT/EMERSON LTD,E R08-0011-0000 20.000 577 CU 0 902 TERRILL, R/C.HITT/EMERSON LTD,E R08-0013-0000 15.000 902 CU 0 902 TERRILL, R/C.HITT/EMERSON LTD,E R08-0013-0000 15.000 365 CU 0 365 TERRILL, R/C.HITT/EMERSON LTD,E R08-0015-0000 0.900 1,800 0 1,800 THODE, TIMOTHY N. U02-009A-0000 1.600 56,200 92,700 148,900 THOMAS, ALICE PALMER U10-0014-0000 0.700 51,100 147,300 198,400 THOMPSON, SPENCER & KATHLEEN R08-0074-0000 1.600 50,063 CU,REC 50,100 100,163 TMM, GEORGE M. & FLORENCE M. R07-001-0000 7.210 66,800 129,900 196,700 TOMASZEWSKI, WALTER J & MARLEN R16-0018-0000 23.580 109,000 159,200 288,200 TOWASZEWSKI, WALTER J & MARLEN R16-0019-0000	·						· ·
TERRILL,R/C.HITT/EMERSON LTD,E R08-0011-0000 15.200 577 CU 0 577 TERRILL,R/C.HITT/EMERSON LTD,E R08-0012-0000 15.000 99.2 CU 0 902 TERRILL,R/C.HITT/EMERSON LTD,E R08-0013-0000 15.000 92,870 CU 235,500 328,370 TERRILL,R/C.HITT/EMERSON LTD,E R08-0014-0000 5.000 365 CU 0 365 TERRILL,R/C.HITT/EMERSON LTD,E R08-0014-0000 0.900 1,800 0 0 1,800 THOMS A, LICE PALMER U10-0014-0000 0.700 51,100 147,300 198,400 THOMPSON, HORACE C. R08-0074-0000 1.600 50,603 CU,REC 50,100 100,163 THOMPSON, SPENCER & KATHLEEN R07-0001-0000 7.210 66,800 129,900 196,700 TOMASZEWSKI, WALTER J & MARLEN R07-0001-0000 7.210 66,800 129,900 196,700 TOMASZEWSKI, WALTER J & MARLEN R16-0018-000 23,580 71,365 CU,REC 429,800 501,165							
TERRILL,R/C.HITT/EMERSON LTD,E R08-0012-0000 20.000 902 CU 0 902 TERRILL,R/C.HITT/EMERSON LTD,E R08-0013-0000 15.000 92,870 CU 235,500 328,370 TERRILL,R/C.HITT/EMERSON LTD,E R08-0015-0000 5.000 365 CU 0 365 TERRILL,R/C.HITT/EMERSON LTD,E R08-0015-0000 0.900 1,800 0 1,800 THODE, TIMOTHY N. U02-009A-0000 1.600 56,200 92,700 148,900 THOMAS, ALICE PALMER U10-0016-0000 1.600 23,100 0 23,100 THOMPSON, HORACE C. R08-0043-0000 2.900 53,300 133,400 186,700 TIMM, GEORGE M. & FLORENCE M. R07-0001-0000 7.210 66,800 129,900 196,700 TOBSY, ELISABETH F. U04-0030-0000 0.800 109,000 159,200 268,200 TOMASZEWSKI, WALTER J & MARLEN R16-0018-0000 23,580 71,365 CU,REC 0 2,121 TOMASZEWSKI, WALTER J & MARLEN R16-0019-0000 49,					CII		
TERRILL,R/C.HITT/EMERSON LTD,E R08-0013-0000 15.000 92,870 CU 235,500 328,370 TERRILL,R/C.HITT/EMERSON LTD,E R08-0014-0000 5.000 365 CU 0 365 TERRILL,R/C.HITT/EMERSON LTD,E R08-0015-0000 0.900 1,800 0 1,800 THODE, TIMOTHY N. U02-009A-0000 1.600 56,200 92,700 148,900 THOMAS, ALICE PALMER U10-0016-0000 1.600 23,100 0 23,100 THOMPSON, HORACE C. R08-0074-0000 40.000 50,663 CU,REC 50,100 100,163 THOMPSON, SPENCER & KATHLEEN R08-0043-0000 2.900 53,300 133,400 186,700 TIMM, GEORGE M. & FLORENCE M. R07-0001-0000 7.210 66,800 129,900 196,700 TOMASZEWSKI, WALTER J & MARLEN R09-0002-0000 42.000 2,121 CU,REC 0 2,121 TOMASZEWSKI, WALTER J & MARLEN R16-0019-000 23.580 71,365 CU,REC 0 3,403 TOMASZEWSKI, WALTER J & MARLEN	· · · · · · · · · · · · · · · · · · ·					_	
TERRILL,R/C.HITT/EMERSON LTD,E R08-0014-0000 5.000 365 CU 0 365 TERRILL,R/C.HITT/EMERSON LTD,E R08-0015-0000 0.900 1,800 0 1,800 THODE, TIMOTHY N. U02-009A-0000 1,600 56,200 92,700 148,900 THOMAS, ALICE PALMER U10-0014-0000 0.700 51,100 147,300 198,400 THOMPSON, BORACE C. R08-0074-0000 40.000 50,663 CU,REC 50,100 100,163 THOMPSON, SPENCER & KATHLEEN R08-0043-0000 2.900 53,300 133,400 186,700 TOBEY, ELISABETH F. U04-0030-0000 7.210 66,800 129,900 196,700 TOMASZEWSKI, WALTER J & MARLEN R09-0002-0000 42,000 2,121 CU,REC 429,800 501,165 TOMASZEWSKI, WALTER J & MARLEN R16-0018-0000 23,580 71,365 CU,REC 429,800 501,165 TOMANOFF, PETER G.& SUSANNA R14-0078-0000 32,190 54,784 CU,REC 0 3,403 TOUMANOFF, PETER G.& SUSANNA							
TERRILL,R/C.HITT/EMERSON LTD,E R08-0015-0000 0.900 1,800 0 1,800 THODE, TIMOTHY N. U02-099A-0000 1.600 56,200 92,700 148,900 THOMAS, ALICE PALMER U10-0014-0000 0.700 51,100 0 23,100 THOMPSON, HORACE C. R08-0074-0000 40.000 50,063 CU,REC 50,100 100,163 THOMPSON, SPENCER & KATHLEEN R08-0043-0000 2.900 53,300 133,400 186,700 TIMM, GEORGE M. & FLORENCE M. R07-0001-0000 7.210 66,800 129,900 196,700 TOBEY, ELISABETH F. U04-0030-0000 0.800 109,000 159,200 268,200 TOMASZEWSKI, WALTER J & MARLEN R16-0018-0000 23.580 71,365 CU,REC 0 2,121 TOMASZEWSKI, WALTER J & MARLEN R16-0018-0000 23.580 71,365 CU,REC 429,800 501,165 TOMMANOFF, PETER G.& SUSANNA R14-0078-000 32.190 54,784 CU,REC 105,400 160,184 TOUMANOFF, PETER G.& SUSANNA R14							
THODE, TIMOTHY N. U02-009A-0000 1.600 56,200 92,700 148,900 THOMAS, ALICE PALMER U10-0014-0000 0.700 51,100 147,300 198,400 THOMAS, ALICE PALMER U10-0016-0000 1.600 23,100 0 23,100 100,163 THOMPSON, HORACE C. R08-0074-0000 40.000 50,063 CU,REC 50,100 100,163 THOMPSON, SPENCER & KATHLEEN R08-0043-0000 2.900 53,300 133,400 186,700 TIMM, GEORGE M. & FLORENCE M. R07-0001-0000 7.210 66,800 129,900 196,700 TOBEY, ELISABETH F. U04-0030-0000 42.000 2,121 CU,REC 0 268,200 TOMASZEWSKI, WALTER J & MARLEN R09-0002-0000 42.000 2,121 CU,REC 0 2,121 TOMASZEWSKI, WALTER J & MARLEN R16-0018-0000 23.580 71,365 CU,REC 429,800 501,165 TOMASZEWSKI, WALTER J & MARLEN R16-0018-0000 32.190 54,784 CU,REC 0 3,403 TOUMANOFF, PETER G.& SUSANNA R14-007-0000 15,000 758 CU,REC 105,400 160,184 TOUMANOFF, PETER G.& SUSANNA R14-0078-0000 150,000 758 CU,REC 0 758 TOUMANOFF, PETER G.& SUSANNA R14-0078-0000 150,000 758 CU,REC 0 758 TOUMANOFF, PETER G.& SUSANNA R14-0078-0000 150,000 758 CU,REC 0 758 TOUMANOFF, PETER G.& SUSANNA R14-0078-0000 150,000 758 CU,REC 0 758 TOUMANOFF, PETER G.& SUSANNA R14-012B-0000 150,000 758 CU,REC 0 758 TOUMANOFF, PETER G.& SUSANNA R14-012B-0000 150,000 758 CU,REC 0 758 TOUMANOFF, PETER G.& SUSANNA R14-012B-0000 150,000 758 CU,REC 0 758 TOUMANOFF, PETER G.& SUSANNA R14-012B-0000 150,000 60,327 CU,REC 0 758 TOUMANOFF, PETER G.& SUSANNA R14-012B-0000 150,000 60,327 CU,REC 0 758 TOUMANOF HANCOCK R01-012A-0000 1810 400 0 13,500 0 13,500 TOWN OF HANCOCK R01-012A-0000 185,000 110,800 0 110,800 100 100 100 100 100 100 100 100 100					CO		
THOMAS, ALICE PALMER U10-0014-0000 0.700 51,100 147,300 198,400 THOMAS, ALICE PALMER U10-0016-0000 1.600 23,100 0 23,100 100,163 THOMPSON, HORACE C. R08-0074-0000 40.000 50,063 CU,REC 50,100 100,163 THOMPSON, SPENCER & KATHLEEN R08-0043-0000 2.900 53,300 133,400 186,700 TIMM, GEORGE M. & FLORENCE M. R07-0001-0000 7.210 66,800 129,900 196,700 TOBEY, ELISABETH F. U04-0030-0000 0.800 109,000 159,200 268,200 TOMASZEWSKI, WALTER J & MARLEN R16-0018-0000 23.580 71,365 CU,REC 0 2,121 TOMASZEWSKI, WALTER J & MARLEN R16-0018-0000 23.580 71,365 CU,REC 429,800 501,165 TOMASZEWSKI, WALTER J & MARLEN R16-0019-0000 49.000 3,403 CU,REC 0 3,403 TOUMANOFF, PETER G.& SUSANNA R14-007-0000 19.760 565 CU,REC 105,400 160,184 TOUMANOFF, PETER G.& SUSANNA R14-0078-0000 19.760 565 CU,REC 0 565 TOUMANOFF, PETER G.& SUSANNA R14-012B-0000 15.000 758 CU,REC 0 758 TOWARS, PAUL A/MARIE E. R09-0084-0000 50.390 60,327 CU,REC 300,100 360,427 TOWN OF HANCOCK R01-0008-0000 54.000 13,500 0 13,500 TOWN OF HANCOCK R01-0017-0000 188.500 110,800 0 110,800 TOWN OF HANCOCK R01-0017-0000 188.500 110,800 0 110,800 TOWN OF HANCOCK R03-0019-0000 135.400 136,600 0 136,600 TOWN OF HANCOCK R03-0019-0000 26.000 47,800 0 0 136,600 TOWN OF HANCOCK R03-0019-0000 34.000 60,500 0 0 2,800 TOWN OF HANCOCK R03-0019-0000 34.000 60,500 0 0 2,800 TOWN OF HANCOCK R03-0019-0000 34.000 60,500 0 0 158,500 TOWN OF HANCOCK R03-0019-0000 34.000 60,500 0 0 2,800 TOWN OF HANCOCK R03-0019-0000 98.600 158,500 0 0 158,500 TOWN OF HANCOCK R03-0019-0000 98.600 158,500 0 0 158,500 TOWN OF HANCOCK R03-0019-0000 98.600 158,500 0 0 158,500 TOWN OF HANCOCK R03-0019-0000 0.000 0 0 0 0 0 0 0 0 0 0 0 0 0 0							
THOMAS, ALICE PALMER THOMPSON, HORACE C. R08-0074-0000 40.000 50,063 CU,REC 50,100 100,163 THOMPSON, SPENCER & KATHLEEN R08-0043-0000 2.900 53,300 133,400 186,700 TIMM, GEORGE M. & FLORENCE M. R07-0001-0000 7.210 66,800 129,900 196,700 TOBEY, ELISABETH F. U04-0030-0000 0.800 109,000 159,200 268,200 TOMASZEWSKI, WALTER J & MARLEN R09-0002-0000 42.000 2,121 CU,REC 0 2,121 TOMASZEWSKI, WALTER J & MARLEN R16-0018-0000 23.580 71,365 CU,REC 429,800 501,165 TOMASZEWSKI, WALTER J & MARLEN R16-0019-0000 49.000 3,403 CU,REC 0 3,403 TOUMANOFF, PETER G.& SUSANNA R14-0079-0000 32.190 54,784 CU,REC 105,400 160,184 TOUMANOFF, PETER G.& SUSANNA R14-0078-0000 19.760 565 CU,REC 0 565 TOUMANOFF, PETER G.& SUSANNA R14-012B-0000 15.000 758 CU,REC 0 758 TOWERS, PAUL AVMARIE E. R09-0084-0000 50.390 60,327 CU,REC 300,100 360,427 TOWN OF HANCOCK R01-0017-0000 18.500 110,800 0 13,500 TOWN OF HANCOCK R01-012A-0000 108.500 110,800 0 110,800 TOWN OF HANCOCK R01-039A-0000 0.220 8,600 0 400 TOWN OF HANCOCK R03-0019-0000 135.400 136,600 0 136,600 TOWN OF HANCOCK R03-0019-0000 135.400 136,600 0 47,800 TOWN OF HANCOCK R03-0021-0000 34.000 60,500 0 60,500 TOWN OF HANCOCK R03-0021-0000 34.000 60,500 0 60,500 TOWN OF HANCOCK R03-0021-0000 34.000 60,500 0 60,500 TOWN OF HANCOCK R04-009A-0000 98.600 158,500 0 158,500 TOWN OF HANCOCK R03-0021-0000 34.000 60,500 0 60,500 TOWN OF HANCOCK R03-0021-0000 34.000 60,500 0 60,500 TOWN OF HANCOCK R04-009A-0000 98.600 158,500 0 158,500 TOWN OF HANCOCK R04-009A-0000 98.600 158,500 0 0 60,500 TOWN OF HANCOCK R04-009A-0000 98.600 158,500 0 0 68,000 TOWN OF HANCOCK R08-0014-0000 0.000 0 0 2,800 TOWN OF HANCOCK R08-0014-0000 0.000 0 0 0 0 0 0 0 0 0 0 0 0 0 0							
THOMPSON, HORACE C. R08-0074-0000 40.000 50,063 CU,REC 50,100 100,163 THOMPSON, SPENCER & KATHLEEN R08-0043-0000 2.900 53,300 133,400 186,700 TIMM, GEORGE M. & FLORENCE M. R07-0001-0000 7.210 66,800 129,900 196,700 TOBEY, ELISABETH F. 104-0030-0000 0.800 109,000 159,200 268,200 TOMASZEWSKI, WALTER J & MARLEN R09-0002-0000 42.000 2,121 CU,REC 0 2,121 TOMASZEWSKI, WALTER J & MARLEN R16-0018-0000 23.580 71,365 CU,REC 429,800 501,165 TOMASZEWSKI, WALTER J & MARLEN R16-0019-0000 49.000 3,403 CU,REC 0 3,403 TOUMANOFF, PETER G.& SUSANNA R14-00079-0000 32.190 54,784 CU,REC 105,400 160,184 TOUMANOFF, PETER G.& SUSANNA R14-012B-0000 15.000 758 CU,REC 0 758 TOWROF, PETER G.& SUSANNA R14-012B-0000 15.000 758 CU,REC 300,100 360,427 </td <td>·</td> <td></td> <td></td> <td></td> <td></td> <td></td> <td></td>	·						
THOMPSON, SPENCER & KATHLEEN TIMM, GEORGE M. & FLORENCE M. TOBEY, ELISABETH F. U04-0030-00000 0.8000 109,0000 159,2000 268,2000 1004-0030-00000 0.8000 109,0000 159,2000 268,2000 1004-0030-00000 0.8000 109,0000 159,2000 268,2000 1004-0030-00000 0.8000 109,0000 159,2000 268,2000 1004-0030-00000 0.8000 109,0000 159,2000 26,2000 27,221 1004,0000 1004,000000 1004,000000 1004,000000 1004,000000 1004,0000000 1004,00000 1004,00000 1004,00000 1004,00000 1004,00000 1004,00000 1004,00000 1004,00000 1004,00000 1004,00000 1004,00000 1004,00000 1004,00000 1004,000000 1004,000000 1004,000000 1004,00000000 1004,0000000000					CUREC		
TIMM, GEORGE M. & FLORENCE M. R07-0001-0000 7.210 66,800 129,900 196,700 TOBEY, ELISABETH F. U04-0030-0000 0.800 109,000 159,200 268,200 TOMASZEWSKI, WALTER J & MARLEN R09-0002-0000 42.000 2,121 CU,REC 0 2,121 TOMASZEWSKI, WALTER J & MARLEN R16-0018-0000 23.580 71,365 CU,REC 429,800 501,165 TOMASZEWSKI, WALTER J & MARLEN R16-0019-0000 49.000 3,403 CU,REC 0 3,403 TOUMANOFF, PETER G.& SUSANNA R14-0007-0000 19.760 565 CU,REC 105,400 160,184 TOUMANOFF, PETER G.& SUSANNA R14-0078-0000 19.760 565 CU,REC 0 565 TOUMANOFF, PETER G.& SUSANNA R14-012B-0000 15.000 758 CU,REC 0 758 TOWAGES, PAUL AMARIE E. R09-0084-0000 50.390 60,327 CU,REC 300,100 360,427 TOWN OF HANCOCK R01-0017-0000 1.810 400 0 13,500				•	00,1120		
TOBEY, ELISABETH F. U04-0030-0000 0.800 109,000 159,200 268,200 TOMASZEWSKI, WALTER J & MARLEN R09-0002-0000 42.000 2,121 CU,REC 0 2,121 TOMASZEWSKI, WALTER J & MARLEN R16-0018-0000 23.580 71,365 CU,REC 429,800 501,165 TOMASZEWSKI, WALTER J & MARLEN R16-0018-0000 49.000 3,403 CU,REC 0 3,403 TOUMANOFF, PETER G.& SUSANNA R14-0007-0000 32.190 54,784 CU,REC 105,400 160,184 TOUMANOFF, PETER G.& SUSANNA R14-0078-0000 19.760 565 CU,REC 0 565 TOWANDER, PETER G.& SUSANNA R14-012B-0000 15.000 758 CU,REC 0 758 TOWERS, PAUL A/MARIE E. R09-0084-0000 50.390 60,327 CU,REC 300,100 360,427 TOWN OF HANCOCK R01-0017-0000 1.810 400 0 400 TOWN OF HANCOCK R01-039A-0000 12.20 8,600 0 10,800 TOWN OF HANCOCK </td <td>•</td> <td></td> <td></td> <td></td> <td></td> <td></td> <td></td>	•						
TOMASZEWSKI, WALTER J & MARLEN R09-0002-0000 42.000 2,121 CU,REC 0 2,121 TOMASZEWSKI, WALTER J & MARLEN R16-0018-0000 23.580 71,365 CU,REC 429,800 501,165 TOMASZEWSKI, WALTER J & MARLEN R16-0019-0000 49.000 3,403 CU,REC 0 3,403 TOUMANOFF, PETER G.& SUSANNA R14-0078-0000 19.760 565 CU,REC 0 565 TOUMANOFF, PETER G.& SUSANNA R14-012B-0000 15.000 758 CU,REC 0 758 TOWMOFF, PETER G.& SUSANNA R14-012B-0000 15.000 758 CU,REC 0 758 TOWARS, PAUL A/MARIE E. R09-0084-0000 50.390 60,327 CU,REC 300,100 360,427 TOWN OF HANCOCK R01-0017-0000 1.810 400 0 400 TOWN OF HANCOCK R01-012A-0000 108.500 110,800 0 110,800 TOWN OF HANCOCK R03-0019-0000 135,400 136,600 0 8,600 TOWN OF HANCOCK R03							
TOMASZEWSKI, WALTER J & MARLEN R16-0018-0000 23.580 71,365 CU,REC 429,800 501,165 TOMASZEWSKI, WALTER J & MARLEN R16-0019-0000 49.000 3,403 CU,REC 0 3,403 TOUMANOFF, PETER G.& SUSANNA R14-0007-0000 32.190 54,784 CU,REC 105,400 160,184 TOUMANOFF, PETER G.& SUSANNA R14-012B-0000 19.760 565 CU,REC 0 565 TOWANOFF, PETER G.& SUSANNA R14-012B-0000 15.000 758 CU,REC 0 758 TOWROF, PETER G.& SUSANNA R14-012B-0000 15.000 758 CU,REC 0 758 TOWROF, PETER G.& SUSANNA R14-012B-0000 15.000 758 CU,REC 0 758 TOWROF, PETER G.& SUSANNA R14-012B-0000 15.000 758 CU,REC 0 758 TOWROF HANCOCK R01-0008-0000 54.000 13,500 0 13,500 TOWN OF HANCOCK R01-012A-0000 108.500 110,800 0 110,800 TOWN OF H					CU.REC		
TOMASZEWSKI, WALTER J & MARLEN R16-0019-0000 49.000 3,403 CU,REC 0 3,403 TOUMANOFF, PETER G.& SUSANNA R14-0007-0000 32.190 54,784 CU,REC 105,400 160,184 TOUMANOFF, PETER G.& SUSANNA R14-007B-0000 19.760 565 CU,REC 0 565 TOWARS, PETER G.& SUSANNA R14-012B-0000 15.000 758 CU,REC 0 758 TOWERS, PAUL AMARIE E. R09-0084-0000 50.390 60,327 CU,REC 300,100 360,427 TOWN OF HANCOCK R01-0008-0000 54.000 13,500 0 13,500 TOWN OF HANCOCK R01-012A-0000 18.10 400 0 400 TOWN OF HANCOCK R01-039A-0000 108.500 110,800 0 110,800 TOWN OF HANCOCK R03-0019-0000 135.400 136,600 0 8,600 TOWN OF HANCOCK R03-0021-0000 24,000 60,500 0 60,500 TOWN OF HANCOCK R04-009A-0000 98.600 158,500							
TOUMANOFF, PETER G.& SUSANNA R14-0007-0000 32.190 54,784 CU,REC 105,400 160,184 TOUMANOFF, PETER G.& SUSANNA R14-007B-0000 19.760 565 CU,REC 0 565 TOUMANOFF, PETER G.& SUSANNA R14-012B-0000 15.000 758 CU,REC 0 758 TOWERS, PAUL A/MARIE E. R09-0084-0000 50.390 60,327 CU,REC 300,100 360,427 TOWN OF HANCOCK R01-0008-0000 54.000 13,500 0 13,500 TOWN OF HANCOCK R01-0017-0000 1.810 400 0 400 TOWN OF HANCOCK R01-012A-0000 108.500 110,800 0 110,800 TOWN OF HANCOCK R01-039A-0000 0.220 8,600 0 8,600 TOWN OF HANCOCK R03-0019-0000 135.400 136,600 0 47,800 TOWN OF HANCOCK R03-0021-0000 34.000 60,500 0 60,500 TOWN OF HANCOCK R06-0014-0000 0.000 0 2,800 2,800							
TOUMANOFF, PETER G.& SUSANNA R14-007B-0000 19.760 565 CU,REC 0 565 TOUMANOFF, PETER G.& SUSANNA R14-012B-0000 15.000 758 CU,REC 0 758 TOWERS, PAUL A/MARIE E. R09-0084-0000 50.390 60,327 CU,REC 300,100 360,427 TOWN OF HANCOCK R01-0008-0000 54.000 13,500 0 13,500 TOWN OF HANCOCK R01-012A-0000 1.810 400 0 400 TOWN OF HANCOCK R01-039A-0000 0.220 8,600 0 110,800 TOWN OF HANCOCK R03-0019-0000 135,400 136,600 0 36,600 TOWN OF HANCOCK R03-0020-0000 26,000 47,800 0 47,800 TOWN OF HANCOCK R03-0021-0000 34,000 60,500 0 60,500 TOWN OF HANCOCK R04-009A-0000 98,600 158,500 0 158,500 TOWN OF HANCOCK R06-0014-0000 0.000 0 2,800 2,800 TOWN OF HANCOCK						_	
TOUMANOFF, PETER G.& SUSANNA R14-012B-0000 15.000 758 CU,REC 0 758 TOWERS, PAUL A/MARIE E. R09-0084-0000 50.390 60,327 CU,REC 300,100 360,427 TOWN OF HANCOCK R01-0008-0000 54.000 13,500 0 13,500 TOWN OF HANCOCK R01-017-0000 1.810 400 0 400 TOWN OF HANCOCK R01-012A-0000 108.500 110,800 0 110,800 TOWN OF HANCOCK R01-039A-0000 0.220 8,600 0 8,600 TOWN OF HANCOCK R03-0019-0000 135,400 136,600 0 136,600 TOWN OF HANCOCK R03-0020-0000 26.000 47,800 0 47,800 TOWN OF HANCOCK R03-0021-0000 34.000 60,500 0 60,500 TOWN OF HANCOCK R06-0014-0000 0.000 0 2,800 2,800 TOWN OF HANCOCK R08-0010-000 20.200 68,000 0 68,000 0 68,000 TOWN					•		
TOWERS, PAUL A/MARIE E. R09-0084-0000 50.390 60,327 CU,REC 300,100 360,427 TOWN OF HANCOCK R01-0008-0000 54.000 13,500 0 13,500 TOWN OF HANCOCK R01-017-0000 1.810 400 0 400 TOWN OF HANCOCK R01-012A-0000 108.500 110,800 0 110,800 TOWN OF HANCOCK R01-039A-0000 0.220 8,600 0 8,600 TOWN OF HANCOCK R03-0019-0000 135.400 136,600 0 136,600 TOWN OF HANCOCK R03-0020-0000 26.000 47,800 0 47,800 TOWN OF HANCOCK R03-0021-0000 34.000 60,500 0 60,500 TOWN OF HANCOCK R04-009A-0000 98.600 158,500 0 158,500 TOWN OF HANCOCK R06-0014-0000 0.000 0 2,800 2,800 TOWN OF HANCOCK R08-0010-000 20.200 68,000 0 68,000 TOWN OF HANCOCK R08-0019-0000 0.300	·						
TOWN OF HANCOCK R01-0008-0000 54.000 13,500 0 13,500 TOWN OF HANCOCK R01-0017-0000 1.810 400 0 400 TOWN OF HANCOCK R01-012A-0000 108.500 110,800 0 110,800 TOWN OF HANCOCK R01-039A-0000 0.220 8,600 0 8,600 TOWN OF HANCOCK R03-0019-0000 135.400 136,600 0 136,600 TOWN OF HANCOCK R03-0020-0000 26.000 47,800 0 47,800 TOWN OF HANCOCK R03-0021-0000 34.000 60,500 0 60,500 TOWN OF HANCOCK R04-009A-0000 98.600 158,500 0 158,500 TOWN OF HANCOCK R06-0014-0000 0.000 0 2,800 2,800 TOWN OF HANCOCK R08-0010-000 20.200 68,000 0 68,000 TOWN OF HANCOCK R08-0019-0000 0.300 3,800 0 3,800 TOWN OF HANCOCK R08-079B-0000 0.110 100 0	TOWERS, PAUL A/MARIE E.	R09-0084-0000			CU,REC	300,100	360,427
TOWN OF HANCOCK R01-0017-0000 1.810 400 0 400 TOWN OF HANCOCK R01-012A-0000 108.500 110,800 0 110,800 TOWN OF HANCOCK R01-039A-0000 0.220 8,600 0 8,600 TOWN OF HANCOCK R03-0019-0000 135.400 136,600 0 136,600 TOWN OF HANCOCK R03-0020-0000 26.000 47,800 0 47,800 TOWN OF HANCOCK R03-0021-0000 34.000 60,500 0 60,500 TOWN OF HANCOCK R04-009A-0000 98.600 158,500 0 158,500 TOWN OF HANCOCK R06-0014-0000 0.000 0 2,800 2,800 TOWN OF HANCOCK R08-0010-000 20.200 68,000 0 68,000 TOWN OF HANCOCK R08-0019-0000 0.300 3,800 0 3,800 TOWN OF HANCOCK R08-079B-0000 0.110 100 0 100	TOWN OF HANCOCK	R01-0008-0000	54.000		· ·	_	
TOWN OF HANCOCK R01-012A-0000 108.500 110,800 0 110,800 TOWN OF HANCOCK R01-039A-0000 0.220 8,600 0 8,600 TOWN OF HANCOCK R03-0019-0000 135.400 136,600 0 136,600 TOWN OF HANCOCK R03-0020-0000 26.000 47,800 0 47,800 TOWN OF HANCOCK R03-0021-0000 34.000 60,500 0 60,500 TOWN OF HANCOCK R04-009A-0000 98.600 158,500 0 158,500 TOWN OF HANCOCK R06-0014-0000 0.000 0 2,800 2,800 TOWN OF HANCOCK R08-0010-000 20.200 68,000 0 68,000 TOWN OF HANCOCK R08-0019-0000 0.300 3,800 0 3,800 TOWN OF HANCOCK R08-079B-0000 0.110 100 0 100	TOWN OF HANCOCK	R01-0017-0000	1.810	400			
TOWN OF HANCOCK R03-0019-0000 135.400 136,600 0 136,600 TOWN OF HANCOCK R03-0020-0000 26.000 47,800 0 47,800 TOWN OF HANCOCK R03-0021-0000 34.000 60,500 0 60,500 TOWN OF HANCOCK R04-009A-0000 98.600 158,500 0 158,500 TOWN OF HANCOCK R06-0014-0000 0.000 0 2,800 2,800 TOWN OF HANCOCK R08-0010-000 20.200 68,000 0 68,000 TOWN OF HANCOCK R08-0019-0000 0.300 3,800 0 3,800 TOWN OF HANCOCK R08-079B-0000 0.110 100 0 100	TOWN OF HANCOCK	R01-012A-0000	108.500	110,800			110,800
TOWN OF HANCOCK R03-0019-0000 135.400 136,600 0 136,600 TOWN OF HANCOCK R03-0020-0000 26.000 47,800 0 47,800 TOWN OF HANCOCK R03-0021-0000 34.000 60,500 0 60,500 TOWN OF HANCOCK R04-009A-0000 98.600 158,500 0 158,500 TOWN OF HANCOCK R06-0014-0000 0.000 0 2,800 2,800 TOWN OF HANCOCK R08-0010-000 20.200 68,000 0 68,000 TOWN OF HANCOCK R08-0019-0000 0.300 3,800 0 3,800 TOWN OF HANCOCK R08-079B-0000 0.110 100 0 100	TOWN OF HANCOCK	R01-039A-0000	0.220	8,600			8,600
TOWN OF HANCOCK R03-0020-0000 26.000 47,800 0 47,800 TOWN OF HANCOCK R03-0021-0000 34.000 60,500 0 60,500 TOWN OF HANCOCK R04-009A-0000 98.600 158,500 0 158,500 TOWN OF HANCOCK R06-0014-0000 0.000 0 2,800 2,800 TOWN OF HANCOCK R08-0010-000 20.200 68,000 0 68,000 TOWN OF HANCOCK R08-0019-0000 0.300 3,800 0 3,800 TOWN OF HANCOCK R08-079B-0000 0.110 100 0 100	TOWN OF HANCOCK	R03-0019-0000	135.400	136,600			136,600
TOWN OF HANCOCK R04-009A-0000 98.600 158,500 0 158,500 TOWN OF HANCOCK R06-0014-0000 0.000 0 2,800 2,800 TOWN OF HANCOCK R08-0010-000 20.200 68,000 0 68,000 TOWN OF HANCOCK R08-0019-0000 0.300 3,800 0 3,800 TOWN OF HANCOCK R08-079B-0000 0.110 100 0 100	TOWN OF HANCOCK	R03-0020-0000	26.000	47,800		0	47,800
TOWN OF HANCOCK R06-0014-0000 0.000 0 2,800 2,800 TOWN OF HANCOCK R08-0010-000 20.200 68,000 0 68,000 TOWN OF HANCOCK R08-0019-0000 0.300 3,800 0 3,800 TOWN OF HANCOCK R08-079B-0000 0.110 100 0 100	TOWN OF HANCOCK	R03-0021-0000	34.000	60,500		0	60,500
TOWN OF HANCOCK R08-0010-000 20.200 68,000 0 68,000 TOWN OF HANCOCK R08-0019-0000 0.300 3,800 0 3,800 TOWN OF HANCOCK R08-079B-0000 0.110 100 0 100		R04-009A-0000		158,500		0	158,500
TOWN OF HANCOCK R08-0010-000 20.200 68,000 0 68,000 TOWN OF HANCOCK R08-0019-0000 0.300 3,800 0 3,800 TOWN OF HANCOCK R08-079B-0000 0.110 100 0 100	TOWN OF HANCOCK	R06-0014-0000	0.000	0		2,800	2,800
TOWN OF HANCOCK R08-079B-0000 0.110 100 0 100		R08-0010-000		68,000		0	68,000
· · · · · · · · · · · · · · · · · · ·			0.300	3,800		0	3,800
TOWN OF HANCOCK R09-0016-0000 1.190 12,900 0 12,900						0	
	TOWN OF HANCOCK	R09-0016-0000	1.190	12,900		0	12,900

			Land		Building	Total
Property Owner	Map & Lot	Acres	Value		Value	Assessment
TOWN OF HANCOCK	R09-0028-0000	3.800	55,600		0	55,600
TOWN OF HANCOCK	R09-0050-0000	3.104	54,200		0	54,200
TOWN OF HANCOCK	R09-0070-0000	23.000	42,800		0	42,800
TOWN OF HANCOCK	R11-0029-0000	15.750	66,600		0	66,600
TOWN OF HANCOCK	R11-0068-0000	193.400	175,400	CE	0	175,400
TOWN OF HANCOCK	R11-034A-0000	8.000	49,000		0	49,000
TOWN OF HANCOCK	U02-0002-0000	3.720	13,900		0	13,900
TOWN OF HANCOCK	U04-0006-0000	0.500	80,000		0	80,000
TOWN OF HANCOCK	U04-0008-0000	0.120	81,000		427,200	508,200
TOWN OF HANCOCK	U04-0018-0000	3.200	202,400		1,668,700	1,871,100
TOWN OF HANCOCK	U04-0019-0000	2.000	52,000		6,400	58,400
TOWN OF HANCOCK	U04-0073-0000	0.250	83,100		39,300	122,400
TOWN OF HANCOCK	U04-008A-0000	0.050	37,500		0	37,500
TOWN OF HANCOCK	U05-0001-0000	15.000	267,200		0	267,200
TOWN OF HANCOCK	U05-0002-0000	10.740	74,100		123,300	197,400
TOWN OF HANCOCK	U05-0003-0000	13.150	92,400		69,100	161,500
TOWN OF HANCOCK	U06-0010-0000	3.000	59,000		90,300	149,300
TOWN OF HANCOCK	U06-002A-0000	1.000	25,000		Ö	25,000
TOWN OF HANCOCK	U07-0019-0000	4.580	0		0	0
TOWN OF HANCOCK	U07-004A-0000	1.800	51,600		0	51,600
TOWN OF HANCOCK	U09-0004-0000	0.040	34,400		0	34,400
TOWN OF HANCOCK	U09-0011-0000	4.100	295,300		982,700	1,278,000
TOWN OF HANCOCK	U09-0012-0000	0.540	0		0	0
TOWN OF HANCOCK	U09-0013-0000	0.810	191,300		0	191,300
TOWN OF HANCOCK	U09-0017-0000	0.340	73,600		3,000	76,600
TOWN OF HANCOCK	U09-0018-0000	3.500	121,300		403,700	525,000
TOWN OF HANCOCK	U09-0021-0000	2.300	Ö		0	0
TOWN OF HANCOCK	U13-0003-0000	0.390	366,700		0	366,700
TREMBLY, EMMA JANE	R11-0009-0000	3.830	55,700		200	55,900
TRUDEL, TINA & PALANZA, DOROTHY	R02-0037-0000	2.400	298	CU,REC	0	298
TRUDEL, TINA & PALANZA, DOROTHY	R02-0038-0000	9.800	58,580	CU	449,400	507,980
TUCKER, ANGELA-RIZZO & PAUL	R089-034B-0000	5.090	63,200		157,200	220,400
TURPIN ESTATE, CHARLES S. JR.	R02-001B-0000	60.060	4,586	CU	0	4,586
TURPIN ESTATE, CHARLES S. JR.	R02-051D-0000	124.000	10,593	CU	0	10,593
TUTTLE-TRUSTEE, OMA R.	U02-0001-0000	3.220	54,400		0	54,400
TYLER, ROGER R. & GLORIA J.	R15-002A-0000	5.020	60,300		195,800	256,100
U S GOVERNMENT	R02-0004-0000	0.870	4,900		0	4,900
U S GOVERNMENT	R02-0035-0000	52.000	132,600		0	132,600
U S GOVERNMENT	R02-0042-0000	26.000	96,000		0	96,000
UMANO, MICHAEL J.	R08-0076-000B	5.789	54,800		447,200	502,000
URQUHART, WILLIAM & DUNN STEPH	R11-005B-0000	5.100	85,200		95,300	180,500
VAILLANCOURT, ROBERT & SUSAN	R11-0066-0000	4.000	96,800		177,100	273,900
VAN BUREN, ELSIE REV TRUST	R01-0021-0000	27.000	128,568	CU	332,100	460,668
VAN BUREN, ELSIE REV TRUST	R01-0022-0000	3.500	1,491	CU	200	1,691
VAN BUREN, ELSIE REV TRUST	R01-0023-0000	2.100	326	CU	0	326
VAN BUREN, ELSIE REV TRUST	R01-0024-0000	2.100	95	CU	0	95
VAN HORN, ROBERT C. & NANCY L.	R11-0026-0000	4.000	61,000		213,300	274,300
VANCAMPEN, ALICE V.	R09-004B-0001	5.030	60,400		131,700	192,100
VARGA, DAVID & CLARE	R15-0013-0000	5.830	64,700		230,400	295,100
VERBECK, EVELYN S.	R08-O68A-0000	4.400	61,800		187,700	249,500
VERBRUGGE, MARIE TRUSTEE	R15-020A-0000	26.400	56,603	CU	189,700	246,303
VEVERKA, PETER J & ANNMAURA	R11-005D-0000	4.000	61,000		239,300	300,300
VON MERTENS, TOD E. & JAYLON	R02-051C-0000	4.030	61,100		347,600	408,700

Property Owner				•	CE=Conservation	·	
WALER, CHRIS & DESPOCHES, K. R15-017-0000 5.690 5.890 5.890 19.25 CU,REC 12.500 184,726 WALER, CHRIS & DESPOCHES, K. R15-017A-0000 5.690 5.8925 CU,REC 0 1.925 WALLACE, ANNA M. TRUSTEE R02-0006-0000 96.200 54,480 CU 29,100 83,580 WALLACE, ANNA M. TRUSTEE R02-0017-0000 5.900 64,601 CU,REC, CE 0 46,041 WALLACE, ANNA M. TRUSTEE R02-0017-0000 5.900 64,601 CU,REC, CE 0 46,041 WALLACE, ANNA M. TRUSTEE R02-0017-0000 70,500 57,465 CU,REC, CE 191,800 249,265 WALSH, EINWARD & DAVID P. U16-0002-0000 54,000 129,410 CU 552,300 681,710 WALSH, LINDA N. R01-0002-0000 54,000 129,410 CU 552,300 681,710 WALSH, LINDA N. R01-0002-0000 54,000 129,410 CU 552,300 681,710 WARD, R. ROBERT & B. WETA H. R14-0011-0000 33,000 170,000 100	Property Owner	Map & Lot	Acres				
WALKER, CHRIS & DESROCHES, K. PI5-0173-0000 5.650 19.25 CUREC 0 1.925 WALKER, CHRIS & DESROCHES, K. PI5-0173-0000 5.650 19.25 CUREC 0 1.925 WALLACE, ANNA M. TRUSTEE PRO2-0017-0000 5.650 48.06 CU 2.9100 83.860 WALLACE, ANNA M. TRUSTEE PRO2-0017-0000 70.500 54.480 CU 2.9100 83.860 WALLACE, ANNA M. TRUSTEE PRO2-0017-0000 70.500 75.465 CU,REC, CE 0 46.041 WALLACE, ANNA M. TRUSTEE PRO2-0017-0000 70.500 75.465 CU,REC, CE 0 46.041 PRO2-0017-0000 70.500 179.000 10.000 11.500 10.000 11.500 11.500 10.000 11.500 11.500 10.000 11.500 11.500 10.000 11.500							
WALKER, CHRIS & DESROCHES, K. WALLACE, ANNA M. TRUSTEE R02-0006-0000 4.700 1.600 CU 29.100 8.3,880 WALLACE, ANNA M. TRUSTEE R02-0031-0000 5.900 5.400 1.000 CU 29.100 4.604 WALLACE, ANNA M. TRUSTEE R02-0031-0000 70.500 57,465 CU,REC,CE 191,800 249,265 WALSH, EDWARD & DAVID P. U16-0002-0000 5.4000 129,410 CU 52,300 681,710 WALSH, LINDA N. R01-0002-0000 5.4000 129,410 CU 52,300 681,710 WALSH, LINDA N. R01-0002-0000 5.4000 129,410 CU 52,300 681,710 WALSH, LINDA N. R02-0011-0000 2.000 8.52 CU 0.852	·						
WALLACE, ANNA M. TRUSTEE WALSH, LINDA N. R01-0002-0000 R02-000 R02-000 R02-000 R02-000 R02-000 R03-000					· ·		
WALLACE, ANNA M. TRUSTEE R02-0006-0000 96,200 54,880 CU 29,100 46,641 WALLACE, ANNA M. TRUSTEE R02-0017-0000 7,900 57,465 CU,REC,CE 191,800 249,265 WALSH, EDWARD & DAVID P. U16-0002-0000 4,700 76,200 137,330 213,500 WALSH, LINDA N. R01-0002-0000 54,000 129,410 CU 552,300 681,710 WARD-JR., ROBERT A & META H. R02-0011-0000 33,000 07,000 0 0 0 07,000 WARD-JR., ROBERT A & META H. U10-0010-0000 1,000 330,000 216,600 547,100 WARD-JR., RICHARD & SANDRA R08-0092-0000 63,200 330,500 216,600 547,100 WATTOUS, RICHARD & SANDRA R08-0092-0000 1,205 330,500 20 305,200 372,200 WELGH-JR., THOMAS JR. H10-0015-0000 1,400 744,300 167,900 912,200 WEST, HOLMAR DH. R15-0032-0000 1,800 97,373 CU,CE 314,300 117,600 177,900					· ·		
WALLACE_ANNA M. TRUSTEE R02-0017-0000 70.500 46.041 CU,REC,CE 191.800 249.265 WALSH, EDWARD & DAVID P. U16-0002-0000 4.700 76.260 CU,REC,CE 191.800 229.265 WALSH, EDWARD & DAVID P. U16-0002-0000 4.700 76.260 CU,REC,CE 191.800 229.265 WALSH, LINDA N. R01-0002-0000 4.700 R52 CU S52,300 681,710 CU S52,300 681,710 CU S52,300 681,710 CU S52,300 CU CU CU S52,300 CU CU CU CU CU CU CU							
WALLACE ANNA M. TRUSTEE R02-0031-0000 77, 500 57,465 CU,REC,CE 191,800 249,265 WALSH, LINDA N. R01-0002-0000 4,700 76,200 852 CU 0 681,710 WALSH, LINDA N. R01-0002-0000 54,000 129,410 CU 552,300 681,710 WARD-JR, ROBERT A & META H. R01-0010-0000 33,000 107,000 0 107,000 WARD-JR, ROBERT A & META H. U10-0010-0000 0 0.770 53,900 1131,100 167,000 WARD-JR, RICHARD & JOSEPHINE R08-0092-0000 63,200 133,723 CU 304,900 438,623 WATOUS, RICHARD & SANDRA R09-0092-0000 70,00 57,100 305,200 372,200 WELCH, JESES & ALLEN R01-0025-0000 7,000 57,100 174,700 474,300 167,900 392,200 WELCH, JENMAS JR. U14-0011-0000 1,400 585,100 9,400 595,500 WESTON, HOMARD H. R15-0024-0000 2,400 99,373 CU,CE 0 966 <							
WALSH, EDWARD & DAVID P. WALSH, LINDA N. R01-0002-0000 54 000 129,410 CU 552,300 681,710 WALSH, LINDA N. R02-0011-0000 2,000 852 CU 552,300 681,710 WALSH, LINDA N. R02-0011-0000 2,000 852 CU 552,300 681,710 WARS, EDSCN C., JR. WARD, ROBERT A & META H. R14-0011-0000 3,30,000 107,000 0 107,000 WARNER, RICHARD & JOSEPHINE W. WOSEOSON C., JR. WARTER, RICHARD & JOSEPHINE W. WATERBURY, WALTON W. WASHER, RICHARD & SANDRA RO1-0016-0000 63,200 133,723 CU 340,900 438,623 WATROUS, RICHARD & SANDRA R01-0016-0000 2,255 57,100 117,600 174,700 WAY, JOHN G. AND LYNNE C. R10-0025-0000 7,000 67,000 305,200 372,200 WELGH, JESSE & ALLEN R07-0027-0000 1,480 62,600 270,200 332,800 WELCH-JR, THOMAS JR. WELGERT, HOMAS JR. WELGERT, HOMAS JR. WELGERT, HOMAS JR. WESTON, HOWARD H. R08-0084-0000 1,480 62,600 270,200 332,800 WESTON, HOWARD H. R08-0084-0000 24,000 99,500 CU,CE 314,300 411,673 WESTON, HOWARD H. & SANDRA C. R15-0031-0000 24,000 996 CU,REC,CE 0 996 WESTON, HOWARD H. & SANDRA C. WESTON, HOWARD H. &	·						
WALSH, LINDA N. R01-0002-0000 54,000 129,410 CU 552,300 681,710 WARD-JR., ROBERT A & META H. R14-0011-0000 33,000 107,000 0 107,000 WARD-JR., ROBERT A & META H. R14-0011-0000 33,000 107,000 113,100 167,000 WARNER, RICHARD & JOSEPHINE R09-0092-0000 63,200 330,500 216,660 547,100 WATROUS, RICHARD & SANDRA R09-0092-0000 63,200 133,723 CU 304,900 438,623 WATROUS, RICHARD & SANDRA R10-0016-0000 2.050 57,100 117,600 174,700 WAY, JOHN G. AND LYNNE C. R10-0025-0000 7.000 67,000 305,200 372,200 WELCH, JESSE & ALLEN R07-0021-0000 4,800 62,600 270,200 332,800 WELDEN, THOMAS JR. U14-0011-0000 1,480 62,600 270,200 332,800 WESTON, HOMAS P. & ALICE T. R08-088-0000 18,000 97,373 CU,CE 0 296 WESTON, HOWARD H. & SANDRA C. R15-0024-0000	·				CU,REC,CE		
WAISH, LINDA N. R02-0011-0000 2,000 852 CU 0 852 WARDJ, R., ROBERT A & META H. U10-0010-0000 0,770 53,900 113,100 167,000 WARNER, RICHARD & JOSEPHINE U09-0005-0000 1,250 330,500 216,600 547,100 WATROUS, RICHARD & SANDRA R01-0016-0000 2,050 57,100 117,600 174,700 WAY, JOHN G, AND LYNNE C. R10-0025-0000 7,000 67,000 305,200 372,220 WELCH, JESSE & ALLEN R07-0021-0000 4,800 62,600 270,200 332,800 WELDEN, THOMAS P. & ALICE T. R08-0848-0000 18,000 97,373 CU,CE 314,300 411,673 WEST, RAISA L. & JOHN B. U04-0075-000 3,000 85,500 177,400 240,500 WESTON, HOWARD H. R15-0031-000 18,000 97,373 CU,CE 314,300 411,673 WESTON, HOWARD H. & SANDRA C. R14-0005-000 4,000 996 CU,REC,CE 0 996 WESTON, HOWARD H. & SANDRA C. R14-0005-000							
WARD_JR, ROBERT & & META H. R14-0011-0000 (107,000) 33,000 (107,000) 107,000 (107,000) WARNER, RICHARD & JOSEPHINE WATERBURY, WALTON W. R08-0092-0000 (63,200) (333,203) 216,600 (547,100) WATROUS, RICHARD & SANDRA WAT, JOHN G. AND LYNNE C. R10-0025-0000 (7,000) (67,000) (7,000) (7,000) 305,200 (372,200) WEIGERT, MARTIN W. R08-0069-0000 (14,000) (7,000) (
WARE, EDSON C., JR. U10-0010-0000 0.770 53,900 113,100 167,000 WARNBR, RICHARD & JOSEPHINE U09-0009-0000 63,200 330,500 216,600 547,100 WATRBURY, WALTON W. R08-0092-0000 63,200 133,723 CU 304,900 438,623 WAY, JOHN G. AND LYNNE C. R10-0025-0000 7,000 67,000 305,200 372,220 WEIGER, I.SSE & ALLEN R07-0021-0000 4,800 62,600 270,200 32,800 WELCH, J.E.SSE & ALLEN R07-0021-0000 4,800 62,600 270,200 32,800 WELDEN, THOMAS JR. U14-0011-0000 1,800 97,373 CU,CE 314,300 411,673 WEST, RAISA L. & JOHN B. U04-0075-0000 3,000 85,500 192,400 279,900 WESTON, HOWARD H. R15-0031-0000 18,000 91,00 CU,REC,CE 0 996 WESTON, HOWARD H. & SANDRA C. R14-0014-0000 27,000 1,704 CU 0 2,504 WESTON, HOWARD H. & SANDRA C. R15-0032-0000					CU		
WATERBURY, WALTON W. WATERBURY, WALTON W. RO8-0092-0000 63.200 133,723 CU 304,900 438,623 WATROUS, RICHARD & SANDRA RO1-0016-0000 2.050 57,100 117,600 174,700 WAY, JOHN G. AND LYNNE C. R10-0025-0000 7.000 67,000 305,200 372,200 WELCH, JESSE & ALLEN R07-0021-0000 4.800 62,600 270,000 332,800 WELCH, JESSE & ALLEN R07-0021-0000 4.800 62,600 270,200 332,800 WELCHJR., THOMAS JR. U14-0011-0000 1.840 97,373 CU,CE 314,300 411,673 WEST, RAISA L. & JOHN B. U04-0075-0000 0.300 85,500 192,400 277,900 WESTAWAY, DAVID E. & SALLY A. R08-018B-0000 5.060 63,100 177,400 240,500 WESTON, HOWARD H. R15-0024-0000 24,000 996 CU,REC,CE 0 996 WESTON, HOWARD H. & R15-0031-0000 18,000 910 CU,REC,CE 0 996 WESTON, HOWARD H. & SANDRA C. WESTON, H	· · · · · · · · · · · · · · · · · · ·						
WATROUS, RICHARD & SANDRA R01-0016-0000 WAY, JOHN G. AND LYNNE C. R10-0025-0000 R02, 505 R04, JOHN G. AND LYNNE C. R10-0025-0000 R07, JOHN G. AND LYNNE C. R10-0025-0000 R01, JOHN G. AND LYNNE C. R07-0021-0000 R02, JOHN G. R07, JOHN G. R07-0021-0000 R02, JOHN G. R07-0000 R02							
WAY, JOHN G. AND LYNNE C. R10-0025-0000 7.000 67,000 305,000 372,200 WEIGERT, MARTIN U13-0006-0000 1.400 744,300 167,900 912,200 WELCH-J.ESSE & ALLEN R07-0021-0000 4.800 62,600 270,200 332,800 WELCH-J.ESSE & ALLEN R07-0021-0000 4.800 62,600 270,200 332,800 WELDEN, THOMAS JR. U14-0011-0000 1.800 97,373 CU,CE 314,300 411,673 WEST, RAISA L. & JOHN B. U04-0075-0000 0.300 85,500 192,400 277,900 WESTAWAY, DAVID E. & SALLY A. R08-018B-0000 5.060 63,100 177,400 240,500 WESTON, HOWARD H. R15-0024-0000 24,000 996 CU,REC,CE 0 910 WESTON, HOWARD H. R15-0024-0000 46,000 2,904 CU 0 2,904 WESTON, HOWARD H. & SANDRA C. R14-0014-0000 27,000 1,704 CU 0 2,904 WESTON, HOWARD H. & SANDRA C. R15-0032-0000 31,720 866 CU,REC 0 856 WESTON, HOWARD H. & SANDRA C. R15-0032-0000 28,090 65,858 CU,REC 0 856 WESTON, HOWARD H. & SANDRA C. R16-0001-0000 62,000 314 CU,REC 0 856 WESTON, HOWARD H. & SANDRA C. R16-0001-0000 62,000 314 CU,REC 0 314 WESTON, HOWARD H. & SANDRA C. R16-0001-0000 62,000 314 CU,REC 0 314 WESTON, HOWARD H. & SANDRA C. R16-0001-0000 62,000 314 CU,REC 0 314 WESTON, HOWARD H. & SANDRA C. R16-0001-0000 62,000 314 CU,REC 0 314 WESTON, RICARD AND VICKI R10-0007-0000 14,000 0 0 10,700 258,100 WEYERHAEUSER, FREDERICK J. R10-0007-0000 14,000 17,739 CU,REC 0 17,739 WEYERHAEUSER, FREDERICK J. R10-0007-0000 14,000 15,800 147,600 201,700 258,100 WHITE, JANIB & GUIMOND, JOHN W10-0007-0000 1,000 15,800 147,600 201,400 338,234 WHITE, DAVID U02-0005-0000 1.100 55,200 CU 102,000 351,600 405,800 WILDER, JEFREY & RUTHY R08-0034-0000 5,000 60,000 126,100 186,100 186,100 WILDER, JEFREY & RUTHY R08-0034-0000 5,000 60,000 116,000 316,000 316,000 316,000 316,000 316,000 316,000 316,000 316,000 316,000 316,000					011		
WEJAN, JOHN G. AND LYNNE C. WEIGERT, MARTIN U13-0006-0000 WEICERT, MARTIN U13-0006-0000 WELCH, JESSE & ALLEN R07-0021-0000 WELCH, JESSE & ALLEN R07-0021-0000 WELDEN, THOMAS JR. U14-0011-0000 1.480 586,100 WELCH, THOMAS JR. WEJAN, THOMAS JR. WEST, RAISA L. & JOHN B. WO4-0075-0000 WESTAWAY, DAVID E. & SALLY A. R08-018B-0000 WESTAWAY, DAVID E. & SALLY A. R08-018B-0000 WESTON, HOWARD H. WESTON, HOWARD H. WESTON, HOWARD H. WESTON, HOWARD H. & SANDRA C. R14-0010-0000 WESTON, HOWARD H. & SANDRA C. R14-0010-0000 WESTON, HOWARD H. & SANDRA C. R14-0013-0000 WESTON, HOWARD H. & SANDRA C. R15-0033-0000 WESTON, HOWARD H. & SANDRA C. R15-0033-0000 WESTON, HOWARD H. & SANDRA C. R16-0001-0000 WESTON, HOWARD H. & SANDRA C. R16-0001-0000 WESTON, HOWARD H. & SANDRA C. WESTON, HOWARD H. & SANDRA C. R16-0001-0000 WETHERILL, MARK C. & KATHLEEN WESTON, RICARD AND VICKI WEYERHAEUSER, FREDERICK J. R10-0001-00045 WEVERHAEUSER, FREDERICK J. R10-0001-0005 WEVERHAEUSER, FREDERICK J. R10-0001-0006 WEYERHAEUSER, FREDERICK J. R10-0001-0006 WEYERHAEUSER, FREDERICK J. R10-0001-0000 WEYERHAEUSER, FREDERICK J. R10-0001-0000 WEYERHAEUSER, FREDERICK J. R10-0001-0000 WEYERHAEUSER, FREDERICK J. WIJANG WEJANG W. WIJANG W.	·				CU		
WEIGERT, MARTIN U13-0006-0000 1.400 744,300 167,900 912,200 WELCH, JESSE & ALLEN R07-0021-0000 4.800 62,600 270,200 332,800 WELCH, JESSE & ALLEN U14-0011-0000 1.880 586,100 9,400 595,500 WELCH, THOMAS P. & ALICE T. R08-0848-0000 18,000 97,373 CU,CE 314,300 411,673 WEST, RAISA L. & JOHN B. U04-0075-0000 2,000 85,500 192,400 277,900 WESTON, HOWARD H. R15-0024-0000 24,000 996 CU,REC,CE 0 996 WESTON, HOWARD H. R15-0031-0000 18,000 910 CU,REC,CE 0 996 WESTON, HOWARD H. & SANDRA C. R14-0016-0000 27,000 1,704 CU 0 2,904 WESTON, HOWARD H. & SANDRA C. R15-0032-0000 31,20 856 CU,REC 0 856 WESTON, HOWARD H. & SANDRA C. R15-0033-0000 28,994 65,858 CU,REC 432,400 498,258 WESTON, HOWARD H. & SANDRA C. <	•						
WELCH, JESSE & ALLEN R07-0021-0000 4.800 62,600 270,200 332,800 WELDEN, THOMAS JR. U14-0011-0000 1.480 586,100 9,400 595,500 WELDEN, THOMAS P. & ALICE T. R08-0848-0000 18.000 97,373 CU,CE 314,300 411,673 WESTAWAY, DAVID E. & SALLY A. R08-0188-0000 5.060 63,100 177,400 240,500 WESTON, HOWARD H. R15-0024-0000 24,000 996 CU,REC,CE 0 996 WESTON, HOWARD H. & SANDRA C. R15-0031-0000 18,000 910 CU,REC,CE 0 991 WESTON, HOWARD H. & SANDRA C. R14-0014-0000 27,000 1,704 CU 0 2,904 WESTON, HOWARD H. & SANDRA C. R15-0032-0000 31,720 856 CU,REC 0 856 WESTON, HOWARD H. & SANDRA C. R16-0001-0000 6,200 314 CU,REC 432,400 498,258 WESTON, HOWARD H. & SANDRA C. R16-0001-0004 6,200 314 CU,REC 0 314 WESTON,							
WELCH-JR., THOMAS JR. U14-0011-0000 1.480 586,100 9.400 595,500 WELDEN, THOMAS P. & ALICE T. R08-084B-0000 18.000 97,373 CU,CE 314,300 411,673 WEST, RAISA L. & JOHN B. U04-0075-0000 0.300 85,500 192,400 277,900 WESTON, HOWARD H. R15-0024-0000 24,000 996 CU,REC,CE 0 996 WESTON, HOWARD H. R15-0031-0000 18.000 910 CU,REC,CE 0 996 WESTON, HOWARD H. & SANDRA C. R14-0005-0000 46.000 2,904 CU 0 2,904 WESTON, HOWARD H. & SANDRA C. R15-0032-0000 31.720 856 CU,REC 0 856 WESTON, HOWARD H. & SANDRA C. R15-0032-0000 31.720 856 CU,REC 0 856 WESTON, RICARD AND VICKI R10-0010-0045 0.000 0 10,700 10,700 10,700 WEYERHAEUSER, FREDERICK J. R10-0007-0000 1.700 56,400 201,700 28,100 WHITE, JAVID							·
WESTON, HOWARD H. & SANDRA C. WESTON, HOWARD H. & SANDRA C. R16-0001-0000 1.700 56,800 201,700 258,100 271,700 258,100 271,700							· ·
WEST, RAISA L. & JOHN B. U04-0075-0000 0.300 85,500 192,400 277,900 WESTAWAY, DAVID E.& SALLY A. R08-018B-0000 5.060 63,100 177,400 240,500 WESTON, HOWARD H. R15-0024-0000 24,000 996 CU,REC,CE 0 996 WESTON, HOWARD H. R15-0031-0000 18,000 910 CU,REC,CE 0 910 WESTON, HOWARD H. & SANDRA C. R14-0014-0000 27,000 1,704 CU 0 2,904 WESTON, HOWARD H. & SANDRA C. R15-0032-0000 31,720 856 CU,REC 0 856 WESTON, HOWARD H. & SANDRA C. R15-0033-0000 28,909 68,858 CU,REC 0 856 WESTON, HOWARD H. & SANDRA C. R15-0033-0000 2000 0 10,700 10,700 10,700 WESTON, RICARD AND VICKI R10-0010-0045 0.000 0 10,700 20,700 20 10,700 20,700 20 10,700 20,700 20,700 20,700 2					011.05		
WESTAWAY, DAVID E.& SALLY A. R08-018B-0000 5.060 63,100 177,400 240,500 WESTON, HOWARD H. R15-0024-0000 24,000 996 CU,REC,CE 0 996 WESTON, HOWARD H. R15-0031-0000 18,000 910 CU,REC,CE 0 991 WESTON, HOWARD H. & SANDRA C. R14-0014-0000 27,000 1,704 CU 0 1,704 WESTON, HOWARD H. & SANDRA C. R15-0032-0000 31,720 856 CU,REC 0 856 WESTON, HOWARD H. & SANDRA C. R15-0033-0000 28,090 65,858 CU,REC 0 314 WESTON, HOWARD H. & SANDRA C. R16-0001-0000 62,00 314 CU,REC 0 314 WESTON, RICARD AND VICKI R10-0010-0045 0,00 0 10,700 10,700 10,700 10,700 201,700 258,100 WEYERHAEUSER, FREDERICK J. R10-0007-0000 14,000 1,739 CU,REC,CE 432,400 567,840 WHITZLI, ANN & GUIMOND, JOHN R07-0046-0000 0 135,440	· · · · · · · · · · · · · · · · · · ·				CU,CE		
WESTON, HOWARD H. R15-0024-0000 24,000 996 CU,REC,CE 0 996 WESTON, HOWARD H. R15-0031-0000 18.000 910 CU,REC,CE 0 910 WESTON, HOWARD H. & SANDRA C. R14-0014-0000 27.000 1,704 CU 0 2,904 WESTON, HOWARD H. & SANDRA C. R15-0032-0000 31.720 856 CU,REC 0 856 WESTON, HOWARD H. & SANDRA C. R15-0033-0000 28.990 65,858 CU,REC 0 314 WESTON, HOWARD H. & SANDRA C. R16-0001-0000 62.00 314 CU,REC 432,400 498,258 WESTON, RICARD AND VICKI R10-0010-0004 0.000 0 10,700 10,700 10,700 WEYERHAEUSER, FREDERICK J. R10-0002-0000 1,700 56,400 201,700 258,100 WHITALL, ANN & GUIMOND, JOHN R07-0046-0000 11,600 135,440 CU,REC,CE 432,400 567,840 WHITE, JENNIFER & ERIC R09-0022-0000 1,100 55,200	· · · · · · · · · · · · · · · · · · ·						
WESTON, HOWARD H. R15-0031-0000 18.000 910 CU,REC,CE 0 910 WESTON, HOWARD H. & SANDRA C. R14-0005-0000 46.000 2,904 CU 0 2,904 WESTON, HOWARD H. & SANDRA C. R14-0014-0000 27.000 1,704 CU 0 1,704 WESTON, HOWARD H. & SANDRA C. R15-0032-0000 31.720 856 CU,REC 0 856 WESTON, HOWARD H. & SANDRA C. R16-0001-0000 62.00 314 CU,REC 0 314 WESTON, HOWARD H. & SANDRA C. R16-0001-00045 0.000 0 10,700 10,700 314 WESTON, RICARD AND VICKI R10-0010-0045 0.000 0 10,700 10,700 10,700 10,700 10,700 258,100 WEYERHAEUSER, FREDERICK J. R10-0007-0000 14.000 1,739 CU,REC 0 1,739 WHELER, TIMOTHY & MARIE-CLAIR W02-0013-0000 0.700 53,800 147,600 201,400 WHITE, JENNIFER & ERIC R09-0022-0000 4,000 61,000	•				011.050.05		
WESTON, HOWARD H. & SANDRA C. R14-0005-0000 46.000 2,904 CU 0 2,904 WESTON, HOWARD H. & SANDRA C. R14-0014-0000 27.000 1,704 CU 0 1,704 WESTON, HOWARD H. & SANDRA C. R15-0032-0000 31.720 856 CU,REC 0 856 WESTON, HOWARD H. & SANDRA C. R15-0033-0000 28.090 65,858 CU,REC 432,400 498,258 WESTON, HOWARD H. & SANDRA C. R16-0001-0000 6.200 314 CU,REC 0 314 WESTON, RICARD AND VICKI R10-0010-0045 0.000 0 10,700 10,700 WEYERHAEUSER, FREDERICK J. R10-0002-0000 11,000 56,400 201,700 258,100 WHEELER, TIMOTHY & MARIE-CLAIR R10-0008-0000 21,000 135,440 CU,REC,CE 432,400 567,840 WHITE, DAVID WIDZ-0015-0000 11.600 126,334 CU 211,900 338,234 WHITE, SUSAN R10-0004-0000 35.550 4,316 CU 0 4,316	•						
WESTON, HOWARD H. & SANDRA C. R14-0014-0000 27.000 1,704 CU 0 1,704 WESTON, HOWARD H. & SANDRA C. R15-0032-0000 31.720 856 CU,REC 0 856 WESTON, HOWARD H. & SANDRA C. R15-0033-0000 28.090 65,858 CU,REC 432,400 498,258 WESTON, HOWARD H. & SANDRA C. R16-0001-0000 6.200 314 CU,REC 0 314 WESTON, RICARD AND VICKI R10-0010-0045 0.000 0 10,700 10,700 10,700 WETHERILL, MARK C. & KATHLEEN U01-0029-0000 1.700 56,400 201,700 258,100 WEYERHAEUSER, FREDERICK J. R10-0008-0000 21.000 135,440 CU,REC 0 1,739 WHEELER,TIMOTHY & MARIE-CLAIR U02-0013-0000 0.700 53,800 147,600 201,400 WHITE, DAVID U02-0046-0000 11.00 55,200 CU 102,000 157,200 WHITE, DAVID U02-0046-0000 1.100 55,200 CU 102,000 257,900							
WESTON, HOWARD H. & SANDRA C. R15-0032-0000 31.720 856 CU,REC 0 856 WESTON, HOWARD H. & SANDRA C. R15-0032-0000 28.990 65,858 CU,REC 432,400 498,258 WESTON, HOWARD H. & SANDRA C. R16-0001-0000 6.200 314 CU,REC 0 314 WESTON, RICARD AND VICKI R10-0010-0045 0.000 0 10,700 10,700 WETHERILL, MARK C. & KATHLEEN U01-0029-0000 1.700 56,400 201,700 258,100 WEYERHAEUSER, FREDERICK J. R10-0008-0000 1200 135,440 CU,REC 0 1,739 WEYERHAEUSER, FREDERICK J. R10-0008-0000 21.000 135,440 CU,REC,CE 432,400 567,840 WHEELER, TIMOTHY & MARIE-CLAIR U02-0013-0000 0.700 53,800 147,600 201,400 WHITE, DAVID U02-0005-0000 11.600 126,334 CU 211,900 338,234 WHITE, SUSAN R10-0004-0000 35.350 4,316 CU 0 4,316 WHITE,							
WESTON, HOWARD H. & SANDRA C. R15-0033-0000 28.090 65,858 CU,REC 432,400 498,258 WESTON, HOWARD H. & SANDRA C. R16-0001-0000 6.200 314 CU,REC 0 314 WESTON, RICARD AND VICKI R10-0010-0045 0.000 0 10,700 10,700 WETHERILL, MARK C. & KATHLEEN U01-0029-0000 1.700 56,400 201,700 258,100 WEYERHAEUSER, FREDERICK J. R10-0007-0000 14.000 1,739 CU,REC 0 1,739 WHEELER, TIMOTHY & MARIE-CLAIR U02-0013-0000 0.700 53,800 CU,REC,CE 432,400 567,840 WHITALL, ANN & GUIMOND, JOHN R07-0046-0000 11.600 126,334 CU 211,900 338,234 WHITE, DAVID U02-0005-0000 1.100 55,200 CU 102,000 157,200 WHITE, JENNIFER & ERIC R09-0022-0000 4.000 61,000 196,900 257,900 WHITE, JENNIFER & ERIC R09-0031-0001 5.930 60,000 126,100 186,100 WIGSTEN-	·					_	
WESTON, HOWARD H. & SANDRA C. R16-0001-0000 6.200 314 CU,REC 0 314 WESTON, RICARD AND VICKI R10-0010-0045 0.000 0 10,700 10,700 WETHERILL, MARK C. & KATHLEEN U01-0029-0000 1.700 56,400 201,700 258,100 WEYERHAEUSER, FREDERICK J. R10-0007-0000 14.000 1,739 CU,REC 0 1,739 WEYERHAEUSER, FREDERICK J. R10-0008-0000 21.000 135,440 CU,REC,CE 432,400 567,840 WHEELER, TIMOTHY & MARIE-CLAIR U02-0013-0000 0.700 53,800 147,600 201,400 WHITALL, ANN & GUIMOND, JOHN R07-0046-0000 11.600 126,334 CU 211,990 338,234 WHITE, DAVID U02-0005-0000 1.100 55,200 CU 102,000 157,200 WHITE, JENNIFER & ERIC R09-0022-0000 4.000 61,000 196,900 257,900 WHITE, JURA ANDRAY R. & KAREN R. R10-0004-0000 5.350 4,316 CU 0 4,316 WHITE, JEFFRE					•	_	
WESTON, RICARD AND VICKI R10-0010-0045 0.000 0 10,700 10,700 WETHERILL, MARK C. & KATHLEEN U01-0029-0000 1.700 56,400 201,700 258,100 WEYERHAEUSER, FREDERICK J. R10-0007-0000 14.000 1,739 CU,REC 0 1,739 WEYERHAEUSER, FREDERICK J. R10-0008-0000 21.000 135,440 CU,REC,CE 432,400 567,840 WHEELER,TIMOTHY & MARIE-CLAIR U02-0013-0000 0.700 53,800 147,600 201,400 WHITALL, ANN & GUIMOND, JOHN R07-0046-0000 11.600 126,334 CU 211,900 338,234 WHITE, DAVID U02-0005-0000 1.100 55,200 CU 102,000 157,200 WHITE, SUSAN R10-0004-0000 35.350 4,316 CU 0 4,316 WHITE, SUSAN R10-0004-0000 35.350 4,316 CU 0 4,316 WHITE, SUSAN R10-0004-0000 35.350 4,316 CU 0 4,316 WHITE, SUSAN R10-0004-0000 <td></td> <td></td> <td></td> <td></td> <td></td> <td></td> <td></td>							
WETHERILL, MARK C. & KATHLEEN U01-0029-0000 1.700 56,400 201,700 258,100 WEYERHAEUSER, FREDERICK J. R10-0007-0000 14.000 1,739 CU,REC 0 1,739 WEYERHAEUSER, FREDERICK J. R10-0008-0000 21.000 135,440 CU,REC,CE 432,400 567,840 WHEELER, TIMOTHY & MARIE-CLAIR U02-0013-0000 0.700 53,800 147,600 201,400 WHITALL, ANN & GUIMOND, JOHN R07-0046-0000 11.600 126,334 CU 211,900 338,234 WHITE, DAVID U02-0005-0000 1.100 55,200 CU 102,000 157,200 WHITE, JENNIFER & ERIC R09-0022-0000 4.000 61,000 196,900 257,900 WHITE, SUSAN R10-0004-0000 35.350 4,316 CU 0 4,316 WHITE, SUSAN R10-0004-0000 5.930 60,000 126,100 186,100 WIGSTEN-JR, MURRAY R. & KAREN R U03-004A-0000 4.020 61,000 283,000 344,000 WILDER, JEFFREY S. & RUTH S.					CU,REC		
WEYERHAEUSER, FREDERICK J. R10-0007-0000 14.000 1,739 CU,REC 0 1,739 WEYERHAEUSER, FREDERICK J. R10-0008-0000 21.000 135,440 CU,REC,CE 432,400 567,840 WHEELER, TIMOTHY & MARIE-CLAIR U02-0013-0000 0.700 53,800 147,600 201,400 WHITALL, ANN & GUIMOND, JOHN R07-0046-0000 11.600 126,334 CU 211,900 338,234 WHITE, DAVID U02-0005-0000 1.100 55,200 CU 102,000 157,200 WHITE, JENNIFER & ERIC R09-0022-0000 4.000 61,000 196,900 257,900 WHITE, SUSAN R10-0004-0000 35.350 4,316 CU 0 4,316 WHITE, SUSAN R10-0004-0000 59.30 60,000 126,100 186,100 WIGSTEN-JR, MURRAY R.& KAREN R U03-0044-0000 4.020 61,000 283,000 344,000 WILDER, JEFREY S. & RUTH S. U04-0045-0000 0.800 54,200 351,600 405,800 WILLIARD, CHARLES R06-0003-0000<	· · · · · · · · · · · · · · · · · · ·			_			
WEYERHAEUSER, FREDERICK J. R10-0008-0000 21.000 135,440 CU,REC,CE 432,400 567,840 WHEELER, TIMOTHY & MARIE-CLAIR U02-0013-0000 0.700 53,800 147,600 201,400 WHITALL, ANN & GUIMOND, JOHN R07-0046-0000 11.600 126,334 CU 211,900 338,234 WHITE, DAVID U02-0005-0000 1.100 55,200 CU 102,000 157,200 WHITE, JENNIFER & ERIC R09-0022-0000 4.000 61,000 196,900 257,900 WHITE, SUSAN R10-0004-0000 35.350 4,316 CU 0 4,316 WHITE, JENUILDERS, LLC R03-0031-0001 5.930 60,000 126,100 186,100 WIGSTEN-JR, MURRAY R.& KAREN R U03-004A-0000 4.020 61,000 283,000 344,000 WILDER, JEFFREY S. & RUTH S. U04-0045-0000 0.800 54,200 351,600 405,800 WILLARD, CHARLES R06-0003-0000 24,400 54,307 CU,REC 5,000 59,307 WILLIAMS, GARY L. & LISA A. <					OULDEO		
WHEELER, TIMOTHY & MARIE-CLAIR U02-0013-0000 0.700 53,800 147,600 201,400 WHITALL, ANN & GUIMOND, JOHN R07-0046-0000 11.600 126,334 CU 211,900 338,234 WHITE, DAVID U02-0005-0000 1.100 55,200 CU 102,000 157,200 WHITE, JENNIFER & ERIC R09-0022-0000 4.000 61,000 196,900 257,900 WHITE, SUSAN R10-0004-0000 35.350 4,316 CU 0 4,316 WHITE, BUILDERS, LLC R03-0031-0001 5.930 60,000 126,100 186,100 WIGSTEN-JR, MURRAY R.& KAREN R U03-004A-0000 4.020 61,000 283,000 344,000 WILDER, JEFFREY S. & RUTH S. U04-0045-0000 0.800 54,200 351,600 405,800 WILLARD, CHARLES R06-0003-0000 24.400 54,307 CU,REC 5,000 59,307 WILLIAMS, GARY L. & LISA A. R03-038A-0000 8.370 64,100 182,800 246,900 WILLIAMS, SHERRY U04-0071-0000 0.200 </td <td>·</td> <td></td> <td></td> <td></td> <td>•</td> <td></td> <td></td>	·				•		
WHITALL, ANN & GUIMOND, JOHN R07-0046-0000 11.600 126,334 CU 211,900 338,234 WHITE, DAVID U02-0005-0000 1.100 55,200 CU 102,000 157,200 WHITE, JENNIFER & ERIC R09-0022-0000 4.000 61,000 196,900 257,900 WHITE, SUSAN R10-0004-0000 35.350 4,316 CU 0 4,316 WHITE, BUILDERS, LLC R03-0031-0001 5.930 60,000 126,100 186,100 WIGSTEN-JR, MURRAY R.& KAREN R U03-004A-0000 4.020 61,000 283,000 344,000 WILDER, JEFFREY S. & RUTH S. U04-0045-0000 0.800 54,200 351,600 405,800 WILLARD, CHARLES R06-0003-0000 24.400 54,307 CU,REC 5,000 59,307 WILLIAMS, DOROTHY R08-0034-0000 5.080 63,200 114,400 177,600 WILLIAMS, SHERRY U04-0071-0000 0.200 85,000 207,000 292,000 WILLIS, FAMILY TRUST R07-0005-0000 57,100 7,1					CU,REC,CE		
WHITE, DAVID U02-0005-0000 1.100 55,200 CU 102,000 157,200 WHITE, JENNIFER & ERIC R09-0022-0000 4.000 61,000 196,900 257,900 WHITE, SUSAN R10-0004-0000 35.350 4,316 CU 0 4,316 WHITE, DENUILDERS, LLC R03-0031-0001 5.930 60,000 126,100 186,100 WIGSTEN-JR, MURRAY R.& KAREN R U03-004A-0000 4.020 61,000 283,000 344,000 WILDER, JEFFREY S. & RUTH S. U04-0045-0000 0.800 54,200 351,600 405,800 WILDER, JEFFREY S. & RUTH S. U01-0004-0000 5.000 60,300 116,700 177,000 WILLARD, CHARLES R06-0003-0000 24.400 54,307 CU,REC 5,000 59,307 WILLIAMS, DOROTHY R08-0034-0000 5.080 63,200 114,400 177,600 WILLIAMS, GARY L. & LISA A. R03-038A-0000 8.370 64,100 182,800 246,900 WILLIS FAMILY TRUST R07-0005-0000 57,100 7,107	•				011		
WHITE, JENNIFER & ERIC R09-0022-0000 4.000 61,000 196,900 257,900 WHITE, SUSAN R10-0004-0000 35.350 4,316 CU 0 4,316 WHITE, SUSAN R10-0004-0000 35.350 4,316 CU 0 4,316 WHITE, SUSAN R03-0031-0001 5.930 60,000 126,100 186,100 WISTEN-JR, MURRAY R.& KAREN R U03-004A-0000 4.020 61,000 283,000 344,000 WILDER, JEFFREY S. & RUTH S. U04-0045-0000 0.800 54,200 351,600 405,800 WILDER-JR., OTIS H. JR U01-0004-0000 5.000 60,300 116,700 177,000 WILLARD, CHARLES R06-0003-0000 24.400 54,307 CU,REC 5,000 59,307 WILLIAMS, DOROTHY R08-0034-0000 5.080 63,200 114,400 177,600 WILLIAMS, GARY L. & LISA A. R03-038A-0000 8.370 64,100 182,800 246,900 WILLIAMS, SHERRY U04-0071-0000 0.200 85,000 207,000							
WHITE,SUSAN R10-0004-0000 35.350 4,316 CU 0 4,316 WHITEPINE BUILDERS, LLC R03-0031-0001 5.930 60,000 126,100 186,100 WIGSTEN-JR, MURRAY R.& KAREN R U03-004A-0000 4.020 61,000 283,000 344,000 WILDER, JEFFREY S. & RUTH S. U04-0045-0000 0.800 54,200 351,600 405,800 WILDER-JR., OTIS H. JR U01-0004-0000 5.000 60,300 116,700 177,000 WILLARD, CHARLES R06-0003-0000 24.400 54,307 CU,REC 5,000 59,307 WILLIAMS, DOROTHY R08-0034-0000 5.080 63,200 114,400 177,600 WILLIAMS, GARY L. & LISA A. R03-038A-0000 8.370 64,100 182,800 246,900 WILLIAMS, SHERRY U04-0071-0000 0.200 85,000 207,000 292,000 WILLIS FAMILY TRUST R07-0005-0000 57.100 7,107 CU 0 7,107 WILSON, RUTH C & JOHN F U13-0011-0000 3.400 784,300 <t< td=""><td></td><td></td><td></td><td></td><td>CO</td><td></td><td></td></t<>					CO		
WHITEPINE BUILDERS, LLC R03-0031-0001 5.930 60,000 126,100 186,100 WIGSTEN-JR, MURRAY R.& KAREN R U03-004A-0000 4.020 61,000 283,000 344,000 WILDER, JEFFREY S. & RUTH S. U04-0045-0000 0.800 54,200 351,600 405,800 WILDER-JR., OTIS H. JR U01-0004-0000 5.000 60,300 116,700 177,000 WILLARD, CHARLES R06-0003-0000 24.400 54,307 CU,REC 5,000 59,307 WILLIAMS, DOROTHY R08-0034-0000 5.080 63,200 114,400 177,600 WILLIAMS, GARY L. & LISA A. R03-038A-0000 8.370 64,100 182,800 246,900 WILLIAMS, SHERRY U04-0071-0000 0.200 85,000 207,000 292,000 WILLIS FAMILY TRUST R07-0005-0000 57.100 7,107 CU 0 7,107 WILSON, RUTH C & JOHN F U13-0011-0000 3.400 784,300 156,000 940,300 WOZNIAK, JAMIE R08-0045-0000 1.000 49,500 107,000					CLI		
WIGSTEN-JR, MURRAY R.& KAREN R U03-004A-0000 4.020 61,000 283,000 344,000 WILDER, JEFFREY S. & RUTH S. U04-0045-0000 0.800 54,200 351,600 405,800 WILDER-JR., OTIS H. JR U01-0004-0000 5.000 60,300 116,700 177,000 WILLARD, CHARLES R06-0003-0000 24.400 54,307 CU,REC 5,000 59,307 WILLIAMS, DOROTHY R08-0034-0000 5.080 63,200 114,400 177,600 WILLIAMS, GARY L. & LISA A. R03-038A-0000 8.370 64,100 182,800 246,900 WILLIAMS, SHERRY U04-0071-0000 0.200 85,000 207,000 292,000 WILLIS FAMILY TRUST R07-0005-0000 57.100 7,107 CU 0 7,107 WILSON, RUTH C & JOHN F U13-0011-0000 3.400 784,300 156,000 940,300 WOZNIAK, JAMIE R08-0045-0000 1.000 49,500 107,000 156,500 WRECK, THOMAS L. & PAULINE A. R09-0032-0000 3.900 60,800 1					CU	_	
WILDER, JEFFREY S. & RUTH S. U04-0045-0000 0.800 54,200 351,600 405,800 WILDER-JR., OTIS H. JR U01-0004-0000 5.000 60,300 116,700 177,000 WILLARD, CHARLES R06-0003-0000 24.400 54,307 CU,REC 5,000 59,307 WILLIAMS, DOROTHY R08-0034-0000 5.080 63,200 114,400 177,600 WILLIAMS, GARY L. & LISA A. R03-038A-0000 8.370 64,100 182,800 246,900 WILLIAMS, SHERRY U04-0071-0000 0.200 85,000 207,000 292,000 WILLIS, JERRY D. & JANET D. U01-0020-0000 57.100 7,107 CU 0 7,107 WILSON, RUTH C & JOHN F U13-0011-0000 3.400 784,300 156,000 940,300 WOOD,BARBARA & CLARK,F.M. U14-0010-0000 2.200 791,800 47,600 839,400 WOZNIAK, JAMIE R08-0045-0000 1.000 49,500 107,000 156,500 WRECK, THOMAS L. & PAULINE A. R09-0032-0000 3.900 60,800 <t< td=""><td></td><td></td><td></td><td></td><td></td><td></td><td></td></t<>							
WILDER-JR., OTIS H. JR U01-0004-0000 5.000 60,300 116,700 177,000 WILLARD, CHARLES R06-0003-0000 24.400 54,307 CU,REC 5,000 59,307 WILLIAMS, DOROTHY R08-0034-0000 5.080 63,200 114,400 177,600 WILLIAMS, GARY L. & LISA A. R03-038A-0000 8.370 64,100 182,800 246,900 WILLIAMS, SHERRY U04-0071-0000 0.200 85,000 207,000 292,000 WILLIS FAMILY TRUST R07-0005-0000 57.100 7,107 CU 0 7,107 WILSON, RUTH C & JOHN F U13-0011-0000 3.400 784,300 156,000 940,300 WOOD, BARBARA & CLARK, F.M. U14-0010-0000 2.200 791,800 47,600 839,400 WOZNIAK, JAMIE R08-0045-0000 1.000 49,500 107,000 156,500 WRECK, THOMAS L. & PAULINE A. R09-0032-0000 3.900 60,800 128,800 189,600	· ·						
WILLARD, CHARLES R06-0003-0000 24.400 54,307 CU,REC 5,000 59,307 WILLIAMS, DOROTHY R08-0034-0000 5.080 63,200 114,400 177,600 WILLIAMS, GARY L. & LISA A. R03-038A-0000 8.370 64,100 182,800 246,900 WILLIAMS, SHERRY U04-0071-0000 0.200 85,000 207,000 292,000 WILLIS FAMILY TRUST R07-0005-0000 57.100 7,107 CU 0 7,107 WILSON, RUTH C & JANET D. U01-0020-0000 1.500 55,500 98,500 154,000 WOOD, BARBARA & CLARK, F.M. U14-0010-0000 2.200 791,800 47,600 839,400 WOZNIAK, JAMIE R08-0045-0000 1.000 49,500 107,000 156,500 WRECK, THOMAS L. & PAULINE A. R09-0032-0000 3.900 60,800 128,800 189,600							·
WILLIAMS, DOROTHY R08-0034-0000 5.080 63,200 114,400 177,600 WILLIAMS, GARY L. & LISA A. R03-038A-0000 8.370 64,100 182,800 246,900 WILLIAMS, SHERRY U04-0071-0000 0.200 85,000 207,000 292,000 WILLIS FAMILY TRUST R07-0005-0000 57.100 7,107 CU 0 7,107 WILLIS, JERRY D. & JANET D. U01-0020-0000 1.500 55,500 98,500 154,000 WILSON, RUTH C & JOHN F U13-0011-0000 3.400 784,300 156,000 940,300 WOOD,BARBARA & CLARK,F.M. U14-0010-0000 2.200 791,800 47,600 839,400 WOZNIAK, JAMIE R08-0045-0000 1.000 49,500 107,000 156,500 WRECK, THOMAS L. & PAULINE A. R09-0032-0000 3.900 60,800 128,800 189,600					OUREO		
WILLIAMS, GARY L. & LISA A. R03-038A-0000 8.370 64,100 182,800 246,900 WILLIAMS, SHERRY U04-0071-0000 0.200 85,000 207,000 292,000 WILLIS FAMILY TRUST R07-0005-0000 57.100 7,107 CU 0 7,107 WILLIS, JERRY D. & JANET D. U01-0020-0000 1.500 55,500 98,500 154,000 WILSON, RUTH C & JOHN F U13-0011-0000 3.400 784,300 156,000 940,300 WOOD,BARBARA & CLARK,F.M. U14-0010-0000 2.200 791,800 47,600 839,400 WOZNIAK, JAMIE R08-0045-0000 1.000 49,500 107,000 156,500 WRECK, THOMAS L. & PAULINE A. R09-0032-0000 3.900 60,800 128,800 189,600					CU,REC		
WILLIAMS, SHERRY U04-0071-0000 0.200 85,000 207,000 292,000 WILLIS FAMILY TRUST R07-0005-0000 57.100 7,107 CU 0 7,107 WILLIS, JERRY D. & JANET D. U01-0020-0000 1.500 55,500 98,500 154,000 WILSON, RUTH C & JOHN F U13-0011-0000 3.400 784,300 156,000 940,300 WOOD,BARBARA & CLARK,F.M. U14-0010-0000 2.200 791,800 47,600 839,400 WOZNIAK, JAMIE R08-0045-0000 1.000 49,500 107,000 156,500 WRECK, THOMAS L. & PAULINE A. R09-0032-0000 3.900 60,800 128,800 189,600							
WILLIS FAMILY TRUST R07-0005-0000 57.100 7,107 CU 0 7,107 WILLIS, JERRY D. & JANET D. U01-0020-0000 1.500 55,500 98,500 154,000 WILSON, RUTH C & JOHN F U13-0011-0000 3.400 784,300 156,000 940,300 WOOD,BARBARA & CLARK,F.M. U14-0010-0000 2.200 791,800 47,600 839,400 WOZNIAK, JAMIE R08-0045-0000 1.000 49,500 107,000 156,500 WRECK, THOMAS L. & PAULINE A. R09-0032-0000 3.900 60,800 128,800 189,600							
WILLIS, JERRY D. & JANET D. U01-0020-0000 1.500 55,500 98,500 154,000 WILSON, RUTH C & JOHN F U13-0011-0000 3.400 784,300 156,000 940,300 WOOD, BARBARA & CLARK, F.M. U14-0010-0000 2.200 791,800 47,600 839,400 WOZNIAK, JAMIE R08-0045-0000 1.000 49,500 107,000 156,500 WRECK, THOMAS L. & PAULINE A. R09-0032-0000 3.900 60,800 128,800 189,600					011		
WILSON, RUTH C & JOHN F U13-0011-0000 3.400 784,300 156,000 940,300 WOOD,BARBARA & CLARK,F.M. U14-0010-0000 2.200 791,800 47,600 839,400 WOZNIAK, JAMIE R08-0045-0000 1.000 49,500 107,000 156,500 WRECK, THOMAS L. & PAULINE A. R09-0032-0000 3.900 60,800 128,800 189,600					CU		
WOOD,BARBARA & CLARK,F.M. U14-0010-0000 2.200 791,800 47,600 839,400 WOZNIAK, JAMIE R08-0045-0000 1.000 49,500 107,000 156,500 WRECK, THOMAS L. & PAULINE A. R09-0032-0000 3.900 60,800 128,800 189,600	· · · · · · · · · · · · · · · · · · ·						
WOZNIAK, JAMIE R08-0045-0000 1.000 49,500 107,000 156,500 WRECK, THOMAS L. & PAULINE A. R09-0032-0000 3.900 60,800 128,800 189,600							
WRECK, THOMAS L. & PAULINE A. R09-0032-0000 3.900 60,800 128,800 189,600	· · · · · · · · · · · · · · · · · · ·						
TATES, MARTINA RIZ-0005-0000 1.400 19,300 6,500 25,800							
	TATES, WARTER	R 12-0005-0000	1.400	19,300		6,500	25,800

			Land		Building	Total
Property Owner	Map & Lot	Acres	Value		Value	Assessment
YOUNG, JANET A.	U02-0018-0000	2.500	58,000		176,900	234,900
ZAKON-ANDERSON, STEVE & ELIZAB	U09-0007-0000	0.700	107,600		303,500	411,100
ZIMMERMANN, CHARLES & ELLENA N	R13-0014-0000	37.500	62,570	CU,REC	126,700	189,270
ZIMMERMANN, CHARLES & ELLENA N	R14-0010-0000	33.000	60,581	CU,REC	9,800	70,381

MEETINGS

HISTORIC DISTRICT COMMISSION 4TH TUESDAY AT 7:00 P.M. - TOWN OFFICE

HANCOCK LIBRARY TRUSTEES 4TH TUESDAY OF THE MONTH AT 5:00 P.M. IN THE DANIELS ROOI

TRUSTEES OF TRUST FUNDS AS NEEDED, TOWN OFFICE. MEETING NOTICE POSTED

ADVISORY COMMITTEE AS NEEDED. NOTICE OF MEETING WILL BE POSTED

ARCHIVES COMMITTEE 2ND WED. OF THE MONTH AT 7:00 P.M. IN THE ARCHIVES ROOM

WATER COMMISSION 4TH WED. OF THE MONTH AT 4:30 P.M. AT THE DPW'S OFFICE

SCHOOL BOARD 1ST & 3RD TUESDAY, BOARD ROOM AT CONVAL.

MAY CHANGE MEETING TIMES DURING THE SUMMER

ENERGY COMMITTEE 2ND WEDNESDAY AT 7:00 P.M. AT TOWN OFFICE

		TAX RATES - PER \$1,000 OF ASSESSMENT						
	2011	2012	2013	2014	2015			
TOWN	5.26	5.30	5.25	5.48	5.24			
SCHOOL	11.38	11.90	13.37	13.17	13.17			
COUNTY	1.16	1.13	1.22	1.25	1.29			
STATE	2.45	2.47	2.43	2.50	2.49			
TOTAL TAX RATE	20.25	20.80	22.27	22.40	22.19			

POPULATION PER 2010

CENSUS - 1,654

HANCOCK WEB PAGE www.hancocknh.org

TOWN OFFICE 2016 HOLIDAYS

MONDAY, MAY 30TH MEMORIAL DAY

MONDAY, JULY 4TH INDEPENDENCE DAY

MONDAY, SEPTEMBER 5TH LABOR DAY

FRIDAY, NOVEMBER 11TH VETERANS DAY

NOVEMBER 24TH AND 25TH THANKSGIVING

FRIDAY, DECEMBER 23RD CHRISTMAS



