

# OPTIONS FOR RE-ESTABLISHING RIVER CONTINUITY, WITH AN EMPHASIS ON THE SPECIAL SOLUTION "FISH LIFT": EXAMPLES FROM AUSTRIA.

# OPÇÕES PARA RESTABELECIMENTO DA CONTINUIDADE FLUVIAL, COM ÊNFASE NA SOLUÇÃO PARTICULAR "ELEVATÓRIAS DE PEIXES": EXEMPLOS DA ÁUSTRIA.

#### Martin Schletterer

TIWAG-Tiroler Wasserkraft AG, Hydropower Planning Department, Eduard-Wallnöfer-Platz 2, 6020 Innsbruck, Austria. (martin.schletterer@tiwag.at)

#### Robert Reindl

TIWAG-Tiroler Wasserkraft AG, Hydropower Planning Department, Eduard-Wallnöfer-Platz 2, 6020 Innsbruck, Austria. (<u>robert.reindl@tiwag.at</u>)

#### Stefan Thonhauser

TIWAG-Tiroler Wasserkraft AG, Hydropower Planning Department, Eduard-Wallnöfer-Platz 2, 6020 Innsbruck, Austria. (<u>stefan.thonhauser@tiwag.at</u>)

### Abstract

The European Water Framework Directive (WFD) became a major tool in European water policy. All the member states had to develop River Basin Management Plans (RBMPs). Austria's first National Water Resource Management Plan was published in 2009 and describes measures to be set. Depending on the catchment size, ecological targets were defined on water body level, to be reached by 2015, 2021 or 2027. A priority goal is the re-establishment of river continuity. Therefore the Austrian Federal Ministry of Agriculture, Forestry, Environment and Water Management published a "Guideline for the construction of fish passes" in 2012. This paper provides an overview on measures to reestablish river continuity that were recently planned or already established at the Inn catchment, a major tributary to the upper Danube River. Planning principles, details from the construction phase and monitoring concepts as well as first results are presented. Founded in 1924, TIWAG started its business with the construction of the hydropower plant (HPP) Achensee, at the time one of Europe's largest storage facilities. Since then TIWAG has been designing, constructing and operating hydro power plants in Tyrol. In the first river basin management cycle at three hydropower plants, located in the "priority river network" (HPP Langkampfen, HPP Kirchbichl and HPP Imst - the latter with the weir Runserau and the water intake at Wenns), measures had to be developed to overcome discontinuity. During planning phase it was tried to apply "standard solutions" according to the Austrian guideline. This was possible for three sites, where slot fish passes in combination with natural bypass channels were planned. To enable upstream migration at the weir Runserau, different alternatives were evaluated, but it was not possible to use a "standard solution". A review about existing fish lifts was the basis for a promising solution. The chosen design combines a conventional fish migration facility (vertical slot) with a fish lift. Linked together those facilities are offering new, additional possibilities. The characteristics of this new concept and its advantages are presented.

### Key words: fish pass, vertical slot, fish lift

### R<mark>esu</mark>mo

A Diretiva Europeia Quadro da Água (DQA) tornou-se uma ferramenta central na política europeia da água. Todos os Estados membros tiveram que desenvolver Planos de Gestão de Bacias Hidrográficas (PGBH). O primeiro Plano de Gestão de Águas da Áustria foi publicado em 2009 e descreve as medidas a serem tomadas. Dependendo do tamanho das bacias, metas ecológicas foram definidas ao nível dos corpos de água, a serem atingidas até 2015, 2021 ou 2027. Um objetivo prioritário é o restabelecimento da continuidade fluvial. Por isso, o Ministério Federal da Agricultura, Florestas, Ambiente e Gestão da Água publicou um "Guia para a construção de passagens para peixes" em 2012. Este artigo fornece uma visão geral sobre as medidas para restabelecer a continuidade fluvial que foram recentemente planejadas ou já estabelecidas na bacia do rio Inn, um



importante afluente do alto rio Danúbio. Princípios de planejamento, detalhes da fase de construção e conceitos para o monitoramento, bem como os primeiros resultados são apresentados. Fundada em 1924, TIWAG iniciou suas atividades com a construção da usina hidrelétrica (UHE) Achensee, na época uma das maiores instalações de armazenamento da Europa. Desde então TIWAG tem realizado a concepção, construção e operação de usinas hidrelétricas na região do Tirol. No primeiro ciclo de gestão das bacias hidrográficas definidas por três usinas hidrelétricas, localizadas na "rede fluvial prioritária" (UHE Langkampfen, UHE Kirchbichl e UHE Imst - esta última com a represa Runserau e a tomada de água em Wenns), medidas tiveram que ser desenvolvidas para superar a descontinuidade. Durante a fase de planejamento foi tentado aplicar "soluções padrão" de acordo com a diretriz austríaca. Isso foi possível em três locais, onde foram planejadas ranhuras verticais para a passagem de peixes em combinação com canais de desvio naturais. Para permitir a migração para montante na represa Runserau, foram avaliadas várias alternativas, mas não foi possível a utilização de uma "solução padrão". Uma revisão sobre elevadores de peixe existentes foi a base para uma solução promissora. O projeto escolhido combina um dispositivo convencional para migração de peixes (ranhura vertical) com um elevador de peixes. Ligadas entre si, estas instalações estão oferecendo possibilidades adicionais. As características deste novo conceito e as suas vantagens são apresentadas.

# Palavras chave: passagem de peixes, ranhura vertical, elevador de peixes

# INTRODUCTION

The introduction was adopted from a recent publication, which was prepared in occasion of a meeting of the "VÖU – Verein für Ökologie und Umweltforschung" in German (SCHLETTERER *et al*, 2016).

Many fish species migrate in different phases of their life cycle, which are related to different reasons, i.e. (1) spawning migration, (2) dissemination and return migration of juveniles, (3) exploration of feeding-habitats, (4) migration towards protecting-habitats (e.g. winter/summer habitats) and (5) compensation related to drift events JUNGWIRTH *et al.* (2003). Trigger for those migrations are various factors such as currents, physico-chemical parameters (temperature, oxygen content), food availability, seasonal aspects or flood events.

The following migration types can be distinguished: ozeanodromous fish (migration patterns within the sea / saltwater), potamodromous fish (migration patterns in the fresh water) and diadromous fish (migration patterns between sea and fresh water). Within the diadromous fish it possible to differentiate sub-types:

- **anadromous**: reproduction in freshwater e.g. Atlantic salmon (*Salmo salar*)
- **catadromous**: reproduction in the ocean e.g. European Eel (*Anguilla anguilla*)

 amphidromous: alternating between sea and fresh water (brackish water) – e. g. European Flounder (*Platichthys flesus*)

These fish migrations can be exemplified with "migration-rings" (PAVLOV, 1989). In this context, the "home range" concept has to be considered, which is used for the classification of fish populations, i.e. the "home range" is defined as area in which a fish spends most of time (SCHWEVERS, 1998). Originally, the reproductive period (which triggers spawning migrations) was not considered in this concept (GERKING, 1953). Including spawning areas the "home range" becomes very large, therefore, a "core-living area" (core home range) for describing the operation radius outside the spawning season has been proposed (SAMUEL *et al.*, 1985).

In relation to the migration behaviour, long distance (diadromous fish species such as Atlantic salmon, European eel), middledistance (potamodromous middle distance spp., as barbel, salmon, nase, lake trout) and short-distance (potamodromous short distance spp., for example, trout, roach) can be distinguished. The following examples from Austria related to re-establishment of river continuum are all dealing with potamodromous short- and medium-distance migrants. The European water policy was fundamentally reformed by the EU Water Framework



Directive (EU-WFD, 2000/60/EC). The EU-WFD was implemented in Austria in 2003 by the amendment to the Water Act 1959 (BGBI. Nr. 215/1959 i.d.g.F.) in national law. According to the WFD inland waters have to remain at least in / or have to reach good ecological status respectively potential. The approach of "stepwise achievement of objectives" (2015/2021/2027 - goals) was developed, because it would have not been possible to reach all goals by 2015, due to technical and financial reasons.

Within a hydromorphological survey, obstacles for fish passage were assessed in Austria recently: In the river network > 100 km<sup>2</sup> catchment area 3,148 (= 1 transverse structure per 3.6 km river) and in the river network > 10km<sup>2</sup> catchment area even more than 27,000 obstacles are reported (ZITEK et al. 2007). Only about 10% of these not-fish-passable transverse structures can be attributed to hydropower. However, WFD objectives (achieving or maintaining good ecological status or good ecological potential) are affected by all interruptions of the continuum, because the fish passability is essential for obtaining stable fish populations (BMLFUW 2012). Therefore, the restoration of the continuity of the waters for the local fish fauna in the natural fish habitats and habitat connectivity is one of the key measures in the National Water Management Plan 2009 (BMLFUW, 2009).

### Measures to re-establish connectivity

To implement the "2015 goals" the Governor of Tyrol ordained a program of measures for the rehabilitation of rivers on 01/12/2011. The restoration of passability at migration barriers in priority stretches was defined as "2015 goal", thus stipulating measures at three HPPs of TIWAG: the power plant Langkampfen, the power plant Kirchbichl and the power plant Imst (with the weir Runserau and the water intake Wenns).

HPP Langkampfen and HPP Kirchbichl are assigned to the fish region epipotamal, the weir Runserau is located in a metarhithral section (which is located in between hyporhithral sections upstream and downstream), while the water intake at Wenns is a typical metarhithral. In Table 1 we provide a characterisation of the fishways that extend over 3 biocoenotic regions (metarhithral, hyporhithral, epipotamal).

# Fish pass Hirnbach (HPP Langkampfen)

The HPP Langkampfen is in operation since November 1998. In the permit, the establishment of one fish pass was prescribed by the authorities. Even two fish passes were installed (bypass channels north and south). However, during the assessments related to the National Water Management Plan 2009 -NGP 2009 (BMLFUW, 2009) it became evident that the existing fish passes had shortcomings, i.e. due to technical (flow velocities and water depths) and natural (beaver dams were blocking the channels) reasons. Thus adaption was needed. During the planning it was decided to keep the existing fish pass orographic left (bypass channel north) in its existing form with biotope as well as the beaver dams. Adaptions were carried out in the bypass channel south (orographic right), i.e. it was adjusted based on fish ecological needs. It was possible to use the existing channel of Hirnbach partially, which became connected to the main river with two vertical slots (entrance and exit). The fish pass is basically divided into the following system components:

- "entry" vertical slot (below the weir)
- natural bypass channel Hirnbach
- "exit" vertical slot (above the weir)

The construction work for the fish pass Hirnbach was carried out during the low flow period in winter, i.e. between November 2014 and April 2015. This new "fish pass Hirnbach" (Plate 01) on the orographic right side replaced the two existing systems and ensures the passability at the HPP Langkampfen.

# Fish pass Kirchbichl (HPP Kirchbichl)

TIWAG-Tiroler Wasserkraft AG operates the power plant Kirchbichl at Inn since its establishment in the 40-ies of the last century. With the implementation of WFD measures for fish migration and residual flow are needed. Thus a fish pass, similar to the one at HPP Langkampfen, i.e. a vertical slot in combination with a natural bypass channel is planned. The



extension of the power station Kirchbichl bears the legal requirements - in terms of the restoration of fish passability - and also includes the establishment of a new, additional power house; thus it is underlying the regime of Ecological Impact Assessment (HEEL *et al.* 2013) and the process of approval is ongoing.

	HPP Imst (Wenns)	HPP Imst (Runserau)	HPP Langkampfen
Fish region	metarhithral	metarhithral (with hyporhithral sections up- and downstream)	epipotamal
Fish species	Brown trout, grayling (50 cm)	Brown trout, grayling (50 cm)	Danube salmon (100 cm)
Vertical slot			
Slope [%]	6.4	6.3 / 4.2*	2.7
pool dimensions: length x width [m]	2.6 x 1.7 (5.2 x 1.7)	2.7 x 1.7 (-)	3.1 x 2.1 (6.2 x 2.1)
(resting pool)	(5.2 x 1.7)	(-)	(0.2 X 2.1)
slot width [m]	0.2	0.2 / 0.37*	0.35
min. depth [m]	0.7	1.1 / 1.1*	1.1
water level drop [m]	0.18	0.18 / 0.12*	0.10
discharge [L/s]	250-450	400 / 600 *	550-650
pool volume [m³]	3.3	3.3	7.0
energy dissipation [W/m³]	<130	<130	<100
Natural bypass channel			
Slope [%]	0.3	-	0.05
width [m]	1.75	-	3.00
depth [m]	25-80	-	40-110

_		
	Table 01: Characteristics of the presented fishways, that were build according to (BMLFUW 20'	12)
		·-/

\* upper / lower entrance (the dimensions of the vertical slot towards the lower entrance were adopted in order to bring a higher discharge to the lower entrance).

# Fish pass Wenns (HPP Imst)

Another measure was set at the Pitze River, a right hand tributary of the Inn. At the

weir Wenns an approximately 140 m long fish pass consists also of a "vertical slot" in combination of a natural bypass, which enables fish – in this river section mainly brown



trout – to bypass the weir (**Plate 02**). In addition, the minimum flow was adapted to 600 L/s. Construction work was carried out between October 2013 and April 2014.

# Fish lift Runserau (HPP Imst)

TIWAG-Tiroler Wasserkraft AG was also obliged to enable fish upstream migration on the Tyrolean River Inn at Runserau weir of the HPP Imst. The plant is existing since 1954 and the Runserau weir provides the diversion of river Inn. The reservoir level of the headwater as well as flow patterns in the tailwater are characterized by high fluctuations and also space (next to existing structures) is strictly limited, therefore common fish pass types were not applicable.

Thus the design phase was initiated by a thorough literature review on the "special solution fish lift". A summary of this review about fish lifts on a global scale was published recently (SCHLETTERER et al., 2015a) and herein we provide a detailed table with fish lift facilities (n = 55) including references (Tab. 02). Mechanical fish lifts (i.e. transport of the fish cage outside of the water) can be categorized into three types: (1) a vertical lift to overcome height (most common type, Plates 03 and 05), (2) an inclined lift (e.g. Wyaralong Dam, Teviot Brook, Plate 04) and (3) a cable car (Frieira dam, Miño river, Plate 04). In general the principle of a fish lift (fish elevator) is considered similar to that of a passenger lift, i.e. "...fish are attracted by a current to swim into a kind of tank", which is periodically "... raised up, with the fish in it. In the upper position, the tank is tilted and the water, together with the fish, is drained via a chute or pipe into the headwater. Then, the tank is lowered in the initial position and the cycle starts again." (FAO, 2015).

One of the first fish lifts, i.e. a 800 foot long cableway fish lift to transport collected fish in small steel tanks to the top of the dam, was operated at the Lower Baker Dam in Washington State since 1927 (BECKWITH et al., 2013). In the 1930ties some fish lifts have been developed in the US and Canada to overcome high dams, since that a couple of fish lifts evolved worldwide, i.e. in Argentina / Paraguay (1), Austria (1), Australia (3), Brazil (3), Canada (3), France (12), Spain (1), Germany (2), Portugal (2), Switzerland (5), Russia (2) and the United States (20) (Table 02; some are not in operation any more, due to dam removal - e.g. at Granjean). In Europe the first facilities were installed in Russia as well as in France, where a lot a research was carried out. In general two operation schemes are applied: (1) a lift with an integrated trapping tank is used for Salmonids (e.g. Atlantic Salmon, trout) or (2) a lift with a mechanical crowder (i.e. the fish are attracted to a holding pool and with the help of a crowder [moving screen] directed into the fyke) is used in potamal watercourses, where thousands of fish are likely to use the facility (TRAVADE and LARINIER, 2002a). Some fish lifts are also used in the context of "trap and truck fish passage systems" (e.g. POMPEU and MARTINEZ, 2007) or related to monitoring activities (e.g. MEIßL, 2015). At sites with limited space, water level fluctuations and big heights, special solutions like lifts or locks evolved (TRAVADE and LARINIER, 1992, 2002; ARCADIS, 2015) and if the position of the entrance (findability) is correct, those technical solutions could be the optimal layout to overcome those obstacles.

Cour	ntry	Location (river)	References
Argei	ntina/Paraguay (1)	Yacyretá-Dam (Paraná River)	OLDANI AND BAIGÚN (2002), RONCATI <i>et al.</i> (2002), MAKRAKIS <i>et al</i> (2007), OLDANI <i>et al.</i> (2007),
Austr	ria (1)	Runserau (Inn)	SCHLETTERER <i>et al</i> (2015), OBERWALDER AND SCHLETTERER (2016)
Austr	ralia (3)	Paradise Dam (Burnett River)	WINDERS (2009), LINTERMANS (2013)
		Tallowa Dam (Shoalhaven River)	NSW DPI (w.y.)
		Wyaralong Dam (Teviot Brook)	MAHER <i>et al.</i> (2010)

Table 02: Compilation of mechanical fish lift facilities on a global scale



Continuation		
Country	Location (river)	References
Brazil (3)	Engineer Sérgio Motta Dam (Paraná River)	MAKRAKIS <i>et al</i> (2007)
	Funil-Dam (Rio Grande)	SUZUKI <i>et al</i> . (2011)
	Santa Clara Power Plant (Mucuri River)	POMPEU AND MARTÍNEZ (2006, 2007)
Canada (3)	Beechwood (St-John River)	WHITFORD (2006)
	Mactaquac Dam (St-John River)	BEAMISH and POTTER (1975), JESSOP (1990), JESSOP and HARVIE (2003), JONES <i>et al.</i> (2006), WHITFORD (2006)
	Malbaie River	BEAULIEU (1993)
France (12)	Poutès (Allier)	GRÉGOIRE and TRAVADE (1987), TRAVADE and LARINIER (1992, 2002), LARINIER and TRAVADE (2006), DE MOMBYNES-LEMENAGER (2007), PHILIPPART (2009)
	Golfech (Garonne)	GRÉGOIRE and TRAVADE (1987), TRAVADE <i>et al.</i> (1992), TRAVADE and LARINIER (1992), BALLERIVA and BELAUD (1998), CHANSEAU <i>et al.</i> (2000), TRAVADE and LARINIER (2002a), DELMOULY <i>et al.</i> (2007), CROZE <i>et al.</i> (2008), MIGADO (2014, 2015)
	Carbonne (Garonne)	MIGADO (2010, 2013)
	Tuilières (Dordogne)	TRAVADE and LARINIER (1992), FAO/DVWK (2002), LARINIER and TRAVADE (2006), EPIDOR (2006), DE MOMBYNES-LEMÉNAGER (2007), MIGADO (2014, 2015)
	Bergerac = Salvette (Dordogne)	DE MOMBYNES-LEMÉNAGER (2007), EPIDOR (2009)
	Castet (Gave d`Ossau)	TRAVADE and LARINIER (1992), MIGADO (2011)
	Saint Cricq (Gave d`Ossau)	MIGADO (2011)
	Baigts (Gave de Pau)	CHANSEAU and LARINIER (2001), LARINIER and TRAVADE (2006)
	Montrigon (Isère)	LOHEAC and VALLET (2007), PALUMBO (2011)
	Granjean (Loire)	PEYARD (2016)
	Grosbois (le Doubs)	HYDROSTADIUM (2013)
	Prècy-Saint-Martin (L`Aube)	MONNIER et al. (2013)
Spain (1)	Frieira dam (Miño river)	BUSTIO GUTIERREZ (2002)
Germany (2)	Augst-Wyhlen (Rhine)	LUBW (2007), GUTHRUF (2008)
	Geesthacht (Elbe)	MEIßL (2015)
Portugal (2)	Touvedo-Dam (Lima River)	SANTOS et al. (2002, 2016)
	Pedrogão-Dam (Guadiana River)	CATITA <i>et al (</i> 2014)
Switzerland (5)	Grellingen (Birs)	HINTERMANN (2000)



Country	Location (river)	References
Switzerland (5)	Magere Au (Saane)	FELLAY and ROSSIER (2007)
	Fuhren (Gadmerwasser)	MUELLER ET AL. (2013); MEYER ET AL. (2016)
	Moulinets (L'Orbe)	SUISSEENERGIE (2014)
	Eglisau-Glattfelden (Rhine)	IKSR (2009), MERKT (2016)
Russia (2)	Krasnodar (Kuban)	PAVLOV (1989), PAVLOV and SKOROBOGATOV (2014)
	Saratov (Volga)	PAVLOV (1989), PAVLOV and SKOROBOGATOV (2014)
USA (20)	Holyoke Dam [Robert E. Barrett Fishway] (Connecticut River)	BARRY and KYNARD (1986), KILLAM and PARSONS (1986), ASMFC (2008), DAVIS and SCHULTZ (2009)
	Emporia Dam (Meherrin River)	AFS (1990), QUINN (1994), ASMFC (2008)
	Essex Dam, Lawrence (Merrimack River)	MILLER (1993), BROWN <i>et al.</i> (2006), DAVIS AND SCHULTZ (2009), TCAFMMRB (2010), KEER (2011), LAWRENCE HYDROELECTRIC ASSOCIATES (2013)
	Pawtucket Dam, Lowell (Merrimack River)	MILLER (1993), KEER (2011)
	Conowingo Dam (Susquehanna River)	QUINN (1994), CADA (1998), DYBAS (1998), FERC (2004) LARINIER and MARMULLA (2004), ASMFC (2008), TRYNINEWSKI (2012)
	Cataract Dam (Saco River)	FERC (1996), FERC (2004), MDMR (2014)
	Skelton Dam (Saco River)	FERC (1996), FERC (2004), MDMR (2014)
	Holtwood Dam (Susquehanna River)	FERC (2004), ASMFC (2008), TRYNINEWSKI (2012)
	York Haven Dam [Safe Harbor fish lift] (Susquehanna River)	FERC (2004), TRYNINEWSKI (2012), SAFE HARBOR WATER POWER CORPORATION (2015)
	Greenville Dam	FERC (2004)
	Pejepscot Dam (Androscoggin River)	BROWN <i>et al.</i> (2006), FERC (2012a)
	Worumbo Project (Androscoggin River)	BROWN <i>et al.</i> (2006), FERC (2012b)
	Tunnel Dam (Niangua River)	ASMFC (2008)
	Benton Falls Dam (Sebasticook River)	ASMFC (2008), FRIEDMAN (2009)
	Burnham dam (Sebasticook River)	ASMFC (2008)
	Lockwood Project (Kennebec River)	ASMFC (2008), NextEra Energy (2010), MDMR (2014), FERC (2016)
	Winooski One hydroelectric facility [Winooski Fish Lift] (Winooski River)	GOLDFARB and AYER (2009), BROOKS et al. (2011)



Continuation		
Country	Location (river)	References
USA (20)	St. Stephen Dam [St. Stephen Fish Lift] (Santee River)	AREGA and BADR (2010), SOUTH CAROLINA DEPARTMENT OF NATURAL RESOURCES (2015)
	Milford Dam (Penobscot River)	OPPERMAN <i>et al.</i> (2011), MDMR (2014)
	Brasfield Dam (Appomattox River)	SEAGRAVE (2012)

On the basis of the literature review it was decided to start the planning process for the first fish lift in Austria. For installation of a fish pass at the existing HPP Imst that imposed certain boundary conditions, a fish lift was found to be the only feasible design. The fish lift Runserau (**Plate 5**) consists of different fish migration facilities that are linked together, with each of them focussing on separate tasks.

The first element, the "entrance structure" is primarily used for "findability of the fishway in the tailwater". In contrast to conventional pool-type fishpasses, the overcoming of height is not decisive. In this case, short vertical slot type fishpasses are aligned in order to connect two optimal situated fishway entrances in the tailwater (KOPECKI *et al.*, 2014) with the entrance of the fish lift. Emphasis is put on the attraction flow, as it is possible to apply different attraction flow rates towards the two entrances, which enables for a wide range of flow conditions.

The second element, the "fish lift", serves to "overcome the difference in height". The lift's topmost position can be reached regardless of fluctuating levels of the headwater with the main advantage that the total lifting height can be increased easily. Intermittent operation of the lift (every hour during the spawning period of brown trout and grayling and every 4 hours during the rest of the year) is not affecting the findability, as the entry structure is supplied continuously by residual flow. The fyke (lifting tank) has a length of 2.0 m and a width of 1.4 m; during the lifting phase the remaining water depth in the fyke is about 20 cm and the volume 480 I, thus it is meeting the recommendations of TRAVADE and LARINIER (2002a). The operating cycle of a lift with integrated trapping tank includes (1) Fish trapping phase (Plate 6a), (2) Tank raising and

emptying phase (**Plate 6b-c**) and (3) Tank lowering phase (**Plate 6d-e**), as described in detail by TRAVADE and LARINIER (2002a).

A fish lift has the advantage that it can be built higher than the obstacle, which provides flexibility in terms of discharging fish upstream, i.e. in combination with a bypass, normally used for downstream passage. Thus the third element, in order to "overcome differences by location", is a "fish-pipe" used as a fish-flume that is inclined (1 %) against the river slope, to flush the fish in upstream direction back into the reservoir. The pipe is ending at a preferable site shortly above maximum head water level with free fall into the reservoir (SCHLETTERER et al., 2015a). Although the inclination has to be accurate in order to provide sufficient flow velocity and depth, the dimensions of the pipe and its invert altitude offer flexibility in alignment and installation nearby the existing reservoir regardless ongoing operation. Therefore the fish lift Runserau could be recognized as a standard solution, i.e. a "conventional vertical slot (good findability), with continuous fyke-monitoring (fish cage / trap) in the uppermost pool and automatic discharging of the fish upstream, 600 m upstream the weir - at a suitable location".

The fish lift Runserau is basically divided into the following system components:

- water-inlet-building in the reservoir
- water-delivery via tunnels from the intake structure to the slot and to the entrances (additional attraction flow)
- pumphouse to supply the fish-pipe
- entrance structure: "vertical slots" with distribution basins and 2 entrances.
  - 15 pools: Dh=0.12 m + Q=0.6 m<sup>3</sup>/s
  - $\circ$  10 pools: Dh=0.18 m + Q=0.4 m<sup>3</sup>/s
  - o auxiliary flow 4 m<sup>3</sup>/s



- fishlift: height 16.6 m
- fish-pipe (bypass): length 600 m, diameter
  0.37 m, flow = 170 L/s, velocity ~ 2.5 m/s

The fish lift was built between September 2014 and December 2015. The adapted minimum flow of 5 m<sup>3</sup>/s ensures the migration corridor in the river section and also improves the habitat suitability for the aquatic benthic fauna, as well as for fish, significantly, with positive effects on the whole residual flow downstream to the powerhouse at Imst.

#### OUTLOOK

For the monitoring of fish passes we use the automatic fishcounter "RiverWatcher" of the Icelandic company VAKI (www.vaki.is. www.riverwatcher.is), which provides a fishfriendly (non invasive) alternative to fykemonitoring or electrofishing, as fish are swimming through the system during their passage of the fish pass. Besides the verification of function, such a monitoring system provides valuable information about the intensity of spawning ascent as well as general migration patterns (SCHLETTERER et al., 2015b). In the scanner unit two consecutive light barriers (infrared) are located: each fish passage causes an interruption of individual light signals between the diode and receiver leads to a signal. The height of each fish is measured by the system and also the swimming direction as well as speed can be determined. With the maximum height (in front of the dorsal fin), the software calculates the length of every fish based on species specific height/length ratio. The data is stored with a time stamp and characteristic fish silhouettes can be analyzed on the computer. In speciesrich water bodies in addition to the scanner unit a camera tunnel is used, which enables the determination of species.

For more information on environmental measures and details about the fishways at TIWAG hydro power plants, see http://wasserkraftausbau.tiwag.at/oekologie/.

### ACKNOWLEDGEMENTS

This paper was presented in July 2015 as an invited lecture at the "1<sup>st</sup> Specialized Conference on Ecology, Management and River Restoration: practices and experiences" (Salvador, Bahia, Brazil), which was a fruitful meeting and we'd like to thank the organizer (Master Program in Environment, Water and Sanitation – MAASA of the Federal University of Bahia - UFBA). We'd also like to acknowledge Richard Herweynen (Hydro Tasmania) as well as Prof. António Pinheiro (University of Lisbon) for providing the images of the inclined fish lift at Wyaralong dam respectively the fish funicular at Frieira dam.

### REFERENCES

AFS. Virginia: Meherrin River Fish Lift. Tidewater Chapter, Newsletter of the Southern Division of the American Fisheries Society 5/2: 2, 1990.

ARCADIS [Redeker M.]. Literaturstudie Sonderbauweisen von Fischaufstiegsanlagen. Studie i.A. der Bundesanstalt für Wasserbau; Online:

http://wiki.baw.de/methoden/index.php5/Literaturstu die\_Sonderbauweisen\_von\_Fischaufstiegsanlagen, 2015.

AREGA, F.; B. BADR. St. Stephen Fish Lift Inlet Hydraulic Barrier Investigation: A Field Survey and Hydraulic Model Study. Extended abstract, Water Resources Conference - Science and Policy Challenges for a Sustainable Future, 2010.

ASMFC. Atlantic States Marine Fisheries Commission Workshop on Fish Passage Issues Impacting Atlantic Coast States. presentations, online:

https://www.asmfc.org/uploads/file/fishpassageWork shopPresentations.pdf, 2008.

BALLERIVA, J.-L.; BELAUD, A. Environmental factors influencing the passage of allice shad *Alosa alosa* at the Golfech fish lift on the Garonne River, France. In: Jungwirth M., Schmutz S. and Weiss S. (eds), Fish migration and fish bypasses. Fishing News Books, Blackwell Sci. Ltd, Oxford: 171–179, 1998.

BARRY, T.; KYNARD, B. Attraction of adult American shad to fish lifts at Holyoke Dam, Connecticut River., **North American Journal of Fisheries Management** 6: 233-241, 1986.

BEAULIEU, C. Les passes migratoires pour le saumon et la ouananiche au Québec. Dossier synthèse préparé pour le ministère du Loisir, de la Chasse et de la Pêche et la Fondation de la Faune du Québec par le Groupe-conseil Solivar, 23 p. +annexes, 1993.



BEAMISH, F.W.H. and POTTER I.C. The biology of the anadromous sea lamprey (Petromyzon marinus) in New Brunswick. **J. Zoo. (Lond.)** 177: 57-72, 1975.

BECKWITH, R.; GREENE, T.; SHEELY M.; PIERCE, L.; PADILLA, R.; KLEINFELTER, J. AND AL-SHAFIE, O. Technologies for Passing Fish at Large Dams (DRAFT – in progress), 309 pp., State of California, 2013.

BMLFUW (Federal Ministry of Agriculture, Forestry, Environment and Water Management). 2009. Nationaler Gewässerbewirtschaftungsplan 2009 – NGP 2009 (BMLFUW-UW.4.1.2/0011-I/4/2010), http://wisa.bmlfuw.gv.at/fachinformation/ngp/ngp-2009.html, 2009.

\_\_\_\_\_. 2012. Leitfaden zum Bau von Fischaufstiegshilfen. Bundesministerium für Landund Forstwirtschaft, Umwelt und Wasserwirtschaft, Wien: 102 pp., 2012.

BROOKS, E.; MEYERS, P.; PRESCOTT, A.; THOMPSON, A.; WARREN A. Planning for Hydrologic Resilience: An environmental policy framework evaluating existing dams in Vermont. 66 pp., Report "Environmental Studies" Middlebury College, 2011.

BROWN, M.E.; MACLAINE, J.; FLAGG, L. Androscoggin River Anadromous Fish Restoration Program. 94 pp., 2006.

BUSTIO GUTIERREZ, F. International restoring project for the Miño river: an example of sustainable hydroelectrical development. LIFE99 ENV/E/000347, 2002.

CADA, G. Fish passage migration at hydroelectric power projects in the United States. pp. 208-219, in Jungwirth, M.; Schmutz, S. and Weiss, S. (Eds.): *Fish migration and fish bypasses*. Fishing News Books, Blackwell Science. 1998.

CATITA, D.; AZEDO, R.; ILHÈU, A. Dispositivo de Passagem para Peixes, Barragem de Pedrógão. Poster presentation at the V Iberian Congress of Ichthyology (Lisbon), 2014.

CHANSEAU, M.; DARTIGUELONGUE, J.: LARINIER, M. Analyse des données sur les passages enregistrés aux stations de contrôle des poissons migrateurs de Golfech et du Bazacle sur la Garonne et de Tuilières sur la Dordogne. (Analysis of fish passage at the monitoring stations of Golfech and Bazacle dams on the Garonne river and Tuilières dam on the Dordogne river. GHAAPPE/MIGADO Rep. RA00.02, 64 p., 2000.

CHANSEAU, M. ; LARINIER, M. Etude de l'efficacité du futur ascenseur à poissons de l'aménagement hydroélectrique EDF de Baigts de Béarn sur le gave de Pau (Efficiency of the future fish lift of the hydroelectric power plant of Baigts on the Pau river). 17 p., 2001.

Croze, O.; Bau, F.; Delmouly, L. Efficiency of a fish lift for returning Atlantic salmon at a large-scale hydroelectric complex in France. **Fisheries Management and Ecology** 15: 467-478, 2008.

DAVIS, J.P.; SCHULTZ, E.T. Temporal Shifts in Demography and Life History of an Anadromous Alewife Population in Connecticut. EEB Articles. Paper 17 (http://digitalcommons.uconn.edu/eeb\_articles/17), 2009.

DELMOULY, L.; CROZE, O.; BAU, F. and MOREAU, N. Etude de la franchissabilite de l'amenagement hydroelectrique de Golfech / Malause par le Saumon Atlantique, Suivi 2006 et synthèse 2005 – 2006. 94 pp., 2007.

DYBAS, C.L. In Maryland, a migratory lift makes a shad story happier. The Washington Post, June 15<sup>th</sup>, 1998.

EPIDOR. Rupture du barrage de Tuilières, Diagnostic environnemental de la rivière Dordogne entre Lalinde et Tuilières. 20 pp., 2006.

EPIDOR. Les barrages du Bergeracois: Bilan et problèmes à résoudre. 12 pp., 2009.

FAO. FAO/TCF Workshop on fish passage design at crossriver obstacles – experiences from different countries, with potential relevance to Mongolia (Selenge Resort, Mongolia, 7–12 April 2014), **FAO Fisheries and Aquaculture Report** 1112: 1-66, 2015.

FAO/DVWK. Fish passes – Design, dimensions and monitoring. Rome, FAO, 119 pp., 2002.

FELLAY, S; ROSSIER, D. La Maigrauge et la faune / Die Magere Au und ihre Fauna, Un barrage au service des poissons / Ein Staudamm, der für Fische keine Barriere darstellt, Online: https://www.fr.ch/sff/files/pdf59/barrage\_faune.pdf, 2007.

FERC (Federal Energy Regulatory commission, office of hydropower licensing). Existing and Proposed Ilydropower Developments in the Saco River, Maine: Final Environmental impact statement – Saco River projects (FERC project Nos. 2528, 2527, 2194, 2531, 2529, 2530, 11365). 1996.



Evaluation of mitigation effectiveness at hydropower projects: fish passage. 73 pp., Federal Energy Regulatory Commission, Division of Hydropower Administration and Compliance / Office of Energy Projects, 2004.

. Proposed Amendment of License for the Pejepscot Project (FERC No. 4784), 78 pp., 2012a.

. Emergency spillway repair and proposed amendment of the license for the Worumbo Project (FERC No. 3428), 186 pp., 2012b.

. Amending licenses to require interim species protection plan for Atlantic Salmon, and handling and protection plan for Shortnose and Atlantic Sturgeon, 36 pp., issued May 19, 2016.

FRIEDMAN, E. Like Fish in a Barrel. Merrymeeting News - Spring 2009: 4-5, 2009.

GRÉGOIRE, A.; TRAVADE, F. L'expérience d'EDF dans le domaine des passes à poissons: Conception et suivi d'efficacité (EDF's experience relating to fish ladders and efficiency follow-up). La Houille Blanche 1/2-1987: 65-72, 1987.

GERKING, S.D. Evidence for the concepts of home range and territory in stream fishes. Ecology 34: 348-365, 1953.

GOLDFARB, G. AND AYER, F. Review of Low Impact Hydropower Institute Application for Low Impact Hydropower Re-Certification: Winooski One Hydroelectric Project. Low Impact Hydropower Institute: 1-12, 2009.

GUTHRUF, J. Fischaufstieg am Hochrhein. Koordinierte Zählung 2005/06. Umwelt-Wissen Nr. 8010. Bundesamt für Umwelt, Bern. 161 pp., 2008.

HINTERMANN, M. Wenn Fische in den Fahrstuhl steigen ... Erster Fischlift in der Schweiz. Online: http://www.hydro-

solar.ch/upload/Beschrieb%20Fischlift.pdf, 2000.

HEEL, A.; SCHLETTERER, M. AND DENGG, A. Conflicting issues impacting the design of hydropower plants exemplified by the upgrade of the Kirchbichl hydropower plant. Hydro 2013 Proceedings, 9 pp., 2013.

Hydrostadium. Ascenseur à poissons de Grosbois. Online:

http://www.hydrostadium.com/ascenseur-apoissons-de-grosbois/, 2013.

IKSR (Internationale Kommission zum Schutz des Rheins). Masterplan Wanderfische Rhein, IKSR-Bericht Nr. 179, 33 pp., 2009

JESSOP, B. M. Passage and harvest of river herring at the Mactaquac Dam, Saint John River: an attempt at active fishery management. North American Journal of Fisheries Management 10:33-38, 1990.

JESSOP, B.M.; HARVIE, C.J. A CUSUM Analysis of Discharge Patterns by a Hydroelectric Dam and Discussion of Potential Effects on the Upstream Migration of American Eel Elvers. Canadian Technical Report of Fisheries and Aquatic Sciences No. 2454, 28 pp., 2003.

JONES, R.A.; ANDERSON, L.; FLANAGAN, J.J.; GOFF, T. Assessments of Atlantic salmon stocks in southern and western New Brunswick (SFA 23), an update to 2005. DFO Can. Sci. Advis. Sec. Res. Doc. 2006/027. 2006.

JUNGWIRTH, M.; HAIDVOGL, G.; MOOG, O.; MUHAR, S.; SCHMUTZ, S. Angewandte Fischökologie an Fließgewässern, Facultas Universitätsverlag, Wien, 547 pp., 2003.

KEER, T. Flyfisher's Guide to the New England Coast. Belgrade, 2011.

KILLAM, K.; PARSONS, G. Movement of sea run sea lampreys, Petromyzon marinus, during the spawning migration in the Connecticut River. Acad. Sci. Havana, Cuba, Ser. Oceanologica, Fishery Bulletin 84/3: 1-41, 1986.

KOPECKI, I.; TUHTAN, J. A.; SCHNEIDER, M.; ORTLEPP, J.; THONHAUSER, S.; SCHLETTERER, M.: Assessing fishway attraction flows using an ethohydraulic approach. In: Proceedings of the 3rd IAHR Europe Congress, Porto, 2014.

LARINIER, M.; TRAVADE, F. French experience in upstream migration facilities / Erfahrungen mit Fischaufstiegsanlagen aus Frankreich. pp. 50-60, in: DWA: Free Passage for Aquatic Fauna in Rivers and other Water Bodies, 2006.

LARINIER, M.; MARMULLA, G. Fish passes, types, principles and geographical distribution. An Overview. pp: 183-205. In: Welcomme, R.L. and Petr, T. (Eds.): Proceedings of the Second International Symposium on the Management of Large Rivers for Fisheries Volume II. FAO Regional Office for Asia and the Pacific, Bangkok, Thailand. RAP Publication 2004/17, 357p., 2004.



LAWRENCE HYDROELECTRIC ASSOCIATES. Comprehensive fish passage plan for the Lawrence hydroelectric project, FERC No. 2800, 2013.

LINTERMANS, M. Conservation and management. pp. 283-316 In: Humphries P., Walker K. (Eds.): Ecology of Australian Freshwater Fishes, Csiro Publishing, Collingwood, 2013.

LOHEAC, B.; VALLET, P. Etude piscicole Isère en Tarentaise / Vol 1 : résultats – document de travail. Pp. 116, 2007.

LUBW (Landesanstalt für Umwelt, Messungen und Naturschutz Baden-Württemberg). Durchgängigkeit für Tiere in Fließgewässern, Leitfaden Teil 2 -Umgehungsgewässer und fischpassierbare Querbauwerke, 247 pp., 2007.

MAHER, G.; HERWEYNEN, R.; MALLEN-COOPER, M.; MARSHALL, S. A Bi-Directional Fishlift – An Innovative Solution for Fish Passage. **ANCOLD Proceedings of Technical Papers: Dam Decisions: Past Experiences, Future Challenges**, 2010.

MAKRAKIS, S.; CAVICCHIOLI MAKRAKIS, M.; WAGNER, R.L.; PINHEIRO DIAS, J.H.; GOMES, L.C. Utilization of the fish ladder at the Engenheiro Sergio Motta Dam, Brazil, by long distance migrating potamodromous species. **Neotropical Ichthyology**, 5(2):197-204, 2007.

MDMR (Maine Department of Marine Resources). American Shad Habitat Plan. 24 pp., 2014

MEIßL, L. Fischwanderhilfen: Viele Wege führen die Fische ins Ober- und Unterwasser. ZEK Hydro – December 2015: 58-68, 2015.

MERKT, A. Neuer Lebensraum für seltene Fische: Beim Kraftwerk Eglisau hilft künftig ein Lift den Fischen flussaufwärts. Bis in fünf Jahren sollen sogar Lachse wieder in den Thurauen laichen. Tages-Anzeiger – Zürich 29.04, 2016.

MEYER, M.; SCHWEIZER, S.; ANDREY, E.; FANKHAUSER, A.; SCHLÄPPI, S.; MÜLLER, W.; FLÜCK, M. Der Fischlift am Gadmerwasser im Berner Oberland, Schweiz. **Wasserwirtschaft** 106, 2/3: 42-48, 2016.

MIGADO. Bilan du fonctionnement de la station de piégeage-transport de Carbonne en 2009, Suivi de l'activite ichtyologique. 35 pp., 2010.

\_\_\_\_\_. Etude pour l'amélioration du franchissement piscicole sur le cours de l'Ariège. 420 pp., 2011.

\_\_\_\_\_. Bilan de fonctionnement de la station de piegeagetransport de Carbonne en 2012 suivi de l'activite ichtyologique, 27 pp., 2013.

\_\_\_\_\_. Resume des actions techniques de l'association MIGADO pour la gestion et la restauration des poissons migrateurs sur le bassin de la Dordogne et de la Garonne, 24 pp., 2014.

\_\_\_\_\_. Actions techniques 2015: Rapport d'activité de l'Association Migrateurs Garonne Dordogne. 24 pp., 2015.

MILLER, B. Nashua-Hudson Circumferential Highway, Hillsborough County: Final Envirnmental Impact Statement, Volume 1, 1993.

DE MOMBYNES-LEMÉNAGER, T.G. L'entreprise, stratège et négociateur en matière d'environnement: Le cas de la filière hydroélectrique d'EDF. Humanities and Social Sciences. 652 pp., pHD thesis, ENGREF (AgroParisTech), 2007.

MONNIER, D.; BURGUN, V; MOUGENEZ, S.; PIERRON, F.; VIALLARD, J. and MANGEOT, P. Document technique d'accompagnement des classements des cours d'eau (L. 214-17 C.E.) pour le bassin Rhin-Meuse. 57 pp., 2013.

MUELLER, W.; BÜRGI, J.; FLÜCK, M.; MEYER, M.; FANKHAUSER, A.; ANDREY, E.; SCHWEIZER, S. Thema Fischlift – auch Fische mögen es manchmal bequem. **Bernisch Kantonaler Fischerei-Verband** (**BKFV**) **INFO** 2013/1: 9-12, 2013.

NEXTERA ENERGY. Diadromous Fish Passage Report for the Lower Kennebec River Watershed during the 2009 Migration Season, 156 pp., 2010.

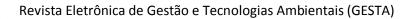
NSW DPI. Improving fish passage in the Shoalhaven: Fish monitoring at Tallowa Dam; Online: www.dpi.nsw.gov.au, (w.y.).

OBERWALDER, M.; SCHLETTERER, M. Austria's first fishlift at the weir Runserau on the Inn in Tyrol. ZEK Hydro International – May 2016: 78-80, 2016

OLDANI, N. O.; BAIGÚN, C. R. M. Performance of a fishway system in a major South American dam on the Parana River (Argentina–Paraguay). **River Res. Applic.** 18: 171–183, 2002.

OLDANI, N.; BAIGÚN, M.; NESTLER, J.; GOODWIN, R. Is fish passage technology saving fish resources in the lower La Plata River basin? **Neotropical Ichthyology** 5(2):89-102, 2007.

OPPERMAN, J.J.; ROYTE, J.; BANKS, J.; DAY, L.R.; APSE, C. The Penobscot River, Maine, USA: a





basin-scale approach to balancing power generation and ecosystem restoration. **Ecology and Society** 16(3): 7, 2011.

PALUMBO, S. Migration des truites Fario en Tarentaise, online: http://www.123savoie.com/article-100980-1migration-des-truites-fario-en-tarentaise, 2011.

PAVLOV, D.S. Structures assisting the migrations of non-salmonid fish: USSR. FAO Fisheries Technical Paper 308, 97 pp., Rome: Food and Agriculture Organization of the United Nations, 1989.

PAVLOV, D.S.; SKOROBOGATOV, M.A. Fish migrations in regulated rivers. A.N. Severtsov Institute of Ecology and Evolution RAS. KMK, Moscow, 413 pp. (in Russian), 2014.

PEYARD, R. Pêcheurs en Loire - Exemples d'aménagement: ascenseur à poisson au barrage de granjean. Online: http://remy.peyrard.pagesperso-orange.fr/remy/ ascenceur.html, 2016.

PHILIPPART J.-C. Rapport Expertise Saumon-Poutès pour MEEDDAT, 115 pp., 2009.

POMPEU, P. DOS S.; MARTÍNEZ, C.B. Temporal patterns of fish passage in Santa Clara Power Plant's fish lift, Mucuri River, East Brazil. **Revista Brasileira de Zoologia** 23: 340-349, 2006.

\_\_\_\_\_. Efficiency and selectivity of a trap and truck fish passage system in Brazil. **Neotropical Ichthyology** 5(2):169-176, 2007.

QUINN, R.F. Fish Passage Facilities for Alosa. pp. 119-127, in: Cooper, J.E. (Ed.) Proceedings -Anadromous Alosa symposium. Tidewater Chapter, American Fisheries Society, 1994.

RONCATI, H.A.; BECHARA, J.A.; ROUX, J.P.; GONZALEZ, A.; RUIZ DIAZ, F. Monitoreo y Evaluación de la Fauna Ictica Transferida por las Instalaciones para Peces de la Central Hidroeléctrica de Yacyretá-Chy. Informe Anual. Posadas, Convenio EBYUNNE-UNAM. 119 pp., 2002.

SAFE HARBOR WATER POWER CORPORATION. How Fish Lifts Work, Migratory Fish Restoration and Passage On the Susquehanna River. Online: http://www.shwpc.com/fishlift.html, 2015.

SAMUEL M.D., PIERCE D.J., GARTON E.O. Identifying areas of concentrated use within the home range. J. Anim. Ecol. 54: 711-719. 1985.

SANTOS, J.M.; FERREIRA, M.T.; GODINHO, F.N.; BOCHECHAS, J. Performance of fish lift recently built at the Touvedo Dam on the Lima River, Portugal. **Journal of Applied Ichthyology** 18: 118-123, 2002.

SANTOS, J.M.; OLIVEIRA, J.; RIVAES, R.; FERREIRA, T.; PÁDUA, J. Improvement of yellow eels' movements through fish lifts. Extended Abstract, 11th ISE 2016, Melbourne, Australia, 2016.

SCHLETTERER, M.; REINDL, R.; THONHAUSER, S. Ökologische Grundlagen und Rahmenbedingungen für die Planung des 1. Fischliftes Österreichs an der Wehranlage Runserau, Tirol. **Wasserwirtschaft** 7/8: 91-98, 2015a.

SCHLETTERER, M.; SENN, G.; MENGHIN, M.; HUBMANN, M.; SCHWARZENBERGER, R.; HAAS, C.; THUMSER, P.; ASGEIRSSON, M.T. Technisches Fischmonitoring: Installation des ersten RiverWatcher Fischzählers in Österreich. **Wasserwirtschaft** 7/8: 103-108, 2015b.

SCHLETTERER, M.; OBERWALDER, M.; NEUNER, J.; SENN, G.; KURZTHALER, K.; THONHAUSER, S.; HEEL, A.; REINDL, R.; HOFER, B. Vom Vertical Slot zum Fisch-Lift: NGP Maßnahmenplanung der TIWAG. In: Gratzer, A. (Ed.): Neue Rolle der Wasserkraft im Rahmen der Energiewende, Schriftenreihe für Ökologie und Ethologie 41: 107-118, Facultas, 2016.

SCHWEVERS U. Die Biologie der Fischabwanderung. Verlag Natur und Wissenschaft, Solingen. 84 S, 1998.

SEAGRAVE, R.R. Dinwiddie County, Virginia: A Brief History. Charleston, 2012. South Carolina Department of Natural Resources. St. Stephen Fish Lift: SC's Only Fish Lift Offers Underwater View; online: http://www.dnr.sc.gov/fish/fishlift/fishlift.html, 2015

SUISSEENERGIE. Petites centrales hydrauliques. Newsletter Nr. 22, 2014

SUZUKI, F.M.; PIRES, L.V.; POMPEU, P.S. Passage of fish larvae and eggs through the Funil, Itutinga and Camargos Reservoirs on the upper Rio Grande (Minas Gerais, Brazil). **Neotropical Ichthyology**, 9(3): 617-622, 2011.

TCAFMMRB (Technical Committee for Anadromous Fishery Management of the Merrimack River Basin). A plan for the restoration of American shad – Merrimack River watershed. 12 p., 2010.



TRAVADE, F.; LARINIER, M.; TRIVELLATO, D.; Dartiguelongue, J. Conception d'un ascenseur à poissons adapté à l'alose (Alosa alosa) sur un grand cours d'eau : l'ascenseur de Golfech sur la Garonne. **Hydroécol. Appl.** 4: 91-119, 1992.

TRAVADE, F.; LARINIER, M. Ecluses et ascenseurs a poissons. **Bull. Fr. Péche Piscic.** 326-327: 95-110, 1992.

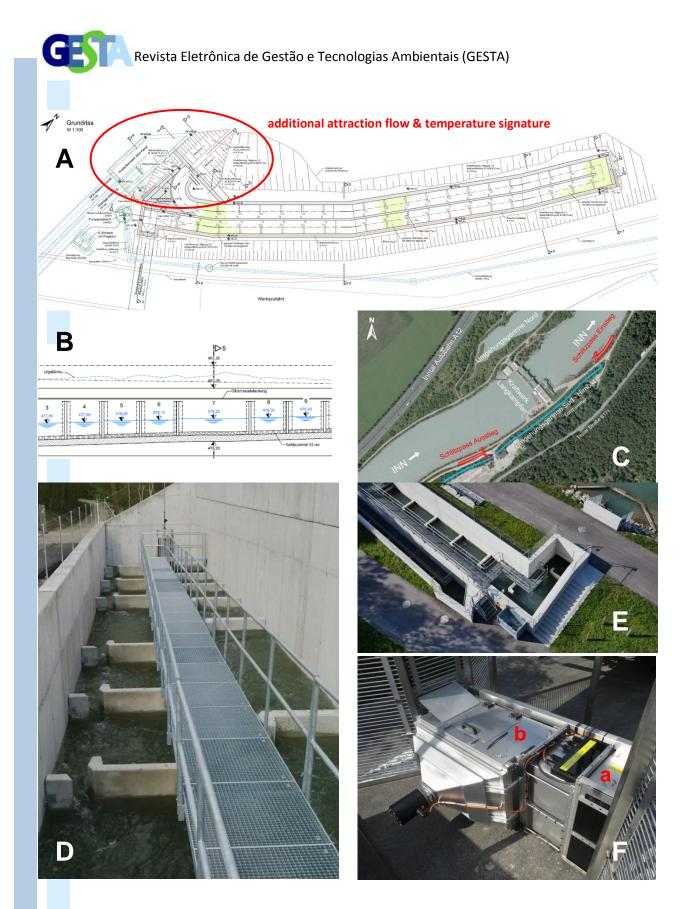
\_\_\_\_\_. Fish Locks and Fish Lifts. Bull. Fr. Péche Piscic. 364: 102-118, 2002a.

\_\_\_\_\_. Monitoring Techniques for Fishways. Bull. Fr. Péche Piscic. 364: 166-180, 2002b.

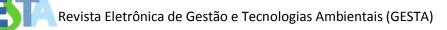
TRYNINEWSKI, J. The Lower Susquehanna River: 3 Fish Lifts and 3 Fish Passage Results. Int. Conf. on Engineering and Ecohydrology for Fish Passage. http://scholarworks.umass.edu/fishpassage\_confere nce/2012/June7/2, 2012 WINDERS, M. Report on Hydrological and Engineering Issues – Paradise Dam Fishways – Burnett River – QLD. MWA Enviromental, 35 pp., 2009.


WHITFORD, J. Final comprehensive study report: new route 2 trans-Canada highway project Perth-Andover to Woodstock New Brunswick. Chapter 6 (pp. 584-604 in Volume 1 of 2), PROJECT NO. NBF14677), 2004.

ZITEK, A., HAIDVOGL, G., JUNGWIRTH, M., PAVLAS, P., SCHMUTZ, S. Ein ökologischstrategischer Leitfaden zur Wiederherstellung der Durchgängigkeit von Fließgewässern für die Fischfauna in Österreich. AP5 des MIRR-Projektes, Endbericht. Studie im Auftrag von Lebensministerium und Land Niederösterreich.138, 2007.



**Plate 1**: Fish pass "Hirnbach" at HPP Langkampfen: site plan (A) and longitudinal section – including a "resting pool" (B) of the vertical slot below the weir. The schema (C) shows the location of the vertical slots ("entry" and "exit" in red) and in between the natural bypass channel. D - provides a view on the vertical slot (upstream the weir), E - is a view on the "exit" with a boom to avoid debris loading and F - shows the monitoring system "VAKI Riverwatcher", with the (infrared) scanner unit (a) and camera tunnel (b).






**Plate 2:** Fish pass "Wenns", a weir of the HPP Imst: A vertical slot with 28 pools overcomes the height (C); details are available on the site plan (A) and the longitudinal section (B) – both of the sketches show usual pools as well as the "resting pool" B15. The trial operation revealed low water depths, which was overcome with wooden applications at the cross-wall (with hook-shaped projection) as well as the deflecting blook (D). The vertical slot fishway leads into a natural bypass channel (E + F), which connects to the main river.



C I

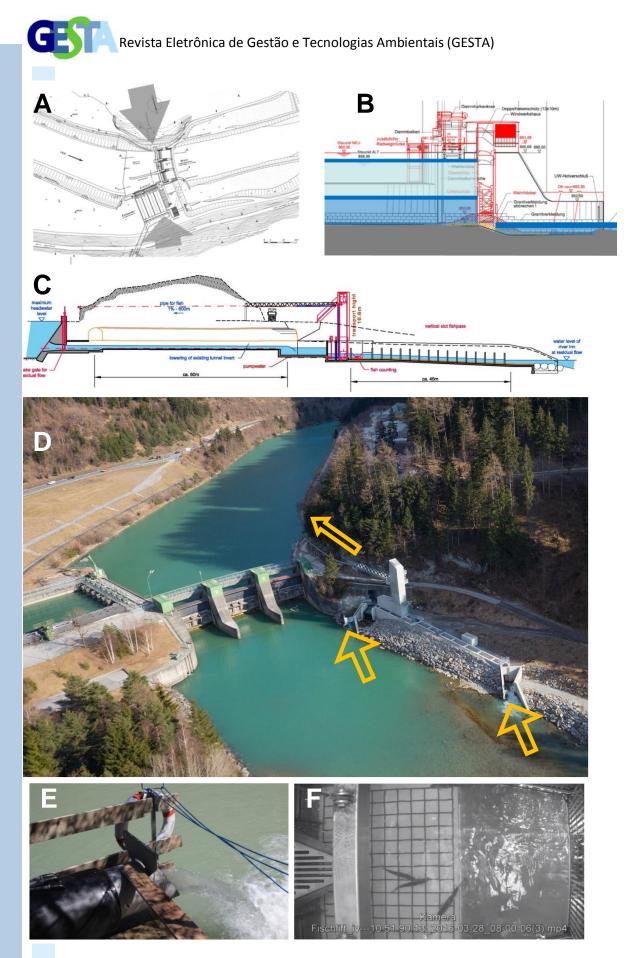


**Plate 3:** "Standard" construction of a fish lift, e.g. the fish lift at Grellingen in Switzerland (A) and Europe's largest fish lift at the Pedrogão dam in Portugal (B, tower and a detail view on the fyke).





**Plate 4:** Photos of special lift solutions: A + B the inclined fish lift at Wyaralong dam (from: Richard Herweynen, Hydro Tasmania), as well as C + D - photos of the inclined fish funicular at Frieira dam (from: António Pinheiro, Instituto Superior Técnico - University of Lisbon).



**Plate 5:** Fish lift "Runserau" at the main intake of the HPP Imst: Plan and section of the existing weir (A), longitudinal section – indicating water level fluctuations in the headwater (B), aerial view of the fishlift with entrances in the tailwater, the lift itself, the fish-pipe exiting the lift 6 m above the max. headwaterlevel (D) and outlet of fish pipe 600 m upstream of the weir (E). Cameraview into lifted fyke with three fish (trout) inside (F).

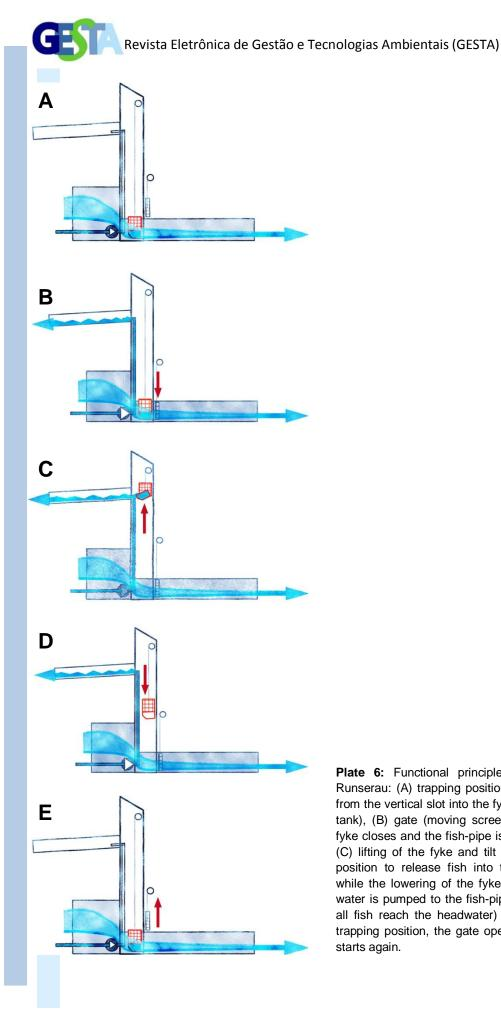


Plate 6: Functional principle of the fish lift Runserau: (A) trapping position - fish can swim from the vertical slot into the fyke (fish cage and tank), (B) gate (moving screen) in front of the fyke closes and the fish-pipe is filled with water, (C) lifting of the fyke and tilt in the uppermost position to release fish into the fish-pipe, (D) while the lowering of the fyke takes place, still water is pumped to the fish-pipe (to ensure that all fish reach the headwater) and (E) again in trapping position, the gate opens and the cycle starts again.