





Ci. Fl., Santa Maria, v. 31, n. 3, p. 1383-1406, July/Sept. 2021 • https://doi.org/10.5902/1980509841937 Submitted: 18th/01/2020 • Approved: 5th/03/2021 • Published: 6th/09/2021

Artigos

Floristic composition, diversity and edaphic effects in two rocky savanna communities in the Amazon and Cerrado, Brazil

Composição florística, diversidade e efeitos edáficos em duas comunidades de savanas rochosas na Amazônia e Cerrado, Brasil

Marcos José Gomes Pessoa¹[®], Leonardo Maracahipes-Santos¹¹[®], Ana Clara Abadia¹¹¹[®], Bianca de Oliveira¹¹¹[®], Ivone Vieira da Silva¹¹[®], Eddie Lenza¹¹¹[®]

^IUniversidade do Estado do Rio de Janeiro, Rio de Janeiro, RJ, Brazil ^{II}Instituto de Pesquisa Ambiental da Amazônia, Canarana, MT, Brazil ^{III}Universidade do Estado de Mato Grosso, Nova Xavantina, MT, Brazil ^{IV}Universidade do Estado de Mato Grosso, Alta Floresta, MT, Brazil

ABSTRACT

Despite the uniqueness and reach of the flora from natural savannas in the Brazilian Amazon, and the existence of studies on its origin and diversity, there are no local studies associating floristic patterns with soil properties in savanna enclaves in the Amazon region of the state of Mato Grosso. Floristic composition and diversity were compared between a woody community from a rocky savanna inselberg in a transition region (RTS) between the two largest South American biomes (Cerrado-Amazon), and an enclave of rocky savanna in the Amazon (RAS), and the effects of soil properties were investigated. Floristic comparisons were also made between the two studied communities and two other rocky savanna communities near the Cerrado-Amazon transition. The flora and physical and chemical soil properties in twenty-five 20 × 20 m subplots (1 ha) in each community were sampled and georeferenced. An evident floristic distinction was found between the two studied communities, with low similarity values and a high number of indicator species. The observed and estimated richness and Rényi diversity profiles indicated lower species diversity in RAS than in RTS. Soils were found to be litholic, poorly drained, dystrophic, alic, extremely acidic, sandy and nutrient poor. Species composition and abundance was associated with soil properties in both communities. The clear difference in species composition and diversity between RTS and RAS seem to be shaped by soil properties, geographic isolation and floristic influence from the Cerrado and the Amazon. These results broaden the knowledge regarding the composition and diversity of woody plants of savannas in Amazonian enclaves and Cerrado inselbergs, and provide an important set of floristic and edaphic descriptors for the phytogeography of rocky savannas.

Keywords: Amazonian savanna; Inselbergs; Phytogeography; Cerrado-Amazonian Forest transition



RESUMO

Apesar da singularidade e extensão da flora de savanas naturais na Amazônia brasileira, e da existência de trabalhos sobre sua origem e diversidade, não há estudos locais que associam padrões florísticos com propriedades do solo em enclaves de cerrado na região amazônica no estado de Mato Grosso. Comparamos a composição florística e a diversidade entre uma comunidade lenhosa de um inselberg de savana rochosa em uma região de transição (STR) entre os dois maiores biomas sul-americanos (Cerrado-Amazônia) e um enclave de savana rochosa na Amazônia (SAR) e investigamos os efeitos das propriedades do solo. Além disso, comparamos as duas comunidades estudadas com outras duas comunidades de savanas rochosas próximos da transição Cerrado-Amazônia. A flora e as propriedades físicas e químicas do solo de vinte e cinco subparcelas de 20 × 20 m (1 ha), em cada comunidade foram amostradas e georreferenciadas. Uma evidente distinção florística foi encontrada entre as duas comunidades estudadas, com baixos valores de similaridade e um número elevado de espécies indicadoras. A riqueza observada e estimada e os perfis de diversidade de Rényi indicaram menor diversidade de espécies na SAR do que na STR. Os solos são litólicos, pouco drenados, distróficos, álicos, extremamente ácidos, arenosos e pobres em nutrientes em ambas as comunidades. A composição e a abundância de espécies foram associadas às propriedades do solo. A clara diferença na composição e diversidade entre STR e SAR parecem ser moldadas pelas propriedades do solo, isolamento geográfico e influências florísticas do Cerrado e Amazônia. Esses resultados ampliam o conhecimento sobre a composição e diversidade de plantas lenhosas de savanas em enclaves da Amazônia e inselbergs do Cerrado e fornecem um importante conjunto de descritores florísticos e edáficos para a fitogeografia de savanas rochosas.

Palavras-chave: Savanas amazônicas; Inselbergs; Fitogeografia; Transição Cerrado-Floresta Amazônica

1 INTRODUCTION

A major challenge in ecological studies is to understand the roles of the environment and geographic isolation on the assemblage of isolated plant communities in the landscape. Soil properties, geographical distance and floristic influence from neighboring communities play important roles in determining plant species distributions and diversity in Neotropical savannas (ABADIA *et al.*, 2018; ROCHA; NETO, 2019). Neotropical inselbergs are patches of isolated habitats with rocky outcrops and different ecological conditions and vegetation from the surrounding landscape (POREMBSKI; SILVEIRA; FIEDLER, 2016). In turn, enclaves are patches of vegetation representative of ecosystems belonging to phytogeographic provinces totally distinct from those within which they are embedded and are characterized by specific and unique floral elements (RATTER; BRIDGEWATER; RIBEIRO, 2003; ROCHA; NETO, 2019). In the Cerrado biome, inselbergs of rocky savanna vegetation, locally called *Cerrado Rupestre*, are generally surrounded by fields and savannas on deep soil (PINTO; LENZA; PINTO, 2009). In the Amazon Basin, enclaves of savanna-type vegetation, known as Amazonian savannas, are characterized by their distinct species composition, structure, and ecology in comparison with savanna formations of the Cerrado of the Central Brazilian Plateau and other regions of South America, due to their affinities with adjacent tropical forest systems (RATTER; BRIDGEWATER; RIBEIRO, 2003; ROCHA; NETO, 2019). Thus, comparisons between Cerrado inselbergs and Amazonian enclaves provide a good opportunity to evaluate the effect of isolation, and the edaphic and floristic influence on species composition and diversity in these savannas.

Isolated enclaves of Amazonian savanna are found in the Brazilian states, where they grow on distinct substrates, which are generally acidic and dystrophic (RATTER; BRIDGEWATER; RIBEIRO, 2003). Studies on plant communities from Amazonian savannas located on deep soils indicate that species richness and diversity are lower than for communities typically found in savannas of the Cerrado (RATTER; BRIDGEWATER; RIBEIRO, 2003; ROCHA; NETO, 2019). However, no data are available for Amazonian savanna enclaves on litholic soils. In contrast, woody or shrubby-arboreal savanna communities associated with rocky outcrops in the Cerrado biome have been amply studied in recent years (ABADIA *et al.*, 2018). These authors showed the richness in savannas on rocky outcrops is similar to that found in adjacent savannas on deep soils. In general, these results suggest that the assemblage of woody communities is different between the rocky amazonian savanna enclaves and the Cerrado rocky savanna inselbergs.

Thus, this study aimed to increase knowledge regarding the processes that support biological diversity by comparing species composition and diversity, and investigating the influence of soil properties on floristic patterns, of two savanna woody communities: a savanna inselberg in a transition region between the Cerrado and Amazon, and an enclave of rocky savanna in the Amazon. The two studied floristic communities were also compared with two other communities of rocky cerrado near the Cerrado-Amazon transition.

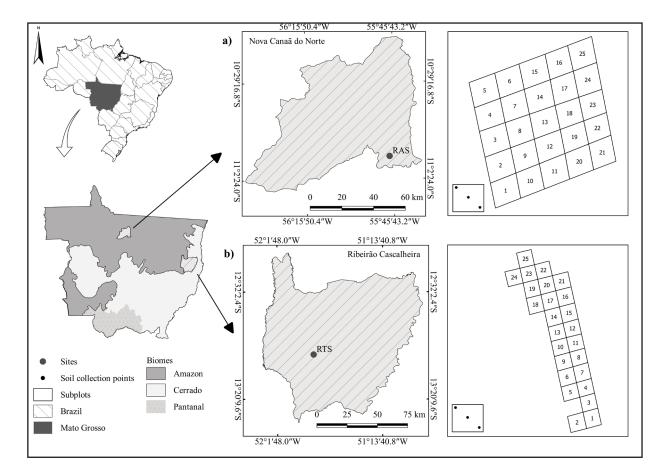
Ci. Fl., Santa Maria, v. 31, n. 3, p. 1383-1406, July/Sept. 2021

2 MATERIAL AND METHODS

2.1 Study area

Three biomes occur in the state of Mato Grosso: Amazon, Cerrado and Pantanal (Figure 1). Here, we studied and compared the flora and the soil of two isolated woody communities (including monocots and lianas) found on rocky outcrops and separated by 520 km one each other (Figure 1). The first community (Figure 1a) is located near the banks of the Teles Pires River in a Permanent Preservation Area of the Colíder Hydroelectric Plant reservoir, in the municipality of Nova Canaã do Norte, Mato Grosso. This community grows on arenitic origin rocks of and is surrounded by dense and open Submontane Ombrophilous Forests, and on the other side by swamp bushes. Thus, this community is referred here as rocky amazonian savanna (RAS), in order to distinguish it from the other savannas that grow on deep soils scattered and isolated in the Amazon. The local climate is warm and humid equatorial (Am), according to the classification of Köppen, with temperatures ranging from 20°C to 29°C, and the mean annual temperature exceeding 27°C (ALVARES et al., 2013). Total annual rainfall can reach 3,100 mm with two well-defined seasons: a rainy season from October to April, and a dry season from May to September (ALVARES et al., 2013). The region is composed of a variety of different geological units, with the topography ranging from flat or gently sloping plains to very steep mountainous terrain (BERNASCONI et al., 2009). A variety of soils can also be found in the region, although three types are predominant: red-yellow clays, litholicneosols, and red-yellow latosols (BERNASCONI et al., 2009). The second community (Figure 1b), referred here as rocky transition savanna (RTS), is located in a legal reserve, in a private property in the municipality of Ribeirão Cascalheira at the northwest border of the transition between the Cerrado and the Amazon. This community is surrounded by savanna and transitional forest both growing on deep soils, dystrophic or mesotrophic (RATTER; BRIDGEWATER; RIBEIRO, 2003). The climate of the region is rainy tropical savanna (Aw), according to the classification of Köppen, with rainy summers and dry winters, temperatures ranging from 17°C to 26°C, a mean annual temperature exceeding 24°C, and annual rainfall ranging from 1,900 to 2,500 mm, characterized by a well-defined rainy season, from October and April, and a cooler, dry season between May and September (ALVARES *et al.*, 2013). Both communities are well preserved, once they are located in preservation areas, and during this study, we did not notice recent signal of fire, cattle presence and logging.

Figure 1 – Location of sampling sites and arrangement of plots and subplots in a rocky amazonian savanna in Nova Canaã do Norte - RAS (a) and in a rocky transition savanna in Ribeirão Cascalheira - RTS (b) in the state of Mato Grosso, Brazil



Source: Authors (2021)

In where: Grids on the right show the sampling design and the soil sampling sites (•).

2.2 Data collection

A 1-hectare plot was delimited in each community, although the shape of the plots differed (Figure 1). A 100 m × 100 m plot was established in RAS, which was divided into 25 subplots of 20 m × 20 m. Since the rocky outcrop of RTS is very narrow, making it impossible to demarcate a 100 m × 100 m square plot as in RAS, an irregular-shaped plot divided into 25 subplots of 20 m × 20 m, was established. All live woody plants (including shrubs, trees, and lianas) with a basal diameter of at least 5 cm at 30 cm above the ground ($Bd_{30 cm}$; MORO; MARTINS, 2011) were identified within each subplot.

Species were identified in the field when possible, while specimens were collected for further analysis in the laboratory based on specific literature, consultation with taxonomic experts, and comparisons with specimens of the Southern Amazonia Herbarium (HERBAM), in the municipality of Alta Floresta (UNEMAT) and the Herbarium NX, in the municipality of Nova Xavantina, both in the state of Mato Grosso, Brazil. Taxonomic classification of the specimens was based on APG IV (ANGIOSPERM PHYLOGENY GROUP, 2016), while species names were based on data available from the Flora do Brasil website (JARDIM BOTÂNICO DO RIO DE JANEIRO, 2019).

We collected three soil samples from each subplot at a depth of 0-20 cm. One sample was collected at the center of each subplot and the other two were collected close to the opposite vertices. These samples were homogenized to form a single composite sample representing each subplot for analysis (Figure 1). The physicalchemical soils properties analyzed were potassium (K), sulfur (S), copper (Cu), saturation by aluminum (Sat. Al), sand, phosphorus (P), calcium (Ca), boron (B), iron (Fe), zinc (Zn), sodium (Na), base saturation (Sat. Base), silt, magnesium (Mg), aluminum (Al), potential acidity (H + Al), organic matter, manganese (Mn), cation exchange capacity (CEC), pH and clay, according to Santos *et al.* (2018).

2.3 Data analysis

Species richness was compared between communities using rarefaction with 1,000 randomizations and sampling standardized by the number of individuals (GOTELLI; COLWELL, 2001). This method is used to compare communities sampled with different sampling efforts (GOTELLI; COLWELL, 2001; MAGURRAN, 2011). We used diversity profiles based on the Rényi exponential series to compare species diversity of the two communities (TÓTHMÉRÉSZ, 1995). We performed these analyses in the PAST software (Paleontological S Tatistics), version 2.15.

Principal Coordinates Analysis (PCoA) using the Bray–Curtis dissimilarity index was used to evaluate whether the two communities (RTS and RAS) formed distinct groups based on species composition and abundance (LEGENDRE; LEGENDRE, 2012). The significance of the groups formed by the PCoA was tested using ANOSIM with Bonferroni correction (CLARKE; WARWICK, 1994). These analyses were run in the *vegan* package (OKSANEN *et al.*, 2018) of the R statistical programming environment, version 3.4.4 (R CORE TEAM, 2018). Density and the Importance Value Index (IV) were calculated for each species of the two communities (MUELLER-DOMBOIS; ELLENBERG, 1974), which were then compared using the ten species with the highest IV scores. This analysis was run using FITOPAC 2.1.2 software (SHEPHERD, 2009). An Indicator Species Analysis (ISA) was performed with a Monte Carlo test to evaluate the significance of each species as an indicator of each community (DUFRÊNE; LEGENDRE, 1997). This analysis was performed with PC-ORD software version 6.07 (MCCUNE; MEFFORD, 2011).

The species composition of the two studied communities was compared with that of two others rocky Cerrado communities located near the southern border of the Amazon biome using Sørensen's qualitative index (CS) (BROWER; ZAR, 1984) and

Ci. Fl., Santa Maria, v. 31, n. 3, p. 1383-1406, July/Sept. 2021

Morisita's quantitative index (I_M) (MAGURRAN, 2011). Both indices were calculated using the PAST (Paleontological S Tatistics) software, version 2.15. One of these communities was located in the municipality of Nova Xavantina, state of Mato Grosso (see GOMES *et al.*, 2011) while the other was in the municipality of Piranhas, state of Goiás (see ABREU *et al.*, 2012). These sites are located 200 km and 395 km south, respectively, from RTS. Since RTS is located at the southern extreme of the transition between the Amazon and the Cerrado (see Figure 1 and geographical coordinates in Table 1), we considered the two additional sites to represent a gradient of distance from the Amazon biome.

Table 1 – Geographic characteristics for the compared savanna communities on rocky outcrops in the states of Mato Grosso and Goiás, Brazil

Codes	Locality	Latitude (S)	Longitude (W)	Altitude (m)
RTS	RibeirãoCascalheira – MT *	13º 00'09.8″	51º 45'12.5"	403
RAS	Nova Canaã do Norte – MT *	10º 53'98.7"	55° 46'68.7"	437
RNS	Nova Xavantina – MT [#]	14º 41'00"	52° 20′00″	346
RPS	Piranhas – GO 🔺	16º 26'55"	51° 53'58"	810

Source: Authors (2021)

In where: RTS = rocky transition savanna in Ribeirão Cascalheira; RAS = rocky amazonian savanna in Nova Canaã do Norte; RNS = rocky savanna in Nova Xavantina; RPS = rocky savanna in Piranhas; *Present study; *Gomes *et al.* (2011); *Abreu *et al.* (2012).

Edaphic variables were pre-selected using the Variance Inflation Factor (VIF) < 10. Following this analysis, 13 out of 21 edaphic variables were selected for further analysis (see Table 4). Redundancy Analysis – RDA (LEGENDRE; BORCARD; ROBERST, 2012) was used to test the association between edaphic variables and floristic composition of the communities. Finally, the significance of the communities was tested using a Monte Carlo permutation test with 999 permutations. All these analyses were performed in R environment, using the *usdm* package for VIF (NAIMI *et al.*, 2014), and the *vegan* package for RDA (OKSANEN *et al.*, 2018).

Ci. Fl., Santa Maria, v. 31, n. 3, p. 1383-1406, July/Sept. 2021

3 RESULTS

A total of 1,560 woody plants of 86 species were recorded (796 at RTS and 764 at RAS), of which only 13 species (15.1%) were common to both communities, 51 only in RTS (59.3%) and 22 only in RAS (25.6%). The number of species recorded in RTS (n = 64) was considerably greater than the number recorded in RAS (n = 35) (Table 2).

Table 2 – Floristic list and phytosociological parameters of woody species sampled in two savanna communities on rocky outcrops in the state of Mato Grosso, Brazil

Codos	Con a cina	Formilion.	AD		IV	
Codes	Species	Families	RTS	RAS	RTS	RAS
Vatmac	<i>Vatairea macrocarpa</i> (Benth.) Ducke 🛚 🔶 #	Fabaceae	63	2	25.56	1.36
Quapar	Qualea parviflora Mart. ■ ♦ #	Vochysiaceae	89	6	25.44	3.86
Xylaro	<i>Xylopia aromatica</i> (Lam.) Mart. ■ ♦ #	Annonaceae	70	1	21.64	0.59
Myrsp.	<i>Myrcia</i> sp. ■ ♦ #	Myrtaceae	63	6	19.48	3.39
Davell	Davilla elliptica A. StHil. ■ #	Dilleniaceae	66	-	19.20	-
Anaocc	Anacardium occidentale L. 🔳 🔺 🔶 #	Anacardiaceae	34	19	16.57	11.34
Ptepub	Pterodon pubescens (Benth.) Benth. ■ #	Fabaceae	18	-	12.20	-
Salcon	Salvertia convallariodora A. StHil. 🔳 #	Vochysiaceae	18	-	9.69	-
Ferell	Ferdinandusa elliptica (Pohl) Pohl 🔳 #	Rubiaceae	23	-	9.87	-
Byrpac	Byrsonima pachyphylla A. Juss. 🔳 #	Malpighiaceae	20	-	8.52	-
Emmnit	Emmotum nitens (Benth.) Miers ♦	lcacinaceae	16	11	7.71	5.17
Curame	Curatella americana L. #	Dilleniaceae	23	-	7.59	-
Byrcoc	Byrsonima coccolobifolia Kunth #	Malpighiaceae	19	-	7.42	-
Pouram	Pouteria ramiflora (Mart.) Radlk. #	Sapotaceae	14	-	7.24	-
Hirgla	Hirtella glandulosa Spreng. #	Chrysobalanaceae	17	-	7.56	-
Ourhex	<i>Ouratea hexasperma</i> (A.StHil.) Baill. #	Ochnaceae	18	-	6.31	-
Consub	Connarus suberosus Planch. #	Connaraceae	18	-	6.07	-
Myrmul	<i>Myrcia multiflora</i> (Lam.) DC.	Myrtaceae	23	-	5.75	-
Kiecor	<i>Kielmeyera coriacea</i> Mart. & Zucc. #	Calophyllaceae	14	-	5.25	-
Mapgui	Maprounea guianensis Aubl. 🔺 🔶 †	Euphorbiaceae	14	34	4.84	15.14
Guagra	<i>Guapira graciliflora</i> (Mart. ex Schmidt) Lundell #	Nyctaginaceae	9	-	3.89	-
Hetbyr	Heteropterys byrsonimifolia A. Juss. #	Malpighiaceae	11	-	3.82	-
Myrvar	Myrcia variabilis DC. #	Myrtaceae	11	-	3.61	-
Ferdsp	<i>Ferdinandusa</i> sp. #	Rubiaceae	9	-	3.42	-
Andcuj	Andira cujabensis Benth. ♦	Fabaceae	5	11	3.32	6.81

To be continued ...

Table 1 – Continuation

Codes	Species	Families	A	D	IV	
Codes	species	Families	RTS	RAS	RTS	RAS
Roumon	<i>Roupala montana</i> Aubl.	Proteaceae	11	-	3.29	-
Aspmac	Aspidosperma macrocarpon Mart. 🔶	Apocynaceae	6	2	3.25	1.52
Chakap	<i>Chaunochiton kappleri</i> (Sagot ex Engl.) Ducke * #	Olacaceae	8	-	3.23	-
Fricin	<i>Fridericia cinnamomea</i> (DC.) L. G. Lohmann ♦	Bignoniaceae	6	1	2.40	0.59
Vocruf	Vochysia rufa Mart. 🔶	Vochysiaceae	5	2	2.20	1.57
Hymsti	<i>Hymenaea stigonocarpa</i> Mart. ex Hayne	Fabaceae	6	-	2.04	-
Strpse	Strychnos pseudoquina A. StHil.	Loganiaceae	2	-	1.96	-
Erigra	Eriotheca gracilipes (K. Schum.) A. Robyns	Malvaceae	4	-	1.95	-
Myrsp.	<i>Myrcia</i> sp.	Myrtaceae	5	-	1.77	-
Salcra	<i>Salacia crassifolia</i> (Mart. ex Schult.) G. Don	Celastraceae	3	-	1.65	-
Mezcra	<i>Mezilaurus crassiramea</i> (Meisn.) Taub. ex Mez	Lauraceae	3	-	1.64	-
Himart	<i>Himatanthus articulatus</i> (Vall) Woodson	Apocynaceae	4	-	1.58	-
Bowvir	Bowdichia virgilioides Kunth	Fabaceae	3	-	1.49	-
Eugpun	Eugenia punicifolia (Kunth) DC.	Myrtaceae	3	-	1.42	-
Lepdas	Leptolobium dasycarpum Vogel.	Fabaceae	3	-	1.40	-
Erysub	Erythroxylum suberosum A. StHil.	Erythroxylaceae	3	-	1.34	-
Buctom	<i>Terminalia corrugata</i> (Ducke) Gere & Boatwr.	Combretaceae	3	-	1.33	-
Rouind	<i>Rourea induta</i> Planch.	Connaraceae	3	-	1.30	-
Tacaur	<i>Tachigali aurea</i> Tul.	Fabaceae	2	-	1.22	-
Mouell	<i>Mouriri elliptica</i> Mart.	Melastomataceae	3	-	1.12	-
Carbra	Caryocar brasiliense Cambess.	Caryocaraceae	1	-	1.11	-
Tapgui	Tapirira guianensis Aubl. *	Anacardiaceae	2	-	1.07	-
Euggem	<i>Eugenia gemmiflora</i> O. Berg	Myrtaceae	3	-	1.02	-
Carcal	Cardiopetalum calophyllum Schltdl. *	Annonaceae	2	-	0.95	-
Plaret	Plathymenia reticulate Benth.	Fabaceae	2	-	0.92	-
Hanser	Handroanthus serratifolius (Vahl) S. Grose	Bignoniaceae	2	-	0.91	-
Micven	<i>Micropholis venulosa</i> (Mart. & Eichler) Pierre *	Sapotaceae	1	-	0.65	-
Lafpac	Lafoensia pacari A. StHil	Lythraceae	1	-	0.60	-
Dioser	Diospyros sericea A. DC.	Ebenaceae	1	-	0.51	-
Moupus	<i>Mouriri pusa</i> Gardner •	Melastomataceae	1	1	0.51	0.63

To be continued ...

Table 1 – Continuation

	. .		A	D I		V	
Codes	Species	Families	RTS	RAS	RTS	RAS	
Licbla	Licania blackii Prance	Chrysobalanaceae	1	-	0.50	-	
Hanspe	Hancornia speciosa Gomes 🔶	Apocynaceae	1	1	0.48	0.67	
Vissp	<i>Vismia</i> sp.	Hypericaceae	1	-	0.47	-	
Aspmul	Aspidosperma multiflorum A. DC	Apocynaceae	1	-	0.46	-	
Agobra	<i>Agonandra brasiliensis</i> Miers ex Benth. & Hook. f.	Opiliaceae	1	-	0.45	-	
Andver	Andira vermifuga (Mart.) Benth.	Fabaceae	1	-	0.44	-	
Anncor	Annona coriacea Mart.	Annonaceae	1	-	0.43	-	
Corell	<i>Cordiera elliptica</i> (Cham.) Kuntze	Rubiaceae	1	-	0.43	-	
Micalb	<i>Miconia albicans</i> (Sw.) Triana	Melastomataceae	1	-	0.43	-	
Kierub	Kielmeyera rubriflora Cambess. 🔺 †	Calophyllaceae	-	163	-	50.76	
Parcac	Parkia cachimboensis H. C. Hopkins 🔺 * †	Fabaceae	-	126	-	45.35	
Macrad	Macairea radula (Bonpl.) DC. 🔺 †	Melastomataceae	-	94	-	26.93	
Alcdis	Alchornea discolor Poepp. ▲ * †	Euphorbiaceae	-	59	-	23.37	
Norgui	Norantea guianensis Aubl. 🔺 ** †	Marcgraviaceae	-	59	-	22.46	
Simver	Simarouba versicolor A. StHil. 🔺 †	Simaroubaceae	-	38	-	13.53	
Pagthy	Pagamea cf. thyrsiflora Spruce ex Benth. ▲ †	Rubiaceae	-	25	-	11.71	
Dacmic	Dacryodes microcarpa Cuatrec. 🔺 †	Burseraceae	-	22	-	10.93	
Byrcra	<i>Byrsonima crassifolia</i> (L.) Kunth. †	Malpighiaceae	-	11	-	6.47	
Myrcit	<i>Myrcia</i> cf. <i>citrifolia</i> (Aubl.) Urb. †	Myrtaceae	-	12	-	5.54	
Chadum	<i>Chamaecrista dumalis</i> (Hoehne) H.S. Irwin & Barneby. †	Fabaceae	-	12	-	5.13	
Tacsub	<i>Tachigali subvelutina</i> (Benth.) Oliveira- Filho	Fabaceae	-	5	-	4.34	
Chrsp	Chrysophyllum sp.	Sapotaceae	-	11	-	4.09	
Ficmat	<i>Ficus</i> cf. <i>mathewsii</i> (Miq.) Miq. †	Moraceae	-	9	-	4.03	
Bredsp	Bredemeyera sp.	Polygalaceae	-	5	-	2.60	
Licape	<i>Leptobalanus apetalus</i> (E. Mey.) Sothers & Prance	Chrysobalanaceae	-	4	-	2.33	
Humbal	<i>Humiria balsamifera</i> (Aubl.) J.StHil. *	Humiriaceae	-	2	-	2.02	
Cybful	<i>Cybianthus</i> cf. <i>fulvopulverulentus</i> (Mez) G. Agostini	Primulaceae	-	3	-	1.83	
Ferchl	<i>Ferdinandusa</i> cf. <i>chlorantha</i> (Wedd.) Standl. *	Rubiaceae	-	3	-	1.82	
Vochae	Vochysia haenkeana Mart.	Vochysiaceae	-	2	-	0.88	
			-				

To be continued ...

Table 1 – Conclusion

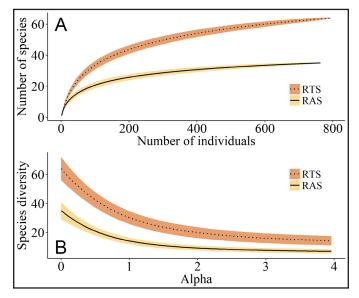
Codes	Species	Families	AD		IV	
	species	Failines	RTS	RAS	RTS	RAS
Mancae	Manihot caerulescens Pohl	Euphorbiaceae	-	1	-	0.61
Eryang	Erythroxylum cf. anguifugum Mart.	Erythroxylaceae	-	1	-	0.60
Total			796	764	300	300

Source: Authors (2021)

In where: RTS = rocky transition savanna in Ribeirão Cascalheira; RAS = rocky amazonian savanna in Nova Canaã do Norte; AD = Absolute Density (number of individuals per ha⁻¹) and IV = relative Importance Value; \blacksquare = highest IV in RTS; \blacktriangle = highest IV in RAS; * = species typical of forest formations; ** = rocky cerrado specialist species; \blacklozenge = species common to both RTS and RAS; # = indicator species of RTS; and † = indicator species of RAS.

Rarefaction curves (Figure 2A) confirmed the differences between the two communities, once estimated richness was higher in RST. Also, diversity profiles indicated greater diversity for RTS, regardless of the diversity index used (Figure 2B).

Figure 2 – Species rarefaction curves (A) and species diversity profiles in the Rényi exponential series (B) for the studied savanna communities on rocky outcrops in the state of Mato Grosso, Brazil



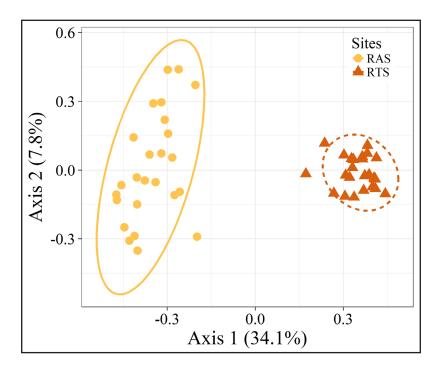
Source: Authors (2021)

In where: RTS = rocky transition savanna in Ribeirão Cascalheira; RAS = rocky amazonian savanna in Nova Canaã do Norte.

Ci. Fl., Santa Maria, v. 31, n. 3, p. 1383-1406, July/Sept. 2021

The two communities differed in species composition, with the PCoA forming two distinct groups (Figure 3), which were confirmed by ANOSIM (R = 0.97, p = 0.001). The contrast in the composition of the two communities was further reinforced by comparing the ten most important species for community structure (IV) in each community, with only *Anacardium occidentale* occurring on both lists (Table 2).

Figure 3 – Principal Coordinates Analysis of the composition and abundance of woody species studied in two savanna communities on rocky outcrops in the state of Mato Grosso, Brazil



Source: Authors (2021)

In where: RTS = rocky transition savanna in Ribeirão Cascalheira; RAS = rocky amazonian savanna in Nova Canaã do Norte.

Similarity in species composition of the two communities was also low, both

qualitatively (Sørensen's index - CS = 0.26) and quantitatively (Morisita's index - I_{M}

Ci. Fl., Santa Maria, v. 31, n. 3, p. 1383-1406, July/Sept. 2021

= 0.05). The similarity between RAS and the two other rocky savanna formations adjacent to the Cerrado-Amazon transition was consistently lower than that found between these formations and RTS (Table 3). The Indicator Species Analysis identified 22 indicator species (34.4% of total) for RTS and 13 indicator species (37.1% of total) for RAS (Monte Carlo: *p*< 0.001; Table 2). The other two rocky savanna communities located in the vicinity of the Cerrado-Amazon transition zone (Table 1: GOMES *et al.*, 2011; ABREU *et al.*, 2012) had greater species richness and were more diverse than RAS, but were quite similar to RTS for both parameters. Considering both Sørensen's index and Morisita's index, the two rocky savanna communities were more similar to RTS than to RAS (Table 3).

Sørensen's index (CS)								
		RTS *	RAS*	RNS #	RPS ▲			
	RTS *	1	0.26	0.49	0.35			
Morisita's index (I_{M})	RAS *	0.05	1	0.15	0.12			
	RNS #	0.52	0.15	1	0.60			
	RPS ▲	0.45	0.15	0.57	1			

Table 3 – Matrix of Sørensen and Morisita similarity indices for compared savanna communities on rocky outcrops in the states of Mato Grosso and Goiás, Brazil

Source: Authors (2021

In where: RTS = rocky transition savanna in Ribeirão Cascalheira; RAS = rocky amazonian savanna in Nova Canaã do Norte; RNS = rocky savanna in Nova Xavantina; RPS = rocky savanna in Piranhas; * Present study; # Gomes *et al.* (2011); Abreu *et al.* (2012).

Soils of the two communities were identified as Litholic Neosols that are poorly drained, dystrophic, alic, extremely acidic and sandy, and with low nutrient concentrations (Table 4).

Variables		RTS			RAS			
Variables	VIF	Mean	SD	Median	Mean	SD	Median	
K (mg/dm³)	2.57	0.08	0.03	0.07	0.09	0.05	0.07	
S (mg/dm³)	3.43	2.48	1.09	2.00	4.98	2.08	5.00	
Cu (mg/dm³)	1.45	0.78	0.40	0.80	0.52	0.22	0.60	
Sat. Al%	7.40	55.35	10.00	56.82	78.00	9.03	81.08	
Sand%	4.98	85.60	1.68	86.00	88.48	1.12	89.00	
P (mg/dm³)	2.40	2.44	1.56	2.10	4.17	4.76	2.70	
Ca (cmol _c /dm ⁻³)	2.78	0.23	0.05	0.20	0.39	0.33	0.20	
B (mg/dm³)	1.20	0.22	0.05	0.23	0.21	0.04	0.23	
Fe (mg/dm³)	3.22	110.52	44.70	105.00	22.36	11.36	18.50	
Zn (mg/dm³)	3.75	0.67	0.63	0.30	1.81	2.22	0.90	
Na (cmol _c /dm ⁻³)	1.65	13.72	1.37	14.00	15.12	1.24	15.00	
Sat. Base %	6.74	13.29	4.58	13.05	4.50	1.44	4.55	
Silt %	3.17	4.44	0.50	4.00	4.56	0.71	4.00	
Mg (mg/dm³)	>10	0.13	0.05	0.10	0.19	0.14	0.10	
Al (cmolc/dm³)	>10	0.57	0.17	0.50	2.22	0.72	2.30	
H+Al (cmolc/dm³)	>10	3.58	1.11	3.50	15.48	7.64	13.90	
Organic matter (g/dm³)	>10	1.90	0.51	1.80	7.92	4.84	6.80	
Mn (mg/dm³)	>10	1.14	1.12	0.80	7.42	7.40	4.20	
CEC	>10	4.08	1.09	3.93	16.22	8.06	14.33	
рН	>10	3.82	0.18	3.90	2.98	0.22	3.00	
Clay %	>10	9.96	1.21	10.00	6.96	0.61	7.00	

Table 4 – Physical-chemical properties of the soil of the studied savanna communities on rocky outcrops in the state of Mato Grosso, Brazil

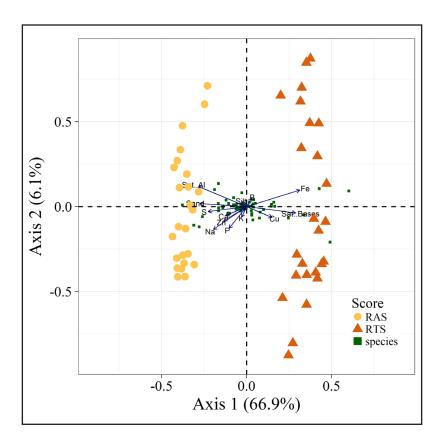
Source: Authors (2021)

In where: RTS = rocky transition savanna in Ribeirão Cascalheira; RAS = rocky amazonian savanna in Nova Canaã do Norte; Sat. Al % = aluminum saturation; Sat. Base = base saturation; CEC = cation exchange capacity; SD = Standard Deviation; VIF = Variance Inflation Factor.

The first two axes of the RDA explained 66.9% and 6.1% variation, respectively, in the species composition and environment (Figure 4; $F_{(13, 36)} = 2.47$, p = 0.001). The first axis indicated associations of floristic composition with both chemical variables (e.g., higher Base Saturation and Iron content in RTS and higher Aluminum Saturation and Sulfur content in RAS) and particle size variables (e.g., sandier soils in RAS).

Ci. Fl., Santa Maria, v. 31, n. 3, p. 1383-1406, July/Sept. 2021

Figure 4 – Redundancy Analysis of the composition and abundance of the woody species and soil physical and-chemical properties for the studied savanna communities on rocky outcrops in the state of Mato Grosso, Brazil



Source: Authors (2021)

In where: RTS = rocky transition savanna in Ribeirão Cascalheira; RAS = rocky amazonian savanna in Nova Canaã do Norte.

4 DISCUSSIONS

One important finding of the present study was the low species richness and diversity of RAS (n=35), which were not only lower than those of RTS (n=64), but also lower than those of the other Cerrado savanna communities. From 61 to 84 species have been recorded in rocky cerrado communities in the state of Goiás (SANTOS; PINTO; LENZA, 2012), while 71 have been recorded in the state of Mato Grosso (GOMES *et al.*, 2011). All of these values are similar to that recorded for RTS in the

present study, but higher than the number recorded for RAS. Amazonian savannas typically have lower species richness than savanna formations of the Cerrado (RATTER; BRIDGEWATER; RIBEIRO, 2003; ROCHA; NETO, 2019). It is possible that humidity, geographical isolation, edaphic properties, and in particular, higher concentrations of sand, may be influencing the distinction of the floristic component, once sandy areas usually have fewer species and only two species are predominantly covering more than 50% of the shrub stratum. Indeed, our RAS results are in accordance with this information due to the higher representativeness of *Kielmeyera rubriflora* and *Parkia cachimboensis*, regarding density and importance value (IV) (ROCHA; NETO, 2019).

The limited similarity in species composition between the two studied sites RTS and RAS, in both qualitative (Sørensen= 0.26) and quantitative terms (Morisita = 0.05), is among the lowest recorded between woody communities in the Cerrado savanna. Values of Sørensen's index for comparisons of rocky cerrado savannas in Brazil ranged from 0.25 to 0.42 (PINTO; LENZA; PINTO, 2009). Comparing ten rocky savanna communities in the state of Goiás, Santos, Pinto and Lenza (2012) recorded values for this index ranging from 0.18 to 0.71, while scores for Czekanowski's quantitative index ranged from 0.06 to 0.50. Gomes et al. (2011) reported high values for both Sørensen's (0.75) and Morisita's (0.73) indices in a comparative study of typical and rocky cerrado in Mato Grosso. The comparisons made with two other sites, representing rocky cerrado in the proximity of the Amazon-Cerrado transition zone (GOMES et al., 2011; ABREU et al., 2012) also revealed much greater similarity with RTS than with RAS. These results combined with the high number of indicator species for each community (about a third of the species are indicators for one or the other of the two communities) suggest that RAS is quite distinct from the rocky savannas in both the transition zone and on the Central Brazilian Plateau.

The present study also documented a clear difference in species composition between Amazonian savannas and cerrado *sensu stricto*. This finding is consistent with what has been reported for communities of these vegetation types located on

Ci. Fl., Santa Maria, v. 31, n. 3, p. 1383-1406, July/Sept. 2021

deep soils with no rocky substrate (RATTER; BRIDGEWATER; RIBEIRO, 2003), although the present study is the first to systematically compare communities associated with rocky outcrops. On a broader scale, Amazonian savannas appear to be more similar to each another than to Cerrado savanna formations (RATTER; BRIDGEWATER; RIBEIRO, 2003). Amazonian savannas located in the southern Amazon Basin — Humaitá and Alter do Chão — have a greater affinity, in terms of species composition, for Cerrado savannas of central Brazil than for savannas in the northern Amazonian Basin in the states of Amapá and Roraima (RATTER; BRIDGEWATER; RIBEIRO, 2003). The unique characteristic of Amazonian savannas, rocky or otherwise, appear to be more accentuated in communities located in the central portion of the basin (i.e., RAS), and much less evident in savannas located within or adjacent to the Amazon-Cerrado transition zone (i.e., RTS).

Other studies of savannas on rocky outcrops (referred to as *rupestrian fields* by many authors) reported that closer areas have greater floristic similarity than more distant areas with the same lithology, and attributed this difference to edaphoclimatic factors, geographic distance and the number of microhabitats existing in outcrops (MESSIAS *et al.*, 2012). Thus, geographical distance seems to promote floristic dissimilarity between savannas located in the interior of the Amazon and those near or in the transition between the Cerrado and the Amazon. In addition, the low similarity between the rocky transition savanna (RTS) and rocky amazonian savanna (RAS) indicates high beta diversity conditioned by the occurrence of environmental heterogeneity due to chemical and physical variation in the soil (MESSIAS *et al.*, 2012).

Despite the similarities between the two study areas in terms of their elevation and underlying substrate, the marked distinctions in their species composition support the classification of RAS as an amazonian savanna due to the presence of woody species typical of both biomes, Cerrado (e.g., *Kielmeyera rubriflora*) and Amazon, such as *Parkia cachimboensis*, *Alchornea discolor*, *Pagamea* cf. *Thyrsiflora* and *Dacryodes microcarpa*, which were present at high densities and structurally important (high IV

Ci. Fl., Santa Maria, v. 31, n. 3, p. 1383-1406, July/Sept. 2021

values) in RAS. These four species were not recorded by Santos, Pinto and Lenza (2012) in a broader study on ten rocky cerrado communities, nor at any location studied in Mato Grosso (GOMES *et al.*, 2011; ABADIA *et al.*, 2018). *Parkia cachimboensis* is found in isolated enclaves of savanna in the Brazilian Amazon Basin, and is thus considered typical of savanna enclaves (ZAPPI *et al.*, 2011), as confirmed in the present study. *Norantea guianensis* is considered a specialist species that is found exclusively in rocky cerrado of central Brazil (ABADIA *et al.*, 2018). The occurrence of this species in the rocky Amazonian savanna of the present study expands its known distribution to include the interior of the Amazon and confirms its occurrence in rocky habitats in the Amazon.

The evident floristic distinction between RTS and RAS was also determined by soil properties, since the first axis of the Redundancy Analysis, using only local edaphic variables, explained about two thirds of the floristic variation between the two communities. This first axis indicated associations of floristic composition with both chemical (e.g., Base Saturation and Iron in RTS - Aluminum Saturation and Sulfur in RAS) and particle size (e.g., Sand in RAS) variables. In communities from cerrado *sensu stricto*, the physical and chemical properties of the soil may contribute to distinctions in species composition between different sites, even when they are located within the same local area (ABREU *et al.*, 2012; ABADIA *et al.*, 2018). Thus, it can be concluded that the differences in species composition found here between the two study sites can also be explained, in part, by local edaphic conditions.

5 CONCLUSIONS

The present study revealed an evident floristic distinction between the two studied communities, reflected in low values of similarity and high numbers of indicator species for each community. Species richness and diversity were shown to be low in the enclave of rocky amazonian savanna (RAS) compared to the rocky transition savanna (RTS). From the floristic point of view, the cerrado enclave in the

Ci. Fl., Santa Maria, v. 31, n. 3, p. 1383-1406, July/Sept. 2021

Amazon has species in common to both the Cerrado and the Amazon. The few species shared between the areas, and typical of the Cerrado biome in RAS (e.g., Kielmeyera *rubriflora*), can be considered historical remnants of vegetation that were widely distributed in the past when climatic conditions were drier and more favorable to the cerrado vegetation. This study demonstrated that the soils of the two communities lack nutrients, and that soil characteristics are associated with floristic differences. This study also suggests the effect of distance and geographic isolation, as well as the influence of the adjacent flora in the landscape on the richness and composition of species in natural fragments of rocky savannas located in the Amazon, in Cerrado and in the transition zone between them. However, we suggest conducting new studies including other environmental parameters and with a larger number of sites, particularly in the scattered rocky savannas in the Amazon, where there are still few studies. Thus, the environmental, spatial, and floristic effects suggested in the present study, can be evaluated on a larger geographical scale. Such efforts would increase the knowledge about the savanna flora of the Amazon, the transition inselbergs, and the factors that determine the occurrence of savanna formations on rocky outcrops in this ecologically complex region between the Cerrado and Amazon biomes.

ACKNOWLEDGMENTS

This work was financeb by Coordenação de pessoal de Nível Superior – Brazil (CAPES) – Finance Code 001. We are grateful to Graduate Program in Amazon Biodiversity and Agrosystems, State University of Mato Grosso (UNEMAT), to Paraná State Energy Company (COPEL) for authorizing this work in a permanent preservation area in the contiguity of Colider Hydroelectric Power Plant located in the municipalities of Nova Canãa do Norte and Colider, MT; to Herbarium of the Southern Amazon (HERBAM), to UNEMAT, Alta Floresta Campus, MT, to Herbarium of Nova Xavantina, UNEMAT, Nova Xavantina Campus, MT (NX); to Josias Oliveira dos Santos for helping with statistical tests and data interpretation, Mônica Forsthofer for helping us in the field and all the colleagues who contributed to this study through their valuable criticisms and suggestions.

REFERENCES

ABADIA, A. C. *et al*. Savannas on two different substrates in Brazil have a similar species diversity, but distinct edaphic conditions and species composition. **Brazilian Journal of Botany**, São Paulo, v. 41, n. 1, p. 57-64, maio 2018.

ABREU, M. A. *et al.* Influence of edaphic variables on the floristic composition and structure of the tree-shrub vegetation in typical and rocky outcrop cerrado areas in Serra Negra, Goiás State, Brazil. **Brazilian Journal of Botany**, São Paulo, v. 35, n. 3, p. 259-272, 2012.

ALVARES, C. A. *et al*. Köppen's climate classification map for Brazil. **Meteorologische Zeitschrift**, Berlin, v. 22, n. 6, p. 711-728, dez. 2013.

ANGIOSPERM PHYLOGENY GROUP. Angiosperm Phylogeny Group. An update of the Angiosperm Phylogeny Group classification for the orders and families of flowering plants: APG IV. **Botanical Journal of the Linnean Society**, London, v. 181, n. 1, p. 1-20, 2016.

BERNASCONI, P. *et al.* **Avaliação ambiental integrada**: Território Portal da Amazônia. 1. ed. Alta Floresta: Instituto Centro de Vida, 2009. 108 p.

BROWER, J. E.; ZAR, J. H. **Field and laboratory methods for general ecology**. 2nd ed. Dubuque: Wm. C. Brown Publishers, 1984. 226 p.

CLARKE, K. R.; WARWICK, R. M. Similarity-based testing for community pattern: the two-way layout with no replication. **Marine Biology**, Berlin, v. 118, n. 1 p. 167-176, 1994.

DUFRÊNE, M.; LEGENDRE, P. Species assemblages and indicator species: the need for a flexible asymmetrical approach. **Ecological Monographs**, Hoboken, v. 67, n. 3, p. 345-366, 1997.

GOMES, L. *et al*. Comparações florísticas e estruturais entre duas comunidades lenhosas de cerrado típico e cerrado rupestre, Mato Grosso, Brasil. **Acta Botanica Brasilica**, Feira de Santana, v. 25, n. 4, p. 866-876, out./dez. 2011.

GOTELLI, N. J.; COLWELL, R. K. Quantifying biodiversity procedures and pitfalls in the measurement and comparison of species richness. **Ecology Letters**, Oxford, v. 4, n. 4, p. 379-391, 2001.

JARDIM BOTÂNICO DO RIO DE JANEIRO. **Flora do Brasil**: Lista de espécies da flora do Brasil. Rio de Janeiro, 2019. Disponível em: http://floradobrasil.jbrj.gov.br. Acesso em: 08 fev. 2019.

LEGENDRE, P.; BORCARD, D.; ROBERST, D. W. Variation partitioning involving orthogonal spatial eigenfunction submodels. **Ecology**, [*s. l*.], v. 93, n. 5, p. 1234-1240, 2012.

LEGENDRE, P.; LEGENDRE, L. Numerical ecology. 3rd ed. Oxford: Elsevier, 2012. 1006 p.

MAGURRAN, A. E. **Medindo a diversidade biológica**. Curitiba: Editora Universidade Federal do Paraná, 2011. 261 p.

MCCUNE, B.; MEFFORD, M. J. **PC-ORD**. Multivariate Analysis of Ecological Data. Version 6.07. Gleneden Beach: MjM Software, 2011.

Ci. Fl., Santa Maria, v. 31, n. 3, p. 1383-1406, July/Sept. 2021

MESSIAS, M. C. T. B. *et al*. Fitossociologia de campos rupestres quartzíticos e ferruginosos no Quadrilátero Ferrífero, Minas Gerais. **Acta Botanica Brasilica**, Porto Alegre, v. 26, n. 1, p. 230-2142, 2012.

MORO, F. M.; MARTINS, F. R. Métodos de levantamento do componente arbóreo-arbustivo. *In*: FELFILI, J. M. *et al*. (ed.). **Fitossociologia no Brasil**: métodos e estudos de casos. Viçosa, MG: UFV, 2011. p. 556.

MUELLER-DOMBOIS, D.; ELLENBERG, H. **Aims and methods of vegetation ecology**. New York: John Wiley and Sons, 1974. 547 p.

NAIMI, B. *et al*. Where is positional uncertainty a problem for species distribution modelling. **Ecography**, Copenhagen, v. 37, n. 2, p. 191-203, 2014.

OKSANEN, J. *et al*. **Vegan**: Community Ecology Package. R package version 2.5-1. [*S. l.: s. n.*], 2018. Available from: https://CRAN.R-project.org/package=vegan. Access: 03 mar. 2021.

PINTO, J. R. R.; LENZA, E.; PINTO, A. S. Composição florística e estrutura da vegetação arbustivoarbórea em um cerrado rupestre, Cocalzinho de Goiás, Goiás. **Revista Brasileira de Botânica**, São Paulo, v. 32, n. 1, p. 23-32, jan./mar. 2009.

POREMBSKI, S.; SILVEIRA, F. A. O.; FIEDLER, P. L. Worldwide destruction of inselbergs and related rock outcrops threatens a unique ecosystem. **Biodiversity and Conservation**, London, v. 25, p. 2827-2830, set. 2016.

R CORE TEAM. **R**: a language and environment for statistical computing. Version 3.1.0. Vienna: R Foundation for Statistical Computing, 2018. Available from: https://www.R-project.org/. Access: 03 mar. 2021.

RATTER, J. A.; BRIDGEWATER, S.; RIBEIRO, J. F. Analysis of the floristic composition of the Brazilian cerrado vegetation III: comparison of the woody vegetation of 376 areas. **Endinburgh Journal of Botany**, [s. *l*.], v. 60, n. 1, p. 57-109, mar. 2003.

ROCHA, A. E. S.; NETO, S. V. C. Florística e fitossociologia do estrato herbáceo/arbustivo em 19 áreas de savanas amazônicas, Brasil. **Boletim do Museu Paraense Emílio Goeldi**, Belém, v. 14, n. 1, p. 159-181, 2019.

SANTOS, H. G. et al. **Sistema brasileiro de classificação de solos**. 5. ed. Brasília, DF: Embrapa, 2018. 356 p.

SANTOS, T. R. R.; PINTO, J. R. R.; LENZA, E. Floristic relationships of the woody component in rocky outcrops savanna areas in Central Brazil. **Flora**, [*s*. *l*.], v. 207, n. 7, p. 541-550, jul. 2012.

SHEPHERD, J. **FITOPAC 2.1**. Campinas: Departamento de Biologia Vegetal, Universidade Estadual de Campinas, 2009.

TÓTHMÉRÉSZ, B. Comparison of different methods for diversity ordering. **Journal of Vegetation Science**, Knivsta, v. 6, n. 2, p. 283-290, 1995.

ZAPPI, D. C. *et al.* Plantas vasculares da região do Parque Estadual Cristalino, Norte de Mato Grosso, Brasil. **Acta Amazonica**, Manaus, v. 41, n. 1, p. 29-38, mar. 2011.

Ci. Fl., Santa Maria, v. 31, n. 3, p. 1383-1406, July/Sept. 2021

Authorship Contribution

1 – Marcos José Gomes Pessoa

Biologist, MSc., Doctoral Candidate https://orcid.org/0000-0001-7424-2449 • marcos-af@hotmail.com Contribution: Conceptualization, Formal Analysis, Investigation, Methodology, Validation, Visualization, Writing – original draft, Writing – review & editing

2 – Leonardo Maracahipes-Santos

Biologist, Dr., Researcher

https://orcid.org/0000-0002-8402-1399 • maracahipesbio@gmail.com Contribution: Conceptualization, Formal Analysis, Investigation, Methodology, Validation, Visualization, Writing – original draft, Writing – review & editing

3 – Ana Clara Abadia

Biologist, Dr.

https://orcid.org/0000-0002-2773-8588 • claraabadia@hotmail.com Contribution: Conceptualization, Formal Analysis, Investigation, Methodology, Validation, Visualization, Writing – original draft, Writing – review & editing

4 – Bianca de Oliveira

Biologist, MSc. https://orcid.org/0000-0001-8792-0122 • biancadeoliveira89@gmail.com Contribution: Investigation, Methodology, Writing – original draft

5 – Ivone Vieira da Silva

Biologist, Dr., Professor https://orcid.org/0000-0003-0281-0608 • ivibot@hotmail.com Contribution: Conceptualization, Investigation, Methodology, Writing – original draft

6 – Eddie Lenza

Biologist, Dr., Professor

https://orcid.org/0000-0001-9139-5949 • eddielenza@yahoo.com.br

Contribution: Conceptualization, Formal Analysis, Funding acquisition, Investigation, Methodology, Project administration, Resources, Supervision, Validation, Visualization, Writing – original draft, Writing – review & editing

How to quote this article

Pessoa, M. J. G.; Maracahipes-Santos, L.; Abadia, A. C.; Oliveira, B.; Silva, I. V.; Lenza, E. Floristic composition, diversity and edaphic effects in two rocky savanna communities in the Amazon and Cerrado, Brazil. Ciência Florestal, Santa Maria, v. 31, n. 3, p. 1383-1406, 2021. DOI 10.5902/1980509841937. Available from: https://doi.org/10.5902/1980509841937. Accessed: xx abbreviated-month. 2021.