

UvA-DARE (Digital Academic Repository)

Spatial	opportu	nities of	exhibition	centers:	Explaining	path-depen	idencies in
Amster	dam, Fr	ankfurt,	Munich an	d Milan		•	

Vermeulen, R.

Publication date 2013

Link to publication

Citation for published version (APA):

Vermeulen, R. (2013). Spatial opportunities of exhibition centers: Explaining path-dependencies in Amsterdam, Frankfurt, Munich and Milan. [Thesis, fully internal, Universiteit van Amsterdam].

General rights

It is not permitted to download or to forward/distribute the text or part of it without the consent of the author(s) and/or copyright holder(s), other than for strictly personal, individual use, unless the work is under an open content license (like Creative Commons).

Disclaimer/Complaints regulations

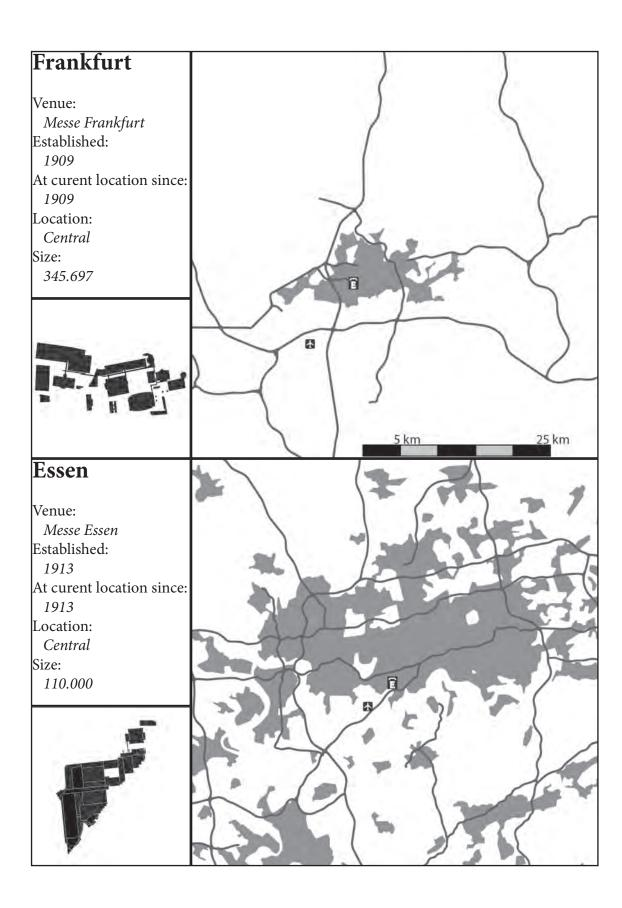
If you believe that digital publication of certain material infringes any of your rights or (privacy) interests, please let the Library know, stating your reasons. In case of a legitimate complaint, the Library will make the material inaccessible and/or remove it from the website. Please Ask the Library: https://uba.uva.nl/en/contact, or a letter to: Library of the University of Amsterdam, Secretariat, Singel 425, 1012 WP Amsterdam, The Netherlands. You will be contacted as soon as possible.

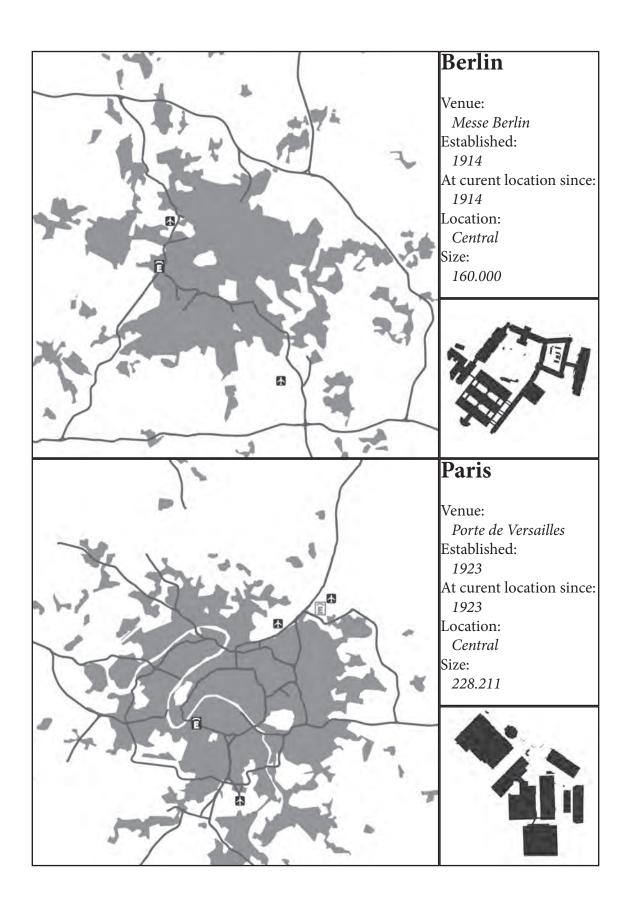
UvA-DARE is a service provided by the library of the University of Amsterdam (https://dare.uva.nl)

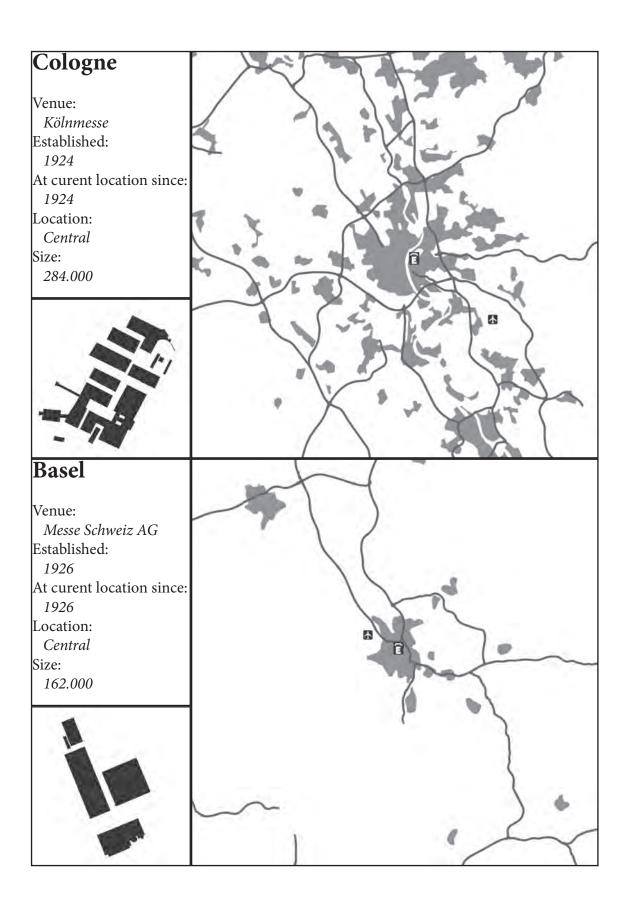
APPENDIX C

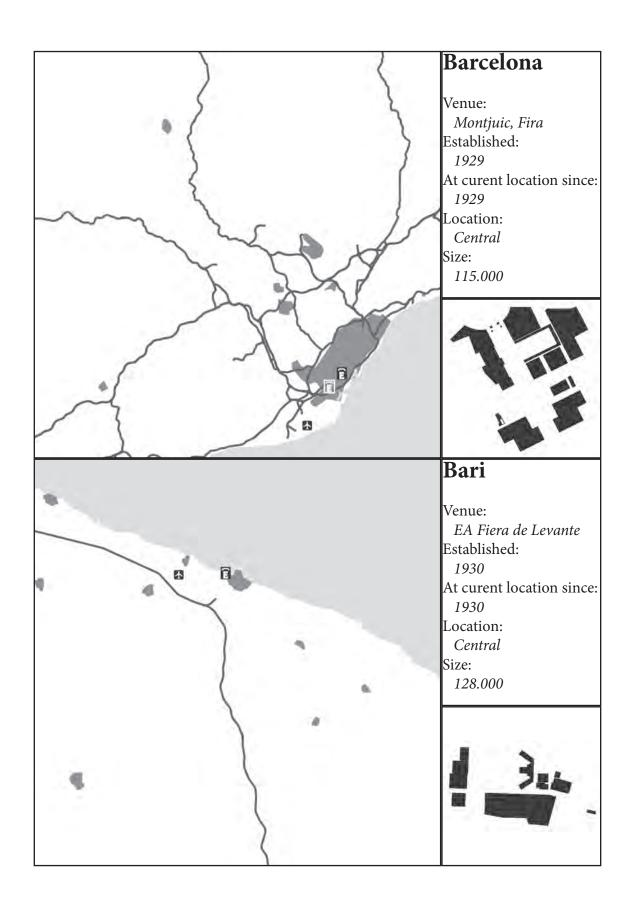
Overview of exhibition center locations

The following pages provide background information on the 34 exhibition centers that were under scrutiny in Chapter 1. For each facility information is provided on its name, year of establishment, year the current facility opened, size (according to UFI, 2012), and relative location within the urban region. To illustrate this last variable, a regional map is provided placing each venue in relation to the urban fabric, highway-system and airports. The maps are based on data provided by the open-source *openstreetmap.org* that provides geographical data. The information from this website was then adapted with desktop-software into the subsequent maps. A legend for these maps is provided at the end of the appendix. All maps are drawn on the scale included in the map of the Frankfurt region. Finally, a floor plan is provided for each facility. An analysis of these data is provided in Chapter 1.









Brussels

Venue:

Brussels Expo

Established:

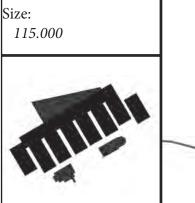
1935

At curent location since:

1935

Location:

Central





Zaragoza

Venue:

Feria de Zaragoza

Established:

1941

At curent location since:

1941

Location:

Peripheral

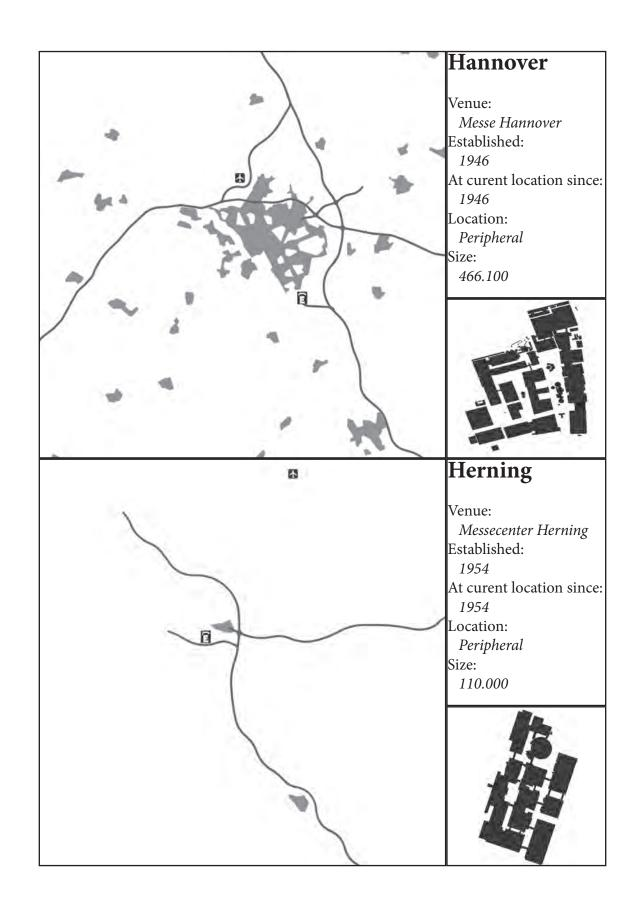
Size:

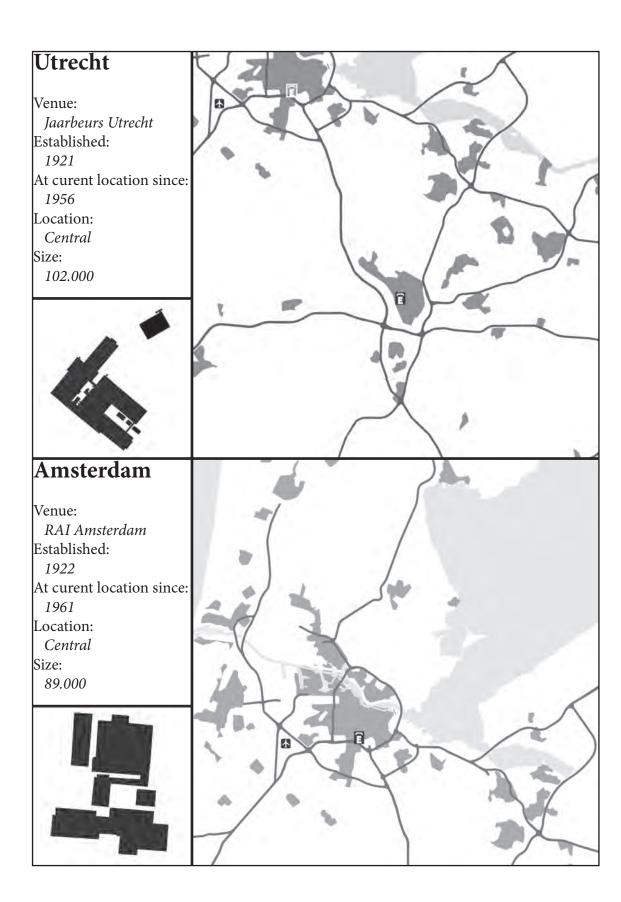
120.000

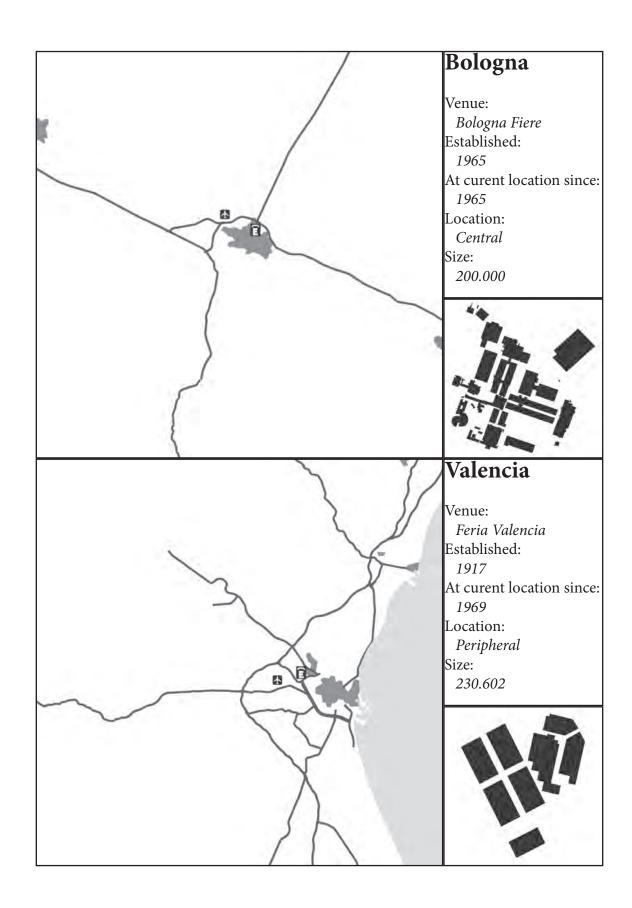


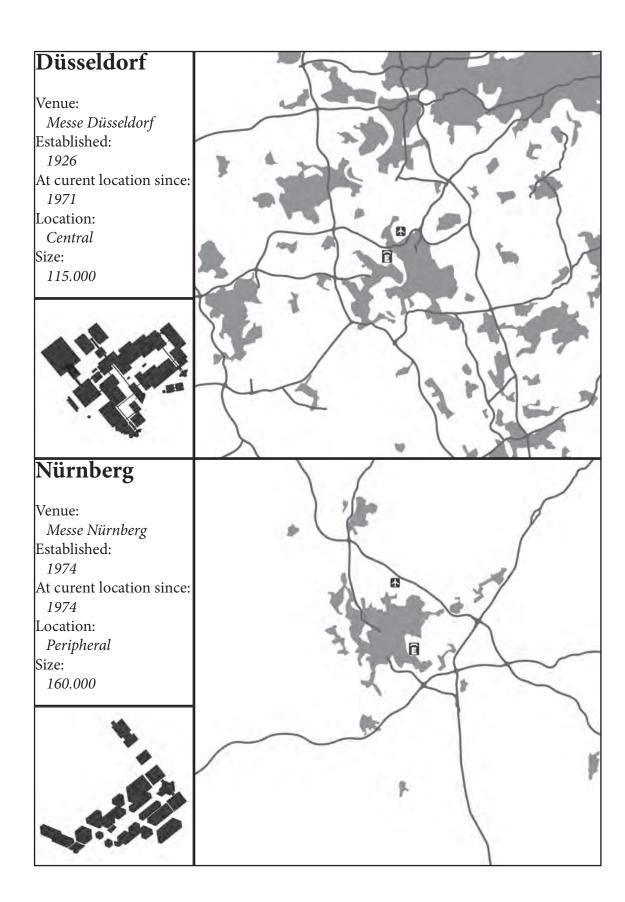


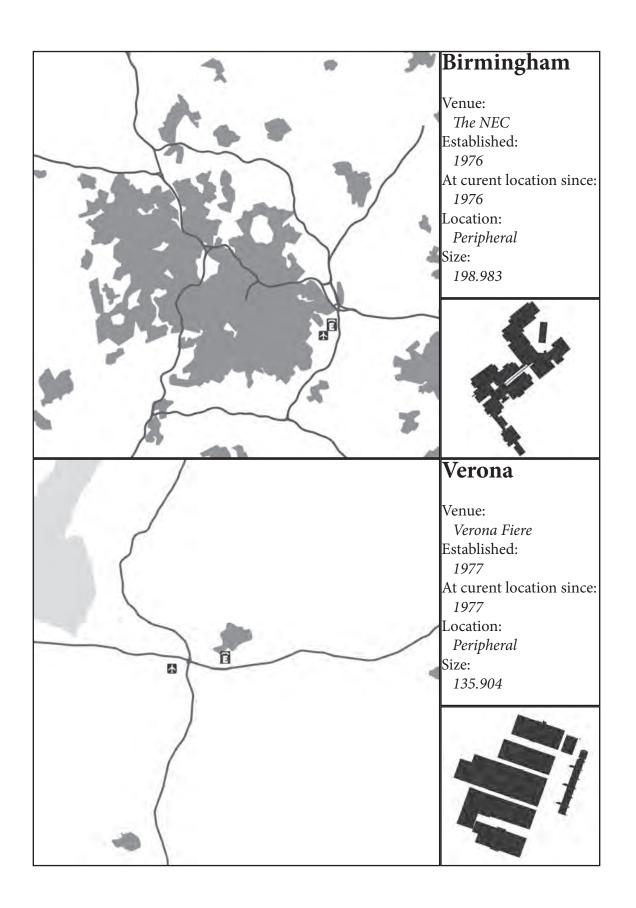




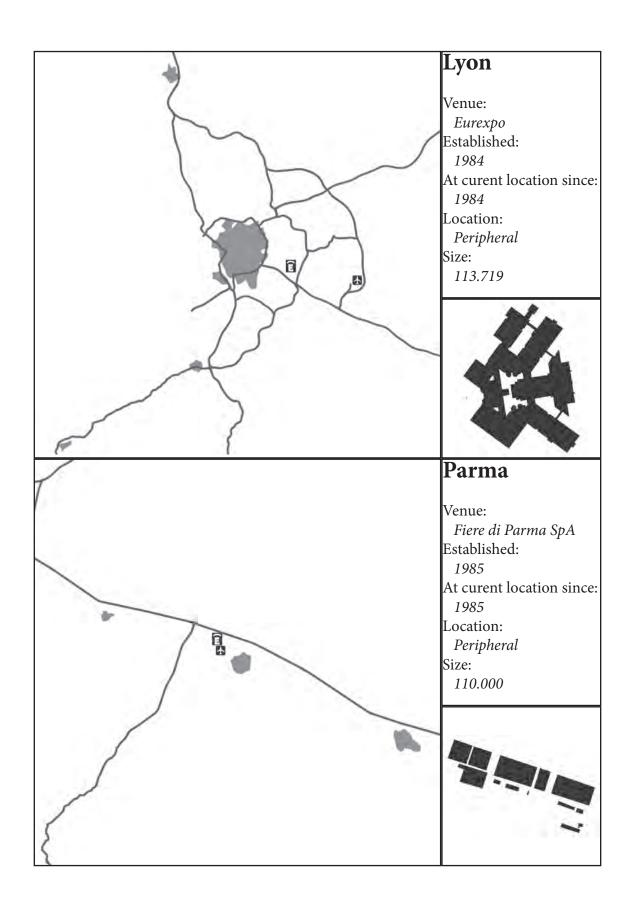








Geneva Venue: Palexpo Geneva Established: 1926 At curent location since: 1981 Location: Peripheral Size: 102.470 Paris Venue: Paris Nord Villepinte Established: 1982 At curent location since: 1982 Location: Peripheral Size: 241.582



Madrid

Venue:

Feria de Madrid

Established:

1991

At curent location since:

1991

Location:

Peripheral

Size:

200.000





Leipzig

Venue:

Leipziger Messe

Established:

1920

At curent location since:

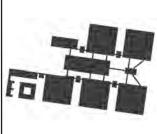
1996

Location:

Peripheral

Size:

101.200







Rimini

Venue:

Rimini Fiera

Established:

1968

At curent location since:

2001

Location:

Peripheral

Size:

109.000



Bilbao

Venue:

Bilbao Exhib. Center

Established:

2004

At curent location since:

2004

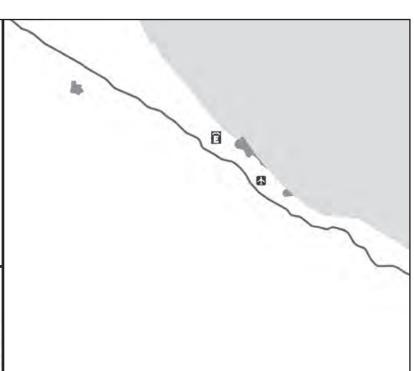
Location:

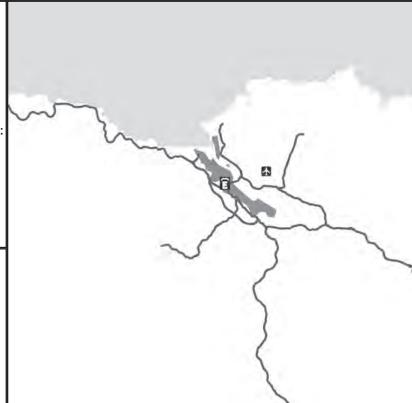
Central

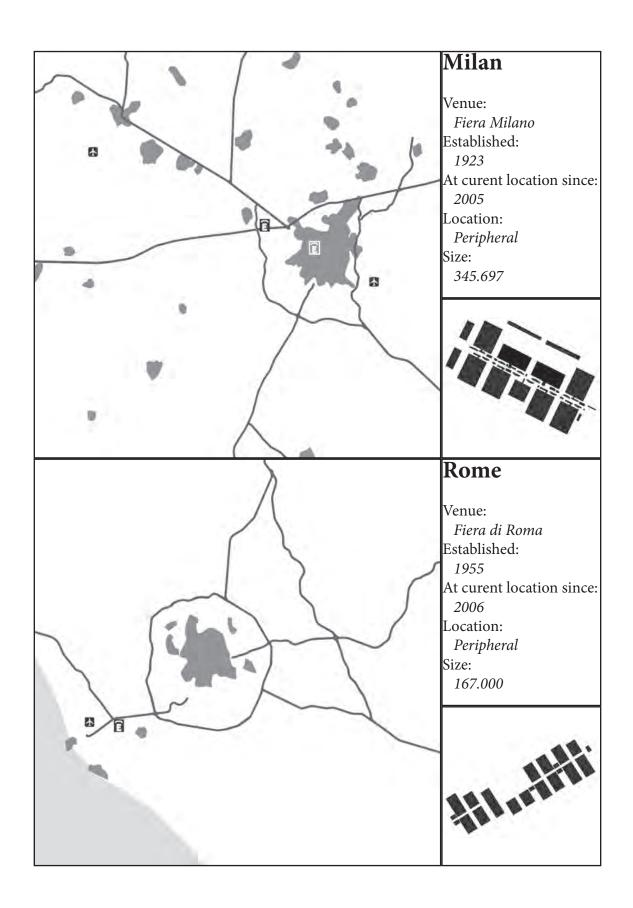
Size:

108.000









Barcelona Venue: Gran Via Venue Established: 2007 At curent location since: 2007 Location: Peripheral Size: 205.000 Stuttgart Venue: Messe Stuttgart Established: 1939 At curent location since: 2007 Location: Peripheral Size: 105.200



Urban areas



Exhibition center



Water



Other exhibition center in area





Airport