https://doi.org/10.1051/shsconf/20185801025

Multi-use of the sea: from research to practice

Joanna Przedrzymirska¹, Jacek Zaucha¹, Daniel Depellgrin², Rhona Fairgrieve³, Andronikos Kafas³, Helena Maria Gregório Pina Calado⁴, Marta Horta de Sousa Vergílio⁵, Mario Cana Varona⁶, Marija Lazić¹, Angela Schultz-Zehden⁷, Ivana Lukic⁷, Eva Papaioannou⁸, Martina Bocci⁹, Rianne Läkamp¹⁰, Ioannis Giannelos¹⁰, Aneta Kovacheva¹⁰, and Bela Buck¹¹

Abstract. The increasing demand for ocean resources exerts an increasing pressure on the use of ocean space across all European Sea Basins. This underlines issues of compatibility (or conflicts) between different maritime uses as well as between economic activities and environmental The idea of multi-use (MU), as a guiding concept for efficient allocation of compatible activities in the same marine space, can increase spatial efficiency and at the same time provide socio-economic and environmental benefits. However, its transition from a concept to real-world development is facing several barriers. Based on analysis of five European sea basins done under the Horizon 2020 MUSES project (Multi-Use in European Seas), this paper aims to clarify the concept of MU by discussing: 1) the definition in the literature and practice so far, and; 2) how existing regulatory and planning regimes are supporting and challenging the development of several MUs (considered as the most promising). The analytical methodology developed for the MUSES project relied on data collected via desk research and semi structured interviews with key stakeholders (e.g. industry, regulators), over the period of seven months. The semi-quantitative analysis of data conducted, identified the commonalities and differences among countries in respect to each of the analyzed MUs. The paper points out priorities for the MU development in different sea basins and recommends initial steps to overcome existing barriers, whilst maximizing local benefits. This paper is a starting point towards a broader scientific debate on: (i) what could be the role of management policies (like for instance maritime spatial planning - MSP) in supporting and fostering MU concept development, (ii) what are technical and technological challenges for technically advanced MUs, (iii) how of MUs concept (e.g. benefits for local economies, positive impacts on environment) could be enhanced.

Acknowledgement

Analyses presented in this paper were financed by the European Union's Horizon 2020 research and innovation programme under Grant Agreement no 727451. The authors would like to thank the MUSES project consortium and all project partners for their valuable contributions to the project. The MUSES project is funded by the EU Framework Programme for Research and Innovation Horizon 2020. Grant number: 727451. More information can be found at https://muses-project.eu/.

¹The Maritime Institute in Gdansk, Długi Targ 41/42, 80-830 Gdańsk, Poland

² CNR - National Research Council of Italy, ISMAR - Institute of Marine Sciences Arsenale - Tesa 104, Castello 2737/F, I-30122 Venice, Italy

³Marine Scotland Science, 375 Victoria Road, Aberdeen, AB11 9DB, Scotland, UK

⁴MARE – Marine and Environmental Sciences Centre; FCT - University of the Azores, 9501-801 Ponta Delgada, Azores,

⁵CIBIO – Research Centre in Biodiversity and Genetic Resources/InBIO – Associate Laboratory; University of the Azores, 9501-801 Ponta Delgada, Azores, Portugal.

⁶University of the Azores, 9501-801 Ponta Delgada, Azores, Portugal.

⁷SUBMARINER Network for Blue Growth EEIG, Kärntener Str. 20, DE–10827 Berlin, Germany

⁸University of Dundee, Nethergate, Dundee DD1 4HN, United Kingdom

⁹ Thetis SpA, Castello 2737/f, 30122 Venice, Italy

¹⁰Ecorys Nederland, Watermanweg 44, 3067 GG Rotterdam, The Netherlands

¹¹Am Handelshafen 12, 27570 Bremerhaven, Germany

1. Introduction

Multi-use (MU) at the sea is a relatively new research topic that has emerged from three distinctive sources. The first one is research and innovation, that prompts out development of new technologies offering novel ways of exploitation of sea resources and improvement of its conservation measures. Several research projects [1] have been conducted e.g. to investigate the possibility of establishing multi-purpose off-shore platforms, serving needs of off-shore energy production, mariculture or sea tourism and even regular navigation. Some combinations have been researched even more extensively such as off-shore wind energy and aquaculture and substantial documentation exists in this field (e.g. [2], [3]). The second source is business itself, e.g. tourism in the Mediterranean region considering new opportunities such as pescatourism [4] or underwater culture heritage. This provides possibilities for combinations such as tourism and fishery or tourism and protection of underwater artifacts. The third source is scarcity of space. The emergence of maritime spatial planning [5-13] made it evident that marine space is not abundant and it should be treated as a scarce resource [14]. Therefore, MSP urges for sparing use of the sea space [15] and MU is among the considered solutions. Some scholars see MU as an analogue to the economies of scales that drive terrestrial spatial development[16].

2. The essence of Multi-Use

The discussions and developments of MU of marine resources in the political and academic arena have generated a variety of terms to describe the context. Each nomenclature is trying to capture and convey important information about the particularities of their investigated scenario. As a result many differing terms have emerged during the last 15 years for the same concept idea: co- and translocation, multi- and multi-functional use, co-use, secondary and additional use and coexistence to name a few.

The information conveyed by these terms can cover every dimension from legal and business relationships of users to even temporal and physical aspects of the multi-use relationship.

According to a definition elaborated within the MUSES project, 'multi use' (MU) is considered as a "joint use of resources in close geographic proximity". The term is an umbrella term covering a multitude of use combinations in the marine realm and representing a radical change from the concept of exclusive resource rights to the inclusive sharing of resources by one or more users. This can involve either a single user or multiple users. The use means distinct and intentional activity through which a direct (e.g. profit) or indirect (e.g. nature conservation) benefit is drawn by one or more users. The user means individual, entity or group that intentionally benefits from a given resource, and the resource is understood as a good or service that represents a value to one or more users (e.g. biotic, such as fish stocks; or abiotic, such as ocean space) and can be exploited through either direct (e.g. fishing) or indirect (e.g. nature conservation) uses [1].

It is often difficult to differentiate between genuine MU and the mere coexistence of several uses. For example, ships and fish use the same seawaters. However, this should not be considered as a MU, even though the condition of lack of exclusivity is fulfilled. It's doubtful whether this joint use of resources is intentional (rather than coincidental) and is beneficial to both parties. Also diving in wreck sites should not be considered as a MU. However, diving in the intentionally prepared and maintained underwater sanctuaries is considered as a MU, because it is based on conscious decisions and provides benefits to both users.

Recognizing the multitude of possible multi-use scenarios in European seas, two essential types of MUs are defined:

- a) Multi-use of geographical, human, biological resources
- b) Multi-use of technical resources (marine infrastructure & platforms)

The first type means that multi-use of marine resources refers mainly to the geographical connection of resource uses to create benefits for society and single actors. An example of such a multi-use is the combination of offshore wind and tourism through boat tours viewing the offshore wind farm [17].

The second type means even closer (functionally and geographically) integration of uses to create even more added value than a side-by-side scenario. This closer integration looks for synergies in integrating the operations and implementation of offshore activities and can start by e.g. the simple sharing of the use of offshore supply vessels to reduce individual operations costs. The synergistic integration of activities culminates in multi-use platforms. MU offshore platforms are engineering solutions, designed to incorporate modules of other compatible activities (e.g. TROPOS Project). A fully integrated multi-component and multi-purpose offshore platform serves as a main

infrastructure shared by two or more ocean uses (e.g. H2Ocean project designed a platform coupling renewable energy harvesting + hydrogen generation + aquaculture + environmental monitoring)[18].

In terms of sequence in which the development occurs, two scenarios of MU creation are considered as presented in Figure 1.

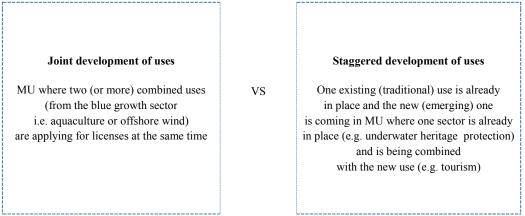


Fig. 1. Two possible scenarios for the sequence of multi-use developments. Source: own elaboration SUBMARINER and AWI

3. Multi Use as research subject

Several types of MU combinations have been researched in a wide variety of possible MU combinations, all of them at different stages of their maturity and feasibility. The list of combinations (Tab.1) was compiled after identifying combinations that have been analysed by past projects. A total of 26 case studies analysed in past projects (e.g. MARIBE, MERMAID, H2Ocean and TROPOS) have resulted in 11 uses considered as MU.

Table 1. MU combinations identified in the international projects

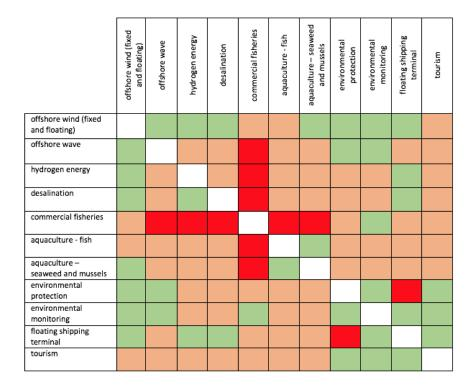
Project	Use	Co-Uses						
EU funded projects								
COEXIST Project ID 245178	Fisheries and aquaculture	Other coastal activities (stakeholder)						
H2Ocean Project ID 288145	Wind and Wave energy	Aquaculture, Hydrogen (stored and shipped to shore as green energy carrier)						
MARIBE (Marine Investment for the Blue Economy - Baltic, North Sea, Atlantic, Caribbean,	Caribbean: Aquaculture	Tourism, Wave energy, Desalination						
Mediterranean) Project ID 652629 (collected results from all other finished EU multi-use projects)	Mediterranean: Aquaculture	Tourism						
MERMAID (Baltic, North Sea, Atlantic Mediterranean, Lead: DTU) Project ID 288710	Atlantic: Offshore wind and wave energy	Maritime transport,						
3	Mediterranean: Wave energy	Leisure , Aquaculture , Maritime transportation						
	North Sea: Wind energy	Aquaculture (seaweed and shellfish), Tourism						
	Baltic: Wind farm	Passive Fisheries, Aquaculture (fish and seaweed)						
ORECCA (Offshore Renewable Energy Conversion platforms – Coordination Action) Project ID 241421	Offshore Renewables	Aquaculture (biomass and fish), Monitoring of the sea environment (marine mammals, fish and bird life)						
TROPOS (Mediterranean, Tropic, Sub-tropic, Lead: PLOCAN) Project ID 288192	Maritime transport (offshore port and base	Fisheries (service station, storage), Aquaculture (fish), Energy (solar and ocean wave),						

	of logistic service for	Leisure activities (floating hotel, underwater observation
MARINA Platform	energy sector) Wind Energy	facility, scientific tourism, diving base, yachting services) Wave Energy
Project ID 241402	wind Energy	wave Energy
	National funded pro	
Project	Use	Co-Use
AquaLast (Germany – Lead: AWI; University of Applied Sciences Bremerhaven, Fraunhofer, Weswerwind, TKB) (AWI)	Offshore Wind Energy	Aquaculture (loading on offshore support structures, such as wind turbine foundations, caused by mussel longlines)
Biological and technical feasibility study of marine aquaculture in the Thorthonbank area, Belgium: Co-use of space with offshore wind farms (Belgium - University of Ghent, SINTEF Ocean)	Offshore Wind Energy	Aquaculture (farming of blue mussel)
Coastal Futures (Germany – Lead: University of Kiel; AWI, GKSS) (AWI)	Offshore Wind Energy	Aquaculture (integrated coastal zone management for the integration of aquaculture into wind farm areas)
Flandres Queen Mussel (FIOV) (Belgium - Stichting voor Duurzame Visserijontwikkeling -SDVO, ILVO)	Offshore Wind Energy	Aquaculture (development of floating buoys with mussel ropes for spat collection)
Gulf of Mexico OOA (USA – University of Texas)	Offshore Oil Platforms	Aquaculture (multi-use of offshore fish cultivation in combination with offshore Oil & Gas)
Integrate the offshore wind technology with aquaculture –development of fish farm equipment for offshore conditions (Norway - Statoil, SINTEF Ocean and Lerøy Seafood Group)	Offshore Wind Energy	Aquaculture (fish farming of salmon)
KOREA Co-Location (South Korea – Lead: Korea Electric Power Cooperation Research Institute (KEPCO); Korean Institute of Ocean Science and Technology - KIOST)	Offshore Wind Energy	Fisheries (passive fisheries), Aquaculture (seaweed production for biomethane and bioproducts in wind farms)
Mosselkweek in Belgische windmolenparken – Mussel production within Belgium Wind Farms (Belgium – Lead: University of Ghent; ILVO, AWI, SINTEF, et al.)	Aquaculture	Wind energy, Maritime energy
MytiFit (Germany – Lead: AWI; Engel Netze, LAVES) (AWI)	Offshore Wind Energy	Aquaculture (mussel fitness, infestation of parasites, and selection of hard substrates for multi-use)
NutriMat (Germany – Lead: IMARE; Greim Fish Consulting, AWI, University of Applied Science Bremerhaven, WeserWind, Louis Schoppenhauer GmbH & Co. KG)	Offshore Wind Energy	Aquaculture (use of fouling organisms of offshore platforms for fish feed in land-based aquaculture)
Nysted Sea Wind Farm Mussels (Belgium – DTU)	Offshore Wind Energy	Aquaculture (investigation on the possibility to multi-use for longline mussel farming)
Ocean Forest (Norway – Leroy Seafood Group, Bellona Foundation)	Aquaculture (multi- trophic) Energy	Aquaculture (bio-mass production for energy generation)
Offshore-Aquaculture (Germany – Lead: AWI; Terramare)	Offshore Wind Energy	Aquaculture (investigations of the settlement and growth of bivalves and macroalgae in the German Bight to test its feasibility for offshore multi-use)
Offshore Site Selection (Germany – Lead: AWI; Thünen, University of Rostock, Kutterfisch, WindMW, Deutscher Fischereiverband, Skretting)	Offshore Wind Energy	Aquaculture (offshore site selection for IMTA in co-use of offshore wind farms)
Open Ocean Use (OOMU) (Germany – Lead: IMARE; EWE, University of Hannover, Thünen Institute, Bard Engineering, Kutterfisch, Frosta, AWI)	Offshore Wind Energy	Aquaculture (investigation on integrating an offshore fish cage into tripile foundation)
Roter Sand Project (Germany – Lead: AWI)	Offshore Wind Energy	Aquaculture (development of system design for the use of offshore environments for the cultivation of species for aquaculture and bioextraction)

SOMOS – Safe production Of Marine plants	Offshore Renewable	Aquaculture
and use of Ocean Space	Energy	(Seaweed farming)
(The Netherlands – Lead: Wageningen		
University; TNO)		
Stichting Noordzeeboerderij	Offshore Wind Energy	Aquaculture
(The Netherlands - Hortimare, Schuttelaar and		(development of a seaweed technology and mass algal
Partners)		production)
WINSEAFUEL	Offshore Wind Energy	Aquaculture
(France - French National Research Agency)		(seaweed mass production for biomethane and
		bioproducts in wind farms)
		,
	l	

Source: own elaboration by SUBMARINER and AWI

Figure 2. illustrates that combinations may differ in terms of their potential/feasibility and time of appearance. Some of them are very probable in the near future, some may be possible in several years' time, and others are not likely to occur at all. However, this matrix is indicative of the complexity of the MU research.



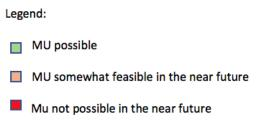


Fig. 2. Feasibility of multi-uses combining two uses. Source: own elaboration by AWI and SUBMARINER

4. The researched sea basins

North Sea through Danish

It is evident that MUs might differ in the EU sea basins due to their specific features facilitating development of some uses and hindering others. Five distinctive sea basins are defined in the EU sea waters if the outermost regions are not included: the North-Eastern Atlantic (EA), the North Sea (NS), the Baltic Sea (BSR), the Mediterranean Sea (Med) and the Black Sea (BS) (Fig 3). Each of these sea basins is characterized by different physical conditions resulting in different uses of sea resources. However, despite obvious differences, several common trends important for MU development are observed: 1) sectors dominating in the given sea basin seem to strongly influence development of MU, 2) environmental assets tend to have a more important role in allocation of the sea space to particular uses, 3) local and regional economic development is a driving force for local MU initiatives.

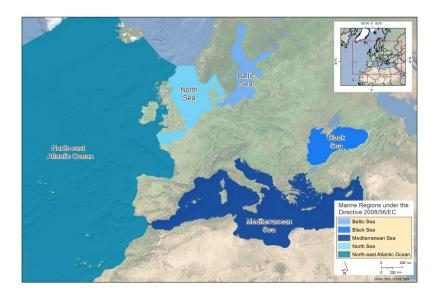


Fig. 3. Sea basins analysed under MUSES project (drawing on [1])

Sweden (SE)

A brief comparison between sea basins is provided in Table 2. Evidence is clear that some physical conditions (wind potential) support multi-use based on wind farms in the North Sea and Eastern Atlantic, whereas high temperature signifies an importance of tourism and possibility to combine tourism with other activities in the Black Sea and Mediterranean Sea. Low salinity hinders mussels aquaculture in the Black Sea and the Baltic.

Sea	EU Countries involved	Area	Physica	al characteristic		Notes			
Basi		[km ²]	Win	Waves	Tides	Temperature	Salinit	Dept	
n			d			[°C]	y	h	
							[psu]	[m]	
EA	Portugal (PT), Spain	?	Exce	Powerful	Strong	Surface:	35 or	5000	Part of the world ocean. EU
	(ES), France (FR),		llent			between 7 and	higher	(ocea	countries have jurisdiction
	Ireland (IR), United					15		n)	over large maritime spaces.
	Kingdom (UK)					Deep waters:			
						between 5.5			
						and 7.5			
NS	Denmark (DK),	570,00	Exce	Strong (in	Strong	Average: 17	25 -	avera	Partially enclosed by land
	Germany (DE)	0	llent	comparison		in the summer	34.5	ge	but directly connected with
	Belgium (BE), France			to the open		and 6 in the		90	Atlantic Ocean, intensively
	(FR), United Kingdom			ocean		winter			used for various economic
	(UK), Netherlands			smaller					sectors.
	(NL),			speed and					
				the larger					
				amplitude)					
BSR	Germany (DE),	415,26	Goo	Moderate	Weak	Surface:	18	avera	Completely enclosed by
	Denmark (DK),	6	d			between -0.5	(west)	ge 54	land, connected with the

Table 2. Overview of prevailing physical conditions in the analysed sea basins

	(FI), Estonia (EE), Lithuania (LT), Latvia (LV), Poland (PL)					depending on the season	(north- eastern		straights, intensively used for shipping and fishery.
ME D	France (FR), Spain (ES), Malta (MT), Cyprus (CY), Croatia (HR), Slovenia (SI), Greece (GR), Italy (IT),	2,505, 000	Mod erate and good	Varies	Weak	Surface: 21- 28 in the summer, 10- 17 in the winter	36.5 - 39	?	Completely enclosed by land, connected with the Atlantic Ocean through the Strait of Gibraltar, intensively used for shipping, tourism and fishery with growing importance of aquaculture.
BS	Romania (RO), Bulgaria (BY)	436,00 0	Mod erate	Moderate	Weak	Summer: up to 30 (surface) and 8.5 (deep waters)	17-18	Aver age 1253	Completely enclosed by land, connected with the Mediterranean Sea through the Dardanelles and the Bosporus, intensively used for shipping, tourism and fishery.

Source: own elaboration by MIG

Availability of space is also a relevant factor influencing the development of MU. In small sea areas where space is scarce, MU might be seen as an opportunity to use space in a more efficient way. In the oceans and other deep sea areas, MU might be driven mainly by the economic benefits of such an approach (e.g. offshore MU platforms) rather than spatial efficiency.

5. The most relevant multi-use combinations for each sea basin

Analyses were conducted at three geographical scales:

- Scale 1 Intra-country scale: within single country;
- Scale 2 Basin/sub-basin scale: sum of findings from all countries within a basin or sub-basin;
- Scale 3 Trans-boundary scale: two or more countries.

The analyses were conducted with the use of various research methods including desk-based review of relevant regulations (international to local levels), project reports and case studies, scientific reports, workshops and interviews with stakeholders associated with marine planning in general and MU in particular. Relevant data was collected at country-level and results aggregated and analysed at sea basin level.

The stakeholders' preferences for individual MUs were revealed in the course of in depth interviews. The stakeholders' opinions were confronted with the previous desk research findings and related to the sectoral experience with MU development and to some extent also with the policy will in promotion of MU. As the result, the combinations were prioritised taking into account that at least one sector has been already existent (and preferably demonstrated some MU experience) and some policy will was in place (e.g. for tourism, fishery and aquaculture in the Mediterranean sea basin). The top three combinations per sea basin are presented in Table 3.

Altogether, in all five sea basins, 14 MU combinations have been identified as existing or having potential. Six of them have been selected as the most relevant in the sea basins at least in one of the sea basins (Table 3).

Table3. The most relevant MUs selected in the sea basins analysis

Note: blue number indicates the number of countries within the sea basin in which the given MU exists, orange number indicates the number of countries in which the given MU has potential as one use is already in place.

	MU name	EA	NS	BSR	MED	BS
MU1	Offshore Wind and Aquaculture	1/2	3/1	1/3	1/1	-
MU2	Offshore Wind and Tourism	1/1	1	3/2	-	-
MU3	Offshore Wind and Fisheries	1	4	1	-	-
MU4	Aquaculture and Tourism	3/1	-	1	3/3	2
MU5	Fisheries and Tourism and Environmental Protection	3	-	1	5/3	2
MU6	Underwater Cultural Heritage and Tourism and Environmental	3	-	4/2	1/4	2
	Protection					

Source: own elaboration by Maritime Institute in Gdańsk

Out of eight in-depth analysed MUs, the most frequent (in terms of appearance as the existing in EU countries, see table 3) have been the three related to tourism (MU2, MU4 & MU6). The combination of Fisheries and Tourism and Environmental Protection has been tested or established in ten countries and within three sea basins in which tourism is a driving force for blue growth. Also, the combination of Underwater Cultural Heritage and Tourism and Environmental Protection has often occurred (ten countries) in four out of five sea basins. The third most frequent MU is Aquaculture and Tourism – existing (according to the MUSES categorisation) in six member states of Southern Europe located in the Mediterranean and East Atlantic sea basins. Thus, in the policy tourism as a MU driver should be properly The fourth MU in terms of practical deployment is Offshore Wind and Aquaculture, that has been tested or exists in six countries (though in some cases energy is mainly a supplement to existing aquaculture with no ambition to produce energy for sale).

However, in terms of future development, the picture looks quite different. The biggest expectations are formulated by stakeholders towards Offshore Wind and Aquaculture as well as Underwater Cultural Heritage and Tourism and Environmental Protection. Both MU combinations exist or have development potential (with one use already in place) in 13 and 16 countries respectively. Both of these MU combinations have been prioritised in four sea basins, however the first type of MU is not so prominent for the Black Sea and the second one for the North Sea basin. This can be explained at least partially by physical characteristics of these sea basins and their policy specificities in terms of blue growth. Wind energy is not a priority in the Black Sea whereas in the North Sea underwater cultural heritage is not regarded as a development driver (i.e. the following sectors take a lead in blue economy: commercial fisheries, oil and gas production, shipping and maritime transport, tourism and offshore renewable energy development).

6. Conclusions for further research

Selection of the most important MUs for each sea basin seems only a top of an iceberg. There is a need for further research in order to make the MU concept operational. To summarize the findings from this paper, the following topics need further detailed research:

- 1. Researching MU in the context of resilience of marine ecosystems, since so far the economic and planning perspective prevails in researching MU.
- Establish the economic value of different combinations which might be challenging due to important externalities related to them. Such research can change opinions of stakeholders and give space for new priorities in relation to MU deployment.
- 3. Better understanding of stakeholders' opinions with regard to MU. For instance in the Mediterranean sea basin, combinations related to tourism were prioritised as the most relevant due to their prevalence and importance for almost all countries in the given sea basin. Whereas combinations related to offshore wind scored high due to high probability of France to increase investment in multitrophic aquaculture combined with floating wind turbines that might offer EU breakthrough for this MU. Those peculiarities deserve more in depth analysis.
- 4. Analysing possible deployment paths of the most promising MUs in the sea basins, in particular the combinations related to offshore energy and tourism as driving sectors. The assistance should be tailored to the maturity level of the supported combinations and the size of barriers hindering their development. Also sea basin specificities must be taken into consideration. The support must be adjusted to the macro regional needs. Casting support for MU development requires prior understanding of the reasons behind prioritisation of some uses by macro regional experts.

All of the aspects mentioned above call for further research. In order to support the MU approach in a conscious way - i.e. to move from research to practice – a different approach seems necessary. Previous research has been focusing on the technical aspects of MU deployment. To complement this research, the social aspects need to be further investigated, using behavioral economics, business anthropology and other fields of social science. Applied research covering stakeholders' motivations and attitudes, describing drivers and barriers and identifying feasible policy solutions is essential for successful MU deployment in the future.

References

- 1. J. Zaucha, M. Bocci, D. Depellegrin, I. Lukic, B. Buck, M. Schupp, M. Caña Varona, B. Buchanan, A. Kovacheva, P.K. Karachle, et al. (2017) Analytical Framework (AF) Analysing Multi-Use (MU) in the European Sea Basins. Edinburgh: MUSES project
- 2. T. Michler-Cieluch, G. Krause, B. H. Buck (2009) Reflections on integrating operation and maintenance activities of offshore wind farms and mariculture. Ocean & Coastal Management 52(1): 57-68
- B. H. Buck, R. Langan (eds.) (2017) Aquaculture Perspective of Multi-Use Sites in the Open Ocean. The Untapped Potential for Marine Resources in the Anthropocene. Springer International Publishing, 404 p
- 4. W. Piasecki, Z. Głąbiński, P. Francour, P. Koper, G. Saba, A. Molina García, V. Únal, P.K. Karachle, A. Lepetit, R. Tservenis, Z. Kızılkaya, K.I. Stergiou (2016). Pescatourism—A European review and perspective. *Acta Ichthyol. Piscat.* 46 (4): 325–350.
- A. Schultz-Zehden, K. Gee, K. Scibior (2008). Handbook on Integrated Maritime Spatial Planning. Berlin: S.PRO, 98 p.
- 6. F. Douvere, C.N. Ehler (2009). New perspectives on sea use management: Initial findings from European experience with marine spatial planning. *Journal of Environmental Management*, **90(1): 77–88**
- 7. H. Calado, K. Ng, D. Johnson, L. Sousa, M. Phillips, F. Alves (2010). Marine spatial planning: Lessons learned from the Portuguese debate. *Marine Policy*, **34:** 1341–49
- 8. Jay S., Flannery W., Vince J., Liu W.-H., Xue J.G., Matczak M., Zaucha J., Janssen H., van Tatenhove J., Toonen H., Morf A., Olsen E., Suárez de Vivero J.L., Rodríguez Mateos J.C., Calado H., Duff J., Dean H. (2013). Coastal and marine spatial planning. W: Chircop A., Coffen-Smout S., McConnell M. (red.). Ocean Yearbook. Leiden: Brill (Ocean Yearbook; 27): 171–212
- 9. J. Zaucha (2014a). The Key to governing the fragile Baltic Sea. Maritime Spatial Planning in the Baltic Sea Region and Way Forward. Riga: VASAB, 110 p.
- 10. J. Zaucha (2014b). Sea basin maritime spatial planning: A case study of the Baltic Sea region and Poland. *Marine Policy*, **50: 34–45**
- 11. A. Barbanti, P. Campostrini, F. Musco, A. Sarretta, E. Gissi (red.) (2015). Developing a Maritime Spatial Plan for the Adriatic-Ionian Region. Venice: CNR-ISMAR, 255 p.
- 12. W. Flannery, G. Ellis, M. Nursey-Bray, J.P. van Tatenhove, C. Kelly, S. Coffen-Smout, R. Fairgrieve, M. Knol, S. Jentoft, (2016). Exploring the winners and losers of marine environmental governance/Marine spatial planning: Cui bono?/"More than fishy business": epistemology, integration and conflict in marine spatial planning/Marine spatial planning: power and scaping/Surely not all planning is evil?/Marine spatial planning: a Canadian perspective/Maritime spatial planning "ad utilitatem omnium"/Marine spatial planning: "it is better to be on the train than being hit by it"/Reflections from the perspective of recreational anglers... *Planning Theory and Practice*, 17: 121–151
- 13. A. Schultz-Zehden, K. Gee, (2016). Towards a multi-level governance framework for MSP in the Baltic. *Bulletin of the Maritime Institute in Gdańsk*, **31(1): 34–44**
- 14. J. Zaucha, (2009). Planowanie przestrzenne obszarów morskich. Polskie uwarunkowania i plan pilotażowy. Gdańsk: Instytut Morski w Gdańsku, 149 p.
- 15. K. Gee, A. Kannen, B. Heinrichs (2011). BaltSeaPlan Vision 2030: Towards the sustainable planning of Baltic sea space. Hamburg: BaltSeaPlan, 46 s.
- 16. J. Zaucha (2018) Gospodarowanie przestrzenią morską. Warszawa: Wydawnictwo naukowe Sedno
- 17. V. Westerberg, J. Bredahl Jacobsen, R. Lifran, 2013. The case for offshore wind farms, artificial reefs and sustainable tourism in the French mediterranean. Tourism Management **34:** 172-183. doi.org/10.1016/j.tourman.2012.04.008.
- 18. M. Stuiver, K. Som, P. Koundouri, S. van den Burg, A. Gerritsen, T. Harkamp, N. Dalsgaard, F. Zagonari, R. Guanche, J-J Schouten, S. Hommes, A. Giannouli, T. Söderqvist, L. Rosen, R. Garção, J. Norrman, C. Röckmann, M. de Bel, B. Zanuttigh, O. Petersen, F. Møhlenberg (2016). The Governance of multi-use platforms at sea for energy production and aquaculture: challenges for policy makers in European seas. Sustainability 8(4):333. doi: 10.3390/su804033
- 19. S. Davoudi, J. Zaucha, Brooks E. (2016). Evolutionary resilience and complex lagoon systems *Integrated Environmental Assessment AND Management*, 12(4): 711–8