The History of Planning in Wales

'Make no little plans': planning in Wales 1945-1996

The next installment of the history of planning in Wales is by Neil Harris who discusses the post-1947 period up to the start of devolution of planning to Wales

Introduction

The title for this article is taken from the famous quote by American architect and planner Daniel Burnham. The quote captures planners' ambitions during the post-war period in Wales. Planners and government dared to 'make big plans' during this golden era in planning history. As Sir Patrick Abercrombie remarked, "A decade in a swiftly evolving subject such as the science and art of Town and Country Planning is a long time"1. So, capturing the five decades of planning in Wales following the Second World War is particularly challenging. This short history is a selective one, focusing on key events between the end of the Second World War in 1945 and the period immediately prior to the devolution referendum in 1997.

The immediate post-War period

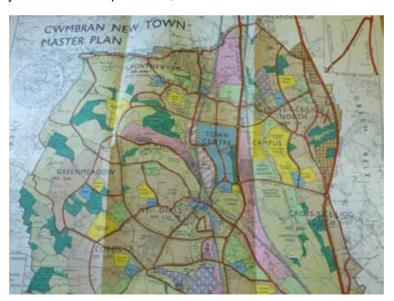
The challenges for planning in post-war Wales were varied. They ranged from reconstruction of urban centres, and providing housing to accommodate workers in the newly industrialised areas, to stemming rapid population decline in rural mid-Wales. Swansea was the most badly damaged of Wales' settlements during the War, yet within a few years the Government reported considerable progress in the reconstruction of "the war-destroyed centre of Swansea"2.

Planners' skills in reconstructing Wales' bomb-damaged towns were augmented with new skills in building new, planned communities. Cwmbran in South Wales is an example of a 'Mark I New Town', being the first generation of New Towns under the New Towns Act 1946. The principal reason for establishing Cwmbran was to provide housing for workers in the various industries in this area, and to reduce commuting across the region from existing settlements. The Cwmbran Development Corporation aimed "to set a standard of what a modern Industrial Town should be" and "to create a happy. friendly and pleasing town"3. Special features of the town centre included "a system of permanent canopies attached to the shops, the segregation of pedestrians from vehicles and ample car parking"4. Cwmbran was among the first settlements in Wales to be designed through a master plan, which was novel at the time, and generated a great deal of comment on the distinction between setting out a strategy and deferring consideration of details. The Cwmbran Development Corporation was keen to ensure Cwmbran was "not just a town of the planners"5,

and argued that "building a new town is in its essence a most human problem"⁶.

Planning for developments in the post-War economy were also significant, with trading estates developed at Hirwaun, Treforest and Bridgend. In other parts of Wales, the clearance of derelict sites was a priority in the immediate post-War period, with generous grant funding to bring sites into recreational use. And, across Wales there was a significant concern for "depopulation of the Welsh countryside and impoverishment of the life of rural Wales". These concerns led to the designation of Newtown in the Upper Severn Valley, following the appointment of the Mid-Wales **Development Corporation** in 1968. Some feared that "unless there was government intervention, Mid-Wales would become almost entirely depopulated"7.

These tasks of construction and reconstruction were taking place as the



Above: The Master Plan for Cwmbran was based on the neighbourhood unit, with each neighbourhood related to the planned town centre. Cwmbran Development Corporation explained that a town of 35,000 population was "too big to be considered as a single unit" and that it "would involve too much travelling for the housewife to reach the shops"¹⁵. The neighbourhood units provide for shops, schools, housing and public space, with detailed estimates of population.



Above: Cwmbran Development Corporation's pamphlet emphasised Cwmbran's strategic location. Note the reference to 'A' roads prior to construction of Britain's motorway network and the Severn Bridge.

landmark Town and Country Planning Act 1947 was being implemented. The effects of the Act in Wales were significant. The Act nationalised development rights, with over 45,000 claims made in Wales from the compensation fund for loss of development value. The number of planning applications in Wales had steadily increased since the 'appointed day' of 1st July 1948 when the main provisions of the Act took place. The shortage of skilled staff in Wales "had retarded the preparation of the survey and development plans" that were required by the new system. Yet, with the Government's support, it was "hoped that planning authorities will be able to complete their development plans within the three years laid down by the Act"8. Merioneth managed to produce Wales' first County Development Plan in 1951, while Glamorgan finally adopted its plan in 1968. Several industries were also nationalised in the immediate post-war period, including the railways and the coal industry, which was of particular importance in the Welsh economy.

The classic Welsh example of making 'big plans' is the South Wales Outline Plan published in 1949 and written by T. Alwyn Lloyd and Herbert Jackson. A Government report of the time notes how in South Wales "it might seem the logical policy, at first sight, to abandon many of the mining towns in any future plan and think in terms of transferring the population to places where better conditions could be provided"9. Yet the Outline Plan concluded differently, and instead aimed to increase the attractiveness and convenience of existing Valleys settlements. The plan and its critique highlight the grand visioning characteristic of the time, given the preparedness to entertain the abandonment of the existing settlement pattern.

The Government in 1951 also noted how "In Wales, it is particularly hard to reconcile modern development with the country's extraordinary natural beauty"10, a challenge thrown into sharp relief by proposals for hydro-electric schemes in north Wales. Various designations recognised this natural beauty, including the designation of Snowdonia (1951), Pembrokeshire Coast (1952) and Brecon Beacons (1957) National Parks. Britain's first Area of **Outstanding Natural Beauty** in the Gower followed quickly thereafter (1956), with further AONBs designated later in places including Ynys Mon and the Wye Valley.


The sixties and seventies

Planners in the late 1960s were faced with a changed development plans system, based on a system of Structure Plans and Local Plans, which was premised on distinguishing the strategic aspects of planning from the tactical ones. The opportunities and problems facing different parts of Wales in the late 1960s were captured in 'Wales: The Way Ahead'. In North Wales, the growing tourist economy was replacing employment opportunities in other, declining sectors, and there was a need to manage the decline of the substantial. but temporary employment opportunities created by major engineering projects at, for example, Trawsfynydd and Wylfa. For West Wales, some parts of the area had been transformed by "the remarkable post-war development of the oil refining industry"11. The period was one characterised by significant social and economic change. The 1960s and 1970s also witnessed the development of a distinctive institutional landscape for planning in Wales, with various organisations dedicated to planning and economic development. The establishment of the Welsh Office in 1965, shortly after creation of the Secretary of State for Wales post the preceding year, started to provide a particular, Welsh character to planning guidance. Wales was also equipped with its first and only planning school when Dewi-Prys Thomas established the Department of Town Planning at University of Wales Institute of Science and Technology in 1966. Another important part of the institutional landscape in Wales was the Welsh Development Agency, which was established in 1976 and for thirty years engaged in various projects, including derelict land reclamation schemes and promoting inward investment and employment schemes across Wales. Similarly, the **Development Board for Rural** Wales, also established in 1976, became responsible for promoting mid-Wales and the continuing development of Newtown, while the Land Authority for Wales played a distinctive role in assembling

land for development.

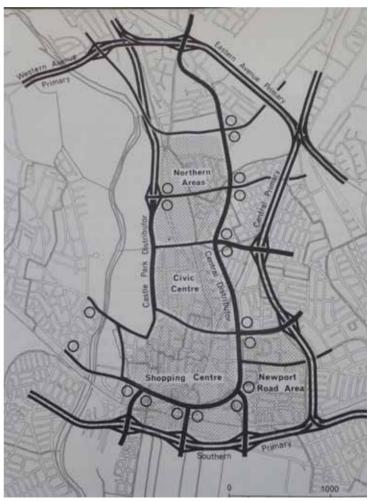
The History of Planning in Wales

As for practices of this period. Colin Buchanan and Partners' scheme for Cardiff (1968)12 provides a good example of techniques, styles and methods of planning of the era. The report embraced modernisation of the city and declared that "much of the city is either obsolete already or likely to be so before the end of the century". And, as if to deliberately underline the value of foresight, Buchanan's report noted that "the population [of Cardiff] seems certain to increase by the end of the century to an extent which cannot possibly be dealt with within the present city boundary". This fervour for clearance and modernisation dramatically changed the townscape of many Welsh settlements. Market towns, such as Abergavenny¹³, lost many significant buildings of historical and architectural interest through



Above: Wrexham's town centre was in the 1970s planned with a Comprehensive Development Area "to deal satisfactorily with conditions of bad layout and obsolete development" ¹⁶.

a quest for modernisation and to accommodate increasing road traffic. Wrexham too had plans made for comprehensive redevelopment of its town centre.



Above: Buchanan's plan for Cardiff was focused on modernisation of the city, including the provision of roads to accommodate increasing use of private motor cars. The controversial plan included a central and southern primary route cutting through parts of inner urban Cardiff.

Summer 2014

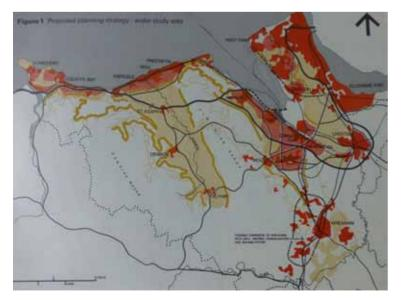
The eighties and nineties

The Government referendum on devolution to Wales in 1979 was firmly rejected by the Welsh people. This precipitated tensions through the following decade between Conservative governments at Westminster and a principally Labourvoting Wales. The 1980s consequently witnessed a series of initiatives that sometimes undermined local political accountability, most notably through designation of Cardiff Bay Development Corporation in 1987. Other initiatives rolled out included enterprise zones, with the first one in the United Kingdom established in Swansea in 1981 to regenerate the Lower Swansea Valley. These initiatives - often seeming to be imposed by a distant and remote government at Westminster – prompted an increasing recognition of the way in which planning in Wales was distinct and different to other parts of the United Kingdom, and particularly to England with which it shared much of its statutory planning framework¹⁴. Attention was also focused during the 1980s on revitalising

the South Wales Valleys, including through the Institute of Welsh Affairs' report in 1988 in which it set out an agenda for the Valleys. This period was also one during which the interface between housing and the Welsh language was recognised. The lobbying of Government on this issue by north Wales planning authorities prompted the publication of quidance on the Welsh language as a material consideration. Other distinctive aspects of housing in Wales were also recognised, and included the need for executive housing in the open countryside. Changes were made to planning policy in Wales to address what some identified as an 'Anglo-centric' character to planning policy issued at Westminster, with the introduction of the Planning Guidance (Wales) series, an important frontrunner to Planning Policy Wales. The discourse of 'sustainable development' also emerged from the late 1980s, and later became embedded in the principles of the planning system in Wales.

Conclusions: lessons in 'making big plans'

The key theme that emerges from exploring the immediate post-War period of planning



Above: In North-East Wales, a report to the Secretary of State in 1970 explored the need for a positive policy for industrial and commercial development to prevent the tendency for East Flintshire "to become more and more an outer suburb of the conurbation centred on Liverpool"¹⁷. The same document also explored the concept of 'Welshness', and included historical 'linguistic divides' in its analysis.

The History of Planning in Wales

in Wales is the ambition to prepare 'big plans'. It is a period marked by significant destruction and reconstruction of town and city centres. and major changes in the spatial economy driven by developments in what we now easily overlook as everyday infrastructure, such as motorways, strategic bridges and energy schemes. It is a period when new settlements were designated and implemented, and when genuinely strategic and sometimes radical ideas informed planning practice. None of those 'big plans' were easy to make;

References

¹ Abercrombie, P. 1943.
Town and Country Planning.
Second edition. London:
Oxford University Press
² HM Government 1949 Wales and Monmouthshire. Report of Government Action for the year ended 30th June 1949, Cmd 7820, London: HMSO

³ Cwmbran Development Corporation 1951. Cwmbran New Town. Abridged report on Master Plan. Cwmbran: Cwmbran Development Corporation.

⁴ Cwmbran Development Corporation 1962. Cwmbran New Town. The Official Handbook. Cwmbran: Cwmbran Development Corporation.

⁵ Cwmbran Development Corporation 1951. Cwmbran New Town. Abridged report on Master Plan. Cwmbran: Cwmbran Development Corporation.

⁶ Cwmbran Development Corporation 1962. Cwmbran New Town. The Official Handbook. Cwmbran: Cwmbran Development Corporation.

⁷ Newtown Local History Group 1995. Newtown. Stroud: The Chalford Publishing Company.

⁸ HM Government 1949 Wales and Monmouthshire. Report of Government Action for the year ended 30th June 1949, Cmd 7820, London: HMSO
⁹ Minister of Local Government and Planning many were controversial, while others were radically altered, or even opposed, in their implementation. That optimism and ambition fades through the 1970s, with various plans abandoned and others scaled back. The art of plan-making and implementation, and the skills of strategic planning, can perhaps be revived...and maybe Wales' planners can make 'big plans' once more.

Neil Harris is a Senior Lecturer in the School of Planning and Geography at Cardiff University, HarrisNR@ cardiff.ac.uk

1951. Town and Country Planning 1943-1951. Progress report by the Minister of Local Government and Planning on the work of the Ministry of Town and Country Planning. London: HMSO.

¹⁰ Minister of Local Government and Planning 1951. Town and Country Planning 1943-1951. Progress report by the Minister of Local Government and Planning on the work of the Ministry of Town and Country Planning. London: HMSO.

¹¹ Welsh Office. 1967. Wales: The Way Ahead. Cmnd 3334. Cardiff: Welsh Office.

¹² Colin Buchanan and Partners, 1968. Cardiff Development and Transportation Study, main study report.

¹³ Olding, F. 1994. Vanished Abergavenny. Alan Sutton Publishing.

¹⁴ See chapter 9 of Tewdwr-Jones, M. 2002. The Planning Polity: Planning, Government and the Policy Process. London: Routledge.

¹⁵ Cwmbran Development Corporation 1951. Cwmbran New Town. Abridged report on Master Plan. Cwmbran: Cwmbran Development Corporation.

¹⁶ County of Denbigh. 1970. Wrexham Town Centre Comprehensive Development Area. Report and Analysis of Survey

¹⁷ Shankland Cox and Associates. 1970. Deeside Planning Study. Consultants' report to the Secretary of State for Wales.