

Improved age estimates for key Late Quaternary European tephra horizons in the RESET lattice

Christopher Bronk Ramsey^{1,*} Paul G. Albert¹
Simon P. E. Blockley² Mark Hardiman² Rupert A. Housley²
Christine S. Lane¹ Sharen Lee¹ Ian P. Matthews²
Victoria C. Smith¹ John Lowe²

Abstract

The research project ‘Response of Humans to Abrupt Environmental Transitions’ (RESET) used tephra layers to tie together and synchronise the chronologies of stratigraphic records at archaeological and environmental sites. With the increasing importance of tephra as chronological markers in sedimentary sequences, both in this project and more generally, comes a requirement to have good estimates for the absolute age of these volcanic horizons. This paper summarises the chronology of the key tephra in the RESET tephra lattice in the time range 10-60 ka BP, from the existing literature, from papers produced as part of the RESET project, and reanalysis conducted for this paper. The paper outlines the chronological approach taken to the dating of tephra within the RESET project, and the basis for further work, as part of the INTIMATE (INTEgrating Ice core MARine and TERrestrial records) initiative. For each of the tephra layers in the lattice, the existing literature is discussed and, where relevant date estimates updated using the latest radiocarbon calibration curves (IntCal13 and Marine13) and methods. Maps show the approximate extent of tephra finds, giving a visual indication of the coverage of the lattice in different time-periods.

Key words: Dating, Tephrochronology, Radiocarbon, Age-Depth modelling, Archaeology, Quaternary environments

* christopher.ramsey@rhala.ox.ac.uk

¹ Research Laboratory for Archaeology, University of Oxford, Dyson Perrins Building, South Parks Road, Oxford, OX1 3QY

² Department of Geography, Royal Holloway University of London, Egham, Surrey, TW20 0EX, UK

1 Introduction

The main strength of tephra layers for studying rapid environmental change is their ability to act as stratigraphic markers across many different records, providing information about the phasing of regional changes around the period of the transition. More generally they allow us to constrain the relative chronologies of different environmental records. However, they also provide a way to assign age to those same marker horizons if direct information on the age of the tephra layers themselves is available. In some cases such ages can be inferred from dates on the eruption event itself, normally through $^{40}\text{Ar}/^{39}\text{Ar}$ dating of proximal deposits. More often tephra layers are dated by other indirect dating methods at distal sites.

The past decade has seen considerable progress in the development of chronology quantification, through improved radiocarbon calibration curves (Reimer et al., 2004; Hughen et al., 2004; Reimer et al., 2009, 2013), a fully counted Greenland ice-core chronology for this period (Andersen et al., 2006; Rasmussen et al., 2006, 2014), and refined procedures for age model construction (see for example Blaauw and Christen, 2005; Bronk Ramsey, 2008; Scholz and Hoffmann, 2011). These advances have implications for assessing the reliability of age estimates assigned to tephra layers and this paper is intended to summarise the chronology of the key late Quaternary European tephra horizons relevant to the objectives of the research project on the Response of Humans to Abrupt Environmental Transitions (RESET) that are in the time range 10-60 ka BP (see Table 1). In cases where radiocarbon is used, as a minimum the radiocarbon dates have been re-calibrated against the latest calibration curve, and where possible the results remodelled using the latest approaches.

Using tephra layers as a chronological tool has three basic pre-requisites: the ability to locate the tephra in the region of interest, the ability to identify the tephra to a specific eruption by chemical analysis (e.g. Shane, 2000), and the availability of a quantified age estimate for that tephra. The RESET database (Bronk Ramsey et al., 2014b) provides this information for a wide range of tephra layers relevant to Europe and North Africa and this paper is intended to provide a convenient summary. For each of the key tephra layers, a brief description is provided together with a map showing the extent of finds documented within the database and the best estimate of the age of the tephra.

Stratotype (LGdM, Italy)	Tephra name (code)	Marine marker	Volcanic source	Eruption type	Date (μ $\pm \sigma$ cal BP)	Timescale	Reference
	Saksunarvatn		Grimsvotn	Ultra-Plinian	10,297 ± 1 [45] ¹	GICC05	Rasmussen et al. (2006)
	Askja-S		Askja	Ultra-Plinian	10,210 ± 35	IntCal09	Lohne et al. (2013)
	Ulmener Maar tephra (UMT)		Ulmener Maar	Phreatomagmatic	10,810 ± 120	IntCal04	Wohlfarth et al. (2006)
	AF555		<i>Kaldæ</i> ²	Plinian	11,000 ± 200	Varve (Holzmaar)	Zolitschka et al. (1995)
TM-7b	Pomici Principali (PP)	C-1	CVF ³	Plinian	11,495 ± 295	IntCal09	Matthews et al. (2011)
	Vedde Ash		<i>Kaldæ</i> ²	Ultra-Plinian	12,037 ± 122	IntCal09	Smith et al. (2011)
	Soccavo 1		CVF ³	Sub-Plinian	12,121 ± 1 [57] ¹	GICC05	Rasmussen et al. (2006)
	Laacher See Tephra (LST)		Laacher See	Sub-Plinian	12,066 ± 42	IntCal09	Lohne et al. (2013)
	Penifler Tephra		<i>Icelandic</i> ²	Phreato-Plinian	12,212 ± 164	IntCal09	Di Vito et al. (1999)
	Borrobol		<i>Icelandic</i> ²	Plinian	12,880 ± 40	Varve (MFM)	Brauer et al. (1999)
TM-8	Neapolitan Yellow Tuff (NYT)	C-2	CVF ³	Ultra-Plinian	12,880 ± 100	IntCal09	Matthews et al. (2011)
	Biancavilla Ign.		Etna	Plinian	13,880 ± 95	IntCal09	Matthews et al. (2011)
TM-11	TM-11 Tephra	Y-1 [Y-1] ⁴	Etna	Plinian	14,045 ± 95	IntCal09	Matthews et al. (2011)
TM-12	Verdoline		Vesuvius	Sub-Plinian	14,190 ± 680	IntCal04	Siani et al. (2004)
	Cape Riva		Santorini	Ultra-Plinian	14,940 ± 100	ArAr	Deino et al. (2004)
TM-13	Pomici di Base	Y-2	Vesuvius	Plinian	17,318 ± 176	IntCal09	Albert et al. (2013)
TM-15	Y-3 Tephra	Y-3	CVF ³	Plinian	17,982 ± 171	IntCal09	Albert et al. (2013)
TM-16b	Codola	C-10	Vesuvius	Plinian	19,145 ± 260	Marine04	Siani et al. (2004)
TM-18	Campanian Ignimbrite (CI)	Y-5, C-13	CVF ³	Ultra-Plinian	21,862 ± 295	IntCal09	Lee et al. (2013)
	Green Tuff	Y-6	Pantelleria	Ultra-Plinian	21,815 ± 405	IntCal04	Siani et al. (2004)
	Nisyros Upper Pumice		Nisyros	Sub-Plinian	30,530 ± 160	Marine09	Buccheri et al. (2002b)
	Mount Epomeo Green Tuff (MEGT)		Ischia	Ultra-Plinian	30,680 ± 780	Varve (LGdM)	Di Vito et al. (2008)
TM-19		Y-7		Sub-Plinian	39,280 ± 55	ArAr	Vivo et al. (2001)
				Ultra-Plinian	45,700 ± 500	ArAr	Scaillet et al. (2013)
				Ultra-Plinian	47,000 $\pm 5,000$	ArAr	Limburg and Varekamp (1991)
				Ultra-Plinian	55,000 $\pm 2,000$	ArAr	Watts et al. (1996)

Table 1. Main tephra layers which constitute the tephra lattice with the best estimates of eruption ages from the literature. For consistency all age uncertainties are quoted at 1σ or equivalent. ¹ Uncertainties in GICC05 are only against that timescale and do not include counting uncertainties: 1σ equivalent error in timescale is given in square brackets. ² Source inferred from chemical composition; tephra only known distally. ³ Campanian Volcanic Field, Italy. ⁴ The TM-11 tephra has been given the name Y-1 in the Central Adriatic.

2 Methodological background

Most of the information in this paper, is based on the methodologies of referenced papers. The focus here is on the methodology that has been used to update and summarise the age estimates of the tephra layers. For such estimates to be useful, they must be both robust and presented in a way which facilitates further analysis. These two aims do provide some tension. The choices made are largely determined by the wish to feed into the INTIMATE initiative, which has a broader remit for the synchronisation of records from different environments (see in particular: Bronk Ramsey et al., 2014a). Some of the detail given here is not relevant to the specific tephra layers listed, but the methodology has been applied to all tephra layers listed in the ‘eruptions’ table of the RESET database (Bronk Ramsey et al., 2014b), and so is given for reference.

2.1 Time scales

When applying any dating technique, it is important to consider the underlying time scale. Ideally this would be the astronomical passage of the seasons which defines the annual cycle. In the case of dendrochronology this ideal is approached, and counted ice-core years or lake-varves attempt to achieve the same. In reality, even with these precise methods, there is the chance of errors (due, for example, to gaps and miscounting), and over long timescales these add significant uncertainty. The other timescales that are of primary importance are based on direct physical methods, either radiometric methods with known half-lives, or dosimetric methods which rely on direct scientific measurements. In the end these are tied to SI units of time, and in this sense are absolute. However, there are limitations in all dating techniques, some of which might be systematic and not well understood, and this needs to be kept in mind.

For all these reasons, ages are always defined against some reference time scale and this needs to be specified alongside an age. The relationship between timescales is something that then becomes critically important when integrating information from different records (Bronk Ramsey et al., 2014a). The most important timescales for the late Quaternary (in no particular order) are: dendrochronology, the absolute timescales afforded by the radiometric methods $^{40}\text{Ar}/^{39}\text{Ar}$ and $^{234}\text{U}/^{230}\text{Th}$ dating, and the counted ice-core chronology of the Greenland ice-cores (currently GICC05 Andersen et al., 2006; Rasmussen et al., 2006, 2008; Svensson et al., 2006, 2008). Built on these are the composite IntCal timescales (for radiocarbon calibration) which use dendrochronology where possible and $^{234}\text{U}/^{230}\text{Th}$ dating beyond that (IntCal04, Marine04, Int-

Cal09, IntCal13, Marine13; Reimer et al., 2004; Hughen et al., 2004; Reimer et al., 2009, 2013). The aim of this paper is to give the chronology of the tephra layers in relation to one of these main time-scales, and for reference to choose the timescale in which the tephra is known to greatest precision.

In addition to these long-term timescales there are specific records which are of particular relevance to the high-resolution chronology of tephra horizons within Europe. There are the varve-based chronologies of Holzmaar (Germany; Zolitschka, 1991), Meerfelder Maar (Germany; Brauer et al., 1999, ; labelled here as ‘MFM Varves’) and Lago Grande di Monticchio (Italy; Wulf et al., 2004, ; labelled here as ‘LGdM Varves’). In some instances the chronologies are known best relative to these site-specific chronologies.

2.2 *Deposition Models*

Although there are several methods to date tephra deposits directly (such as $^{40}\text{Ar}/^{39}\text{Ar}$, $^{40}\text{Ar}/^{39}\text{K}$, fission track, $^{238}\text{U}/^{206}\text{Pb}$ or $^{235}\text{U}/^{207}\text{Pb}$), there are many cases where it is difficult to apply them in practice to distal deposits, particularly in the Quaternary. In some instances radiocarbon dating of short-lived organic matter immediately underlying a tephra will give what amounts to a direct date on the eruption. However, such instances are rare, especially for older material, for example dating beyond the practical limits of radiocarbon dating. For these reasons it is frequently necessary to infer ages of tephra layers from measurements made in sedimentary sequences that contain tephra. In order to do this, whatever the dating method (usually radiocarbon, but it could also be Optically Stimulated Luminescence or OSL) it is necessary to use age-depth models. There are a number of methodologies available (see for example Blaauw and Christen, 2005; Bronk Ramsey, 2008, 2009b; Bronk Ramsey and Lee, 2013) but the critical point is that the uncertainties in the interpolation should be included in the final ages of the tephra. This is something that has not always been done in the past (see for example section 4.17 below).

As part of the RESET project new methods were developed that allow for the production of age-depth models without making assumptions about the constancy of the sedimentation rate (Bronk Ramsey and Lee, 2013) and examples of this approach are given below and in Lee et al. (2013). This new averaging approach allows significant changes in rate of sedimentation to be taken into account, and provides a quantified uncertainty in the interpolation between dated points.

Another approach which has been taken in RESET projects is to link the dates from the same tephra in two related age models. This enables the use of information from more than one age-depth model to determine the date of

eruptions, thereby reducing the uncertainties involved (see section 4.17).

All age-depth models developed for this paper are listed in the supplementary online material.

2.3 Age uncertainties

There are various ways in which age uncertainties can be expressed, depending on the field of application and the type of record involved. For many geological dating techniques it is quite common to define 2σ error terms that give the equivalent of a 95.4% probability range. When Bayesian techniques are used it is usual to give the 95.4% error range, and sometimes in addition the 68.2% range to indicate the period that is most likely. In ice core and varve chronologies a ‘maximum counting error’ (MCE) is common, which is intended to give the maximum reasonable variation away from the quoted value. For luminescence techniques the standard uncertainty (1σ) is normally quoted, as is the case for uncalibrated radiocarbon dates.

These differences reflect different traditions and the different uses the dates are being put to. Where the date is the final output and all that is required is a conservative range within which the true date might lie, a 95.4% range can be useful. However if the result is to be used as input into another calculation, this plurality of conventions is a hindrance. As the aim here is to provide useful numbers for further modelling and chronological integration exercises (Bronk Ramsey et al., 2014a), here the mean (μ) and standard uncertainty (σ) are used, with a reference timescale. This does require conversion of published data: where 2σ errors are given, these are halved; where 95.4% ranges only are given, a quarter of the range is taken; where the 68.2% ranges are given, half the range is taken; where a maximum counting error is defined, this is treated like a 95.4% range. If there is central value given this is treated as the mean and if the errors are asymmetric, these are averaged.

Another area for complication, is where the timescale itself has a quantified uncertainty (GICC05, Holzmaar Varves, MFM Varves, LGdM Varves). In such cases there are really two different uncertainties in the definition of a tephra age: the first is how well known the date is relative to the reference chronology (this can be as precise as a specific year, or a couple of neighbouring years), and the second how well the chronological scale is defined relative to other more absolute scales. Here GICC05 is treated differently because this is a chronology that covers the entire age range of interest and, partly because it is already synchronised with all of the other ice core data from Greenland and Antarctica, and is therefore *de facto* a global chronological reference. Where tephra layers have been dated to the GICC05 timescale, only the error relative

to that timescale is given. Against other primary counted timescales (Holzmaar Varves, MFM Varves and LGdM Varves) the uncertainty in the timescale itself is also included.

In quite a few instances tephra can be dated by a number of different methods. In these cases, in the summary table only the most precise dates (based on the conventions outlined in the previous paragraph), are given but other estimates are reported in the text.

3 The tephra lattice

Table 1 summaries the key tephra layers which comprise the tephra lattice developed as a central part of the RESET project. For each tephra the best estimate of the age of the tephra is given against the timescale which has the highest precision. The age estimates here are taken from published sources, the only modifications being to scale the uncertainties (see section 2.3 above). In many instances there are several different age estimates for the tephra, sometimes against different timescales.

In many instances the only way tephra layers can be dated is one by one with specific dated constraints or single age-depth models. However, where several tephra layers can be detected in multiple sites, composite age models can be developed that, if coherent, reduce the age uncertainties. The best example of this is for the period 9-15 ka cal BP where 8 records in 7 locations, together with the regional stratigraphy from the Campanian volcanic field (CVF), can be linked together using 19 different tephra layers with 288 radiocarbon dates. This yields composite age estimates with reduced error ranges and higher confidence than is the case when only a few isolated radiocarbon dates are available. The model is shown schematically in Figure 1.

The main records in this model (see Figure 2) are Kråkenes (Lohne et al., 2013, Core 46), Hässeldala port (Wohlfarth et al., 2006, Core 2), Abernethy Forest (Matthews et al., 2011, using the same selected dates), Holzmaar (Zolitschka et al., 1995), Rotsee (Lotter and Zbinden, 1989), Soppensee (Hajdas et al., 1993; Lane et al., 2011b), Lake Bled (Lane et al., 2011a), and the proximal sequences of the Campanian volcanic field (CVF) (Smith et al., 2011). Each of the records contains at least two tephra horizons.

In general the main elements of previously-published age models have been re-used, but in all cases variable rigidity (Bronk Ramsey and Lee, 2013) and outlier analysis (Bronk Ramsey, 2009b) were applied to the converged data-set. The whole model was run twice: for Model 1 the suggested lithostratigraphic boundaries defined by those working on the sediments (in the

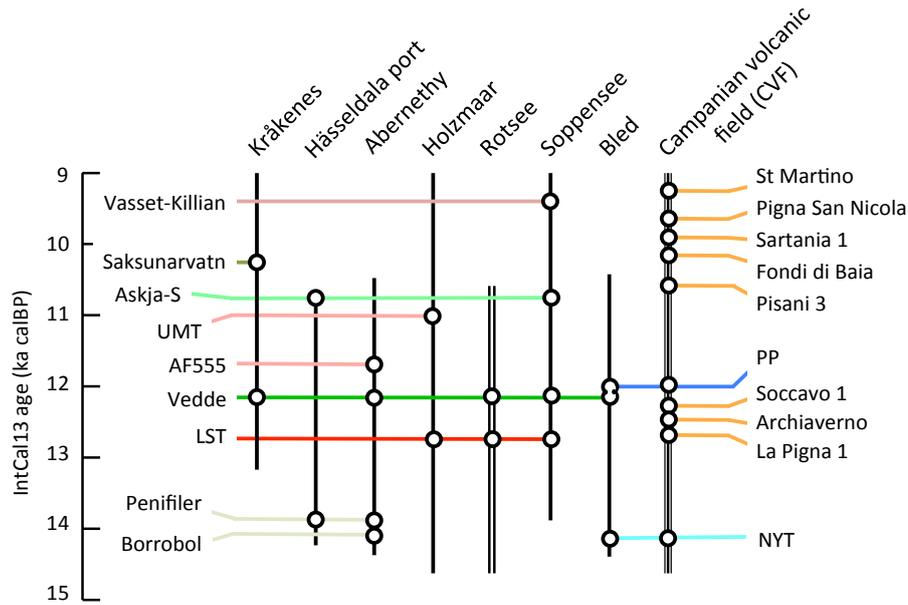


Fig. 1. Schematic for Bayesian model covering tephra layers in the range 9-15ka cal BP (references given in the text). Note that, unlike the other specific records the CVF is a regional stratigraphic sequence compiled from many sites (Smith et al., 2011). Vertical lines represent records, horizontal lines correlated tephra layers and circles deposits of tephra within specific records.

cases of Kråkenes, Abernethy Forest, and Soppensee) were employed; Model 2 allowed the variation in rigidity to determine significant changes in deposition rate. The latter has the advantage that it is not so subjective, and should allow more easily for changes in deposition rate at points not prescribed. For this reason preference is given to the results of Model 2 but the results of Model 1 are also reported in Table 2 as an indication of the sensitivity of age estimation to specific model choice. Overall the precision of the two models is on average the same, though the errors are slightly different for each tephra. There are no significant differences between the models. The full Model 2 OxCal code is given in Appendix A.1.

The model output provides us with age estimates for individual tephra layers (Table 2). Because all of the age estimates can be constrained by common stratigraphical controls, the age uncertainties are not totally independent. This can be quantified by looking at the correlation coefficients between tephra age estimates. Table 3 shows the matrix of Pearson product-moment correlation coefficients for the date estimates. As can be seen, very few of the dates are highly correlated, the pairs with the highest coefficients being: Borrobol-Penifiler (0.31), PP-Vedde (0.78), Fondi di Baia - Sartania 1 (0.49) and Pigna

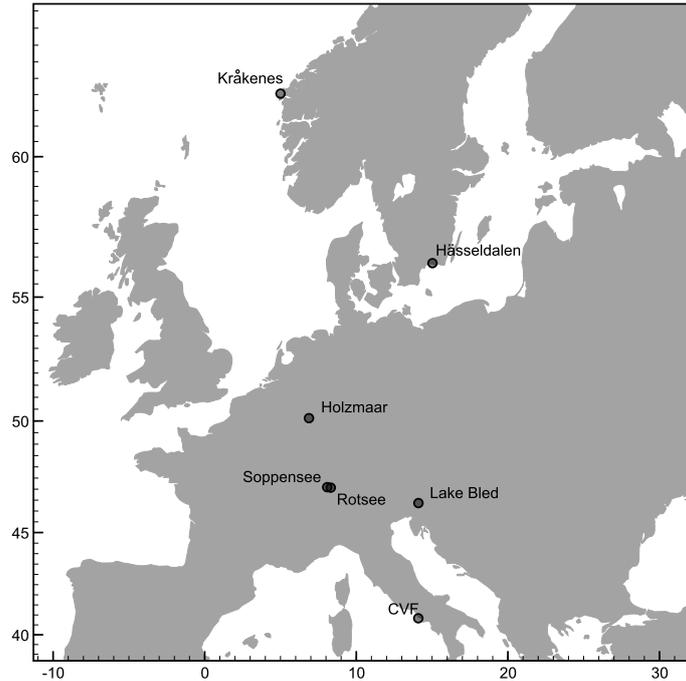


Fig. 2. Map showing the sites used in the Bayesian model covering tephra layers in the range 9-15ka cal BP.

San Nicola - St Martino (0.46). Of these only the first two are really important for the RESET tephra lattice.

The model can also be used to check the likely order of the tephra layers in the lattice as shown in Table 4. From this it can be seen that the order of La Pigna 1 and the LST is uncertain as is the relative order of the Pigna San Nicolo and the VKT. This information is useful when comparing the ages of tephra layers that are not found within the same sequences, therefore precluding a direct assessment of the relative stratigraphic order.

4 Tephra summaries

This section of the paper focusses on each of the main lattice tephra layers in turn, provides a brief description of the significance of the tephra, and gives more detail on the existing age estimates including revised assessments based on re-analysis of the existing data.

Many of the Italian tephra layers included in the lattice are correlated to layers found within the Lago Grande di Monticchio (LGdM) stratotype, in Southern Italy, and we include their equivalent “TM” codes from Wulf et al. (2004,

Tephra	Model 1		Model 2	
	95% range (cal BP)	$\mu \pm \sigma$ (cal BP)	95% range (cal BP)	$\mu \pm \sigma$ (cal BP)
St Martino ¹	9,400 - 9,033	9,214 \pm 97	9,400 - 9,033	9,214 \pm 90
Pigna San Nicola ¹	9,529 - 9,163	9,351 \pm 97	9,529 - 9,163	9,351 \pm 97
VKT ²	9,461 - 9,226	9,339 \pm 58	9,487 - 9,251	9,373 \pm 59
Sartania 1 ¹	9,655 - 9,495	9,564 \pm 40	9,655 - 9,495	9,564 \pm 40
Fondi di Baia ¹	9,736 - 9,511	9,621 \pm 91	9,739 - 9,508	9,623 \pm 96
Saksunurvavn ³	10,253 - 10,093	10,182 \pm 39	10,258 - 10,038	10,175 \pm 51
Pisani 3 ¹	11,068 - 10,553	10,707 \pm 125	11,068 - 10,551	10,708 \pm 123
Askja-S ³	11,005 - 10,745	10,878 \pm 66	10,960 - 10,718	10,832 \pm 59
UMT ³	11,386 - 10,906	11,087 \pm 110	11,397 - 10,901	11,092 \pm 116
AF555 ³	11,705 - 11,183	11,440 \pm 127	11,720 - 11,230	11,466 \pm 122
PP ³	12,102 - 11,936	12,018 \pm 43	12,092 - 11,847	11,999 \pm 52
Vedde ³	12,108 - 11,972	12,041 \pm 34	12,103 - 11,921	12,022 \pm 43
Soccavo 1 ³	12,390 - 12,026	12,203 \pm 110	12,391 - 12,017	12,198 \pm 112
Archiaverno ¹	12,730 - 12,578	12,666 \pm 40	12,730 - 12,578	12,666 \pm 40
La Pigna 1 ¹	13,055 - 12,750	12,903 \pm 84	13,055 - 12,750	12,903 \pm 81
LST ³	13,030 - 12,850	12,946 \pm 45	13,020 - 12,860	12,944 \pm 40
Penifiler ³	14,045 - 13,796	13,920 \pm 65	14,061 - 13,807	13,937 \pm 67
Borrobol ³	14,170 - 13,990	14,080 \pm 45	14,194 - 14,003	14,097 \pm 48
NYT ³	14,552 - 13,879	14,183 \pm 168	14,561 - 13,886	14,194 \pm 170

Table 2

Results from the main 15-9 ka modelling exercise. Model 1 uses litho-stratigraphic boundaries and is slower to converge. Model 2 is simpler in that it allows the variability in the rigidity of each model to cater for changes in deposition rate. Both models outputs are shown here to see how robust the model output is to changes in model assumption. The results of Model 2 are to be preferred because they are less dependent on subjective choices. Notes: ¹Eruptions from the Campanian volcanic field (see Di Vito et al., 1999; Smith et al., 2011, for details); ²Vasset or Kilian volcano (VKT), Chaîne des Puys, France (see Hajdas et al., 1993; Lane et al., 2011b, for details); ³See table 1, for details of the eruptions and the text in section 4 for references to the information included in the model for each tephra.

2007, 2012) in Tables 1 and 7. The varved sediment sequence from LGdM is presently the most complete stratified archive of Italian tephra deposits, recording over 350 tephra layers within sediments spanning the last glacial cycle (Wulf et al., 2004, 2007, 2012). Further compositional analysis of some of the LGdM tephra layers within the RESET project has updated earlier correlations (for example TM-11, Albert et al., 2013) - these are highlighted in the following descriptions where appropriate.

Figures 3 to 5 provide maps of Europe that reveal the overall distribution of finds of the tephra layers documented in the RESET database. In part these reflect past research intensity and the availability of sampling localities. However, while they cannot be taken as plots of the original distribution of tephra from the associated eruptions, they do give some indication of the likely utility of these tephra for linking records in environmental or archaeological contexts.

4.1 *Saksunarvatn*

This tephra is from an ultra-Plinian eruption of the Grimsvotn volcano in Iceland (Thordarson and Larsen, 2007). A tephra with similar properties is found in Greenland (Rasmussen et al., 2006) and across North-Eastern Europe, thus providing a useful early Holocene marker horizon (Wastegård et al., 2001; Dugmore and Newton, 1997; Andrews et al., 2002; Pyne-O'Donnell, 2007; Birks et al., 1996; Davies et al., 2012; Lind and Wastegård, 2011; Bramham-Law et al., 2013, ; Figure 3).

In Greenland it has been given an age of $10,347 \pm 89$ b2k (GICC05 Rasmussen et al., 2006, ; maximum counting error quoted). A precise radiocarbon date for the tephra has been provided by the Bayesian model of Lohne et al. (2013) on the site of Kråkenes where they give an age estimate of $10,210 \pm 35$ cal BP ($\mu \pm \sigma$; IntCal09). A slightly different version of this model (the main difference being the use of model averaging) has been incorporated into the overall Bayesian model for the period described above in Section 3, which uses the new IntCal13 calibration curve. This provides an updated estimate of 10,258 - 10,038 cal BP (95%; IntCal13) or $10,175 \pm 51$ ($\mu \pm \sigma$; IntCal13).

It should be noted that some have questioned the correlation between the Saksunarvatn in Europe and in Greenland (Davies et al., 2012; Bramham-Law et al., 2013).

4.2 *Askja-S tephra*

This tephra is from an ultra-Plinian eruption of the Askja volcanic centre in Iceland. It has very widespread distribution (Lane et al., 2011b; Davies et al., 2003; Turney et al., 2006; Pilcher et al., 2005; Lane et al., 2012b; Lind and Wastegård, 2011) and provides a useful marker early in the Holocene and so this is potentially an important marker layer for understanding the preboreal oscillation (Wohlfarth et al., 2006).

The tephra has been dated using Bayesian modelling by Wohlfarth et al. (2006) using a number of different methods. Their most robust model (B) gives a 95% range of 11,050-10,570 cal BP using IntCal04. This has been updated using IntCal13, and using the methods described in Section 2.2. The model employed uses the same data, assuming, as the original paper did, that the Askja is between 2 and 3 cm above the highest radiocarbon date in the sequence from Hässeldala port. The model uses rigidity averaging and outlier analysis. To check if the new methodology was comparable we ran the model first using IntCal04 which gave an error range of 11,175-10,608 at 95.4% or $10,923 \pm 157$ ($\mu \pm \sigma$; IntCal04) which is similar to (but slightly wider than) the

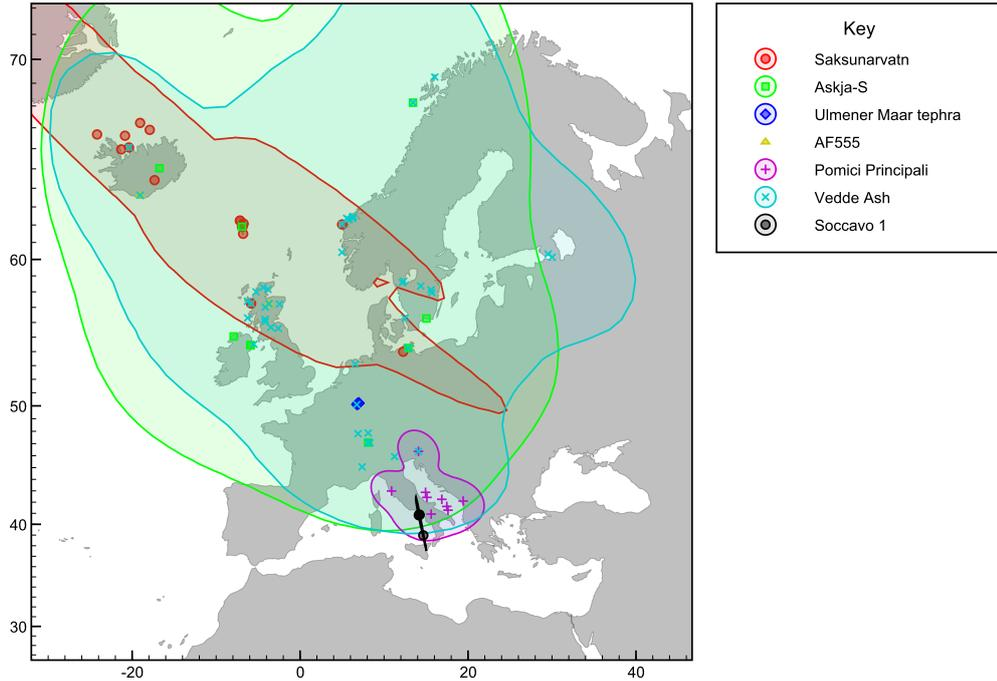


Fig. 3. Tephra dispersal recorded in the RESET database for eruptions in the range 10-12.5ka cal BP.

modelled result given by Wohlfarth et al. (2006). This was then incorporated into the main model described above in Section 3 which also uses constraints on the Askja-S from Soppensee (Lane et al., 2011b). As reported in Table 2 this gives an error range of 10,960 - 10,718 cal BP (95%; IntCal13) or $10,832 \pm 59$ ($\mu \pm \sigma$; IntCal13). This is currently the best estimate for the date of this tephra.

Major element data is available for this tephra (Lane et al., 2011b; Davies et al., 2003; Turney et al., 2006; Pilcher et al., 2005; Lane et al., 2012b; Lind and Wastegård, 2011).

4.3 *Ulmener Maar tephra*

This tephra, from a phreatomagmatic eruption in the Eifel volcanic field, Germany, has been found in sites in western Germany, and comes at an interesting point in the climatic succession where radiocarbon dating does not have high resolution.

The UMT has been varve dated to 11,000 varve yrs BP from Holzmaar (Zolitschka et al., 1995). AMS radiocarbon dates of the UMT in Holzmaar range between $9,515 \pm 75$ and $9,650 \pm 85$ ^{14}C years BP (Hajdas et al., 1995),

which agrees with an age of $9,610 \pm 40$ ^{14}C years BP from MFM sediments (Endres, 1997). The Holzmaar sequence has been incorporated into the overall Bayesian model for the period which gives an age estimate of 11,397 - 10,901 cal BP (95%; IntCal13) or $11,092 \pm 116$ ($\mu \pm \sigma$; IntCal13).

4.4 *AF555*

This is a rhyolitic ash layer only found distally within a single site (Abernethy Forest, Scotland), though from its chemical data it is most likely from Katla (Matthews et al., 2011). Given that its source must be in Iceland, its extent must be considerable and the AF 555 has the potential to constrain the onset of Holocene warming across Europe as, in Abernethy Forest, it is deposited after the warming has begun and around the point that mean July temperatures at this site reach 12 degrees.

The best age estimate for this is that provided by Matthews et al. (2011) with a Bayesian age model giving a range between 11,790-11,200 cal ka BP (IntCal09). Here, this model is updated within the overall model for the period, using IntCal13 to come up with a revised, and slightly tighter age estimate of 11,720 - 11,230 cal BP (95%; IntCal13) or $11,466 \pm 122$ ($\mu \pm \sigma$; IntCal13) which is now the best estimate for the age of this tephra.

4.5 *Pomici Principali (TM-7b)*

This is a Plinian eruption of the Campanian volcanic field, with tephra found in marine and terrestrial locations to the East of this (see Figure 3).

Smith et al. (2011) obtained an age for the large PP eruption of 12,158-11,915 cal BP (IntCal09) using the single published radiocarbon measurement (12,930-11,978 cal BP; calibrated date) from Di Vito et al. (2008) and data from Lake Bled (Lane et al., 2011a) which was imported as a prior into an OxCal model. The new combined model for the period incorporates all of the relevant dates using IntCal13 to give an age estimate of 12,092 - 11,847 cal BP (95%; IntCal13) or $11,999 \pm 52$ ($\mu \pm \sigma$; IntCal13) which is now the best estimate for the age of this tephra.

4.6 *Vedde Ash*

This is a a bi-modal rhyolitic and basaltic ash layer from an ultra-Plinian eruption that is most likely from Katla, Iceland. It is particularly important

within the tephra lattice because of its very wide distribution across Europe (Norrdahl and Hafliðason, 1992; Thordarson and Larsen, 2007; Larsen, 2010; Lane et al., 2012a; Tomlinson et al., 2012c; Birks et al., 1996; Björck and Wastegård, 1999; Blockley et al., 2007; Davies et al., 2001, 2005; Lane et al., 2011a,b, 2012b; Lowe and Turney, 1997; Matthews et al., 2011; Pilcher et al., 2005; Ranner et al., 2005; Schoning et al., 2001; Turney et al., 1997, 2001, 2006; Wastegård et al., 1998, 2000) as can be seen in Figure 3. The tephra has recently been shown to be able to differentiate between the timings of abrupt climate change within the Younger Dryas chronozone (Lane et al., 2013).

The tephra has been detected in Greenland ice cores and dated in ice-core years to $12,171 \pm 114$ yr b2k (GICC05 Rasmussen et al., 2006, ; maximum counting error quoted). It has also been dated to NGRIP SS09 11985-11988 ice core yr BP. Norrdahl and Hafliðason (1992) have suggested that the Skogar tephra (northern Iceland) is a more local correlative of the Vedde Ash, which shares the chemical compositional range (Lane et al., 2012b). The combined age model which draws on data from Kråkenes, Abernethy, Soppensee, Rotsee and Bled, provides a new estimate of 12,103 - 11,921 cal BP (95%; IntCal13) or $12,022 \pm 43$ ($\mu \pm \sigma$; IntCal13) which is in reasonable agreement with the GICC05 date.

4.7 *Soccavo 1*

This sub-Plinian eruption from the Campanian volcanic field (CVF), gave tephra which can be found in Italy and surrounding marine deposits (Pappalardo et al., 1999; Di Vito et al., 2008; Zanchetta et al., 2008; Smith et al., 2011; Albert et al., 2012). Local to the eruption there are pyroclastic density currents (PCD) interbedded with pumice lenses and an upper massive ash.

Charcoal in a palaeosol underlying Soccavo 1 tephra gives a ^{14}C age of $10,330 \pm 50$ yr BP (CAMS-38438 Di Vito et al., 1999) which calibrates to 12,390-11,990 cal BP (95.4%; IntCal09) or 12,395-11,975 cal BP (95.4%; IntCal13). This date has been incorporated, along with the CVF proximal sequence (Smith et al., 2011) into the overall Bayesian model for the period, giving a date of 12,391 - 12,017 cal BP (95%; IntCal13) or $12,198 \pm 112$ ($\mu \pm \sigma$; IntCal13) which is now the best estimate for the date of this tephra.

4.8 *Laacher See Tephra (LST)*

The LST is a very important tephra for northern Europe with wide coverage (see Figure 4). The tephra comes from a Phreato-Plinian eruption that occurred in the eastern Eifel volcanic field, Germany. The dispersal direction

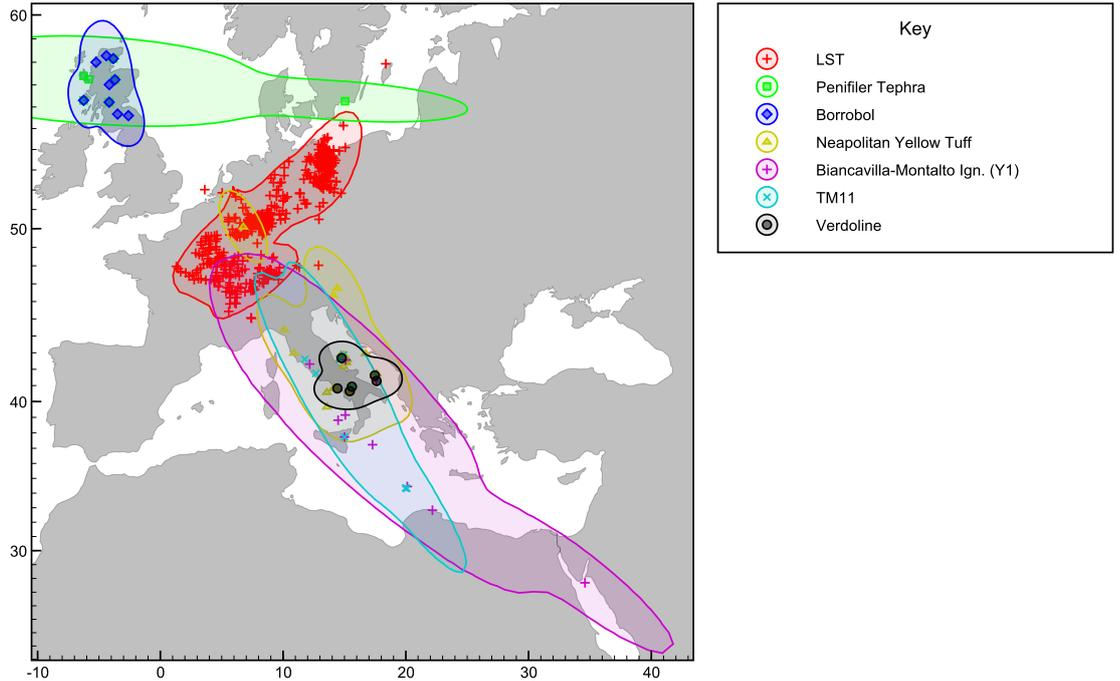


Fig. 4. Tephra dispersal recorded in the RESET database for eptions in the range 12.5-20ka cal BP.

changed throughout the eruption dispersing tephra all around the volcano and the distribution of this tephra has been studied in great detail both in its own right and as an important constraint for the end of the Lateglacial Interstadial (van den Bogaard and Schmincke, 1985; Riede and Wheeler, 2009; Riede et al., 2011; Lane et al., 2011b; Turney et al., 2006; Finsinger et al., 2008; Lane et al., 2012b; Housley et al., 2013).

The eruption has been dated to the late Allerød at $12,880 \pm 40$ varve years BP (Brauer et al., 1999), or $12,900 \pm 560$ years BP by $^{40}\text{Ar}/^{39}\text{Ar}$ dating (van den Bogaard, 1995). The overall Bayesian model for the period which has constraints from Holzmaar, Soppensee and Rotsee gives a calibrated radiocarbon age estimate of 13,020 - 12,860 cal BP (95%; IntCal13) or $12,944 \pm 40$ ($\mu \pm \sigma$; IntCal13), in good agreement with the other estimates.

4.9 *Penifiler tephra*

This is a tephra which is only known distally, but from its chemical composition (Davies et al., 2003; Pyne-O'Donnell, 2007; Pyne-O'Donnell et al., 2008; Matthews et al., 2011) and geographical distribution, is most likely from Iceland. In Scotland the tephra occurs closely associated with a climatic oscil-

lation which, chronologically speaking, is broadly consistent with the Older Dryas or GI-1d cold oscillations. Matthews et al. (2011) suggest this tephra occurs on the transition from cold to warm mean July temperatures.

This has been dated using a Bayesian age model by Matthews et al. (2011) to 14.08-13.68 cal ka BP (95.4% range; IntCal09). Here the age estimate is updated using the new data from IntCal13 and constrained within the overall tephra lattice. The eruption at Hässeldala port with a Borrobol-like chemistry (Wohlfarth et al., 2006) is assumed to be the Penifiler; this cannot be proven, because there seem to be a number of similar eruptions around the same time, but makes sense both climatically and chronologically (Matthews et al., 2011; Davies et al., 2012). This gives us an age estimate of 14,061 - 13,807 cal BP (95%; IntCal13) or $13,937 \pm 67$ ($\mu \pm \sigma$; IntCal13) which is now the best estimate for the age of this tephra.

4.10 *Borrobol*

This is a tephra which is only known distally, but as with the Penifiler tephra, with which it can be confused, its chemical composition (Turney et al., 1997, 2001; Pyne-O'Donnell, 2007; Ranner et al., 2005; Matthews et al., 2011) and distribution pattern imply that it is from Iceland. The layer in Scotland occurs toward the end of the early interstadial after peak mean July temperatures have already been achieved (Matthews et al., 2011). As with the Penifiler tephra, there may in fact be several 'Borrobol-like' tephra layers, and it is not clear how many of these have widespread geographical distributions (Davies et al., 2012).

This has been dated using a Bayesian age model for the Abernethy record by Matthews et al. (2011) to 14.14 - 13.95 cal ka BP (95.4% range; IntCal09) with a previous estimate by Turney et al. (1997) of c.14.4 cal ka BP. The suggestion of Davies et al. (2004) that there are two eruptions has been revised by Matthews et al. (2011). The age estimate is updated using the new integrated model. This gives an age estimate of 14,194 - 14,003 cal BP (95%; IntCal13) or $14,097 \pm 48$ ($\mu \pm \sigma$; IntCal13) which is now the best estimate for the age of this tephra.

4.11 *Neapolitan Yellow Tuff (NYT; TM-8)*

The NYT derives from an ultra-Plinian eruption from the Campanian volcanic field. It is subdivided into upper and lower members (see context field of the RESET database; Bronk Ramsey et al., 2014b). The lower member is more likely to be significant distally and is recorded at Lago Grande di Monticchio,

however the upper member may also be represented at some localities. The tephra is found extensively in central southern Europe with one occurrence North of the Alps (Bourne et al., 2010; Lane et al., 2011a; Magny et al., 2006; Pappalardo et al., 1999; Schmidt et al., 2002; Tomlinson et al., 2012a; Di Vito et al., 2008; Wulf et al., 2004, 2007, 2008; Zanchetta et al., 2008; Lane et al., 2014, See Figure 4;).

The best current age estimate is c. $12,100 \pm 170$ ^{14}C yr BP which is $14,870 - 13,510$ cal BP (95%; IntCal04) (Siani et al., 2004). The varve age for TM-8 in LGdM is $14,120 \pm 710$ yr BP (Wulf et al., 2004, 2008). However there are also radiocarbon dates from under the tephra layer which suggest younger dates (see for example Alessio et al., 1971; Scandone et al., 1991), while K-Ar dates (Cassignol and Gillot, 1982) and $^{40}\text{Ar}/^{39}\text{Ar}$ dates, the most precise date estimate being $14,900 \pm 400$ BP at 2σ (Deino et al., 2004), suggest slightly older dates. Working on the principle that if anything radiocarbon dates are likely to be underestimates (due to more recent contamination), and Ar dates over-estimates, the date conclusion of Siani et al. (2004) seems most likely to be secure, however, there is clearly a need for more new radiocarbon data.

There is not much that can be done to improve on the absolute age of this eruption, on the basis of the available evidence. With the new calibration curve the terrestrial ^{14}C age of $12,100 \pm 170$, now dates to a range of $14,717 - 13,563$ cal BP (95.4%; IntCal13) or $14,066 \pm 293$ ($\mu \pm \sigma$; IntCal13). The marine measurement from MD90917, which is $12,660 \pm 110$ (Siani et al., 2000, date is given as $12,260 \pm 110$ but ‘corrected’ by 400 years), along with the ΔR for the Adriatic Sea of 54 ± 30 (Siani et al., 2000) now calibrates to a range of $14,681 - 13816$ cal BP (95.4%; Marine13) or 14181 ± 222 ($\mu \pm \sigma$; Marine13). Using a combination of these two calibrated dates, which are in agreement, gives a combined estimate range of $14,433 - 13,795$ cal BP (95%) or $14,085 \pm 154$ cal BP ($\mu \pm \sigma$). This is the prior used for the NYT in the integrated Bayesian model (see Section 3). The posterior estimate from the model is a range of $14,561 - 13,886$ cal BP (95%; IntCal13) or $14,194 \pm 170$ ($\mu \pm \sigma$; IntCal13) which is the best estimate, including other constraints. Note the new calibration curve has made quite a large difference here, and the radiocarbon dates are further from the $^{40}\text{Ar}/^{39}\text{Ar}$ date of Deino et al. (2004), but closer to the LGdM date of Wulf et al. (2004, 2008).

4.12 *Biancavilla Ign. (Y-1)*

This tephra derives from a Plinian eruption of Etna, southern Italy, and is widely found in marine cores from the Mediterranean (see Figure 4).

Unit name	95% range (cal BP)	$\mu \pm \sigma$ (cal BP)
Biancavilla Ignimbrites	17,605 - 17,065	17,335 \pm 139
TM-11	18,349 - 17,870	18,106 \pm 120
D2a Giarre	18,501 - 18,051	18,282 \pm 112
D1a Giarre	18,818 - 18,550	18,688 \pm 68
TM-12-1	19,839 - 19,421	19,626 \pm 106

Table 5

Revised dates for the main units surrounding the Y-1 from mount Etna updated for IntCal13 (after Albert et al., 2013).

Albert et al. (2013) discuss the chronology of this sequence of eruptions in detail and estimate the date of the Biancavilla-Montalto Ignimbrite to be 17,670 - 16,965 cal BP (95% IntCal09) on the basis of Siani et al. (2001). This has been updated on the basis of IntCal13 to be 17,605 - 17,065 (95%; IntCal13) or $17,335 \pm 139$ ($\mu \pm \sigma$; IntCal13) on the same basis. See Appendix A.3 for calibration code for this tephra layer, the TM-11 and Verdoline. The new chronology for the sequence at Etna is given in Table 5.

4.13 *TM-11*

This tephra derives from a Plinian eruption of Etna and is found in marine and lacustrine deposits. It has been confused with the Biancavilla-Montalto Ignimbrite and thus sometimes labelled as the Y-1 (Albert et al., 2013).

TM-11 has a varve age of $16,440 \pm 820$ yr BP in Lago Grande di Monticchio (Wulf et al., 2004, 2008). The relationship of this tephra to the Verdoline has been used by Albert et al. (2013) to derive an age of 17,640 - 18,324 cal BP (95% IntCal09). Details are given in Appendix A.3. This has updated on the basis of IntCal13 to be 18,349 - 17,870 (95%; IntCal13) or $18,106 \pm 120$ ($\mu \pm \sigma$; IntCal13).

4.14 *Verdoline (TM-12)*

This tephra comes from a sub-Plinian eruption of Somma Vesuvius and has a fairly limited extent in the Italian peninsula and Adriatic (Andronico et al., 1995; Siani et al., 2004; Wulf et al., 2004, 2007).

An approximate age of $19,145 \pm 260$ cal BP (Marine04) is given by (Siani et al., 2004, identified as L8 in MD90-917) from a radiocarbon date on mono-specific planktonic foraminifera of $15,920 \pm 130$ ^{14}C yr BP supplemented by charcoal dates of $16,130 \pm 110$ ^{14}C yr BP (Andronico et al., 1995; Siani et al., 2001) and $15,870 \pm 90$ reported in Siani et al. (2001, supplemental information). The varve age for TM-12 from Lago Grande di Monticchio is $17,560 \pm 880$ yr BP

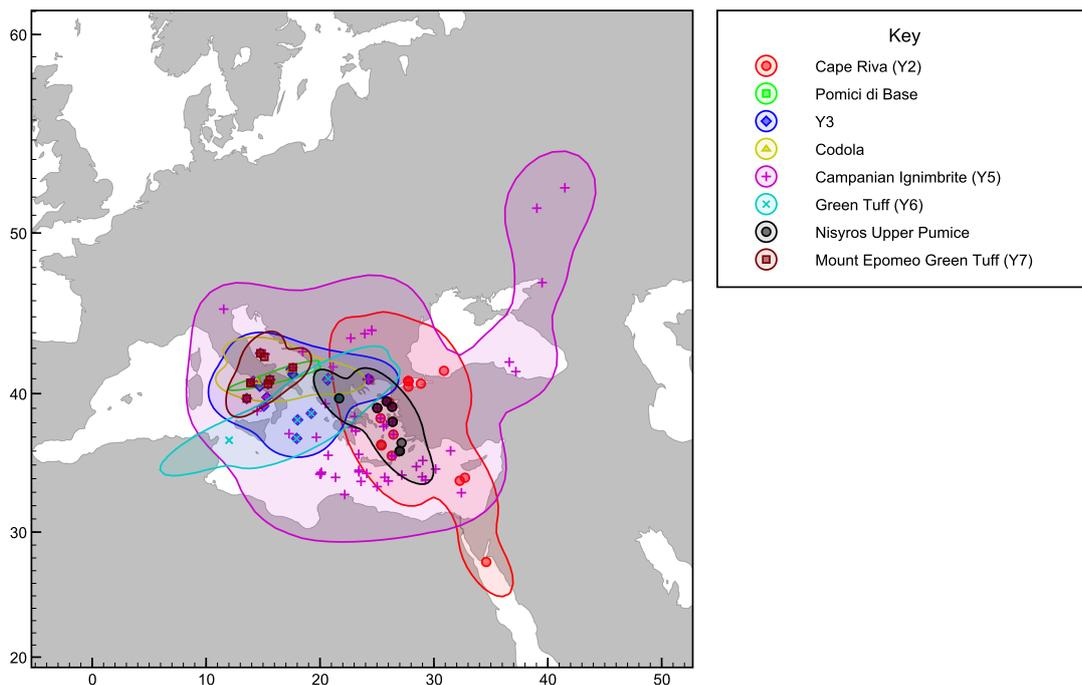


Fig. 5. Tephra dispersal recorded in the RESET database for eruptions in the range 20 - 60ka cal BP.

(Wulf et al., 2004, 2008).

Here the same data available to Siani et al. (2004) is reanalysed in the light of the new IntCal13 calibration dataset. The marine radiocarbon date from MD90-917 is $16,320 \pm 130$ ^{14}C yr BP in uncorrected form, which can be used with the ΔR for the Adriatic Sea of 54 ± 30 (Siani et al., 2000). This is combined with the terrestrial dates from Siani et al. (2001) to get a calibration of 19,435 - 19,025 cal BP (95.4%; IntCal13/Marine13) or $19,226 \pm 104$ ($\mu \pm \sigma$; IntCal13/Marine13). The details of the combination are given in Appendix A.3. This is the best current estimate for the absolute date of this eruption.

4.15 *Cape Riva (Y-2)*

This is an explosive Plinian eruption from the Santorini volcanic centre (Druitt et al., 1989; Vespa et al., 2006), with widespread deposits in the Eastern Mediterranean (see Figure 5). This tephra has been correlated to the widespread Y-2 marine tephra horizon.

Lee et al. (2013) have used a Bayesian model to date the eruption giving a 68% range of 22,157 - 21,567 cal BP. This is based on data from the Megali Limi basin (Levos, Greece; Margari et al., 2009), Tenaghi Philippon (Muller

et al., 2011), Lake Iznik (Turkey; Roeser et al., 2012) and the Philippi peat basin (Greece; Seymour et al., 2004). The eruption was previously dated by an AMS radiocarbon date on single charcoal from a layer covered by ignimbrites at c. $21,705 \pm 311$ cal BP (1σ ; IntCal04 Erikson et al., 1990; Vespa et al., 2006) which is in good agreement. Here the model of Lee et al. (2013) is updated to include outlier analysis, take account of the new data in IntCal13, and the new link between Tenaghi Philippon and the Y-3 (See section 4.17 and Albert et al., 2014). The details of this combined model are given in Appendix A.4. The model gives a best estimate date for the Cape Riva (Y-2) tephra of 22,373 - 21,888 cal BP (68% range), 22,523 - 21,308 cal BP (95% range) or $22,024 \pm 321$ ($\mu \pm \sigma$; IntCal13).

4.16 *Pomici di Base (TM-13)*

This is a Plinian eruption from the Somma-Vesuvius volcanic centre (Andronico et al., 1995; Siani et al., 2004) with tephra dispersal similar to that of the Verdoline eruption (see Figure 5).

Pomici di Base is dated to c. $18,220 \pm 140$ ^{14}C yr BP (22,220 - 21,405 cal BP, IntCal09; Siani et al., 2004) by a single radiocarbon date (GifA 98095). Alternatively, the varve age for TM-13 from Lago Grande di Monticchio is $19,280 \pm 960$ yr BP (Wulf et al., 2004, 2008). Recalibrating the terrestrial radiocarbon date gives us a range of 22,417 - 21,754 cal BP (95%; IntCal13) or $22,0181 \pm 173$ cal BP ($\mu \pm \sigma$; IntCal13) which is now the best estimate for the age of this tephra.

4.17 *Y-3 Tephra (TM-15)*

This tephra is from a major Plinian eruption from the Campanian volcanic field with widespread tephra dispersal (Figure 5; Buccheri et al., 2002b,a; Pappalardo et al., 1999; Di Vito et al., 2008; Wulf et al., 2004, 2008; Zanchetta et al., 2008; Albert et al., 2014). Di Vito et al. (2008) argue this is the distal correlate of the VRa products in the Campanian volcanic field.

The tephra is dated in the Tyrrhenian Sea to c. $25,570 \pm 110$ ^{14}C yr BP in marine core C45 [$30,530 \pm 160$ yr cal BP; Marine09] and c. $26,030 \pm 150$ ^{14}C yr BP [$30,820 \pm 170$ yr cal BP; Marine09] in core C106 (Buccheri et al., 2002b,a), on foraminifera sampled 3 and 4 cm below the layer.

This age estimate of the eruption is reconsidered here. For the Tyrrhenian Sea, Siani et al. (2000) report four estimates for ΔR which average to give 70 ± 48 . These are used together with the Marine13 calibration and a Bayesian model

Layer/Labcode	¹⁴ C date (BP)	Depth (cm)	EF depth (cm)
Core C106			
Core top		0.0	0.0
Vesuvius AD79 top		55.5	55.5
Vesuvius AD79 bottom		110.0	55.5
GX-26471	3470 ± 40	140.0	85.5
GX-26472	5660 ± 40	200.0	145.5
GX-25380	8160 ± 70	250.0	195.5
GX-25381	9870 ± 100	310.0	255.5
GX-25382	12870 ± 100	370.0	315.5
GX-26473	17110 ± 60	470.0	415.5
Y-3 top		565	510.5
Y-3 bottom		579	510.5
GX-26474	26030 ± 150	583.0	514.5
Core C45			
Core top		0.0	0.0
Vesuvius AD79 top		18.0	18.0
Vesuvius AD79 bottom		25.0	18.0
	8500 ± 50	97.0	90.0
Pomici Principale top		151.0	144.0
Pomici Principale bottom		152.0	144.0
	19490 ± 100	309.0	301.0
Y-3 top		379.5	371.5
Y-3 bottom		383.0	371.5
	25570 ± 110	386.0	374.5
CI top		456.5	445.0
CI bottom		460.0	445.0

Table 6

Radiocarbon data from cores C106 (Buccheri et al., 2002b) and C45 (Buccheri et al., 2002a) in the Tyrrhenian Sea, which contain tephra layers from the Neapolitan volcanoes.

to remodel the data from both the C106 and C45 cores together. For the age depth model event-free (EF) depth scales are used which takes into account the depositions of the main tephra layers (see Table 6). The online supplement A.5 gives the full code for this model which allows us to make full use of the uncertainty in deposition rate and when interpolating from the radiocarbon dates. This gives us a range of 29,541 - 28,618 cal BP (95%; Marine13) or $29,096 \pm 246$ cal BP ($\mu \pm \sigma$; Marine13).

However, in addition to this data Albert et al. (2014) show that the Y-3 is identified at a depth of 9.7m in the sequence at Tenaghi Philippon. This information can be used to link the marine model given in Appendix A.5 with the model for the Y-2 from Lee et al. (2013), giving a combined model that provides dates for both the Y-2 and the Y-3 (see Appendix A.4). This combined model gives a best estimate date for the Y-3 tephra of 29,248 - 28,895 cal BP (68% range), 29,410 - 28,710 cal BP (95% range) or $29,059 \pm 178$ ($\mu \pm \sigma$; IntCal13/Marine13). This is the best current estimate of the age of this tephra.

4.18 *Codola (TM-16b)*

The Codola tephra is from a Plinian eruption of the Somma-Vesuvius volcanic centre (Andronico et al., 1995; Siani et al., 2004).

The best age estimate is given by Di Vito et al. (2008) which is $30,680 \pm 780$ (1σ equivalent, or $\pm 1,560$ 2σ equivalent). This is based on extrapolation between the varve ages for TM-16a and TM-16b (top and base) of $30,240 \pm 1510$ and $31,120 \pm 1560$ yr BP in Lago Grande di Monticchio (Wulf et al., 2007). It has also been dated to c. $25,100 \pm 400$ ^{14}C yr BP (Alessio et al., 1974), which calibrates to $30,320 - 28,370$ cal BP (95%; IntCal13) or $29,250 \pm 480$ cal BP ($\mu \pm \sigma$; IntCal13).

4.19 *Campanian Ignimbrite (Y-5; TM-18)*

The Campanian Ignimbrite (CI) is from an ultra-Plinian eruption from the Campanian volcanic field, and is the largest eruption in Europe of the period of study (see Figure 5; Pappalardo et al., 1999; Di Vito et al., 2008; Zanchetta et al., 2008; Pyle et al., 2006). The CI eruption dispersed $250 - 300 \text{ km}^3$ of tephra or $104 - 125 \text{ km}^3$ of magma (dense rock equivalent) over 3.7 million km^2 (Costa et al., 2012) forming on the most widespread tephra units in Europe.

The eruption is well dated by a single crystal $^{40}\text{Ar}/^{39}\text{Ar}$ date in in situ proximal deposits to $39,280 \pm 110$ yr BP (2σ ; Vivo et al., 2001). The CI is subdivided into fall, main flow and upper flow (see context field in the RESET database). Investigation of distal CI deposits within the RESET project have shown that the upper flow is more widely distributed than previously thought. The fall and main flow components are both represented at Lago Grande di Monticchio. Y-5 is the marine equivalent marker layer. This tephra is near the limit of radiocarbon dating but has also been dated using rigorous ABOX radiocarbon methods on charcoal which is found beneath the tephra (Wood et al., 2012). This data has been modelled using IntCal13 (see Appendix A.6) to estimate the date of the overlying tephra and obtain a date of $39,490 - 38,430$ cal BP (95%; IntCal13) or $38,950 \pm 270$ cal BP ($\mu \pm \sigma$; IntCal13) which is in agreement with the $^{40}\text{Ar}/^{39}\text{Ar}$ date.

4.20 *Green Tuff (Y-6)*

This tephra is from an ultra-Plinian eruption of Pantelleria in the Sicily Channel (Civetta et al., 1988; Cornette et al., 1983; Mahood and Hildreth, 1986).

The tephra was originally K/Ar dated between c.47-51 ka by Cornette et al. (1983), c.45-50 ka by Mahood and Hildreth (1986) and c.47-50 ka by Civetta et al. (1988). More recently the Green Tuff (Y-6) has been reanalysed via the $^{40}\text{Ar}/^{39}\text{Ar}$ technique to 45.7 ± 1 ka (2σ Scaillet et al., 2013) which is taken to be the best estimate here.

4.21 *Nisyros Upper Pumice*

The Nisyros Upper Pumice (NUP) is a sub-Plinian eruption from Nisyros in the Hellenic Arc volcanic region. None-the-less the tephra is found widely in the Aegean region (see Figure 5; Limburg and Varekamp, 1991; Hardiman, 1999; Pyle and Margari, 2009).

Tomlinson et al. (2012b) suggest an age of c.47 ka based on their review of the dating, following Limburg and Varekamp (1991). Alternatively, Pyle and Margari (2009) give c. 46 ± 5.7 ka. However, Karkanias et al. (2014), present stratigraphic evidence from Theopetra Cave in Greece, which shows that the NUP pre-dates the Green Tuff (Y-6) and deduce an age which is greater than 50.4 ka cal BP. The existing ages, based mainly on radiocarbon dating close to the limits of the method, are therefore under-estimates of the tephra age.

4.22 *Mount Epomeo Green Tuff (MEGT; TM-19)*

The MEGT was produced by an ultra-Plinian caldera forming eruption of the volcanic island of Ischia. Ischia is located in the bay of Naples, Italy and is the most westerly volcano of the Phlegraean Volcanic District (Vezzoli, 1988; Brown et al., 2008).

The proximal age of the MEGT was determined using the K/Ar method at about 52-58 ka (Gillot et al., 1982). MEGT was correlated to the distal TM-19 tephra at Monticchio (Wulf et al., 2004) and this layer is directly dated using $^{40}\text{Ar}/^{39}\text{Ar}$ to 55 ± 2 ka (1σ) (Watts et al., 1996). The $^{40}\text{Ar}/^{39}\text{Ar}$ age of TM-19 indicates that its $60,060 \pm 3,000$ yrs BP varve age (Wulf et al., 2012) may present a slight overestimate. Tomlinson et al. (2014) demonstrate that the prominent distal Y-7 marker tephra correlates to the MEGT eruption and a $^{40}\text{Ar}/^{39}\text{Ar}$ age of 56 ± 4 ka (1σ) for this tephra recorded on Stromboli Island, southern Tyrrhenian Sea (Kraml, 1997), supports the TM-19 $^{40}\text{Ar}/^{39}\text{Ar}$ age. The diagnostic major and trace element glass chemistry of the MEGT eruption and distal equivalents are presented in Tomlinson et al. (2014) and it is recommended that the $^{40}\text{Ar}/^{39}\text{Ar}$ age of TM-19 (Watts et al., 1996) provides the best age estimate for the MEGT eruption.

5 Conclusion

Table 7 provides an update on the estimated age of key late Quaternary tephra layers based on the research carried out in the RESET project and through other initiatives such as the development of the IntCat13 and Marine13 calibration curves (Reimer et al., 2013). This provides the best assessment of individual tephra ages that can be made on the basis of current information and procedures, and hence provides a working lattice-age-model until matters can be further improved. However, this chronology is not an end in itself; it is only important because these tephra horizons are an important tool in the integration of chronological information from a whole range of records (for example, forming a key element in the INTIMATE database and chronology integration tool: Bronk Ramsey et al., 2014a).

There is clearly more that needs to be done on a number of fronts. The research reported here shows the value of correlating tephra layers, especially when they can be related to key sequences such as that at Lago Grande di Monticchio, and the Greenland Ice cores. There remain many tephra layers, including those not on the list above which have potential utility as chronological markers but whose identification in distal deposits is problematic often due to indistinct chemical compositions. Despite the chronological advances made over the last few years there are also some important tephra layers which have poor chronological constraint: just from those listed in table 7, these include the Neapolitan Yellow Tuff (NYT), Codola (C-10) and the Nisyros Upper Pumice (NUP).

The RESET project has demonstrated a number of different ways that the tephra lattice can be directly used to improve our understanding of past processes. One type of application is where tighter age control can be gained by cross correlation between environmental records and the layer-counted ice cores (see, for example, Matthews et al., 2011), or annually varved lake sediments (Lane et al., 2013). Another is the use of tephra layers as widespread markers which can help to understand processes of change, such as the spread of anatomically modern humans into Europe and the regional extinction of Neanderthals (Lowe et al., 2012). Tephra horizons can also be used as an independent test of dating techniques and their associated age models (see, for example, Karkanas et al., 2014).

The updated age estimates for key tephra layers reported here will have two main applications. In the first instance, those sites where these tephra layers are found can now be dated to higher precision against the reference timescales of IntCal13 and GICC05. Perhaps equally importantly, other sites which are dated by radiocarbon alone can now be more accurately aligned to those records where tephra are present. In addition this paper also presents a

methodology for the integration of information from multiple records, where tephra layers provide an inter-correlated lattice that can be used by others to further refine and extend the chronology of the late Quaternary.

6 Acknowledgements

The research and developments behind this paper were conducted in support of a NERC-funded project on Response of Humans to Abrupt Environmental Transitions (NE/E015670/1). The authors would like to express their thanks to NERC for funding and to all the other members of the RESET team, who contributed in different ways to the construction of the tephra lattice.

References

- Albert, P. G., Hardiman, M., Keller, J., Tomlinson, E. L., Bourne, A. J., Smith, V., Wulf, S., Zanchetta, G., Sulpizio, R., Mller, U. C., Pross, J., Ottolini, L., Matthews, I. P., Blockley, S. P., Menzies, M. A., 2014. Revisiting the Y-3 tephrostratigraphic marker: a new diagnostic glass geochemistry, age estimate, and details on its climatostratigraphic context. *Quaternary Science Reviews* in review; this volume.
- Albert, P. G., Tomlinson, E. L., Lane, C. S., Wulf, S., Smith, V. C., Coltelli, M., Keller, J., Castro, L. D., Manning, C. J., Müller, W., Menzies, M. A., 2013. Late glacial explosive activity on Mount Etna: Implications for proximal-distal tephra correlations and the synchronisation of Mediterranean archives. *Journal of Volcanology and Geothermal Research* 265 (0), 9–26.
- Albert, P. G., Tomlinson, E. L., Smith, V. C., Roberto, D. A., Todman, A., Rosi, M., Marani, M., Muller, W., Menzies, M. A., 2012. Marine-continental tephra correlations: Volcanic glass geochemistry from the Marsili Basin and the Aeolian Islands, Southern Tyrrhenian Sea, Italy. *Journal of Volcanology and Geothermal Research* 229-230, 74–94.
- Alessio, M., Bella, F., Improta, S., 1974. University of Rome Carbon-14 Dates XII. *Radiocarbon* 16 (3), 358–367.
- Alessio, M., Bella, F., Improta, S., Belluomini, G., Cortesi, C., Turi, B., 1971. University of Rome Carbon-14 dates IX. *Radiocarbon* 13, 395–411.
- Andersen, K. K., Svensson, A., Johnsen, S. J., Rasmussen, S. O., Bigler, M., Röthlisberger, R., Ruth, U., Siggaard-Andersen, M. L., Peder Steffensen, J., Dahl-Jensen, D., et al., 2006. The Greenland ice core chronology 2005, 15–42ka. Part 1: Constructing the time scale. *Quaternary Science Reviews* 25 (23), 3246–3257.
- Andrews, J. T., Geirsdóttir, A., Hardardóttir, J., Principato, S., Grönvold, K.,

Stratotype (LGdM, Italy)	Tephra name (code)	Marine marker	Volcanic source	Eruption type	Date (μ \pm σ cal BP)	Timescale	Reference
	Saksunarvatn		Grimsvotn	Ultra-Plinian	10,297 \pm 1 [45] ¹	GICC05	Rasmussen et al. (2006)
	Askja-S		Askja	Ultra-Plinian	10,175 \pm 51	IntCall3	Lohne et al. (2013), this paper
	Ulmener Maar tephra		Ulmener Maar	Ultra-Plinian	10,832 \pm 59	IntCall3	Wohlfarth et al. (2006); Lane et al. (2011b), this paper
	AF555		<i>Katla</i> ²	Phreatomagmatic	11,092 \pm 116	IntCall3	Zolitschka et al. (1995), this paper
	Pomici Principali (PP)	C-1	CVF ³	Plinian	11,466 \pm 122	IntCall3	Mathews et al. (2011), this paper
TM-7b	Vedde Ash		<i>Katla</i> ²	Plinian	11,999 \pm 52	IntCall3	Smith et al. (2011); Lane et al. (2011a), this paper
				Ultra-Plinian	12,121 \pm 1 [57] ¹	GICC05	Rasmussen et al. (2006)
	Soccavo 1		CVF ³	Sub-Plinian	12,022 \pm 43	IntCall3	Lohne et al. (2013); Lotter and Zbinden (1989); Hajdas et al. (1993); Lane et al. (2011b,a), this paper
	Laacher See Tephra (LST)		Laacher See	Phreato-Plinian	12,198 \pm 112	IntCall3	Di Vito et al. (1999), this paper
	Penifiler Tephra		<i>Icelandic</i> ²	Plinian	12,880 \pm 40	Varve (MFM)	Brauer et al. (1999)
	Borrobol		<i>Icelandic</i> ²	Plinian	12,944 \pm 40	IntCall3	Zolitschka et al. (1995); Hajdas et al. (1993); Lane et al. (2011b,a), this paper
TM-8	Neapolitan Yellow Tuff (NVT)	C-2	CVF ³	Ultra-Plinian	13,937 \pm 67	IntCall3	Mathews et al. (2011); Wohlfarth et al. (2006), this paper
	Biancavilla-Montalto Ign.		Etna	Plinian	14,097 \pm 48	IntCall3	Mathews et al. (2011), this paper
TM-11	TM-11	[Y-1]	Etna	Plinian	14,194 \pm 170	IntCall3	Siani et al. (2004), this paper
TM-12	Verdoline	[Y-1] ⁴	Vesuvius	Sub-Plinian	14,940 \pm 100	Ar-Ar	Deino et al. (2004)
	Cape Riva	Y-2	Santorini	Plinian	17,335 \pm 139	IntCall3	Albert et al. (2013), this paper
TM-13	Pomici di Base		Vesuvius	Plinian	18,106 \pm 120	IntCall3	Albert et al. (2013), this paper
TM-15	Y-3 Tephra	Y-3	CVF ³	Plinian	19,226 \pm 104	IntCall3/Marinel3	Siani et al. (2004), this paper
TM-16b	Codola	C-10	Vesuvius	Plinian	22,024 \pm 321	IntCall3	Lee et al. (2013); Margari et al. (2009); Muller et al. (2011); Roesser et al. (2012); Seymour et al. (2004), this paper
				Ultra-Plinian	22,081 \pm 173	IntCall3	Siani et al. (2004), this paper
TM-18	Campanian Ignimbrite (CI)	Y-5, C-13	CVF ³	Ultra-Plinian	29,059 \pm 178	IntCall3/Marinel3	Buccheri et al. (2002b,a); Albert et al. (2014); Muller et al. (2011), this paper
	Green Tuff	Y-6	Pantelleria	Ultra-Plinian	30,680 \pm 780	Varve (LGdM)	Di Vito et al. (2008)
	Nisyros Upper Pumice		Nisyros	Sub-Plinian	29,250 \pm 480	IntCall3	Alessio et al. (1974), this paper
TM-19	Mount Epomeo Green Tuff (MEGT)	Y-7	Ischia	Ultra-Plinian	39,280 \pm 55	Ar-Ar	Vivo et al. (2001)
				Ultra-Plinian	38,950 \pm 270	IntCall3	Wood et al. (2012), this paper
				Ultra-Plinian	45,700 \pm 500	Ar-Ar	Scaillet et al. (2013)
				Ultra-Plinian	>50,400		Karkanias et al. (2014)
				Ultra-Plinian	55,000 \pm 2,000	Ar-Ar	Watts et al. (1996)

Table 7. Main tephra layers that make up the tephra lattice with their estimates updated (in bold) in this paper; all uncertainties are quoted at 1σ for consistency. ¹ Errors against the GICC05 do not include counting uncertainties in that timescale: 1σ equivalent error in timescale is given in square brackets. ² Source inferred from chemical composition; tephra only known distally. ³ Campanian Volcanic Field, Italy. ⁴ The TM-11 tephra has been given the name Y-1 in the Central Adriatic.

- Kristjansdóttir, G. B., Helgadóttir, G., Drexler, J., Sveinbjörnsdóttir, A., 2002. Distribution, sediment magnetism and geochemistry of the Saksunarvatn (10 180 60 cal. yr BP) tephra in marine, lake, and terrestrial sediments, northwest Iceland. *Journal of Quaternary Science* 17 (8), 731–745.
- Andronico, D., Calderoni, G., Cioni, R., Sbrana, A., Sulpizio, R., Santacroce, R., 1995. Geological map of Somma-Vesuvius Volcano. *Periodico di Mineralogia* 64, 77–78.
- Birks, H. H., Gulliksen, S., Hafliðason, H., Mangerud, J., Possnert, G., 1996. New Radiocarbon Dates for the Vedde Ash and the Saksunarvatn Ash from Western Norway. *Quaternary Research* 45 (2), 119–127.
- Björck, J., Wastegård, S., 1999. Climate oscillations and tephrochronology in eastern middle Sweden during the last glacial-interglacial transition. *Journal of Quaternary Science* 14 (5), 399–410.
- Blaauw, M., Christen, J. A., 2005. Radiocarbon peat chronologies and environmental change. *Journal of the Royal Statistical Society Series C-Applied Statistics* 54, 805–816.
- Blockley, S. P. E., Lane, C. S., Lotter, A. F., Pollard, A. M., 2007. Evidence for the presence of the Vedde Ash in Central Europe. *Quaternary Science Reviews* 26 (25-28), 3030–3036.
- Bourne, A. J., Lowe, J. J., Trincardi, F., Asioli, A., Blockley, S. P. E., Wulf, S., Matthews, I. P., Piva, A., Vigliotti, L., 2010. Distal tephra record for the last ca 105,000 years from core PRAD 1-2 in the central Adriatic Sea: implications for marine tephrostratigraphy. *Quaternary Science Reviews* 29 (23-24), 3079–3094.
- Bramham-Law, C. W. F., Theuerkauf, M., Lane, C. S., Mangerud, J., 2013. New findings regarding the Saksunarvatn Ash in Germany. *Journal of Quaternary Science* 28 (3), 248–257.
- Brauer, A., Endres, C., Negendank, J. F. W., 1999. Lateglacial calendar year chronology based on annually laminated sediments from Lake Meerfelder Maar, Germany. *Quaternary International* 61 (1), 17–25.
- Bronk Ramsey, C., 2008. Deposition models for chronological records. *Quaternary Science Reviews* 27 (1-2), 42–60.
- Bronk Ramsey, C., 2009a. Bayesian analysis of radiocarbon dates. *Radiocarbon* 51 (1), 337–360.
- Bronk Ramsey, C., 2009b. Dealing with outliers and offsets in radiocarbon dating. *Radiocarbon* 51 (3), 1023–1045.
- Bronk Ramsey, C., Albert, P., Blockley, S., Hardiman, M., Lane, C., Macleod, A., Matthews, I. P., Muscheler, R., Palmer, A., Staff, R. A., 2014a. Integrating timescales with time-transfer functions: a practical approach for an INTIMATE database. *Quaternary Science Reviews* submitted.
- Bronk Ramsey, C., Housley, R. A., Lane, C., Smith, V. C., Pollard, A. M., 2014b. The RESET database and associated analytical tools. *Quaternary Science Reviews* submitted.
- Bronk Ramsey, C., Lee, S., 2013. Recent and Planned Developments of the Program OxCal. *Radiocarbon* 55 (2-3), 720–730.

- Brown, R., Orsi, G., de Vita, S., 2008. New insights into Late Pleistocene explosive volcanic activity and caldera formation on Ischia (southern Italy). *Bulletin of Volcanology* 70 (5), 583–603.
- Buccheri, G., Bertoldo, M., Coppa, M., Munno, R., Pennetta, M., Siani, G., Valente, A., Vecchione, C., 2002a. Evoluzione sedimentaria e paleoclimatologia tardo-quadernaria della scarpata continentale del Golfo di Policastro (Mar Tirreno meridionale). *Bollettino della Società Geologica Italiana* 121 (2), 187–210.
- Buccheri, G., Capretto, G., Donato, D. V., Esposito, P., Ferruzza, G., Pescatore, T., Ermolli, R. E., Senatore, M. R., Sprovieri, M., Bertoldo, M., Carella, D., Madonia, G., 2002b. A high resolution record of the last deglaciation in the southern Tyrrhenian Sea: environmental and climatic evolution. *Marine Geology* 186 (3-4), 447–470.
- Cassignol, C., Gillot, P. Y., 1982. Range and effectiveness of unspiked potassium-argon dating : experimental ground work and application. In: Odin, G. (Ed.), *Numerical Dating in Stratigraphy*. Wiley, New York, p. 160.
- Civetta, L., Cornette, Y., Gillot, P. Y., Orsi, G., 1988. The eruptive history of Pantelleria (Sicily channel) in the last 50 ka. *Bulletin of Volcanology* 50 (1), 47–57.
- Cornette, Y., Crisci, G. M., Gillot, P. Y., Orsi, G., 1983. Recent volcanic history of Pantelleria: a new interpretation. *Journal of Volcanology and Geothermal Research* 17 (1-4), 361–373.
- Costa, A., Folch, A., Macedonio, G., Giaccio, B., Isaia, R., Smith, V., 2012. Quantifying volcanic ash dispersal and impact of the Campanian Ignimbrite super-eruption. *Geophysical Research Letters* 39 (10).
- Davies, S. M., Abbott, P. M., Pearce, N. J. G., Wastegård, S., Blockley, S. P. E., 2012. Integrating the INTIMATE records using tephrochronology: rising to the challenge. *Quaternary Science Reviews* 36, 11–27.
- Davies, S. M., Hoek, W. Z., Bohncke, S. J. P., Lowe, J. J., O'Donnell, S. P., Turney, C. S. M., 2005. Detection of Lateglacial distal tephra layers in the Netherlands. *Boreas* 34 (2), 123–135.
- Davies, S. M., Turney, C. S. M., Lowe, J. J., 2001. Identification and significance of a visible, basalt-rich Vedde Ash layer in a Late-glacial sequence on the Isle of Skye, Inner Hebrides, Scotland. *Journal of Quaternary Science* 16 (2), 99–104.
- Davies, S. M., Wastegård, S., Wohlfarth, B., 2003. Extending the limits of the Borrobol Tephra to Scandinavia and detection of new early Holocene tephras. *Quaternary Research* 59 (3), 345–352.
- Davies, S. M., Wohlfarth, B., Wastegård, S., Andersson, M., Blockley, S. P. E., Possnert, G., 2004. Were there two Borrobol Tephras during the early Lateglacial period: implications for tephrochronology? *Quaternary Science Reviews* 23 (5-6), 581–589.
- Deino, A. L., Orsi, G., de Vita, S., Piochi, M., 2004. The age of the Neapolitan Yellow Tuff caldera-forming eruption (Campi Flegrei caldera Italy) assessed

- by $^{40}\text{Ar}/^{39}\text{Ar}$ dating method. *Journal of Volcanology and Geothermal Research* 133 (1-4), 157–170.
- Di Vito, M. A., Isaia, R., Orsi, G., Southon, J., de Vita, S., D’Antonio, M., Pappalardo, L., Piochi, M., 1999. Volcanism and deformation since 12,000 years at the Campi Flegrei caldera (Italy). *Journal of Volcanology and Geothermal Research* 91 (2-4), 221–246.
- Di Vito, M. A., Sulpizio, R., Zanchetta, G., D’Orazio, M., 2008. The late Pleistocene pyroclastic deposits of the Campanian Plain: New insights into the explosive activity of Neapolitan volcanoes. *Journal of Volcanology and Geothermal Research* 177 (1), 19–48.
- Druitt, T. M., Mellors, R. A., Pyle, D. M., Sparks, S. R. J., 1989. Explosive volcanism on Santorini, Greece. *Geological Magazine* 126, 95–126.
- Dugmore, A. J., Newton, A. J., 1997. Holocene tephra layers in the Faroe Islands. *Frodskaparrit* 45, 141–154.
- Endres, C., 1997. Warvenchronologie und radiokarbondatierungen an holozaänen und späetglazialen sedimenten des meerfelder maares. Unpublished PhD thesis, Universitaet Potsdam, Germany, 1–98.
- Eriksen, U., Friedrich, W. L., Tauber, H., Heinemeier, J., Rud, N., Thomsen, M. S., Buchardt, B., 1990. The stronghyle caldera: geological palaeontological and stable isotope evidence from radiocarbon dated stromatolites from Santorini. In: Hardy, D. A. (Ed.), *Thera and the Aegean World III*. The Thera Foundation, London, pp. 130–150.
- Finsinger, W., Belis, C., Blockley, S. P. E., Eicher, U., Leuenberger, M., Lotter, A. F., Ammann, B., 2008. Temporal patterns in lacustrine stable isotopes as evidence for climate change during the late glacial in the Southern European Alps. *Journal of Paleolimnology* 40 (3), 885–895.
- Gillot, P.-Y., Chiesa, S., Pasquare, G., Vezzoli, L., 1982. 33,000 -yr K-Ar dating of the volcano-tectonic horst of the Isle of Ischia, Gulf of Naples. *Nature* 299 (5880), 242–245.
- Hajdas, I., Ivy, S. D., Beer, J., Bonani, G., Imboden, D., Lotter, A. F., Sturm, M., Suter, M., 1993. Ams Radiocarbon Dating and Varve Chronology of Lake Soppensee - 6000 to 12000 C-14 Years Bp. *Climate Dynamics* 9 (3), 107–116.
- Hajdas, I., Zolitschka, B., Ivy-Ochs, S. D., Beer, J., Bonani, G., Leroy, S. A. G., Negendank, J. W., Ramrath, M., Suter, M., 1995. AMS radiocarbon dating of annually laminated sediments from lake Holzmaar, Germany. *Quaternary Science Reviews* 14 (2), 137–143.
- Hardiman, J. C., 1999. Deep sea tephra from Nisyros Island, eastern Aegean Sea, Greece. *Geological Society, London, Special Publications* 161 (1), 69–88.
- Housley, R. A., MacLeod, A., Nalepka, D., Jurochnik, A., Masojc, M., Davies, L., Lincoln, P. C., Ramsey, C. B., Gamble, C. S., Lowe, J. J., 2013. Tephrostratigraphy of a Lateglacial lake sediment sequence at Wegliny, southwest Poland. *Quaternary Science Reviews* 77, 4–18.
- Hughen, K. A., Baillie, M. G. L., Bard, E., Beck, J. W., Bertrand, C. J. H.,

- Blackwell, P. G., Buck, C. E., Burr, G. S., Cutler, K. B., Damon, P. E., Edwards, R. L., Fairbanks, R. G., Friedrich, M., Guilderson, T. P., Kromer, B., McCormac, G., Manning, S., Bronk Ramsey, C., Reimer, P. J., Reimer, R. W., Remmele, S., Southon, J. R., Stuiver, M., Talamo, S., Taylor, F. W., van der Plicht, J., Weyhenmeyer, C. E., 2004. Marine04 marine radiocarbon age calibration, 0-26 cal kyr BP. *Radiocarbon* 46 (3), 1059–1086.
- Karkanias, P., White, D. and Lane, C. S., Cullen, V. L. and Stringer, C., Davies, S. W. G., Smith, V. C., Ntinou, M., Tsartsidou, G., Kyparissi-Apostolika, N., 2014. Tephra chronostratigraphy and climatic events between the MIS6/5 transition and the beginning of MIS3 in Theopetra Cave, central Greece. *Quaternary Science Reviews* this issue.
- Kraml, M., 1997. $^{40}\text{Ar}/^{39}\text{Ar}$ -Datierungen an distalen marinen Tephren des jung-quartären mediterranen Vulkanismus. Ph.D. thesis, Albert-Ludwigs-Universität, Freiburg.
- Lane, C. S., Andric, M., Cullen, V. L., Blockley, S. P. E., 2011a. The occurrence of distal Icelandic and Italian tephra in the Lateglacial of Lake Bled, Slovenia. *Quaternary Science Reviews* 30 (9-10), 1013–1018.
- Lane, C. S., Blockley, S. P. E., Bronk Ramsey, C., Lotter, A. F., 2011b. Tephrochronology and absolute centennial scale synchronisation of European and Greenland records for the last glacial to interglacial transition: A case study of Soppensee and NGRIP. *Quaternary International* 246 (1-2), 145–156.
- Lane, C. S., Blockley, S. P. E., Mangerud, J., Smith, V. C., Lohne, O. S., Tomlinson, E. L., Matthews, I. P., Lotter, A. F., 2012a. Was the 12.1 ka Icelandic Vedde Ash one of a kind? *Quaternary Science Reviews* 33, 87–99.
- Lane, C. S., Brauer, A., Blockley, S. P. E., Dulski, P., 2013. Volcanic ash reveals time-transgressive abrupt climate change during the Younger Dryas. *Geology* 41 (12), 1251–1254.
- Lane, C. S., Brauer, A., Blockley, S. P. E., Smith, V. C., Tomlinson, E. L., 2014. The Late Quaternary tephrostratigraphy of annually laminated Meerfelder Maar, Germany. *Quaternary Science Reviews* this issue.
- Lane, C. S., Klerk, D. P., Cullen, V. L., 2012b. A tephrochronology for the Lateglacial palynological record of the Endinger Bruch (Vorpommern, north-east Germany). *Journal of Quaternary Science* 27 (2), 141–149.
- Larsen, G., 2010. Katla: Tephrochronology and Eruption History. In: Schomacker, A., Krüger, J., Kjör, K. H. (Eds.), *The Mürdalsjökull Ice Cap, Iceland. Glacial processes, sediments and landforms on an active volcano*. Vol. 13 of *Developments in Quaternary Sciences*. Elsevier, Ch. 3, pp. 23–49.
- Lee, S., Bronk Ramsey, C., Hardiman, M., 2013. Modeling the Age of the Cape Riva (Y-2) Tephra. *Radiocarbon* 55 (3–4).
- Limburg, M. E., Varekamp, J. C., 1991. Young pumice deposits on Nisyros, Greece. *Bulletin of Volcanology* 54 (1), 68–77.
- Lind, E. M., Wastegård, S., 2011. Tephra horizons contemporary with short early Holocene climate fluctuations: New results from the Faroe Islands. *Quaternary International* 246 (1-2), 157–167.

- Lohne, O. y. S., Mangerud, J., Birks, H. H., 2013. Precise ^{14}C ages of the Vedde and Saksunarvatn ashes and the Younger Dryas boundaries from western Norway and their comparison with the Greenland Ice Core (GICC05) chronology. *Journal of Quaternary Science* 28 (5), 490–500.
- Lotter, A. F., Zbinden, H., 1989. Late-Glacial Pollen Analysis, Oxygen-Isotope Record, and Radiocarbon Stratigraphy from Rotsee (Lucerne), Central Swiss Plateau. *Eclogae Geologicae Helvetiae* 82 (1), 191–202.
- Lowe, J., Barton, N., Blockley, S., Bronk Ramsey, C., Cullen, V. L., Davies, W., Gamble, C., Grant, K., Hardiman, M., Housley, R., Lane, C. S., Lee, S., Lewis, M., MacLeod, A., Menzies, M., Mueller, W., Pollard, M., Price, C., Roberts, A. P., Rohling, E. J., Satow, C., Smith, V. C., Stringer, C. B., Tomlinson, E. L., White, D., Albert, P., Arienzo, I., Barker, G., Boric, S., Carandente, A., Civetta, L., Ferrier, C., Guadelli, J.-L., Karkanias, P., Koumouzelis, M., Mueller, U. C., Orsi, G., Pross, J., Rosi, M., Shalamanov-Korobar, L., Sirakov, N., Tzedakis, P. C., 2012. Volcanic ash layers illuminate the resilience of Neanderthals and early modern humans to natural hazards. *Proceedings of the National Academy of Sciences of the United States of America* 109 (34), 13532–13537.
- Lowe, J. J., Turney, C. S. M., 1997. Vedde Ash layer discovered in a small lake basin on the Scottish mainland. *Journal of the Geological Society, London* 154 (4), 605–612.
- Magny, M., de Beaulieu, J.-L., Drescher-Schneider, R., Vanni�ere, B., Walter-Simonnet, A.-V., Millet, L., Bossuet, G., Peyron, O., 2006. Climatic oscillations in central Italy during the Last Glacial-Holocene transition: the record from Lake Accesa. *Journal of Quaternary Science* 21 (4), 311–320.
- Mahood, G., Hildreth, W., 1986. Geology of the peralkaline volcano at Pantelleria, Strait of Sicily. *Bulletin of Volcanology* 48 (2), 143–172.
- Margari, V., Gibbard, P. L., Bryant, C. L., Tzedakis, P. C., 2009. Character of vegetational and environmental changes in southern Europe during the last glacial period; evidence from Lesbos Island, Greece. *Quaternary Science Reviews* 28 (13), 1317–1339.
- Matthews, I. P., Birks, H. H., Bourne, A. J., Brooks, S. J., Lowe, J. J., MacLeod, A., Pyne-O'Donnell, S. D. F., 2011. New age estimates and climatostratigraphic correlations for the Borrobol and Penifiler Tephra: evidence from Abernethy Forest, Scotland. *Journal of Quaternary Science* 26 (3), 247–252.
- Muller, U. C., Pross, J., Tzedakis, P. C., Gamble, C., Kotthoff, U., Schmiiedl, G., Wulf, S., Christanis, K., 2011. The role of climate in the spread of modern humans into Europe. *Quaternary Science Reviews* 30 (3-4), 273–279.
- Norrdahl, H., Haffidason, H., 1992. The Skogar tephra, a Younger Dryas marker in north Iceland. *Boreas* 21 (1), 23–41.
- Pappalardo, L., Civetta, L., D'Antonio, M., Deino, A., Vito, D. M., Orsi, G., Carandente, A., de Vita, S., Isaia, R., Piochi, M., 1999. Chemical and Sr-isotopical evolution of the Phlegraean magmatic system before the Cam-

- panian Ignimbrite and the Neapolitan Yellow Tuff eruptions. *Journal of Volcanology and Geothermal Research* 91 (2-4), 141–166.
- Pilcher, J., Bradley, R., Francus, P., Anderson, L., 2005. A Holocene tephra record from the Lofoten Islands, Arctic Norway. *Boreas* 34 (2), 136–0.
- Pyle, D. M., Margari, V., 2009. Reply: Correlation of a widespread Pleistocene tephra marker from the Nisyros-Yali volcanic complex, Greece. *Journal of Volcanology and Geothermal Research* 181 (3-4), 251–254.
- Pyle, D. M., Ricketts, G. D., Margari, V., van Andel, T. H., Sinitsyn, A. A., Praslov, N. D., Lisitsyn, S., 2006. Wide dispersal and deposition of distal tephra during the Pleistocene Campanian Ignimbrite/Y5 eruption, Italy. *Quaternary Science Reviews* 25 (21-22), 2713–2728.
- Pyne-O'Donnell, S. D. F., 2007. Three new distal tephtras in sediments spanning the Last Glacial-Interglacial Transition in Scotland. *Journal of Quaternary Science* 22 (6), 559–570.
- Pyne-O'Donnell, S. D. F., Blockley, S. P. E., Turney, C. S. M., Lowe, J. J., 2008. Distal volcanic ash layers in the Lateglacial Interstadial (GI-1): problems of stratigraphic discrimination. *Quaternary Science Reviews* 27 (1-2), 72–84.
- Ranner, P. H., Allen, J. R. M., Huntley, B., 2005. A new early Holocene cryptotephra from northwest Scotland. *Journal of Quaternary Science* 20 (3), 201–208.
- Rasmussen, S. O., Andersen, K. K., Svensson, A. M., Steffensen, J. P., Vinther, B. M., Clausen, H. B., Siggaard-Andersen, M. L., Johnsen, S. J., Larsen, L. B., Dahl-Jensen, D., Bigler, M., Röthlisberger, R., Fischer, H., Goto-Azuma, K., Hansson, M. E., Ruth, U., 2006. A new Greenland ice core chronology for the last glacial termination. *Journal of Geophysical Research* 111.
- Rasmussen, S. O., Bigler, M., Blockley, S. P. E., Blunier, T., Buchardt, S. L., Clausen, H. B., Cvijanovic, I., Dahl-Jensen, D., Johnsen, S. J., Fischer, H., Gkinis, V., Guillevic, M., Hoek, W. Z., Lowe, J. J., Pedro, J., Popp, T., Seierstad, I. K., Steffensen, J. P., Svensson, A. M., Vallelonga, P., Vinther, B. M., Walkerv, M. J. C., Wheatley, J. J., Winstrup, M., 2014. A stratigraphic framework for naming and robust correlation of abrupt climatic changes during the last glacial period based on three synchronized Greenland ice core records. *Quaternary Science Reviews* submitted.
- Rasmussen, S. O., Seierstad, I. K., Andersen, K. K., Bigler, M., Dahl-Jensen, D., Johnsen, S. J., 2008. Synchronization of the NGRIP, GRIP, and GISP2 ice cores across MIS 2 and palaeoclimatic implications. *Quaternary Science Reviews* 27 (1-2), 18–28.
- Reimer, P. J., Baillie, M. G. L., Bard, E., Bayliss, A., Beck, J. W., Bertrand, C. J. H., Blackwell, P. G., Buck, C. E., Burr, G. S., Cutler, K. B., Damon, P. E., Edwards, R. L., Fairbanks, R. G., Friedrich, M., Guilderson, T. P., Hogg, A. G., Hughen, K. A., Kromer, B., McCormac, G., Manning, S., Bronk Ramsey, C., Reimer, R. W., Remmele, S., Southon, J. R., Stuiver, M., Talamo, S., Taylor, F. W., van der Plicht, J., Weyhenmeyer, C. E.,

2004. IntCal04 terrestrial radiocarbon age calibration, 0-26 cal kyr BP. *Radiocarbon* 46 (3), 1029–1058.
- Reimer, P. J., Baillie, M. G. L., Bard, E., Bayliss, A., Beck, J. W., Blackwell, P. G., Bronk Ramsey, C., Buck, C. E., Burr, G. S., Edwards, R. L., Friedrich, M., Grootes, P. M., Guilderson, T. P., Hajdas, I., Heaton, T. J., Hogg, A. G., Hughen, K. A., Kaiser, K. F., Kromer, B., McCormac, F. G., Manning, S. W., Reimer, R. W., Richards, D. A., Southon, J. R., Talamo, S., Turney, C. S. M., van der Plicht, J., Weyhenmeyer, C. E., 2009. IntCal09 and Marine09 radiocarbon age calibration curves, 0-50,000 years cal BP. *Radiocarbon* 51 (4), 1111–1150.
- Reimer, P. J., Bard, E., Bayliss, A., Beck, J. W., Blackwell, P. G., Bronk Ramsey, C., Grootes, P. M., Guilderson, T. P., Hafliðason, H., Hajdas, I., Hatté, C., Heaton, T. J., Hoffmann, D. L., Hogg, A. G., Hughen, K. A., Kaiser, K. F., Kromer, B., Manning, S. W., Niu, M., Reimer, R. W., Richards, D. A., Scott, E. M., Southon, J. R., Staff, R. A., Turney, C. S. M., van der Plicht, J., 2013. IntCal13 and Marine13 Radiocarbon Age Calibration Curves 0-50,000 Years cal BP. *Radiocarbon* 55 (4), 1869–1887.
- Riede, F., Bazely, O., Newton, A. J., Lane, C. S., 2011. A Laacher See-eruption supplement to Tephrobase: Investigating distal tephra fallout dynamics. *Quaternary International* 246 (1-2), 134–144.
- Riede, F., Wheeler, J. M., 2009. Testing the "Laacher See hypothesis": tephra as dental abrasive. *Journal of Archaeological Science* 36 (10), 2384–2391.
- Roeser, P. A., Franz, S. O., Litt, T., Ülgen, U. B., Hilgers, A., Wulf, S., Wennrich, V., Akçer Ön, S., Viehberg, F. A., Çağatay, N. M., et al., 2012. Lithostratigraphic and geochronological framework for the paleoenvironmental reconstruction of the last 36 ka cal BP from a sediment record from Lake Iznik (NW Turkey). *Quaternary International* 274, 73–87.
- Scaillet, S., Vita-Scaillet, G., Rotolo, S. G., 2013. Millennial-scale phase relationships between ice-core and Mediterranean marine records: insights from high-precision $^{40}\text{Ar}/^{39}\text{Ar}$ dating of the Green Tuff of Pantelleria, Sicily Strait. *Quaternary Science Reviews* 78, 141–154.
- Scandone, R., Bellucci, F., Lirer, L., Rolandi, G., 1991. The structure of the Campanian Plain and the activity of the Neapolitan volcanoes (Italy). *Journal of Volcanology and Geothermal Research* 48 (1), 1–31.
- Schmidt, R., van den Bogaard, C., Merkt, J., Müller, J., 2002. A new Lateglacial chronostratigraphic tephra marker for the south-eastern Alps: The Neapolitan Yellow Tuff (NYT) in Längsee (Austria) in the context of a regional biostratigraphy and palaeoclimate. *Quaternary International* 88, 45–56.
- Scholz, D., Hoffmann, D. L., 2011. StalAge - An algorithm designed for construction of speleothem age models. *Quaternary Geochronology* 6 (3-4), 369–382.
- Schoning, K., Klingberg, F., Wastegård, S., 2001. Marine conditions in central Sweden during the early Preboreal as inferred from a stable oxygen isotope gradient. *Journal of Quaternary Science* 16 (8), 785–794.

- Seymour, K. S. K. S., Christanis, K., Bouzinos, A., Papazisimou, S., Papatheodorou, G., Moran, E., Dénès, G., 2004. Tephrostratigraphy and tephrochronology in the Philippi peat basin, Macedonia, Northern Hellas (Greece). *Quaternary International* 121 (1), 53–65.
- Shane, P., 2000. Tephrochronology: a New Zealand case study. *Earth-Science Reviews* 49 (1-4), 223–259.
- Siani, G., Paterne, M., Arnold, M., Bard, E., Metivier, B., Tisnerat, N., Bassinot, F., 2000. Radiocarbon reservoir ages in the Mediterranean Sea and Black Sea. *Radiocarbon* 42, 271–280.
- Siani, G., Paterne, M., Michel, E., Sulpizio, R., Sbrana, A., Arnold, M., Haddad, G., 2001. Mediterranean Sea Surface Radiocarbon Reservoir Age Changes Since the Last Glacial Maximum. *Science* 294 (5548), 1917–1920.
- Siani, G., Sulpizio, R., Paterne, M., Sbrana, A., 2004. Tephrostratigraphy study for the last 18,000 14C years in a deep-sea sediment sequence for the South Adriatic. *Quaternary Science Reviews* 23 (23-24), 2485–2500.
- Smith, V. C., Isaia, R., Pearce, N. J. G., 2011. Tephrostratigraphy and glass compositions of post-15 kyr Campi Flegrei eruptions: implications for eruption history and chronostratigraphic markers. *Quaternary Science Reviews* 30 (25-26), 3638–3660.
- Svensson, A., Andersen, K. K., Bigler, M., Clausen, H. B., Dahl-Jensen, D., Davies, S., Johnsen, S. J., Muscheler, R., Parrenin, F., Rasmussen, S. O., et al., 2008. A 60 000 year Greenland stratigraphic ice core chronology. *Climate of the Past* 4 (1), 47–57.
- Svensson, A., Andersen, K. K., Bigler, M., Clausen, H. B., Dahl-Jensen, D., Davies, S. M., Johnsen, S. J., Muscheler, R., Rasmussen, S. O., Röthlisberger, R., Steffensen, J. P., Vinther, B. M., 2006. The Greenland Ice Core Chronology 2005, 15-42 ka. Part 2: comparison to other records. *Quaternary Science Reviews* 25 (23-24), 3258–3267.
- Thordarson, T., Larsen, G., 2007. Volcanism in Iceland in historical time: Volcano types, eruption styles and eruptive history. *Journal of Geodynamics* 43 (1), 118–152.
- Tomlinson, E. L., Albert, P. G., Wulf, S., Brown, R., Smith, V. C., Keller, J., Orsi, G., Bourne, A. J., Menzies, M. A., 2014. Age and geochemistry of tephra layers from Ischia, Italy: constraints from proximal-distal correlations with Lago Grande di Monticchio. *Journal of volcanology and Geothermal Research* in press.
- Tomlinson, E. L., Arienzo, I., Civetta, L., Wulf, S., Smith, V. C., Hardiman, M., Lane, C. S., Carandente, A., Orsi, G., Rosi, M., Muller, W., Menzies, M. A., 2012a. Geochemistry of the Phlegraean Fields (Italy) proximal sources for major Mediterranean tephras: Implications for the dispersal of Plinian and co-ignimbritic components of explosive eruptions. *Geochimica et Cosmochimica Acta* 93, 102–128.
- Tomlinson, E. L., Kinvig, H. S., Smith, V. C., Blundy, J. D., Gottsmann, J., Muller, W., Menzies, M. A., 2012b. The Upper and Lower Nisyros Pumices: Revisions to the Mediterranean tephrostratigraphic record based on micron-

- beam glass geochemistry. *Journal of Volcanology and Geothermal Research* 243-244, 69–80.
- Tomlinson, E. L., Thordarson, T., Lane, C. S., Smith, V. C., Manning, C. J., Muller, W., Menzies, M. A., 2012c. Petrogenesis of the Sólheimar ignimbrite (Katla, Iceland): Implications for tephrostratigraphy. *Geochimica et Cosmochimica Acta* 86, 318–337.
- Turney, C. S. M., Burg, V. D. K., Wastegård, S., Davies, S. M., Whitehouse, N. J., Pilcher, J. R., Callaghan, C., 2006. North European last glacial-interglacial transition (LGIT; 15-9 ka) tephrochronology: extended limits and new events. *Journal of Quaternary Science* 21 (4), 335–345.
- Turney, C. S. M., Harkness, D. D., Lowe, J. J., 1997. The use of microtephra horizons to correlate Late-glacial lake sediment successions in Scotland. *Journal of Quaternary Science* 12 (6), 525–531.
- Turney, C. S. M., Lowe, J. J., Wastegård, S., Cooper, R., Roberts, S. J., 2001. The development of a tephrochronological framework for the last glacial-Holocene transition in NW Europe. In: Juvigne, E. H., Raynal, J.-P. (Eds.), *Tephros: Chronology, Archaeology*. Vol. 1. Dossiers de l'Archéologie, Haute-Loire, pp. 101–109.
- van den Bogaard, P., 1995. ^{40}Ar ^{39}Ar ages of sanidine phenocrysts from Laacher See Tephra (12,900 yr BP): Chronostratigraphic and petrological significance. *Earth and Planetary Science Letters* 133 (1-2), 163–174.
- van den Bogaard, P., Schmincke, H. U., 1985. Laacher See Tephra: A widespread isochronous late Quaternary tephra layer in Central and Northern Europe. *Geological Society of America Bulletin* 96 (12), 1554–1571.
- Vespa, M., Keller, J., Gertisser, R., 2006. Interplinian explosive activity of Santorini volcano (Greece) during the past 150,000 years. *Journal of Volcanology and Geothermal Research* 153 (3-4), 262–286.
- Vezzoli, L., 1988. X. Island of Ischia. *Quaderni de la Ricerca Scientifica*. Vol. 114. Consiglio nazionale delle ricerche (CNR), Rome, Italy.
- Vivo, D. B., Rolandi, G., Gans, P. B., Calvert, A., Bohrsen, W. A., Spera, F. J., Belkin, H. E., 2001. New constraints on the pyroclastic eruptive history of the Campanian volcanic Plain (Italy). *Mineralogy and Petrology* 73 (1), 47–65.
- Wastegård, S., Björck, S., Grauert, M., Hannon, G. E., 2001. The Mjauvotn tephra and other Holocene tephra horizons from the Faroe Islands: a link between the Icelandic source region, the Nordic Seas, and the European continent. *The Holocene* 11 (1), 101–109.
- Wastegård, S., Björck, S., Possnert, G., Wohlfarth, B., 1998. Evidence for the occurrence of Vedde Ash in Sweden: radiocarbon and calendar age estimates. *Journal of Quaternary Science* 13 (3), 271–274.
- Wastegård, S., Wohlfarth, B., Subetto, D. A., Sapelko, T. V., 2000. Extending the known distribution of the Younger Dryas Vedde Ash into northwestern Russia. *Journal of Quaternary Science* 15 (6), 581–586.
- Watts, W. A., Allen, J. R. M., Huntley, B., 1996. Vegetation history and palaeoclimate of the last glacial period at Lago Grande di Monticchio, south-

- ern Italy. *Quaternary Science Reviews* 15 (2), 133–153.
- Wohlfarth, B., Blaauw, M., Davies, S. M., Andersson, M., Wastegård, S., Hormes, A., Possnert, G., 2006. Constraining the age of Lateglacial and early Holocene pollen zones and tephra horizons in southern Sweden with Bayesian probability methods. *Journal of Quaternary Science* 21 (4), 321–334.
- Wood, R., Douka, K., Boscato, P., Haesaerts, P., Sinitsyn, A., Higham, T. F. G., 2012. Testing the ABOx-SC method: Dating known-age charcoals associated with the Campanian Ignimbrite. *Quaternary Geochronology* 9, 16–26.
- Wulf, S., Brauer, A., Mingram, J., Zolitschka, B., Negendank, J. F. W., 2007. Distal tephra in the sediments of Monticchio maar lakes. In: Principe, C. (Ed.), *Geologia del Monte Vulture*. Bollettino della Società Geologica Italiana. Bollettino della Società Geologica Italiana, pp. 105–122.
- Wulf, S., Keller, J., Paterne, M., Mingram, J., Lauterbach, S., Opitz, S., Sottili, G., Giaccio, B., Albert, P. G., Satow, C., Tomlinson, E. L., Viccaro, M., Brauer, A., 2012. The 100-133ka record of Italian explosive volcanism and revised tephrochronology of Lago Grande di Monticchio. *Quaternary Science Reviews* 58, 104–123.
- Wulf, S., Kraml, M., Brauer, A., Keller, J., Negendank, J. F. W., 2004. Tephrochronology of the 100 ka lacustrine sediment record of Lago Grande di Monticchio (southern Italy). *Quaternary International* 122 (1), 7–30.
- Wulf, S., Kraml, M., Keller, J., 2008. Towards a detailed distal tephrostratigraphy in the Central Mediterranean: the last 20,000 yrs record of Lago Grande di Monticchio. *Journal of Volcanology and Geothermal Research* 177, 118–132.
- Zanchetta, G., Sulpizio, R., Giaccio, B., Siani, G., Paterne, M., Wulf, S., D’Orazio, M., 2008. The Y-3 tephra: A Last Glacial stratigraphic marker for the central Mediterranean basin. *Journal of Volcanology and Geothermal Research* 177 (1), 145–154.
- Zolitschka, B., 1991. Absolute dating of late Quaternary lacustrine sediments by high resolution varve chronology. *Hydrobiologia* 214, 59–61.
- Zolitschka, B., Negendank, J. F. W., Lottermoser, B. G., 1995. Sedimentological proof and dating of the Early Holocene volcanic eruption of Ulmener Maar (Vulkaneifel, Germany). *Geologische Rundschau* 84 (1), 213–219.

A Supplementary Information

A.1 OxCal code for 9 - 15kA integrated model

```
Plot()
{
  Outlier_Model("Krakennes0M",T(5),U(0,4),"t");
  P_Sequence("Krakennes",1,0,U(-2,2))
  {
    Boundary();
    R_Date("Ua-3418", 11380,85)
    {
      Outlier(0.05);
      z=947.5;
    };
    R_Date("Ua-3407",11220,90)
    {
      Outlier(0.05);
      z=940.5;
    };
    R_Date("TUa-600",11275,125)
    {
      Outlier(0.05);
      z=935.5;
    };
    R_Date("TUa-597",11135,135)
    {
      Outlier(0.05);
      z=930.5;
    };
    R_Date("TUa-591",10995,110)
    {
      Outlier(0.05);
      z=925.5;
    };
    R_Date("Ua-3409",10735,100)
    {
      Outlier(0.05);
      z=924.75;
    };
    Date("AL/YD")
    {
      z=924.5;
    };
    R_Date("TUa-587",10800,110)
    {
      Outlier(0.05);
      z=923.75;
    };
    R_Date("TUa-852A",11520,165)
    {
      Outlier(0.05);
      z=922.5;
    };
    R_Date("TUa-851",10980,120)
    {
      Outlier(0.05);
      z=922;
    };
    R_Date("TUa-586",10570,305)
    {
      Outlier(0.05);
      z=921.5;
    };
    R_Date("Ua-3408",10130,195)
    {
      Outlier(0.05);
      z=920.5;
    };
    R_Date("TUa-589",10560,215)
    {
      Outlier(0.05);
      z=918.5;
    };
    R_Date("TUa-610",13485,1555)
    {
      Outlier(0.05);
      z=910.75;
    };
    R_Date("TUa-596",10520,115)
    {
      Outlier(0.05);
      z=904;
    };
    R_Date("Ua-3417",11050,715)
    {
      Outlier(0.05);
      z=893;
    };
    R_Date("Ua-3413",8875,155)
    {
      Outlier(0.05);
      z=890.25;
    };
    R_Combine("TUa-868/TUa-868A", 8)
    {
      Outlier(0.05);
      R_Date("TUa-868",10515,135);
      R_Date("TUa-868A",10200,115);
      z=885.75;
    };
    R_Combine("TUa-867/TUa-867A", 8)
    {
      Outlier(0.05);
      R_Date("TUa-867",10420,175);
      R_Date("YUa-867A",10185,120);
      z=883.25;
    };
    R_Date("Ua-3416",9250,200)
    {
      Outlier(0.05);
      z=880.5;
    };
    R_Date("TUa-599",10510,115)
    {
      Outlier(0.05);
      z=870.75;
    };
    R_Date("Ua-3412",10130,75)
    {
      Outlier(0.05);
      z=859.5;
    };
    R_Date("Ua-3405",10345,105)
    {
      Outlier(0.05);
      z=841.5;
    };
    R_Date("Ua-3404",10415,95)
    {
      Outlier(0.05);
      z=835.75;
    };
    R_Date("Ua-3403",10305,95)
    {
      Outlier(0.05);
      z=833;
    };
    Date("=Vedde")
    {
      z=831;
    };
    R_Date("Ua-3402",10300,110)
    {
      Outlier(0.05);
      z=830.25;
    };
    R_Date("Ua-3401",10230,90)
    {
      Outlier(0.05);
      z=828;
    };
    R_Date("Ua-3400",10445,85)
    {
      Outlier(0.05);
      z=820.75;
    };
    R_Date("Ua-3411",9900,110)
    {
      Outlier(0.05);
      z=810.25;
    };
    R_Date("TIJa-783",10220,120)
    {
      Outlier(0.05);
      z=801.5;
    };
  }
}
```

```

};
R_Date("TIJa-598",10180,110)
{
  Outlier(0.05);
  z=791;
};
R_Date("Ua-3415",10060,135)
{
  Outlier(0.05);
  z=785;
};
R_Date("TUa-782",9965,90)
{
  Outlier(0.05);
  z=781;
};
R_Date("Ua-3410",10100,115)
{
  Outlier(0.05);
  z=771.25;
};
R_Date("Ua-3414",9980,125)
{
  Outlier(0.05);
  z=766;
};
R_Date("TUa-590",9985,95)
{
  Outlier(0.05);
  z=760.5;
};
R_Date("TUa-1180A",10100,75)
{
  Outlier(0.05);
  z=760.25;
};
R_Date("TUa-585",9960,100)
{
  Outlier(0.05);
  z=759.75;
};
R_Date("TUa-594",9945,85)
{
  Outlier(0.05);
  z=757.25;
};
Date("YD/Holocene")
{
  z=756.5;
};
R_Date("TUa-584",10105,90)
{
  Outlier(0.05);
  z=755.75;
};
R_Date("TUa-1179A",10165,75)
{
  Outlier(0.05);
  z=755.5;
};
R_Date("TUa-595",9815,110)
{
  Outlier(0.05);
  z=753.5;
};
R_Date("TUa-1178A",10120,65)
{
  Outlier(0.05);
  z=750.5;
};
R_Date("TUa-588",10005,95)
{
  Outlier(0.05);
  z=749.5;
};
R_Date("TUa-1177A",9950,55)
{
  Outlier(0.05);
  z=745.5;
};
R_Combine("TUa-1176A/Ua-3406", 8)
{
  Outlier(0.05);
  R_Date("TUa-1176A",9990,55);
  R_Date("Ua-3406",9880,85);
  z=740.5;
};
R_Combine("TUa-1175A/TUa-780", 8)
{
  Outlier(0.05);
  R_Date("TUa-1175A",9910,65);
  R_Date("TUa-780",9935,95);
  z=735.5;
};
R_Combine("TUa-1174A/TUa-593", 8)
{
  Outlier(0.05);
  R_Date("TUa-1174A",9800,65);
  R_Date("TUa-593",9600,100);
  z=730.5;
};
R_Date("TUa-1173A",9705,60)
{
  Outlier(0.05);
  z=725.5;
};
R_Date("TUa-1172A",9560,80)
{
  Outlier(0.05);
  z=720.5;
};
R_Date("TUa-1171A",9465,70)
{
  Outlier(0.05);
  z=715.5;
};
R_Date("TUa-1170A",9505,75)
{
  Outlier(0.05);
  z=710.5;
};
R_Date("TUa-1169A",9630,70)
{
  Outlier(0.05);
  z=705.5;
};
R_Date("T-10830A",9580,130)
{
  Outlier(0.05);
  z=701;
};
R_Date("TUa-1168A",9570,75)
{
  Outlier(0.05);
  z=700.5;
};
R_Date("TUa-1167A",9615,80)
{
  Outlier(0.05);
  z=695.5;
};
R_Date("TUa-1166A",9465,75)
{
  Outlier(0.05);
  z=690.5;
};
R_Date("TUa-1165A",9300,100)
{
  Outlier(0.05);
  z=685.5;
};
R_Date("Ua-3450",9290,100)
{
  Outlier(0.05);
  z=682.5;
};
R_Date("TUa-1008A",9210,130)
{
  Outlier(0.05);
  z=680;
};
R_Date("Ua-3449",9450,90)
{
  Outlier(0.05);
  z=677.5;
};
R_Date("Ua-3428",9190,85)
{
  Outlier(0.05);
  z=676.5;
};
R_Date("Ua-3427",9180,80)
{
  Outlier(0.05);
  z=675.5;
};
R_Combine("Ua-3425/Ua-3426", 8)
{
  Outlier(0.05);
  R_Date("Ua-3425",9065,105);
  R_Date("Ua-3426",8840,130);
  z=673.5;
};
R_Date("Ua-3448",9115,90)

```



```

{
  Outlier(0.05);
  z=672.5;
};
Date("Saksunurvavn", TopHat(calBP(10200),500))
{
  z=671.5;
};
R_Date("Ua-3423",8930,145)
{
  Outlier(0.05);
  z=671.4;
};
R_Date("Ua-3447",8785,95)
{
  Outlier(0.05);
  z=669.5;
};
R_Date("Ua-3446",8995,95)
{
  Outlier(0.05);
  z=667.5;
};
R_Date("Ua-3445",8920,75)
{
  Outlier(0.05);
  z=665.5;
};
R_Date("TUa-1007A",8730,110)
{
  Outlier(0.05);
  z=664;
};
R_Date("Ua-3444",8840,75)
{
  Outlier(0.05);
  z=660.5;
};
R_Date("Ua-3443",8865,90)
{
  Outlier(0.05);
  z=655.5;
};
R_Date("TUa-1006A",8650,100)
{
  Outlier(0.05);
  z=654;
};
R_Date("Ua-3442",8720,100)
{
  Outlier(0.05);
  z=650.5;
};
R_Date("Ua-3441",8700,65)
{
  Outlier(0.05);
  z=645.5;
};
R_Date("Ua-3440",8615,85)
{
  Outlier(0.05);
  z=640.5;
};
R_Date("Ua-3439",8710,80)
{
  Outlier(0.05);
  z=635.5;
};
R_Date("Ua-3438",8450,80)
{
  Outlier(0.05);
  z=630.5;
};
R_Date("Ua-3437",8480,80)
{
  Outlier(0.05);
  z=625.5;
};
R_Date("Ua-3436",8475,80)
{
  Outlier(0.05);
  z=620.5;
};
R_Date("Ua-3435",8390,75)
{
  Outlier(0.05);
  z=615.5;
};
R_Date("Ua-3434",8350,75)
{
  Outlier(0.05);
  z=610.5;
};
};
R_Date("Ua-3433",8235,85)
{
  Outlier(0.05);
  z=605.5;
};
R_Date("T-10829A",8340,105)
{
  Outlier(0.05);
  z=601;
};
R_Date("Ua-3432",8095,80)
{
  Outlier(0.05);
  z=600.5;
};
R_Date("Ua-3431",8095,95)
{
  Outlier(0.05);
  z=595.5;
};
R_Date("Ua-3430",8315,80)
{
  Outlier(0.05);
  z=590.5;
};
R_Date("Ua-3429",7915,75)
{
  Outlier(0.05);
  z=585.5;
};
};
Boundary();
};
Outlier_Model("Abernethy0M",T(5),U(0,4),"t");
P_Sequence("Abernethy",1,0,U(-2,2))
{
  Boundary("AFBase",Top_Hat(calBP(15000),2000))
  {
    z=691.5;
    Outlier(0.05);
  };
  R_Date("Lu 6676",12175,80)
  {
    z=686.5;
    Outlier(0.05);
  };
  R_Date("Poz-29429",12070,60)
  {
    z=679.5;
    Outlier(0.05);
  };
  Date("Borrobol")
  {
    z=672;
  };
  R_Date("Poz-29428",12210,60)
  {
    z=671.5;
    Outlier(0.05);
  };
  R_Date("Poz-29427",12260,60)
  {
    z=660.5;
    Outlier(0.05);
  };
  R_Date("Poz-29425",12260,70)
  {
    z=640.5;
    Outlier(0.05);
  };
  };
  Date("Penifiler")
  {
    z=638;
  };
  R_Date("Lu 6675",11825,85)
  {
    z=629.5;
    Outlier(0.05);
  };
  R_Date("Poz-29424",11700,60)
  {
    z=610.5;
    Outlier(0.05);
  };
  R_Date("Lu 6674",10230,70)
  {
    Outlier();
    z=601.5;
  };
  R_Date("Poz-29423",10550,60)
  {
    z=592.5;
  };
};

```

```

    Outlier(0.05);
};
Date("=Vedde")
{
    z=591;
};
R_Date("Lu 6673",10000,70)
{
    z=577.5;
    Outlier(0.05);
};
R_Date("Poz-29421",10080,60)
{
    z=570.5;
    Outlier(0.05);
};
R_Date("Lu 6672",10110,70)
{
    z=557.5;
    Outlier(0.05);
};
R_Date("Poz-29420",10270,60)
{
    Outlier();
    z=555.5;
};
Date("AF555")
{
    z=555;
};
Date("Change 2")
{
    z=541.5;
};
R_Date("Poz-29419",9580,50)
{
    z=526.5;
    Outlier(0.05);
};
Boundary("AFTop",Top_Hat(calBP(10000),2000))
{
    z=519.5;
};
};
Outlier_Model("HolzmaarOM",T(5),U(0,4),"t");
P_Sequence("Holzmaar",0.1,0,U(-2,2))
{
    Boundary();
    R_Date("HZM19-a",12590,110)
    {
        Outlier(0.05);
        z=13757;
    };
    R_Date("HZM18",12430,110)
    {
        Outlier(0.05);
        z=13752;
    };
    R_Date("HZM17",12100,110)
    {
        Outlier(0.05);
        z=12781;
    };
};
Date("LST", Top_Hat(calBP(12990),500))
{
    z=12201;
};
R_Combine("HZM13-b/HZM13-a")
{
    Outlier(0.05);
    R_Date("HZM13-b",11380,90);
    R_Date("HZM13-a",11210,95);
    z=12101;
};
R_Date("HZM12",10520,90)
{
    Outlier(0.05);
    z=11786;
};
R_Date("HZM11.3",10195,85)
{
    Outlier(0.05);
    z=11510;
};
R_Date("HZM10.1",10085,80)
{
    Outlier(0.05);
    z=11245;
};
R_Date("HZM9",9515,75)
{
    Outlier(0.05);
    z=10904;
};
Date("UMT",Top_Hat(calBP(11100),500))
{
    z=10895;
};
R_Combine("HZM8-b/HZM8-a")
{
    Outlier(0.05);
    R_Date("HZM8-b",9500,70);
    R_Date("HZM8-a",9490,80);
    z=10611;
};
R_Combine("HZM7-c/HZM7-b/HZM7-a")
{
    Outlier(0.05);
    R_Date("HZM7-c",9510,75);
    R_Date("HZM7-b",9440,75);
    R_Date("HZM7-a",9450,75);
    z=10363;
};
R_Date("HZM6.1",8800,95)
{
    Outlier(0.05);
    z=9586;
};
R_Date("HZM5.3",6455,70)
{
    Outlier(0.05);
    z=7401;
};
R_Date("HZM4.3",4675,70)
{
    Outlier(0.05);
    z=5362;
};
R_Date("HZM4.2",4730,70)
{
    Outlier(0.05);
    z=5336;
};
R_Date("HZM4.1",4575,65)
{
    Outlier(0.05);
    z=5311;
};
};
R_Date("HZM26",4100,90)
{
    Outlier(0.05);
    z=4716;
};
Boundary();
Outlier_Model("RotseeOM",T(5),U(0,4),"t");
P_Sequence("RL-300",1,0,U(-2,2))
{
    Boundary();
    R_Date("C791",12580,170)
    {
        Outlier(0.05);
        z=865;
    };
    R_Date("C979",11880,150)
    {
        Outlier(0.05);
        z=855;
    };
    R_Date("C783",11800,140)
    {
        Outlier(0.05);
        z=845;
    };
    R_Date("C782",11870,150)
    {
        Outlier(0.05);
        z=835;
    };
    R_Date("C781",11970,150)
    {
        Outlier(0.05);
        z=825;
    };
    R_Date("C785",11460,140)
    {
        Outlier(0.05);
        z=815;
    };
    R_Date("C784",11440,140)
    {
        Outlier(0.05);
        z=806.25;
    };
};
};

```

```

R_Date("C780",11270,140)
{
  Outlier(0.05);
  z=795;
};
R_Date("=LST",11260,140)
{
  Outlier(0.05);
  z=785;
};
R_Date("C968",10730,150)
{
  Outlier(0.05);
  z=755;
};
R_Date("C748",10920,170)
{
  Outlier(0.05);
  z=745;
};
R_Date("C730",10000,130)
{
  Outlier(0.05);
  z=735;
};
Date("=Vedde")
{
  z=718.15;
};
R_Date("C731",10120,140)
{
  Outlier(0.05);
  z=705;
};
R_Date("C746",9840,140)
{
  Outlier(0.05);
  z=685;
};
R_Date("C734",10020,120)
{
  Outlier(0.05);
  z=675;
};
R_Date("C728",9360,130)
{
  Outlier(0.05);
  z=665;
};
R_Date("C727",9780,140)
{
  Outlier(0.05);
  z=655;
};
R_Date("C726",9770,130)
{
  Outlier(0.05);
  z=645;
};
R_Date("C725",9380,130)
{
  Outlier(0.05);
  z=635;
};
R_Date("C724",9450,140)
{
  Outlier(0.05);
  z=625;
};
Boundary();
};
P_Sequence("RL-305",1,0,U(-2,2))
{
  Boundary();
  R_Date("C836",14170,230)
  {
    Outlier(0.05);
    z=1092;
  };
  R_Date("C838",13990,220)
  {
    Outlier(0.05);
    z=1066;
  };
  R_Date("C837",14240,220)
  {
    Outlier(0.05);
    z=1062;
  };
  R_Date("C823",14570,240)
  {
    Outlier(0.05);
    z=1058;
  };
  R_Date("C831",14000,210)
  {
    Outlier(0.05);
    z=1054;
  };
  R_Date("C830",13820,210)
  {
    Outlier(0.05);
    z=1050;
  };
  R_Date("C818",13600,220)
  {
    Outlier(0.05);
    z=1046;
  };
  R_Date("C815",12970,200)
  {
    Outlier(0.05);
    z=1042;
  };
  R_Date("C814",13290,200)
  {
    Outlier(0.05);
    z=1038;
  };
  R_Date("C810",13540,210)
  {
    Outlier(0.05);
    z=1034;
  };
  R_Date("C805",13350,210)
  {
    Outlier(0.05);
    z=1030;
  };
  R_Date("C809",12800,190)
  {
    Outlier(0.05);
    z=1026;
  };
  R_Date("C804",12280,190)
  {
    Outlier(0.05);
    z=1022;
  };
  R_Date("C796",12800,190)
  {
    Outlier(0.05);
    z=1018;
  };
  R_Date("C795",12570,180)
  {
    Outlier(0.05);
    z=1014;
  };
  R_Date("C794",12600,170)
  {
    Outlier(0.05);
    z=1010;
  };
  R_Date("C793",12730,190)
  {
    Outlier(0.05);
    z=1006;
  };
  R_Date("C935",12410,220)
  {
    Outlier(0.05);
    z=994;
  };
  R_Date("C939",12060,220)
  {
    Outlier(0.05);
    z=990;
  };
  R_Date("C934",11810,200)
  {
    Outlier(0.05);
    z=986;
  };
  R_Date("C920",11740,180)
  {
    Outlier(0.05);
    z=982;
  };
  R_Combine()
  {
    R_Date("C978",11230,180);
    R_Date("C919",11670,170);
    Outlier(0.05);
  };
};

```

```

z=978;
};
R_Date("C915",11370,180)
{
  Outlier(0.05);
  z=974;
};
R_Date("=LST",10640,160)
{
  Outlier(0.05);
  z=970;
};
R_Date("C910",11070,170)
{
  Outlier(0.05);
  z=966;
};
R_Date("C901",10450,160)
{
  Outlier(0.05);
  z=962;
};
R_Date("C905",10440,160)
{
  Outlier(0.05);
  z=958;
};
R_Date("C904",10310,160)
{
  Outlier(0.05);
  z=954;
};
R_Date("C909",10460,160)
{
  Outlier(0.05);
  z=950;
};
R_Date("C889",10130,150)
{
  Outlier(0.05);
  z=946;
};
Date("=Vedde")
{
  z=944.25;
};
R_Date("C874",10010,150)
{
  Outlier(0.05);
  z=942;
};
R_Date("C869",9870,150)
{
  Outlier(0.05);
  z=938;
};
R_Date("C864",10010,150)
{
  Outlier(0.05);
  z=934;
};
R_Date("C859",10060,130)
{
  Outlier(0.05);
  z=930;
};
R_Date("C854",10010,150)
{
  Outlier(0.05);
  z=926;
};
R_Date("C853",10010,160)
{
  Outlier(0.05);
  z=922;
};
R_Date("C852",9630,150)
{
  Outlier(0.05);
  z=918;
};
R_Date("C848",9760,160)
{
  Outlier(0.05);
  z=914;
};
R_Date("C847",9450,140)
{
  Outlier(0.05);
  z=910;
};
R_Date("C846",9510,140)

{
  Outlier(0.05);
  z=906;
};
Boundary();
};
Outlier_Model("Soppensee0M",T(5),U(0,4),"t");
P_Sequence("Soppensee",1,0,U(-2,2))
{
  Boundary("VI/VII")
  {
  };
  R_Date("ETH-6809",12150,90)
  {
  Outlier(0.05);
  z=633.5;
  };
  R_Date("ETH-6808",11930,90)
  {
  Outlier(0.05);
  z=631.5;
  };
  R_Date("ETH-6807",12040,90)
  {
  Outlier(0.05);
  z=629.5;
  };
  R_Date("ETH-6806",11385,90)
  {
  Outlier(0.05);
  z=611;
  };
  R_Date("ETH-6805",11300,85)
  {
  Outlier(0.05);
  z=610;
  };
  R_Date("ETH-5305",11380,105)
  {
  Outlier(0.05);
  z=607;
  };
  R_Date("ETH-6932",11160,60)
  {
  Outlier(0.05);
  z=600.5;
  };
  Date("V/VI")
  {
  z=597;
  };
  Date("=LST")
  {
  z=595;
  };
  R_Date("ETH-5290",10760,105)
  {
  Outlier(0.05);
  z=594;
  };
  R_Date("ETH-7703",10440,100)
  {
  Outlier(0.05);
  z=577;
  };
  Date("IV/V")
  {
  z=571.5;
  };
  R_Date("ETH-6929",10400,70)
  {
  Outlier(0.05);
  z=569;
  };
  Date("=Vedde")
  {
  z=562.0;
  };
  R_Date("ETH-6803",9965,75)
  {
  Outlier(0.05);
  z=550.5;
  };
  R_Date("ETH-7710",10135,100)
  {
  Outlier(0.05);
  z=547;
  };
  R_Date("ETH-7701",9970,100)
  {
  Outlier(0.05);
  z=542.5;
  };
};

```

```

};
Date("III/IV")
{
  z=539.5;
};
R_Date("II/III/ETH-6623",9595,70)
{
  Outlier(0.05);
  z=524.6;
};
R_Date("ETH-6622",9625,65)
{
  Outlier(0.05);
  z=523.5;
};
R_Date("ETH-7700",9530,95)
{
  Outlier(0.05);
  z=519.5;
};
Date("=Askja-S")
{
  z=519.0;
};
R_Date("ETH-7699",9620,100)
{
  Outlier(0.05);
  z=515.5;
};
R_Date("ETH-6620",9440,70)
{
  Outlier(0.05);
  z=513.5;
};
R_Date("ETH-6619",9475,85)
{
  Outlier(0.05);
  z=509;
};
R_Date("ETH-6617",9255,60)
{
  Outlier(0.05);
  z=507;
};
R_Date("ETH-6936",9115,95)
{
  Outlier(0.05);
  z=505.5;
};
R_Date("ETH-6616",9020,65)
{
  Outlier(0.05);
  z=501;
};
R_Date("ETH-6615",8990,70)
{
  Outlier(0.05);
  z=497;
};
R_Date("ETH-6614",9020,75)
{
  Outlier(0.05);
  z=495.5;
};
Date("I/II")
{
  z=488;
};
R_Date("VKT/ETH-9641",8230,140)
{
  Outlier(0.05);
  z=474;
};
R_Date("ETH-6142",8140,100)
{
  Outlier(0.05);
  z=466;
};
R_Date("ETH-7355",8115,65)
{
  Outlier(0.05);
  z=464.5;
};
R_Date("ETH-5291",8165,75)
{
  Outlier(0.05);
  z=464;
};
R_Combine()
{
  R_Date("ETH-7395",8180,60);
  R_Date("ETH-6143",8120,95);
  Outlier(0.05);
  z=462.5;
};
R_Date("ETH-6144/6152",8080,65)
{
  Outlier(0.05);
  z=459.5;
};
R_Date("ETH-7623",7880,90)
{
  Outlier(0.05);
  z=458.5;
};
R_Date("ETH-6230",7800,95)
{
  Outlier(0.05);
  z=449.5;
};
R_Date("ETH-5296",7710,80)
{
  Outlier(0.05);
  z=447;
};
R_Date("ETH-7393",7620,60)
{
  Outlier(0.05);
  z=445.5;
};
R_Date("ETH-6231",7710,100)
{
  Outlier(0.05);
  z=445.25;
};
R_Date("ETH-7392",7550,75)
{
  Outlier(0.05);
  z=438.5;
};
R_Date("ETH-7593",7425,55)
{
  Outlier(0.05);
  z=437.5;
};
R_Date("ETH-7592",7360,90)
{
  Outlier(0.05);
  z=436.5;
};
R_Date("ETH-7591",7285,70)
{
  Outlier(0.05);
  z=434.5;
};
R_Date("ETH-7391",7335,80)
{
  Outlier(0.05);
  z=432.5;
};
R_Date("ETH-7622",7310,85)
{
  Outlier(0.05);
  z=431.5;
};
R_Date("ETH-7590",7230,110)
{
  Outlier(0.05);
  z=430.5;
};
R_Date("ETH-7589",7245,55)
{
  Outlier(0.05);
  z=429.5;
};
R_Date("ETH-7390",7215,55)
{
  Outlier(0.05);
  z=428.5;
};
R_Date("ETH-6236",7315,90)
{
  Outlier(0.05);
  z=427;
};
R_Date("ETH-7588",7195,80)
{
  Outlier(0.05);
  z=426.5;
};
R_Combine()
{
  R_Date("ETH-7389",6965,65);
  R_Date("ETH-7586",7010,50);
};

```

```

    Outlier(0.05);
    z=424.5;
};
R_Date("ETH-6238",7075,90)
{
    Outlier(0.05);
    z=424;
};
R_Date("ETH-7218",7080,50)
{
    Outlier(0.05);
    z=422.5;
};
R_Date("ETH-7217",6990,55)
{
    Outlier(0.05);
    z=419.5;
};
R_Date("ETH-7216",6945,55)
{
    Outlier(0.05);
    z=418.5;
};
R_Date("ETH-7214",6850,55)
{
    Outlier(0.05);
    z=411.5;
};
R_Date("ETH-7213",6640,55)
{
    Outlier(0.05);
    z=408.5;
};
R_Date("ETH-7212/7354",6620,40)
{
    Outlier(0.05);
    z=404.5;
};
R_Date("ETH-7388",6405,55)
{
    Outlier(0.05);
    z=403.5;
};
R_Date("ETH-7387",6425,55)
{
    Outlier(0.05);
    z=399.5;
};
R_Date("ETH-7211",6325,50)
{
    Outlier(0.05);
    z=398.5;
};
R_Date("ETH-7353",6180,55)
{
    Outlier(0.05);
    z=391.5;
};
R_Date("ETH-7210/7352",6190,40)
{
    Outlier(0.05);
    z=390.5;
};
Boundary("Start")
{
};
};
Outlier_Model("HasseldalaOM",T(5),U(0,4),"t");
P_Sequence("Hasseldala",1,0,U(-2,2))
{
    Boundary();
    R_Date("Ua-20510 (H4)",12310,105)
    {
        Outlier(0.05);
        z=322.15;
    };
    R_Date("Ua-20511 (H5)",12495,95)
    {
        Outlier(0.05);
        z=319.75;
    };
    R_Date("Ua-20512 (H6)",12220,90)
    {
        Outlier(0.05);
        z=317;
    };
    R_Date("Ua-20513 (H7)",12205,115)
    {
        Outlier(0.05);
        z=314.6;
    };
    R_Date("Ua-20514 (H8)",12375,115)
    {
        Outlier(0.05);
        z=312.45;
    };
    R_Date("Ua-20515 (H9)",12600,175)
    {
        Outlier(0.05);
        z=310.2;
    };
    Date("=Penifiler")
    {
        z=302;
    };
    R_Date("Ua-20516 (H14)",12355,190)
    {
        Outlier(0.05);
        z=298.45;
    };
    R_Date("Ua-20517 (H15)",11920,90)
    {
        Outlier(0.05);
        z=296.2;
    };
    R_Date("Ua-20518 (H16)",11990,110)
    {
        Outlier(0.05);
        z=294.35;
    };
    R_Date("Ua-20519 (H17)",11805,240)
    {
        Outlier(0.05);
        z=292.85;
    };
    R_Date("Ua-20520 (H18)",11525,85)
    {
        Outlier(0.05);
        z=291;
    };
    R_Date("Ua-20521 (H19)",11490,85)
    {
        Outlier(0.05);
        z=289;
    };
    R_Date("Ua-20522 (H20)",11455,125)
    {
        Outlier(0.05);
        z=287;
    };
    R_Date("Ua-20523 (H21a)",11245,95)
    {
        Outlier(0.05);
        z=285;
    };
    R_Date("Ua-20524 (H22)",11275,95)
    {
        Outlier(0.05);
        z=283.25;
    };
    R_Date("Ua-20525 (H23)",11200,165)
    {
        Outlier(0.05);
        z=281.5;
    };
    R_Date("Ua-20526 (H24)",10935,80)
    {
        Outlier(0.05);
        z=279.5;
    };
    R_Date("Ua-20527 (H26+27)",11070,135)
    {
        Outlier(0.05);
        z=274.75;
    };
    R_Date("Ua-20528 (H28)",10935,80)
    {
        Outlier(0.05);
        z=272.1;
    };
    R_Date("Ua-20529 (H29)",10515,75)
    {
        Outlier(0.05);
        z=270.3;
    };
    R_Date("Ua-16740 (H30)",10165,95)
    {
        Outlier(0.05);
        z=268.45;
    };
    R_Date("Ua-16745 (H32)",10285,95)
    {
        Outlier(0.05);
        z=265.5;
    };
};

```

```

};
R_Date("Ua-16747 (H35)",9860,85)
{
  Outlier(0.05);
  z=259;
};
R_Date("Ua-16750 (H36a)",10205,85)
{
  Outlier(0.05);
  z=257;
};
R_Date("Ua-16752 (H37)",9720,90)
{
  Outlier(0.05);
  z=255;
};
R_Date("Ua-16761 (H38)",9955,90)
{
  Outlier(0.05);
  z=253;
};
R_Date("Ua-16766 (H39)",9765,85)
{
  Outlier(0.05);
  z=251;
};
R_Date("Ua-16768 (H41a)",9625,70)
{
  Outlier(0.05);
  z=246.75;
};
Boundary("Askja-S",Top_Hat(calBP(10500),2000))
{
  z=244.25;
};
};
Outlier_Model("Bled0M",T(5),U(0,4),"t");
P_Sequence("Bled",1,0,U(-2,2))
{
  Boundary("NYT")
  {
    Combine("")
    {
      R_Date("",12110,170);
      Curve("Marine13","Marine13.14c");
      Delta_R("LocalMarine",54,30);
      R_Date("",12660,110);
    };
    z=240;
  };
  R_Date("Bld_C2",11930,40)
  {
    Outlier(0.05);
    z=210;
  };
  Date("YDstart")
  {
    z=155;
  };
  Date("Vedde",Top_Hat(calBP(12050),250))
  {
    z=122;
  };
  R_Date("PP",10320,50)
  {
    Outlier(0.05);
    z=120;
  };
  Date("YDend")
  {
    z=105;
  };
  R_Date("Bld_C1",9340,40)
  {
    Outlier(0.05);
    z=60;
  };
  Boundary();
};
Outlier_Model("CF0M",T(5),U(0,4),"t");
Sequence("CF")
{
  Boundary(Top_Hat(calBP(14000),2000));
  R_Date("La Pigna 1",11060,60)
  {
    Outlier(0.05);
  };
  R_Date("Archiaverno",10720,50)
  {
    Outlier(0.05);
  };
  R_Date("Soccavo 1",10330,50)
  {
    Outlier(0.05);
  };
  Date("PP");
  R_Date("Pisani 3",9450,50)
  {
    Outlier(0.05);
  };
  R_Date("Fondi di Baia",8560,60)
  {
    Outlier(0.05);
  };
  R_Date("Sartania 1",8630,50)
  {
    Outlier(0.05);
  };
  R_Date("Pigna San Nicola",8270,140)
  {
    Outlier(0.05);
  };
  R_Date("St Martino",8250,50)
  {
    Outlier(0.05);
  };
  Boundary(Top_Hat(calBP(8000),2000));
};
Page();
Phase()
{
  Date("St Martino");
  Date("Pigna San Nicola");
  Date("VKT/ETH-9641");
  Date("Sartania 1");
  Date("Fondi di Baia");
  Date("Saksunurvratn");
  Date("Pisani 3");
  Date("Askja-S");
  Date("UMT");
  Date("AF555");
  Date("PP");
  Date("Vedde");
  Date("Soccavo 1");
  Date("Archiaverno");
  Date("La Pigna 1");
  Date("LST");
  Date("Penifiler");
  Date("Borrobol");
  Date("NYT");
};
Page();
Order()
{
  Date("St Martino");
  Date("Pigna San Nicola");
  Date("VKT/ETH-9641");
  Date("Sartania 1");
  Date("Fondi di Baia");
  Date("Saksunurvratn");
  Date("Pisani 3");
  Date("Askja-S");
  Date("UMT");
  Date("AF555");
  Date("PP");
  Date("Vedde");
  Date("Soccavo 1");
  Date("Archiaverno");
  Date("La Pigna 1");
  Date("LST");
  Date("Penifiler");
  Date("Borrobol");
  Date("NYT");
};
Correl_Matrix()
{
  Date("St Martino");
  Date("Pigna San Nicola");
  Date("VKT/ETH-9641");
  Date("Sartania 1");
  Date("Fondi di Baia");
  Date("Saksunurvratn");
  Date("Pisani 3");
  Date("Askja-S");
  Date("UMT");
  Date("AF555");
  Date("PP");
  Date("Vedde");
  Date("Soccavo 1");
  Date("Archiaverno");
  Date("La Pigna 1");
  Date("LST");
  Date("Penifiler");
  Date("Borrobol");
  Date("NYT");
};

```

```

Date("=NYT");
};
Difference("Borrobol-Penifiler", "Penifiler", "Borrobol");
Difference("Vedde-PP", "PP", "Vedde");

Difference("Fondi di Baia-Sartania 1", "Sartania 1", "Fondi di Baia");
Difference("Pigna San Nicola-St Martino", "St Martino", "Pigna San Nicola");
};

```

This model (Model 2 from Table 2) takes all its data from Kråkenes (Lohne et al., 2013, Core 46), Hässeldala port (Wohlfarth et al., 2006, Core 2), Abernethy Forest (Matthews et al., 2011, ; using the same selected dates), Holzmaar (Zolitschka et al., 1995), Rotsee (Lotter and Zbinden, 1989), Soppensee (Hajdas et al., 1993; Lane et al., 2011b), Lake Bled (Lane et al., 2011a), and the proximal sequences of the Campanian volcanic field (CVF) (Smith et al., 2011). The Askja tephra in Hässeldala port is quoted to be 2-3 cm above the highest radiocarbon dated point and is taken to be 2.5 cm above in the model. Some parts of this model were slow to converge and the total number of iterations was capped at 5.5 million. By this point the only tephra layers with poor convergence were the Saksunurvavn (53%) and the Borrobol (92%); all other tephra layers had convergence \geq 95%. Despite the low convergences on these two tephra, repeated runs gave results which did not vary significantly and so these estimates are considered reliable. Model 1 from Table 2 was also slow to converge, and capped at 3.6 million iterations; by that stage the only tephra layer which had poor convergence was the Ulmener Maar Tephra (UMT) at 90.6%. The three tephra affected by low convergence (Saksunurvavn, Borrobol and UMT) all agree well between the two models.

A.2 OxCal code for Neapolitan Yellow Tuff date estimate

```

Plot()
{
  Combine("NYT")
  {
    Curve("IntCal13", "IntCal13.14c");
    R_Date("12110", 170);
    Curve("Marine13", "Marine13.14c");
    Delta_R("LocalMarine", 54, 30);
    R_Date("12660", 110);
  };
};

```

A.3 OxCal code for the Biancavilla Ignimbrite, TM-11 and Verdoline tephra

```

Plot()
{
  Combine("Verdoline")
  {
    R_Date("GIF-A98094", 15870, 90);
    R_Date("AA-17900", 16130, 130);
    Curve("Marine13", "Marine13.14c");
    Delta_R("LocalMarine", 54, 30);
    R_Date("16320", 130);
  };
  TM12_1=Date(Verdoline-N(400,20));
  R_Date("D1a Giarre", 15420, 60);
  R_Date("D2a Giarre", 15050, 70);
  TM11=Date(Verdoline+N(1120,60));
  R_Date("Biancavilla Ign", 14240, 90);
};

```

A.4 OxCal code for the Cape Riva (Y-2) and Y-3 tephra layers

```

Options()
{
  Resolution=10;
  kIterations=300;
};
Plot()
{
  Outlier_Model("General", T(5), U(0,4), "t");
  P_Sequence("Tenaghi Philippon", 1, 20, U(-1, 2))
  {
    Boundary();
    R_Date("Beta-246628", 43100, 1200)
    {
      Outlier(0.05);
      z=15.28;
    };
  };
  R_Date("Beta-244645", 39570, 570)
  {
    Outlier(0.05);
    z=14.65;
  };
  R_Date("Beta-244644", 36520, 400)
  {
    Outlier(0.05);
    z=13.83;
  };
  R_Date("Beta-244643", 35290, 350)
  {
    Outlier(0.05);
    z=13.3;
  };
};

```



```

};
Date("=CI")
{
  z=12.755;
};
R_Date("Beta-244642",32390,260)
{
  Outlier(0.05);
  z=11.85;
};
R_Date("Beta-244641",28680,230)
{
  Outlier(0.05);
  z=11.25;
};
R_Date("Beta-244640",27760,190)
{
  Outlier(0.05);
  z=10.6;
};
R_Date("Beta-244639",25120,150)
{
  Outlier(0.05);
  z=9.85;
};
Date("Y3",U(calBP(30000),calBP(28000),25))
{
  z=9.7;
};
R_Date("Beta-244638",24310,160)
{
  Outlier(0.05);
  z=9.3;
};
R_Date("Poz-16295",23330,150)
{
  Outlier(0.05);
  z=8.86;
};
R_Date("Beta-244637",20220,100)
{
  Outlier(0.05);
  z=8.2;
};
Date("Y2",U(calBP(23500),calBP(20500),25))
{
  z=7.61;
};
R_Date("Beta-244655",16560,90)
{
  Outlier(0.05);
  z=7.18;
};
R_Date("Beta-244654",13570,70)
{
  Outlier(0.05);
  z=6.98;
};
R_Date("Beta-244651",9890,60)
{
  Outlier(0.05);
  z=6.15;
};
R_Date("Beta-244650",8820,50)
{
  Outlier(0.05);
  z=5.56;
};
R_Date("Beta-244647",7600,50)
{
  Outlier(0.05);
  z=4.59;
};
R_Date("Beta-244646",6350,50)
{
  Outlier(0.05);
  z=4.2;
};
R_Date("Poz-15894",5790,40)
{
  Outlier(0.05);
  z=3.41;
};
R_Date("Poz-15891",4200,40)
{
  Outlier(0.05);
  z=1.79;
};
R_Date("Poz-15890",1950,30)
{
  Outlier(0.05);
  z=0.76;
};

};
Boundary();
};
P_Sequence("ML01",1,20,U(-1,2))
{
  Boundary();
  /* This date is not used as it is
  beyond reliable calibration range
  R_Date("SUERC-3032",41384,4128)
  {
    Outlier(0.05);
    z=11.628;
  };*/
  // from Vivo et al 2001
  Date("CI",N(calBP(39280),55))
  {
    z=7.52;
  };
  R_Date("SUERC-3027",32304,1319)
  {
    Outlier(0.05);
    z=6.677;
  };
  R_Date("SUERC-5860",27781,743)
  {
    Outlier(0.05);
    z=5.474;
  };
  R_Date("SUERC-5859",20933,309)
  {
    Outlier(0.05);
    z=3.974;
  };
  R_Date("SUERC-5858",21225,316)
  {
    Outlier(0.05);
    z=2.678;
  };
  R_Date("SUERC-5857",19072,237)
  {
    Outlier(0.05);
    z=1.836;
  };
  Boundary("=Y2")
  {
    z=1.81;
  };
};
P_Sequence("Iznik",1,20,U(-1,2))
{
  Boundary("=Y2")
  {
    z=13.89;
  };
  R_Date("KIA-44591",13450,100)
  {
    Outlier(0.05);
    z=11.69;
  };
  R_Date("KIA-44588",12340,130)
  {
    Outlier(0.05);
    z=10.89;
  };
  R_Date("KIA-44585",9070,50)
  {
    Outlier(0.05);
    z=9.78;
  };
  R_Date("KIA-44582",8230,60)
  {
    Outlier(0.05);
    z=9.28;
  };
  Boundary();
};
Sequence()
{
  Tau_Boundary();
  Phase()
  {
    R_Date("DEM-650",18527,145)
    {
      Outlier(0.05);
    };
    R_Date("DEM-653",18244,143)
    {
      Outlier(0.05);
    };
  };
  Boundary("=Y2");
};

```



```

R_Date(19490,100)
{
  z=301;
};
Date("Pomici Principali")
{
  z=144;
};
R_Date(8500,50)
{
  z=90;
};
Boundary("79AD(C14)",N(79,1))
{
  z=18;
};
};

```

Note that three modifications were made to this model to ensure good convergence: the resolution has been dropped to 10 years from the default 5; the minimum number of iterations was set at 30000 (the final model ran for 2520000 iterations); the $\log_{10}(k)$ prior was set to $U(-2,1)$ rather than the normal $U(-2,2)$. The posteriors for $\log_{10}(k)$ for the two cores was -0.88 ± 0.24 for core C106 and -0.89 ± 0.40 for core C45, in neither case limited by the extent of the uniform priors given.

A.6 OxCal code for the CI

```

Options()
{
  resolution=25;
};
Plot()
{
  Outlier_Model("General",T(5),U(0,4),"t");
  Sequence()
  {
    Tau_Boundary( )
    {
      };
    Phase()
    {
      R_Date("OxA-21869", 34830, 330)
      {
        Outlier(0.05);
      };
      R_Date("OxA-22061", 34300, 1100)
      {
        Outlier(0.05);
      };
      R_Date("OxA-21870", 34530, 310)
      {
        Outlier(0.05);
      };
      R_Date("OxA-22626", 34760, 310)
      {
        Outlier(0.05);
      };
    };
  };
  R_Date("OxA-22583", 34400, 450)
  {
    Outlier(0.05);
  };
  R_Date("OxA-22622", 36120, 360)
  {
    Outlier(0.05);
  };
  R_Date("OxA-19021", 35080, 240)
  {
    Outlier(0.05);
  };
  R_Date("OxA-21871", 34900, 340)
  {
    Outlier(0.05);
  };
  R_Date("OxA-21872", 34240, 360)
  {
    Outlier(0.05);
  };
  R_Date("OxA-21873", 35270, 350)
  {
    Outlier(0.05);
  };
  };
  Boundary("CI");
};

```

Note: the data here is taken from Wood et al. (2012), and is all assumed to lie under the CI, using an exponential distribution (Bronk Ramsey, 2009a).