University of Texas Rio Grande Valley ScholarWorks @ UTRGV

Hidalgo County Historical Collection

Special Collections and Archives

1903

Deed - Eli Jackson, et al. to John Closner, Porcion 71, original grantee Narciso Cavazos

Eli Jackson

Amalia Jackson

Amanda Jackson

Nathaniel Jackson

Robert Jackson

See next page for additional authors

Follow this and additional works at: https://scholarworks.utrgv.edu/hidalgohist

Part of the History Commons

Recommended Citation

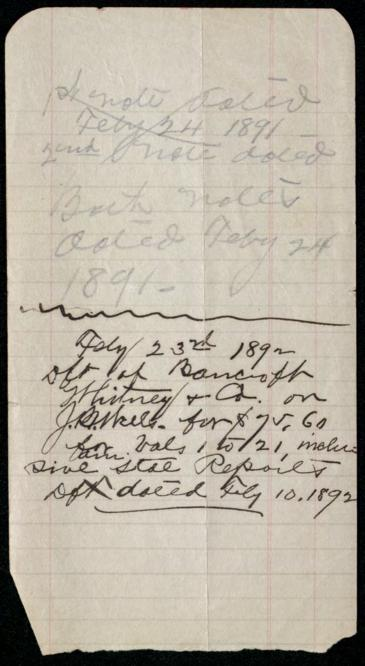
Hidalgo County Historical Collection, UTRGV Digital Library, The University of Texas - Rio Grande Valley


This Book is brought to you for free and open access by the Special Collections and Archives at ScholarWorks @ UTRGV. It has been accepted for inclusion in Hidalgo County Historical Collection by an authorized administrator of ScholarWorks @ UTRGV. For more information, please contact justin.white@utrgv.edu, william.flores01@utrgv.edu.

Creator

Eli Jackson, Amalia Jackson, Amanda Jackson, Nathaniel Jackson, Robert Jackson, and John Closner

Eli bellom Blomberg + Rophael more ale upon 2163 begin a fland aut of Porcin 71, marcino Cardy Allas May 21/91 1 pola menter die see 31 Dec 91but hearing 12% hits grotes add Mily 24191hure for a recorded Vol F Real Estate recordy Are But





The State Duyes 3 County of Hidalop Strow all men by these presents, that I, Eli Jackson for myself; and Robul Jackson, Nathaniel Jockson, Amalia Jockson, Amanda Jackson and Alice Jackson lack w himself and huself (Children and hims at his of the said Eli Jackson and his deceased rife Label b. Jockson y of the County of Idedalgo and State of Letos, for and in Consideration of the Dum of One hundred and Dixty- Dix dollass and sixty- six and two- Mind \$1.66 4 /37 cents in coment Mixican Dilver Com, paid by John Chosner, the receipt whereof is here= by acknowledged, have this day granted, bar= gained Dold, Conveyed and released and by these presents do grant, bargain, seel, Rowey, Here and deliver mits the Daid John blosner, of the same risidence, and his assigns, the following described track piece, or parcel of hand Dituated in the said County of Hiddys and State of Super: Six hundred and sixty. six and two-Thirds 1666737 acres, being out of and forming a part of that larger trace of land originally granted to narciso bavazos and Known as and Called Forein humber Seventy One"; and more particularly described as fol= lows, to mit: - Measuring of the back or

North line of said Core in for width y from East to Wash two humand and Frenty (220 y varas; for length, for quantity herein con= verged y beginning at said back or North line will rim on straight line in a Southing Course, or towards the Ris Grande river Sixtu thousand and Tros Thids bit hundred and Dixty - Dix 16.666 737 Naras, be= ing two-thirds [2/34 the entire length of Dain Porcion and of our interest Therein. Bounded on the South by land owned by these grantons, Athat portion, or one-Thirdh 37 of Daid Corrien -- much to Ris Grande river - reserve from Sale "herine); on the East by land owned by mes Mumma Brewster; on the West by land of Martin Jackson and on the North by Survey No. 269, made for the Detas and Mexican Railway Company. Ab further description reference is hereby had to deed of date Jamay 26th 1875 from Matiles Jack= don it al to Eli Jackson of read in Book C" pages 116, 117 + 118 of the real estate records of David Rounty, and to dud of date April 2ª. 1890 from James Jockson it at to Eli Jockson of rum on pojn 397, 398 and 399 of Book "E" of Saine real estate records. to have and to hold the above described fromises together mith all and Dingular the rights and appointmances that in any mire belonging

unto the Said John blosser his his and assigns forwar. And me do hundry bind ourselves, on his executors and adminis= Trators to manant and forever dyind all and singular the David formises unto the Daid John Blosner his his and assigns against the claims of any and way prom whom sow tou fully claiming or to claim the Same or any part thirtog -Within our hand this the 232 day of Attriany St. D. 1899. Elizzachson Robert Jackson Nattania Jackson Amalia & packson Amandy Gackson The State of Texas 3 County of Kidalgo 3 Before me albert Hickolls, clerk of the bounty bourt, in and for Hidalgo bounty, Beras, on this day personally tely Jackson, Robert Jackson, Mathamiel Jackson, Amalia Jackson and Amanda Jackson, to me known to be the persons whose namer ares subscribed to the foregoing instrument and severally acknow= ledged to me that they signed and executed the same for the purposes and consideration

therein expressed. Given under my hand and seal of office This 25th day March, all. 1899 albert Thicholls, belk. les. tet. Heidalgg Cg. Jere. By M. Ochmin, Defeuty Sold by GAST, St. Louis. 9-CERTIFICATE OF RECORD-Class 1* THE STATE OF TEXAS, Albert Nicholls Clerk of the Maalar County of ____ County Court in and for said County, Exhereby certify that the foregoing Instrument of Writing 1899, with its certificates of authentication, was dated the 237 day of HEbruary 1899, at 9 o'clock Q.M., filed for Record in my office, the _____ day of april 1899 , at 11 20' clock (1. M., Upril 26", day of and duly Recorded the on Pages 495-496. in Real Estate Record of said County, in Vol. Ź. Heidalyo WITNESS my hand and the seal of the County Court of said County, at office in Texas, the day and year last above written. icho 10 Clerk, County Court Adalgo County. M. Mamia Deputy. By ed for neered a ananty Dee acted 899

The State of Jexas Know all men by these presents that Elie Jackson of Hidalgo bounty Jeray, for and in consideration of the sum of One howand Pollars \$ 1000. Sin Mexican Come to me in hand paid by John Clogner of the same residence, the rest of which is hereby acknowledged have granted sold and conveyed and by these presents do grant, sell and convey into the said Schublomer, the following described real estate towil; Ff-Eight Aunded and eighty five 880 acresofland lying and being situated in Hidalgo County, Desa and and part of Porcion Number Severy one II originally granted to Narciss Carazos, by the Spanish government in Mexico and subse-quently confirmed to the said Cavazoz as confirmation hunder Swenty two 22 for Cameron Compy Jexas under and by vortue of an act of the Legislature of the State of Jexas, approved Hebruary 10th 1852. Said land herein conveyed fronting on the Rid Mande River two fundred 200 Maras and extending back between parallellines from said river to the base live and continuing between said paraall lings from said base live to the lear line of said porcion to contain the said eight hundred and eighty five (880 arcs ofland. Said land herein con veyed being more particularly bounded as Allow; Dounded on the West by lands in said porcion heretofore purchased by said John Closner from Alexander Mahaney ~ wife; on the South by the Ris Shaude River. on the East by lands ound by Eli and Martin Jackson, and by lands ourked by Mrs Nancy

Rutledge, and on the North by the rear line of said Porcion. Saw orcion. John above described premises together with all the rights and apportenances therety belonging unto the said John Closuer hishers and tassign's forever. The land now hereby converged is of the community property of myself and Elizabeth Jackson my deceased wife who departed this life intestate at Nic Dunn's Rauch in Muccesleounty Jexas on orabout the fifteenth 15 day of Nordenber A. D. 1891; and this conveyance is made for the pur bose of paying a community debt of my said wif and myself, contracted during her life time with and due to, Messry Bloomberg & Raphael, merchants of Knowsville Jexas, being the sum of one thousand and thirteen dollars and thirty one cents \$1013. in Mexican coin as will more fully and accurately appear by reference to the moltgage to secure said bet from myself to said blomberg Ra-phase of date the twenty first 21st day of May A. S. 1891, and of begord on pages three and four 23+4 of Volume of the geal Estate Re= four 274 of Volumet of the Geal Estate Re= money herew being paid & said toullosuer to the said bloomberg & Caphael upon and in part satisfaction of said debt said mortgage being upon two thousand, one hundred and sixy three 2163 acres of and out of the same tract or grant Porcion 1=71.) and which said land is also part of the community Estate of myself and mysaid wife. And the said bliefactson do hereby bind my self my heirs and legal representatives warrant and forever defend the said pre mises unto the said tohu blomer, he her

and assigns, against the claim or claims of any and all persons claiming or to claim the same or any part thereof, and this In testimony flohick witness my hand this twenty third 23 day of tebenary 1. 2, 1892. Signed and delivered Stephie Sa Aon inthe presence of S ingthe presegice of --Janues MElls, F. W. Seabury. The State of Jexas County of Cameron & Beforeme Frank temille a hotary Public in and for Cameron County exas, on this day personally appeared Elie Jackson know to mette be the person whose name is subscribed to the me that he executed the same for the purposes and consideration therein expressed. twenty third 23 - day of Hebruary \$ 2, 1892. I Mark Hewille, Notary bublic Cameron County Lexas For Sale by Geo. D. Barnard & Co., Prs., St. Louis. E-GX. Class 6 1624. CERTIFICATE OF RECORD. THE STATE OF TEXAS, County of Widalgo County of Widalgo in and for said County do hereby certify that the for going instrument of toriting dated the 23 day of Hereby ary 1892, with its certificate of authentication, was filed for Record in my office, this 14 day of March A. D. 1892, at 10 o'clock G. M., and duly Recorded the 15 day of March A.D. 1892, at 0 o'clock G. M., in the flat Estates Records of said County, in Vol Toras, the day and year last above written. Heice algo Texas, the day and year last above written. Jourgherty Clerk County Court, Heidalgo County. Deputy. 1

Hiled March 14" 1892 at 10 ofloggern. for reand blk. bo. br. Nidalgo bo. Tet. 19. Jet flirared Di and the second Varranty Leeo S Kackson Clones

Muro Sabeton Del Genecho te Agosta Aero que à Bendido el Finado mifados Ancelmo Ansaldna aton Pandensio Exera y lo Como ereder por mi hespora Sanguana Insaldure Doy Por Scho La Benta of Doy ester Firma at tin 14 tel Mes Nobisubre te 1962 Malbadon Caba

Actiona que mi finas para , 2 Ansilmo Amaddua, venno' su das de tierra quitaria en los Grangenos, a Don Prudencio Hennina, en la cantinas a cuanente y ocho p.: estor amen to a good se le time por todor la & cartuna concerpondite la la unos quite comorigan en el entretanto le dag il presente verquando, que ami rica fina mi thip man hore Harria en or Macran. a'lt a sto bienton de 1862. Juan Gancia Ansaldua

THE STATE OF TEXAS,) COUNTY OF HIDALGO.)

<u>KNOW ALL MEN BY THESE PRESENTS</u>, That We, Eli Jackson, the Father, and Robert Jackson, Nathaniel Jackson, Amalia Jackson and Armanda Jackson, brothers and sisters, of Alice Jackson, now deceased, and her legal heirs, of the founty of Hidalgo, and State of Texas, for and in consideration of the sum of Thirty three Dollars, (\$33.00), in current mexican coin of this locality, to us, and to each of us, in hand paid by John Closner, of the County of Hidalgo, State of Texas, the receipt of which is hereby acknowledged, have granted, sodl and conveyed, and by these presents do grant, sell and convey unto the said John Closner, all our right, title and interest acquired by us, and by each of us, by virtue of said heirship, in and to the following described tract, piece or parcel of land, lying and being situated in the said County of Hidalgo, State of Texas, to-wit:-----

1510

A tract, piece or parcel of land, out, and forming a part of that certain larger grant or tract of land lying and being situated in the aforesaid County and State, commonly, generally and especially known as, called and being "Porcion Number Seventy-one (71)", of the ancient jurisdiction of Reynosa, Mexico, originally granted by the Spanish Government in America to Narciso Cavazos; the said tract, piece or parcel out of said whole larger grant or tract of land, now here by these presents sold and conveyed, me-asuring at the back or North line of said Porcion, for width, from East to West, Twenty-two (22), and extending on a straight line in a Southerly course, between parallel lines, towards the Rio Grande River, Sixteen Thousand six hundred and sixty-six and two-thirds (16,666,2/3) varas, being two-thirds the entire length of said Porcion; - the said described piece or parcel of land, containing, more or less, Sixty-six (66) acres of land .-- ----It being hereby expressly understood and intended, that this deed shall, and does, include, all of the real estate which the said Alice Jackson, deceased, was entitled as one of the children and heirs at law

of the said Eli Jackson, grantor herein, and his deceased wife, Isabel C. Jackson, save and except that portion lying immediatly South of the said piece or parcel herein conveyed, and extending to the Rio Grande River, and being the one-third part of the said share of inheritance of the said Alice Jackson.-----

TO HAVE AND TO HOLD, the above described premises, together with all and singular the rights and appurtenances thereto in anywise bdlonging, unto the said John Closner, his heirs and assigns, forever.-And we do hereby bind ourselves, our heirs, executors and administrators, to warrant and forever defend, all and singular the said premises, unto the said John Closner, his heirs or assigns, against every person whomsoever lawfully claiming or to claim the same or any part thereof.-----

IN TESTIMONY WHEREOF, witness our hands, and each of our hands, Javuan Javuan 1903.

Signed and delivered in the presence of :-Morgant iga

allat

auda +

The State of Texas-County of Hidalgo-.

Before me, A. E. Chavez, Clerk of the District and County Courtz, in and for this the said County of Hidalgo and State of Texas on this day personally appeared Elie Jackson, Amanda Jackson, (feme sole) and Amalia Jackson (feme sole) known to me to be the persons whose names are subscribed to the foregoing instrument and acknowledged to me that they and each of them executed the same for the purposes and consideration therein expressed.

Given under my hand and seal of office this Eleventh (11th) day of December A. D. 1902.

Texas.

A. 6. 6.

County Courts Hidalgo County

lerk of the Die

Deputy.

The State of Texas. County of Hidalgo-

Before me A. E. Chavez, Cherkyofntheibistrictiand County Court in and for this the said County of Hidalgo and State of Texas on this day personally appeared Nathaniel Jackson known to mevbe the person whose name is subscribed to the foregoing instrument and acknowledged to me that he executed the same for the purposes and consideration therein expressed.

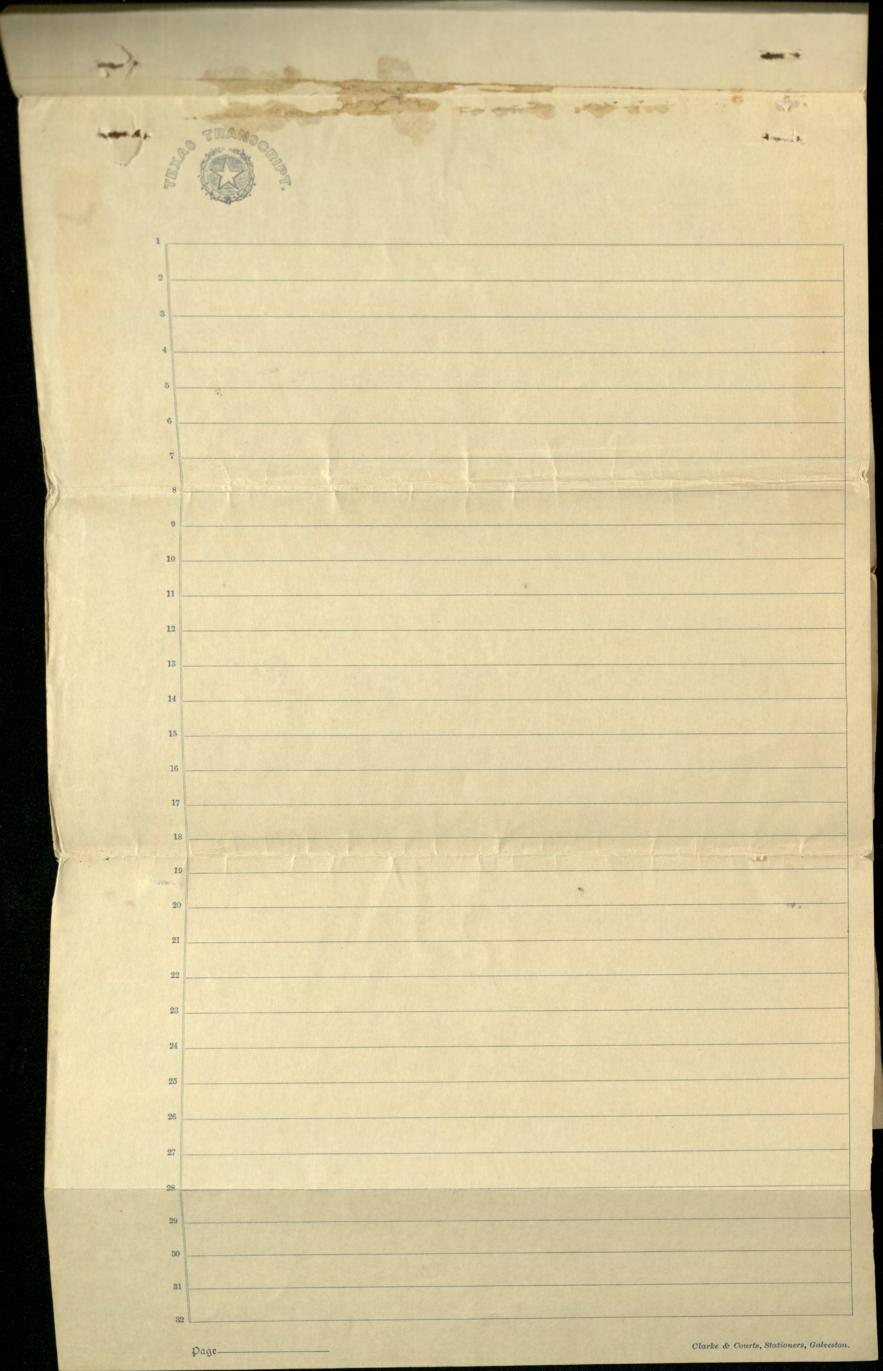
> Given under my hand and seal of office this Eighth(8th day of January A. D. 1903.

A & Chaves

Clerk of the District and County Courts of Hidalgo County Texas.

By David Bloss Deputy.

1798. SINGLE ACKNOWLEDGMENT -Geo. D. Barnard & Co , Printers and Stationers, St. Louis.-E. THE STATE OF TEXAS, L-GX. Class 6. BEFORE ME, le Schunior notany Countil of MG Midalgo in and for Heidalges County, Texas, on this day personally appeared Robert 1 Known to to be the person whose name is subscribed to the foregoing instrument, and acknowledged to me that he executed the same for the purposes and consideration therein expressed. Given under my hand and seal of office, this 10 the day of January this day of the Schundor, Not Put Hidalgo Co., Texas A. D. 18 0.3 HIDN 1624 CERTIFICATE OF RECORD. For sale by Geo. D. Barnard & Co., Prs., St. Louis. CL-SL. Е Class 6 THE STATE OF TEXAS, County of Midalgo, County Clerk in and for said County, do hereby certify that the Percegoing the 10 the day of and eed Concy que el _____dated hay of 1 J.a. 3. ... with its certificate of authentication, was filed for Record 15th A. D. 1 923., at /2_____ o'clock _____ M., and in my office, on theday of . 16th duly recorded the A. D. 180. 7, at 10 o'clock Q M., day of Janahy in the Deed Records of said County, in tol. on Page 2 6 to 8 Witness my hand and the seal of the County Court of said County, at office in Texas, the day and year last above written. Dirk grunty Court, Sidalgo David Slow Deputy Deputy



1 Marrauty Deed_ Files for wars this the 1st day of forming and 1903 at 12 Occur a M. felledel printing to the for Eli Jackement al John Clowner 00