Metadata, citation and similar papers at core

Prague Integrated Transport



Increasing the Quality of Public Transport in Prague

Basic Data Capital of Prague

City area 496 sq. km

Population 1,166,000

Job opportunities about 780,000

Length of road network 3,520 km

Basic Data Capital of Prague

Metro (underground) network

(in operation) 49.8 km

Tram network 140.9 km

specifically, tramlines on its own track bed

Municipal Public Transport bus network within the city 68

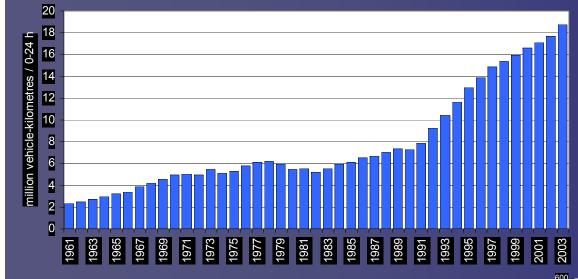
686.1 km

52 %

Impact of post-1989 changes on the transport system

Motor-car traffic vehicle-kilometres development 1961 - 2003

The whole of the road network, an average workday, 0 - 24 h



Modal split:

57% public transport 43% individual car

Personal car motorization 1961 - 2003 (cars per 1000 inhabitants)



Changes in Financing Policy

until 1989

the central government funded all capital investments and operating subsidies

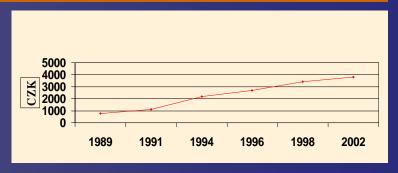
after 1989

most of this funding transferred to local municipal authorities

from 1995

 state financial aid programme to support rolling stock renewal and urban transport construction

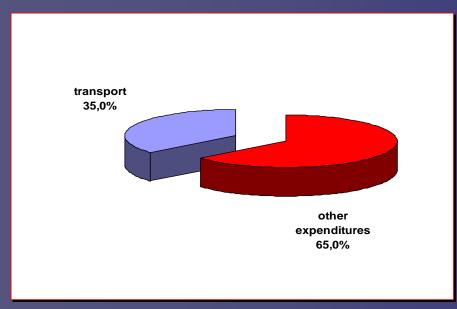




Prague Municipal Budget in 2003

The budget chapters sharing in the adjusted 2003 budget expenditures

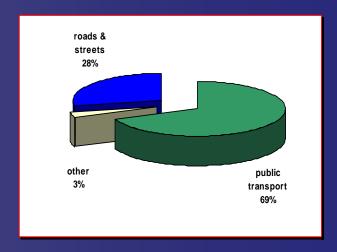
1.46 BILLION €



Transport chapter: 0.51 billion €



Total transport expenditures



PRA HA PRA GUE PRA GA PRA G

Transport Policy Principles

of the City of Prague



principles declared are closely related to operation and development of Prague PT system

- to design, develop and manage transport structure as a complex system of all transport modes that have to cooperate rationally
- development of transport system not only in terms of transport capacity but also in terms of safety and provision of sufficient quality
- to prefer operation and development of environmentally friendly transport system
- to ensure safe pedestrian transport and provide a transport system acceptable for persons with impaired mobility and low orientation ability
- to ensure transport system development in harmony with residential area development to aim at decreasing of transport demand in the city through urban planning

Prague Integrated Transport

Organising Authority:

ROPID - Regional Organizer of Prague Integrated Transport

- established in 1993
- 50 employees
- Prague Integrated Transport Area Prague

```
(496km<sup>2</sup>, population 1.2 mil.)
```

+ greater part of the Central Bohemian Region (the boundary to 50 km from the centre, population approx. 0.5 mil.)

Metro, Tram and Railways of Prague Integrated Transport

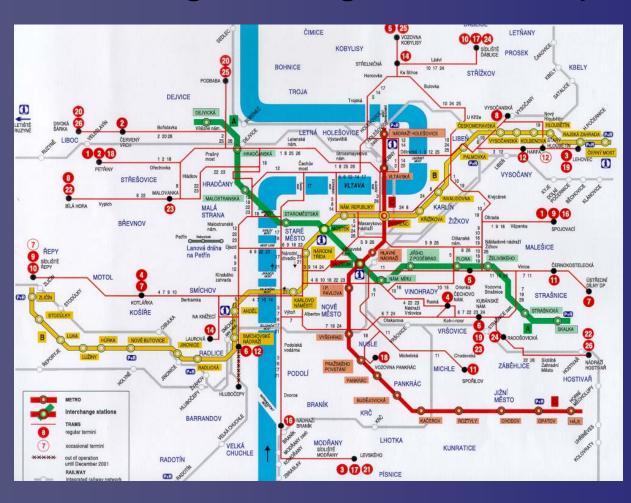
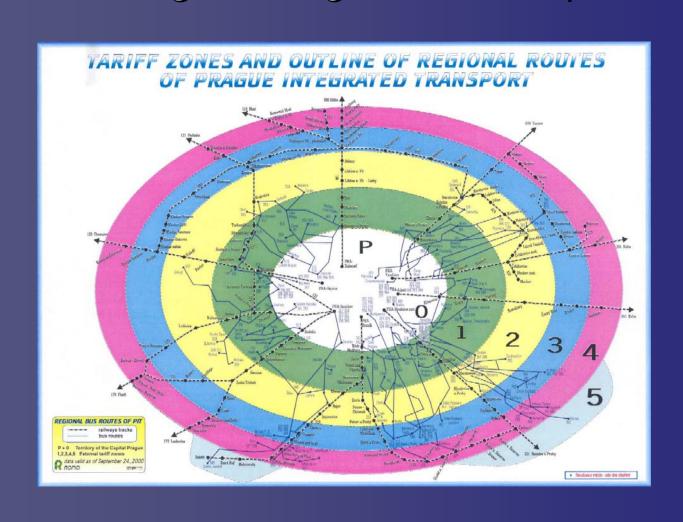




Chart of Fare Zones of Prague Integrated Transport





Development of PIT

Basic data

	1995	1996	1997	1998	1999	2000	2001	2002	2003
Number of municipalities serviced by PIT lines	15	55	69	83	104	159	218	259	278
Number of regional bus routes included in PIT	11	31	38	48	54	89	114	131	146
Number of railway stations integrated into PIT	59	181	181	181	181	190	200	219	221
Share of PIT tickets used on railway included in PIT (%)	25.5	29.1	32.5	35.6	37.2	39.2	43	52.1	56.5



Contracts on supply of transport services in PIT

negotiated with

Operator	Operat	ed routes	
Dopravní podnik hl. m. Prahy,	metro:	3 lines	
akciová společnost	funicular:	1 line	
	tram:	24 city lines + 8 night lines	
	bus:	148 city lines + 12 night lines	
		20 school lines + 23 suburban lines	
Milan Bado	bus:	1 city line	
Jaroslav Štěpánek	bus:	1 city l. + 1 school l. + 1 suburban l.	
Jana Bamatová - SPOJBUS	bus:	5 suburban lines	
Martin Uher 🔀	bus:	1 city line + 11 suburban lines	
Hotliners. r. o.	bus:	8 suburban lines	
ČSAD Střední Čechy, spol. s r. o.	bus:	23 suburban lines	
ČSAD Praha - západ, s. p.	bus:	2 city lines + 3 suburban lines	
ČSAD Praha Vršovice a. s.	bus:	1 city line + 26 suburban lines	
ČSAD Kladno a. s.	bus:	5 suburban lines	
ČSAD POLKOST, spol. s r. o.	bus:	9 suburban lines	
ČSAD Benešov a. s.	bus:	1 suburban line	
Okresní autobusová doprava Kolín s. r. o.	bus:	2 suburban lines	
PROBO TRANS BEROUN, spol. s r. o.	bus:	2 suburban lines	

České dráhy



- 400 trains on working day
- 25 lines within PIT

Operators of newly introduced bus routes are selected through public tenders.



Service Quality Programme of Prague Public Transit Co. Inc.

Implementation of this programme in co-operation

with RATP



from the beginning of 1998

Based on European Standard

"Transportation - Logistic and Services - Public Passenger Transport - Service Quality Definition, Targeting and Measurement"

(EN 13 816:2002 – Czech Republic member of CEN)

QUALITY CRITERIA

The criteria represent the customer view of the service provided and have been divided into 8 categories:

Level 1 1) availability 2) accessibility	Level 2	Level 3
3) information	3.2. Travel information	3.2.1 street direction
	normal conditions	3.2.2 b/a - point identification
4) time		3.2.3 vehicle direction signs
5) customer care		3.2.4 about route
6) comfort		3.2.5 about time
7) security		3.2.6 about fare
8) environmental i	mpact	3.2.7 about type of ticket

Service Quality Standard of Prague Public Transit Co. Inc.

- Punctuality/regularity
- Passenger information
- Customer care
- Uniform discipline
- Operability of ticket vending machines (since 2000)
- Operability of metro stations equipments for people with reduced mobility (since 2004)
- Standards defined through:
- Service reference sample
- Desired level of achievement
- Unacceptable situations





Enhancing services

subway, bus & tram






LEGENDA:

TRASA METRA IV.C2 - TRASA NAVRŽENÁ PRO ZMĚNU ÚZEMNÍHO PLÁNU



Services Designed for People with impaired mobility and low orientation ability

The blind inquires for number of route and direction of tram link



Acoustic orientation beacon with command receiver PPN 01M installed near the entrance of underground



Public Transport and City Development in Prague

