

Social landscapes as multicultural spaces: ste **c**i in Bosnia and Herzegovina

Article

Published Version

Creative Commons: Attribution 4.0 (CC-BY)

Open Access

Čaval, S. ORCID: https://orcid.org/0000-0002-9337-3951 (2021) Social landscapes as multicultural spaces: ste ći in Bosnia and Herzegovina. Antiquity, 95 (380). e11. ISSN 0003-598X doi: https://doi.org/10.15184/aqy.2021.24 Available at http://centaur.reading.ac.uk/97409/

It is advisable to refer to the publisher's version if you intend to cite from the work. See <u>Guidance on citing</u>.

Identification Number/DOI: https://doi.org/10.15184/aqy.2021.24 https://doi.org/10.15184/aqy.2021.24

Publisher: Cambridge University Press

All outputs in CentAUR are protected by Intellectual Property Rights law, including copyright law. Copyright and IPR is retained by the creators or other copyright holders. Terms and conditions for use of this material are defined in the End User Agreement.



www.reading.ac.uk/centaur

CentAUR

Central Archive at the University of Reading

Reading's research outputs online

Project Gallery



Social landscapes as multicultural spaces: stećci in Bosnia and Herzegovina

Saša Čaval*

Department of Archaeology, University of Reading, UK
* Author for correspondence:

s.caval@reading.ac.uk

Stećci are medieval tombstones. Scattered across the landscapes of the Western Balkans in their thousands, they amalgamate the historical, cultural and religious components of medieval societies in the region, and are expressions of identity, social systems, politics and religious belief. Through these monuments, a diverse spectrum of identities was enunciated, providing us with a rare opportunity to investigate the archaeo-historic development of medieval South-eastern Europe.

Keywords: Bosnia and Herzegovina, Balkans, medieval archaeology, tombstones, cemetery, plural heritage

Introduction

Stećci gravestones (singular stečak) are remarkable medieval monuments located in Bosnia and Herzegovina, Croatia, Serbia and Montenegro (Lovrenović 2009). The number of these monuments is substantial; over 70 000 stećci are currently recorded in the Western Balkans, with more than 60 000 found in Bosnia and Herzegovina alone (Figure 1). Despite their abundance, however, these monuments and their purpose are unfamiliar to the broader European public. They embody centuries of Bosnian tolerance, which has developed from the long-term local coexistence of diverse ethnicities (Delanty 2013) and multi-faith communities following religions that include Orthodox Christianity, Roman Catholicism, the Bosnian Church (Christian, although proclaimed heretical) and Islam. Remarkably, stećci are not attributed to a single ethnic or religious group and have always been considered enigmatic, lacking a clear, explicit belonging (Bešlagić 1982; Lovrenović 2009). A Marie-Skłodowska-Curie-funded project (SOLMUS) examines this impressive funerary heritage to understand the complex social lives of the societies that created it.

The medieval funerary heritage of the Western Balkans

Evidence suggests that stećci first appeared in the twelfth century and were in use until the sixteenth century. They characterise a specific funerary phenomenon and represent a unique amalgamation of traditions, religions, and artistic and aesthetic expressions, as well as languages. Their morphology varies immensely, from pseudo-sarcophagi to crosses, slabs and plates, chests and finally pillars (Figures 2–4; Bešlagić 1982; Lovrenović 2009). Approximately ten per cent of these monuments have decorative iconography that represents both

Received: 14 April 2020; Revised: 30 July 2020; Accepted: 10 August 2020

© The Author(s), 2021. Published by Cambridge University Press on behalf of Antiquity Publications Ltd.

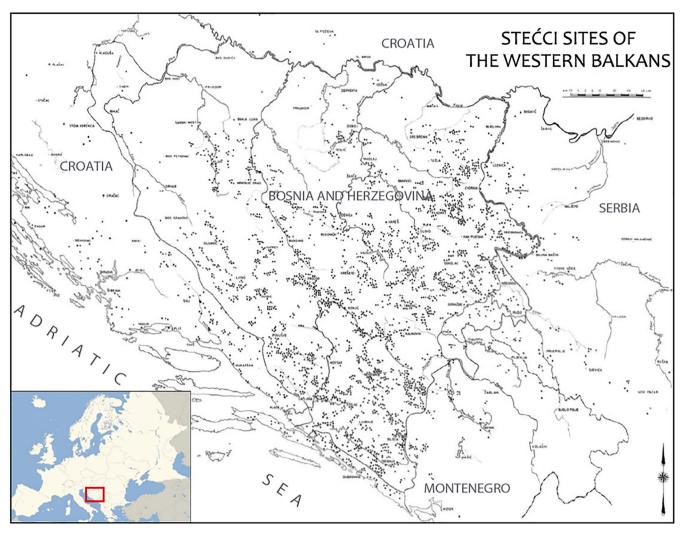


Figure 1. The distribution of approximately 3300 sites of stécci monuments in the Western Balkans (adapted after Bešlagić 1971).




Figure 2. The six main forms of stécci tombstones (de Asbóth 1890).



Figure 3. Stécci necropoles Goršíca polje by Goražde and Radimlja (courtesy of Edin Bujak and www.nekropola.ba).



Figure 4. Stécci necropoles Blidinje-Jablanica and Gvozno-Kalinovik (courtesy of Edin Bujak and www.nekropola.ba).

unique local traditions and motifs found in other regions of medieval Europe. Decorations in low relief consist of abstract motifs, celestial bodies, human and animal figures, weaponry and floral decorations (Wenzel 1965, 1999). Only a minute number of stećci have inscribed epitaphs, and these follow ancient Greek (Wolfe 2013), and Roman epitaph formulas (van der Horst 1991). Although the epitaphs mostly reference the classical style, the language is Slavic and inscribed in either early Cyrillic or Glagolitic scripts, neither of which remains in use today (Vego 1962–1970). Regional variations of stećci are evident in the forms, ornamentation, epitaphs and the quality of craftsmanship (Wenzel 1965; Lovrenović 2009).

Studied extensively by historians, stećci remain vastly under-studied by archaeologists. The sheer number and wide distribution of the tombstones has hampered detailed scholarship. Out of approximately 3000 stećci sites in Bosnia and Herzegovina, few have been the subject of archaeological research. The initial apperance of stećci remains obscure and debated. Some theories link them to megalithic traditions, while others see them as representing Romanesque or Gothic-style urban or rural houses, or local medieval Christian sarcophagi (Purgarić-Kužić 1996). Why they appeared in the twelfth century, what triggered their initial creation, and the presence of precursors remain largely unknown (Wenzel 1962; Bešlagić 2004; Lovrenović 2009). The earliest stečak, dated by its inscription, is that of Grdeša, the mayor of Trebinje (AD 1151–1177) (Purgarić-Kužić 1996). Current knowledge of the origins of this UNESCO-protected heritage, in particular dating evidence, is, however, limited by the state of research—stećci that have been excavated all post-date Grdeša's tombstone. The uncertain origins of stećci have prompted the development of three theories (Lovrenović 2009). The first, based on religion, holds that they were erected by supporters of Bogomilism, the Gnostic dualist social-religious movement or by the heretical dualist Bosnian Church. The second relates to a common ethnicity and claims parallels to the native Vlach population (Figure 3). Finally, the social theory links the tombstones to elite social groups. The latter is improbable given the quantity of stećci, yet only a systematic study will further illuminate any of these theories.

The number of stećci in a cemetery is an important indicator of social trends in medieval Bosnia and Herzegovina (Figure 4). Historical studies have proposed three types of cemeteries, based on the number of stećci: cemeteries with up to ten stećci are believed to represent family burial grounds; clan necropolises are marked by 30–50 stećci; and cemeteries where stećci number in the hundreds represent entire communities. Small cemeteries should represent later medieval society, after the collapse of clan-based groups saw the emergence of family communities, with smaller burial grounds, marking their new identity as a family unit (Lovrenović 2009).

Social landscapes of multicultural spaces (SOLMUS)

The SOLMUS project is gathering new data to tackle questions relating to death, burial and memory, the dynamics of landscape and political complexity, and how these factors relate to religion and society. The extraordinary numbers of stecci provide the data for qualitative spatial assessments of social, religious and political dynamics in medieval Bosnia and Herzegovina and the Balkans more broadly.

This project focuses on the medieval *župa* Dabar in Herzegovina as a case study. After settling in the Balkan Peninsula, Slavic tribes created tribal territories called *župas*. A župa is an

administrative-territorial unit, formed on the basis of the natural and social environment, thus incorporating rivers or streams, valleys and important roads and settlements into its boundaries. One such župa was formed within the karst landscape of Dabar Valley and its adjacent hills. The first historical reference to the town of Dabar, the seat of the župa, was in the tenth century when it was referred to as *Dobriskik* by the Byzantine emperor Constantine VII Porphyrogenitus, but the location of the town has remained undetermined. The demographic and economic history of the župa was examined in detail through medieval documents at the National Archive in Dubrovnik, Croatia (Pekić 2005). Within the territory of the medieval župa 47, stećci necropolises with 1438 monuments in total (the deathscape), and 17 villages (the livescape), were identified (Bešlagić 1982; Pekić 2005). The SOLMUS project has conducted archaeological surveys of the whole župa, with geophysical survey




Figure 5. Hatelji site: map of the prehistoric mound with medieval tombstones and trench one during the excavations (SOLMUS Archive).




Figure 6. Milavići site: view of the cemetery with the studied area and excavated graves five and six (SOLMUS Archive).

undertaken at seven necropolises and excavation at two. These are Hatelji, a smaller cemetery with 13 tombstones, located on a prehistoric mound (Figure 5), and Milavići, a large communal multiperiod necropolis with 352 medieval monuments (Figure 6; Čaval 2019).

The project approaches this vast corpus of data with increasingly greater precision, investigating the sepulchral phenomenon at multiple scales. Considering a tombstone with inhumation burial as one unit, the project navigates from large-scale landscape assessments to a high-resolution analysis of individual graves. Linking together innovative social archaeological interpretations of the past with social and landscape modelling, the project is examining the agency of stećci in constructing and reshaping medieval social and religious worlds, and their role in the formation of social memories.

Acknowledgements

The project is supported by the University of Reading, the National Institute for the Protection of Historical, Cultural and Natural Heritage Banja Luka, Bosnia and Herzegovina, especially L. Srdić and L. Vručinić, and the municipalities of Berkovići and Bileća.

Funding statement

The project is funded by the Horizon 2020, MSCA-IF-2017 (797881).

References

- DE ASBÓTH, J. 1890. An official tour through Bosnia and Herzegovina: with an account of the history, antiquities, agrarian conditions, religion, ethnology, folk lore, and social life of the people. London: S. Sonnenschein.
- Bešlagić, Š. 1971. *Stećci: kataloško-topografski pregled*. Sarajevo:Veselin Masleša.
- 1982. Stécci: kultura i umjetnost. Sarajevo: Veselin Masleša.
- 2004. Leksikon stécaka. Sarajevo: Svjetlost.
- ČAVAL, S. 2019. Archaeological excavations in Dabarsko polje: Hatelji & Milavići. Unpublished report, University of Reading, UK.
- Delanty, G. 2013. Formations of European modernity: a historical and political sociology of Europe. London: Palgrave Macmillan.
- VAN DER HORST, P. 1991. Ancient Jewish epitaphs: an introductory survey of a millennium of Jewish funerary epigraphy (300 BCE–700 CE). Kampen: Kok Pharos.

- Lovrenović, D. 2009. *Stećci: bosansko i humsko mramorje srednjeg vijeka*. Sarajevo: Rabic.
- Рекіć, R. 2005. Župa Dabar u srednjem vijeku. Bileća: Prosvjeta.
- PURGARIĆ-KUŽIĆ, B. 1996. Dosadašnja istraživanja o stećcima. Radovi: Radovi Zavoda za hrvatsku povijest Filozofskoga fakulteta Sveučilišta u Zagrebu 28: 242–53.
- VEGO, M. 1962–1970. Zbornik srednjovjekovnih natpisa Bosne i Hercegovine (I–IV. 1962, 1964, 1970). Sarajevo: Zemaljski muzej.
- Wenzel, M. 1962. Bosnian and Herzegovinian tombstones: who made them and why? *Südost Forschungen* 21: 102–43.
- 1965. Ornamental motifs on tombstones from medieval Bosnia and surrounding regions. Sarajevo: Veselin Masleša.
- 1999. Bosnian style on tombstones and metal.
 Sarajevo: Sarajevo Publishing.
- Wolfe, M. 2013. Cut these words into my stone: ancient Greek epitaphs. Baltimore (MD): JHU.