# Suitable Solid Waste Disposal Site Selection Using Geographical Information System: A Case of Debre Markos Town, Ethiopia

Abinet Addis Mihiretie

Department of Civil & Environmental Engineering, Debre Markos University, Debre Markos, Ethiopia

### Abstract

In this study an effort has been made to identify suitable sites for safe disposal. For proper identification and selection of appropriate sites for solid waste disposal careful and systematic procedures need to be adopted and followed. The main objective of this research was identified the suitable solid waste disposal site by using the GIS-based approaches in Debre markos town. The present study had considered various factors like road networks; rivers, soil, slope, altitude and land use/ land cover for selecting a suitable solid waste disposal site within the study area. The relative weights of the factor were estimated using AHP and factor maps were developed by using GIS spatial operations. The final weighted factor map produced an overall solid waste disposal suitability map. The solid waste disposal site suitability map was presented in four suitability index such as highly suitable, moderately suitable, low suitable and unsuitable. The result shows that around 21% area is highly suitable for solid waste disposal site.

**Keywords**: Debre markos, GIS, solid waste disposal site **DOI:** 10.7176/JEES/10-8-03 **Publication date:**August 31<sup>st</sup> 2020

### **1. 0. INTRODUCTION**

#### 1.1. Back ground of the Study

Solid waste disposal is becoming a major global problem. Due to increasing human activity, solid waste is creating serious damage to the ecosystem and human health. Damage is caused by illegal dumping of urban waste in unacceptable locations (Ahmad et al., 2011). Uncontrolled growth of the urban population in developing countries in recent years has made solid waste management an important issue. Today municipal solid waste management is one of the most challenging issues in urban cities, which are facing a serious pollution problem due to the generation of huge quantities of solid waste (Debishree and Samadder, 2014).

Solid waste in Ethiopia the booming growth of cities of the developing world has outpaced the financial and manpower resources of municipalities to deal with provision and management of services, of which solid waste is the major one. Lack of these services greatly affects the urban poor, women and children who are vulnerable to health hazards. Twenty two human diseases are related to improper solid waste management (World Bank, 1999). Moreover, its effects are also reflected in reduced productivity, low income and poor quality of life and deteriorated environment. Similar to cities of most developing countries, provision of required services lags behind the need and development of settlements in urban areas of Ethiopia. Integrated infrastructure and housing development is not widely practiced. Provision of solid and liquid waste collection and disposal is low (most urban areas lack the service). In addition to this, deterioration of the immediate environment in the households and their surrounding is increasing. With the current growth rate of urban population in Ethiopia, it is estimated that the population of most urban areas especially small urban centers is doubling every 15-25 years (Bedasa and Wondwossen, 2019). As solid waste generation increases with economic development and population growth, the amount in these urban areas will double within a similar time range. Municipalities in Ethiopia have to be prepared for this challenge (Ambaneh, 2016). An integrated urban rural development study undertaken in 1988 showed that among the eleven project towns: Addis Ababa, Akaki, Assela, Ambo, Arsi Negele, Goba, Mizan Teferri, Robe, Wolisso, Ziway, and Shashemene, only Addis Ababa had centralized waste disposal system (NUPI, 1989). The towns had no waste collection trucks; four of the municipalities assigned other vehicles to collect waste once or twice a week. Among those who have the service the coverage is very low, usually being limited to street and market cleaning. Recently, most municipalities in Ethiopia have become aware of the negative consequences of poor sanitation.

Geographical Information Systems (GIS) which are of the ability of processing and analyzing each kind of data, are of an important role for proper solid waste areas; in a word a decision support tool for determining alternative areas. Such as GIS makes it possible to include all kind of spatial technical, economic and social conditions and studying the results developed under different conditions. But another important question in solid waste site selection process is to find out the more proper alternatives among the proper solid waste (Iscan and Yagci, 2015).

In Debre markos town the source of solid wastes from hospitals, constructions, households and commercial areas are collected and dumped, which may contain leachable and toxic compounds that are harmful to the environment and human health. The disposal system of solid waste in the town is open dumping, which is

commonly carried out on areas which are not been selected following any scientific way for suitability. Majority of population in Debre markos disposed waste illegally into public places, river and ditches.

In this study, the main objective was identified a suitable solid waste disposal site in Debre markos town using GIS techniques. Specifically identifying factors for selecting suitable solid waste disposal site; determining the relative importance of the factors for solid waste disposal site using a weighted linear combination (WLC) methods and mapping of suitable solid waste disposal site in the study area.

### 2. MATERIALS AND METHODS

### 2.1. Study Area

Debre markos town is located in the northwestern part of the country at a distance of approximately 299 kms by road from Addis Ababa on the Bahir Dar highway. The town is the center of the East Gojjam zone. According from UTM coordinate system, the location of the town is approximately between 356564m- 365423m East direction and 1136757m - 11470559m North direction as shown in Fig.1.

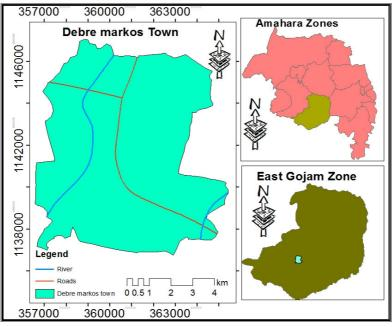


Fig. 1: Location map of the study area

### 2.2. Methods

Debre markos town was selected to identify solid waste disposal areas. For this Multi Criteria Analysis was used for creating various layers to be used in GIS domain to produce a single output map. The weights were developed by providing a series of pair wise comparisons of relative importance. Based on experience and likely impact on surrounding environment different weights were assigned to all the parameters. Weighted linear combination was used to produce the suitability of solid waste disposal map. As for the final weighted factor map is a weighted linear combination of factor maps, an equation (1) as following:

 $S = \Sigma w_i x_i$  where, S = suitability,  $w_i =$  weight of factor i and  $x_i =$  factor map i. (1)

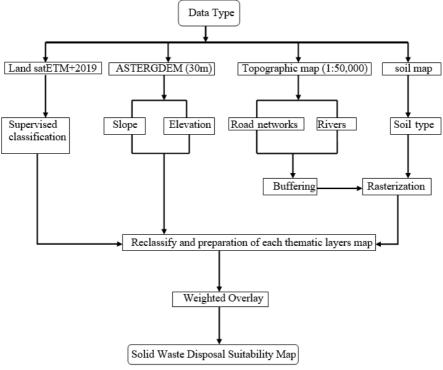


Fig. 2: Flow chart of the methodology

# 2.3. Data Type and Source of Data

For this study different types of datasets were integrated within GIS environment to come up with final output of solid waste site selection in Debre markos Town. The datasets used are tabulated below in **(table 1)**. **Table 1:** Data type and their sources

No.	Types of Datasets	Format	Sources
1	Land use land cover	Raster	Interpretation of Landsat 8 image (2019) from USGS
			website
2	Slope and Elevation	Raster	Interpretation of ASTER GDEM image (2019)
3	Soil types	Vector, Shape file	Minister of Water and Energy, Addis Ababa
4	Surface water	Vector, Shape file	Minister of Water and Energy, Addis Ababa
5	Road network	Vector, Shape file	Interpretation the study area of Topographical map from
		_	(EMA), Addis Ababa

### 3.0. RESULTS AND DISCUSSION

## 3.1. Factors for Identify Solid Waste Disposal Site

### 3.1.1. Slope

Slope suitability was an important factor in considering a solid waste disposal site selection. Slope refers to the measures of the rate of change of elevation at a surface location and normally expressed in percent or degree slope. The too steep slope sites will increase the cost of excavation and embankment. The appropriate slope for constructing a landfill is about 5-15 % because too steep of a slope would make it difficult to construct and maintain, while too flat of a slope would affect the runoff drainage (Abdelhakim et al, 2016).

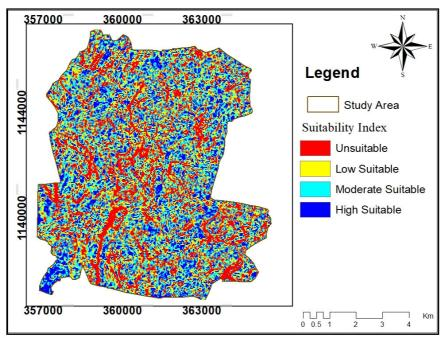


Fig. 3: Slope factor map

Table 2: Classification	, ranking and	l weighting c	of Slope factor

Factor	Weight	Class	Rank	Degree of disposal
		0-10	4	High Suitable
Slope (Degree)	0.10	10-15	3	Moderate Suitable
		15-20	2	Low Suitable
		>20	1	Unsuitable

# 3.1.2. Altitude

Altitude was generated from the ASTER GDEM data. The altitude of the study area generally ranges between 2240m and 2514m. Altitude is a basic parameter to build a landfill. Areas with too high altitude are not suitable for solid waste disposal site because of it is difficult to permit gravity flow (Kao and Lin, 2005). The ideal places for landfill should be located at a low altitude in order to permit gravity flow.

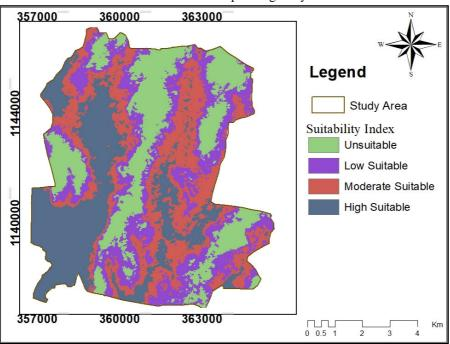


Fig. 4: Altitude factor map

Table 3: Classification,	ranking and	weighting	of Altitude factor
rable o. Classification,	Tunking und	weighting	of fillinge fuerof

Factor	Weight	Class	Rank	Degree of disposal
		2240-2383	4	High Suitable
Altitude (meter)	0.10	2383-2411	3	Moderate Suitable
		2411-2436	2	Low Suitable
		2436-2514	1	Unsuitable

# **3.1.3.** Distance from Rivers

The solid waste disposal site should not be placed within surface water to protect surface water from contamination by leachate (Abdelhakim et al, 2016). Amhara National Regional State has established the Regional Hygiene and Environmental Executive Committee which has issued regional environmental sanitation regulations (No.16/2000); it clearly states that the solid waste disposal should not be dump to any water surface like river, stream, Lake etc. In the study area, Chemoga River is one of the main surface water. Researchers have suggested a distance up to 500m away from surface wate (Kontos et al., 2005).

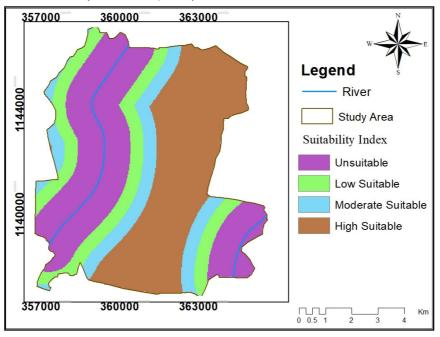


Fig. 5: Rivers factor map

Factor	Weight	Class	Rank	Degree of disposal
		0-1000	1	Unsuitable
River (meter)	0.15	1000-1500	2	Low Suitable
		1500-2000	3	Moderate Suitable
		>2000	4	High Suitable

# 3.1.4. Distance from Road Networks

The road is one of the important factors in considering a solid waste disposal site selection. There is no specific rule of what should be the best distance to place the solid waste disposal site. Most studies suggested that the disposal site should be located within a 500m buffer from the existing roads (Shahmoradi and Isalou, 2013). However, planners may prefer to give an aesthetic concern when deciding a location of solid disposal site. Also, the site should not be close to the existed road networks that affects the public health.

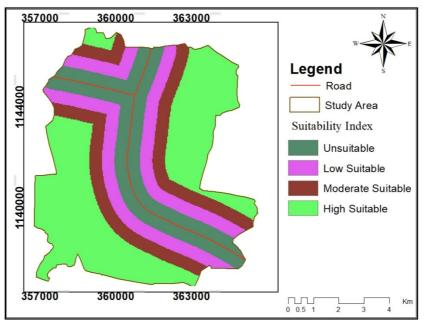


Fig. 6: Road networks factor map

Ta	<b>Table 5</b> : Classification, ranking and weighting of Road networks factor						
	Factor	Weight	Class	Rank			

Factor	Weight	Class	Rank	Degree of disposal
		0-500	1	Unsuitable
Road Networks (meter)	0.20	500-1000	2	Low Suitable
		1000-1500	3	Moderate Suitable
		>1500	4	High Suitable

# 3.1.4. Land use Land cover

01

In the present study land use/land cover was analyzed from Landsat 8 image data for the solid waste disposal site selection. In the study area, there are five major land uses such as water body, built-up area, forest and agricultural land and vegetation areas. By reviewing different literature, it was advisable to select land, it was occupied by bare and grass lands a high suitable area for solid waste disposal.

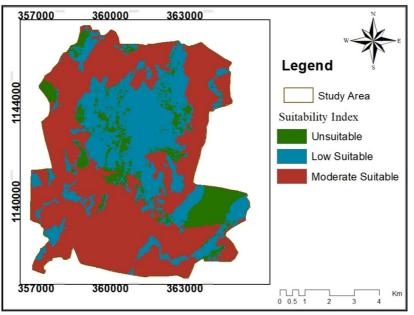


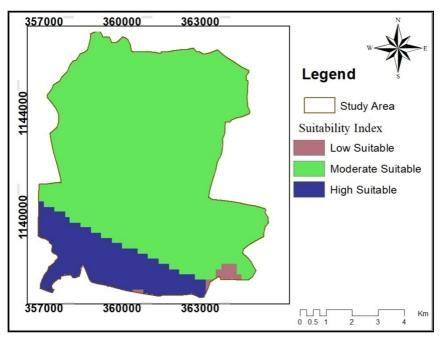
Fig. 7: Land use Land cover factor map

### **Table 6**: Classification, ranking and weighting of Land use Land cover factor

Factor	Weight	Class	Rank	Degree of disposal
		Water body and forest	1	Unsuitable
Land use Land cover	0.35	Built up and vegetation area	2	Low Suitable
		Agricultural area	3	Moderate Suitable

## 3.1.5. Soil Types

There were three type of soils texture in the study area based on FAO (2006) classification such as eutric nitisols, Pellic vertisols and chromic vertisols. Soil should be of sufficiently low permeability to significantly slow the passage of leachate from the site. The higher the permeability of the textured unit, the lower is the site suitability for landfill practices and the higher is its vulnerability. In the present study, soil texture was classified into three zones according to the texture unit of permeability characteristics.



# Fig. 8: Soil types factor map

Table 7: Class	ification, ranking and	d weighting of	Soil types factor	

Factor	Weight	Class	Rank	Degree of disposal
		eutric nitisols	2	Low Suitable
Soil types	0.10	Pellic vertisols,	3	Moderate Suitable
• 1		Chromic vertisols	4	High Suitable

### 3.2. Overlay Analysis and Identifying Suitable Areas

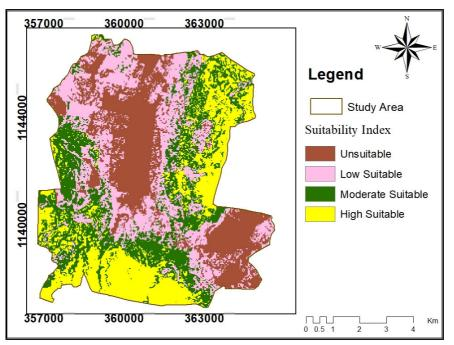
To determine the suitable areas for solid waste disposal sites, there are six factors were considered. The factors are surface water; road networks, soil texture, land use land cover, slope and altitude. Each factor thematic map was prepared using ArcGIS spatial analyst tools, and prepared maps were converted into raster format. The overlay analysis of the final weighted factor map was produced the final suitable solid waste disposal site map was prepared using ArcGIS software by the following principle:

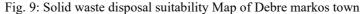
Suitability Map =  $\Sigma$  [(Factor map \* weight)

(2)

Suitability index = ([surface water map] \* 0.15 + [land use map] \* 0.35 + [slope map] \* 0.10 + [altitude map] \* 0.10 + [soil map] \* 0.10 + [road map] \* 0.20)

The result of weighted factor map in the ArcGIS software reveals four suitability indices for the municipal solid waste dumping site of Debre markos town. These are unsuitable, low, moderate and high suitable.





The area coverage of each suitability index of the sites was calculated in ArcGIS environment showed that (26%) of the study area is unsuitable for solid waste disposal site as the areas are environmentally unfavorable and economically impracticable to be proposed as solid waste disposal site. This unsuitable area include close to surface water (area with a 500m buffer zone), areas with steep slope ( $>20^{0}$ ), a higher altitude (>2514m), water bodies and forest areas and close to road networks (with a 500m buffer zone), respectively. The main advantage of these areas unsuitable was to minimize their negative effects of on environment and public health as well as to minimize the cost of construction and maintenance of the land fill. However, (27%) of the area was low suitable and the area of (25%) moderate suitable. Out of the remaining areas of (21%) are high suitable, these areas are preferable for solid waste disposal sites, because of their minimum effect on environment, public health and cost effective than other parts of the study area.

Suitability Index	Area in (km <sup>2</sup> )	Area in (%)
Unsuitable	233.51	26
Low Suitable	246.09	28
Moderate Suitable	228.04	25
High Suitable	192.35	21
Total	899.99	100.00

Table 8: Statistical an	alysis for the solid	waste disposal	site suitability

### 4.0. CONCULUSIONS

The analysis factors were used in the identification of suitable sites for solid waste disposal in Debre markos town using the GIS techniques. Currently solid waste is disposed at open spaces near to outside the municipal boundary impact on health hazards for the rural settlements. Geographic information system tools widely used to assist the identification of suitable sites for solid waste disposal. In this study, Selection of suitable site depends on a number of factors were considered. The factors are slope, altitude, road networks, rivers, soil types and land use land cover but some other factors like ground water, settlements, and geology that may also affect the sitting of suitable sites but they were not included in the present study due to data limitations. After produced the final weighted map, the high suitable solid waste disposal sites were identified in the study area. The high suitable solid waste disposal sites were located in the southern and eastern part of a town.

### REFERENCES

Shahmoradi B.and Isalou A. (2013). Site selection for wastewater treatment plant using Integrated fuzzy logic and multicriteria decision model: A case study in Kahak, Iran. Adv Environ Health Res; 1(1): 51-61.

Abdelhakim El Maguiri, B. K. (2016). Landfill site selection using GIS, remote sensing and multicriteria decision analysis: case of the city of Mohammedia, Morocco. DOI 10.1007/s10064-016-0889.

Ahmad A., B. A. (2011). GIS-Based Weighted Linear Combination Analysis and Remote Sensing Techniques to Select Optimum Solid Waste Disposal Sites within Mafraq City, Jordan. Journal of Geographic Information System; 19(3): 267-278. .

- Wondwosen M. and Bedasa A. (2019). Suitable Solid Waste Disposal Site Selection Using Geographical Information System (GIS): A Case of Debre Berhan Town, Ethiopia. 7(1). American Journal of Environmental Protection, Vol. 7, No. 1, 17-23.
- Kao J. and Lin H.Y. (2005). Grid-based heuristic method for multifactor landfill siting. Journal of Computing in Civil Engineering; 19(4): 369-376.
- Ambaneh M. (2016). Solid Waste Disposal Site Selection Using Gis And Remote Sensing: For Mojo Town, Ethiopia.
- Samadder, D. K. (2014). Application of GIS in Landfill Siting for Municipal Municipal Solid Waste. 4(2249-3131 Volume 4, Number 1, pp. 37-40).
- Iscan and Yagci (2015). Selection of Solid Waste Landfill Site Using Geographical Information System (GIS). 9(8).