# Folded ice stratigraphy in North East Greenland: a three-dimensional structural analysis






Steven Franke | PhD Student Dep. of Geosciences | Glaciology Alfred Wegener Institute (AWI)

<u>steven.franke@awi.de</u> ORCID: 0000-0001-8462-4379

Project PI: Daniela Jansen (AWI) daniela.Jansen@awi.de



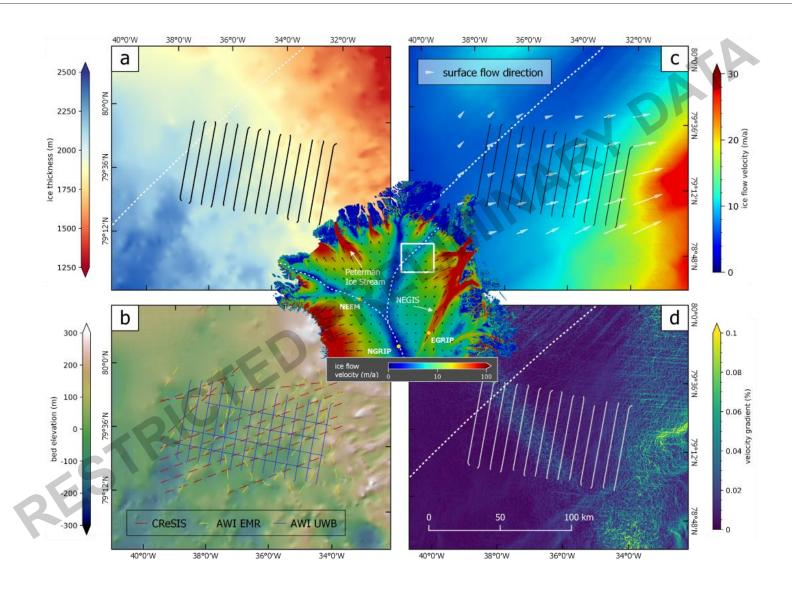


#### Motivation

What can we learn from a 3D reconstruction of deformed radar stratigraphy about the current and past configuration of the ice sheet?


### **Study Site and Radar Data**





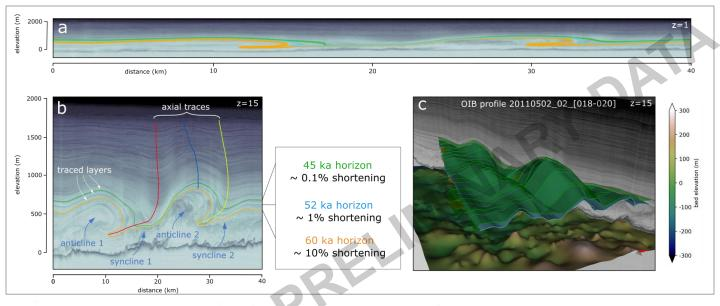
## **Study Site and Radar Data**

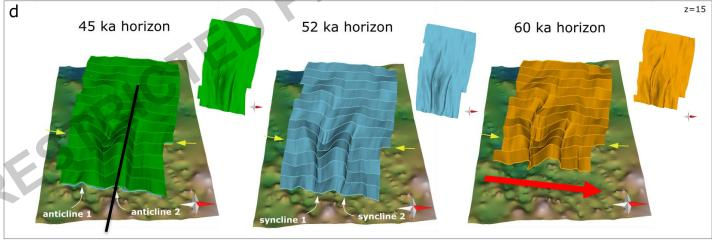




#### **3D Surface Construction**







fold axis

direction of overturning

### Fold Orientation and Ice-Dynamic Setting



