Western Oregon University

Digital Commons@WOU

Academic Excellence Showcase Proceedings

Student Scholarship

2020-05-28

Using GIS as a Tool for Mitigating Geologic Hazards and Managing Natural Disasters

Kyler Freilinger Western Oregon University, kyler.freilinger@gmail.com

Follow this and additional works at: https://digitalcommons.wou.edu/aes

Recommended Citation

Freilinger, Kyler, "Using GIS as a Tool for Mitigating Geologic Hazards and Managing Natural Disasters" (2020). *Academic Excellence Showcase Proceedings*. 252.

https://digitalcommons.wou.edu/aes/252

This Poster is brought to you for free and open access by the Student Scholarship at Digital Commons@WOU. It has been accepted for inclusion in Academic Excellence Showcase Proceedings by an authorized administrator of Digital Commons@WOU. For more information, please contact digitalcommons@wou.edu, kundas@mail.wou.edu, bakersc@mail.wou.edu.

Using GIS as a Tool for Mitigating Geologic Hazards and Managing Natural Disasters

Kyler Freilinger Western Oregon University, Earth and Physical Science Department.



Introduction

GIS is a versatile tool that has widespread application before, during, and after catastrophic geologic events. This research project analyzes results from multiple recently published case studies each corresponding to a point along the crisis response timeline.

The versatility also surpasses just natural disasters. GIS can be used in humanitarian disasters, and human focused crisis such as in a search and rescue operation.

The timeline has been split into the periods: before, during, and after. The majority of use for GIS is used before a crisis, as seen in the disaster cycle figure. This project hopes to reveal the that GIS should not be limited to just before a disaster, bt during and after as well.

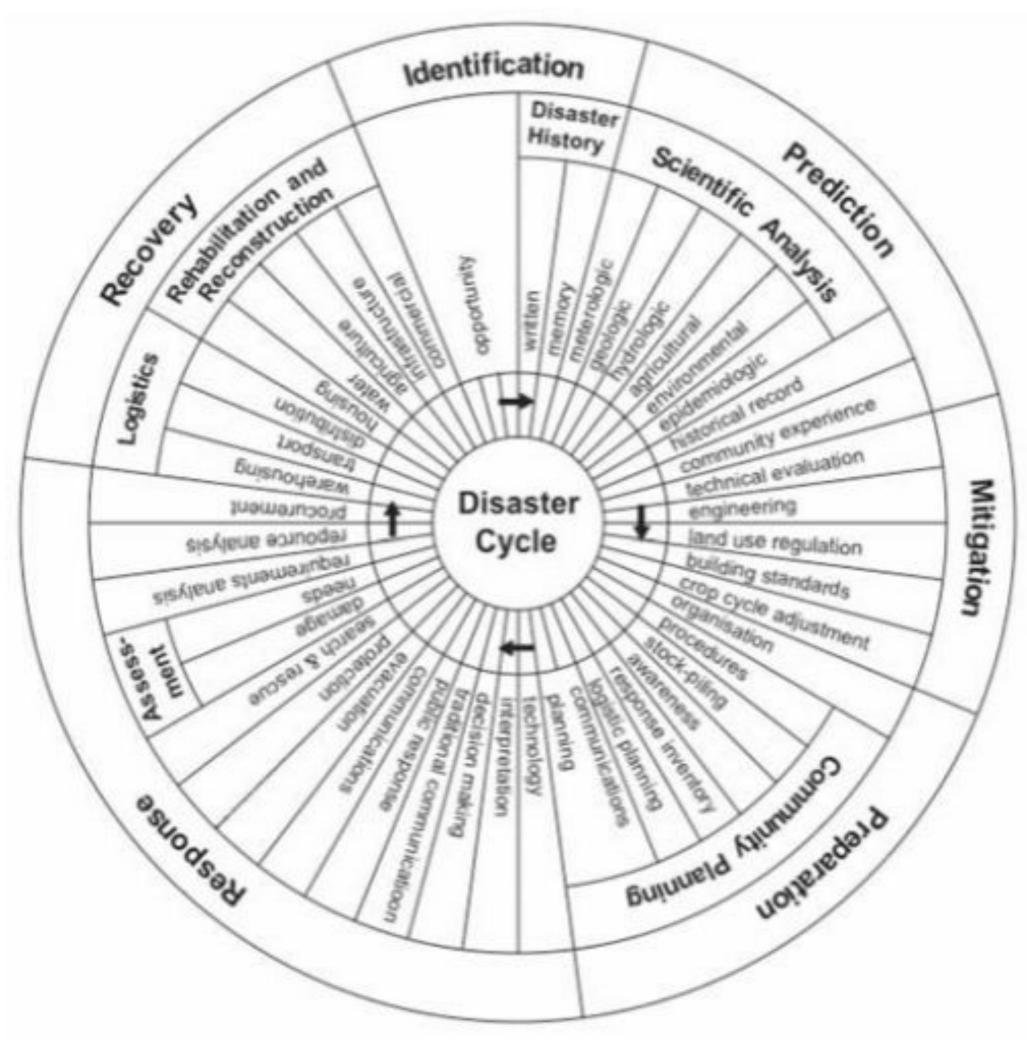


Figure 1: Disaster Timeline via Laefer, D et al. (2006)

Disaster Cycle/Timeline*

Before the disaster
Identification, prediction, Mitigation, Preparation
During the disaster
Response
After the disaster
Recovery, Identification

The use of GIS is primarily used before a disaster. However, this presentation put forth the versatility of GIS at other points in the disaster timeline.

*figure 1

Before the Disaster

Planning for various geologic crises is critical, as demonstrated by Tran and others (2009). Where local knowledge is used for risk assessment maps in two communities of the Thua Thien Hue Province, Vietnam.

In the disaster timeline, planning and preparation are the most common point where GIS is used. However, GIS can be used for far more than just before the disaster.

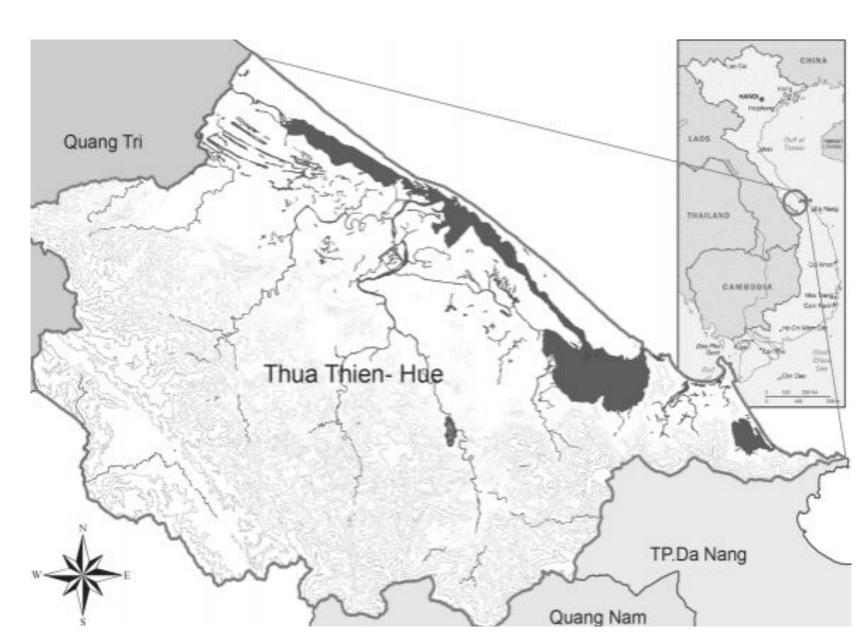
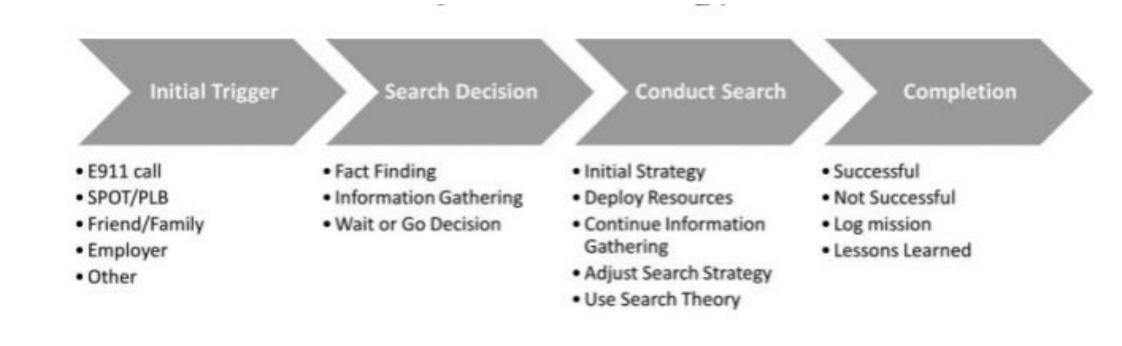


Figure 2: Map of Thua Thien Hue Province, Vietnam via Tran, P et al. (2009)

During the Disaster

In a search and rescue operation, speed is key. A four step progression in a search and rescue operation can be used, as described by Pfau and Blanford (figure 2). In the aftermath of geologic crises, GIS can be deployed to help distribute and coordinate disaster relief efforts.



During the Disaster, continued

The use of GIS also extends to Humanitarian disasters as seen in Troy et al (2018). Here Gis is used to aid in the tracking of people using mass crowdsourcing. This study was in response to the Syrian refugee crisis. Such technology can be used for distribution networks as well as seen in the following study (Horner and Dawn , 2010).

After the Disaster

Using Leon County, Florida as a study area, Horner and Downs (figure 3) used GIS to create a distribution network for relief efforts in the event of a hurricane. The study shows how GIS can be used post-disaster. In this case, to create distribution networks for relief efforts, limited from any facilities that remained.

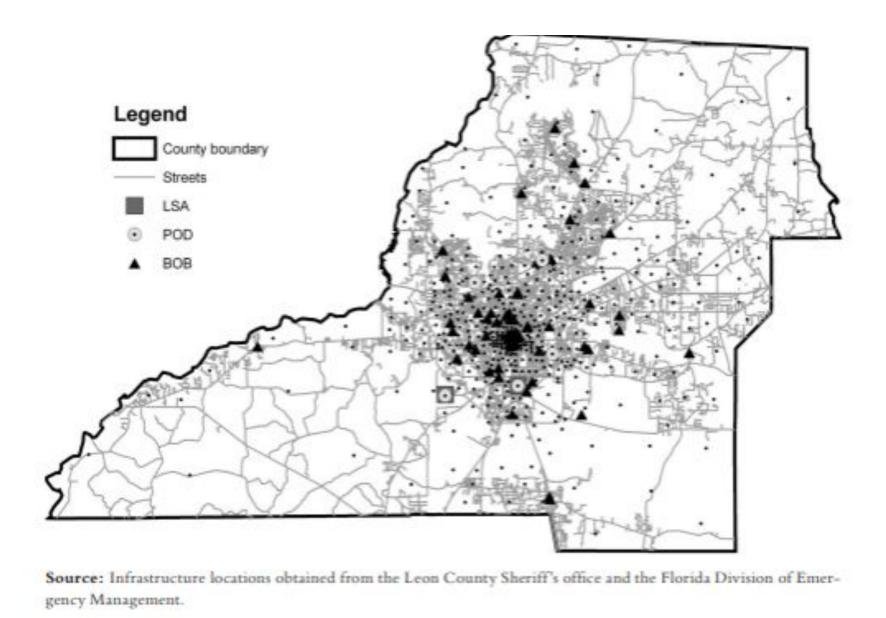


Figure 3: Distribution infrastructure map via Horner, M, Downs, J (2010)

Conclusions

These studies demonstrate that GIS technologies are highly versatile before, during, and after geologic crisis events.

- Before, primarily being used for planning, mitigation and prediction.
- **During**, shown by search and rescue operations, and refugee crises.
- After, shown by post-disaster relief distribution networks.

The versatility GIS should not just be limited to before a crisis. It should be considered from all periods of the disaster timeline, and in its situational versatility not being limited to geologic crises. More effort should be given to use GIS in more than just earth science-centric situations.

References Cited

- Curry, T, Croitoru, A, Crooks, A, Stefanidis, A (2018), Exodus 2.0: crowdsourcing geographical and social trails of mass migration, Springer Nature 21018 by Springer-Verlag GmbH Germany
- Horner, M, Downs, J (2010), Optimizing hurricane disaster relief goods distribution: model development and application with respect to planning strategies, Disasters by Blackwell Publishing
- Laefer, D, Koss, A, Pradhan, A (2006), The Need for Baseline Data Characteristics for
- GIS-Based Disaster Management Systems, Journal of Urban Planning and Development, ASCE
- Pfau, L, Blanford, J (2018) Use of Geospatial Data and Technology for Wilderness Search and Rescue by Nonprofit Organizations, The Professional Geographer
- Tran, P, Shaw, R, Chantry, G, Norton, J (2009) GIS and local knowledge in disaster management: a case study of flood risk mapping in Viet Nam, Disasters by Blackwell Publishing Limited