

REVIEW ARTICLE



1

https://doi.org/10.1038/s41467-020-16236-2

OPFN

Representing the function and sensitivity of coastal interfaces in Earth system models

```
Nicholas D. Ward 1,2 , J. Patrick Megonigal 3, Ben Bond-Lamberty 4, Vanessa L. Bailey 5, David Butman 2,6, Elizabeth A. Canuel 7, Heida Diefenderfer 1,2, Neil K. Ganju 8, Miguel A. Goñi 4, Emily B. Graham 5, Charles S. Hopkinson 10, Tarang Khangaonkar 1, J. Adam Langley 11, Nate G. McDowell 5, Allison N. Myers-Pigg 1, Rebecca B. Neumann 6, Christopher L. Osburn 12, René M. Price 13, Joel Rowland 14, Aditi Sengupta 5, Marc Simard 15, Peter E. Thornton 16, Maria Tzortziou 17, Rodrigo Vargas 18, Pamela B. Weisenhorn 19 & Lisamarie Windham-Myers 20
```

Between the land and ocean, diverse coastal ecosystems transform, store, and transport material. Across these interfaces, the dynamic exchange of energy and matter is driven by hydrological and hydrodynamic processes such as river and groundwater discharge, tides, waves, and storms. These dynamics regulate ecosystem functions and Earth's climate, yet global models lack representation of coastal processes and related feedbacks, impeding their predictions of coastal and global responses to change. Here, we assess existing coastal monitoring networks and regional models, existing challenges in these efforts, and recommend a path towards development of global models that more robustly reflect the coastal interface.

he coastal interface, where the land and ocean realms meet (e.g., estuaries, tidal wetlands, tidal rivers, continental shelves, and shorelines), is home to some of the most biologically and geochemically active and diverse systems on Earth¹. Although this interface only represents a small fraction of the Earth's surface, it supports a large suite of ecosystem services,

¹ Coastal Sciences Division, Pacific Northwest National Laboratory, Sequim, WA 98382, USA. ² College of the Environment, University of Washington, Seattle, WA 98105, USA. ³ Smithsonian Environmental Research Center, 647 Contees Wharf Road, Edgewater, MD 21037, USA. ⁴ Joint Global Change Research Institute, Pacific Northwest National Laboratory, College Park, MD 20740, USA. ⁵ Pacific Northwest National Laboratory, Richland, WA 99354, USA. ⁶ Civil & Environmental Engineering, University of Washington, Seattle, WA, USA. ⁷ Virginia Institute of Marine Science, William & Mary, P.O. Box 1346, Gloucester Point, VA 23062, USA. ⁸ Woods Hole Coastal and Marine Science Center, U.S. Geological Survey, Woods Hole, MA 02543, USA. ⁹ College of Earth, Ocean & Atmospheric Sciences, Oregon State University, Corvallis, OR 97331, USA. ¹⁰ Department of Marine Sciences, University of Georgia, Athens, GA 30602, USA. ¹¹ Department of Biology, Villanova University, Villanova, PA 19085, USA. ¹² Department of Marine, Earth, and Atmospheric Sciences, North Carolina State University, Raleigh, NC 27695, USA. ¹³ Department of Earth and Environment, Florida International University, Miami, FL 33199, USA. ¹⁴ Earth & Environmental Sciences Division, Los Alamos National Laboratory, Los Alamos, NM 87545, USA. ¹⁵ Jet Propulsion Laboratory, California Institute of Technology, Pasadena, CA 91109, USA. ¹⁶ Oak Ridge National Laboratory, Oak Ridge, TN 37830, USA. ¹⁷ Earth and Atmospheric Sciences, City University of New York, New York, NY 10003, USA. ¹⁸ Department of Plant and Soil Sciences, University of Delaware, Newark, DE, USA. ¹⁹ Argonne National Laboratory, Lemont, IL 60439, USA. ²⁰ USGS Water Mission Area, Menlo Park, CA 94025, USA. ²⁰ Lemonil: nicholas.ward@pnnl.gov

including sediment and carbon storage, contaminant removal, storm and flooding buffering, and fisheries production², with a global economic value of more than 25 trillion USD annually³. Roughly 40% of the world's population resides within 100 km of the coast⁴; much of the world's energy, national defense, and industrial infrastructure is located along coasts; and shipping of goods and resources, which depends on coastal ports, is responsible for ~90% of international trade⁵. By 2100, up to 630 million people will live on land below annual flood levels under high CO₂ emission scenarios, 2.5 times more than in the present day due to sea-level rise (which expands floodplains), immigration, and urban growth⁶. These close connections between the coastal interface and human societies represent a grand challenge for sustainably managing the resources that coastal ecosystems provide as urban development and human populations along the coasts continue to rise.

In addition to its importance for human livelihood, the coastal interface is an active component in the global cycling of carbon and nutrients. However, its global role remains poorly quantified in part due to the diversity of geomorphic settings, ecosystem types, their interconnectivity, and their dynamic behavior across a range of spatiotemporal scales^{7–10}. Processes occurring in the water column and within sediments of tidal rivers, tidal wetlands, estuaries, and continental shelves significantly alter the quantity and quality of material that is both land- and marine-derived, and support the transfer of internally-produced materials across the coastal interface¹¹. Further, a wide variety of coastal ecosystem types are demonstrated biogeochemical hotspots, in which process rates are not equivalent to the sum of terrestrial and aquatic contributions^{12,13}. These highly dynamic biogeochemical processes are driven by two-way interactions between aquatic and terrestrial environments along the coast that remain poorly constrained empirically, resulting in limited representation in predictive models.

Global Earth system models (ESMs) used to predict how ecosystems interact to affect Earth's climate currently route riverine exports from land directly to the ocean with no processing within the coastal interface (Fig. 1). Inputs from land into the ocean are represented as fluxes that do not interact in the boundary/interface space. The lack of any form of processing that might alter either the quality or quantity of material transport between adjacent systems¹⁴ may severely limit our ability to correctly depict the amount and form of water, energy, and matter entering the oceanic and atmospheric systems, as well as the effects of a wide range of disturbances and stressors with compounding effects such as sea-level rise, storm surge, and eutrophication on coastal ecosystems and infrastructure^{15,16}. Local-to-regional scale models do exist for sub-elements of the coastal interface such as marsh and estuarine hydrodynamics, sediment budgets^{17,18} and, more recently, photochemical and microbial processing of organic carbon 19. Thus, there is potential for coupling specific components of these process-rich fine-scale models with global scale ESMs to more accurately depict the coastal interface.

We review what is known about the ecological and biogeochemical functions of coastal ecosystems in the context of the attributes and processes that should be represented in ESMs. We then provide recommended approaches for advancing the representation of the coastal interface in ESMs in order to improve climate predictions and impacts on the world's economically valuable and densely populated coastal zone. We advocate for an improved mechanistic understanding of coastal interfaces from ecological and functional perspectives, the impact of coastal interfaces on global biogeochemical cycling and climate, and the effect of disturbances on coastal interfaces across a range of spatiotemporal scales.

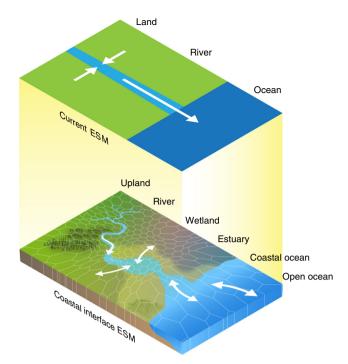


Fig. 1 Earth system model representation of the coastal interface. Current Earth system models (ESMs) represent the land and ocean as disconnected systems, with freshwater discharge being the only meaningful connection. Next-generation models should represent land-sea connections by incorporating coastal features such as the tidal rivers, wetlands, estuaries, the continental shelf, and tidal exchange across the coastal terrestrial-aquatic interface. This likely necessitates coupling different models to produce details at the sub-grid scale.

Overview of coastal interfaces

Ecosystem-scale interactions. This section describes the fundamental ecosystem-scale attributes and interactions that define the coastal interface and should be represented in coupled land-ocean models. Coastal interfaces are transition zones between land and ocean where the magnitude, timing, and spatial pattern of freshwater-seawater mixing determine the nature of biogeochemical gradients (Fig. 2). The primary defining feature of a coastal interface is a sea-to-land gradient in tidal influence on surface water elevation²⁰. Hydraulic head gradients may drive the majority of groundwater fluxes and exchange²¹, but groundwater also responds to tidal variation, with tidal fluctuations driving a two-way exchange of water and geochemical constituents such as CO₂ and salt between the land, groundwater, and surface waters²². As such, we broadly define the coastal interface as any region where land, freshwater, and tides interact, or in other words all land surfaces (e.g., wetlands, marshes, floodplains) and water bodies (e.g., tidal rivers, estuaries, lagoons, deltas, and continental shelves) lying between purely inland and marine settings. These settings are complex and diverse by definition (Fig. 2) and encompass watersheds that lie below the head of tides.

Interactions between fresh groundwater discharge, river discharge, estuarine circulation, and tidal elevation determine the position and length of another defining feature of the majority of coastal interfaces — salinity gradients²³. In the case of the tidally-influenced reaches of rivers with high discharge such as the Amazon River, the landward salinity intrusion is limited and water can remain fresh some distance offshore onto the continental shelf¹⁰. In contrast, smaller rivers experience significant salinity intrusion into river channels, groundwater, and soils²⁴. The extent of the salinity gradient directly influences terrestrial vegetation

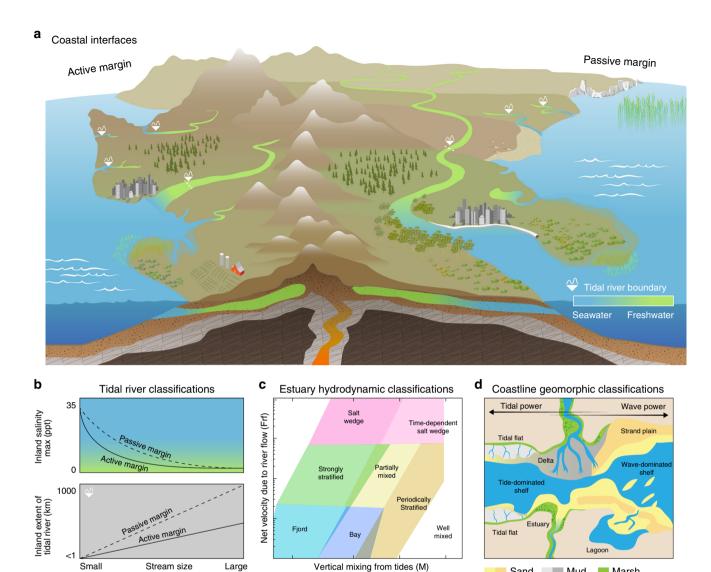


Fig. 2 Generalizable features of coastal ecosystems. a, b The inland extent of tidal influence on river flow increases with stream order, while the inland intrusion of salinity decreases. Rivers (and groundwater tables) on an active continental margin (e.g., US West Coast) are generally steeper in elevation, reducing how far inland tides permeate. Gradients in vegetation are influenced by these characteristics. c Estuarine environments can be broadly classified by their hydrodynamic properties such as net current velocity due to river flow (Fr_f) and how effectively tides mix a stratified estuary (M); fjords have low freshwater and tidal velocity scales due to their great depth whereas salt wedges have high contributions from rivers and a wide range of tidal contributions (adapted from Geyer and MacCready²³). d Classifications of shallow water depositional environments along the coast can be categorized based on the ratio of wave power to tidal power and whether they are regressive (i.e., net land gain; top half of the diagram) or transgressive (i.e., net land loss; bottom half of the diagram) environments. The top half of the diagram shows regressive environments such as deltas and strand plains. The bottom of the diagram shows transgressive environments such as estuaries and barrier lagoons. Open coast tidal flats and shelf environments can be linked to either type of coast with shelf width decreasing during regression (adapted from Steel and Milliken¹⁰⁷).

distribution along the land-to-sea hydrologic gradient, as well as soil and sediment biogeochemistry and geomorphology in a bidirectional manner. For example, tidal exchange can both deposit marine-derived material onto terrestrial landscapes²⁵ and export terrigenous material to the sea^{26,27}. Tidal influences on coastal ecosystems go beyond effects on salinity distributions to include effects on water velocity, flow direction, and flood frequency with consequences for carbon and nutrient exchanges in tidally affected freshwater wetlands^{27,28}.

The critical functions of shoreline stabilization and nutrient, carbon, and water cycling rely on vegetation within the coastal interface¹⁵. The distribution and productivity of coastal interface vegetation (e.g., algae, succulents, grasses, sedges, rushes, forbs, woody shrubs, and trees) is driven by gradients in flooding, salt and sulfide exposure, nutrient availability, topography, herbivore activity, and soil characteristics such as O₂ availability and redox potential²⁹. Plant species diversity generally decreases with increasing salinity and flooding intensity, shifting from ecosystems that have many similarities with upland settings where tidal influence is minimal, to low-diversity communities dominated by halotolerant species such as cordgrass, mangroves, or succulents, and finally ending with perennially submerged aquatic plants such as seagrass³⁰.

Sand

Mud

Submerged vascular plants and emergent marshes are at the front line of the coastal interface because changes in their extent can have broad impacts across the whole coastal domain, and perhaps beyond³¹. Functional redundancy in the form of different species that contribute similarly to an ecosystem function is

typically thought to be relatively low in such diversity-poor systems where few species can tolerate the harsh and fluctuating conditions, similar to terrestrial diversity-poor grasslands³². However, not all functional diversity occurs across species; the monospecific stands that dominate vast coastal wetlands often exhibit great genotypic diversity, which may yield high functional diversity despite low species richness³³. As wetlands adapt to climate trends, the potential changes in relative representation of plant functional types — how models simplify plant diversity into manageable categories — must be incorporated into predictions of future coastal ecosystem function and adaptation. Understanding and characterizing such responses are critical to accurate representation of plant functionality in coastal interface models.

Biogeochemical interactions and cycles. This section describes the fundamental biogeochemical functions of coastal ecosystems that are likely the most critical to represent in regional and global scale models. Interactions among hydrology, vegetation, geomorphology, soils, and sediments influence the quantity and composition of carbon, nutrients, and redox-active compounds (e.g., O₂, SO₄²⁻) within and exchanged by coastal interface ecosystems. Furthermore, many of these processes may be interactive across spatial scales³⁴. For this reason, one of the largest challenges in constraining the role of coastal interfaces in global biogeochemical cycles is scaling our quantitative understanding of biotic and abiotic controls on molecular transformations and fluxes gained at the pore (e.g., nm3 to µm3), core (cm3), or plot (m² or m³) scale to estuarine sub-basins (km²), entire estuaries (10–1000 km²), and ultimately to the scale and process resolution of ESMs (100-10,000 km²).

The role of coastal ecosystems in the carbon cycle is important both for constraining global carbon budgets and also representing these significant fluxes in ESMs. Inland waterways concentrate material inputs from an entire watershed, which then pass through the coastal interface. In the case of organic carbon (OC), the small amount of OC that is mobilized from upland soils to rivers on an area basis ($\sim 1-5$ g OC m⁻² yr⁻¹ globally) translates to 2 orders of magnitude greater loading (~300 g OC m⁻² yr⁻¹) into coastal interface ecosystems, which are a relatively small focal area (i.e., bottleneck) for inputs coming from the entire watershed⁷. It is currently estimated (via mass balance) that \sim 5.7 Pg of inorganic and organic C yr $^{-1}$ is mobilized from upland terrestrial systems through inland waters and wetlands, of which 74% is returned to the atmosphere as CO₂ prior to delivery to the coastal ocean; this total flux is of similar magnitude as anthropogenic CO₂ emissions from fossil fuel burning (7.9 ± $0.5 \,\mathrm{Pg}\,\mathrm{C}\,\mathrm{yr}^{-1}$), uptake by the ocean $(2.4 \pm 0.6 \,\mathrm{Pg}\,\mathrm{C}\,\mathrm{yr}^{-1})$ and terrestrial biosphere $(2.7 \pm 1.2 \text{ Pg C yr}^{-1})^{10}$. CO₂ emissions from tidal rivers have not yet been adequately included in global carbon budgets, but may make a substantial contribution considering the increasing surface area associated with the lower reaches of rivers³⁵.

Despite their relatively small global surface area (0.07–0.22%), vegetated coastal systems (seagrass, mangroves, and intertidal marshes) sequester $65-215 \,\mathrm{Tg}\,\mathrm{C}\,\mathrm{yr}^{-1}$, globally, which is equivalent to ~10% of the net residual land sink and 50% of carbon burial in marine sediments³⁶. These ecosystems are being lost at a rate of $1-7\%\,\mathrm{yr}^{-1}$ due to human activities such as dredging, filling, eutrophication, and timber harvest³⁷. Such habitat losses may also stimulate OC export and decomposition to CO_2 in coastal interface ecosystems³⁸. Continental shelves play a similarly active role in global carbon cycling due largely to an abundance of nutrients from upwelling. Although continental shelves represent 7–10% of global ocean area, they contribute to 10-30% of global marine primary productivity; 30-50% and 80%

of global inorganic and organic carbon burial in marine sediments, respectively; and up to 50% of the deep ocean OC pool⁷.

The extent of OC transformation or loss as it passes through the coastal interface depends on its transport time, path, and exposure to the variety of surfaces (e.g., suspended particles, soil pores, and sediments) within the interface¹⁰. While allochthonous inputs can influence coastal ecosystem function, local sources of production also export or filter allochthonous transport. For example, processes such as low-tide rainfall can result in elevated mobilization of particulate OC (POC) from intertidal landscapes that can represent a significant fraction of annual POC export in many of these environments³⁹. In addition, direct leaching from marsh plants and litter, exudation from roots, and biological production by algae are major local sources of chemically and optically distinctive dissolved organic matter to estuaries and coastal oceans^{9,27}.

Gradients in microbial community composition from rivers to continental shelves are generally controlled by salinity and redox (spatially) and river discharge (temporally) with distinct assemblages present in tropical, temperate, and high-latitude settings^{40,41}. The hydrologic and geochemical gradients that characterize soils of coastal landscapes, particularly salinity and dynamic redox conditions, exert a strong influence over soil microbial community composition and metabolic functioning²⁵. It remains a challenge to differentiate the effects of inundation and water chemistry on microbially driven biogeochemical functions in soils. At the pore-scale microbial activity, hydrologic connectivity, and drought legacy interact to regulate ecosystem functions⁴². At the core and plot scale, salinity dominates the controls on soil organic carbon (SOC), and salinity is negatively correlated with SOC content⁴³. Along natural gradients, increasing salinity is correlated with an increase in denitrification⁴⁴ and a decrease in methane emissions⁴⁵, while increases in salinity tend to decrease both methanotrophy and methanogenesis in previously freshwater environments 46. Variability in the duration of salinity exposure can influence the production of greenhouse gases. For example, long-term soil exposure to seawater decreases microbial CO₂ production⁴⁷ while short pulses of seawater exposure increase CO₂ emissions⁴⁸. However, rapid changes in salinity gradients could result in unexpected patterns of greenhouse gas emissions at sub-daily scales⁴⁶. Other coupled microbial cycles may be less sensitive to salinity. For example, a diverse community of sulfate-reducing bacteria associated with tidal freshwater systems has been shown to be relatively resistant to seawater intrusion⁴⁹. However, the full range of time frames (from seconds to years) over which these sensitivities could emerge have not been examined.

Challenges for constraining coastal dynamics

Hot spots and hot moments. Because of their position at the interface of land and water, and thus constant exposure to terrestrial and aquatic fluxes, coastal ecosystems represent hot spots for processing and transformation of energy and matter (Fig. 3). Hot spots are defined as areas that show disproportionately high metabolic rates or carbon stocks relative to the surrounding areas¹³, and to their spatial representation. We suggest that hot spots can range from fine scales (e.g., cm³, m²) to the scale of entire estuaries (10–1000 km²) and influence local to global scale material budgets depending on the process.

It is both feasible and desirable to represent hot spot dynamics in ESMs that play a significant role on global scale biogeochemical cycles and are empirically understood. For example, mangroves cover 0.1% of the Earth's surface⁵⁰ but are among the most productive carbon-sequestering ecosystems on Earth

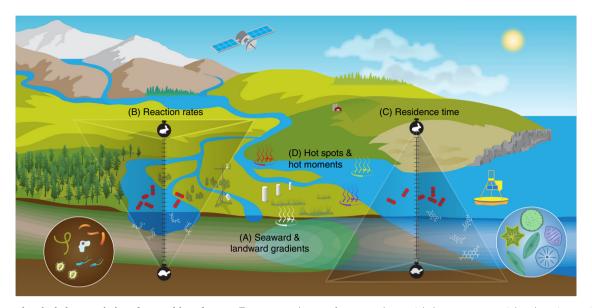


Fig. 3 Biogeochemical characteristics of coastal interfaces. a Two-way exchange of water and materials between terrestrial and marine environments drive gradients in geochemical constituents (e.g., ions, carbon, nutrients), plant distribution, and ecosystem functions (e.g., carbon storage, greenhouse gas emissions, sediment accumulation). **b** Biogeochemical reaction rates generally occur at more rapid timescales (e.g., hours to days) in aquatic systems such as rivers compared to soils and sediments (years to millennia). **c** Likewise, the residence time of biogeochemical components is short in aquatic environments such as estuaries and the surface ocean compared to the deep ocean and its sediments. **d** Coastal interface biogeochemistry is complicated by an abundance of hot spots and moments for diverse reactions across scales that can significantly alter expected reaction rates and residence times.

 $(1023 \,\mathrm{Mg}\,\mathrm{C}\,\mathrm{ha}^{-1})$ and thus are hot spots for carbon storage and uptake from regional⁵¹ to global scales⁵². More broadly, estuaries could be considered hot spots for productivity, carbon storage⁵³, and/or decomposition⁵⁴ depending on hydrologic factors such as water residence time, estuarine exchange flow patterns, and position of the estuarine turbidity maximum zone¹¹. For example, ~18 Tg C yr⁻¹ is buried in fjord sediments, globally, which is equivalent to 11% of marine carbon burial rates; much of this OC is terrestrially-derived owing to the steep topography and a short residence time between terrestrial soils and estuarine sediments in these environments⁵³. This is a feature of landscapes on active margins, whereas lower relief landscapes on passive margins have longer residence times and a greater extent of OC transformation prior to burial⁵⁵ (Fig. 2). These examples of depocenters (areas of maximum deposition) for rapid carbon burial are not only relevant to modern-day carbon cycling, but also act as significant carbon sinks over geologic timescales. For example, sustained burial of woody debris in Bengal Fan sediments has occurred over the last 19 million years; this debris is largely of lowland origin⁵⁶, suggesting that alterations to the land use and hydrology of coastal interface ecosystems could influence geologically-relevant processes over modern timescales.

Coastal ecosystems are sensitive to rapid and disproportionate hydrological and biogeochemical fluctuations with terrestrial, atmospheric, and oceanic origins including extreme precipitation events⁵⁷, snow/ice melt¹⁰, accumulation and enhanced dry deposition of atmospheric pollutants⁵⁸, extreme high tides, and storm surges 46,59. Thus, hot moments — short time periods with disproportionately high metabolic rates—may play a prominent, but typically ignored role in coastal ecosystem biogeochemical cycling. These hot moments may be controlled by processes occurring around the roots of plants (i.e., the rhizosphere) driven by interactions between plants and microorganisms, plant-driven water flow and solute transport, plant uptake of nutrients, soil chemical reactions such as rapid changes in redox potential⁶⁰ or sorption and cation exchange⁶¹, or mixing of terrestrial and aquatic-derived substrates³⁸. Hot moments play a larger role in certain biogeochemical cycles than others. For example, although

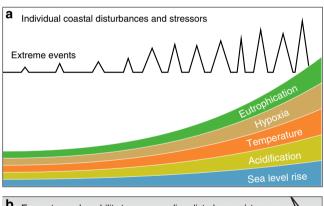
soil methane emissions generally decrease, and even become negative (i.e., uptake from the atmosphere) along coastal salinity gradients, rapid events such as ebullition induced by storm surge can result in momentarily high CH₄ fluxes⁵⁹. Similarly, periods of intense rainfall during low-tide conditions can result in elevated rates of erosion and transport of sediment and organic matter from intertidal platforms (e.g., vegetated marshes and unvegetated mudflats) to adjacent creeks and surrounding coastal ocean⁶²

A key challenge of measuring and modeling coastal interfaces is determining the spatiotemporal scale(s) needed to represent processes and systems such that the outcomes of interest are not biased by misrepresentation of available measurements in time and space, relative to the hot spots and hot moments that characterize the system. For example, inter-comparisons of methane models show large inconsistencies that are primarily due to uncertainties in temperature sensitivity, substrate limitation of CH₄ production, and wetland area dynamics⁶³. While the last issue can be addressed by using consistent surface water inundation remote sensing products⁶⁴, the first two issues represent knowledge and modeling gaps that exist, in part, because of the highly dynamic nature of methane production and emission. High temporal resolution measurements of different processes are thus needed to couple ecosystem responses (e.g., greenhouse emissions) with the underlying controls to properly represent hot moments in regional models and ESMs. While new technologies are emerging that allow highly resolved organic carbon or gas flux measurements^{46,59}, there is a lack of consensus on how to appropriately scale lateral land-water carbon fluxes, or carbon emissions from either the bottom-up or top-down origin^{8,65}.

The concept of hot spots and hot moments has been criticized for lacking a quantitative definition. For example, it has been suggested that unusually high spatiotemporal variability with ecosystem-scale importance should be defined as ecosystem control points with four distinct categories: permanent control points that experience sustained high rates of biogeochemical activity relative to surrounding areas such as riparian and

hyporheic zones, activated control points that only support high rates when a limiting resource such as nutrients or oxygen is delivered, export control points that accumulate reactants until some threshold is reached that allows export such as OC accumulation in soils that is mobilized only during storms, and transport control points that have a high capacity for transporting solutes/reactants such as macropore flow paths in soils or stormwater drainage pipes⁶⁶. Capturing the spatial and temporal variability of ecological processes across coastal interfaces in this context remains unclear; and consequently represents a challenge to be included in ESMs.

Disturbances and stress at the coastal interface. Coastal ecosystems are broadly sensitive to disturbances and stress from surrounding watersheds and the ocean that result in anomalous (i.e., non-steady state) responses. Disturbance typically refers to events that temporarily alter ecosystem attributes (e.g., plant productivity, GHG fluxes, etc.) but occur infrequently enough to allow for recovery time during which attributes re-establish a normal dynamic equilibrium; in contrast, higher frequency or continuous stress events permanently shift the trajectory of an ecosystem attribute⁶⁷. Long-term stress to an ecosystem is also referred to as a press as opposed to a pulse disturbance event, and these can interact producing compounding effects⁶⁸. The dominant chronic stressors on coastal ecosystems are sea-level rise^{15,16}, temperature increases⁶⁹, ocean acidification⁷⁰ (Fig. 4), land use conversion (e.g., urbanization), and long-term alterations to water flow (e.g., river impoundment and water extraction) and coastal-estuarine circulation⁷¹ (Fig. 4). The dominant



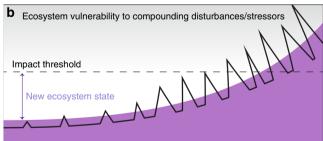


Fig. 4 Coastal ecosystem disturbances, stressors, and vulnerability.

a Increasing air and water temperatures, water acidification, rates of sea level rise, eutrophication, hypoxia, and frequency/magnitude of extreme storm surge events are among the primary threats to the ecology and hydro-biogeochemistry of coastal interfaces. **b** Although the resilience of coastal ecosystems is relatively unknown, it is likely that compounding disturbances and chronic stress will eventually exceed their impact threshold, resulting in widespread collapse of ecological function. Additional drivers of change not shown include land use change, river impoundment, natural resource extraction, invasive species, droughts, floods, and fires (concept inspired by McDowell et al. ⁸⁹).

episodic disturbances are flooding (either from storm surges or upland sources); drought; and temporary vegetation removal via sedimentation, erosion, wildfire, harvest, and other human manipulations.

Changes in the global distribution of ecosystems along the coastal interface must be considered in light of centuries of direct human alterations. Climate change will likely increase the frequency of extreme weather events (droughts to tropical cyclones), dramatically altering the delivery of water, nutrients, and carbon to coastal zones. Chemical constituents associated with extreme weather result in extended periods of degraded water quality as well as switching modes of coastal ecosystems between autotrophy to heterotrophy⁷². The timing and longevity of these perturbations add to the uncertainty of the role of these systems as greenhouse gas sources or sinks and as exporters of carbon to the oceans⁷. Further, the ecological structure of coastal ecosystems is already experiencing the effects of sea-level rise with coastal forest boundaries retreating inland¹⁵ and salinization of tidal freshwater systems shifting their function and related rates of carbon burial and greenhouse gas (i.e., CO₂ and CH₄) emissions⁴⁸. Tidal marshes have been reclaimed for agricultural purposes throughout Western Europe and North America, and large-scale reclamation and land conversion continues in regions including coastal China, impacting hydrologic connectivity and ecosystem-scale fluxes with the construction of various engineered seawalls⁷³. Eutrophication of estuarine waters occurs as a result of both natural episodic nutrient inputs and long-term changes in land use practices (e.g., agriculture, septic systems, nitrogen-fixing vegetation, etc.), and in some cases results in hypoxic conditions that can harm fish and wildlife; hypoxia occurs due to both natural and anthropogenic causes⁷⁴. Deforestation can alter the function and resilience of coastal ecosystems, ultimately causing an irreversible loss of coastal wetlands. Mangrove forests in tropical regions are losing between 0.16 and 0.39% of land area annually to development, aquaculture, and agriculture⁷⁵. Such coastal land alteration has already released large quantities of soil organic carbon to the atmosphere as CO₂, and an estimated 0.15-1.02 Pg C yr⁻¹ continues to be emitted globally⁷⁶.

Shifts in the interaction between freshwater hydrology and tidal influences due to sea-level rise, delta subsidence, or anthropogenic changes (e.g., impoundments) will impact coastal interface geomorphology, such as delta evolution, riverine and coastal sedimentation, and wetland ecological/physical structure²⁰. Changes in sediment supply may be considered a stress that alters the evolution of wetland structure and function, although episodic events such as landslides and volcanoes are disturbances under the return-interval-based terminology adopted here⁶⁷. Though meta-analyses have shown that salt marshes can keep pace vertically with sea-level rise⁷⁷, the lateral position of marshes is not as stable as they narrow or expand depending on the net sediment budget⁷⁸ and external stressors and disturbances such as waves, storm surge, and sea-level rise. The contraction of marsh area likely produces an increased export of organic and inorganic material across the coastal interface^{26,79} although some portion of the material is redeposited on the marsh plain during the landward transgression process80.

Although wave-induced erosion may be considered an episodic disturbance, moderate storms and diurnal winds are mainly responsible for the majority of salt marsh edge erosion⁸¹. Internal deterioration of salt marshes, through salinity intrusion, herbivory, eutrophication, or other chronic factors has also been linked with sediment export⁸². Both lateral erosion and internal deterioration can be considered as net neutral processes from a budgetary perspective if landward migration corridors are

available^{26,83}. However, given the rapid nature of salt marsh loss and extensive coastal development, it is likely that salt marsh loss is a net contributor of material across the coastal interface.

Another visibly prominent shift in coastal ecology is the poleward migration of mangroves due to declining freeze frequencies and landward migration due to seawater intrusion⁸⁴. Conversion from herbaceous-dominated to woody plantdominated wetlands greatly increases aboveground carbon uptake on the landscape scale^{52,85} and can accelerate soil elevation gain⁸⁶ and long-term wood retention in channels and floodplain microtopography⁸⁵, influencing long-term persistence of these ecosystems. Conversely, seawater intrusion into freshwater wetlands at the upstream edge of the coastal interface can cause vegetation death and accelerated soil carbon loss resulting in the collapse of the ground surface and a conversion of the plantdominated wetland to open brackish water⁸⁷. Such landscapelevel shifts are dependent on a complex interplay between land use (e.g., extent of coastal development), geomorphic conditions, and relative sea level rise. For example, direct salt marsh conversion to open water or tidal flats may have a greater importance than mangrove expansion into salt marsh habitats in low relief areas with high relative sea level rise, while tidal freshwater marshes may either increase or decrease in areal extent under mean or max sea-level rise scenarios⁸⁸.

Among the largest uncertainties in projecting the future distribution, structure and function of coastal interfaces is quantifying tipping points for the collapse of ecosystem structure and function⁸⁹ across the coastal domain that incorporates the combined effects of a myriad of disturbances and stressors with compounding impacts (Fig. 4). Extreme events can push ecosystems already under stress beyond their tipping point, altering long-term ecosystem structure and also act as a hot moment for biogeochemical activity in the shorter term⁷². A fundamental goal of ESMs is the ability to accurately predict the influence of ecosystem distributions, structure, and function on global climate. Achieving this goal necessitates representation of feedbacks between the complex processes, stressors, and disturbances described above.

Modeling the coastal interface. Current generation ESMs such as the Energy Exascale Earth System Model⁹⁰ are coupled climate models that aim to simulate the Earth's climate system, which depends on terrestrial and ocean biogeochemistry, and the interactions between atmosphere, ocean, and land (as well as ice, in high latitude regions). Coastal interfaces fall in between these traditional ESM domains, and are not typically represented in such models¹. The dynamic nature and non-linear, unpredictable, and heterogeneous biogeochemistry of coastal ecosystems present huge challenges for model representation. Further, the omission of coastal interfaces emphasizes a critical question: what coastal processes need to be considered, at what spatial and temporal scales should they be modeled, and what empirical data are needed to parameterize and assess model performance? The primary currencies exchanged across land-ocean-atmosphere-cryosphere boundaries include water, energy, carbon, nutrients (e.g., nitrogen, phosphorous, iron, etc.), and oxygen⁹¹.

From the watershed side, we argue that the model domain in most need of improvement is the low elevation shoreline zone, as modeled hydrological runoff and associated nutrient and carbon loads must pass reactively through marsh and deltaic regions before fluxes can be accurately transmitted to the receiving waterbody; reactive transport through the marsh system is closely linked to variations in water level⁹². A study utilizing such reactive transport models in the southeastern US concluded that small increases in water level due to sea-level rise may increase

nutrient export in marshes that have elevations near mean high water, but the opposite effect will occur in marshes with lower elevations⁹². Incorporating these processes in the land components of ESMs will allow improved but one-way computation of reactive transport through the marshes to the receiving water models. This would be a significant improvement over their current functionality, in which estuarine and coastal processes including fluxes of nutrients and particulate and dissolved OC^{2,27}, and gradient-driven baroclinic exchange between the estuaries and the ocean⁹³ are incorrectly represented, without sufficient resolution to resolve these processes or the net sinks of carbon and nutrients in estuaries.

When the challenge is evaluated from the ESM ocean components, improving coastal interface representation takes on a larger geographical and biogeochemical meaning. Continental coastlines in ESMs are typically represented by large grid cells; a single cell may encompass an entire estuary. As a result, sediment, carbon, and water delivered to the cells are fully mixed and diluted by the cell size and cannot accommodate complex biogeochemical interactions that occur in tidal rivers, estuaries, and the continental shelf. The central problem, in this as in a number of other ESM modeling domains, is how to model gridaveraged fluxes that may critically depend on subgrid-scale heterogeneities⁹⁴. Some global climate models have approached this issue by using estuarine box model approaches, while regionally-refined or Voronoi meshes (shrinking the size and increasing the number of grid cells in the terrestrial-aquatic interface and other critical regions) are other options⁹⁵. These efforts successfully reconstructed observational data, and should be further used for hind- and fore-casting under specific scenarios defined as pressing needs by the scientific community.

Present state-of-the-art regional scale estuarine models (e.g., FVCOM-ICM, SCHISM, and ROMS) simulate estuarine hydrodynamics and biogeochemical processes in a robust manner⁹⁶. This is particularly true for the hydrodynamic components of these 3D baroclinic tools that use turbulence closure schemes for parameterizing eddy viscosity and mixing processes. As a result, the models accurately reproduce tidal circulation, stratification, and exchange flows in the estuaries extending from the upstream river inflow boundary to the ocean boundary typically set at the continental shelf⁵⁴. When applied in high resolution over the nearshore intertidal regions, the models employ wetting and drying techniques to represent flooding⁹⁷ and are able to represent tidal processes over tidal distributaries, tidal flats and marsh regions. In addition, researchers have developed modules for submerged aquatic vegetation and tidal marshes, and sediment diagenesis, allowing explicit implementation of known marshes within the estuaries⁹⁸. For example, one study utilizing FVCOM concluded that restored floodplain wetlands contribute large amounts of organic matter to estuaries, aiding in the restoration of historic trophic structure across the coastal interface⁹⁶. An application of the ROMS model to several Northeastern US estuaries demonstrated that the length scale ratio between tidal excursion and salinity intrusion is one characteristic that can be used to broadly distinguish estuarine hydrodynamic regimes⁹³. However, the implementation of the biogeochemistry of tidal marshes and submerged aquatic vegetation in fine-scale 3D coastal and estuarine models is an area of emerging technology and requires dedicated research efforts. One aspect missing from these estuarine models is groundwater-surface water interactions and intrusion of seawater into aquifers; this predictive capability has been developed as a distinct class of groundwater models such as SEAWAT⁹⁹ and SUTRA¹⁰⁰ though field measurements are still needed to further understanding. Applications of SEAWAT, which does not simulate unsaturated flow (i.e., the water table only rises due to flow through the saturated zone), have shown that the model performs well when the ocean–aquifer interface is steep but performs poorly when the slope decreases⁹⁹.

Representing disturbance and hot spots/moments in the above model framework adds additional complexity. While current ESMs are designed to capture and model forcings such as regional weather and sea-level rise⁹⁰, resulting disturbances e.g., coastal flooding, are not represented, although finer-scale models are capable of accurately predicting storm surge and flooding over complex landscapes 101. Future ESM refinements of disturbancerepresentation should thus focus on shifting/compound drivers of coastal ecosystem function (e.g., surface vegetation response to flooding) and hydrology (e.g., groundwater inundation versus riverine or tidal flooding), interactivity of biogeochemical cycling and elemental stores with all ESM components (e.g., redistribution of SOC due to coastal erosion), and inclusion of other types of disturbances (e.g., low-tide rainfall, permafrost thaw). Such disturbance regimes have been identified as important components of local to regional scale response of coastal systems to change^{15,81}.

Recommendations

Bridging the gap between model scales. We recommend three potential approaches for improving coastal interface representation in ESMs with varying levels of process-level detail. The first approach is a simplified representation that involves finding generalizable features of coastal ecosystems that can be binned as different coastal interface functional types (Fig. 5a). These functional types could include distinct tidal river classifications based on topographic regimes (i.e., passive and active margins) and stream order (Fig. 2b), estuarine regimes (e.g., salt wedge, fjord, well-mixed; Fig. 2c), intertidal ecosystems (e.g., tidal flats, deltas, saltmarshes; Fig. 2d), and shoreline ecosystems (e.g., rocky, sandy, coastal forest). On the ocean side of the interface, this could involve analytical solutions based on bulk properties such as mean estuarine water column depth, flow/depth-averaged salinity gradients, and mixing characteristics (eddy viscosity) to parameterize exchange flows, flushing, and loading. This approach provides a practical simplification that would allow an improvement over the present coastal interface representation in ESMs. Instead of only classifying a pixel as some fraction land and some fraction ocean, a portion of the pixel would also be classified as a certain type of tidal river, estuary, intertidal, and shoreline ecosystem, which is a significant improvement over the current state of the art. However, this would not allow dynamic two-way coupling of land, atmosphere, and ocean models. It is also difficult to incorporate how the hot spot and hot moment dynamics described previously would be treated in such a framework, except perhaps as long-term averages.

On the land side, column-based models that represent changes in vegetation and marsh biogeochemistry would build off existing ESM components. The models could be used to assess carbon stores and losses, and simulate complex biogeochemical cycles in response to simplified hydrological forcings related to sea-level rise and salinity changes. These model structures may have limitations in capturing lateral fluxes between columns, groundwater–surface water interactions, and geomorphic change. As a result, again, realistic representation of hot spots/moments would be limited or nonexistent.

The second approach is a detailed, brute force 3D representation of coastal systems around the world (Fig. 5b). All major coastal seas, estuaries, and deltas worldwide would be explicitly simulated through nesting or similar two-way coupling procedures. The estuarine models with tidal marshes would provide a complete representation of coastal interface processes that allows feedback between each component and provide the most robust

representation of hot spots/moments and disturbance effects. This approach requires the development of estuarine circulation and biogeochemistry models of all major estuaries worldwide. In many developed areas, such models have already been developed 102,103 and can serve as the starting point. In remote regions, model development may be performed using climatological information, but in these cases in situ data for model calibration/validation may be limited or unavailable.

Major challenges to such a process-rich modeling approach include the coupling of model domains (atmosphere, land, ocean, surface, and subsurface) at appropriate scales, the computational resources to simulate these systems at resolutions needed to capture the process dynamics and feedbacks that distinguish individual regions from others, and the large (and perhaps impractical) efforts required for model development and, crucially, maintenance and accessibility to a range of users. On the plus side, however, the resolution demand includes both temporal and spatial scales needed to accurately represent both hot spots and hot moments. Fundamental research is still needed to understand these scales and whether the integrated, both in time and space, impact of hot spots and hot moments justifies the computational costs of explicitly representing them.

The third approach is a combination of simplified and detailed representation of the world's coastline, whereby existing high-resolution estuarine, land and ecogeomorphic, and integrated hydrological models are used to leverage community efforts as virtual field sites for developing reduced-order modeling approaches for existing ESM components. For example, physical Earth system modeling parameterization in the land, river and ocean components of the ESM could be employed at spatially-variable resolutions near the coasts to allow process-rich fidelity to span the scale between the largest ESM scales (100 km) and smallest estuarine and marsh scales (1 m).

We suggest that the brute force approach on its own is unrealistic and undesirable; it is also inconsistent with the central goals of ESMs, which center on abstracting and thus understanding the complete Earth system climate. Thus, melding both approaches is needed to leverage existing ESM capabilities present in land, river, and ocean modeling to enable them to predict under-resolved physics with enhanced fidelity, leveraging the information already available in existing site implementations of estuarine models. Under this framework, the land and atmosphere components of the ESM should provide worldwide watershed loading (flow and nutrients) and weather forcing (long and shortwave solar radiation and wind forcing). While processes such as worldwide watershed loading, weather forcing, and coastal flooding are actively being developed into ESM frameworks¹⁰⁴, their full incorporation into coupled ESMs is necessary before coastal interface representation is possible to address. Improving existing coarse resolution shoreline pixels with explicit 3D model representations using coupled high-resolution components requires, at a minimum, a synthesis of existing observational data at coastal interfaces that could leverage such incorporation. Such efforts could also be combined with spatially-distributed and/or grouping-based sensitivity analyses to further identify a reduced number of the most robust parameters to incorporate into ESMs¹⁰⁵. Box 1 outlines the recommended criteria for process/ element representation within the framework of system classifications to embark on such approaches for coastal interfaces. While representing the coast will consume additional computing resources, we suggest that this will have a low overall burden considering the small global extent of the coastline and the relatively low computational cost of existing land models (relative to the ocean and atmosphere). We posit that the outsized role of coastal systems on global biogeochemical cycles merit any additional computing resource needs. For example, the ocean

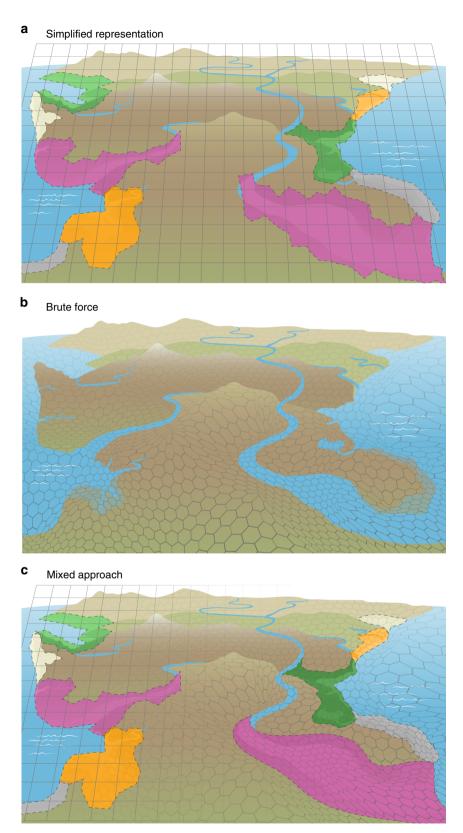


Fig. 5 Representing coastal interfaces in Earth system models. a Perhaps the simplest approach would be to classify coastal interfaces based on a series of functional types for their main features (i.e., different types of tidal rivers, estuaries, intertidal ecosystems, and shoreline ecosystems; Fig. 2). Process parameterizations derived from synthesized data would be applied to the fraction of a pixel occupied by each feature rather than the current state of the art, which assigns some fraction of coastal pixels as land and some fraction as ocean. **b** The most sophisticated approach would be to couple high-resolution regional coastal interface models with coarser resolution Earth system models using a variable pixel size (i.e., Voronoi mesh). **c** Perhaps the most feasible and robust approach would be a combination of the two, whereby existing or strategically developed high-resolution models are coupled, and classifications of functional types are applied to systems where data required for high-resolution models are not available.

Processes and attributes	Global impact	Relevant stress and disturbance	References
Greenhouse gas fluxes from tidal rivers, nearshore estuarine systems, and marshes	Poorly quantified for coastal systems. Tidal river fluxes not included in global budgets, but may contribute significantly	SLR, salinization, extreme events, temperature, land use change	8-10,22,35,46,59,118
Carbon sequestration in coastal ecosystems	Equal to 10% net residual land and 50% net marine sediment sinks	SLR, salinization, land use change, temperature	9,26,36,37,48,50,51,53,55,56,75,83,85
Nutrient and organic carbon cycling	Coastal interface acts as a source and/or sink of biogeochemically important elements (e.g., nutrients) that influence productivity of coastal and marine systems	SLR, water level fluctuations, hypoxia, anthropogenic structures/activities	2,7,19,25,27,39,43,54,58,74,87,92,98
Hydrodynamics	Controls timing and magnitude of material storage, processing and export	SLR, water level and river discharge fluctuations, storms, anthropogenic structures/activities	20,21,23,28,92,95,100
Gradients in vegetation communities	Influences biogeochemical functions described above and interacts with geomorphological processes	SLR, salinization, extreme events, temperature, land use change	15,30,31,33,52,84,86,126,127
Geomorphology	Controls topography and bathymetry, ultimately influencing vegetation and biogeochemical gradients	SLR, storms, water level and river discharge fluctuations, anthropogenic structures/activities	6,15,18,26,27,38,77-82,107
Erosion	Increases export of organic and inorganic materials across interface; redeposition also occurs. Net result is dependent on interplay between erosion and landward migration in marshes	SLR, storms, water level and river discharge fluctuations, anthropogenic structures/activities	26,27,38,77-82

and atmosphere modules of the Energy Exascale Earth System Model consume ~90% of the model's computing resources⁹⁰; only a fraction of the 10% used by the land module would be needed for coastal representation.

Observational and experimental needs. Achieving the goals described above require mechanistic and quantitative knowledge detailed enough to capture the richness of coastal interface processes, but classified at a broad enough scale to tractably incorporate into modeling frameworks. Therefore, it is crucial to synthesize observations of geographical, geological, geomorphological, biogeochemical, and hydrodynamic conditions and processes across coastal systems from current and future efforts (Box 1). Local geological formations, climate conditions, plant functional type distribution, and hydrology/hydrodynamics, that all interact to form terrestrial soils and sediments, determine the physical topography/bathymetry of coastal interfaces. The synthesis of commonalities and differences among coastal system types will allow for the assessment of continental-scale gradients and trends¹⁰⁶. For example, shallow water depositional settings can be generalized based on the relative influence of river discharge and tidal versus wave-induced erosion¹⁰⁷ along with water mixing and upwelling regimes²³ (Fig. 2). Investigations of the spatial and temporal extent of the intertidal zone in relationship with rainfall intensity and frequency and the context of changing climate and local/regional sea-level rise is also an area that should be explored to evaluate the role of processes such as low-tide rainfall⁶². These types of categorizations and parameterizations of coastal interface features may prove a useful means for managing their complexity in ESMs.

As another example, continental-scale gradients in coastal ecosystem types can be elucidated through the classification of coastline type, dominant flow regimes and tidal forcings, and

climatological regions²³ (Fig. 2). Large scale environmental network programs exist that inherently encompass such heterogeneity of observations in coastal ecosystems (e.g., in the USA, the Long Term Ecological Research Network (LTER), the National Ecological Observatory Network (NEON), the National Oceanic and Atmospheric Administration's Sentinel Site Program, and the Coastal Carbon Research Coordination Network), and such efforts should be further leveraged and expanded to address data needs for model incorporations as many areas of the world remain unmonitored 106,108. Efforts are needed to increase synergy among existing observational data streams to cohesively span larger spatiotemporal scales, allowing for predictive understanding¹⁰⁸. Synthesis of observational data is one way to address continental-scale patterns and differences among ecoregions ¹⁰⁹, and can further identify controlling factors to include into ESM process representation¹¹⁰. If appropriately synthesized, continental-scale networks can address both the need for broad classifications of coastal interface features (Fig. 2) and the intensive finer-scale observations and experimentation needed to inform fundamental understanding of hot spots/moments.

Remote sensing is another way to couple and scale from individual measurements to regional and global predictions, and can be particularly powerful when coupled to large-scale experimental and/or observational efforts¹¹¹. While applications of multispectral and hyperspectral remote sensing in coastal settings are challenging due to high optical complexity¹¹², they can provide extended observations of biogeochemical processes in coastal interfaces over seasons to years¹¹³, characterizing turbidity¹¹⁴ and a variety of water quality parameters such as suspended sediments¹¹⁵, 116, supporting estimates of sediment export to oceans¹¹⁷. These measurements can also be used to estimate dissolved organic carbon concentrations, and linked parameters such as CO₂ partial pressure¹¹⁸ in open water surfaces. In addition, remotely sensed data can be used to map

the spatial distribution of plant functional types and aboveground biomass^{119,120}. On the other hand, active remote sensing from lidar or radar interferometric instruments, combined with field measurements, provide large scale characterization of vertical structure in marine habitats, for example enabling global estimates of height and biomass of mangrove forests¹²⁰. Active remote sensing also provides an efficient tool to study hydrodynamics in coastal settings. Repeat-pass interferometry has been used to measure relative water level changes in wetlands¹²¹, and spaceborne altimetry can measure global variations in sea-level along the coasts¹²². The NASA-ISRO Synthetic Aperture Radar (NISAR) and Surface Water and Ocean Topography (SWOT) missions are planned for launch in early 2022 and the Fall 2021, respectively, and promise valuable measurements of coastal hydrodynamic processes. NISAR will measure relative water level change in coastal wetlands while SWOT will measure global water surface elevation and slope along the coasts, within rivers, estuaries, and deltas, which may resolve relevant coastal hydrodynamic processes¹²³. However, to resolve tidal and episodic hydrodynamics processes (e.g., storm surge) along the coasts will require extensive in situ measurement networks 106 and airborne measurements¹²⁴.

In addition to and coupled with observations, field and labscale experimentation is also essential to developing and validating models^{111,125}, particularly in coastal interfaces where multiple drivers interact to control ecosystem processes. For example, a 30-year experiment has shown that atmospheric CO₂enrichment enhanced primary productivity for the brackish marsh plant, Schoenoplectus americanus, but the allocation of biomass changed to favor smaller/denser stems and expanded roots and rhizomes to alleviate nitrogen limitation 126. A similar 2-year experiment with the seagrass, Zostera marina, showed that enhanced marine CO2 levels (i.e., acidification) yielded significantly higher primary productivity and also greater tolerance to high summer temperatures, suggesting that seagrass could act as a negative feedback for increasing atmospheric CO2 levels, in contrast to calcareous aquatic organisms that will suffer from acidification 127.

The tradeoffs between precision and realism inform experimental design such that the optimal scale and treatments will vary with the particular question; smaller-scale experiments offer higher precision in treatment application and assessment of response variables¹²⁸, while larger-scale experiments offer greater realism on ecosystem-scale impacts of treatments such as warming, elevated CO₂, salinization, and flooding ^{16,129}. While it is a great advantage to be able to attribute responses to one global change driver, some experimental treatments, such as warming or flooding, confound proximal drivers, such as soil moisture, salinity, pH, and redox status, that are known to control ecosystem processes and mediate the influence of global change drivers. For instance, a coastal ecosystem warming study will alter temperature but also soil moisture and potentially salinity, such that the influence of each proximal driver is difficult but not impossible to determine¹³⁰. Similarly, a flooding manipulation¹⁶ will simultaneously alter redox status, soil moisture, and salinity. Biogeochemical models handle these variables individually. Especially in coastal interfaces, we need field experiments capable of isolating the effects of proximal drivers to allow for the development and validation of models.

Concluding remarks

Ecological and biogeochemical processes occurring along coastal interfaces are poorly understood on a mechanistic level and critically underrepresented in current ESMs, impeding our ability to make informed resource management decisions. Because coastal

ecosystems are characterized by transport-dependent processes and biogeochemistry operating at fine spatial scales, they are extremely challenging to model with any accuracy or precision. Perhaps the most critical questions to address in future research are: what factors and mechanisms lead to resistance and resilience, or lack thereof, in coastal ecosystems in response to external drivers, including both press and pulse disturbances and what are the reciprocal effects of terrestrial on aquatic ecosystems near the coast and vice versa? Answering them requires suitably identifying the dynamic seaward and landward extent of coastal interfaces; measurements that directly improve on modeling of the coastal interface domain and changes due to external drivers, including two-way exchanges/transformations of carbon, water, energy, nutrients, and sediments; and identifying and quantifying the interactions between hydrodynamics, geomorphology, plants, and microbes in forming coastal ecosystem structure and regulating fluxes/transformations of mass and energy within and across three-dimensional boundaries.

We argue that a predictive understanding of the role of coastal interfaces on a global scale is not a task that can be achieved by any one agency, institution, or researcher, but requires collaboration across scales, disciplines, cultures, and funding agencies. The central mission of improving the representation of coastal interfaces in ESMs can be achieved by combining efforts at existing networks with new networks that address critical gaps described in this review. For example, many research networks focus on addressing site-specific objectives and models rather than an overarching mission across scales. As such, we advocate for widespread collaboration, stronger interoperability, and synergistic investments to address this grand challenge. Tangible first steps include workshops that bring together scientists across disciplines to reach a consensus on areas of need such as those described in this review, followed by more focused efforts to identify synergies between existing observational networks, longterm experiments, and regional models. Finally, the scientific community must identify the strengths of specific funding agencies with respect to the coastal domain and propose joint efforts to effectively leverage these strengths to facilitate representation of coastal interfaces in next-generation Earth system models.

Received: 7 October 2019; Accepted: 22 April 2020; Published online: 18 May 2020

References

- US Department of Energy. Research priorities to incorporate terrestrial-aquatic interfaces in Earth system models workshop (DOF 2017)
- Canuel, E. A., Cammer, S. S., McIntosh, H. A. & Pondell, C. R. Climate change impacts on the organic carbon cycle at the land-ocean interface. *Annu. Rev. Earth Planet. Sci.* 40, 685–711 (2012).
- Costanza, R. et al. Twenty years of ecosystem services: how far have we come and how far do we still need to go? Ecosyst. Serv. 28, 1–16 (2017).
- Martínez, M. L. et al. The coasts of our world: ecological, economic and social importance. Ecol. Econ. 63, 254–272 (2007).
- International Chamber of Shipping. Shipping and world trade. ICS https:// www.ics-shipping.org/shipping-facts/shipping-and-world-trade (2020).
- Kulp, S. A. & Strauss, B. H. New elevation data triple estimates of global vulnerability to sea-level rise and coastal flooding. *Nat. Commun.* 10, 4844 (2010)
- Bauer, J. E. et al. The changing carbon cycle of the coastal ocean. Nature 504, 61–70 (2013).
- Windham-Myers, L. et al. in Second state of the carbon cycle report. Ch. 15 (eds Cavallaro, N. et al.) 596–648 (US Global Change Research Program, 2018).
- Najjar, R. G. et al. Carbon budget of tidal wetlands, estuaries, and shelf waters of eastern North America. Glob. Biogeochem. Cycles 32, 389–416 (2018).

- Ward, N. D. et al. Where carbon goes when water flows: carbon cycling across the aquatic continuum. Front. Mar. Sci. 4, GB4007 (2017).
- Canuel, E. A. & Hardison, A. K. Sources, ages, and alteration of organic matter in estuaries. *Annu. Rev. Mar. Sci.* 8, 409–434 (2016).
- Krause, S. et al. Ecohydrological interfaces as hot spots of ecosystem processes. Water Resour. Res. 53, 6359–6376 (2017).
- McClain, M. E. et al. Biogeochemical hot spots and hot moments at the interface of terrestrial and aquatic ecosystems. *Ecosystems* 6, 301–312 (2003).
- McGuire, A. D. et al. Carbon balance of the terrestrial biosphere in the Twentieth Century: analyses of CO₂, climate and land use effects with four process-based ecosystem models. Glob. Biogeochem. Cycles 15, 183–206 (2001)
- Kirwan, M. L. & Gedan, K. B. Sea-level driven land conversion and the formation of ghost forests. Nat. Clim. Change 9, 450–457 (2019).
- Langley, A. J., Mozdzer, T. J., Shepard, K. A., Hagerty, S. B. & Patrick Megonigal, J. Tidal marsh plant responses to elevated CO₂, nitrogen fertilization, and sea level rise. Glob. Change Biol. 19, 1495–1503 (2013).
- Chen, C., Liu, H. & Beardsley, R. C. An unstructured grid, finite-volume, three-dimensional, primitive equations ocean model: application to coastal ocean and estuaries. J. Atmos. Ocean. Technol. 20, 159–186 (2003).
- 18. Fagherazzi, S. et al. Numerical models of salt marsh evolution: ecological, geomorphic, and climatic factors. *Rev. Geophys.* **50**, 85 (2012).
- Clark, J. B., Neale, P., Tzortziou, M., Cao, F. & Hood, R. R. A mechanistic model of photochemical transformation and degradation of colored dissolved organic matter. *Mar. Chem.* 214, 103666 (2019).
- Hoitink, A. J. F. & Jay, D. A. Tidal river dynamics: implications for deltas. Rev. Geophys. 54, 240–272 (2016).
- Befus, K. M., Kroeger, K. D., Smith, C. G. & Swarzenski, P. W. The magnitude and origin of groundwater discharge to eastern US and Gulf of Mexico coastal waters. *Geophys. Res. Lett.* 44, 10–396 (2017).
- Atkins, M. L., Santos, I. R., Ruiz-Halpern, S. & Maher, D. T. Carbon dioxide dynamics driven by groundwater discharge in a coastal floodplain creek. *J. Hydrol.* 493, 30–42 (2013).
- Geyer, W. R. & MacCready, P. The estuarine circulation. *Annu. Rev. Fluid Mech.* 46, 175–197 (2014).
- Ensign, S. H. & Noe, G. B. Tidal extension and sea-level rise: recommendations for a research agenda. Front. Ecol. Environ. 16, 37–43 (2018).
- Sengupta, A. et al. Spatial gradients in soil-carbon character of a coastal forested floodplain are associated with abiotic features, but not microbial communities. *Biogeosciences* 16, 3911–3928 (2019).
- Theuerkauf, E. J., Stephens, J. D., Ridge, J. T., Fodrie, F. J. & Rodriguez, A. B. Carbon export from fringing saltmarsh shoreline erosion overwhelms carbon storage across a critical width threshold. *Estuar. Coast. Shelf Sci.* 164, 367–378 (2015).
- Tzortziou, M. et al. Tidal marshes as a source of optically and chemically distinctive colored dissolved organic matter in the Chesapeake Bay. *Limnol.* Oceanogr. 53, 148–159 (2008).
- Jay, D. A., Borde, A. B. & Diefenderfer, H. L. Tidal-fluvial and estuarine processes in the lower Columbia river: II. Water level models, floodplain wetland inundation, and system zones. *Estuaries Coasts* 39, 1299–1324 (2016).
- Crain, C. M., Silliman, B. R., Bertness, S. L. & Bertness, M. D. Physical and biotic drivers of plant distribution across estuarine salinity gradients. *Ecology* 85, 2539–2549 (2004).
- Walker, S. et al. Properties of ecotones: evidence from five ecotones objectively determined from a coastal vegetation gradient. J. Veg. Sci. 14, 579–590 (2003).
- Field, C. R., Gjerdrum, C. & Elphick, C. S. Forest resistance to sea-level rise prevents landward migration of tidal marsh. *Biol. Conserv.* 201, 363–369 (2016)
- Tilman, D. & Downing, J. A. Biodiversity and stability in grasslands. *Nature* 367, 363–365 (1994).
- Hughes, A. R. Genotypic diversity and trait variance interact to affect marsh plant performance. J. Ecol. 102, 651–658 (2014).
- Soranno, P. A. et al. Cross-scale interactions: quantifying multi-scaled cause-effect relationships in macrosystems. Front. Ecol. Environ. 12, 65-73 (2014)
- Sawakuchi, H. O. et al. Carbon dioxide emissions along the lower Amazon River. Front. Mar. Sci. 4, 395 (2017).
- Spivak, A. C., Sanderman, J., Bowen, J. L., Canuel, E. A. & Hopkinson, C. S. Global-change controls on soil-carbon accumulation and loss in coastal vegetated ecosystems. *Nat. Geosci.* 12, 685–692 (2019).
- Hopkinson, C. S., Cai, W.-J. & Hu, X. Carbon sequestration in wetland dominated coastal systems—a global sink of rapidly diminishing magnitude. *Curr. Opin. Environ. Sustain.* 4, 186–194 (2012).
- Ward, N. D. et al. Marine microbial responses related to wetland carbon mobilization in the coastal zone. *Limnol. Oceanogr. Lett.* 4, 25–33 (2019).
- Chen, S., Torres, R. & Goñi, M. A. Intertidal zone particulate organic carbon redistribution by low-tide rainfall. *Limnol. Oceanogr.* 60, 1088–1101 (2015).

- 40. Doherty, M. et al. Bacterial biogeography across the Amazon river-ocean continuum. *Front. Microbiol.* **8**, 882 (2017).
- Ramírez-Flandes, S., González, B. & Ulloa, O. Redox traits characterize the organization of global microbial communities. *Proc. Natl Acad. Sci. USA* 116, 3630–3635 (2019).
- Smith, A. P. et al. Shifts in pore connectivity from precipitation versus groundwater rewetting increases soil carbon loss after drought. *Nat. Commun.* 8, 1335 (2017).
- Morrissey, E. M., Gillespie, J. L., Morina, J. C. & Franklin, R. B. Salinity affects microbial activity and soil organic matter content in tidal wetlands. *Glob. Change Biol.* 20, 1351–1362 (2014).
- Franklin, R. B., Morrissey, E. M. & Morina, J. C. Changes in abundance and community structure of nitrate-reducing bacteria along a salinity gradient in tidal wetlands. *Pedobiologia* 60, 21–26 (2017).
- Poffenbarger, H. J., Needelman, B. A. & Megonigal, J. P. Salinity influence on methane emissions from tidal marshes. Wetlands 31, 831–842 (2011).
- Capooci, M., Barba, J., Seyfferth, A. L. & Vargas, R. Experimental influence of storm-surge salinity on soil greenhouse gas emissions from a tidal salt marsh. Sci. Total Environ. 686, 1164–1172 (2019).
- Hu, Y. et al. Variability in soil microbial community and activity between coastal and riparian wetlands in the Yangtze River estuary—potential impacts on carbon sequestration. Soil Biol. Biochem. 70, 221–228 (2014).
- Neubauer, S. C., Franklin, R. B. & Berrier, D. J. Saltwater intrusion into tidal freshwater marshes alters the biogeochemical processing of organic carbon. *Biogeosciences* 10, 8171–8183 (2013).
- Kearns, P. J., Weston, N. B., Bowen, J. L., Živković, T. & Vile, M. A. Tidal freshwater marshes harbor phylogenetically unique clades of sulfate reducers that are resistant to climate-change-induced salinity intrusion. *Estuaries Coasts* 39, 981–991 (2016).
- Hamilton, S. E. & Friess, D. A. Global carbon stocks and potential emissions due to mangrove deforestation from 2000 to 2012. *Nat. Clim. Change* 8, 240–244 (2018).
- Vázquez-Lule, A. et al. Greenness trends and carbon stocks of mangroves across Mexico. Environ. Res. Lett. 14, 075010 (2019).
- Donato, D. C. et al. Mangroves among the most carbon-rich forests in the tropics. Nat. Geosci. 4, 293 (2011).
- Smith, R. W., Bianchi, T. S., Allison, M., Savage, C. & Galy, V. High rates of organic carbon burial in fjord sediments globally. *Nat. Geosci.* 8, 450 (2015).
- Khangaonkar, T., Nugraha, A., Xu, W. & Balaguru, K. Salish Sea response to global climate change, sea level rise, and future nutrient loads. J. Geophys. Res. Oceans 124, 3876–3904 (2019).
- Bianchi, T. S. et al. Centers of organic carbon burial and oxidation at the landocean interface. Org. Geochem. 115, 138–155 (2018).
- Lee, H. et al. Sustained wood burial in the Bengal Fan over the last 19 My. Proc. Natl Acad. Sci. USA 116, 22518–22525 (2019).
- Paerl, H. W. et al. Recent increase in catastrophic tropical cyclone flooding in coastal North Carolina, USA: long-term observations suggest a regime shift. Sci. Rep. 9, 10620 (2019).
- Loughner, C. P., Tzortziou, M., Shroder, S. & Pickering, K. E. Enhanced dry deposition of nitrogen pollution near coastlines: a case study covering the Chesapeake Bay estuary and Atlantic Ocean coastline. *J. Geophys. Res. Atmos.* 121, 14–221 (2016).
- Diefenderfer, H. L., Cullinan, V. I., Borde, A. B., Gunn, C. M. & Thom, R. M. High-frequency greenhouse gas flux measurement system detects winter storm surge effects on salt marsh. Glob. Change Biol. 24, 5961–5971 (2018).
- Northrup, K., Capooci, M. & Seyfferth, A. L. Effects of extreme events on arsenic cycling in salt marshes. *J. Geophys. Res. Biogeosci.* 123, 1086–1100 (2017).
- Cardon, Z. G. & Gage, D. J. Resource exchange in the rhizosphere: molecular tools and the microbial perspective. *Annu. Rev. Ecol. Evol. Syst.* 37, 459–488 (2006)
- Torres, R., Goñi, M. A., Voulgaris, G., Lovell, C. R. & Morris, J. T. Effects of low tide rainfall on intertidal zone material cycling. *Coast. Estuar. Stud.* 59, 93–114 (2013).
- Melton, J. R. et al. Present state of global wetland extent and wetland methane modelling: conclusions from a model inter-comparison project (WETCHIMP). *Biogeosciences* 10, 753–788 (2013).
- Zhang, B. et al. Methane emissions from global wetlands: an assessment of the uncertainty associated with various wetland extent data sets. *Atmos. Environ.* 165, 310–321 (2017).
- Barba, J. et al. Comparing ecosystem and soil respiration: review and key challenges of tower-based and soil measurements. *Agric. Meteorol.* 249, 434–443 (2018).
- Bernhardt, E. S. et al. Control points in ecosystems: moving beyond the hot spot hot moment concept. *Ecosystems* 20, 665–682 (2017).
- Borics, G., Várbíró, G. & Padisák, J. Disturbance and stress: different meanings in ecological dynamics? *Hydrobiologia* 711, 1–7 (2013).
- Collins, S. L. et al. An integrated conceptual framework for long-term social-ecological research. Front. Ecol. Environ. 9, 351–357 (2011).

- Trenberth, K. E. et al. Global warming and changes in drought. Nat. Clim. Change 4, 17 (2013).
- Fassbender, A. J., Sabine, C. L. & Palevsky, H. I. Nonuniform ocean acidification and attenuation of the ocean carbon sink. *Geophys. Res. Lett.* 44, 8404–8413 (2017).
- Bianchi, T. S. et al. The experimental flow to the Colorado River delta: effects on carbon mobilization in a dry watercourse. J. Geophys. Res. Biogeosci. 122, 607–627 (2017).
- Paerl, H. W. et al. Two decades of tropical cyclone impacts on North Carolina's estuarine carbon, nutrient and phytoplankton dynamics: implications for biogeochemical cycling and water quality in a stormier world. *Biogeochemistry* 141, 307–332 (2018).
- Tian, B., Zhou, Y.-X., Thom, R. M., Diefenderfer, H. L. & Yuan, Q. Detecting wetland changes in Shanghai, China using FORMOSAT and Landsat TM imagery. J. Hydrol. 529, 1–10 (2015).
- Ward, N. D., Richey, J. E. & Keil, R. G. Temporal variation in river nutrient and dissolved lignin phenol concentrations and the impact of storm events on nutrient loading to Hood Canal, Washington, USA. *Biogeochemistry* 111, 629–645 (2012).
- 75. Lagomasino, D. et al. Measuring mangrove carbon loss and gain in deltas. *Environ. Res. Lett.* **14**, 025002 (2019).
- Pendleton, L. et al. Estimating global 'blue carbon' emissions from conversion and degradation of vegetated coastal ecosystems. PLoS ONE 7, e43542 (2012).
- Kirwan, M. L., Temmerman, S., Skeehan, E. E., Guntenspergen, G. R. & Fagherazzi, S. Overestimation of marsh vulnerability to sea level rise. *Nat. Clim. Change* 6, 253 (2016).
- Fagherazzi, S., Mariotti, G., Wiberg, P. L. & Mcglathery, K. J. Marsh collapse does not require sea level rise. *Oceanography* 26, 70–77 (2013).
- Ganju, N. K., Defne, Z., Elsey-Quirk, T. & Moriarty, J. M. Role of tidal wetland stability in lateral fluxes of particulate organic matter and carbon. *J. Geophys. Res. Biogeosci.* 58, 147 (2019).
- Hopkinson, C. S., Morris, J. T., Fagherazzi, S., Wollheim, W. M. & Raymond, P. A. Lateral marsh edge erosion as a source of sediments for vertical marsh accretion. J. Geophys. Res. Biogeosci. 123, 2444–2465 (2018).
- Leonardi, N., Ganju, N. K. & Fagherazzi, S. A linear relationship between wave power and erosion determines salt-marsh resilience to violent storms and hurricanes. *Proc. Natl. Acad. Sci. USA* 113, 64–68 (2016).
- Ganju, N. K. et al. Spatially integrative metrics reveal hidden vulnerability of microtidal salt marshes. *Nat. Commun.* 8, 14156 (2017).
- Theuerkauf, E. J. & Rodriguez, A. B. Placing barrier-island transgression in a blue-carbon context. *Earth's Future* 5, 789–810 (2017).
- Saintilan, N., Wilson, N. C., Rogers, K., Rajkaran, A. & Krauss, K. W. Mangrove expansion and salt marsh decline at mangrove poleward limits. Glob. Change Biol. 20, 147–157 (2014).
- 85. Doughty, C. L. et al. Mangrove range expansion rapidly increases coastal wetland carbon storage. *Estuaries Coasts* **39**, 385–396 (2016).
- Coldren, G. A., Langley, J. A., Feller, I. C. & Chapman, S. K. Warming accelerates mangrove expansion and surface elevation gain in a subtropical wetland. J. Ecol. 107, 79–90 (2019).
- 87. Servais, S. et al. Saltwater intrusion and soil carbon loss: testing effects of salinity and phosphorus loading on microbial functions in experimental freshwater wetlands. *Geoderma* 337, 1291–1300 (2019).
- Armitage, A. R., Highfield, W. E., Brody, S. D. & Louchouarn, P. The contribution of mangrove expansion to salt marsh loss on the Texas Gulf Coast. *PLoS ONE* 10, e0125404 (2015).
- McDowell, N. G. et al. Predicting chronic climate-driven disturbances and their mitigation. *Trends Ecol. Evol.* 33, 15–27 (2018).
- Golaz, J. et al. The DOE E3SM coupled model version 1: overview and evaluation at standard resolution. J. Adv. Model. Earth Syst. 108, 1 (2019).
- Hurrell, J. W. et al. The Community Earth System Model: a framework for collaborative research. Bull. Am. Meteorol. Soc. 94, 1339–1360 (2013).
- Wilson, A. M. & Morris, J. T. The influence of tidal forcing on groundwater flow and nutrient exchange in a salt marsh-dominated estuary. *Biogeochemistry* 108, 27–38 (2012).
- Chen, S.-N., Rockwell Geyer, W., Ralston, D. K. & Lerczak, J. A. Estuarine exchange flow quantified with isohaline coordinates: contrasting long and short estuaries. J. Phys. Oceanogr. 42, 748–763 (2012).
- 94. Clark, M. P. et al. Improving the representation of hydrologic processes in Earth System Models. *Water Resour. Res.* **51**, 5929–5956 (2015).
- Martyr-Koller, R. C. et al. Application of an unstructured 3D finite volume numerical model to flows and salinity dynamics in the San Francisco Bay-Delta. Estuar. Coast. Shelf Sci. 192, 86–107 (2017).
- Thom, R. M., Breithaupt, S. A. & Diefenderfer, H. L. Storm-driven particulate organic matter flux connects a tidal tributary floodplain wetland, mainstem river, and estuary. *Ecol. Appl.* 28, 1420–1434 (2018).
- Kelly, D. M., Teng, Y.-C., Li, Y. & Zhang, K. A numerical model for storm surges that involve the inundation of complex landscapes. *Coast. Eng. J.* 57, 1550017 (2015).

- Clark, J. B., Long, W., Tzortziou, M., Neale, P. J. & Hood, R. R. Wind-driven dissolved organic matter dynamics in a Chesapeake Bay tidal marsh-estuary system. *Estuaries Coasts* 41, 708–723 (2018).
- Mulligan, A. E., Langevin, C. & Post, V. E. A. Tidal boundary conditions in SEAWAT. Ground Water 49, 866–879 (2011).
- 100. Simmons, C. T., Fenstemaker, T. R. & Sharp, J. M. Jr. Variable-density groundwater flow and solute transport in heterogeneous porous media: approaches, resolutions and future challenges. *J. Contam. Hydrol.* 52, 245–275 (2001).
- 101. Zhang, K., Li, Y., Liu, H., Rhome, J. & Forbes, C. Transition of the coastal and estuarine storm tide model to an operational storm surge forecast model: a case study of the Florida coast. Weather Forecast. 28, 1019–1037 (2013).
- 102. Chen, C. et al. Tidal dynamics in the Gulf of Maine and New England shelf: an application of FVCOM. J. Geophys. Res. 116, 3175 (2011).
- 103. Yang, Z. & Khangaonkar, T. Multi-scale modeling of Puget Sound using an unstructured-grid coastal ocean model: from tide flats to estuaries and coastal waters. *Ocean Dyn.* 60, 1621–1637 (2010).
- 104. Buchanan, M. K., Kopp, R. E., Oppenheimer, M. & Tebaldi, C. Allowances for evolving coastal flood risk under uncertain local sea-level rise. *Clim. Change* 137, 347–362 (2016).
- 105. Huo, X., Gupta, H., Niu, G., Gong, W. & Duan, Q. Parameter sensitivity analysis for computationally-intensive spatially-distributed dynamical environmental systems models. J. Adv. Model. Earth Syst. 11, 2896–2909 (2019)
- 106. Hopkinson, C. S., Lugo, A. E., Alber, M., Covich, A. P. & Van Bloem, S. J. Forecasting effects of sea-level rise and windstorms on coastal and inland ecosystems. Front. Ecol. Environ. 6, 255–263 (2008).
- 107. Steel, R. J. & Milliken, K. L. Major advances in siliciclastic sedimentary geology, 1960–2012. Web Geol. Sci. 500, 121–166 (2013).
- 108. Baatz, R. et al. Steering operational synergies in terrestrial observation networks: opportunity for advancing Earth system dynamics modelling. *Earth Syst. Dyn.* 9, 593–609 (2018).
- Loescher, H. W., Kelly, E. F. & Lea, R. in Terrestrial Ecosystem Research Infrastructures (Chabbi, A. & Loescher, H. W.) 51–76 (CRC, 2017).
- Tan, Z. et al. A Global data analysis for representing sediment and particulate organic carbon yield in Earth System Models. Water Resour. Res. 53, 10674–10700 (2017).
- 111. Shiklomanov, A. N. et al. Enhancing global change experiments through integration of remote-sensing techniques. Front. Ecol. Environ. 17, 215–224 (2019).
- 112. Mélin, F. & Vantrepotte, V. How optically diverse is the coastal ocean? *Remote Sens. Environ.* **160**, 235–251 (2015).
- 113. Cao, F. et al. Remote sensing retrievals of colored dissolved organic matter and dissolved organic carbon dynamics in North American estuaries and their margins. *Remote Sens. Environ.* 205, 151–165 (2018).
- 114. Dogliotti, A. I., Ruddick, K. G., Nechad, B., Doxaran, D. & Knaeps, E. A single algorithm to retrieve turbidity from remotely-sensed data in all coastal and estuarine waters. *Remote Sens. Environ.* 156, 157–168 (2015).
- 115. Curran, P. J. & Novo, E. The relationship between suspended sediment concentration and remotely sensed spectral radiance—a review. *J. Coast. Res.* 4, 351–368 (1988).
- 116. Volpe, V., Silvestri, S. & Marani, M. Remote sensing retrieval of suspended sediment concentration in shallow waters. *Remote Sens. Environ.* 115, 44–54 (2011)
- 117. Overeem, I. et al. Substantial export of suspended sediment to the global oceans from glacial erosion in Greenland. Nat. Geosci. 10, 859 (2017).
- 118. Joshi, I. et al. Seasonal trends in surface pCO₂ and air-sea CO₂ fluxes in Apalachicola Bay, Florida from VIIRS ocean color. *J. Geophys. Res. Biogeosci.* 123, 2466–2484 (2018).
- 119. Buffington, K. J., Dugger, B. D., Thorne, K. M. & Takekawa, J. Y. Statistical correction of lidar-derived digital elevation models with multispectral airborne imagery in tidal marshes. *Remote Sens. Environ.* 186, 616–625 (2016).
- Simard, M. et al. Mangrove canopy height globally related to precipitation, temperature and cyclone frequency. Nat. Geosci. 12, 40–45 (2019).
- Oliver-Cabrera, T. & Wdowinski, S. InSAR-based mapping of tidal inundation extent and amplitude in Louisiana coastal wetlands. *Remote Sens.* 8, 393 (2016).
- 122. Pickering, M. D. et al. The impact of future sea-level rise on the global tides. Cont. Shelf Res. 142, 50–68 (2017).
- 123. Turki, I., Laignel, B., Chevalier, L., Costa, S. & Massei, N. On the investigation of the sea-level variability in coastal zones using SWOT satellite mission: example of the eastern English Channel (western France). IEEE J. Sel. Top. Appl. Earth Observ. Remote Sens. 8, 1564–1569 (2015).
- 124. Jensen, D. et al. Improving the transferability of suspended solid estimation in wetland and deltaic waters with an empirical hyperspectral approach. *Remote Sens.* 11, 1629 (2019).
- Medlyn, B. E. et al. Using ecosystem experiments to improve vegetation models. Nat. Clim. Change 5, 528 (2015).

- 126. Lu, M., Herbert, E. R., Adam Langley, J., Kirwan, M. L. & Patrick Megonigal, J. Nitrogen status regulates morphological adaptation of marsh plants to elevated CO₂. Nat. Clim. Change 9, 764–768 (2019).
- 127. Zimmerman, R. C. et al. Experimental impacts of climate warming and ocean carbonation on eelgrass *Zostera marina*. *Mar. Ecol. Prog. Ser.* 566, 1–15 (2017).
- 128. Tang, G. et al. Biogeochemical modeling of CO₂ and CH₄ production in anoxic Arctic soil microcosms. *Biogeosciences* 13, 5021–5041 (2016).
- 129. Wilson, R. M. et al. Stability of peatland carbon to rising temperatures. *Nat. Commun.* 7, 13723 (2016).
- Carey, J. C. et al. Temperature response of soil respiration largely unaltered with experimental warming. *Proc. Natl Acad. Sci. USA* 113, 13797–13802 (2016).

Acknowledgements

Funding for this work was provided by Pacific Northwest National Laboratory (PNNL) Laboratory Directed Research & Development (LDRD) as part of the Predicting Ecosystem Resilience through Multiscale Integrative Science (PREMIS) Initiative. PNNL is operated by Battelle for the U.S. Department of Energy under Contract DE-AC05-76RL01830. Additional support to J.P.M. was provided by the NSF-LTREB program (DEB-0950080, DEB-1457100, DEB-1557009), DOE-TES Program (DE-SC0008339), and the Smithsonian Institution. This manuscript was motivated by discussions held by coauthors during a three-day workshop at PNNL in Richland, WA: The System for Terrestrial Aquatic Research (STAR) Workshop: Terrestrial-Aquatic Research in Coastal Systems. The authors thank PNNL artist Nathan Johnson for preparing the figures in this manuscript and Terry Clark, Dr. Charlette Geffen, and Dr. Nancy Hess for their aid in organizing the STAR workshop. The authors thank all workshop participants not listed as authors for their valuable insight: Lihini Aluwihare (contributed to biogeochemistry discussions and development of concept for Fig. 3), Gautam Bisht (contributed to modeling discussion), Emmett Duffy (contributed to observational network discussions), Yilin Fang (contributed to modeling discussion), Jeremy Jones (contributed to biogeochemistry discussions), Roser Matamala (contributed to biogeochemistry discussions), James Morris (contributed to biogeochemistry discussions), Robert Twilley (contributed to biogeochemistry discussions), and Jesse Vance (contributed to observational network discussions). A full report on the workshop discussions can be found at https://www.pnnl. gov/publications/star-workshop-terrestrial-aquatic-research-coastal-systems.

Author contributions

J.P.M. and N.D.W. co-chaired the workshop and guided the overall motivation and conceptual framework for the manuscript. The Ecosystem-Scale Interactions section was led by E.A.C., H.D., and R.M.P. The Biogeochemical Interactions and Cycles section was led by V.L.B., M.A.G., C.S.H., A.S., P.B.W., and L.W.-M. The Hot Spots and Hot Moments section was led by D.B., E.B.G., R.B.N., and R.V. The Disturbances and Stress

at the Coastal Interface section was led by N.K.G., N.G.M., and C.L.O. The Modeling the Coastal Interface and Bridging the Gaps Between Model Scales sections were led by B.B.-L., T.K., J.R., and P.E.T. The Observational and Experimental Needs section was led by A.N.M.-P., M.S., J.A.L., and M.T. Figure 1 was inspired by artwork from P.E.T. Figure 2 was inspired by concepts developed by P.E.T., J.P.M., and C.S.H. Figure 3 was inspired by concepts developed by E.A.C., M.A.G., A.S., M.T., E.B.G., and P.B.W. Figure 4 was inspired by concepts developed by N.G.M. Figure 5 was inspired by concepts developed by T.K., P.E.T., B.B.-L., and N.D.W. Box 1 was developed by A.N.M.-P. Preparation of the manuscript was led by N.D.W. All authors critically reviewed the manuscript in its entirety and approval of its submission.

Competing interests

The authors declare no competing interests.

Additional information

 $\textbf{Supplementary information} \ is \ available \ for \ this \ paper \ at \ https://doi.org/10.1038/s41467-020-16236-2.$

Correspondence and requests for materials should be addressed to N.D.W.

Peer review information *Nature Communications* thanks Darren Pilcher and other anonymous reviewers for their contributions to the peer review of this work. Peer review files are available.

Reprints and permission information is available at http://www.nature.com/reprints

Publisher's note Springer Nature remains neutral with regard to jurisdictional claims in published maps and institutional affiliations.

Open Access This article is licensed under a Creative Commons Attribution 4.0 International License, which permits use, sharing, adaptation, distribution and reproduction in any medium or format, as long as you give appropriate credit to the original author(s) and the source, provide a link to the Creative Commons license, and indicate if changes were made. The images or other third party material in this article are included in the article's Creative Commons license, unless indicated otherwise in a credit line to the material. If material is not included in the article's Creative Commons license and your intended use is not permitted by statutory regulation or exceeds the permitted use, you will need to obtain permission directly from the copyright holder. To view a copy of this license, visit https://creativecommons.org/licenses/by/4.0/.

© The Author(s) 2020