

DOI: 10.5281/zenodo.1477038

ROMAN OR GAULIC: ORIENTATION AS A FOOTPRINT OF CULTURAL IDENTITY?

A. César González-García*1 and Marco V. García Quintela²

¹Institute of Heritage Sciences, Incipit-CSIC, Santiago de Compostela, Spain ²Universidade de Santiago de Compostela, Spain

Received: 28/02/2018 Accepted: 03/06/2018

**Corresponding author: A.César González–García (a.cesar.gonzalez-garcia@incipit.csic.es)*

ABSTRACT

The towns of *Aventicum* (Avenches, Switzerland) and Augusta Raurica (Augst, Switzerland) were the main Roman towns of the Civitas Helvetiorum in the province of Gallia Belgica (and later shifted to Germania Superior). Both were probably founded ex-nihilo, the first at the time of Claudius (mid first century AD), the second by Caius Munatius Plancus around 44 BC and was refounded soon after the 15 BC . The layout of both towns conforms to all Roman standards with an urban grid in orthogonal shape and with several public buildings to hail the splendor of Roman society. Also the orientation of such grid seems to conform to most Roman standards. The archaeoastronomical study of both towns is contextualised following two paths. Firstly, we consider the orientation of the layout of some other regional Roman foundations as *Vesontio* (Besançon, France), *Iulia Equestris* (Nyon, Switzerland), *Forum Claudii* (Martigny, Switzerland), and *Vindonissa* (Windisch, Switzerland).

Secondly, we realize that the sacred areas (including temples, sanctuaries and often theaters) of this two towns seem to break the general layout in both of them: these appear to bear orientations skewed several degrees with respect to the general grid. In both cases a Roman theater seems to feature some kind of relation with the temple as in other areas in the Roman Empire. Notably, the orientation of these temples share similarities to other sacred precincts in the region possibly built prior to the Roman conquest.

This duality in orientations, with a grid with an orientation different to that of some of the main public buildings may be a witness to a period when a compromise, negotiation, or resistance either implicit or explicit, took place between conquered and conquerors. Interestingly, similar cases have recently been reported in the Roman towns of *Augusta Treverorum* (present day Trier, Germany) or *Augustodum* (modern day Autun, France).

KEYWORDS: Orientation; Archaeoastronomy; Roman Towns; Switzerland; Augusta Raurica; Aventicum.

1. INTRODUCTION

Tilley (1996) indicates that places are centres of bodily activity, human significance and emotional attachment with significant meaning for persons, while space, being more abstract and wide, is therefore composed of places that create landscapes. In this sense, he distinguishes the architectural space as the deliberate creation of space linked with what he defines as existential space, or the space constructed by the society and its social relations. In those social relations, it is important where the social interaction takes place, and therefore place is not neutral but bears a load of value and power with it defined by such society. In this sense both space but also time form part of, and must be understood from, the social practices. For Tilley a place acquires part of its sense by moving towards it in the right direction.

Such space concept interestingly applies to where monuments are located in the landscape and how they relate to their environment, how they are observed, where are they facing to, their orientation. Once we find that the orientation and location of the monument are important in the Roman worldview, we could visualize that they could also express that movement, perhaps by their location within space. One can therefore generalize Tilley's concept by advocating that such monument must also be 'moving' towards the 'right' (socially prescribed) direction. The study of such must be the purpose of Cultural Astronomy and Archaeoastronomy as a result.

In this sense, a direction, for a monument, or for the movement to approach a place has a concrete social meaning, and therefore, we can argue that the orientation of a monument includes valuable social information.

The orientation of Roman monuments is commonly thought to relate to that of the whole Roman town, although there are cases of orientations and light effects within buildings that seem to indicate a particular use to highlight the cosmic sanction of the Imperial ruler (see e.g. Hannah, Magli 2011).

Roman towns are characterized by the presence of an orthogonal urban grid, although such orthogonality is often broken when new parts of the city had to be rebuilt or when local topography imposed a twist to accommodate to it (Romano 2003). In spite of this, Roman towns generally present a net of perpendicular streets, a town grid, with the *Cardo Maximo* and *Decumanus Maximo* being the principal ones. According to the prescriptions of the Roman land surveyors (*agrimensores*; see Campbell 2000) these axes should be directed, at least symbolically, towards the cardinal directions (Frontinus, *de limitibus*: 8.30–33, 10.27– 28; Hyginus (2) *constitutio*: 134.6–14; Campbell 2000). Despite the prescriptions by the *agrimensores* themselves and by Vitruvius, indicating several methods to obtain the correct symbolic orientation, astronomy seems to have played a significant role in the orientation of Roman towns. In fact, Frontinus (*de limitibus*: 10.29–31; Campbell 2000) critics that 'many [land surveyors] have followed the variable rising and setting of the sun...'. Thus, in several instances we must expect that the orientation of the towns relates to sunrise or sunset. However, also Hyginus and Frontinus agree with Vitruvius that the theoretical way to obtain the directions for the main streets is by finding the cardinal directions.

In view of the above notices, if the layout of a new Roman town was obtained by observing the sunrise on a given day, its orientation could provide a handle on the foundation date. This approach was used by early researchers such as Hans Stohler for *Augusta Raurica* (Stohler 1939) or Audin (1949) for Lyon. Le Gall (1975) dismissed such approach indicating that it was quite naïf and prone to include many important errors. However, recent works have challenged Le Gall's view and in the last decade there has been mounting efforts to elucidate if the orientation of Roman towns could be a valuable source of information to the Roman historian.

In this sense, Rodríguez-Antón (2017) studied the orientation of 76 Roman towns in the Iberian Peninsula, finding that the orientation of such group of towns is not randomly distributed, but it does not follow the cardinal directions either. Contrary, there seem to be some concentrations towards particularly significant dates. Something similar was previously found for Italy and other parts of the Empire (see González-García, Magli 2015 for a recent review). González-García et al. (2019) investigate the orientation of 64 towns founded at the time of Augustus finding an even clearer indication that the orientation of these towns tends to concentrate towards directions related to the Winter Solstice or the Equinox (both dates are important for Augustus biography and ideology; Zanker 1988; Barton 1995).

In parallel, several studies in Gaul have hinted to the possibility that the orientations there had a possible link with the local pre-Roman culture, attested in orientations towards arguably Celtic dates (see García Quintela, González-García 2014; 2016). Something similar has been recalled for *Carthago Nova* in Southern Spain, were the authors indicate that the Romans re-interpreted the previous Punic layout into the orientation of the new Roman town and its temples (González-García et al. 2015).

It is in this context where we present here an extension of these studies to the western part of Switzerland, where the towns of *Aventicum* (present day Avenches), *Iulia Equestris* (Nyon) and *Augusta Raurica* (Augst) were the main Roman towns of the *Civitas* *Helvetiorum* in the province of *Gallia Belgica* (and later shifted to *Germania Superior*). We have also considered the Gallo–Roman temples of these sites and we have included the temples at the site of Petinesca (Studen) as a comparison. Finally, some other measurements of Roman sites in the region complete our sample. The idea behind this study is testing if the orientation is a handle on cultural footprint, and so if Roman towns do show Roman orientations while the temples present more pre–Roman links.

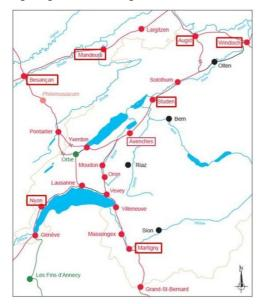


Figure 1. Red squares indicate the sites measured and mentioned in the text, adapted from Pury-Gysel (2015).

2. MEASURMENTS OF GALO-ROMAN TEMPLES AND ROMAN TOWNS IN SWITZERLAND

The territory between the Alps and the Jura were settled by La Tène culture several centuries prior to the Roman conquest. It was mostly populated by Gallic tribes (notably the *Helvetii* but also including the Rauraci and Allobroges). The territory was incorporated to the Roman realm by Caesar after the defeat of the *Helvetii* at the Battle of Bibracte in 58 BC. An important step towards the final incorporation of the territory was the foundation of several Roman towns, like Colonia Iulia Equestris (Nyon) in Caesar's or Octavianus times as the city name states, but the first known Roman urban grid dates from the end of the reign of Augustus beginning of Tiberius (Brunetti, Henny 2012; Frei-Stolba 2004), or Augusta Raurica (Augst; Hufschmid 2011) by Lucius Munatius Plancus around 43 BC, but the actually known urban layout is the one of the re-foundation soon after 15 BC. Augustus finally completed the conquest of the Alps securing the communication through the alpine valleys (see e.g. Ducrey 2006 for a recent review), when Aventicum is founded as Roman colony after AD 71–72, but a Roman town grid existed since the end of 1st Century BC, and become the capital of the *Civitas Helvetiorum* (de Pury–Gysel 2011).

Little is left to be considered from Pre-Roman times from an archaoastronomical perspective. However, the hypothesis of some degree of mixture between Roman veterans and local Gallic elites (shown by texts as Strabo 4.1.11 on Vienne, personal names of Eudens as Caius Iulius Eporedirix or Caius Iulius Vercondaridubnus, or mixed city names as *Augustodunum, Augustonemeton, Augustoritum* etc.; Hamilton & Falconer 1903) indicates the possibility that both Roman and perhaps Celtic footprints could be found in architectonic elements from the time. More specifically, we want to explore the possibility that the orientation of Roman towns and sanctuaries could be linked to Roman or Gallic principles.

To test this idea, we performed in-situ measurements at several Roman towns and Gallo-Roman temples in the area (Figure 1). These were done with a Suunto professional compass with a clinometer that allows for 1/4° readings in azimuth and 1/2° readings in altitude. Evidently such reading is not the final error in azimuth as this is heavily dependent on the preservation of the remains measured. To minimize this, we have performed a number of measurements at each site. Finally, we estimate that the error in declination is nearly 3/4°. This error is used later to compute the curvigram of Roman towns in Gallia. It must be stressed that such error might translate in a 1 day error close to the equinox but in several days of uncertainty in the case of orientations close to the solstices.

We have complemented our measurements in the area with bibliographic data. Data for several sanctuaries and temples in Augusta Raurica were kindly provided by Melanie Sticker – Jantscheff. Also, data for Nyon, *Iulia Equestris* (Brunetti, Henny 2012), Martigny, *Octodurus* or *Forum Claudii*, (Wiblé 2004) and Windisch, *Vindonissa* (Trumm 2015) were obtained though satellite images complemented by orthophotographic measurements. We estimate that the errors here are larger and the data are treated accordingly.

Table 1 presents our measurements for the Roman towns. It is interesting that out of our five towns considered here *Aventicum* (Figure 2) and *Augusta Raurica* (Figure 3) do present orientations that could be related to the solstices, with dates close to winter solstice in the case of *Aventicum* and summer solstice for *Raurica*. The other three present varying orientations with apparently no systematics. However, it is interesting to note that all three, *Iulia Equestris, Forum Claudii* and *Vindonissa* present orientations that could be related to sunrise or sunset at alleged Celtic dates, although *Vindonissa* is rather doubtful. It is interesting in this sense the case of *Forum Claudii* where the southern end of the *Cardo* would be facing the nearby Alps and therefore, as it is the case in Aosta (Bertarione & Magli 2015), it would be facing

sunrise, in this case close to the beginning of February, which could be related to the setting sun in line with the *Decumanus* on dates very close to that one.

Table 1. Measurements of Roman town grids. The first column presents the Roman name, the second its present name. Third and fifth columns give the azimuth towards east and west respectably. For Augst and Matigny it is also included the measurements for the Cardo. Columns fourth and sixth give the corresponding altitudes of the horizon in those directions. Columns seventh and eighth give the geocentric declinations and finally the last two columns present the possible astronomical targets. SS stands for summer solstice, WS for winter solstice, MNL stands for Major Northern Lunastice while MSL stands for Major Southern Lunastice.

Roman Town	Present Name	A(e)	h(e)	A(w)	h(w)	δ(e)	δ(w)	Dates(e)	Dates(w)
Iulia Equestris	Nyon	1081/2	21/4	2881/2	51/4	-11.5	16.5	18Feb/24Oct	7May/6Aug
Forum Claudii	Martigny	50½ 140½	2¾ 17¾	2301/2	91/4	28.1 -16.8	-18.7	MNL 2Feb/9Nov	26Jan/16 Nov
Aventicum	Avenches	128	3	308	2	-22.7	26.25	5Jan/8Dec	
Augusta	Augst	541/2	13⁄4	2341/2	21/2	24.2	-21.3	SS	14Jan/28Nov
Raurica		1441/2	31/4	3241/2	23⁄4	-30.8	35.5	MSL?	
Vindonissa	Windisch	73	3¾	253	23/4	14	-9.5	24Apr/15Au o	24Feb/18Oct
Besontio	Besançon	1331/2	b(7)			-23		g WS	

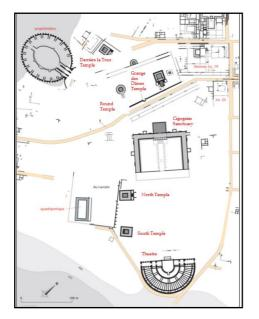


Figure 2. Temples area in Aventicum. Note the Sanctuary plus Theater combination. This is a common arrangement in the area, appearing also at Augusta Raurica and Epomanduodurum (Mandeure, France).

Table 2 includes the data for the 35 sacred structures measured at four sites, *Aventicum, Augusta Raurica, Epomanduodurum* (Mandeure, France) and *Petinesca*. This last site, near the present population of Studen is located on a forested hill near the river where several Roman structures have been identified at the sanctuary of Gumpboden (Tschumi 1953; see figure 3a). It includes the rests of several buildings and *cellae* excavated in the early twentieth century and recently restored. We could measure there seven temples and two *cellae* and a building com-

monly thought as service building. Both Aventicum and Augusta Raurica present several sacred areas, with the remains of several temples that are at odds in orientation with respect to the general layout of the Roman town. We have included those temples in Table 2. For Aventicum we measured the Forum temple, the temple Derrière la Tour, the temple of the Grange des Dîmes and the Temple du Cigognier and associated structures (Pury-Gysel 2015; Figure 2). Finally, for Augusta Raurica we could measure the main Temple and its associated theatre, the Forum Temple and the Temple of Apollo (see Figure 3b and c). Several other structures also identified as Gallo-Roman temples (Hufschmid 2008) were measured through the accurate topographic maps and compared with the data kindly provided by Melanie Sticker-Jantscheff. These are included in Table 2.

3. DISCUSSION

According to Laurence et al. (2011) when considering the ancient Roman urban grid one should consider that there was possibly no a priori plan, but a grid where the city was growing with time. In this sense, when new buildings, especially public buildings, are incorporated they do so to create an impression on the spectator. This is interesting as provides a possible explanation for the different orientation between temples and sacred precincts and the general urban grid. Interestingly, we should not expect a clear trend in the new buildings as we do seem to find in our results presented here.

It is interesting to note that while the layout of the Roman towns considered here seems to be rather canonical, with the alleged orthogonal grid and public spaces (see for instance the case of *Augusta Raurica* in Figure 3c), their orientations vary greatly (Figure 4a). While *Augusta Raurica*, *Vesontio* and *Aventicum* do present solstitial alignments, there are no equinoctial orientations. Our sample is admittedly sparse to draw general conclusions, but if we perform a comparison with the general rule discovered so far in Gallia (Figure 4b), we find that we should expect at least two towns with equinoctial orientations in our sample. Instead, we find that the orientation of *Forum Claudii*, *Iulia Equestris* and *Vindonisa* could arguably be related with Celtic start of season fests (see Table 1 and Fig. 4a).

The picture seems rather more complicated when we consider the temples, where we have a much larger sample. All temples seem to be facing the eastern part of the horizon, according with Roman and Celtic standards, with two very prominent concentrations. The first one would be for azimuths close to 72° while the other would be for orientations close to WS sunrise. It should be noted that the first is not clearly related to any Celtic festivity (but it is necessary to recognize the lacunae of our knowledge as there were certainly a lot of feasts not necessarily related to the sun extremes or the mid-season dates, see Lajoye 2009), but it rather seems more closely related to the sunrise on dates at or near April 21st, the date when it was celebrated the mythical foundation of Rome (see e.g. Scullard 1981).

Table 2. Measurements in Roman and Gallo-Roman temples, sanctuaries and related public buildings. Columns are asin Table 1, the only difference is in column two that present the structure measured. T stands for temple. WS for wintersolstice and SS for summer solstice. MNL stands for major northern lunastice, and MSL for major southern lunastice. Ab in the column of the horizon heights indicates that it was blocked.

Site	Structure	A(e)	h(e)	A(w)	h(w)	δ(e)	δ(w)	Dates(e)	Dates(w)
Epamanduodurm	Theater			2641/2	11/2		-3		13Mar/1Oct
	Temple	95	4			-0.6		19Mar/25Sep	
Aventicum	Forum Temple	128	3			-23		WS	
	T. Gr. Dîmes	112	21/2			-13.1		14Feb/28Oct	
	Theater			306	2		25.1		
	T. Cigognier	126¼	4			-20.8		16Jan/26Nov	
	T. D. de la Tour	73¾	13/4			12.1		22Apr/21Aug	
	Round T.	1113/4	21/2			-13		14Feb/28Oct	
	North T.	37¾	03/4			33			
	South T.	44¾	01/2			29		MNL	
Petinesca	Temple 1	74	3⁄4			11.1		19Abr/24Aug	
	Temple 2	77¼	1/2			8.7		12Apr/1Sep	
	Temple 3	90	1/4			-0.13		20Mar/23Sep	
	Temple 4	773/4	1/2			8.1		11Apr/2Sep	
	Temple 5	62¼	0			18		12May/1Aug	
	Temple 6	781/2	1/4			7.6		9Apr/3Sep	
	Temple 7	701/2	1/4			13		24Apr/18Aug	
	Temple 8	711/2	1/2			12.6		23Apr/20Aug	
	Temple 9	741/2	3/4			10.8		18Apr/25Aug	
	SW Gate	57¾	0	237¾	b	20.9		25May/19Jul	
	N Gate	1271/2	11/2			-23.7		WS	
	S gate	124¾	1			-22.4		WS	
	SE Building	137¼	13⁄4	47¼	13⁄4	-28.7	28.7	MSL	MNL
Aug.Raurica	Temple	731/2	11/2			12.5		23Apr/20Aug	
	Theatre			2521/2	2		-10.4	1 0	21Feb/20Oct
	Forum T.	541/2	13/4			24.2		SS	·
	t1	81	11/2			6.9		7 Apr/5 Sep	
	T1	74	11/2			11.6		20Apr/23Aug	
	T2	61	11/2			20.0		20May/23Jul	
	t3	66	11/2			16.8		7 May/6 Aug	
	T4	66	11/2			16.8		7 May/6 Aug	
	T5	73	11/2			12.3		22Apr/21Aug	
	T6	63	11/2			18.8		15May/29Jul	
	T. Apollo	74¾	(5)	245¾	1¾	13.1	-9.2	25Apr/18Aug	25Feb/17Oct
	Anfitheatre	1251/2	3	3051/2	11/4	-20.9	23.9	16Jan/26Nov	SS
	Sichelen 1	111	3			-11.9		17Feb/25Oct	
	Sichelen 2	123	5			-17.6		30Jan/12Nov	
	Sichelen 3	74½	21/4			11.8		21Apr/22Aug	



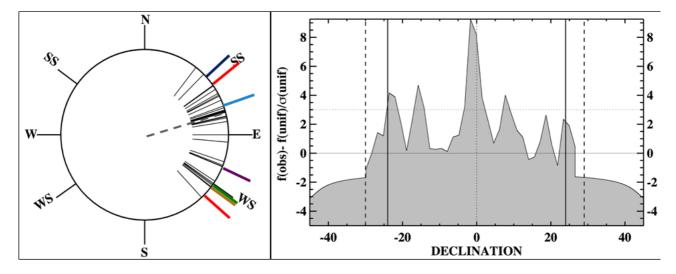
Figure 3. (a) Two of the Gallo-Roman temples at Petinesca (Studen). (b) The main temple at Augusta Raurica and the remains of two smaller buildings interpreted as Gallo-Roman temples. (c) Note the regularity of the Roman lay out of Augusta Raurica, and the skewed orientation of the main temple plus theatre complex (near centre top) and the Apollo temple (left).

These results do seem to point to an apparent paradox: while towns are clearly Roman, their orientations do not seem to follow what the rule apparently dictates. However, temples, with a clear Gallo-Roman flavour in shape and possibly in deities (Hufshmid 2011) could be facing areas of the horizon more closely related with Rome than expected. Sticker-Jatscheff (2018) argues that the orientation of these temples in Augusta Raurica could be related with the heliacal rising and the morning setting of the Pleiades and Orion, possibly personified in the name of a hill in the vicinity (Planche des Belles Filles) where these stars could be seen a few degrees above the horizon. Although this is a suggestive proposal, the basis to propose a star cult is rather scarce for the moment and should therefore be taken with caution.

Given the results found at other Roman sites both in Gallia, Hispania and Germania mentioned above, it could be safely argued that Romans did engage in different stages of negotiation with the local elites, where the local cults where somehow incorporated on how the sacred directions where considered. In this sense it is worth mentioning a statement by *Agennius Urbinus* indicating that "provincial governors normally receive no more important exhortation in their instructions than that those places which are sacred should be safeguarded" (Urbinus, *de controversiis agrorvm* 18–20).

In previous works we have argued that apart for the equinoctial (or cardinal) orientation; also, the Winter Solstice would be a characteristic orientation for Roman towns. The fact that several towns showed orientations towards Celtic mid-season feasts, especially in areas with a Celtic population substratum, seems to point in these directions of a compromise with or between the local populations. Particularly in the sample discussed here it is interesting that the three sites with the status of Colonia, namely *Augusta Raurica, Vesontio* and *Aventicum* have orientations related with the solstices, and are closer to the Roman standard, while those with a different status (either *municipium* or Roman camps) had the different orientations.

It is also interesting that the temples in general do show a subtle link with Roman orientations, through the connection with the rising on the day of the foundation of Rome. These temples of the sun are clearly a local adaptation of the Roman architecture with real sacred areas often including a theatre (Hufshmid 2011). Perhaps the builders, possibly local noblemen connected with the pre-Roman elites, wanted to express at the same time their status as Roman citizens without forgetting their Celtic roots.



Interestingly a similar case could be found at *Augus-* ta *Treverorum* (Espinosa–Espinosa et al 2016).

Figure 4. (a) Orientation diagram for the measurements given in Tables 1 and 2. The solid colour strokes outside the circle are the orientation of the Roman urban layouts, dark blue for Forum Claudii, red for Augusta Raurica (the two strokes provide the Cardo and Decumanus), light blue for Vindonissa, purple for Iulia Equestris, green for Aventicum, and gold for Vesontio. The short solid lines inside the circle are the orientation of the temples. Short dark strokes at the outside indicate the cardinal directions and the extreme positions of the sun for a zero altitude horizon and at 47° of latitude. The dashed stroke gives the orientation for sunrise at April 21st. (b) Declination curvigram for the measured Roman towns in Gallia so far.

In this sense the different orientations in Roman and Gallo-Roman sacred buildings may be a witness to a period when a compromise, negotiation, or resistance either implicit or explicit, took place between conquered and conquerors (Hingley 2005: 30-46). Interestingly, similar cases have recently been reported in the Roman towns of *Augusta Treverorum* (present day Trier, Germany, Espinosa-Espinosa et al 2016) or *Augustodum* (modern day Autun, France, García Quintela, González-García 2016). In this sense, and as argued in the introduction, if we admit that buildings relate the space with the movement through their orientation we may conclude that their orientation is not left at the mercy of randomness and therefore it has a social meaning. In this context, we argue that such meaning appears as a compromise between the old Gallic customs and the new Roman influence. Evidently, even if we propose that orientation has a cultural meaning, in no way such is completely directed or rigidly imposed but subject to the changes and tensions of the moments of social change and contact.

Finally, it is therefore useful to consider the orientation of both temples and town grids as they include information that may help the historian by providing new data to consider together with other historical, epigraphic and archaeological sources.

ACKNOWLEDGEMENTS

We thank Christine Hatz and Rolf d'Aujourd'hui for their invitation to Basel that gave us the opportunity to do the field trip to obtain the measurements presented here. The authors would especially like to thank Melanie Sticker-Jantscheff for her kindness in accompanying us on a hot summer solstice day to *Augusta Raurica* and for making her data on the Gallo-Roman temples in Raurica available to us. ACGG is a Ramón y Cajal fellow of the Spanish MINECO.

REFERENCES

Audin, A. (1949) Le tracé colonial de Lugdunum. Géocarrefour, Vol 24 (1), pp. 51–58.

- Barton, T. (1995) Augustus and Capricorn: Astrological Polyvalency and Imperial Rhetoric, *The Journal of Roman Studies*, Vol. 85, pp. 33–51.
- Bertarione, S.V. and Magli, G. (2015) Augustus' Power from the Stars and the Foundation of Augusta Praetoria Salassorum, *Cambridge Archaeological Journal*, Vol. 25 (1), pp. 1–15.
- Brunetti, C. and Henny, C. (2012) *Recherches sur l'area publica de la Colonia Iulia Equestris : les basiliques : Nyon, canton de Vaud.* Lausanne, Cahiers d'archéologie romande.

- Campbell, B. (2000) *The Writings of the Roman Land Surveyors*. Journal of Roman Studies Monograph No. 9, London, The Society for the Promotion of Roman Studies.
- Ducrey, P. (2006) Die ersten Kulturen zwischen Alpen und Jura. In *Geschichte der Schweiz und der Schweizer*, Ulrich Im Hof (ed.), Basel, Helbing und Lichtenhahn, pp. 23–108.
- Espinosa-Espinosa, D., González-García, A.C. and García Quintela, M.V. (2016) On the Orientation of Two Roman Towns in the Rhine Area. *Mediterranean Archaeology and Archaeometry*, Vol 16 (4), pp. 233– 240.
- Frei-Stolba, R. (2004) Nyon/Colonia Iulia Equestris Nouiodunum (Suisse). In Capitales éphémères. Des Capitales de cites perdent leur statut dans l'Antiquité tardive, Actes du colloque Tours 6–8 mars 2003. Tours : Fédération pour l'édition de la Revue archéologique du Centre de la France, 2004. pp. 463–466. (Supplément à la Revue archéologique du centre de la France, 25)
- Frei-Stolba, R. Bielman, A. and Lieb, H. (1999) Recherches sur les institutions de Nyon, Augst et Avenches.
 In Dondin-Payre, M. Raepsaet-Charlier, M.-T. (eds.) Cités, Municipes, Colonies. Les processus de municipalisation en Gaule et en Germanie sous le Haut Empire romain. Paris : Publications de la Sorbonne. Pp. 29–95
- García Quintela, M.V. and González-García, A. C. (2014) Le 1er août à Lugdunum sous l'empire romain: bilans et nouvelles perspectives. Revue Archéologique de l'Est, Vol. 63, 157–177.
- García Quintela, M.V. and González-García (2016) De Bibracte à Augustodunum: observations archéoastronomiques. Revue Archaeologique de l'Est. Vol. 65, 283-297.
- González-García, A.C. and Magli, G. (2015) Roman city planning and spatial organization. In *Handbook of Archaeoastronomy and Ethnoastronomy: Building bridges Between Cultures*, C.L.N. Ruggles (ed.) Cambridge, U.K., Cambridge University Press: 374–381.
- González-García, A.C., Noguera Celdrán, J. M., Belmonte Avilés, J. A., Rodríguez Antón, A., Ruiz Valderas, E., Madrid Balanza, M. J., Zamora, E. and Bonnet Casciaro, J. (2015) Orientatio ad sidera: astronomy and landscape in Qart Hadašt/Carthago Nova, *Zephyrus*, Vol. 75, 139–160.
- González-García, A.C., Rodríguez-Antón, A., Espinosa-Espinosa, D., García Quintela, M.V., Belmonte, J.A. (2018) Establishing a New Order: the orientation of Roman Towns Built at the Age of Augustus. In *The Archaeoastronomy of the Roman World*, G. Magli, E. Antonello, J.A., Belmonte and A.C. González-García (eds.) Springer, in press.
- Hingley, R. (2005) Globalizing Roman Culture. Unity, diversity and empire. New York, Routledge.
- Hamilton, H. C., Falconer, W. (1903) The Geography of Strabo. London, George Bell & Sons.
- Hannah, R., Magli, G. (2011) The Role of the Sun in the Pantheon Design and Meaning. *Numen* 58(4), pp. 486–513.
- Hufschmid, T. (2008) Die Heiligtümer von Augusta Raurica. Überlegungen zur Topographie und Interpretation. In *Topographie sacrée et rituels. Le cas d'Aventicum, capitale des Helvètes,* D. Castella and M.-F. Meylan Frause (eds.) Basel, Archéologie Suisse.
- Hufschmid, T. (2011) Aspects régionaux dans un monde impérial. In Aspects de la romanisation dans lEst de la Gaule. M. Reddé, P. Barral, F. Favory, J.-P. Guillaumet, M. Jaly, J.-Y. Marc, P. Nouvel, L. Nuninger, C. Petit (eds.). Glux-en-Glenne, Bibracte, pp.299–308.
- Laurence, R., Cleary, S. E., Sears, G. (2011) *The City in the Roman West. C. 250 BC–c. AD 250*.Cambridge, U.K., Cambridge University Press.
- Lajoye, P. (2009). A la recherche des fêtes celto-romaines : les inscriptions votives datées. In : R. Haeussler, A. King (éds.), Continuity and Innovation in Religion in the Roman West, Journal of Roman Archaeology, sup. series 67/2, pp. 131–147.
- Le Gall J. (1975), Les Romains et l'orientation solaire. *Mélanges de l'École française de Rome Antiquité*, Vol 87 (1), pp. 287–320.
- Pury-Gysel, A. (2011) Aventicum (Avenches), capital of the Helvetii: a history of research, 1985–2010. Part I. Early Roman Aventicum and its origins. *Journal Roman Archaeology* Vol. 24, pp. 7–46.
- Pury-Gysel, A. (2015) Avenches Aventicum, Hauptstadt der Helvetier. Bericht Der Römisch-Germanischen Kommission, Vol 93, pp. 107–234.
- Rodríguez-Antón, A. (2017) Cosmovisión y Urbanismo en la Roma Antigua. Orientación de Ciudades y campamentos Romanos. Unpublished Ph.D. Dissertation, Universidad de La Laguna, Spain.
- Romano, G. (2003) The Orientation of Towns and Centuriation. In A Companion to the Archaeology of the Roman Republic. E. de Rose (ed.), Oxford, Willey-Blackwell, pp. 253–267.
- Scullard, H. H. (1981) Festivals and Ceremonies of the Roman Republic. London, Thames & Hudson.

- Sticker-Jatscheff, M. (2018) A New Look at Old Temples: Augusta Raurica and its Skyscape in the First and Second Centuries AD. Journal of Skyscape Archaeology Vol. 4 (1) pp. 52-81.
- Stohler, H. (1939) Über die Orientierung der Stadtpläne von Augusta Raurica und Basilia Romana. Basler Zeitschrift für Geschichte und Altertumskunde. Vol (38) pp. 295–325.
- Tilley, C. (1996) A Phenomenology of Landscape. Oxford, Berg.
- Trumm, J. (2015) Vindonissa. Dictionnaire Historique de la Suisse. URL: <u>http://www.hls-dhs-dss.ch/textes/f/F12287.php</u>
- Tschumi, O. (1953) Urgeschichte des Kantons Bern (Alter Kantonsteil): Einfdhrung und Fundstatistik bis 1950. Bern, Hans Huber.
- Wiblé, F. (2004) Martigny/Octodurus (Suisse) In Capitales éphémères. Des Capitales de cites perdent leur statut dans l'Antiquité tardive, Actes du colloque Tours 6–8 mars 2003. Tours : Fédération pour l'édition de la Revue archéologique du Centre de la France, 2004. pp. 451–456. (Supplément à la Revue archéologique du centre de la France, 25).
- Zanker, P. (1988) The power of images in the Age of Augustus. Ann Arbor, The University of Michigan Press.