


FLORE Repository istituzionale dell'Università degli Studi di Firenze

Piranesi Prix de Rome. Project for the new Via dei Fori Imperiali in Rome

| Questa è la Versione finale referata (Post print/Accepted manuscript) della seguente pubblicazione: | | | | | |
|---------------------------------------------------------------------------------------------------------------------------|--|--|--|--|--|
| Original Citation: | | | | | |
| Piranesi Prix de Rome. Project for the new Via dei Fori Imperiali in Rome / Fabio Fabbrizzi STAMPA (2019), pp. 414- | | | | | |
| 415. | | | | | |
| | | | | | |
| | | | | | |
| Availability: | | | | | |
| This version is available at: 2158/1179302 since: 2019-11-27T17:23:53Z | | | | | |
| Publisher: | | | | | |
| DIDA Press | | | | | |
| | | | | | |
| | | | | | |
| | | | | | |
| Terms of use: | | | | | |
| Open Access | | | | | |
| La pubblicazione è resa disponibile sotto le norme e i termini della licenza di deposito, secondo quanto stabilito dalla | | | | | |
| Policy per l'accesso aperto dell'Università degli Studi di Firenze (https://www.sba.unifi.it/upload/policy-oa-2016-1.pdf) | | | | | |
| | | | | | |
| Publisher copyright claim: | | | | | |
| | | | | | |
| | | | | | |
| | | | | | |
| | | | | | |
| | | | | | |
| (Article begins on next page) | | | | | |

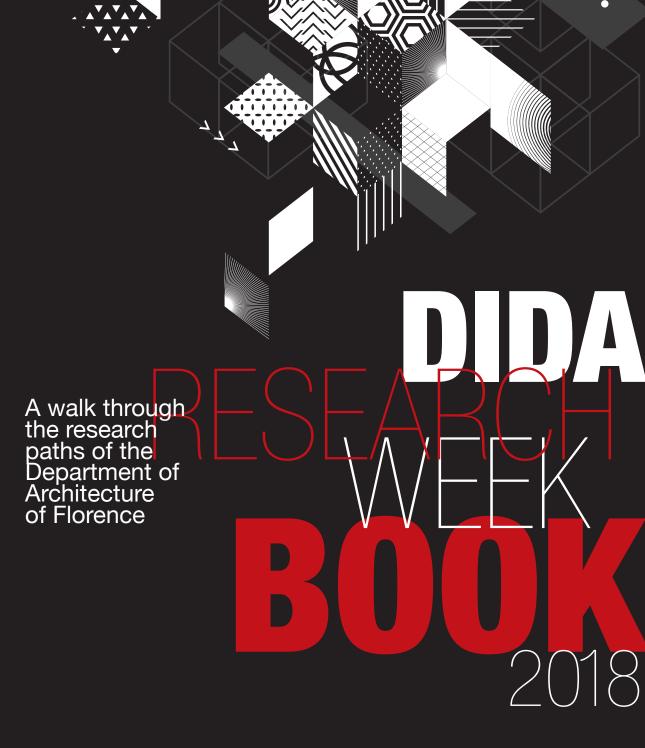




DIDA, the Department of Architecture of the University of Florence, performed an open and public analysis and evaluation of the scientific research carried out during the first five years of activity since its establishment, in order to define its research strategies, their relationship with the 2nd and 3rd cycle education, the role of experimental research and the system of labs at DIDA (DIDALABS), as well as the role of research units and interuniversity research centers.

The aim of the DIDA Research Week Book 2018 is to communicate the results of such research, in all the aspects which were carried out at DIDA during its first five years of activity.

DIDA RESEARCH WEEK BOOK 2018













A walk through the research paths of the Department of Architecture of Florence





graphic design

didacommunicationlab

Dipartimento di Architettura Università degli Studi di Firenze

Susanna Cerri Stefania Aimar Federica Giulivo Simone Spellucci





didapress

Dipartimento di Architettura Università degli Studi di Firenze via della Mattonaia, 8 Firenze 50121

© 2019 ISBN 9788833380629 Printed on pure cellulose paper Fedrigoni Arcoset










In February 2018, the Department of Architecture of the University of Florence (DIDA) promoted an open and public analysis and evaluation of the research carried out by the Department during its first five years of existence in order to define its strategy, the relationship with third and second cycle education, the role of experimental research and the DIDA-LABS laboratory system, as well as of research units and inter-university research centers.

The objective of the DIDA Research Week, through the documentation, communication and evaluation of the activites carried out by the Department in national and international research projects or in individual or exploratory projects, is an analysis and an in-depth reflection on the research activites at all levels carried out during the first five years of the Department: a wide and transparent reflection which communicates what the research carried out by DIDA is in all its different forms, calling the most qualified colleagues in Florence, Italy and abroad to discuss and to evaluate it and to contribute to the identification of future goals, strategies and actions.

The transparency strategy in scientific communication developed by the Department plays a central role not only concerning the dissemination of knowledge but above all for the effective evaluation by the entire scientific community, certainly more effective than the current assessment procedures. The increasingly international dimension of research and education requires the maximum possible transparency and accessibility of research results.

The Department's commitment to supporting scientific journals, the DIDAPress publishing, the Communication Laboratory and the first DIDA Research Week itself aims to meet this need.



DIDA RESEARCH WEEK 5 YEARS OF RESEARCH BY THE DEPARTMENT DIDA 2013-2017: AN ASSESSMENT FOR THE FUTURE PROGRAM.

19-23 February 2017

Santa Teresa, via della Mattonaia 8, 50121 Florence

Monday 19 February

Disciplinary research

Interdisciplinary and multidisciplinary research

Tuesday, February 20

Competitive research, horizon 2020, industrial research, design research, research for the third mission

Research communication, magazines and scientific publishing

Wednesday 21 February

The Ph.D. Course in Architecture

Thursday 22 February

Research, training and profession. DIDALABS, Research Units and Research Centers Applied research experiences

Round table: Research, training, profession: DIDA Open perspectives

Friday 23 February

Research, training and profession in the design area: scenarios and strategies for the design and project area

DIDA RESEARCH WEEK **BOOK 2018**




TABLE OF CONTENTS

INTRO

| DIDA Research Week. Overview of DIDA research environment from 2013 up to 2018 Saverio Mecca | 15 |
|--------------------------------------------------------------------------------------------------------------------------------|-----------------|
| Map 1 Research Map | 18 |
| DIDA RESEARCH STRATEGY A general view | |
| Projects and relations between fields of knowledge Giuseppe Lotti | 23 |
| Towards an innovative doctorate Giuseppe De Luca | 27 |
| Didalabs. Clusters and applied research Giorgio Verdiani | 31 |
| Map 2 DIDAlabs. Inside Research | 34 |
| Understanding research through communication. Concept, methodologies and tools of DRW Susanna Cerri | 37 |
| Setting Connections. Inter-university Centres Roberto Bologna, Paola Gallo | 41 |
| Map 3 Internationalisation of research | 44 |
| DIDA RESEARCH MAP 2013-2018 | 47 |
| DIDA Research Systems | 55 |
| Inter-university centres ABITA_CIST_TESIS ABITA | 57 |
| TESIS | |
| Laboratories A&P - Architecture & Project cluster Architecture and Auto-construction LAA | 97 99 |
| Prato Laboratory Laboratorioprato | |
| Technologies for the Mediterranean Area Laboratory TAM Lab | |
| Theatre Architecture Laboratory TEARC Lab | |
| Urban Design Laboratory UD | |
| AHCV - Architectural Heritage Conservation and Valorisation cluster Architectural Heritage Restoration and Conservation LARC | 113 |
| Architectural Survey Laboratory LRA architecturalsurveylab | |
| Cultural Heritage Management Laboratory CHM_Lab | |
| Heritage City Laboratory Heritage City_Lab | |
| Materials and Structures Testing Laboratory LPMS | |

| DSI - Design and Sustainable Innovation cluster Communication Laboratory didacommunicationlab | 143 |
|----------------------------------------------------------------------------------------------------------------------------------------------------------------------------------------------------------------------------------------------------------------------------------------------------------------------------------------------------------------------------------------------------------------------------------------------------------------------------------------------------------------------------------------------------------------------------------------------------------------------------------------------------------------------------------------------------------------------------------------------------------------------------------------------|-----|
| Design for Kids | |
| Italian Design for the train DIT lab | |
| Ergonomics & Design Laboratory LED | |
| Modelling Laboratory for Design LMD lab | |
| Multimedia Architecture Interaction Laboratory mailab | |
| Reverse Engineering Interaction design Rei Lab | |
| Sustainable Design Laboratory sustainabilitylab | |
| ICT - Information Communication Technologies cluster Informatic Laboratory of Architecture informaticlab - LiA | 189 |
| Cartography Laboratory LCart | |
| Photography Laboratory LfA | |
| Architectural Model Laboratory LMA | |
| Architecture Video Laboratory VI.D.A. lab | |
| TEL - Territories, Ecosystems and Landscapes cluster | 205 |
| Critical Planning & Design | |
| Laboratory of Sociological Research on Design, Architecture and Planning LabSo | |
| Landscape Design Lab | |
| Laboratory of Ecological Design of Settlements LaPEI | |
| Plans and Projects for the City and the Territory PPCT | |
| Regional Design Lab | |
| | |
| PhD Programs Architectural and Environmental Survey and Representation | 241 |
| - | 241 |
| Architectural and Environmental Survey and Representation | 241 |
| Architectural and Environmental Survey and Representation Design | 241 |
| Architectural and Environmental Survey and Representation Design History of Architecture and the City | 241 |
| Architectural and Environmental Survey and Representation Design History of Architecture and the City Landscape Architecture | 241 |
| Architectural and Environmental Survey and Representation Design History of Architecture and the City Landscape Architecture Technology of Architecture Urban and Regional Planning and Design | |
| Architectural and Environmental Survey and Representation Design History of Architecture and the City Landscape Architecture Technology of Architecture Urban and Regional Planning and Design Research Units Cities and Regions Across Local Boundaries A.VAST Area Vasta | 241 |
| Architectural and Environmental Survey and Representation Design History of Architecture and the City Landscape Architecture Technology of Architecture Urban and Regional Planning and Design Research Units Cities and Regions Across Local Boundaries A.VAST Area Vasta COmmunities REsilience CORE | |
| Architectural and Environmental Survey and Representation Design History of Architecture and the City Landscape Architecture Technology of Architecture Urban and Regional Planning and Design Research Units Cities and Regions Across Local Boundaries A.VAST Area Vasta COmmunities REsilience CORE Documentation and Management of Small Historical Settlements DM_SHS | |
| Architectural and Environmental Survey and Representation Design History of Architecture and the City Landscape Architecture Technology of Architecture Urban and Regional Planning and Design Research Units Cities and Regions Across Local Boundaries A.VAST Area Vasta COmmunities REsilience CORE Documentation and Management of Small Historical Settlements DM_SHS Exploring Landscape Architecture ELA eu.med. | |
| Architectural and Environmental Survey and Representation Design History of Architecture and the City Landscape Architecture Technology of Architecture Urban and Regional Planning and Design Research Units Cities and Regions Across Local Boundaries A.VAST Area Vasta COmmunities REsilience CORE Documentation and Management of Small Historical Settlements DM_SHS Exploring Landscape Architecture ELA eu.med. Florence Accessibility Lab FAL | |
| Architectural and Environmental Survey and Representation Design History of Architecture and the City Landscape Architecture Technology of Architecture Urban and Regional Planning and Design Research Units Cities and Regions Across Local Boundaries A.VAST Area Vasta COmmunities REsilience CORE Documentation and Management of Small Historical Settlements DM_SHS Exploring Landscape Architecture ELA eu.med. Florence Accessibility Lab FAL Heritage and Euro-Mediterranean Design Dar_Med | |
| Architectural and Environmental Survey and Representation Design History of Architecture and the City Landscape Architecture Technology of Architecture Urban and Regional Planning and Design Research Units Cities and Regions Across Local Boundaries A.VAST Area Vasta COmmunities REsilience CORE Documentation and Management of Small Historical Settlements DM_SHS Exploring Landscape Architecture ELA eu.med. Florence Accessibility Lab FAL Heritage and Euro-Mediterranean Design Dar_Med International Group on Urban and Architecture Design INTEGRO_UAD | |
| Architectural and Environmental Survey and Representation Design History of Architecture and the City Landscape Architecture Technology of Architecture Urban and Regional Planning and Design Research Units Cities and Regions Across Local Boundaries A.VAST Area Vasta COmmunities REsilience CORE Documentation and Management of Small Historical Settlements DM_SHS Exploring Landscape Architecture ELA eu.med. Florence Accessibility Lab FAL Heritage and Euro-Mediterranean Design Dar_Med | |
| Architectural and Environmental Survey and Representation Design History of Architecture and the City Landscape Architecture Technology of Architecture Urban and Regional Planning and Design Research Units Cities and Regions Across Local Boundaries A.VAST Area Vasta COmmunities REsilience CORE Documentation and Management of Small Historical Settlements DM_SHS Exploring Landscape Architecture ELA eu.med. Florence Accessibility Lab FAL Heritage and Euro-Mediterranean Design Dar_Med International Group on Urban and Architecture Design INTEGRO_UAD | |
| Architectural and Environmental Survey and Representation Design History of Architecture and the City Landscape Architecture Technology of Architecture Urban and Regional Planning and Design Research Units Cities and Regions Across Local Boundaries A.VAST Area Vasta COmmunities REsilience CORE Documentation and Management of Small Historical Settlements DM_SHS Exploring Landscape Architecture ELA eu.med. Florence Accessibility Lab FAL Heritage and Euro-Mediterranean Design Dar_Med International Group on Urban and Architecture Design INTEGRO_UAD Landscape, Cultural Heritage. Project PPCP | |
| Architectural and Environmental Survey and Representation Design History of Architecture and the City Landscape Architecture Technology of Architecture Urban and Regional Planning and Design Research Units Cities and Regions Across Local Boundaries A.VAST Area Vasta COmmunities REsilience CORE Documentation and Management of Small Historical Settlements DM_SHS Exploring Landscape Architecture ELA eu.med. Florence Accessibility Lab FAL Heritage and Euro-Mediterranean Design Dar_Med International Group on Urban and Architecture Design INTEGRO_UAD Landscape, Cultural Heritage. Project PPcP Local and Indigenous Knowledge Systems and Innovation INN-LINK-S | |
| Architectural and Environmental Survey and Representation Design History of Architecture and the City Landscape Architecture Technology of Architecture Urban and Regional Planning and Design Research Units Cities and Regions Across Local Boundaries A.VAST Area Vasta COmmunities REsilience CORE Documentation and Management of Small Historical Settlements DM_SHS Exploring Landscape Architecture ELA eu.med. Florence Accessibility Lab FAL Heritage and Euro-Mediterranean Design Dar_Med International Group on Urban and Architecture Design INTEGRO_UAD Landscape, Cultural Heritage. Project PPCP Local and Indigenous Knowledge Systems and Innovation INN-LINK-S Projects on Environment, Cities and Territories in the South ProjECTS | |

| Scientific Journals | 345 |
|-------------------------------------------------------------|------------|
| Firenze Architettura | |
| Contesti | |
| Territori | |
| Scienze del Territorio | |
| Opus Incertum | |
| Ri-Vista | |
| DIDA Research Programs A&P - Architecture & Project | 359 363 |
| Archtecture & Project | 346 |
| Architecture a Project | 340 |
| AHCV - Architectural Heritage Conservation and Valorisation | 485 |
| Architectural and Environmental Survey and Representation | 486 |
| Conservation of Architecture and Cultural Heritage | 572 |
| History of Architecture and the City | 604 |
| Materials and Structures | 648 |
| | |
| DSI - Design and Sustainable Innovation | 697 |
| Design | 698 |
| Technologies of Architecture | 714 |
| TEL - Territories, Ecosystems and Landscapes | 745 |
| Landscape Architecture | 746 |
| Urban and Regional Planning and Design | 752 |



Piranesi Prix de Rome Project for the new Via dei Fori Imperiali in Rome

Mentioned Project

UNIFI DIDA

Scientific Coordinator and Project Eablio Eabbrizzi

Research Group

Andrea Ricci Cecilia M. R. Luschi Laura Aiello Fabiola Gorgieri Nico Fedi Paolo Oliveri Michele Coppola Roberto Sabelli Francesco Alberti Giacomo Tempesta

Collaborators

Giacomo Martinis Alessandro Menghana Luca Pasqualotti Francesco Rappelli Domenico Rivetti Beatrice Stefanini Alessandra Venturoli Alessandra Vezzi

Paredes Pedrosa Arquitectos

Coordinator Ignacio G. Pedrosa

Ignacio G. Pedrosa

Research Group Angela G. De Paredes Avaro Rabano Clemence Eichner Roberto Lebrero Luis Gallego

Alfonso G. Gaite Collaborators

Vicente Bellosta Edoardo Solito

Consultants

Alessandra Muntoni | History of Architecture Marcello Barbanera | Archaeology Francesca Cremasco | Light Designing Richard Ingersoll | History of Art The main idea of this project proposal is rethinking the actual area of Fori Imperiali, from a simple archaeological portion to a part of the city that needs to be revitalised.

For this reason, the interested area is supposed to be brought back to its condition of an urban portion, permeable to fluxes that come from the surrounding city. The entire archaeological level is thought as a "stone garden", no longer just enjoyed visually from above, thanks to the recovery of the unitary character and the orthogonal geometry of the Forum.

To underline the unitary wholeness of the structure and the various archaeological episodes in the Forum, currently Via dei Fori Imperiali and via Alessandrina are eliminated. However, in order not to lose its historical memory, new temporary structures will be dislocated along the traces of the Forums; their different heights will enhance the presence/absence of via dei Fori Imperiali without blocking the direct view from Piazza Venezia to the Colosseum.

Pursuing the idea of a "stone garden", the Forums will be accessible from the street level and all the fragments, now scattered in a romantic configuration, will be reallocated in specific structure that we can denominate "archaeological cabinets".

These entities, realized with removable metal structures and grill surfaces that protect and safeguard, classify and show the stone fragments dislocated on the site, and will be positioned on the outer limit of each Forum, reiterating the geometry and integrating with the archaeological existences.

A new abstracted geometrical structure indicates the Auditorium di Adriano in Madonna di Loreto's place. The central space is made by a temporary textile-similar covering, realised with zinc elements organized in a catenary; this structure enhances the idea of "object inside the object".

A nodal point for the entire project is located among the wall of Basilica di Massenzio and the wall that sustains the Velia hill. Here, the interventions build the connection between the city and the system of Fori, the Roman and the Imperial ones, providing a new pavilion for expositions that links together the metro station access, the archaeological area and hosts the Forma Urbis, the ancient stone plant of Rome.

At the street level, in the area between Basilica di Massenzio and the new museum, the access to Fori Imperiali will be guaranteed thanks to a ramp, meanwhile, another ramp traces the external semi-circular wall of Basilica di Massenzio and leads to the internal space of the Basilica, resulting in new access to Foro Romano.



L. Basso Peressut, P.F. Caliari (edited by), *Piranesi Prix de Rome, Progetti per la nuova via dei fori imperiali*, AION EDIZIONI 2017. (ISBN 978-88-98262-48-9)



