# **Gulf Research Reports**

Volume 3 | Issue 1

January 1970

An Investigation of the Fish Population Within the Inland Waters of Horn Island, Mississippi, A Barrier Island in the Northern Gulf of Mexico

James S. Franks Gulf Coast Research Laboratory

DOI: 10.18785/grr.0301.01

Follow this and additional works at: http://aquila.usm.edu/gcr



Part of the Marine Biology Commons

# Recommended Citation

Franks, J. S. 1970. An Investigation of the Fish Population Within the Inland Waters of Horn Island, Mississippi, A Barrier Island in the Northern Gulf of Mexico. Gulf Research Reports 3 (1): 3-104. Retrieved from http://aquila.usm.edu/gcr/vol3/iss1/1

This Article is brought to you for free and open access by The Aquila Digital Community. It has been accepted for inclusion in Gulf and Caribbean  $Research \ by \ an \ authorized \ editor \ of \ The \ Aquila \ Digital \ Community. \ For \ more \ information, \ please \ contact \ Joshua. Cromwell@usm.edu.$ 

# AN INVESTIGATION OF THE FISH POPULATION

### WITHIN THE

INLAND WATERS OF HORN ISLAND, MISSISSIPPI, a barrier island in the northern Gulf of Mexico\*

by

James S. Franks

Gulf Coast Research Laboratory

\* A modification of a thesis submitted to the Graduate school of the University of Mississippi in partial fulfillment of the requirements for the degree of Master of Science.

#### **ABSTRACT**

An investigation to ascertain the species composition and the relative abundance of the fish population within the inland waters of Horn Island, Mississippi, a member of the offshore barrier island chain, was made from August 1965 to September 1966, and 69 species representing 58 genera and 35 families were encountered. In respect to the fishes certain biological and physical factors were noted.

Forty-nine collecting stations were established on the island, and these were categorized according to the nature of their appearance and location. A salinity range from fresh to 29.9 ppt. was recorded for the sampled bodies of water, with the high salinity areas being under the influence of Mississippi Sound waters. Fishes with both marine and brackish water affinities were collected. Euryhaline species were taken from both fresh water and water which was approaching fresh; however, no true fresh water fishes were obtained.

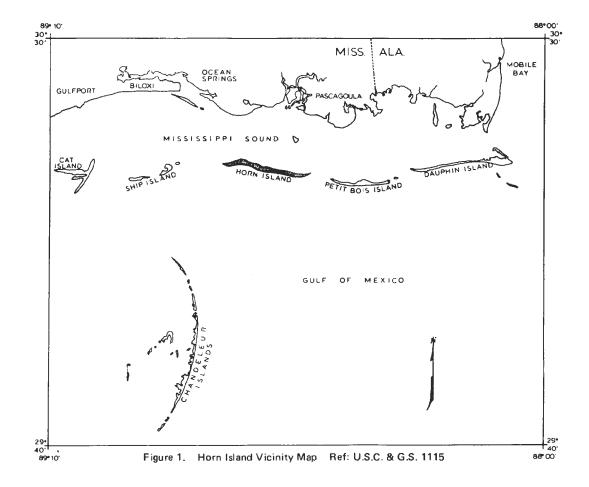
Members of the Atherinidae, Cyprinodontidae, and Poeciliidae (Menidia beryllina, Cyprinodon variegatus, Fundulus similis, Gambusia affinnis, and Poecilia latipinna) contributed most conspicuously to the fish population. Other families which were encountered formed somewhat less conspicuous elements in the population. The killifishes and poeciliids are capable of completing their life histories in the majority of examined areas, and these species contributed most obviously to the permanent occupancy of the inland waters due to their established resident breeding populations.

### INTRODUCTION

The coast of Mississippi and part of the Alabama coast are partially separated from the Gulf of Mexico by a chain of barrier islands named Dauphin, Petit Bois, Horn, Ship, and Cat (Figure 1). The body of water, Mississippi Sound, lying between the mainland and the insular group extends some eighty miles from Mobile Bay, Alabama to Grand Isle, Louisiana and is ten miles across at the widest point. The average depth of the Sound is about seven feet at mean low tide. Moore (1961) presents a descriptive account of the Mississippi Sound area.

Most of Mississippi Sound is within the "Fertile Fisheries Cres-

...



cent" (Gunter 1963) and is supplied with fresh water which flows from three major rivers, the Pearl on the west and the Pascagoula and Alabama on the east. Fresh water via several drainage systems also enters the Sound through Biloxi Bay and Bay St. Louis. The brackish nature of the Sound is caused by high salinity water from the Gulf flowing through the island passes and mixing with the drainage of the rivers. The salinity may fluctuate in accordance with periods of heavy, little, or no rainfall. The climate is rather humid and warm in nature with the exception of occasional winters during which sub-freezing temperatures are often experienced.

The present study is concerned with one of the barrier islands, Horn Island, and the fishes which inhabit the ecologically distinct habitat there. The study was conceived following a discussion with Dr. E. Avery Richmond who, after being stationed with the U. S. Army in 1944 and 1945 on Horn Island, prepared a list of the fauna and flora of the island, as well as presenting some interesting historical accounts. In Richmond's (1962) faunal list the fishes given are those species commonly found in waters surrounding the island. Numerous contributions dealing with the flora and certain groups of animals on the island have been made; however, work concerning the fishes, with the exception of Fowler (1931) and Mr. J. Y. Christmas (personal communication), is lacking. A permit allowing the writer to work on the island was obtained from the Department of the Interior - Gulf Island National Wildlife Refuges, Biloxi, Mississippi. A total of 41 collecting trips was made to the island: 16 visits from August 1965 to January 1966 and 25 visits from June 1966 to September 1966.

The primary objectives of the investigation were to ascertain what species compose the fish population in the waters on the island and to determine their relative abundance; concurrently, observations on certain ecological factors affecting the fishes were made. During the course of the work, information which was considered relative to the life histories of the species was gathered. The study furnishes some interesting species-salinity relationships and presents occurrences of certain fishes which have been infrequently reported from waters bordering Mississippi.

#### **PHYSIOGRAPHY**

Horn Island lies practically parallel to the mainland with its center in Latitude 30°14′ and Longitude 88°40′. The island is bordered by Horn Island Pass and Dog Keys Pass on the east and west, respectively. The island is some twelve miles long and is approximately three-fourths mile across at the widest point. Foxworth et al. (1962) report the length of the island as being fourteen miles in 1944 and further add that the eastern two miles have been removed by storm action in the last several years. Foxworth et al. (1962) note that only a small degree of movement or extension of the island has occurred since 1929, and aerial photographs give indications of a "southward shift of the treeless, west one-fourth of the island."

Several theories concerning the formation of the barrier islands in the Mississippi Sound area have been proposed. Price (1954) presented several interesting accounts dealing with the formation of barrier islands in general from previous submarine bars by the action of elevated sea levels, such as during hurricane conditions and states:

The inference is strong that in each case, a preexisting submarine bar was built higher during a hurricane, so that during the storm it bore the same height relation to the elevated storm sea level as it had formerly borne to the normal level of the Gulf. The bar emerged as a barrier island after the subsidence of the temporarily high sea levels.

Price (1954) remarked on a particular view contending that a barrier island is a feature of an emergent shoreline and states that in his opinion "the great development of active barrier islands on the Gulf coast does not---tell a story of permanent or semipermanent sea level change, or mark either a submergent or emergent shoreline condition." Marion (1951) reported that all of the offshore islands and bars in the Mississippi Sound area were formed due to the deposition of sand by waves and currents, the sand then being "heaped into dunes by winds." The age of Horn Island is estimated to be about six thousand years (Moore 1961).

The factors contributing to the formation on the island of lagoons, ponds, pools, tidal channels, and drainage ditches appear to be numer-

ous. One idea which is outstanding contends that the bodies of water are believed to have been created during storm conditions. For the purpose of the present study a lagoon is considered to be a large body of water several feet in depth. Lagoons are generally surrounded by dense vegetation and may support submerged acquatics. A more descriptive account of lagoons as well as the other bodies of water examined during the course of the study is presented later in the text.

Several lagoons are surrounded by large dunes, and according to Priddy (1964) the presence of a sparse pine forest supported by these dunes indicates an existence of hundreds of years. Priddy noted that presumably the lagoons "were originally huge tide-pools created during severe storm conditions. They are usually situated closer to the Sound because of the progressive growth of the island shoreline Gulfward."

Ponds were probably formed during hurricanes; however, hurricanes are of irregular occurrence and several years may pass without one. A pond shall be defined as a small to medium sized, relatively shallow, murky body of water which may be adjacent or distal to any of the lagoons. Ponds may or may not support vegetation.

Pools, considered in this study to be the smallest bodies of water, were rather clear and shallow. The pools may have originated during storms or may be the result of abnormally high tides during periods of relatively calm conditions. Heavy rainfall is responsible for the formation of some pools. Rainfall on the island is reported to vary from 50 to 70 inches annually (Pessin and Burleigh 1941).

Drainage ditches are either former drainage channels for previously existing inland bodies of water or passages through which hurricane flood waters have flowed. A build-up of the beach front finally led to separation of the majority of ditches from the outer waters, and only one is now influenced by tidal action.

On occasions when hurricanes harass the Mississippi Gulf Coast, the barrier islands generally receive the brunt of the blow. Hurricane Betsy arrived at Grand Isle, Louisiana shortly after nine o'clock PM C.S.T. on September 9, 1965. Extremely high winds from this storm hit Mississippi after midnight, and weather stations in the central part

of the state recorded winds between seventy-five and eighty-five per hour. Tides were at least ten to twelve feet over most of the area from Grand Isle to the Mississippi Coast, and rainfall was recorded as ranging from one to six inches.

é

Following Betsy both ground and aerial observations were made on several areas of the island, and it was obvious that storm tides had invaded certain pre-existing bodies of water. Infiltrating flood waters undoubtedly altered both the physical and biological aspects of established aquatic environments. Large recently formed bodies of water were not seen, and therefore, it was concluded that the majority of the waters now present on the island are either the result of numerous storms and flood waters or a few tremendous, devastating hurricanes which unleashed their full force directly on the island.

It is assumed that the majority of resident species of fish have gained access to the inland marshes by means of tidal channels and during periods of elevated storm seas which flowed over the island.

#### MATERIALS AND METHODS

Two vessels, a twenty-two foot fiberglass hull powered by a one hundred and fifty horsepower inboard motor with stern drive and a sixteen foot fiberglass hull powered by a thirty-five horsepower outboard motor, were employed in reaching the island.

All collections were made during daylight hours. Specimens were collected in seines, trammel nets, a cast net, and a brail net. The seines (three) were of twelve, twenty-two, and thirty foot lengths; each having a depth of four feet and a mesh of one-third inch, stretched. The trammel nets (two) were of one hundred and fifty and fifty foot lengths; each with a depth of four feet. The mesh of both nets was one and three-quarters inches, stretched. The cast net and brail net were eight and six feet long, respectively. Both nets were constructed with a one inch mesh, stretched.

Collections were made at designated stations until the writer believed the areas had been sufficiently sampled. Seines were pulled in a manner which was most advantageous at each station and were useful in collecting fishes of various sizes. The seines were carried out several yards, extended parallel to the bank of the waters being sampled, and then pulled landward. Quite often circumstances prevented this type of seining procedure, such as submerged obstructions and extremely soft, muddy bottoms. This required adjustments in seining in accordance with the situation at hand.

Fishes of moderate to large sizes were captured in trammel nets. The nets were found to be extremely useful at some stations and quite impractical at others. The depth of the water and the nature of the bottom were major factors considered in determining the use of the nets. Trammel nets were usually placed in a manner allowing both ends to reach the same bank. Occasionally an area under investigation was small enough to permit stretching of a net the entire width of the body of water. The usual methods of exciting the fishes such as striking the sides of the skiff, "drumming", and speeding around the net in the skiff were found to be effective in bringing about an entanglement of the fishes. Trammel nets were "set" from a twelve foot aluminum skiff powered by a five and one-half horsepower motor. The skiff was either towed behind or lashed astern the vessel used in reaching the island. Upon going ashore the skiff, motor, nets, and other necessary gear were carried overland to the designated collecting site.

The brail and cast nets were of use in collecting fishes which were adept at avoiding the seines and which were occasionally in waters over bottoms too soft for seining activities.

Specimens were placed in 10 per cent formalin following capture and were identified, counted, measured, and weighed in the laboratory. Occasionally captured fishes were too large to be preserved and brought to the laboratory, and all necessary observations on these specimens were conducted in the field.

Measurements on fishes were made by employing either measuring boards or measuring sticks. Total lengths (from the tip of the snout to the tip of the longest caudal fin ray) and standard length (from the tip of the snout to the posterior edge of the hypural plate) were taken with few exceptions on all fishes collected. All measurements were recorded in millimeters (mm.), and the writer has presented the measurements in this form unless otherwise stated.

The majority of fishes were dried by blotting, and weight determinations were then made by means of a Top Loading Precision Mettler Balance. Large fishes were weighed on heavy-weight scales. Weights were noted to the nearest one-tenth gram and have been reported as such unless stated differently.

The stomachs of several specimens were examined, and this information is related in a species account. Gonadal examinations were not made during the present study.

Several specimens were deposited in the museum of the Gulf Coast Research Laboratory; however, the majority of collected fishes form a portion of the writer's personal collection.

Water samples were taken at all stations during every collecting period. Salinity in parts per thousand was later determined in the laboratory by means of a hydrometer. The abbreviation ppt. is largely used throughout this work rather than parts per thousand.

Temperatures, air and water, were read to the nearest tenth of a degree (Celsius) from a mercury thermometer. The majority of areas examined were rather shallow, and only a top water reading was taken with the thermometer being placed just below the surface. During periods of extended collecting, temperature readings were frequently taken.

Types of vegetation, condition of the bottom, turbidity of the water, the state of the tide and effect (if any), and hours of collecting (AM or PM) were noted during each collecting session.

#### **STATIONS**

An effort was made to sample all bodies of water on the island and to make as many collections as deemed necessary at each place. This resulted in specimens being acquired through 194 net hauls. Adjustments in collecting methods were made in accordance with the nature of the area under consideration.

Forty-nine collecting stations were established (Figure 2), and the nature of each warrants classification under one of six major categories.

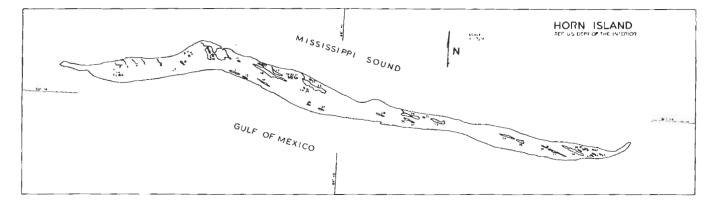


Figure 2. Horn Island Collecting Stations

Each station is characterized in detail in table 1, and the following discussion summarizes the principal lineaments of each major category.

# Tidal lagoon which is permanently connected with Mississippi Sound

Only one lagoon, station 10 (Figure 3), was placed in this category. A short, tidal channel, some seventy feet long and thirty feet wide, permitted exchange of tidal waters from Mississippi Sound and the lagoon. The receding waters of ebb tide flowed quite rapidly through the channel, and at this time fishes were seldom observed moving either with the outgoing tide or against the current.

During the present study salinities in the lagoon ranged from 23.0 to 29.9 ppt. Water temperatures ranged from 18.4 to 31.0 C.

Oyster-grass, Spartina alterniflora, broom-grass, Andropogon sp., and black rush, Juncus roemarianus, were the most conspicuous forms of vegetation bordering the lagoon. Thick growths of widgeon-grass or ditch-grass, Ruppia maritima, existed for some distance offshore and during high tide were practically submerged. Algae was the prominent form of vegetation within the tidal channel. Strands of sea oats, Uniola paniculata, were observed on bordering sand dunes.

The bottom ranged from hard sand near the banks of the lagoon to extremely soft, black mud in the center.

Fishes were collected both in the deeper areas of the lagoon and in the surrounding marsh. During high tide flooding of the marsh was often observed. A most interesting variety of fishes was collected from the lagoon, and it may be noted that prominent in both numbers and regular appearance were *Cyprinodon variegatus*, *Fundulus similis*, *Gambusia affinis*, *Lucania parva*, *Poecilia latipinna*, and *Menidia beryllina*. Of notable interest was the capture of a young lemon shark, *Negaprion brevirostris*.

An artesian well constantly supplies fresh water to the northwest section of the lagoon.



Figure 3. An aerial view of station 10, the tidal lagoon which is permanently connected with Mississippi Sound (in foreground). The Gulf of Mexico is shown uppermost.

# Lagoons and ponds which are usually connected with Mississippi Sound during high tide by means of tidal channels

Lagoons and ponds in this category are temporarily influenced by Mississippi Sound during high tide by means of channels or water courses which wind through the marshes and terminate on the Sound beach (Figure 4). Of course abnormal storm tides also overflow into these areas. Channels varied in length from 150 to 200 feet (front point of connection with Mississippi Sound to the inland lagoon or pond). During low tide a strip of beach usually five to fifteen feet in width separated the channels from the Sound. None of the waters in this category or in any category connected with the Gulf of Mexico on the south shore of the island.

Lagoons appeared to be only slightly affected by tidal changes; however, several ponds either became entirely drained or retained water measuring only several inches in depth during low tide. Ponds which were not completely drained were often observed to be quite active with fishes. At other times such ponds appeared to be practically devoid of fishes, an observation which was supported by poor catches. The latter suggests either an outward movement of fishes with the ebbing tide or an invasion of the surrounding marshlands.

Salinities in the lagoons and ponds ranged from 20.0 to 27.0 ppt., and water temperatures ranged from 21.7 to 32.5°C.

The majority of areas examined were surrounded by *Juncus* roemerianus, Spartina alterniflora, Andropogon sp., Scirpus sp. and quite often saw-grass, Caldium jamaicensis. Ectocarpus sp. was collected on several occasions.

Bottoms in this category were quite similar, being composed primarily of soft, thick mud mixed with a small quantity of sand.

The fishes most prominent in these waters were Cyprinodon variegatus, Fundulus grandis, Fundulus similis, Gambusia affinis, Poecilia latipinna, and Menidia beryllina. Collections made during high, ebbing, and low tides proved to vary only slightly in the catches.



Figure 4. An aerial view of a section of the island (westward direction). Mississippi Sound is to the right and the Gulf of Mexico is to the left. Station 23, a tidal lagoon, is shown in the lower right.



Figure 5 An aerial view of Station 38, a landlocked lagoon which is located on the gast en of the island. Mississippi Sound is shown in the foreground, and the Gulf of Mexic and Petit Bois Island (ie) in the background.



Figure 6. An aerial view of station 33, a landlocked tagoon near the center of the island. Tall pinetrees line the Sound beach (uppermost).



Figure 7. An aerial view of the "potholes" (station 1a, 1b, 1c, and 1d from left to right). A portion of the Gulf beach is shown uppermost.

# Lagoons and ponds which are isolated except during abnormally high tides

Landlocked bodies of water are considered to be permanent features on the island, and only periodically are they affected by outside waters during maximum storm tides (Figures 5, 6 and 7).

Within this category four small ponds, designated as stations la, lb, lc, and ld (Figure 7), which are located in a marsh near the west end of the island were of considerable interest. The so-called "pot holes" were formed by igniting a mixture of ammonium nitrate and diesel fuel, and the dimensions of these areas are given in table 1. The purpose of forming the small water holes was in an attempt to attract water fowl to the area. The project was conducted by the Gulf Island National Wildlife Refuges. The blasting occurred in April 1966, and shortly thereafter the holes were filled with water and supported fishes which presumably infiltrated from the surrounding marsh.

The salinity range for waters in this category was from 0.6 to 27.1 ppt. The temperature range was from 18.4 to 33.5°C.

Vegetation consisted primarily of Spartina alterniflora and Juncus roemerianus. The majority of areas examined were brackish and scattered growths of Ruppia maritima were frequently observed. Caldium jamaicense and nearby clumps of rosemary, Ceratiola ericoides, were often noted.

Characteristic bottoms were either of hard sand or extremely soft mud which would rarely support human weight, and in many areas walking was entirely impossible. The bottoms were usually quite thick with decayed organic material and the odor of hydrogen sulfide gas was often quite noticeable.

These enclosed waters were inhabited by a large variety of fishes and yielded some of the most interesting catches such as *Alutera schoepfi*, *Lepisosteus spatula*, *Megalops atlanticus*, *Sciaenops ocellatus*, and *Sphyraena barracuda*. Numerous other species were collected, and of these cyprinodonts and poeciliids were most prominent from the standpoint of both numbers and regular appearance.

Alligators, Alligator mississippiensis, were encountered occasionally, and cottonmouth moccasins, Agkistrodon piscivorus, were quite abundant at several ponds.

#### Pools formed by receding hurricane waters

In this category pools were located either near the shoreline of the island or some distance inland in an area through which receding hurricane flood waters had flowed. Shortly after the passing of Hurricane Betsy several pools were discovered on the Gulf beach of the island. This area was previously devoid of any such pools.

Fishes inhabiting the pools were species which probably were swept seaward as flood waters receded from the inland marshes and bodies of water. At this time fishes concentrated in small, shallow pools such as those examined on the Gulf beach. Due to their juxtaposition all sampled pools were considered as composing one station, 7.

The salinity and temperature readings obtained from all pools were identical; these being 24.8 ppt. and 32.5°C., respectively.

Three species of fish, *Eleotris pisonis, Evorthodus lyricus,* and *Lucania parva*, were taken from the pools.

#### **Ditches**

Located on the western two miles of the island and near Mississippi Sound are five elongate, rather narrow bodies of water which are designated as ditches. One ditch, station 3, is usually connected with the Sound during high tide (Figure 8); however, the remaining four are separated from the Sound by approximately twenty-five feet of beach. It is assumed that all of the ditches may at times become open to the Sound, and at a later time again become isolated. Adverse weather conditions would tend to be the influencing agent in this case.

The five ditches were similar in maximum depth, three to four feet, and were bordered by rather high banks. The ditches ranged from twenty-five to one hundred yards in length and varied from four




Figure 8. An aerial view of station 3, a ditch which is open to Mississippi Sound during high tide.

to twelve feet in width. A winding nature was characteristic of all ditches, and each was terminated inland near the center of the island, usually becoming confluent with adjacent marshes.

Salinities ranged from 5.0 to 29.0 ppt.; however, the four land-locked ditches had a mean salinity of 6.6 ppt. The relatively high reading of 29.0 ppt. was obtained from the drainiage ditch which was influenced by Mississippi Sound during high tide. Temperatures ranged from 14.1 to  $31.5^{\circ}$  C.

All ditches were similar in bottom composition which was primarily a mixture of sand and soft mud.

The most conspicuous forms of vegetation lining the banks of each ditch were *Juncus roemerianus*, arrow-grass, *Sagittaria sp.*, and *Spartina alterniflora*. *Ectocarpus* was the only algal form noted.

Cyprinodonts and poeciliids were most abundant in numbers and were the most regularly encountered species. *Mugil curema, Mugil cephalus,* and *Menidia beryllina* were somewhat consistently taken. Other species were collected less often and were not found in appreciable numbers.

Several alligators, *Alligator mississippiensis*, were observed on several occasions.

#### Temporary rainwater pools

During periods of heavy rainfall temporary pools measuring several inches in depth were formed on many areas of the island. The freshwater pools were generally small and were usually situated near or among strands of slash pine, *Pinus elliotii*. The pools were notably subject to rapid evaporation and absorption, leaving no discernible indications of their former existence.

Upon examination of two such pools, stations 9a and 9b, *Gambusia affinis* and *Lucania parva* were the only species collected. The fishes presumably gained entrance into the pools from nearby marshes.

î

TABLE 1 STATION INFORMATION

#### TIDAL LAGOON PERMANENTLY CONNECTED WITH MISSISSIPPI SOUND

STATION	MAXIMUM DIAMETERS	MAXIMUM DEPTH	BOTTOM COMPOSITION		TATION ED SHORE	SALINIT RANGE	Y (ppt.) MEAN	WATE TEMPERA RANGE	TURE	NUMBER OF VISITS	NUMBER OF SPECIES COLLECTED	NUMBER OF SPECIMENS COLLECTED	PERCENTAGE OF TOTAL CATCH AT EACH STATION FOR MOST ABUNDANT SPECIES
10	1,350′x3,000′	6.0'	Mud & Sand	Patches of Ruppia, Ectocarpus	Juncus, Spartina, Scirpus, Andropogon, Nearby stran of Uniola	23.0-29.9 ds	9 26.8	18.4-31.0	26.8	6	40	6,688	P. latipinna 24,3 M. beryllina 18,5 G. affinis 17,8 F. similis 14,0 C. variogatus 11,9 C. variogatus 11,9
			ι	AGOONS AN	D PONOȘ WHI	CH ARE	USUALI	Y CONNECT	ED WIT	H MISSISSIP	PI		
				SOUNI	D DURING HI	SH TIDE	BY MEA	NS OF TIDA	L CHAN	INELS			
17	180'x600'	5.0′	Mud and Sand	Patches of Ruppia	Spartina .	7.5	7.5	29.2-31,0	30.1	1	13	184	L. parva 47.3 P. latipinna 18.5
23	600'x3,000'	4.0′	Mud and Sand	Patches of Ruppia Ectocarpus	Juncus Spartina, Scirpus, Andropogon	23.0-27	D 25.6	26.9-32.5	30.6	4	17	6,018	F. simitis 21.2 M. beryllina 21.2 G. affinis 19.8 C. variegatus 19.2 P. latipinna 17,1
29	180'x2,000'	4.0'	Mud and Sand	Strands of Ruppia, Ectocarpus	Juncus, Spartina	22.	7 22.7	21.7-22.2	21.9	1	13	194	M. beryllina 82.5 F. similis 5.2
				L	AGOON AND F	ONDS W	HICH AI	RE ISOLATE	DEXCE	PT			
					DURIN	G ABNO	RMALLY	HIGH TIDE	S				
1A	15'x25'	3.0'	Sand	None	Juneus Spartina	1.7	1.7	32.7	32.7	1	8	58	P. latipinna 49,1 C. variegatus 20.8
18	12'x20'	3.0′	Sand	None	Juncus Spartina	1.7	1.7	32.7	32.7	1	8	115	P. latipinna 67,8 C. variegatus 27,3
1C	15'x 15'	3.0*	Sand	None	Juneus Spartina	1.7	1.7	32.8	32.8	1	8	50	P. latipinna 30.9 C. variegatus 27.3
1D	12'x 12'	2.0	Sand	None	Juneus Spartina	1.7	1.7	32.8	32.8	1	8	69	P. latipinna 39,0 C. variegatus 22,0
8	30'x150'	4.0'	Thick, black mud	Patches of of Rupia	Juneus, Spartina, Typha, Nearby strands of Uniola	3.9	3.9	26.9	26.9	1	3	34	F. similis 82.4 C. variegatus 14.7
11	180'x240'	5.0′	Thick, black mud	None	Juncus, Spartina, Nearby Cladius	5.1 m	5.1	33.0	33.0	1	9	115	M. beryllina 91.7 F. grandis 14.0 M. cephalus 14.0
12	120'x650'	4.0*	Mud and Sand	None	Juncus Spartina	7.2	7.2	18.9-20.8	19.9	1	10	21	P. latipinna 28.6 F. similis 23.8
13	120'x300'	6.0"	Mud and Sand	Small patches of Ruppia	Juncus Spartina	12.1	12,1	20.0	20.0	1	6	145	M. beryllina 91.7

STATION	MAXIMUM DIAMETERS	MAXIMUM DEPTH	BOTTOM COMPOSITION	VEGETA SUBMERGE	ATION D SHORE	SALINITY RANGE M	(ppt.) MEAN	WATER TEMPERAT RANGE MI	URE EAN	NUMBER OF VISITS	NUMBER OF SPECIES COLLECTED	NUMBER OF SPECIMENS COLLECTED	PERCENTAGE OF TOTAL CATCH AT EACH STATION FOR MOST ABUNDANT SPECIES
14	150'x660'	4.0′	Mud and Sand	Small patches of Ruppia	Juncus Spartina	9.3	9.3	20.8-21.4	21.1	1	8	140	L. parva 52.8 C. variegatus 19.3
15	75'x150'	2.5*	Thick, black mud	None	Sagittaria, Spartina, Nearby Cladium	2.2	2.2	33.3-33.5	33.4	1	9	139	L. parva 47.3 P. latipinna 18.5
16	30'x 100'	4.0′	Sand and soft, black mud	Ectocarpus	Spartina, nearby Cladium	20.0-26.9	23.3	26.5-30.5	28.2	2	10	255	F. similis 40.4 C. variegatus 23.9 A. xenica 19.2
18	450'x500'	6.0′	Mud and sand	Strands of Ruppia, Ectocarpus	Spartina	7.0-13.3	9.5	29,4-32.0	31.2	3	22	6,299	P. latipinna 24.9 M. beryllina 21.9 G. affinis 17.5 E. similis 17.2 C. variegatus 16.5
19	100'x 180'	1.5'	Mud and Sand	Patches of Ruppia	Spartina	15.1	15.1	29.1-30.0	29.6	1	7	183	F. similis 33.3 A. xenica 22.4 C. variegatus 20.2 P. latipinna 18.0
20	140'x200'	2.0′	Mud and Sand	Patches of Ruppia	Spartina	15.1	15.1	30.4	30.4	,	5	157	C. variegatus 33.1 P. latipinna 31.2 F. similis 25.5
21	150'x250'	2.0'	Sand	Patches of Ruppia	Spartina	14.3	14.3	30.7-32.6	31.7	1	4	146	P. latipinna 50.0 C. variegatus 32.9
22	5'x5'	8.0′	Mud and sand	None	Juncus, Spartina	16.5	16.5	27.1	27.1	1	4	95	A. xenica 57.9 C. variegatus 38.9
24	100'x 150'	1.5′	Sand and soft, black mud	None	Juncus, Spartina	4.6	4.6	30.3	30.3	1	5	180	C. variegatus 40.0 P. latipinna 35.0
25	75'x 150'	1.5'	Sand and soft, black mud	None	Nearby Cladium	4.8	4.8	30.5	30.5	1	4	196	P. latipinna 72,4 C. veriegatus 15,8
26	45'x300'	3.5′	Mud and Sand	None	Spartina	13.1	13.1	29.1-31.3	30.0	1	2	38	G. affinis 78.9 F. similis 21.1
27	100'x450'	3.0′	Mud end sand	None	Spartina	12.4	12.4	31.8	31.8	1	3	41	G. affinis 56.1 M. beryllina 34.1
28	130'x750'	3.0′	Mud and send	Patches of Ruppia	Juncus, Spartina	3.0	3.0	29.4-30.8	30.1	1	5	80	P. latipinna 43.8 M. beryllina 27.5
30	150'x525'	2.0′	Mud and sand	Patches of Ruppia	Juncus, Spartina	2.6	2.6	21.0	21.0	1	4	37	M. beryllina 45.9 F. similis 29.7
31	75'x 200'	1.5*	Mud and send	Patches of Ruppin	Juncus, Spartina	2.1	2.1	21.1	21.1	1	4	38	M, beryllina 44.7 F, similis 44.7
32	75'x 180'	8.0"	Mud and Sand	None	Juncus, Spartina	11.3	11.3	21.2	21,2	1	4	44	P. latipinna 52.3 M. beryllina 22.7
33	240'x 1,400'	6.5'	Sand and soft, black mud	Strands of Ruppia Ectocarpus	Juncus, Spartina, Sagittaria	0.6	0.6	31.8-32.5	32.2	1	9	499	P. latipinna 59.1 G. affinis 14.4 C. variegatus 10.4 L. parva 10.0

STATION	MAXIMUM DIAMETERS	MAXIMUM DEPTH	BOTTOM COMPOSITION	VEGETA SUBMERGED	TION SA SHORE R	LINITY ANGE	( [ppt.) MEAN	WATER TEMPERAT RANGE M	URE EAN	NUMBER OF VISITS	NUMBER OF SPECIES COLLECTED	NUMBER OF SPECIMENS COLLECTED	PERCENTAGE OF TOTAL CATCH AT EACH STATION FOR MOST ABUNDANT SPECIES
34	180'x400'	2.5'	Sand and soft, black mud	Strands of Ruppia	Juneus, Sagittaria, Spartina	19	.0 19.0	29.1-31,0	30.	1 1	8	133	L. perva 77,4 C. variegatus 10,5
35	250'x750'	2,5	Sand and soft, black mud	Strands of Ruppia	Juneus, Spartina, Sagitteria	18	3 18.3	31.7-32.0	31.9	9 1	9	152	M. beryllina 39,5 L. parva 27.6
36	200.×600.	3.0'	Sand and soft, black mud	None	Juneus, Spartina	10	8 10.8	31.0-31.5	31.3	3 1	6	197	C. variegatus 45,7 P. fatipinna 20,8
371	185'x3,200'	3.5'	Sand and soft, black mud	None	Juneus, Spertina	11	0 11,0	31.6-31.8	31.7	7 1	7	254	C. variegatus 48,6 M. beryllina 25,3
38	250'x2,300'	6.5'	Sand and soft, black mud	Numerous Patches of Ruppia	Juneus, Spartina	17.1-18	0 17.6	18.4-32.5	25.3	3 2	30	566	C. variegatus 48.6 M. beryllina 25.3
39	30'x100'	1.0'	Sand and soft, black mud	None	Juncus, Spertina Nearby clump of Ceratiola		5 21.5	21.0	21.0	) 1	6	830	G. aftinis 54.9 P. latipinna 32.9 C. variegatus 10.6
40	30'x100'	1.0′	Sand and soft, black mud	None	Juneus, Spartina, Nearby clums of Ceratiola		1 27.1	18.5	18.5	5 1	5	566	G. affinis 60.8 P. latipinne 28.4
41	30'x75'	2.0*	Sand and soft, black mud	None	Juneus, Spartina, Naarby clump of Ceratiola		1 27.1	18.5	18.5	<b>1</b>	3	157	C. variegatus 52.9 G. affinis 35.7
42	25'x60'	1.0′	Sand and soft, black mud	None	Juncus Spartina, Nearby clump of Ceratiola		5 22,5	19,0	19.0	1	4	282	P. letipinne 78,7 C. variegatus 19,1
43	35'x60'	1.0′	Sand and soft, black mud	None	Juneus, Spertina, Nearby clump of Ceratiola		5 21.6	20.8	20.8	1	4	433	L, parva 55.0 P. latipinna 41.6
44	60'x90'	2.0*	Sand and soft, black mud	None	Juneus, Sparting Nearby clump of Ceratiola		0 27.0	21.0	21.0	1	4	1,084	L. parva 53.8 P. latipinne 40.1
4 45	25'x60'	2.0′	Send and soft, black med	None	Juncus, Spartina, Nearby clump of Ceraticle		5 22.5	20.5	20.5	1	3	559	L. parva 95.9 M. beryllina 2.3
				POOLS F	ORMED OURI	NG REC	EDING	HURRICANE	WATE	RS			
7	2'x8'	4.0"	Mud and sand	None I	None	24.6	24.8	32.5	32.6	1	3	55	L. parva 76.4 E. pisonis 14.5

F v<sub>F</sub>

26

Table 1 (continued)

STATION	MAXIMUM DIAMETERS	MAXIMUM DEPTH	BOTTOM COMPOSITION	VEGET, SUBMERGE		SALINITY RANGE I		WATER TEMPERAT RANGE M	URE	NUMBER OF VISITS	NUMBER OF SPECIES COLLECTED	NUMBER OF SPECIMENS COLLECTED	PERCENTAGE OF TOTAL CATCH AT EACH STATION FOR MOST ABUNDANT SPECIES
2	8'x300'	3.0′	Mud and Sand	Patches of Ruppia	Juneus, Spartina, Sagittaria	5.0-9.1	6.6	16.5-31.5	22.6	3	11	244	C. variegatus 48.4 M. beryllina 18.4 M. cephalus 10.7
3	5'x 180'	3.5′	Sand	None	Juncus (old strands)	5.3	5.3	14.1	14.1	1	6	73	M. curema 43.6 P. latipinna 28.8 M. beryllina 23.3
4	5'x 180'	3.0′	Mud and sand	Masses of Ectocarpus	Juncus (old strands)	5.2-13.1	9.2	16.0-20.5	18.3	2	8	321	M. cephalus 93.5
5	10'x200'	4.0'	Sand	Patches of Ruppia, Ectocarpus	Juncus (old strands)	29.0	29.0	26.5	26.5	1	8	198	M. Beryllina 82.8 F. similis 10.6
6	10'×85'	3.0′	Sand	Patches of Ruppia, Ectocarpus	Juncus (old strands)	5.5	5.5	30.0	30.0	1	7	175	P. latipinna 62.9 C. variegatus 25.1
					TEMPO	RARY RA	INWAT	ER POOLS					
9A	15'x25'	3.0"	Sand	None	Nearby Ceratiola and Pinus	-Fre	sh-	28.6	28.6	1	2	24	G. affinis 58.3 L. perve 41.7
98	6'x 15'	3.0"	Sand	None	Nearby Ceratiole and Pinus	-Fre	sh-	28.7	28.7	1	2	35	G. affinis 48.5 L. perva 51.5

#### **HYDROGRAPHY**

The present study was conducted only during the fall, winter, and summer; therefore, temperature readings for an entire year were not obtained. Wide fluctuations in water temperatures were noted for the periods during which the temperature data were recorded (table 2). This was to be expected in shallow waters such as those examined in the present investigation.

Water temperatures closely followed air temperatures. During periods of declining air temperatures a noticeable drop in water temperatures was also observed. The same relationship was noted during a rise in air temperatures with the water becoming warmer. Data show that with only one exception, in July, the air temperature was somewhat higher than that of the water.

December, January, and February are the cold months in the waters of the bays and shallow Gulf with January being the coldest for all bodies of water (Gunter, 1945). The lowest water temperatures recorded during the present study were in late December (14.1 $^{\circ}$ C.) and in early January (16.0 $^{\circ}$ C.). The highest water temperatures were observed in early June (33.0 $^{\circ}$ C.) and in late July (33.5 $^{\circ}$ C.).

#### Salinity

During this study the waters examined ranged from fresh to 29.9 ppt. Table 3 shows all dates of collecting, and the salinity of the water for the station under investigation. Rainwater ponds account for the presence of fresh water. In Mississippi Sound there is usually a gradient from low salinity in the bays to a relatively high salinity in the passes between the barrier islands. The majority of high salinity waters encountered were those of tidal lagoons into which water from Mississippi Sound has access through tidal channels. Salinities of the tidal lagoons were noted to be highest during late fall and lowest during the summer which appears to be in agreement with an observation on the Sound waters by Moore (1961).

A wide range, 0.6 to 27.1 ppt., was noted for the landlocked bodies of water. Hypersalinity was expected for several areas due to evaporation; however, such was not the case. Fresh water is supplied

to many landlocked areas from artesian wells, several of which were observed by the writer. In addition rainfall also affects the salinity. In the area of study the annual rainfall is generally evenly distributed; however, occasionally harsh tropical disturbances in the Gulf of Mexico instigate an increase in rainfall. In several areas where topography permitted, seepage was probably an important factor in maintaining moderate salinities.

TABLE 2

NUMBER OF READINGS, RANGE, AND MEAN WATER TEMPERATURES

(DEGREES C.) RECORDED FOR STATIONS DURING EACH COLLECTION PERIOD

DATE		STATIONS	NUMBER OF READINGS	RANGE	MEAN
August September October October October October November November November November November November	18 22 12 19 22 27 2 4 11 17 19 21	10 10 16 5, 7, 8 9a, 9b 22, 23 29 20 - 32 39 - 45 38 13, 14	3 4 2 3 2 2 3 3 7 3 3 2 2 2 3 2 2 2 2 3 2 2 2 2	29.3 - 31.0 28.2 - 28.9 26.5 - 26.9 26.5 - 32.5 28.6 - 28.7 26.9 - 27.1 21.7 - 22.2 21.0 - 21.2 18.5 - 21.0 18.4 - 18.9 20.0 - 21.4 18.9 - 20.8	30.3 28.6 26.7 28.6 28.7 27.0 21.9 21.1 19.9 18.7 20.7
November November December	24 26 22	2, 4 10 2, 3	2 3 2	20.0 - 20.5 18.4 - 19.0 14.1 - 16.5	20.3 18.7 15.3
1966 January June June June June June June July July July July July July July July	10 9 15 17 20 24 2 4 6 11 19 21 23 25 26 27 29 30	4 10 16, 18 2 23 24,25 10 26, 27 11 28 23 6 17 19, 20 21 1a, 1b, 1c, 1d 15 18	1 3 4 1 3 2 4 4 1 2 3 1 2 4 2 4 2 4 2 4 2 2	16.0 25.1 - 26.0 29.9 - 31.5 31.5 31.1 - 32.0 30.3 - 30.5 27.0 - 28.0 29.1 - 31.8 33.0 29.4 - 30.8 28.6 - 31.0 30.0 29.2 - 31.0 29.1 - 30.4 30.7 - 32.6 32.7 - 32.8 33.3 - 33.5 31.8 - 32.0	25.6 30.8 31.6 30.4 27.6 30.3  30.1 29.7  30.1 29.8 31.7 32.8 33.4 31.9

TABLE 2 (continued)

		NUMBER OF		
	STATIONS	READI <b>NGS</b>	RANGE	MEAN
2	10	3	28.9 - 30.0	29.5
9	1a	1	29.5	
15	18	2	29.4 - 31.0	30.2
20	23	2	31.6 - 32.5	32.1
23	33	2	31.8 - 32.5	32.2
26	34, 35	4	29.1 - 32.0	30.9
29	36, 37	4	31,0 - 31,8	31.5
1	38	3	31.3 - 32.5	32.0
	9 15 20 23 26	2 10 9 1a 15 18 20 23 23 33 26 34, 35 29 36, 37	STATIONS READINGS  2 10 3 9 1a 1 15 18 2 20 23 2 23 33 2 26 34,35 4 29 36,37 4	STATIONS         READINGS         RANGE           2         10         3         28.9 - 30.0           9         1a         1         29.5           15         18         2         29.4 - 31.0           20         23         2         31.6 - 32.5           23         33         2         31.8 - 32.5           26         34, 35         4         29.1 - 32.0           29         36, 37         4         31.0 - 31.8

TABLE 3

# SALINITIES RECORDED FOR STATIONS DURING EACH COLLECTION PERIOD

1965       August     18     10     28.3       September     22     10     29.0       October     12     16     20.0, 23.0       October     19     5     29.0       October     19     7     24.8	
August       18       10       28.3         September       22       10       29.0         October       12       16       20.0, 23.0         October       19       5       29.0	
September         22         10         29.0           October         12         16         20.0, 23.0           October         19         5         29.0	
October     12     16     20.0, 23.0       October     19     5     29.0	
	*
7 24.9	
October 19 7 24.8	
October 19 8 3.9	
October 22 9a Fresh	
October 22 9b Fresh	
October 27 22 23.0	
October 27 23 16.5	
November 2 29 22.7	
November 4 30 2.6	
November 4 31 2.1	
November 4 32 11.3	
November 11 39 21.5	
November 11 40 27.1	
November 11 41 27.1	
November 11 42 22.5	
November 11 43 21.5	
November 11 44 27.0	
November 11 45 22.5	
November 17 38 17.1	
November 19 13 12.1	
November 19 14 9.3	
November 21 12 7.2	
November 24 2 9.1	
November 24 4 13.1	
November 26 10 29.9	
December         22         2         5.0           December         22         3         5.3	
December 22 3 5.3	
1966	
January 10 4 5.2	
June 9 10 23.0	
June 15 16 24.8, 26.9	<b>)</b> *

TABLE 3 (continued)

DATE		STATION	SALINITY (ppt.)
June	15	18	13.3
June	17	2	5.6
June	20	23	27.0
June	24	24	4.6
June	24	25	4.8
July	2	10	26.0
July	4	26	13,1
July	4	27	12.4
<b>J</b> uly	6	11	5,1
July	11	28	3.0
July	19	23	26.4
July	21	6	5.5
July	23	17	7.5
July	25	19	15.1
July	26	21	14.3
July	27	1a	1.7
July	27	1b	1.7
July	27	1c	1.7
July	27	1d	1.7
July	29	15	2.2
July	30	18	7.0
August	2	10	24.5
August	9	1a	1.7
August	15	18	8.1
August	20	23	26.1
August	23	33	0.6
August	26	34	19,0
August	26	35	18.3
August	29	36	10.8
August	29	37	11,0
September	1	38	18.0

On October 12, 1965 and June 15, 1966 two salinities were recorded for station 16. The first reading corresponds to the inland pond and the second to an associated ditch line.

## ANNOTATED LIST OF SPECIES

A total of 69 species representing 58 genera and 35 families was collected, and a systematic account of the fishes was prepared. For species which were taken in abundance a catch record table follows the individual species discussion. The entire data are given within the body of the species account for the less abundant species.

Class Chondrichthyes

**Order Squaliformes** 

Family Carcharhinidae - Requiem sharks

#### Negaprion brevirostris (Poey). Lemon shark

One small female *N. brevirostris* was captured in a trammel net in July 1966 at station 10 in three feet of water. This catch apparently constitutes the first record of *N. brevirostris* from the Mississippi Sound area. The shark measured 925 mm. in total length and weighed 4,535.9 gms. (ten pounds). The temperature and salinity of the water were 28.0° C. and 26.0 ppt., respectively.

At the time of capture the tide was falling and water was leaving the shallow lagoon by means of the tidal channel. The shark could possibly have been feeding, since at the instant of capture several croakers, *Micropogon undulatus*, mullet, *Mugil cephalus*, and spot *Leiostomus xanthurus*, also became ensnared in the net. The shark's stomach was not examined, but unidentifiable material was regurgitated shortly after capture. Springer (1950) noted that most data indicate the lemon shark's (especially the young) preference for shallow water, and "it seems probable that its presence in or over deep water is transitory. "Gunter (1945) reported one lemon shark which measured 64.5 cm. in length, and added that the specimen was the first lemon shark recorded from Texas waters.

The small shark taken by the writer was probably born in early spring, Clark and von Schmidt (1965) examined seventy-five lemon sharks, and their records indicated that mating activity reaches a peak in the spring in Florida. They reported that in May the catches of both sexes increased greatly, and from this they surmised that "this increase may be due to three factors; the gathering of males and non-gravid females for mating; the arrival of near term gravid females ready to release their young in shallow waters; and increased fishing in 1962 and 1963 at this time of the year for this species ... "Springer (1938) obtained two young lemon sharks, measuring 624 and 630 mm. in length, with open umbilical scars and noted that an increase in length of 100 mm. in the first month is probably normal. Casey (1964) gave the size at birth as being about 25 inches.

Family Sphyrnidae - Hammerhead sharks

Sphyrna tiburo (Linnaeus). Bonnethead shark

One small, male bonnethead shark measuring 360.0 mm. in total length and weighing 172.2 gms. was collected in early August 1966.

The specimen was captured in a trammel net at station 10. At the time of capture the temperature and salinity were 30.0°C. and 24.5 ppt. respectively.

Clark and von Schmidt (1965) noted that this species may have a continuous mating season, or mating may occur during spring and fall. Hoese and Moore (1958) presented information on foetal young of *S. tiburo* and on five very young specimens which were collected during the latter part of August. These specimens ranged from 342 to 369 mm. in length and were "recently born as the stomachs were still empty and the intestine still contained meconium." From this information it is surmised that the specimen taken by the writer was of recent birth.

#### Order Rajiformes

Family Dasyatidae - Stingrays

Dasyatis sabina (LeSueur). Stingaree

î

Three stingarees were taken by seining. One specimen was collected in October 1965 at station 16. The fish measured 213 mm. in disc width and 574 mm. in total length and weighed 411.6 gms. The temperature was 26.5° C., and the salinity was 23.0 ppt. Two stingarees were captured in June 1966 at station 18. The specimens measured 116 and 129 mm. in disc width and 322 and 347 mm. in total length and weighed 70.4 and 97.2 gms., respectively. The temperature was 31.5° C., and the salinity was 13.3 ppt.

Gunter (1938) recorded this species up rivers as far as two hundred miles. Gunter (1942) categorized this fish as euryhaline, and remarked that *D. sabina* is the most abundant member of this genus in the shallow waters on the northern Gulf of Mexico.

Class Osteichthyes

Order Semionotiformes

Family Lepisosteidae - Gars

### Lepisosteus oculatus (Winchell). Spotted gar

One spotted gar was taken in a trammel net at station 33 in August 1966. The specimen measured 504 mm. in total length and weighed 721.0 gms. The temperature and salinity at the time of capture were 32.5°C. and 0.6 ppt., respectively. Gunter (1945) said this species only ventures into waters of low salinity. Suttkus (1963) noted that this species of gar does not invade brackish or marine waters as much as either the alligator or longnose gars.

Lepisosteus oculatus and the Florida gar are the least tolerant of saline conditions. Gunter and Knapp (1951) compared the salinity ranges of all four species of gars.

It may be surmised that the gar reached the island during a period when the surface waters of Mississippi Sound were of a rather low salinity. Apparently high waters enabled the fish to gain entrance into station 33.

### Lepisosteus spatulus Lacépède. Alligator gar

Nineteen specimens were taken during the present study, and in addition to the individuals collected several alligator gars were observed surfacing as well as escaping trammel nets.

Catch data are given in table 1, and measurements are in total length only. *Lepisosteus spatula* was taken at temperatures ranging from 29.2 to 32.5° C. and salinities ranging from 0.6 to 18.0 ppt. Salinity and temperature data are not available for a single specimen collected in March 1966. Gunter (1945) noted that apparently the alligator gar, a euryhaline species, prefers low salinity waters.

Stomachs of several specimens were examined and were found to contain the blue crab. *Callinectes sapidus*, as well as varying quantities of unidentifiable material.

TABLE 1 - Lepisosteus spatula

Date	Station	No of Specimens	Total Length (cm)	Weight (kg)	Water Temperature*	Salinity (ppt)
1966						
March	15	1	36.9	0.9		
July 2	3 17	1	67.2	0.5	29.2	7.5
Aug 23	3 33	11	75.3-139.5	4.5-27.2	31.8	0.6
Sept 1	38	6	88.0-130.0	9.0-19.9	32.5	18.0
					Mean Salinity	6.8

<sup>\*</sup>Water Temperatures are presented in Degrees Celsius.

#### Order Clupeiformes

Family Elopidae - Tenpounders and Tarpons

Elops saurus Linnaeus. Tenpounder

Two specimens were captured in trammel nets. One fish measuring 234 mm. in standard length and 288 mm. in total length and weighing 126.0 gms. was taken at station 29 in November 1965. The temperature and salinity were 21.9°C. and 22.7 ppt., respectively. The second specimen was taken at station 18 in July 1966 and measured 253 mm. in standard length and 306 mm. in total length and weighed 215.2 gms. the temperature was 32.0°C., and the salinity was 7.0 ppt.

Megalops atlanticus Valenciennes. Tarpon

The tarpon is reportedly not as prevalent in Mississippi waters. particularly Mississippi Sound, as it was several years ago. Whether this in actuality is due to its absence or a decline in fishing for this species is debatable.

Two small tarpon were taken during the present study; both from land-locked ponds. The first specimen was collected in a seine haul at station 43 in November 1965. The fish measured 30 mm. in standard length, 37 mm. in total length and weighed 0.2 gm. The temperature and salinity were 20.8° C. and 21.5 ppt., respectively.

The possibility that the young fish reached the pond during the flood waters of Hurricane Betsy (September 1965) may be considered, since this presumably was the first period of high water in that vicinity of the island for some time. The odor of hydrogen sulfide gas was quite

evident following the disturbance of the pond bottom by seining procedures.

A second specimen was captured at station 1a in early August 1966. The fish measured 208 mm. in standard length, 255 mm. in total length, and weighed 172.0 gms. The temperature was 29.5°C., and the salinity was 1.7 ppt.

Family Clupeidae - Herrings

Alosa chrysochloris (Rafinesque). Skipjack herring

A single young fish measuring 25 mm. in a standard length, 31 mm. in total length, and weighing 0.3 gm. was collected at station 10 in September 1965. The temperature was 28.9°C., and the salinity was 29.0 ppt.

Dorosoma petenense (Günter). Threadfin herring

One *D. petenense* was taken in a trammel net at station 38 in November 1965. The fish measured 117 mm. in standard length and 145 mm. in total length and weighed 33.7 gms. The temperature and salinity were 18.9° C. and 17.1 ppt., respectively.

Harengula pensacolae Goode and Bean. Scaled sardine

Five specimens were collected. Two fish measuring 40 and 42 mm. in standard length and 49 and 52 mm. in total length and weighing 1.5 and 1.8 gms., respectively, were collected in August 1965 at station 10. Temperatures ranged from 30.6 to 31.0°C., and the salinity was 28.3 ppt. Three specimens ranging from 50 to 68 mm. in standard length, from 62 to 85 mm. in total length, and from 1.9 to 5.5 gms. in weight were taken in November 1965 at station 38. The temperature and salinity were 18.7°C. and 17.1 ppt., respectively.

Rivas (1950), in a revision of the genus, stated that as far as can be determined *Harengula pensacolae*" ... is the only species of *Harengula* inhabiting the Gulf Coast of the United States."

### Family Engraulidae - Anchovies

Anchoa hepsetus (Linnaeus). Striped anchovy

Two hundred and fifty-three specimens were taken during the present study, and catch data are presented in table 2.

All fish were collected at salinities ranging from 17.1 to 27.6 ppt. Gunter and Hall (1963) reported that *A. hepsetus* is generally found at much higher salinities than *A. mitchilli*, the bay anchovy. Gunter and Hall (1963) also noted that one group of six fish was collected at a "salinity of 1.0, which is the lowest salinity at which the species has been reported." During the present study the mean salinity was 27.8 ppt.

Gunter (1945) reported males and females with developing gonads and well developed gonads in April and May, respectively, and noted that in June 1941 individuals ranging from 33 to 43 mm. in length were collected. Gunter and Hall (1963) collected the smallest fish (23-30 mm.) in October and January from the St. Lucie estuary in Florida.

**TABLE 2 - Anchoa hepsetus** 

Date	Sta	tion	No. of Specimens	Standard Length (mm.)	Total Length (mm.)	Weight (gm.)	Water Temperature	Salinity (ppt.)
1965								
Aug 1	8	10	230	22-51	27-62	0,2-1.5	30.6	28.4
Sept	22	10	1	78	87	4.5	28.9	29.0
Nov	17	38	7	46-55	55-63	1.4-1.6	18.7	17.1
1966								
June	9	10	2	38-52	46-62	1.2-1.7	26.0	23.0
Aug	2	10	13	30-58	37-68	0.6-1.5	30.0	24.5
							Mean Salinit	v 27.8

Water Temperatures are presented in Degrees Celsius.

Anchoa mitchilli (Valenciennes). Bay anchovy

Thirty-one bay anchovies were collected, and catch data are presented in table 3.

Gunter (1945) found this species to be abundant in Texas waters

and reported that it was more common in the bays than in the shallow Gulf.

During the present study fish were taken at salinities ranging from 7.0 to 29.0 ppt. The mean salinity was 27.3 ppt. Gunter (1945) found more fish at salinities less than 5.0 ppt. and remarked that this species is known to be euryhaline. Kilby (1955) reported specimens collected at salinities ranging from 6.2 to 37.6 ppt., and found anchovies to be more abundant in areas of high salinities at Cedar Key. Gunter and Hall (1965) collected 1,176 fish (16-88 mm.) at seine stations in the Caloo-sahatchee estuary in Florida at salinities ranging from 0.14 to 28.4 and noted that the majority of the specimens were taken at salinities less than 1.0. Gunter and Hall (1963) noted that small fish were taken at low, intermediate, and high salinities and concluded that salinity was a minor factor in determining the distribution of this species.

Gunter (1945) reported indications of an extended breeding season, probably from spring to fall. Reid (1954) collected a female in June with mature ovaries. Kilby (1955) found anchovies from 16 to 19 mm. in length in June, July, and October, and remarked that this indicated either two breeding seasons or an extended one. One specimen collected by the writer in September measured 22 mm. in total length.

TABLE 3 - Anchoa mitchilli

Date	Sta	ition	No. of Specimens	Standard Length (mm.)	Total Length (mm.)	Weight (gm.)	Water Temperature	Salinity (ppt.)
1965								
Sept 2	22	10	29	18-32	22-45	0.1-0.3	28.2-28.7	29.0
Nov	17	38	1	56	67	1.7	18. <b>9</b>	17.1
1966								
July	23	17	1	48	57	1.5	31.0	7.5
July	30	18	1	73	86	2.1	31.8	7.0
							Mean Salinit	y 27.3

Water Temperatures are presented in Degrees Celsius.

Order Iniomi

Family Synodontidae - Lizardfishes

#### Synodus foetens (Linnaeus), Lizardfish

A total of five specimens ranging from 60 to 135 mm. in standard length and from 3.6 to 22.4 gms. in weight was taken during the present study, and catch data are presented in table 4. All specimens were collected at relatively high salinities. Kilby (1955) stated, "obviously the fish is not a marsh inhabitant."

Gunter (1945), Reid (1954), and Kilby (1955) reported indications of a spring spawning season for this species. There are also indications of summer and fall spawning periods (Springer and Woodburn, 1963; Gunter and Hall, 1963).

TABLE 4 - Synodus foetens

Date	Station	No. Of Specimens	Standard Length (mm.)	Total Length (mm.)	Weight (gm.)	Water Temperature	Salinity (ppt.)
1965 Aug 18 Oct 2		2 1	60-135 107	70-156 121	3.6-22.4 9.4	30.6 27.1	28.3 23.6
<b>1966</b> June	9 10	2	78-106	88-125	7.1-9.5	25.7 Mean Salinit	23.0 v 25.2

Water Temperatures are presented in Degrees Celsius.

# Order Cypriniformes

# Family Ariidae - Marine catfishes

Galeichthys felis (Linnaeus). Hardhead catfish

Only fourteen specimens were collected, and catch data are presented in table 5. This euryhaline species was taken at salinities ranging from 17.1 to 29.0 ppt.

Gunter (1945) found a breeding season in Texas waters from June to July with the young being liberated in August. Reid (1954) reported breeding to be probably in May and June in the Cedar Key area. Very small fish were collected in May from the Caloosahatchee in Florida, and at this time ripe and spent females were encountered as well (Gunter and Hall 1965).

Gunter (1947) remarked on various breeding habits in G. felis and also discussed certain aspects of ovarian eggs. Gunter (1945) noted the presence of a micropyle in ovarian eggs and described the long plugs of hyaline, non-functional eggs which were attached opposite the micropyle to the functional ovarian eggs. It was suggested (Gunter 1947) that the non-functional eggs may serve as food material for the male preceding the long non-feeding period during oral gestation.

Ward (1957) reported the spawning season in the Biloxi Bay, Mississippi area to be from the first week of May through the first week of August, and discussed at some length the reproduction and early embryology of this species.

TABLE 5 - Galeichthys felis

Date	Sta	ation	No, of Specimens	Standard Length (mm.)	Total Length (mm.)	Weight (gm.)	Water Temperature	Salinity (ppt.)
1965 Sept 2 Nov		10 38	10 1	110-122 174	133-145 208	21.0-32.0 99.9	28.4-28.9 18.9	29.0 17.1
<b>1966</b> Aug	26	34	3	55-118	70-145	3.2-27.2	30.8-31.7	19.0
							Mean Salinit	y 26.0

Water Temperatures are presented in Degrees Celsius.

#### Order Synentognathi

# Family Belonidae - Neddlefishes

Strongylura marina (Walbaum). Needlefish

One S. marina was seined from the channel at station 10 in June 1966. The specimen measured 93 mm. in standard length and 99 mm. in total length and weighed 13.7 gms. The temperature was 25.1°C.

A second specimen was also collected by seining in August 1966. The fish measured 224 mm. in standard length and 243 mm. in total

length and weighed 17.0 gms. The temperature at the time of capture was  $28.9^{\circ}$  C.

This species is considered to be euryhaline (Gunter 1942; Berry and Rivas 1962). The June specimen was taken from waters with a salinity of 23.0 ppt., and the specimen collected in August was taken at a salinity of 24.5 ppt.

Strongylura marina has often been recorded as S. timucu (Berry and Rivas 1962).

Family Hemiramphidae - halgbeaks

Hyporhamphus unifasciatus (Ranzani). Halfbeaks

One specimen measuring 161 mm. in standard length and 170 mm. in total length and weighing 17.1 gms. was encountered in the tidal channel at station 23 in June 1966. The temperature and salinity were 32.0° C. and 27.0 ppt., respectively.

Schools of this species were observed on several occasions in the tidal channel at station 10. Seining proved to be unfruitful due to the swift, evasive manner of the creatures. Kilby (1955) states, "undoubtedly these fish are among those forms most successful at avoiding nets. They take flight at the slightest disturbance... ." The present specimen fortunately was captured by casting a six foot brail net from the channel's edge.

Order Cyprinodontiformes

Family Cyprinodontidae - Killifishes

Adinia xenica (Jordan and Gilbert). Diamond killifish

Two hundred and nine specimens were taken during the present study. Specimens ranged from 16 to 35 mm. in standard length and from 0.2 to 1.3 gms. in weight.

Gunter (1945) found this species most often at medium salinities

and noted its scarcity at high salinities and absence at the lowest salinities. Later Gunter (1950) took thirty-five specimens in Texas at salinities of 3.1 to 16.3 ppt. Kilby (1955) reported that *A. xenica* "prefers medium salinities between 15 and 25 ppt." Simpson and Gunter (1956) found this fish in Texas to be most abundant at medium and somewhat high salinities with some specimens being taken at hypersalinities during a period of drought on the coast. Catch data in table 6 show that 25.8 per cent of all specimens were from waters with salinities of 21.5 ppt. or higher, and 74.2 per cent were taken at salinities of 18.0 ppt. or lower. The mean salinity was 18.3 ppt.

Adenia xenica was encountered more often in landlocked areas than in tidal lagoons. Kilby (1955) noted that this species showed a tendency for avoidance of open waters and concentrated in inner pools at Cedar Key.

TABLE 6 - Adinia xenica

Date	Stati	on	No. of Specimens	Standard Length (mm.)	Total Length (mm.)	Weight (gm.)	Water Temperature	Salinity (ppt.)
1965								
Oct 1	2 1	6	1	31	38	0.5	26.5	23.0
Oct 2	27 2	23	55	16-32	19-37	0.2-0.4	27.1	16.5
Nov	11 3	9	1	28 28	. 33	0.6	21.0	21.5
Nov	11 4	2	4	16-29	20-35	0.4-0.7	19.0	22.5
1966								
June	15 1	6	48	25-35	30-42	0.6-0.8	28.9-31.5	24.8 & 26.9
June	15 1	8	18	24-31	29-38	0.5-0,6	31.5	13.3
June	17	2	16	26-35	31-43	0.5-0.8	31.5	5.6
July	23 1	17	4	21-28	25-33	0.2-0.6	31.0	7.5
July	25 1	19	41	26-34	32-41	1.3-0.5	29.1-30.0	15.1
July	25 2	20	11	27-31	33-38	0.8-1.2	30.4	15.1
July	27 1	I(B)	1	26	32	0.4	32.8	1.7
July	30 1	18	1	26	32	0.4	32.0	7.0
Aug	29 3	3 <b>7</b>	5	29-33	36-40	0.9-1.2	31.6-31.8	11.0
Sept	1 3	38	3	30-32	37-39	0.7-1.1	32.1-32.5	18.0
							Mean Salini	ty 18.3

Water Temperatures are presented in Degrees Celsius.

Cyprinodon variegatus Lacépède. Southern sheepshead killifish

A total of 4,532 specimens was collected, and this species was encountered during 75.4 per cent of the total collection periods. *Cyprinodon variegatus* was collected in habitats ranging from marshes to the open waters of lagoons and ponds. The number of this species represents 15.9 per cent of the total catch of all fishes.

Specimens ranged in size from 8 to 48 mm. in standard length and from 0.1 to 5.0 gms. in weight.

Cyprinodon variegatus was taken at temperatures ranging from 14.1°C. to 33.5°C. and salinities ranging from 0.6 ppt. to 29.0 ppt. Catch data in table 7 show that 52.5 per cent of all *C. variegatus* collected were from waters with salinities of 18.3 ppt. or more, and 47.5 per cent were from salinities of 17.1 ppt. or less. The mean salinity was 16.9 ppt.

Males and females composed 16.2 per cent and 83.8 per cent, respectively, of the total number of specimens.

TABLE 7 - Cyprinodon variegatus

Date :	Station	No. Speci male f	mens	Standard Length (mm.)	Total Length (mm.)	Weight (gm.)	Water Temperature	Salinity (ppt.)
1965								
Aug 18	3 10		3	29-35	37-44	1.1-1.6	31.0	28.3
Oct 12		7	32	20-48	26-60	0.5-5.0	28.2-28.9	23.0
Oct 19	5	1	2	20-36	25-44	0.3-1.5	26.5	29.0
Oct 19			5	28-34	41-49	1.0-2.7	26.9	3.9
Oct 27		13	93	23-40	28-50	0.7-2.3	26.9	23.0
Oct 27		1	36	15-40	20-48	0.2-2.0	27.1	16.5
Nov 2	29		2	32-34	27-40	1.0-1.5	21.9	22.7
Nov 4	30	1	1	29-37	35- <del>4</del> 6	1.3-1.8	21.0	2.6
Nov 4	32	1	3	35-40	43-50	1.7-2.2	21.2	11.3
Nov 1	1 39		88	14-28	18-35	0.1-0.8	21.0	21.5
Nov 1		1	35	12-32	15-40	0.1-0.9	18.5	27-1
Nov 1			83	8-19	11-23	0.1-0.2	18.5	27.1
Nov 1		25	29	20-39	24-46	0.3-0.2	19.0	22.5
Nov 1		1	137	13-20	16-26	0.1-0.3	20.8	21.5
Nov 1			60	12-34	15-43	0.1-0.2	21.0	27.0
Nov 1		1	30	15-45	19-55	0.1-2.3	18.4	17.1
Nov 1			27	13-31	23-38	0.3-0.8	20.0-21.4	9.3
Nov 2			2	38-39	48	1.8-1.9	20.8	7.2
Nov 2			2	39-39	50-50	2.6-3.0	20.5	13.1
Dec 2			1	33	39	1.3	14.1	5.3

(TAB	LE 7 cor	ntinued	4)					
		N	o, of	Standard	Total		Water	Salinity
Date	Station	Spec	imens	Length (mm.)	Length (mm.)	Weight (gm.)	Temperature	(ppt.)
		male 1	female					
1966								
June 9	10	48	342	21-46	26-55	0.2-2.6	25.1-26.0	23.0
June 1		5	17	20-44	25-53	0.3-2.4	28.9-31.5	14.8-26.9
June 1		65	381	14-45	18-54	0.2-2.5	31.5	13.3
June 1	7 2	43	75	16-46	19-55	0.2-2.5	31.5	5.6
June 2		20	192	18-45	22-54	0.2-2.5	29.0-32.0	27.0
June 2		9	63	21-44	26-54	0.3-3.0	30.3	4.6
June 2		3	28	21-43	26-52	0.3-3.0	30.5	4.8
July 2		46	174	18-42	22-52	0.2-2.2	27.0-27.9	26.0
July 6		4		23-42	29-51	0.5-3.0	33.0	5.1
July 1		108	424	15-44	19-50	0.1-3.0	28.6-31.0	26.4
July 2		27	17	21-42	26-52	0.4-4.0	30.0	5.5
July 2		7	30	17-32	21-40	0.2-1.4	29.1-30.0	15.1
July 2	5 20	6	46	21-31	26-39	0.4-1.4	30.4	15.1
July 2		6	42	26-41	32-50	0.8-2.9	20.7-32.6	14.3
July 2		))6	5	22-45	28-55	0.6-4.4	32.7	1.7
July 2		8 (	11	19-49	24-59	0.4-5.9	32.7	1.7
July 2	27 1 (c)	7	8	31-50	36-56	1.7-5.4	32.8	1.7
July 2	27 1 (D	) 1	12	21-44	26-53	0.2-3.6	32.8	1.7
July 2	9 15		13	20-31	26-38	0.5-1.7	33.3-33.5	2.2
July 3	30 18	35	156	21-42	26-51	0.3-3.4	31.8-32.0	7.0
Aug 2		36	151	15-41	19-50	0.1-3.0	28.9-00.0	24.5
Aug 1	5 18	81	324	19-36	23-42	0.2-1.7	29.4-31.0	8.1
Aug 2	20 23	71	235	17-35	21-41	0.2-1.7	31.6-32.5	26.1
Aug 2	33	6	46	21-35	26-42	1.0-2.0	31.8-32.5	0.6
Aug 2		1	13	24-40	30-50	0.5-2.4	29.1-31.7	19.0
Aug 2	26 35	1	6	18-40	22-50	0.2-2.0	32.0	18.3
Aug 2	29 36	9	81	18-40	22-50	1.5-2.4	31.0-31.5	10.8
Aug 2	29 37	14	117	18-35	23-42	0.2-2.0	31.6-31.8	11.0
Sept	1 38		244	24-35	30-42	0.6-2.0	31.3-32.1	18.0

Water Temperatures are presented in Degrees Celsius,

#### Fundulus grandis Baird and Girard. Gulf killifish

One hundred and forty-six specimens were taken, and catch data are presented in table 8. Fundulus grandis was not as abundant as F, similis in total catch and was taken only about one-half as many times. The specimens ranged from 32 to 106 mm. in standard length and from 0.9 to 45.0 gms. in weight. Fish were taken at temperatures ranging from 20.0 to  $30.0^{\circ}$  C.

Mean Salinity 16.9

Kilby (1955) noted that this species was not as abundant in open waters as in outer pools and water courses, and stated: "It appears... that *F. g. grandis* is more responsive to the type of habitat than to the salinity of its water, provided that the water is at least brackish and

not above 25 ppt. "Gunter (1945) noted that this species was more abundant at salinities less than 15.0 ppt., and found *F. grandis* in greatest abundance during summer and midwinter. During the present study *F. grandis* was found to be most abundant at low and high salinities and rather uncommon at moderate salinities. The mean salinity was 13.8 ppt.

According to Kilby (1955) there is a continuous breeding season at Bayport and Cedar Key.

TABLE 8 - Fundulus grandis

Date	Station	No. of Specimens	Standard Length (mm.)	Total Length (mm.)	Weight (gm.)	Water Temperature	Salinity (ppt.)
1965							
Aug 1	8 10	1	63	78	6.0	31.0	28.3
Oct 1		6	38-70	42-83	1.0-6.7	26.5-26.9	23.0
Oct 1		1	105	120	23.0	26.5	29.0
Nov 2	29	2	53-62	62-76	3.0-4.3	22.2	22.7
Nov 2	21 12	1	106	122	24.0	20.8	7.2
Nov 2	24 2	8	35-90	44-110	1.0-16.0	20.0	9.1
Nov 2	24 4	1	106	122	23.0	20.5	13.1
1966							
June	-	13	43-95	54-106	2.0-16.0	25.1-26.0	23.0
June		2	51-64	62-77	3.6-4.6	28.9	26.9
June		1	63	75	4.3	31.5	5.6
June		2	74-80	85-92	7.8-10.0	29.0	27.0
July 6		16	34-77	42.93	0.9-12.0	33.0	5.1
July '		6	45-56	56-66	2.0-4.0	24.9-30.8	3.0
July '		18	34-93	42-113	1.0-26.0	28.6-31.0	26.4
July 2		7	41-84	48-100	2.0-17.0	30.0	5.5
July 2		3	41-60	51-74	2.0-6.0	29.0	15.1
July 2		5	41-61	51-75	2.0-6.0	30.4	15.1
July			39-46	47-56	1.5-2.6	32.7	1.7
July 2			37-60	45-72	1.3-5.1	32.8	1.7
Aug 2		-8	64-112	79-135	6.0-35.0	28.9-30.0	24.5
Aug		16	62-96	77-117	6.0-45.0	29,4-31,0	8.1
Aug-2		2	56-57	67-68	4.2-4.3	32.5	0.6
Aug 2		12	32-60	40-74	0.9-6.0	31.0-31.5	10.8
Aug 2		4	45-61	56-75	2.0-6.0	31.6-31.8	11.0
Sept	1 38	1	84	103	14.2	32,1	18.0
						Mean Salinit	y 13.8

Water Temperatures are presented in Degrees Celsius.

Fundulus pulvereus (Evermann). Bayou killifish

Eight specimens were taken, and catch data are given in table 9. The fish ranged from 35 to 45 mm. in standard length and from 1.1 to 2.1 gms. in weight. Temperatures ranged from 20.8 to 32.8°C., and salinities ranged from 1.7 to 12.1 ppt.

Evermann (1892), unaware of the sexual dimorphism exhibited by this species, described the females as *Zygonectes pulvereus* while considering the males to be *Zygonectes funduloides*. Gunter (1950) noted that *F. pulvereus* had been uncommonly reported in the literature since its description and remarked that the specimens he took from salt flat ponds were probably strays from freshwater.

Cook (1959) and Brown (1957) reported on the range of this species and its affinity for fresh and brackish water. Simpson and Gunter (1956) collected only sixty specimens at stations from the Rio Grande to the Sabine River, presumably finding *F. pulvereus* to be uncommon in that area. Simpson and Gunter (1956) presented a descriptive account concerning the characteristics of males and females and concluded that *F. pulvereus* spawns in the fall and winter and possibly other seasons as well.

TABLE 9 - Fundulus pulvereus

Date	Station	Sp	o. of ecimens e female	Standard Length (mm.)	Total Length (mm.)	Weight (gm.)	Water Temperature	Salinity (ppt.)
<b>1965</b> Nov 19	9 13		1	39	46	1.2	20.8	12.1
1966 June 1 July 2 July 2 July 2	1 1(c 7 6	-		35 36-44 38 45	44 43-52 45 53	1.4 1.1-2.0 1.3 2.1	32.7 32.8 30.0 31.5	1.7 1.7 5.5 5.6
Wate	r Tempe	ratu	res are p	resented in Degr	ees Celsius.		Mean Salinity	4.0

Fundulus similis (Baird and Girard). Longnose killifish

A total of 3,782 specimens was obtained in 72.1 per cent of all collections. This species was taken in marshes as well as in open waters and constituted 13.2 per cent of the total catch. Specimens were collected at salinities ranging from 1.7 ppt. to 29.0 ppt. and temperatures ranging from 14.1° C. to 33.0° C.

Table 10 shows that 62.1 per cent of all collected specimens were taken at salinities of 18.0 ppt. and above, and 37.9 per cent were taken at salinities of 17.1 ppt. or less. Fish were taken at a mean salinity of 18.5 ppt.

All collected specimens were from 18 to 100 mm. in standard length and from 0.1 to 13.8 gms. in weight.

Fundulus similis was seen numerous times in large schools in water ranging from several inches to several feet in depth. Kilby (1955) states that he found large specimens of *F. similis* to be quite adept at avoiding capture. This could possibly account for the fact that only a few large specimens were taken during the present study even though many were observed.

TABLE 10 - Fundulus similis

Date	Station	No. of Specimens	Standard Length (mm.)	Total Length (mm.)	Weight (gm)	Water Temperature	Salinity (ppt.)
1965							
Aug 1	8 10	31	20-98	25-117	0.1-13.8	29.3-31.0	28.3
Sept 2	22 10	4	19-29	25-36	0.2-0.5	28.7-28.9	29.0
Oct 1	2 16	81	19-80	25-95	0.1-8.4	26.5-26.9	23.0
Oct 19	9 5	21	18-55	22-68	0.1-2.7	28.5	29.0
Oct 1	9 8	28	25-52	31-64	0.7-3.6	26.9	3.9
Oct 2	7 23	25	30-58	37-71	0.8-3.2	26.9	23.0
Oct 2		2	24-25	29-31	0.2-0.3	27.1	16.5
Nov 2		10	24-68	31-82	0.2-4.6	21.9	22.7
Nov 4		11	19-56	24-71	0.1-3.4	21.0	2.6
Nov 4		17	19-63	24-75	0.1-4.6	21.1	2.1
Nov 4		7	18-38	23-47	0.1-1.3	21.2	11.3
Nov 1		2	33	40	0.7	21.0	21.5
Nov 1		14	22-49	26-59	0.1-1.6	18.7-18.9	17.1
Nov 1	_	5	36-44	63-74	0.5-3.1	20.8-21.4	12.1
Nov 2		5	24-29	65-73	0.1-3.4	20.8	7.2
Nov 2		1	63	76	4.0	20.0	9.1
Nov 2		5	25-65	30-80	0.4-5.3	20.5	13.1
Dec. 2	22 3	1	63	76	3.8	14.1	5.3
1966							
June 9	9 10	198	20-30	24-33	0.1-0.4	25.1-26.0	23.0
June	15 16	22	20-32	24-39	0.1-0.5	28.9	22.1-26.9
June	15 18	328	20-44	25-54	0.1-1.0	30.5-31.5	13.3
June	17 2	10	20-36	24-42	0.1-0.5	31.5	5.6
June :	20 23	289	25-39	30-47	0.1-0.8	29.0-32.0	27.0
June	24 24	11	28-33	36-41	0.4-0.5	30.3-30.5	4.6
June	2 10	426	30-60	36-75	0.5-5.4	27.0-28.0	26.0
July 4	1 26	8	27-87	33-105	0.2-12.1	29.1-31.3	13.1
July 4	1 27	4	38-88	46-106	1.5-12.0	31.8	12.4
July 6	5 11	10	30-88	36-104	0.6-13.3	33.0	5.1

(Table 10 continued) Total Water Salinity Standard Date Station Specimens Length (mm.) Length (mm.) Weight (gm) Temperature (ppt.) 28 29.4-30.8 July 11 Я 22-100 28-119 0.2-30.9 3.0 July 19 23 460 30-46 36-56 0.6-2.1 28.6-31.0 26.4 July 21 39-43 47-50 1.5-1.7 30,0 6 4 5.5 July 25 19 61 30-42 36-52 0.6-1.2 29.1-30.0 15.1 July 25 20 40 25-42 30-52 0.4-1.5 30.4 15.1 30.7-32.6 July 26 21 30-41 36-50 0.6-1.6 22 14.3 July 27 1(A) 43 32.7 2.7 1.7 July 27 46 56 2.9 1 (B) 1 32.7 1.7 28-34 35-43 0.5-0.9 July 27 1(C) 4 32.8 1.7 0.7-1,3 July 27 1(D) 2 32-38 39-47 32.8 1.7 July 30 382 0.5-2.7 18 30-51 36-63 31.8-32.0 7.0 Aug 2 10 276 31-53 37-64 0.7 - 3.028.9-30.0 24.5 Aug 15 18 375 32-56 38-68 0.7 - 3.329.4-31.0 8.1 Aug 20 23 502 22-56 26-67 0.2 - 3.331.6-32-5 26.1 Aug 26 34 8 49-76 2.8-10.3 29,1-31.0 60-91 19.0 Aug 26 35 24 23-79 0.1-7.2 19-66 31.7-32.0 18.3 Aug 29 36 15 20-41 25-51 0.1-1.4 31.0-31.5 10.8 Aug 29 37 19 30-42 36-52 0.6-1.5 31.6-31.8 11.0 38 Sept 1 39-42 49-51 1.4-1.6 32.5 18.0 Mean Salinity 18.5 Water Temperatures are presented in Degrees Celsius.

Lucania parva (Baird and Girard). Rainwater killifish

One thousand nine hundred and ninety-six specimens were collected. This constitutes 6.1 per cent of the total catch.

Catch data in table 11 show that specimens ranged from 10 to 44 mm. in standard length and from 0.1 to 1.0 gms. in weight. Temperatures ranged from 18.4 to  $33.5^{\circ}$  C.

Gunter (1945) found *L. parva* most abundant at salinities ranging between 10.0 to 15.0 ppt. Kilby (1955) reported that 81.0 per cent of all specimens taken were from salinities of 10.0 ppt. or less. Simpson and Gunter (1956) noted that 39.4 per cent of the catch of *L. parva* was collected from salinities below 10.0 ppt. with the majority of specimens being taken at salinities from 18.4 to 48.2 ppt. During the present study 69.2 per cent of all specimens were taken at salinities of of 21.5 ppt. and above, and 30.8 per cent of all specimens were taken at salinities of 19.0 ppt. or less.

Gunter (1945) said the presence of small fish at practically all seasons of the year indicated a long breeding season in Texas.

TABLE 11 — Lucania parva

Date St	ation	No. of Specimens	Standard Length (mm.)	Total Length (mm.)	Weight (gm.)	Water Temperature	Salinity (ppt.)
1965							
Oct 22	9(A	) 10	21-25	32-38	0.1-0.4	28.6	Fresh
Oct 22	9(B	18	15-33	19-41	0.1-0.4	28.7	Fresh
Nov 11	39	10	21-36	26-44	0.1-0.5	18.5	21.5
Nov 11	40	12	21-36	26-44	0.1-0.5	18.5	21.5
Nov 11	43	238	12-35	15-43	0.1-0.4	20.8	21,5
Nov 11	44	583	15-33	19-40	0.1-0.8	21.0	22.5
Nov 11	45	536	10-40	12-48	0.1-0.5	20.5	27.0
Nov 17	38	38	27-44	33-52	0.5-1.4	18.4-18.9	17.1
Nov 19	13	4	30-32	36-40	0.7-0.8	20.0	12.1
Nov 19	14	74	18-34	22-40	0.1-0.4	20.8-21.4	9.3
1966							
June 24	24	18	21-32	24.37	0.2-0.8	30.3	4.6
June 24	25	17	24-31	27-36	0.3-0.7	30.5	4.8
July 23	17	87	20-34	25-41	0.2-0,8	29.2-21.0	7.5
July 25	19	. 7	21-31	24-36	0.2-0.8	29.1-30.0	15.1
July 27	1(A		31-37	39-46	0.9-1.5	32.7	1.7
July 27	1(B		28-38	35-48	0.8-1.8	32.7	1.7
July 27	1(C		30-34	38-43	0.8-0.9	32.8	1.7
July 27	1(D		25-33	31-41	0.3-0.9	32.8	1.7
July 29	15	59	20-31	24-38	Q1-0.7	33.3-33.5	2.2
July 30	18	21	15-34	20-41	0.1-0.8	31.8-32.0	7.0
Aug 23	33	50	19-33	22-40	0.2-0.9	31.8-32.5	0.6
Aug 16	26	103	26-34	30-41	0.4-0.8	29.1-31.7	19.0
Aug 16	26	42	18-35	20-42	0.1-1.0	30.8-32.0	18.3
						Mean Salinit	y 12.2

Water Temperatures are presented in Degrees Celsius.

# Family Poeciliidae - Livebearers

# Gambusia affinis (Baird and Girard). Mosquitofish

Four thousand five hundred and ninety-two mosquitofish were collected during the present study. The majority of specimens was collected near banks of heavily vegetated, shallow waters. *Gambusia affinis* was taken in 49.2 per cent of all collections and constituted 16.1 per cent of the total catch.

Specimens ranged from 10 to 35 mm. in standard length and from 0.1 to 1.4 gms. in weight. Males and females composed 3.4 per cent and 96.6 per cent, respectively, of the total number of specimens.

Fish were taken at temperatures ranging from 14.1 to 33.5°C.,

and were found in waters with salinities ranging from fresh to 29.0 ppt. From catch data shown in table 12, it was determined that 71.4 per cent of the specimens were taken at salinities of 21.5 ppt. or higher, and 28.6 per cent were found at salinities of 13.3 or lower. Kilby (1955) stated that *G. affinis* can tolerate salinities as great as 22.0 ppt. During the present study a single specimen was taken from an isolated drainage ditch in which the salinity of the water was 29.0 ppt.

TABLE 12 - Gambusia affinis

Date	Station	Spec		Standard Length (mm.)	Total Length (mm.)	Weight (gm.)	Water Temperature	Salinity (ppt.)
		maie	female					
1965	_							
Oct 19			1	27	34	0.4	26.5	29.0
Oct 2		A)	14	17-31	21-37	0.1-0.3	28.6	Fresh
Oct 22	,	B)	17	19-31	24-37	0.1-0.4	28.7	Fresh
Nov 2			7	19-32	24-38	0.1-0.4	21.9-22.2	22.7
Nov 1		6	450	14-33	18-41	0.1-0.6	21.0	21.5
Nov 1		21	323	10-28	13-34	0.1-0.2	18.5	27.1
Nov 1		5	51	12-20	16-26	0.1-0.1	18.5	27.1
Nov 1			2	19	24	0.1	19.0	22.5
Dec 2	2 3		1	24	29	0.2	14.1	5.3
1966								
June 6	6 10	7	369	10-32	12-39	0.1-0.7	25.1-26.0	23.0
June 1		10	351	14-32	16-39	0.5-0.7	31.5	13.3
June 2		11	285	10-33	12-40	0.1-0.7	29.0-31.8	27.0
June 2	24 25		6	22-29	25-35	0.1-0.5	30.5	4.8
July 2		19	488	10-32	12-39	0.1-0.6	27.0-27.9	26.0
July 4			30	11-32	20-39	0.1-0.7	29.1-31.3	13.1
July 4	27	1	22	13-30	16-38	0.1-0.5	31.7-31.8	12.4
July 6	3 11		3	27-35	39-48	0.5-1.4	33.0	5.1
July 1	1 28		9	12-15	15-19	0.1-0.1	29.4-30.8	3.0
July 1	9 23	14	470	11-32	13-40	0.1-0.6	28.6-31.0	26.4
July 2	21 6		8	15-33	18-41	0.2-0.9	30.0	5.5
July 2	23 17	1	14	16-29	20-35	0.1-0.6	29.2	7.5
July 2	27 1	(C)	2	18-23	24-31	0.1-0.5	32.8	1.7
July 2	27 1	(D)	2	27-28	35-36	0.5-0.6	32.8	1.7
July 2	29 15	1	16	18-28	24-35	0.1-0.6	33.3-33.5	2:2
July 3	30 18	13	314	16-29	20-35	0.1-0.5	31.8-32.0	7.0
Aug 2	10	19	290	10-32	13-39	0.1-0.6	28.9-30.0	24.5
Aug 1		11	401	11-30	14-37	0.1-0.5	29.4-31.0	8.1
Aug 2	20 23	15	294	12-29	15-36	0.1-0.5	31.6-32.5	26.1
Aug 2	33		72	22-32	27-38	0.2-0.8	32.5	0.6
Aug 2	9 36	3	23	12-27	15-32	0.1-0.3	31.0-31.5	10.8
-								

Water Temperatures are presented in Degrees Celsius.

Poecilia latipinna (LeSueur). Sailfin molly

Six thousand seven hundred and eighty-two specimens were collected. *Poecilia latipinna* was the most abundant species taken during the

Mean Salinity

16.9

present study, representing 21.3 per cent of the total catch. Mollies were taken in 75.4 per cent of all collections and were dominant in numbers in several collections. Table 13 shows that 92.8 per cent of the specimens were females, and 7.2 per cent were males.

Poecilia latipinna was found to be most abundant near densely vegetated marshes which bordered tidal lagoons. Numerous specimens were also taken in small ponds; hundreds often being taken in a single seine haul.

Specimens ranged from 9 to 59 mm. in standard length and from 0.1 to 8.0 gms. in weight.

Table 13 shows that P. latipinna was taken at temperatures ranging from 14.1 to 33.5 $^{\circ}$ C. and salinities ranging from 0.6 to 29.0 ppt. Kilby (1955) states that "salinities appear to have no determinable effect on distribution."

TABLE 13 - Poecilia latipinna

Date	Stati	on	Specionale f	mens emale	No. of Length (mm.)	Total Length (mm.)	Weight (gm.)	Water Temperature	Salinity (ppt.)
1965									
Oct 1	2 1	6		11	31-47	38-56	1.0-2.5	26.5-26.9	20.0-23.0
Oct 1	9	5		6	24-32	30-38	0.4-0.7	26.5-26.9	29.0
Oct.2	7 2	2		1	22	28	0.4	27.1	16.5
Nov 2	2	9		1	33	39	0.9	21.7	22.7
Nov 4	3	0		7	30-45	38-57	1.3-3.0	21.0	2.6
Nov 4	3	1		4	36-46	42-57	1.6-3.0	21,1	2.1
Nov 4	3	2	3	20	22-42	28-52	0.7-2.5	21.2	11.3
Nov 1	1 3	9	1	272	15-47	19-57	0.1-2.8	21.0	21.5
Nov 1	1 4	0		161	12-39	17-48	0.1-1.8	18.5	27.1
Nov 1	1 4	1		18	17-34	21-42	0.2-1.3	18.5	27.1
Nov 1	1 4	2	4	218	9-50	12-63	0.1-2.4	19.0	22.5
Nov 1		_	4	176	9-37	13-47	0.1-1.7	20.8	21.5
Nov 1				435	13-35	17-43	0.1-1.5	21.0	27.0
Nov 1		_	1	9	13-26	16-31	0.1-0.5	20.5	22.5
Nov 1	_	_		8	25-47	32-58	0.6-2.7	18.7	17.1
Nov 1			1	15	24-52	29-65	0.4-2.5	20.8-21.4	9.3
Nov 2			3	3	40-47	52-61	1.8-2.2	20.8	7.2
Nov 2		4	2	4	43-49	55-63	0.2-3.4	20.5	13.1
Dec. 2	22	3	3	18	35-57	44-69	1.3-2.6	14.1	5.3
1966									
June 9	9 1	0	14	450	18-39	23-47	0.2-2.1	25.1-26.0	23.0
June		6	3	7	23-42	33-50	0.3-2.0	28.9-31.2	26.9
June		8	17	531	23-43	30-51	0.5-2.2	31.5	13.3

(Table 13 continued)

Date	Station	Spec	imens	No. of Length (mm.)	Total Length (mm.)	Weight (gm.)	Water Temperature	Salinity (ppt.)
			female	•		,,,,,,,,,,,,,,,,,,,,,,,,,,,,,,,,,,,,,,,		(1)
June 17	7 2	3	4	22-43	28-51	0.3-2.0	31.5	5.6
June 20	23	40	557	19-44	25-53	0.2-2.3	29.0-32.0	27.0
June 24	1 24	6	57	21-42	26-51	0.7-2.3	30.5	4.6
June 24	4 25	3	139	21-41	25-49	1.0-2.2	30.3	4.8
July 2	10	38	614	13-57	16-73	0.1-7.0	27.0-27.9	26.0
July 6	11	1	7	29-57	38-73	0.8-6.0	33.0	5.1
July 11	28	7	28	23-43	29-53	0.7-2.6	29.4-30.8	3.0
July 19	23	44	120	19-43	23-53	1.0-2.6	28.6-31.0	26.4
July 21	6	4	106	24-59	30-78	0.5-8.0	30.0	5.5
July 23	3 <b>1</b> 7	2	32	19-46	23-57	0.2-3.4	29.2-31.0	7.5
July 25	19	2	31	19-32	23-40	0.5-1.5	29.1-30.0	15.1
July 25	20	7	42	21-32	26-40	0.6-1.6	30.4	15.1
July 26	21	8	65	25-42	30-51	1.0-2.6	30.7-32.6	14.3
July 27	7 1(A)	1	25	24-47	31-61	0.5-2.5	32.7	1.7
July 27	1(B)	3	75	23-46	29-56	0.6-3.1	32.7	1.7
July 27		1	16	25-43	32 <del>.</del> 54	0.4-2.6	32.8	1.7
July 27	7 1(D)	2	21	21-32	27-40	0.2-1.0	32.8	1.7
July 29		1	33	21-51	26-64	0.2-2.7	33.3-33.5	2.2
July 30		56	487	18-54	22-68	0.3-4.0	31.8-32.0	7.0
Aug 2	10	50	458	18-51	22-62	0.3-3.7	28.9-30.0	24.5
Aug 15		82	393	15-41	19-50	1.0-2.4	29.4-31.0	8.1
Aug 20		45	221	21-41	25-50	0.7-2.5	31.6-32.5	26.1
Aug 23		7	288	10-48	12-59	0.1-4.0	31.8-32.5	0.6
Aug 26		5	11	18-38	22-47	0.3-2.0	29.1-32.0	18.3
Aug 29		4	37	19-42	22-52	0.4-2.5	31.0-31.5	10.8
Aug 29		10	45	18-34	22-42	0.2-1.6	31.6-31.8	11.0
Sept 1	38	1	6	25-39	31-51	0.2-1.2	31.3-32.1	18.0

Water Temperatures are presented in Degrees Celsius.

#### Order Gasterosteiformes

Mean Salinity 14.6

Family Syngnathidae - Pipefishes and Seahorses

Syngnathus Iouisianae Gunther. Chain pipefishi

Nine specimens were taken, and catch data are shown in table 14. Specimens ranged from 55 to 167 mm. in standard length and from 0.4 to 2.8 gms. in weight. All fish were taken at temperatures and salinities ranging from 25.1 to  $30.6^{\circ}$  C. and from 23.0 to 28.3 ppt., respectively.

Herald (1942, fide Reid, 1954) gave the range of this species as

extending from Maryland to Aransas Bay, Texas. Reports seem to indicate that the fish is not at all common throughout much of its range. Gunter (1945) collected only four specimens, all from Aransas Bay. Reid (1954) reported thirteen fish and noted that it "is relatively uncommon in the shallow waters about Cedar Key." Kilby (1955) took only two S. louisianae at Cedar Key; a point which tends to corroborate Reid's (1954) observation concerning this species.

TABLE 14 - Syngnathus Iouisianae

Date	Station	No. of Specimens	Standard Length (mm.)	Total Length (mm.)	Weight (gm.)	Water Temperature	Salinity (ppt.)
<b>1965</b> Aug 1	8 10	1	123	128	2.1	30.6	28.3
1966 June 9 Aug 2		7 1	55-159 167	58-165 172	0.4-2.2 2.8	25.1-26.0 27.4	23.0 24.5
Water Temperatures are presented in Degrees Celsius.						Mean Salinity	24.8

Syngnathus scovelli (Evermann and Kendall). Gulf pipefish

A seine haul in June 1966 through submerged vegetation yielded a single specimen of *S. scovelli*. The fish measured 78 mm. in standard length and 82 mm. in total length and weighed 0.5 gms. The temperature and salinity were 25.7°C. and 23.0 ppt., respectively.

A second specimen was collected in July 1966. The measurements were 113 mm. in standard length and 118 mm. in total length and the fish weighed 1.1 gms. The temperature was 31.0°C., and the salinity was 7.5 ppt.

Gunter (1945) found this species to be the most common pipefish of the Texas coast; furthermore, he reported that egg-carrying males were taken only in June, August, and November. Reid (1954) reported 637 *S. scovelli* from Cedar Key and noted indications of a continuous breeding season. Kilby (1955) recorded this species from the Gulf beach and in the shallow open Gulf at Cedar Key and from the Gulf beach or in nearby waters at Bayport; however, this species was not encountered in the interior of the marshes or in the fresh water streams.

Syngnathus scovelli has been reported to be the most common pipefish of the shores of the South Atlantic and the Gulf of Mexico (Gunter and Hall 1963).

Gunter (1942) reported this species from fresh water in Florida, and Whatley (1962) collected numerous *S. scovelli* from a fresh water lake, Lake Saint John, in Louisiana. This was the greatest fresh water penetration, some three hundred miles from the Gulf of Mexico, recorded and represented the first account of a breeding population inhabiting fresh water.

#### Order Perciformes

Family Serranidae - Sea basses

Centropristes philadelphicus (Linnaeus). Rock sea bass

Two specimens were obtained during the present study. One fish was taken in November 1965 from station 12. The specimen measured 69 mm. in standard length and 83 mm. in total length and weighed 7.4 gms. The temperature and salinity at the time of capture were 18.9°C. and 7.2 ppt., respectively.

A small specimen was collected in September 1966 from station 38. It measured 26 mm. in standard length and 33 mm. in total length and weighed 0.3 gm. The temperature was 32.1°C., and the salinity was 18.0 ppt.

Family Carangidae - Jacks and Pompanos

Caranx crysos (Mitchill). Blue runner

One specimen was taken in a trammel net in July 1966. The specimen measured 227 mm. in fork length and 260 mm. in total length and weighed 221.0 gms. The temperature and salinity were 28.0°C. and 26.0 ppt., respectively.

Nichols (1939) presented information concerning meristics and the distribution of this species. McKenny et al. (1958) devoted a major

portion of their study to the early development of this species and reported that spawning might be continuous with a higher activity during the summer. Berry (1959) reported that spawning probably occurs from early April to early September.

Caranx hippos (Linnaeus). Jack crevalle

One *C. hippos* was captured in a trammel net at station 10 in June 1966. The temperature and salinity were 25.7°C. and 23.0 ppt., respectively. The specimen measured 114 mm. in fork length and 135 mm. in total length and weighed 36.6 gms.

Gunter (1945) collected small fish (30 to 42 mm. in length) in June on the Gulf beach and in August found specimens ranging from 36 to 59 mm. in length.

An estimated spawning season for this species on the southeastern Atlantic coast is from early March to early September; however, the actual place of spawning is unknown (Berry 1959).

Caranx latus Agassiz. Horse-eye jack

Five specimens were taken during the present study by seining. Four fish were collected in November 1965 from the channel at station 29, and a single fish was captured in November 1965 at station 13. The station 29 specimens ranged from 57 to 72 mm. in fork length, from 66 to 80 mm. in total length, and from 5.0 to 7.9 gms. in weight. The temperature and salinity were 22.2°C. and 22.7 ppt., respectively. The specimen from station 13 measured 55 mm. in fork length and 63 mm. in total length and weighed 4.2 gms. The temperature was 20.0°C, and the salinity was 12.1 ppt.

An estimated spawning season for this species is thought to range from mid-March to mid-July (Berry 1959).

Chloroscombrus chrysurus (Linnaeus). Bumper

One bumper was taken in a trammel net in mid-November 1965 at station 14. The fish measured 75 mm. in fork length and 91 mm. in total length and weighed 7.0 gms. The temperature and salinity at the

time of capture were 20.8°C. and 9.3 ppt.

Smith (1907, fide Reid, 1954) and Longley and Hildebrand (1941) reported this species swimming with jellyfishes, and Reid (1954) gave a similar account. In November 1965 the writer observed several small fish swimming with Aurellia aurita in Mississippi Sound only a short distance from the entrance to the tidal channel which connects station 23 with Mississippi Sound. A dip net was employed, and after several attempts both the jellyfish and a number of small *C. chrysurus* were captured.

Oligoplites saurus (Block and Schneider). Leather jacket

A total of fourteen fish was taken during the present study. Two specimens with fork lengths of 38 and 59 mm. and total lengths of 42 and 67 mm. were seined in August 1965. The fish weighed o.6 and 1.6 gms., respectively. The temperature was 30.6°C., and the salinity was 28.3 ppt.

Twelve specimens were collected in July 1966. The fish ranged from 35 to 59 mm. in fork length, from 41 to 67 mm. in total length, and from 0.4 to 1.8 gms. in weight. During the collecting period temperatures ranged from 27.4 to 28.0° C., and the salinity was 26.0 ppt.

Kilby (1955) found indications of an extended breeding season at Cedar Key of at least four months; however, no conclusions were drawn as to the exact time of the season.

Family Leiognathidae - Mojarras

Eucinostomus argeneteus Baird and Girard. Spotfin mojarra

Eighty-three specimens were collected, and catch data are presented in table 15. *Eucinostomus argenteus* was taken from tidal channels, a drainage ditch, and two landlocked lagoons. The fish ranged from 18 to 52 mm. in standard length and from 0.3 to 4.7 gms. in weight. Temperatures ranged from 18.9 to 31.0° C.

Kilby (1955) very seldom found fish larger than 50 mm. in length; therefore, indications were that only the young were inhabitants of the

marshes and inshore waters. Gunter and Hall (1965) collected several specimens ranging from 26 to 109 mm. in length inside the Caloosahatchee estuary. *Eucinostomus argenteus* was recorded from fresh water at Homosassa Springs, Florida ((Herald and Strickland 1948). During the present study specimens were taken at salinities ranging from 9.3 to 29.9 ppt.

Reid (1954) and Kilby (1955) noted that *E. argenteus* and *E. gula* are ecologically distinct. Kilby (1955) found *E. argenteus* in the marsh at Cedar Key and Bayport, while *E. gula* was taken in "waters furtherest from the mainland. "*Eucinostomus gula* was not encountered during the present study.

TABLE 15 - Eucinostomus argenteus

			3				
Date	Station	No. of Specimens	Standard Length (mm.)	Total Length (mm.)	Weight (gm.)	Water Temperature	Salinity (ppt.)
1965							
Aug.	18 10	70	19-58	25-74	0.3-4.7	29.3-31.0	28.3
Sept 2	22 10	7	18-56	23-72	0.3-4.6	28.2	29.0
Oct 1	2 16	1	40	53	1.4	26.5	23.0
Oct 1	9 5	1	43	54	1.3	26.5	29.0
Nov 1	7 38	3	21-27	27-35	0.3-0.5	18.9	17.1
Nov 1	9 13	1	23	30	0.5	20.0	9.3
						Mean Salinity	25.5

Water Temperatures are presented in Degrees Celsius.

#### Family Pomadasyidae - Grunts

#### Orthopristis chrysopterus (Linnaeus). Pigfish

Nine specimens collected in June 1966 from station 10 represent the total number of pigfish taken during the present study. The fish ranged from 22 to 34 mm. in standard length, from 27 to 40 mm. in total length, and from 0.4 to 0.9 gm. in weight. During the period of collecting the temperature ranged from 25.1 to 26.0°C., and the salinity was 23.0 ppt.

Gunter (1945) reported a spring spawning season in Texas. Reid (1954) and Springer and Woodburn (1960) reported that a spring spawning season was indicated for this species in Florida. The size of the specimens taken by the writer suggested a spring spawning period for those

individuals.

#### Family Sciaenidae - Drums

Bairdiella chrysura (Lacépède). Silver perch

Two hundred and thirty-seven fish were taken during one collecting period in June 1966 at station 10. *Bairdiella chrysura* was not encountered at any other time. Specimens ranged in length from 11 to 40 mm. in standard length, from 14 to 48 mm. in total length, and from 0.2 gm. to 1.4 gms. in weight. The temperature ranged from 25.1 to 26.0°C., and salinity was 23.0 ppt.

Gunter (1938) reported that fish were in breeding condition from April through June in Louisiana, and according to Gunter (1945) this species spawns during spring in the waters of the Texas coastal lagoons. Kilby (1955) found indications of a breeding season in spring and summer for the Cedar Key and Bayport areas, and Reid (1954) also reported that apparently spawning occurs in early spring and summer. Gunter and Hall (1963) collected the smallest fish in May. During the present study 81.0 per cent of the June specimens measured 24 mm. or less in total length. These fish as well as a 48 mm. specimen were apparently spawned in the spring.

Cynoscion nebulosus (Cuvier). Spotted Squeteague

Fifty-eight specimens were collected, and catch data are given in catch table 16. Specimens ranged from 18 to 154 mm. in standard length and from 0.1 to 70.8 gms. in weight. The largest fish, 183 mm. in total length, was captured in a trammel net, with all other specimens being taken in seines.

Temperatures ranged from 21.9 to 31.0°C., and salinities ranged from 7.5 to 28.3 ppt. The mean salinity was 19.6 ppt.

Juveniles were taken on several occasions during the summer from several stations and were collected near shore in vegetated areas. According to Guest and Gunter (1958) there appears to be a general agreement that young specks, larval through juvenile stages, develop in vegetated, protected areas of inland waters.

Pearson (1929) reported a spawning season in Texas waters as being between fall (October) and spring, with the peak occurring in April and May. Reid (1954) suggested an extended summer and fall breeding season. Guest and Gunter (1958) noted that "spawning may occur in the deeper parts of the bay...or in the shallow grass beds..."

TABLE 16 - Cynoscion nebulosus

Date	Station	No. of Specimens	Standard Length (mm.)	Total Length (mm.)	Weight (gm.)	Water Temperature	Salinity (ppt.)			
1965										
Aug 1	8 10	4	19-48	23-59	0.8-1.5	31.0	28.3			
Nov 2	29	1	154	183	70.8	21.9	22.7			
1966										
June 9	9 10	10	18-27	22-35	0.1-2.6	25.1-26.0	23.0			
July 2	10	14	34-40	43-50	0.7-1.0	27.0-27.9	26.0			
July 2	23 17	14	43-66	54-82	1.2-4.3	29.2-31.0	7.5			
Aug 2	10	11	31-62	39-76	0.6-3.8	29.6-30.0	24.5			
Aug 1	5 18	4	44-67	54.82	1.3-4.3	31.0	9.1			
Wat	er Tempe		Mean Salinit	y 19.6						

#### Larimus fasciatus Holbrook. Banded croaker

A total of seven specimens was collected. One specimen measuring 122 mm. in standard length and 150 mm. in total length and weighing 59.4 gms. was seined in August 1966 at station 34. The temperature and salinity were 32.0°C. and 19.0 ppt., respectively. In September 1966 six fish were captured in a trammel net at station 38. The September specimens ranged from 152 to 229 mm. in standard length, from 195 to 271 mm. in total length, and from 32.1 to 32.5 gms. in weight. Temperatures recorded during the cellecting period were 32.1 and 32.5°C., and the salinity was 18.0 ppt.

Gunter (1945) found *L. fasciatus* to be much more common in Louisiana than in Texas. Spawning appears to occur from May to October in Texas waters (Miller 1965).

# Leiostomus xanthurus Lacépède. Spot

Forty-three spot were taken, and catch data are presented in table 17. Thirty-seven specimens were collected in seines, and six were captured in trammel nets.

Kilby (1955) found this species at Bayport and Cedar Key to be "particularly partial to outer pools and was found rarely, or not at all, in the other habitats, with the exception of water courses." During the present study the majority of specimens were taken from tidal lagoons and their respective channels or water courses.

Specimens ranged from 23 to 195 mm. in standard length and from 1.0 to 180.0 gms. in weight. Reid (1954) reported that spawning apparently occurs in winter and early spring in the area of Cedar Key. Gunter (1945) reported small fish (23 to 93 mm. in length) in April from Texas waters. Kilby (1955) found individuals which were less than 20 mm. in length during January, February, March, and May at Cedar Key, and noted that the January young reach between 70 and 85 mm. in length in June. Gunter and Hall (1963) took a 41 mm. specimen in May. During the present study young (28 to 81 mm. in total length) were encountered during June and July.

Dawson (1958) reported on the life history of *L. xanthurus*. Pearson (1929) found only three spot above 250 mm. in length from Texas waters and was led to believe that this species dies after spawning. Gunter (1945) reported 15 spot ranging from 255 to 282 mm. long and stated that even though he obtained a greater number of the larger members than did Pearson, "...it is still small and tends to corroborate, rather than invalidate his theory." During the present study two specimens, 240 and 242 mm. in total length, were taken in July.

TARI	F 17	_ 1	eiostomus	xanthurus
	_ ''		.ciostollius	Adiitiiuius

	linity ppt.)
28-81 1.0-6.1 25.1-26.0 23	23.0
42-53 2.0-3.4 31.5 13	13.3
42-53 2.0-2.5 31.5 5	5.6
54 2.6 31.8 27	27.0
109-242 21.0-180.0 27.0-28.0 26	26.0
70 4.3 33.0 5	5.1
5 172-210 56-0-121.0 32.5 18	18.0
42-53     2.0-3,4     31,5     1       42-53     2.0-2.5     31.5       54     2.6     31.8     2       109-242     21.0-180.0     27.0-28.0     2       70     4.3     33.0	1: 2 2:

Water Temperatures are presented in Degrees Celsius.

# Menticirrhus americanus (Linnaeus). Southern whiting

Eleven *M. americanus* were taken during the present study. Table 18 shows that: specimens were taken at temperatures ranging from 21.7 to 32.5°C. Gunter and Hall (1963) found the low salinity limit for *M. americanus* to be 12.7 ppt. and noted that this species "does not venture into low salinity waters." During the present study three specimens were taken at a salinity of 8.1 ppt.

The smallest specimen, 33 mm. in total length, was collected in November 1965. Gunter and Hall (1963) noted that the smallest fish (23 - 24 mm.) caught during their study were taken in November.

Gunter (1945) reported that the spawning season must be long, since he collected a fish with large roe in November 1941 and another with developing roe in March 1942. Reid (1954) reported an apparent spawning season from early spring through the summer in the Cedar Key area. Gunter (1945) and Miller (1965) are in agreement that the young mature in the Gulf.

TABLE 18 - Menticirrhus americanus

Date	Station	No. of Specimens	Standard Length (mm.)	Total Length (mm.)	Weight (gm.)	Water Temperature	Salinity (ppt.)
<b>1965</b> Nov 2	29	1	21	33	1.3	21.7	8.1
<b>1966</b> Aug 1	5 18	3	74-95	95-116	4.0-6.8	31.0	22.7
Aug 2	-	7	57-102	74-131	2.1-7.4	31.6-32.5	26.1
Wat	er Tempe	eratures are p	presented in Deg	rees Celsius.		Mean Salinit	y 23.5

#### Menticirrhus littoralis (Holbrook). Silver whiting

Six specimens collected in July 1966 represent the total catch of *M. littoralis*. Fish ranged from 51 to 62 mm. in standard length, from 65 to 88 mm. in total length, and from 1.9 to 3.8 gms. in weight. The temperature of the water at the time of capture was 29.2° C.

Gunter (1945) noted that this species seemed to prefer higher salinities than did *M. americanus* and was rarely taken at salinities be-

low 25.0 ppt. Gunter and Hall (1965) noted a salinity of 34.4 to 37.5 ppt. for their specimens from the Caloosahatchee in Florida. Interestingly enough during the present study all specimens were taken at a salinity of 7.4 ppt.

Menticirrhus littoralis was found to be less abundant than M. americanus in Texas waters (Gunter 1945; Miller, 1965). In contrast Springer and Woodburn (1960) found the fish to be "much more abundant" than M. americanus in the Tampa Bay area. Gunter and Hall (1965) took the two species in about equal numbers off the Caloosahatchee. Reid (1954) did not report this species from Cedar Key, and Kilby (1955) did not take M. littoralis at either Cedar Key or Bayport.

Gunter and Hall (1965) found indications of a rather long spawning season due to the appearance of small fish (22-27 mm.) from May to October.

Micropogon undulatus (Linnaeus). Croaker

Thirteen croakers were taken during the present study. All specimens were captured in a trammel net, and catch data are given in table 19.

Reid (1954) and Kilby (1955) did not take *M. undulatus*, and Reid (1954) discussed the zoogeographical factors affecting the distribution of this species. Pearson (1929), Gunter (1945), Suttkus (1955), and Springer and Woodburn (1960) have made contributions to the life history of *M. undulatus* on the Gulf Coast.

A parasitic isopod identified as *Livoneca ovalis* was attached to the snout of a July specimen.

TABLE 19 - Micropogon undulatus

Date	Station	No. of Specimens	Standard Length (mm.)	Total Length (mm.)	Weight (gm.)	Water Temperature	Salinity (ppt.)
1966							
July 2	10	5	181-200	221-245	116.0-159.7	27.4-28.0	26.0
July 2	3 17	3	174-190	215-234	98.3-123.0	31.0	7.5
Sept 1	38	5	191-221	235-261	120.0-216.0	32.1	18.0
Wate	er Tempe	Mean Salinity	y 18.7				

#### Sciaenops ocellatus (Linnaeus). Redfish

Two redfish were taken in trammel nets. The first specimen was collected in November 1965 and the second in September 1966. The November specimen measured 339 mm. in standard length and 392 mm. in total length and weighed 412.8 gms., and was taken from waters with a temperature and salinity of 18.7° C. and 17.1 ppt., respectively. The specimen collected in September measured 235 mm. in standard length and 293 mm. in total length and weighed 249.6 gms. The temperature was 32.5° C., and the salinity was 18.0 ppt.

Sciaenops ocellatus is taken in respectable numbers by fishermen during summer, fall, and winter in both Mississippi Sound and the island passes. During early fall redfish are numerous and are readily caught on hook and line in a tidal lagoon at Horn Island which is designated by the writer as station 10. Kilby (1955) reported young fish from open waters, outer pools, and water-courses at Cedar Key.

Pearson (1929) reported that redfish spawn from the latter part of September to mid-November, and Gunter (1945) presented data which are in agreement with Pearson's (1929) observations. Reid (1954) found no evidence of spawning but remarked that "field experience suggests a late summer of early fall breeding season in the Cedar Key area." Fish with lengths near 300 mm. are estimated to be about one year old, and those near 400 mm. in length are from one to two years old (Pearson, 1929).

### Stellifer lanceolatus (Holbrook). Star drum

This species apparently is uncommon in Mississippi waters. Four specimens were taken from station 10 in a trammel net in early June. The fish ranged from 99 to 112 mm. in standard length, from 126 to 143 mm. in total length, and from 125.0 to 141.0 gms. in weight. Hildebrand and Cable (1934) reported the maximum length for this fish to be about 164 mm.

The temperature and salinity at the time of capture were 27.4°C. and 26.0 ppt., respectively.

Gowanloch (1932) reported *S. lanceolatus* as being common in Louisiana waters, and Gunter (1938) found this species to be exceeded in abundance only by *Micropogon undulatus* in trawl catches in Louisiana. Gunter (1945) collected 401 specimens in Texas waters. Reid (1954) and Kilby (1955) did not record the species.

#### Family Sparidae - Porgies

#### Archosargus probatocephalus (Walbaum). Sheepshead

All specimens collected during this study were taken in trammel nets. One fish measuring 375 mm. in standard length and 435 mm. in total length and weighing 2,054.6 gms. was taken at station 38 in Nobember 1965. The stomach of the sheepshead was examined and was found to contain two *Cyprinodon variegatus* in addition to a large quantity of unidentifiable material. The temperature and salinity were 18.7°C. and 17.1 ppt., respectively. Three fish ranging from 355.6 to 361.7 mm. in standard length, from 408.3 to 420.4 mm. in total length, and from 907.1 to 1,134.0 gms. in weight were taken together from the same station (station 39) in September 1966. The temperature and salinity at the time of capture were 32.1°C. and 18.0 ppt., respectively.

# Lagodon rhomoboides (Linnaeus). Pinfish

One hundred and fifty pinfish were taken. Table 20 shows that all specimens ranged from 21 to 134 mm. in standard length and from 0.1 to 136.0 gms. in weight.

Specimens were obtained at salinities ranging from 2.2 to 29.0 ppt. Catch records show that 71.3 per cent of all collected specimens were from waters with salinities of 18.0 ppt. or higher and 28.7 per cent were taken at salinities of 13.3 ppt. or lower. Kilby (1955) reported that for this species "aquatic vegetation is of greater importance than the degree of salinity in the choice of habitat. "The mean salinity was 12.4 ppt.

Caldwell (1957) has established the spawning season as being in late fall and winter in offshore waters.

Table 20 - Lagodon rhomboides

Date S	Station	No. of Specimens	Standard Length (mm.)	Total Length (mm.)	Weight (gm.)	Water Temperature	Salinity (ppt.)
1965							
Aug 18	10	2	65-101	82-124	6.4-32.1	31.0	28.3
Sept 2	2 10	1	81	101	17.0	28.7	29.0
Nov 2	29	1	134	160	136.0	22.2	22.7
Nov 21	12	1	68	86	6.4	20.8	7.2
Nov 24	4	1	69	85	8.8	20.5	13.1
1966							
June 9	10	53	21-65	25-78	0.1-6.7	25.7	23.0
June 1	5 18	12	41-66	53-81	1.5-7.3	31.5	13.3
June 1	7 2	1	59	72	4.4	31.5	5.6
June 20	23	13	41-54	51-69	1.1-3.8	29.0-32.0	27.0
July 2	10	14	41-51	64-80	1.2-4.2	27.0-27.9	26.0
July 6	11	5	37-50	46-53	1.5-3.6	33.0	5.1
July 19	23	6	43-57	55.72	1.3-4.1	28.6-29.5	26.4
July 23	17	10	55-7 <b>1</b>	68-89	3.4-10.7	29.2-31.0	7.5
July 29	15	1	60	79	5.1	33.3	2.2
July 30	18	2	55-59	67-74	4.0-4.3	31.8	7.0
Aug 2	10	11	42-50	54-65	1.2-1.9	28.9-30.0	24.5
Aug 15	18	10	46-83	59-105	1.5-21.0	31.0	8.1
Sept 1	38	6	55-72	68-90	3.3-10.0	32.1	18.0
10/040	. Ta		tod :- Dos	rroos Calsius		Mean Salinit	y 12.4

Water Temperatures are presented in Degrees Celsius.

#### Family Eleotridae - Sleepers

#### Eleotris pisonis (Gemlin). Spinycheek sleeper

It is the writer's belief that as the flood waters from Hurricane Betsy, September 1965, subsided along the Gulf beach of the island, several small pools were formed at various locations along the beach. During a walk along the Gulf beach on October 19, 1965 three such pools were found. Two of these rather small bodies of water contained an abundance of fishes while the third was practically dry and contained numerous dead and partially decayed fishes.

A total of eight *E. pisonis* was collected on the above date from station 7. Ten partially decayed *E. pisonis* were also observed at this time. The specimens ranged from 76 to 84 mm. in standard length, from 96 to 105 mm. in total length, and from 9.5 to 13.5 gms. in weight. The temperature and salinity were 32.5°C. and 24.8 ppt., respectively.

Briggs (1956) gave the range of this species as being from "Bermuda and South Carolina to Rio de Janeiro and in tributaries on all sides of the Gulf of Mexico." This fish is relatively common along parts of the Mississippi Coast, being found inshore along mud-bottomed areas. Baughman (1950) reported this fish from Texas, and Hoese (1958) stated that one specimen had been seen at Galveston.

# Family Gobiidae - Gobies

Evorthodus lyricus (Girard). Lyre goby

A total of nine specimens was taken, and catch data are presented in table 21.

Eight live lyre gobies were taken from the pools at station 7. Five partially decayed fish of this species were noted. In addition to *E. lyricus* several *Eleotris pisonis* (previously discussed) and *Lucania parva* were obtained from the pools.

Sexual dimorphism in this species first led to the placement of both sexes in different genera; the male being considered as *Gobius lyricus* and the female as *Evorthodus breviceps*. Ginsburg (1931) reported that both were the same species, and noted that this fish was not found on the open beach in Louisiana but was somewhat localized to a few salt water ponds. Ginsburg (1931) furthermore added that this species was most abundant in two mud-bottomed, marshy lagoons which connected with Barataria Bay and became disconnected ponds at low tide.

Gunter (1945) reported taking thirty-one specimens of this goby. Briggs (1956) gave the range of this species as being from Chesapeake Bay to Guiana and throughout the Gulf of Mexico.

TABLE 21 - Evorthodus lyricus

Date	Station	No. of Specimens	Standard Length (mm.)	Total Length (mm.)	Weight (gm.)	Water Temperature	Salinity (ppt.)
<b>1965</b> Oct 19	9 7	5	44-62	67-86	3.0-6.0	32.5	24.8

(Table 21 continued)

Date	Station	No. of Specimens	Standard Length (mm.)	Total Length (mm.)	Weight (gm.)	Water Temperature	Salinity (ppt.)
1966							
July 2	9 15	2	44-68	71-96	2.9-6.5	33.5	2.2
July 3	18	2	46-57	69-79	3.2-4.5	31.8	7.0
	_					Mean Salinity	15.8
Wat	er Tempe	eratures are r	presented in Dea	rees Celsius.		Micall Samility	0.61

# Gobionellus boleosoma (Jordan and Gilbert). Darter goby

A total of eight specimens was taken, and catch data are presented in table 22. Two specimens were captured in August 1965 from the tidal channel at station 10, and in June 1966 two fish were also taken at station 10 in a marsh area far removed from the tidal channel. Four specimens were collected in rather muddy, shallow water at station 18 in late July 1966.

Gunter (1945) collected ripe females in November in Copano Bay. Reid (1954) found no indications of breeding from the larger fish at Cedar Key.

Gobiosoma bosci in that both were taken in the same seine hauls, and neither were collected separately.

TABLE 22 - Gobionellus boleosoma

Date	Station	No. of Specimens	Standard Length (mm.)	Total Length (mm.)	Weight (gm.)	Water Temperature	Salinity (ppt.)
<b>1965</b> Aug 1	8 10	2	26-28	33-35	0.4-0.6	29.3	28.3
1966							
June 9	9 10	2	22-23	29	0.4-0.7	25.7	23.0
July 3	30 18	4	41.45	52-56	1.2-2.0	31.8-32.0	7.0
Water Temperatures are presented in Degrees Celsius.						Mean Salinity	16.3

# Gobiosoma bosci (Lacépède). Naked goby

A total of five naked gobies was taken from two stations, and

catch data are given in table 23. The smallest (15 mm. in total length) and the largest (44 mm. in total length) specimens were taken in August and July, respectively.

Dawson (1966) found indications of a size-salinity relationship for *G. bosci;* a relationship (differing in respect to many fishes) in which members of the medium standard length classes prefer low salinities and "...younger fish are most common at moderate salinities." During the present study *G. bosci* was found at salinities ranging from 7.0 to 28.3 ppt., and as a point of interest it might be noted that the smallest specimen was taken in waters of relatively high salinity, while the largest fish was taken from low salinity waters.

An extended spawning period from early spring through late summer in Mississippi Sound was suggested by Dawson (1966), and he also presented information concerning the growth rate of this species.

TABLE 23 - Gobiosoma bosci

Date	Station	No. of Specimens	Standard Length (mm.)	Total Length (mm.)	Weight (gm.)	Water Temperature	Salinity (ppt.)
<b>1965</b> Aug 1	8 10	3	12-31	15-39	0.1-0.8	29.3	28.3
<b>1966</b> June 9 July 3		1	25 36	31 44	0.7 1.1	25.7 32.0	23.0 7.0
Water Temperatures are presented in Degrees Celsius.						Mean Salinity	23.0

Microgobius gulosus (Girard). Large-mouthed goby

A total of seventy-one specimens was obtained at ten stations and catch data are given in catch table 24. The fish ranged from 22 to 45 mm. in standard length and from 0.2 to 1.3 gms. in weight.

*Microgobius gulosus* was taken at a rather wide salinity range and specimens were found in both rather deep and shallow water areas in which the bottoms with few exceptions were quite muddy.

Reid (1954) and Kilby (1955) reported indications of an extended

breeding season. Kilby (1955) also remarked that "the presence of individuals of 25 mm. or less during all seasons of the year indicates either a continuous breeding season, or very slow growth of the young."

Reid (1954) reported that fish taken from flats throughout the year exhibit seasonal coloration and added that "these variations were probably reflections of the seasonal distribution and abundance of vegetation on the flats." This species is considered to be euryhaline as indicated by its presence in the St. John's River, Florida (Evermann and Kendall, 1900, fide Kilby 1955).

TABLE 24 - Microgobius gulosus

Date	Station	No. Specir male f	mens	-	Total Length (mm.)	Weight (gm.)	Water Temperature	Salinity (ppt.)
1965								
Nov 1	7 38		4	36-45	47-59	0.6-1.3	18.9	17,1
Nov 1	9 14	4	10	22-43	27-55	0.6-1.2	20.0-21.4	9.3
1966								
July 2	10	10	5	28-38	35-49	0.3-0.8	27.0-27.9	26.0
July 2	5 19		1	29	38	0.4	29.6	15.1
July 2	6 21		3	27-31	36-40	0.4-0.5	32.6	14.3
July 2	9 15	1	7	27-45	34-57	0.4-0.8	33.3-33.5	2.2
July 3	0 18	3	13	22-33	26-43	0.2-0.6	31.8	7.0
Aug 2	10	1	2	28-29	37-39	0.4	30.0	24.5
Aug 2	0 23	1	1	32-43	42-56	0.5-0.7	31.6	26.1
Aug 2	6 34		1	39	51	0.9	31.0	19.0
Aug 2	6 35		3	27-28	36-37	0.3	32.0	18.3
Sept 1	38	1		44	56	1.3	32.5	18.0

Mean Salinity 14.2

Water Temperatures are presented in Degrees Celsius.

#### Family Triglidae - Searobins

Prionotus pectoralis Nichols and Breder. Blackwing searobin

Prionotus pectoralis was taken twice. One specimen measuring 69 mm. in standard length and 87 mm. in total length and weighing 7.6 gms. was taken in a seine at station 12 in November 1965. The second fish was captured in a trammel net at station 38 in September 1966. This specimen measured 152 mm. in standard length and 190 mm. in total length and weighed 43.1 gms. The temperatures at stations 12 and 38 were 20.8 and 32.5°C., and the salinities were 7.2 and 18.0 ppt., respectively.

#### Prionotus scitulus Jordan and Gilbert. Slender searobin

Three specimens of this searobin were taken during the present study. Two were collected in shallow water at station 10 in August 1965. The temperature was 30.6°C., and the salinity was 28.3 ppt. The fish measured 38 and 44 mm. in standard length and 47 and 58 mm. in total length and weighed 1.3 and 1.6 gms., respectively. A single specimen was captured at station 38 in September 1966. The fish measured 127 mm. in standard length and 165 mm. in total length and weighed 31.5 gms. The temperature and salinity were 32.5°C. and 18.0 ppts., respectively.

Reid (1954) reported a female (145 mm. in length) which showed slight ovarian development in November and a male (147 mm. in length) which appeared almost ripe in December. Reid (1954) noted that young fish, 20 to 25 mm. in length, were taken during the months of May, June, August, October, and January.

Family Uranoscopidae - Stargazers

Astroscopus y-graecum (Cuvier). Southern stargazer

One large stargazer was taken in November in the tidal channel at station 10 shortly before low tide. The fish measured 155 mm. in standard length and 193 mm. in total length and weighed 151.7 gms. The temperature and salinity were  $19.0^{\circ}$  C. and 29.9 ppt., respectively.

A shock of small magnitude was experienced while placing the specimen in the preservative, sufficiently satisfying the writer's curiosity concerning the electric organs. Gunter (1945) noted that the shocking power is used in getting food and might possibly be employed in repelling enemies.

#### Family Blenniidae - Blennies

Hypsoblennius ianthus (Jordan and Gilbert). Freckled blenny

One *H. ianthus* was collected in several inches of water in August 1966 at station 34. The specimen measured 20 mm. in standard length and 26 mm. in total length. A weight of 2.0 gms. was recorded for this fish. The temperature and salinity were 29.1°C. and 19.9 ppt., respectively.

#### Family Ophidiidae - Cusk-eels

Lepophidium jeannae Fowler. Mottled cusk-eel

One *L. jeannae* taken from station 16 in October 1965 was the only cusk-eel collected during the study. The specimen measured 53.5 mm. in standard length and 55.0 mm. in total length and weighed 0.6 gm. The temperature and salinity were 26.9°C. and 20.0 ppt., respectively.

Family Sphyraenidae - Barracudas

Sphyraena barracuda (Walbaum). Great barracuda

A single small specimen was collected in November 1965 at station 38, a landlocked lagoon. The fish measured 66 mm. in standard length and 75 mm. in total length and weighed 1.6 gms. The temperature and salinity were 17.1°C. and 18.9 ppt., respectively.

DeSylva (1963) discussed the ecology of young barracuda, and remarked on their disappearance from inshore areas and movement to deeper water with the onset of winter. The present specimen could have reached station 38 during Hurricane Betsy, assuming that this young individual was offshore before the storm. Young barracuda are often numerous in waters surrounding Horn Island during middle and late fall.

Family Mugilidae - Mullets

Mugil cephalus Linnaeus. Striped mullet

Four hundred and twenty-one striped mullet were collected. Gunter (1941) listed *M. cephalus* as one of the four most abundant fishes of the northern Gulf coast. During the present study the majority of specimens were taken in seines; however, a few relatively large specimens were captured in a trammel net. It may be noted that numerous fish avoided capture by leaping over the seines.

Catch data in table 25 show that specimens rnaged from 20 to 238 mm. in standard length and from 2.3 to 345.0 gms. in weight.

Spawning *M. cephalus* were observed in a tidal flow on La Costa Island, Florida in February (Breder, 1940). Gunter (1945) noted that large mullet go to the Gulf in the fall, and spawning occurs from late October to January in the passes on the outside beach. Gunter (1945) found young mullet to be most abundant in January. Reid (1954) collected young from January through March "in shallow waters of sandy beaches" at Cedar Key. Kilby (1955) found a breeding season from October through July at Bayport, and noted that young were taken primarily in the "outer and inner pools" at both Bayport and Cedar Key. Anderson (1958) reported spawning to be offshore from October to February along the south Atlantic coast, and further noted that young apparently move into the "marshy estuarine waters" during January.

During the present study several young ranging from 25 to 37 mm. in total length were taken from two enclosed drainage ditches in December 1965 and in January 1966; adults were neither taken nor observed on either occasion. During August 1965 in collections which were preliminary to the present study neither young nor adul\* *M. cephalus* were taken from either drainage ditch. The specimens probably entered the ditches during a period of high waters.

Specimens were collected at temperatures and salinities ranging from 16.0 to  $33.0^{\circ}$  C. and from 1.7 to 27.0 ppt., respectively. The mean salinity was 8.0 ppt.

TABLE 25 - Mugil cephalus

Date St	ation	No. of Specimens	Standard Length (mm.)	Total Length (mm.)	Weight (gm.)	Water Temperature	Salinity (ppt.)
1965							
Oct 27	23	1	140	161	59.5	26.9	23.0
Nov 2	29	1	156	196	73.6	22.2	22.7
Nov 17	38	5	89-231	115-294	13.9-272.6	18.4-18.9	17.1
Nov 19	14	2	235-238	296-300	352.0-354.0	21.4	9.3
Dec 22	2	25	21-25	25-37	0.1-0.2	16.5	5.0
1966							
Jan 10	4	300	20-27	24-32	0.1-0.3	16.0	5.2
June 17	2	1	56	66	6.8	31.5	5.6
June 20	23	5	83-115	103-124	14.3-23.2	32.0	27.0
July 2	10	2	238	300	291.5	27.4	26.0
July 6	11	16	52-67	64-82	4.1-10.7	33.0	5.1
July 19	23	29	56-107	70-136	4.0-51.2	28.6-31.0	26.4
July 21	6	1	71	86	9.9	30.0	5.5

(Table 25 continued)									
Date	Station	No. of Specimens	Standard Length (mm.)	Total Length (mm.)	Weight (gm.)	Water Temperature	Salinity (ppt.)		
July 2	7 1(B	) 2	46-50	56-61	2.8-4.0	32.7	1.7		
July 2	7 1(C	) 6	61-72	73-87	6.1-10.0	32.8	1.7		
July 2	7 1(D	) 8	44-65	53-81	2.3-8.3	32.8	1.7		
Aug 2	10	12	48-87	61-109	3.1-26.5	28.9-30.0	24.5		
Aug 2	0 23	6	71-117	88-149	11.4-58.5	31.6	26.1		
						Mean Salinity	8.0		

Water Temperatures are presented in Degrees Celsius.

#### Mugil curema Valenciennes. Silver mullet

Seventy-two silver mullet were taken, and catch data are presented in eatch table 26. Kilby (1955) reported that all of his specimens were taken from marsh pools with a mud bottom, and during the present study the majority of fish were also collected from waters over a mud bottom. Reid (1954) failed to take this species at the Cedar Key area.

Specimens ranged from 21 to 232 mm. in standard length and from 0.2 to 285.0 gms. in weight. Large fish were not prevalent; however, several were captured in trammel nets.

This species was found at a rather wide salinity range, 0.6 to 29.0 ppt., and temperatures ranged from 14.1 to 32.5°C. The mean salinity was 8.1 ppt.

Kilby (1955) found fish of 30 mm. or less in length from March to June. Anderson (1957), in addition to presenting information on early development and growth of this species, reported indications of a spring spawning season extending from late March or early April until September. Gunter (1945) noted an apparent spawning period in the late winter and spring in Texas.

TABLE 26 - Mugil curema

Date	Station	No. of Specimens	Standard Length (mm.)	Total Length (mm.)	Weight (gm.)	Water Temperature	Salinity (ppt.)
1965 Aug 1 Oct 1 Nov 2	9 38	2 2 2	36-37 78-82 71-77	44-45 100-106 88-97	0.6-0.6 11.0-12.0 12.0-13.0	31.0 18.9 20.8	28.3 17.1 7.2

(Table 26 continued)

Date :	Station	No. of Specimens	Standard Length (mm.)	Total Length (mm.)	Weight (gm.)	Water Temperature	Salinity (ppt.)
Nov 17	2	3	71-99	89-126	12.0-23.0	16.5	5.0
Nov 21	5	1	84	104	13.2	26-5	29.0
Nov 24	4	2	74-79	90-99	8.7-12.2	20.5	13.1
Dec 22	3	32	60-95	75-117	8.0-18.0	14.1	5.3
Dec 22	29	3	61-225	75-285	8.4-224.0	22.2	22.7
1966							
June 9	10	9	21-41	26-49	0.2-0.4	26.0	23.0
June 1	5 16	1	55	66	6.5	31.5	26.9
July 30	18	2	37-51	45-63	4.2-6.0	32.0	7.0
Aug 23	3 33	6	198-232	252-294	191.0-285.0	32.5	0.6
Aug 29	37	3	59-70	74-87	6.0-9.0	31.8	11.0
Sept 1	38	4	197-230	277-292	240.0-275.0	32.5	18.0

Mean Salinity 8.1

Water Temperatures are presented in Degrees Celsius.

#### Family Atherinidae - Silversides

#### Membras martinica (Valenciennes). Rough silverside

Twenty-six specimens were taken, and catch data are given in table 27. Specimens ranged from 22 to 91 mm. in standard length and from 0.1 to 7.8 gms. in weight. A rather large specimen measuring 109 mm. in total length was collected in August 1966. Gunter (1945) found this species to be most abundant during summer months.

Salinities ranged from 9.3 to 26.0 ppt. Gunter (1945) reported that this species was most abundant in the freshest water and high salinity water with fewer fishes being caught at intermediate salinities. Fish were taken at a mean salinity of 23.3 ppt.

Gunter (1945) found ripe males and females from 63 to 85 mm. length in March and April along the Texas coast and noted that young came into the catches as late as October. Reid (1954) found females ranging from 65 to 75 mm. in length with mature ova in March and noted that fish were not taken during the winter months.

TABLE 27 - Membras martinica

Date	Station	No. of Specimens	Standard Length (mm.)	Total Length (mm.)	Weight (gm.)	Water Temperature	Salinity (ppt.)
1965 Nov 1	9 14	3	22-60	26-72	0.1-1.2	21.4	9.3
1966 July 2 Aug 2		9 14	31-57 44-91	38-68 54-109	0.6-2.4 0.9-7.8	27.4-28.0 28.9-30.0	26.0 24.5
						Mean Salinity	23.3

Water Temperatures are presented in Degrees Celsius.

## Menidia beryllina (Cope). Tidewater silverside

Four thousand eight hundred and seventy-six specimens, constituting 17.1 per cent of the total catch, were taken in 72.1 per cent of all collections. *Menidia beryllina* was second in abundance only to *Poecilia latipinna*.

This euryhaline species was collected in thickly vegetated marsh areas as well as in open waters. Specimens ranged from 15 to 87 mm. in standard length and from 0.1 gm. to 7.5 gms. in weight. Kilby (1955) reported that at Cedar Key a 99 mm. specimen probably constituted a record size. During the present study twelve large fish ranging from 100 to 103 mm. in total length were taken.

Specimens were taken at temperatures ranging from 14.1 to 33.5°C. salinities ranging from 0.6 to 29.9 ppt. Gunter's (1945) specimens in Texas were taken at a mean salinity of 17.5 ppt. During the present study fish were taken at a mean salinity of 20.3 ppt. From catch data in table 28 it is determined that 58.9 per cent of all specimens were taken at salinities of 22.5 ppt. or higher, and 41.1 per cent were taken at salinities of 18.3 ppt. or lower.

Gunter (1945) collected a large number of specimens in Texas and noted the possibility of two spawning peaks. Springer and Woodburn (1960) found similar indications for the Tampa area with the major spawning period extending from spring into early summer.

TABLE 28 - Menidia beryllina

Date	Stat	tion	No. of Specimens	Standard Length (mm.)	Total Length (mm.)	Weight (gm.)	Water Temperature	Salinity (ppt.)
1965								
Aug 1	8	10	38	21-57	26-71	0.1-1.9	29.3-31.0	28.3
Sept :	-	10	121	19-70	24-88	0.1-3.7	28.2-28.9	29.0
Oct 1		16	3	30-30	35.35	0.3-0.3	26.9	23.0
Oct 1	9	5	164	15-69	28-86	0.1-3.5	26.5	29.0
Oct 1	9	8	1	51	62	2.1	26.9	3.9
Oct 2	7	23	24	15-48	21-53	0.3-1.0	26.9	23.0
Nov 2		29	160	33-70	40-86	1.5-3.0	21.7-22.2	22.7
Nov 4		30	17	50-72	62-86	1.3-3.5	21.0	2.6
Nov 4		31	17	49-73	61-88	0.9-3.4	21.1	2.1
Nov 4		32	10	43-69	53-83	1.0-3.8	21.2	11.3
Nov 1		40	13	41-54	50-65	1.7-2.4	18.5	27.1
Nov 1		44	6	42-50	52-61	0.4-1.2	21.0 20.5	27.0 22.5
Nov 1		45 38	13 142	39-53 33-64	53-64 42-78	0.6-1.2 1.2-5.3	18.4-18.9	17,1
Nov 1		38 13	133	33-64 29-66	42-78 36-75	0.7-3.8	20.0	12.1
Nov '		14	3	54-57	64-68	1.0-2.6	20.8-21.4	9.3
Nov 2		2	21	47.78	58-92	1.0-5.0	20.0	9.1
Nov 2		4	4	53-65	6 <b>4</b> -79	1.4-2.4	20.5	13.1
Nov 2		10	71	42.72	57-89	1.3-5.0	18.4-18.7	29.9
Dec 2		2	18	51-62	61-82	2.4-4.6	16.5	5.0
Dec 2		3	17	45-65	55.78	1.4-3.8	14.1	5.3
1966								
June	9	10	207	27-64	35-76	1.7-2.4	25.1-26.0	23.0
June	15	16	6	24-36	30-44	1,2-1,9	30.5-31.2	26.9
June	15	18	270	25-63	31.76	1.2-2.4	31.5	13.3
June		2	6	25-36	30-44	1,0-1,3	31.5	5.6
June	20	23	286	36-61	42-73	1.4-2.7	29.0-32.0	27.0
June	_	24	16	25-41	29-51	0.3-1.5	30.3	4.6
July		10	528	33-66	39-7 <b>9</b>	0.5-3.6	27.0-27.9	26.0
July		27	14	23-75	28-90	0.1-7.5	31,8	12,4
July		11	47	24-64	28-79	0.1-3.5	33.0	5.1
July		28	22 516	39-74	48-89	0.8-7.4	29,4-30,8 28.6-31.0	3.0 26.4
July		23 17	6	21-54 25-36	25-65 30-43	0.1-1.7 0.1-0.6	29.2-31.0	7.5
July		1(/		59-62	70-76	1.8-1.9	32.7	1.7
July		1()		33.35	40-43	0.6-0.7	32.7	1.7
July			(i) 1	57	67	1.2	32.8	1.7
July		15	4	22-59	25-71	0.9-2.8	33.3-33.5	2.2
July		18	590	23-59	27-70	0.1-2.0	31.8-32.0	7.0
Aug		10	269	30-87	36-103	0.3-7.3	28.9-30.0	24.5
Aug		18	519	27-83	32-100	0.2-6.1	29.4-31.0	8.1
Aug		23	345	22-58	27-69	0.1-2.0	31.6-32.5	26.1
Aug	-	33	10	57-65	67-78	1.8-2.5	31.8-32.5	0.6
Aug	26	34	60	18-54	23-65	0.1-1.6	31.7-32.0	18.3
Aug	29	36	13	27-51	32-63	0.2-1.5	31.0-31.5	10.8
Aug	29	37	37	20-51	26-62	0.1-1.4	31.6-31.8	11.0
Aept	t 1	38	1	53	64	1.3	32.1	18.0

Water Temperatures are presented in Degrees Celsius.

Mean Salinity 20.3

#### Order Pleuronectiformes

## Family Bothidae - Lefteyed flounders

Etropus crossotus Jordan and Gilbert. Fringed flounder

During the present study seven specimens were collected, and catch, records are presented in table 29. The fish were seined over bottoms ranging from hard sand to extremely soft mud.

Gunter (1945) indicated that *E. crossotus* apparently seldom ventures into brackish water, and Gunter and Hall (1965) found *E. crossotus* at salinities ranging from 18.0 to 33.7 ppt. During the present study salinities ranging from 7.5 to 27.0 ppt. were noted for waters from which specimens were taken.

Reid (1954) collected small fish (23 to 25 mm.) in June and October and suggested an extended breeding season during spring and summer. Miller (1965) presented data which supports the spawning period reported by Reid (1954).

TABLE 29 - Etropus crossotus

Date	Station	No. of Specimens	Standard Length (mm.)	Total Length (mm.)	Weight (gm.)	Water Temperature	Salinity (ppt.)
1966							
June 2	20 23	3	44-54	55-68	1.2-2.1	31.8-32.0	27.0
July 2	3 17	2	42-46	54-60	1.1-1,3	29.2	7.5
Aug 2	6 34	2	51-5 <b>5</b>	65-72	3.0-3.5	29.1	19.0
						Mean Salinity	19.1

Water Temperatures are presented in Degrees Celsius.

## Citharichthys spilopterus Gunther. Bay whift

Only one fish was taken during the present study, and it was collected in November 1965 at station 12. The bottom was extremely muddy and soft; a fact which made seining quite difficult. The specimen measured 70 mm. in standard length and 83 mm. in total length and weighed 10.4 gms. The temperature and salinity were 18.9°C. and 7.2 ppt., respectively.

Gunter (1945) caught this fish at salinities ranging from 2.5 to 36.7 ppt.; however, he noted that it was most abundant at salinities above 15.0 ppt.

Paralichthys albigutta Jordan and Gilbert. Gulf flounder

Four specimens were collected, and all fish were taken from station 10 in shallow water over a sand bottom. One fish measuring 91 mm. in standard length and 118 mm. in total length and weighing 14.8 gms. was taken in August 1965. The temperature and salinity were 31.0°C. and 28.3 ppt., respectively. Three specimens were obtained in June 1966. These fish ranged from 42 to 83 mm. in standard length, from 52 to 102 mm. in total length, and from 1.8 to 13.5 gms. in weight. Temperatures ranged from 25.7 to 26.0°C., and the salinity was 23.0 ppt.

Gunter (1945) took only twelve specimens of *P. albigutta* in Texas. Jordan and Swain (1884) and Reid (1954) noted that this species was the most common of the flounders at Cedar Key, Florida. Kilby (1955) reported only one specimen from a marsh pool at Cedar Key.

Reid (1954) noted for this species a breeding season at Cedar Key which appeared to be in late fall or early winter and added that growth appeared to be rapid up to 55 mm. The writer took two specimens in June 1966 measuring 52 and 61 mm. in total length.

Paralichthys lethostigma Jordan and Gilbert. Southern flounder

A total of five specimens was taken during the present study, and table 30 presents the catch data for this species. Three fish were collected in seines, and two specimens were snared in a trammel net.

The salinity range at which the specimens were captured was from 8.1 to 18.0 ppt. The mean salinity was 15.7 ppt. Gunter (1945), in respect to his study in Texas, states: "Apparently this fish, at least in the sizes caught, prefers bay and less salty water."

Stomachs of the two specimens taken in November 1965 were examined; the stomach of a 494 mm. (total length) fish contained an entire *C. variegatus*, three partially digested *M. beryllina*, one penaeid shrimp, and a small quantity of unidentifiable material.

Four *C. variegatus* and one penaeid shrimp were taken from the stomach of a 277 mm. (total length) fish.

TABLE 30 — Paralichthys lethostigma

Date	Station	No. of Specimens	Standard Length (mm.)	Total Length (mm.)	Weight (gm.)	Water Temperature	Salinity (ppt.)
<b>1965</b> Nov		2	222-438	277-494	206.0-567.0	18.9	17.1
<b>1966</b> Aug ' Sept	15 18	1 2	188 186-419	221 220-475	125.4 160.0-907.0	29.4 31.3	8.1 18.0
						Mean Salinity	15-7

Water Temperatures are presented in Degrees Celsius.

## Family Soleidae - Soles

Trinectes maculatus (Bloch and Schneider). Southern hogchoker

A total of four specimens was taken, and catch data are presented in table 31. Seine hauls in which the fish were taken were made over bottoms consisting of sand and very little mud.

Kilby (1955) noted that this fish has been taken from several "fresh water situations in Florida." This euryhaline species was taken by Gunter (1945) in greatest numbers in salinities above 30.0 ppt. Gunter and Hall (1965) collected over four hundred specimens at a mean salinity of 1.98 ppt. The specimens taken during the present study were collected at salinities ranging from 8.1 to 26.4 ppt., with a mean salinity of 15.3 ppt. Temperatures ranged from 25.7 to 31.0°C.

TABLE 31 - Trinectes maculatus

Date	Stat	ion	No. of Specimens	Standard Length (mm.)	Total Lengti: (mm.)	Weight (gm.)	Water Temperature	Salinity (ppt.)
1966								
June	15	18	2	65-76	80-95	12.0-18.0	25.7-26.0	13.3
July 1	19 :	23	1	96	117	22.1	286	26.4
Aug 1	5	18	1	65	80	10.5	29.4-31.0	8.1
							Mean Salinity	15.3

Water Temperatures are presented in Degrees Celsius.

## Family Cynoglossidae - Tonguefishes

Symphurus plagiusa (Linnaeus). Tonquefish

Six tonguefish were collected, and catch data are presented in table 32. Symphurus plagiusa was taken at salinities and temperatures ranging from 18.0 to 28.3 ppt. and from 26.9 to 32.5°C., respectively. Gunter (1945) collected several tonguefish at salinities ranging from 17.1 to 36.7 ppt. and remarked that this species shows preference for waters of high salinity. Reid (1954) took specimens at Cedar Key after a hurricane from waters with a salinity of 15.4 ppt.

Springer and Woodburn (1960) captured their smallest specimen during October in the Tampa area. Gunter and Hall (1963) found the smallest fish in the St. Lucie estuary during October. During the present study the smallest specimen, 24 mm. in standard length, was also collected in October.

TABLE 32 - Symphurus plagiusa

Date	Station	No. of Specimens	Standard Length (mm.)	Total Length (mm.)	Weight (gm.)	Water Temperature	Salinity (ppt.)
1965							
Aug 1	8 10	2	25-50	28.54	0.5-1.1	29.3-30.6	28.3
Oct 2	7 23	2	24-40	27-44	0.4-0.9	26.9-27.1	23.0
1966							
Aug 2	0 23	1	106	115	14.1	31.6-32.5	26.1
Sept 1		1	102	111	12.0	31.3	18.0
oopt	. 30	•	102	, , ,	12.0		10.0
						Mean Salinity	24.5

<sup>\*</sup>Water temperatures are presented in degrees celsius.

#### Order Gobiesociformes

## Family Gobiesocidae - Clingfishes

Gobiesox strumosus Cope. Clingfish

A single, small specimen of *G. strumosus* was collected in September 1966 at station 38. The fish measured 21 mm. in standard length

and 27 mm. in total length and weighed 0.3 gms. The temperature and salinity were 32.5°C. and 18.0 ppt., respectively.

#### Order Tetraodontiformes

Family Balistidae - Triggerfishes and Filefishes

Alutera schoepfi (Walbaum) Orange filefish

A single specimen measuring 84 mm. in standard length and 155 mm. in total length and weighing 4.1 gms. was taken at station 12 in November 1965. The temperature was 20.8°C. and the salinity was 7.2 ppt.

#### Order Batrachoidiformes

Family Batrachoididae - Toadfishes

Porichthys porosissimum (Cuvier). Midshipman

A single specimen measuring 112 mm. in standard length and 125 mm. in total length and weighing 33.3 gms. was collected at station 10 in July 1966. The temperature was  $27.4^{\circ}$  C., and the salinity was 26.0 ppt.

#### DISCUSSION

Members of the families Poeciliidae, Cyprinodontidae, Atherinidae, Mugilidae, Sciaenidae, Engraulidae, Sparidae, and Gobiidae were the significant components of the Horn Island ichthyofauna (tables 4, 5, 6, 7, and 8), in that each was represented in respectable numbers, and all were collected from the majority of stations. The number of specimens within these families comprised 99.2 per cent of the total catch.

As shown in table 5 members of the families Poeciliidae, Cyprinodontidae, and Atherinidae contributed most conspicuously to the fish population. Other families which were encountered formed somewhat less conspicuous elements in the population. Cyprinodon variegatus, Fundulus similis, Gambusia affinis, Menidia beryllina, and Poecilia latipinna were found to be quite abundant and were encountered most

TABLE 4
NUMBER OF TIMES SPECIES COLLECTED AND
NUMBER OF SPECIMENS

	Tota	al
	Times Taken	Number
Negaprion brevirostris	1	1
Sphyrna tiburo	1	1
Dasyatis sabina	2	3 1
Lepisosteus oculatus	1	
Lepisosteus spatula	4	19
Elops saurus	2	2
Megalops atlanticus	4 2 2	2 2
Alosa chrysochloris	1	1
Dorosoma petenense	1	1
Harengula pensacolae	2	5
Anchoa hepsetus	2 <i>5</i>	<i>253</i>
Anchoa mitchilli	4	32
Synodus foetens	3	5
Galeichthys felis	3	14
Strongylura marinus	4 3 3 2	2
Hyporhamphus unifasciatus	1	1
Adinia xenica	14	209
Cyprinodon variegatus	46	4,532
Fundulus grandis	24	146
Fundulus pulvereus	4	8
Fundulus similis	44	3,782
Lucania parva	21	1,996
Gambusia affinis	29	4,592
Poecilia latipinna	46	6,782
Syngnathus Iouisianae		9
Syngnathus scovelli	2	2
	3 2 2	2 2
Centropristes philadelphicus	1	1
Caranx crysos Caranx hippos	1	1
Caranx Inppos Caranx latus	2	5
	2 1 2 6	1
Chloroscombrus chrysurus	2	14
Oligoplites saurus	6	83
Eucinostomus argenteus	1	9
Orthopristis chrysopterus	1	237
Bairdiella chrysura		58
Cynoscion nebulosus	7 2 7	7
Larimus fasciatus	7	43
Leiostomus xanthurus	3	43 11
Menticirrhus americanus	3	1.1

TABLE 4 (continued)

	Times Taken	Number
Menticirrhus littoralis	1	6
Micropogon undulatus	3	13 2 4
Sciaenops ocellatus	3 2	2
Stellifer lanceolatus	1	4
Archosargus probatocephalus	2	4
Lagodon rhomboides	2	4
Eleotris pisonis	1	8
Evorthodus lyricus	3	
Gobionellus boleosoma	3	9 8 5
Gobiosoma bosci	2 2 1 3 3 3 12 2	
Microgobius gulosus	12	71
Prionotus pectoralis	2	2 3
Prionotus scitulus	2	3
Astroscopus y-graecum	1	1
Hypsoblennius ianthus	1	1
Lepophidium jeannae	1	1
Sphyraena barracuda	1	1
Mugil cephalus	13	421
Mugil curema	15	72
Membras martinica	3	26
Menidia beryllina	44	4,876
Etropus crossotus	3	7
Citharichthys spilopterus	1	1
Paralichthys albigutta	2	4
Paralichthys lethostigma	2 3 3	5
Trinectes maculatus		4
Symphurus plagiusa	4	6
Gobiesox strumosus	1	1
Alutera schoepfi	1	1
Porichthys porosissimum	1	1

TABLE 5
CONTRIBUTION OF EACH FAMILY TO TOTAL CATCH

CONTRIB	THON OF EACH PAINIL		
FAMILY	COMMON NAME	SPECIES DENSITY	TOTAL NUMBER OF SPECIMENS
Poeciliidae	Livebearers	2	11,374
Cyprinodontidae		6	10,673
Atherinidae	Silversides	2	4,902
Mugilidae	Mullets	2	493
Sciaenidae	Croakers & Drums	9	381
Engraulidae	Anchovies	2 2 9 2 2	285
Sparidae	Porgies	2	154
Gobiidae	Gobies	4	93
Leiognathidae	Mojarras	1	83
Carangidae	Jacks & Pompanos	5 2 4	22
Lepisosteidae	Gars	2	20
Bothidae	Lefteyed flounders		17
Ariidae	Marine catfishes	1	14
Syngnathidae	Pipefishes	2	11
Pomadasyidae	Grunts	1	9
Eleotridae	Sleepers	1	8 7
Clupeidae	Herrings	3	7
Cynoglossidae	Tonguefishes	1	6 5 4 4 3 2 2
Synodontidae	Lizard fishes	1	5
Triglidae	Sea robins	2	5
Soleidae	Soles	1	4
Elopidae	Tenpounders & Tarpons	2	4
Dasyatidae	Stingrays	1	3
Serranidae	Sea basses	1	2
Belonidae	Neddlefishes	1	2
Carcharhinidae	Requiem sharks	1	1
Sphyrnidae	Hammerhead sharks	1	1
Hemiramphidae	Halfbeaks	1	1
Sphyraenidae	Barracudas	1	1
Uranoscopidae	Stargazers	1	1
Batrachoididae	Toadfishes	1	1
Ophidiidae	Cusk-eels	1	1
Blenniidae	Blennies	1	1
Gobiesocidae	Clingfishes	1	1
Balistidae	Filefishes	1	1

# TABLE 6 LIST OF FISHES CAUGHT WITH LESS THAN 100 SPECIMENS IN THE TOTAL CATCH

## 1 Specimen

Negaprion brevirostris Sphyrna tiburo Lepisosteus oculatus Alosa chrysochloris Dorosoma petenense Hyporhamphus unifasciatus Caranx crysos Caranx hippos Chloroscombrus chrysurus Sphyraena barracuda Astroscopus y-graecum Hypsoblennius ianthus Lepophidium jeannae Citharichthys spilopterus Gobiesox strumosus Alutera schoepfi Porichthys porosissimum

## 2 to 4 Specimens

Dasyatis sabina
Elops saurus
Megalops atlanticus
Strongylura marinus
Syngnathus scovelli
Centropristes philadelphicus
Archosargus probatocephalus
Sciaenops ocellatus
Stellifer lanceolatus
Prionotus pectoralis
Prionotus scitulus
Paralichthys albigutta
Trinectes maculatus

## 5 to 10 Specimens

Harengula pensacolae Synodus foetens Fundulus pulvereus Syngnathus louisianae Caranx latus Orthopristis chrysopterus (continued)

Larimus fasciatus
Menticirrhus littoralis
Eleotris pisonis
Evorthodus lyricus
Gobionellus boleosoma
Gobiosoma bosci
Etropus crossotus
Paralichthys lethostigma
Symphurus plagiusa

11 to 25 Specimens

Lepisosteus spatula Galeichthys felis Oligoplites saurus Menticirrhus americanus Micropogon undulatus

26 to 50 Specimens

Anchoa mitchilli Leiostomus xanthurus Membras martinica

51 to 100 Specimens

Eucinostomus argenteus Cynoscion nebulosus Microgobius gulosus Mugil curema

Total - 611 Percentage of Total Catch - 2.1

TABLE 7
TOTAL NUMBER AND PERCENTAGE OF THE TOTAL
CATCH (IN DECREASING ORDER) FOR ALL SPECIES
WITH MORE THAN 100 SPECIMENS

SCIENTIFIC NAME	COMMON NAME	CATCH TOTAL NO.	PERCENTAGE OF TOTAL CATCH
Poecilia latipinna	Sailfin molly	6,782	23.7
Menidia beryllina	Tidewater silverside	4,876	17.1
Gambusia affinis	Mosquitofish	4,592	16.1
Cyprinodon	Southern sheeps-		
variegatus	head killifish	4,532	15.9
Fundulus similis	Longnose killifish	3,782	13.2
Lucania parva	Rainwater killifish	1,996	7.0
Mugil cephalus	Striped mullet	421	1.5
Anchoa hepsetus	Striped anchovy	253	.9
Bairdiella chrysura	Silver perch	237	.8
Adinia xenica	Diamond killifish	209	.7
Lagodon	Pinfish		
rhomboides		150	.5
Fundulus grandis	Gulf killifish	146	.5
	Total:	27,976	97.9

TABLE 8
TOTAL NUMBER OF SPECIES TAKEN BY ALL TYPES
OF COLLECTION GEAR

SPECIES	SEINES	TRAMMEL NETS	BRAIL NET	CAST NET
Negaprion brevirostris		1		
Sphyrna tiburo		1		
Dasyatis sabina	3			
Lepisosteus oculatus		1		
Lepisosteus spatula	1	18		
Elops saurus		2		
Megalops atlanticus	2			
Alosa chrysochloris	1			
Dorosoma petenense		1		

TABLE 8 (continued)

	Continue	continuea)				
SPECIES	SEINES	TRAMMEL NETS	BRAIL NET	CAST NET		
Harengula pensacolae	5					
Anchoa hepsetus	253					
Anchoa mitchilli	32					
Synodus foetens	5					
*Galeichthys felis	14					
Strongylura marina	2					
Hyporhamphus unifasciatus			1			
Adinia xenica	209					
Cyprinodon variegatus	4,520		12			
Fundulus grandis	142		4			
Fundulus pulvereus	8					
Fundulus similis	3,771			11		
Lucania parva	1,990			6		
Gambusia affinis	4,592					
Poecilia latipinna	6,778			4		
Snygnathus Iouisianae	9 2 2					
Syngnathus scovelli	2					
Centropristis philadelphicus	2	4				
Caranx crysos	4	1				
Caranx hippos	1					
Chlaracan have above	5	1				
Chloroscombrus chrysurus	1.4	1				
Oligoplites saurus	14 83					
Eucinostomus argenteus Orthopristis chrysopterus	9					
Bairdiella chrysura	237					
Cynoscion nebulosus	57	1				
Larimus fasciatus	1	6				
Leiostomus xanthurus	37	6				
Menticirrhus americanus	11	J				
Menticirrhus littoralis	6					
	U	13				
Micropogon undulatus Sciaenops ocellatus		2				
Stellifer lanceolatus		4				
Archosargus probatocephalus		4				
Lagodon rhomboides	149	'				
Eleotris pisonis	8					
Evorthodus lyricus	9					
Gobionellus boleosoma	9					
Gobiosoma bosci	5					
Microgobius gulosus	71					
Prionotus pectoralis	1	1				
Prionotus scitulus	2	1				

TABLE 8 (continued)

SPECIES	SEINES	TRAMMEL NETS	BRAIL NET	CAST NET
Astroscopus y-grae	cum	1		
Hypsoblennius ian	thus	1		
Lepophidium jean	nae	1		
Sphyraena barracu	da	1		
Mugil cephalus		414	7	
Mugil curema		64	12	1
Membras martinica	9	26		
Menidia beryllina		4,876		
Etropus crossotus		7		
Citharichthys spile	pterus	1		
Paralichthys albigu	itta	4		
Paralichthys lethos	stigma	3	2	
Trinectes maculati	IS .	4		
Symphurus plagius	sa	6		
Gobiesox strumosi	us	1		
Alutera schoepfi		1		
Porichthys porosis	simum	1		

<sup>\*</sup> One Galeichthys felis was taken on hook and line

frequently. These species contributed 86.0 per cent of the total catch. *Poecilia latipinna* was found to be the most abundant species, and the number of this fish represented 23.7 per cent of the total catch. The poeciliids and cyprinodonts were very close in respect to numbers taken, and in terms of abundance these two groups far outnumbered the other families, this being due to their ability to maintain resident breeding populations within the inland marsh area.

Table 5 suggests that families Leiognathidae through Balistidae contributed little to the community. Many of the fishes in these groups (table 6) were considered to be only visitants to the inland waters, gaining entrance via tidal channels and during unusually high storm tides. The majority of these fishes are not known to complete their life histories in brackish marshes, thereby eliminating the establishment of successful breeding populations.

Consideration must be given to the fact that certain species which were taken less frequently and less abundantly may have had an ability to elude capture by seines and nets; also, due to the characteristics of certain stations, desirable collecting procedures were often curtailed.

Length-frequency curves were constructed for several of the more numerous species; however, the curves were of little significance in following the growth of any certain age group and were not presented.

An arrangement of fishes by salinity classes is shown in table 9. The salinity range was divided into sections of 4.9 ppt. each. The number of fishes taken from waters with salinities ranging from 25.0 to 29.9 ppt. far outranked the total number of fishes from any other salinity class. This number represented 38.5 per cent of the total catch. Percentages of the total catch within the other salinity classes were as follows: fresh to 4.9, 5.4 per cent; 5.0 to 9.9, 19.4 per cent; 10.0 to 14.9, 10.1 per cent; 15.0 to 19.9, 4.5 per cent; 20.0 to 24.9, 22.1 per cent. Within all salinity classes the predominant species were members of the Poeciliidae and Cyprinodontidae.

Station 10 was the only area from which sever monthly collections were taken. Station 23 was visited on four occasions; stations 2 and 18 received three visits each; stations 4, 16, and 38 were sampled twice. All other areas were reached only once. Certain environmental factors

TABLE 9

DISTRIBUTION OF FISHES BY SALINITY CLASSES (ppt.)

SPECIES	FRESH-4.9	5.0-9.0	10.0-14.9	15.0-19.9	20.0-24.9	25.0-29.9	SALINITY RANGE	TOTAL NUMBER
Negaprion brevirostris						1	26.0	1
Sphyrna tiburo					1		24.5	1
Dasyatis sabina			2		1		13.3-23.0	3
Lepisosteus oculatus	1						0.6	1
Lepisosteus spatula	12	1		6			0.6-18.0	19
Elops saurus		1			1		7.0-22.7	2
Megalops atlanticus	1				1		1.7-21.5	2
Alosa chrysochloris						1	29.0	1
Dorosoma petenense				1			17.1	1
Harengula pensacolae				3		2	17.1-28.3	5
Anchoa hepsetus				7	15	231	17.1-29.0	253
Anchoa mitchilli		2		1		29	7.0-29.0	32
Synodus foetens					3	2	23.0-28.3	5
Galeichthys felis				4		10	17.1-29.0	14
Strongylura marina					2		23.0-24.5	2
Hyporhamphus unifasciatus:						1	27.0	1
Adinia xenica	1	21	23	110	22	32	1.7-26.9	209
Cyprinodon variegatus	233	797	721	422	894	1,456	0.6-29.0	4,532
Fundulus grandis	18	49	17	9	29	24	0.6-29.0	146
Fundulus pulvereus	5	2	1				1.7-12.1	8
Fundulus similis	83	788	413	151	602	1,745	1,7-29.0	3,782
Lucania parva	199	182	4	190	826	595	0.0-27.1	1,996
Gambusia affinis	139	766	440		1,150	2,097	0.0-27.1	4,592
Poecilia latipinna	724	1,220	746	114	1,674	2,304	0.6-29.0	6,782

92

TABLE 9 (continued)!)

SPECIES	FRESH-4.9	5.0-9.0	10.0-14.9	15.0-19.9	20.0-24.9	25.0-29.9	SALINITY RANGE	TOTAL NUMBER
Syngnathus Iouisianae		1			8	1	23.0-28.3	9
Syngnathus scovelli		1			1		7.5-23.0	2
Centropristes philadelphicus		1		1			7.2-18.0	2
Caranx crysos						1	26.0	1
Caranx hippos					1		23.0	1
Caranx latus			1		4		12.1-22.7	5
Chloroscombrus chrysurus		1					9.3	1
Oligoplites saurus						14	28.3	14
Eucinostomus argenteus			1	3	1	78	9.3-29.0	83
Orthopristis chrysopterus					9		23.0	9
Bairdiella chrysura					237		23.0	237
Cynoscion nebułosus		18			22	18	7.5-28.3	58
Larimus fasciatus				7			19.0	7
Leiostomus xanthurus		8	8	4	16	7	5.1-27.0	43
Menticirrhus americanus		3			1	7	8.1-26.1	11
Menticirrhus littoralis		6					7.5	6
Micropogon undulatus		3		5		5	7.5-26.0	13
Sciaenops ocellatus				2			17.1-18.0	2
Stellifer lanceolatus						4	26.0	4
Archosargus probatocephalus				4			17.1-18.0	4
Lagodon rhomboides	1	29	13	6	65	3 <b>6</b>	2.2-29.0	15 <b>0</b>
Eleotris pisonis					8		24.8	8
Evorthodus lyricus	2	2			5		2.2-24.8	9
Gobionellus boleosoma		4			2	2	7.0-28.3	8
Gobiosoma bosci		1			1	3	7.0-28.3	5
Microgobius gulosus	8	30	3	10	3	17	2.2-26.1	71

TABLE 9 (continued))

SPECIES	FRESH-4.9	5.0.9.9	10.0-14.9	15.0-19.9	20.0-24.9	25.0-29.9	SALINITY RANGE	TOTAL NUMBER
Prionotus pectoralis		1		1			7.2-18.0	2
Prionotus scitulus				1		2	18.0-28.3	3
Astroscopus y-graecum						1	29.9	1
Hypsoblennius ianthus				1			19.0	1
Lepophidium jeannae					1		20.0	1
Sphyraena barracuda				1			18.9	1
Mugil cephalus	16	345		5	14	41	1.7-27.0	421
Mugil curema	6	39	5	6	12	4	0.6-29.0	72
Membras martinica		3			14	9	9.3-26.0	26
Menidia beryllina	95	1,227	481	203	676	2,194	0.6-29.9	4,876
Etropus crossotus		2		2		3	7.5-27.0	7
Citharichthys spilopterus		1					7.2	1
Paralichthys albigutta					3	1	23.0-28.3	4
Paralichthys lethostigma		1		4			8.1-18.0	5
Trinectes maculatus		1	2			1	8.1-26.4	4
Symphurus plagiusa				1	2	3	18.0-28.3	6
Gobiesox strumosus				1			18.0	1
Alutera schoepfi		1					7.2	1
Potichthys porosissimum						1	26.0	1
TOTALS								
	1,544	5,557	2,881	1,286	6,327	10,992		

which are given for each station in table 1 may be related to all species collected from the respective areas, also the types of gear by which fishes were taken are presented in table 8.

A discussion of the population composition within the major station categories follows:

1. A large number of specimens was taken from station 10, the lagoon which is permanently connected to Mississippi Sound, and the total number of fishes was represented by 38 species and accounted for 23.4 per cent of the total catch. During 1965 samples were obtained in August, September, and November, and during 1966 visits were made in June, July, and August. The November 1965 sample was guite unrepresentative of the area and poor in terms of total catch. This can be accounted for in part due to undesirable weather conditions which hindered collecting procedures. Fundulus similis, Lagodon rhomboides, and Menidia beryllina were taken during all collecting months with the exception of November. Of these species only Menidia beryllina appeared in the November sample; however, the validity of this sample for the purposes of comparison has previously been mentioned. Five species, Anchoa hepsetus, Cynoscion nebulosus, Cyprinodon variegatus, Gambusia affinis, and Poecilia latipinna, appeared in the majority of monthly samples.

In June several species which were not encountered during other months of sampling at station 10 were collected. The list was comprised of Caranx hippos, Bairdiella chrysura, Orthopristis chrysopterus, and Syngnathus scovelli. During the period of collecting the temperature of the water ranged from 25.1 to 26.0°C., and the salinity was 23.0 ppt. Only during the month of July were Caranx crysos, Micropogon undulatus, Negaprion brevirostris, Porichthys porosissimum, and Stellifer lanceolatus collected. Water temperatures ranged from 27.0 to 28.0° C., and the salinity was 26.0 ppt. during that month. Harengula pensacolae, Prionotus scitulus, Sphyrna tiburo, and Symphurus plagiusa were taken only in August. The temperature of the water at this time ranged from 28.9 to 30.0°C., and the salinity was 24.5 ppt. One species, Galeichthys felis, which is common in the waters of Mississippi Sound appeared only in September; the temperature range was 28.2 to 28.9° C., and the salinity was 29.0 ppt. During the November collecting period at station 10, water temperatures ranged from 18.4 to 19.0°C., and 6. Two species, *Gambusia affinis* and *Lucania parva* were the only fishes taken from rainwater ponds. The number of these fishes accounted for 0.21 per cent of the total catch.

#### SUMMARY

An investigation of the fish population within the inland waters of Horn Island, Mississippi was made from August 1965 to September 1966. The objective of the study was to ascertain what species compose the fish population and their relative abundance.

Horn Island is a member of the chain of barrier islands which is associated with Mississippi Sound. The island is bordered by Horn Island Pass to the east and Dog Keys Pass to the west, and lies with its center in Latitude 30° 14′ and Longitude 88° 40′. The island is some twelve miles long and is approximately three-fourths mile across at the widest point.

Forty-nine collecting stations were established, and these were categorized as being either a lagoon, pond, pool, or ditch. One lagoon was permanently connected with Mississippi Sound, while other lagoons, ponds, pools, and ditches were temporarily influenced by waters of the Sound.

During severe storm conditions landlocked areas are often flooded by elevated seas. Small pools are occasionally created at such times. Heavy rainfall accounts for the presence of temporary freshwater pools. The majority of areas are shallow, and several support submerged aquatics. The greater number of sampled areas have bottoms which are composed of mud and some sand, and when disturbed during collecting activities the water becomes rather murky.

A salinity range from fresh to 29.9 ppt. was noted for the sampled bodies of water. No hypersaline waters were encountered. In several areas an influx of fresh water, resulting either from rainfall or flowing artesian wells, was considered a compensatory factor when reflecting upon the effects of evaporation. The highest salinity readings were noted for areas which were influenced by the waters of Mississippi Sound during high tide.

Water temperatures ranged from 14.1 to 33.5°C. The lowest and highest readings were recorded in December and July, respectively.

During the course of the study 28,587 specimens were collected in 194 hauls. The total catch included 69 species representing 58 genera and 35 families. Fishes were collected in trammel nets, seines, a cast net, and a brail net, and were preserved in 10 per cent formalin. All specimens were identified, counted, measured, and weighed.

The waters investigated were populated by both marine and brackish water fishes. Several euryhaline species were taken from both fresh water and water which was approaching fresh; however, no true fresh water fishes were obtained.

Cyprinodon variegatus, Fundulus similis, Gambusia affinis, Menidia beryllina, and Poecilia latipinna were taken in large numbers and were the most frequently encountered species. Their numbers formed 86.0 per cent of the total catch. Of these fishes Poecilia latipinna was the most abundant and represented 23.7 per cent of the catch.

The greater number of species taken during the course of the investigation were not known to complete their life histories in areas such as those examined and, therefore, were not considered to be permanent residents. The killifishes and poeciliids were capable of completing their life histories in the majority of areas examined and, due to their established resident breeding populations, contribute most to the permanent occupancy of the inland waters of Horn Island.

### **ACKNOWLEDGEMENTS**

I am grateful to Dr. Gordon Gunter for suggesting the study and support during the period of research. I would like to acknowledge Dr. Walter Abbott who supported the work in part by means of N.S.F. Grant GB-3452. Mr. J. Y. Christmas, Mr. C. E. Dawson, and Dr. Harold Howse offered helpful suggestions. Dr. E. Avery Richmond supplied a great deal of inspiration and many interesting facts concerning Horn Island.

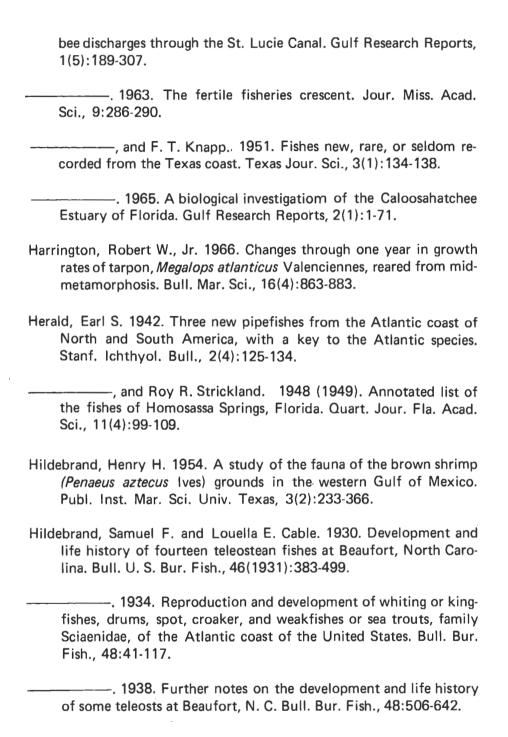
I am indebted to other colleagues whose spirit of cooperation made collecting procedures easier: Messrs. Boyd Kynard, Richard Bennett, Dean Harrell, Milton Catchot, and Bruce Tansey. Appreciation is extended to Miss Linda Oakes, Mr. M. S. Ware, and Mr. H. L. Moore, Jr. for their technical assistance in preparing the manuscript. Mr. O. D. Ballard freely gave of his knowledge of photography, and gratitude to him is in order.

## LITERATURE CITED

- Anderson, William W. 1957. Early development, spawning, growth and occurrence of the Silver Mullet (*Mugil curema*) along the South Atlantic Coast of the United States. Fish. Bull. 119, 57:III + 397-414.
- Striped Mullet (*Mugil cephalus*) along the South Atlantic coast of the United States. Fish. Bull. 144, 58:IV + 501-519.
- Baughman, J. L. 1950. Random notes on Texas fishes, Part II. Texas Jour. Sci., 2(2): 242-263.
- Berry, Frederick H. 1959. Young jack crevalles (Caranx species) of the southeastern Atlantic Coast of the United States. Fish. Bull. 152, 59:IV + 535.
- fishes (Belonidae) from the Western Atlantic. Copeia, (1):152-160.
- Breder, Charles M., Jr. 1940. The spawning of *Mugil cephalus* on the Florida West Coast. Copeia, (2):138-139.
- Briggs, John C. 1956. The fishes of Florida and their distribution. Mimeo. Report: 1-80.
- Brown, Jerram L. 1957. A key to the species and subspecies of the cyprinodont genus *Fundulus* in the United States and Canada east of the continental divide. Jour. Wash. Acad. Sci., 47(3): 71-77.

- Caldwell, David K. 1957. The biology and systematics of the pinfish, Lagodon rhomboides (Linnaeus). Bull. Fla. St. Mus. Biol. Sci., 2(6): 77-173.
- Casey, John C. 1964. Angler's guide to sharks of the Northeastern United States Maine to Chesapeake Bay. Bur. Sport Fish. and Wildlife Cir., No. 179 (Wash.): 1-32.
- Clark, Eugenie and Katherine von Schmidt. 1965. Sharks of the Central Gulf Coast of Florida. Bull. Mar. Sci., 15(1): 13-83.
- Cook, Fannye A. 1959. Fresh water fishes of Mississippi. Publ. by Miss. Game and Fish Comm.: 1-239.
- Dawson, C. E. 1958. A study of the biology and life history of the spot, Leiostomus xanthurus Lacépède, with special reference to South Carolina. Cont. Bears Bluff Lab., 28: 1-47.
- issippi Sound and Adjacent Waters. I. Gobiosoma. Amer. Mid. Nat., 76(2): 379-409;
- DeSylva, Donald P. 1963. Systematics and life history of the Great Barracuda, *Sphyraena barracuda* (Walbaum). Stud. Trop. Oceanogr., Miami, 1:VIII + 179.
- Evermann, Barton W. 1892. Report upon investigations made in Texas in 1891. Bull. U. S. Fish. Comm., 2(1891): 61-90.
- -----, and William C. Kendall. 1899 (1900). Check-list of the fishes of Florida. Rept. U. S. Comm. Fish and Fisheries: 35-103.
- Fowler, Henry W. 1931. A study of fishes of the southern Piedmont and Coastal Plain. U. S. Acad. Nat. Sci. of Phila. Monog., 7: 362-364.
- Foxworth, Richard D., Richard D. Priddy, Wendell B. Johnson, and Willard S. Moore. 1962. Heavy minerals of sand from recent bea-

- ches of the Gulf Coast of Mississippi and Associated Islands. Bull. Miss. Geo. Survey, 93:1-92.
- Girsburg, Isaac. 1931. Juvenile and sex characters of *Evorthodus Jyricus* (Fam. Gobiidae). Bull. Bur. Fish., 47(5): 117-124.
- Gowanloch, James N. 1932. Sea Fishes and Sea Fishing in Louisiana. Bull. La. Dept. of Cons., (21): 1-187.
- Guest, William C. and Gordon Gunter. 1958. The sea trout or weakfishes (Genus Cynoscion) of the Gulf of Mexico. Gulf States Mar. Fish. Comm., Tech. Sum., 1:1-40.
- Gunter, Gordon. 1938. Seasonal variation in abundance of certain estuarine and marine fishes in Louisiana, with particular reference to life histories. Ecol. Monog., (8): 313-346.
- the Gulf of Mexico, with special reference to the Mississippi-Atchafalaya river system. Copeia, (2):69-72.
- northern Gulf of Mexico, with some records of some rare fishes from the Texas coast. Amer. Midl. Nat., 26(1):194-200.
- Middle America recorded from both fresh and sea water. Amer. Midle Nat., 28(2):305-326.
- Sci. Univ. Texas, 1(1):1-190.
- -------. 1947. Observations on breeding of the Marine Catfish, Galeichthys felis (Linnaeus). Copeia, (4):217-223.
- sas National Wildlife Refuge, with life history notes. Publ. Inst. Mar. Sci. Univ. Texas, 1(2):89-101.
- the St. Lucie Estuary (Florida) in connection with Lake Okeecho-



- Hildebrand, Samuel F. and William C. Schroeder. 1928. The fishes of Chesapeake Bay. Bull. U. S. Bur. Fish., 43(Part 1):1-366.
- Hoese, Hinton D. 1958. A partially annotated checklist of the marine fishes of Texas. Publ. Inst. Mar. Sci. Texas, 5:312-351.
- Bonnetnose Shark, *Sphyrna tiburo*. Texas Jour. Sci., 19(1):69-72.
- Jordan, David S. and Joseph Swain. 1884. Notes on fishes collected by David S. Jordan at Cedar Keys, Florida. Proc. U. S. Nat. Mus., Mus., 7:230-234.
- Joseph, Edwin B. and Ralph W. Yerger. 1956. The fishes of Alligator Harbor, Florida with notes on their natural history. Cont. No. 71, Oceanogr. Inst. Fla. State Univ:111-156.
- Kilby, John D. 1949. A preliminary report on the young striped mullet (*Mugil cephalus* Linnaeus) in two gulf coastal areas of Florida. Quart. Jour. Fla. Acad. Sci., 2(1) (1948):7-23.
- lane Stud. Zool., 2(8):175-247.
- Longley, William H. and Samuel F. Hildebrand. 1941. Systematic catalog of the fishes of Tortugas, Florida. Pap. Tortugas Lab., 34, Carnegie Inst. Wash. Publ. 535:XII + 1-331.
- Marion, Cecil P. 1951. A study of the recent marine sediments in the
   Biloxi Ocean Springs area of the Mississippi Gulf Coast. Unpubl.
   M. S. Thesis, Grad. Fac. Miss. State Univ.: VII + 1-86.
- McKenny, Thomas W., Elizabeth C. Alexander, and Gilbert L. Voss. 1958. Early development and larval distribution of the Carangid fish *Caranx crysos* (Mitchill). Bull. Mar. Sci. Gulf and Caribbean, 8(2):167-200.
- Miller, John M. 1965. A trawl survey of the shallow gulf fishes near Port Aransas, Texas. Publ. Inst. Mar. Sci. Univ. Texas, 10:80-107.

- Miller, Rudolph J. 1959. A review of the seabasses of the genus *Centro- pristes* (Serranidae). Tulane Stud. Zool., 7(2):1-68.
- Moore, Donald R. 1961. The marine and brackish water mollusca of the state of Mississippi. Gulf Research Reports, 1(1):1-58.
- Nichols, John T. 1939. Young *Caranx* in the western North Atlantic. Bull. Bingh. Oceanogr. Coll., 7(2):1-9.
- Pearson, John C. 1929. Natural history and conservation of the redfish and other commercial sciaenids on the Texas coast. Bull. U. S. Bur. Fish., 44(1928):129-214.
- Pessin, L. J., and T. D. Burleigh. 1941. Notes on the forest biology of Horn Island. Mississippi. Ecol., 22(1):70-78.
- Price, Armstrong W. 1954. Shorelines and coasts of the Gulf of Mexico. In Gulf of Mexico, Its Origin, Waters, and Marine Life. Fish. Bull. Fish. Wild. Ser. 55(89):39-65.
- Priddy, Richard R. and Baxter L. Smith. 1964. Recent sedimentation on Horn Island, Mississippi. Compiled report to the Gulf Coast Research Laboratory: 1-5.
- Reid, George K., Jr. 1954. An ecological study of the Gulf of Mexico fishes in the vicinity of Cedar Key, Florida. Bull. Mar. Sci. Gulf and Caribbean, 4(1):1-94.
- Richmond, E. Avery. 1962. The fauna and flora of Horn Island, Mississippi. Gulf Research Reports, 1(2):59-106.
- Rivas, Luis R. 1950. A revision of the American clupeid fishes of the genus *Harengula*, with descriptions of four new subspecies. Proc. U. S. Nat. Mus., 100(3263):275-309.
- Simpson, Donald G., and Gordon Gunter. 1956. Notes on habitats, systematic characters, and life histories of Texas salt-water cyprinodontes. Tulane Stud. Zool., 4(4):115-134.
- Smith, Hugh M. 1907. The fishes of North Carolina. Geo. and Econ.

- Surv., Raleigh, N. C., 2:XI + 453.
- Springer, Stewart. 1938. Notes on the sharks of Florida. Proc. Fla. Acad. Sci., 3:9-41.
- \_\_\_\_\_\_. 1950. Natural history notes on the lemon shark, *Negaprion brevirostris*. Texas Jour. Sci., 2(3):349-359.
- Springer, Victor G. and Kenneth D. Woodburn. 1960. An ecological study of the fishes of the Tampa Bay area. Fla. State Board Cons. Prof. Papers, 1:1-104.
- Suttkus, Royal D. 1955. Seasonal movements and growth of the Atlantic croaker (*Micropogon undulatus*) along the east Louisiana coast. Proc. Gulf and Caribbean Fish. Inst. (1954):151-158.
- of the Western North Atlantic, Memoir Sears Foundation for Marine Research, 1(Part 3):61-88.
- Ward, James W. 1957. The reproduction and early development of the Sea Catfish, *Galeichthys felis*, in the Biloxi (Mississippi) Bay. Copeia, (4):295-298.
- Welsh, William W. and Charles M. Breder, Jr. 1923. Contributions to the life histories of the Sciaenidae of the eastern United States coast. Bull. Bur. Fish. Wash., 39(1924):141-201.
- Whatley, Edward C. 1962. Occurrence of breeding gulf pipefish, Sungnathus scovelli, in the inland fresh waters of Louisiana. Copeia, (1):220.