



The Iso2k Database: A global compilation of paleo- δ^{18} O and δ^{2} H records to aid understanding of Common Era climate

Bronwen L. Konecky¹, Nicholas P. McKay², Olga V. Churakova (Sidorova)³, Laia Comas-Bru⁴, Emilie P. Dassié⁵, Kristine L. DeLong⁶, Georgina M. Falster¹, Matt J. Fischer⁷, Matthew D. Jones⁸, Lukas

- Jonkers⁹, Darrell S. Kaufman², Guillaume Leduc¹⁰, Shreyas R. Managave¹¹, Belen Martrat¹², Thomas Opel¹³, Anais J. Orsi¹⁴, Judson W. Partin¹⁵, Hussein R. Sayani¹⁶, Elizabeth K. Thomas¹⁷, Diane M. Thompson¹⁸, Jonathan J. Tyler¹⁹, Nerilie J. Abram²⁰, Alyssa R. Atwood²¹, Jessica L. Conroy²², Zoltán Kern²³, Trevor J. Porter²⁴, Samantha L. Stevenson²⁵, Lucien von Gunten²⁶, and the Iso2k Project Members*
- Department of Earth and Planetary Sciences, Washington University, Saint Louis, Missouri, 63108, USA
 School of Earth and Sustainability, Northern Arizona University, Flagstaff, AZ, 86011, USA
 Institute of Ecology and Geography, Siberian Federal University, Krasnoyarsk, 660041, Russian Federation & Department of Forest Dynamics, Swiss Federal Institute for Forest, Snow and Landscape Research WSL, Birmensdorf, CH-8903, Switzerland
- 4 School of Archaeology, Geography & Environmental Sciences, University of Reading, Reading, Berkshire, United Kingdom
 - ⁵EPOC Laboratory, University of Bordeaux, France, 33615, France
 - ⁶Department of Geography and Anthropology, Coastal Studies Institute, Louisiana State University, Baton Rouge, LA, 70803, USA
- 20 ⁷NSTLI Environment, ANSTO, Sydney, NSW, 2234, Australia
 - ⁸School of Geography, University of Nottingham, Nottingham, NG7 2RD, UK
 - ⁹MARUM Center for Marine Environmental Sciences, Bremen University, Bremen, 28359, Germany
 - ¹⁰Aix Marseille University, CNRS, IRD, INRAE, Coll France, CEREGE, Aix-en-Provence, 13545, France
 - ¹¹Earth and Climate Science, Indian Institute of Science Education and Research, Pune, Maharashtra, 411008, India
- 25 ¹²Department of Environmental Chemistry, Spanish Council for Scientific Research (CSIC), Institute of Environmental Assessment and Water Research (IDAEA), Barcelona, Barcelona, 08034, Spain
 - ¹³Polar Terrestrial Environmental Systems and PALICE Helmholtz Young Investigator Group, Alfred Wegener Institute Helmholtz Centre for Polar and Marine Research, Potsdam, 14473, Germany
 - ¹⁴L-IPSL, CEA-CNRS-UVSQ-Université Paris Saclay, Laboratoire des Sciences du Climat et de L'Environnement, Gif Sur Yvette. 91191. France
 - ¹⁵Institute for Geophysics, University of Texas at Austin, Austin, TX, 78758, USA
 - ¹⁶School of Earth and Atmospheric Science, Georgia Institute of Technology, Atlanta, GA, 30332, USA
 - ¹⁷Department of Geology, University at Buffalo, Buffalo, NY, 14260, USA
 - ¹⁸Department of Geosciences, University of Arizona, Tucson, Arizona, 85719, USA
- ¹⁹Department of Earth Sciences, The University of Adelaide, Adelaide, South Australia, 5005, Australia ²⁰Research School of Earth Sciences and Centre of Excellence for Climate Extremes, Australian National University, Canberra, ACT, 2601, Australia
 - ²¹Department of Earth, Ocean, and Atmospheric Sciences, Florida State University, Tallahassee, Florida, 32306, USA
 - ²²Department of Geology, University of Illinois at Urbana-Champaign, Urbana, IL, 61822, USA
- ²³Institute for Geological and Geochemical Research, Research Centre for Astronomy and Earth Sciences, MTA Centre for Excellence, Budapest, H-1112, Hungary





²⁴Department of Geography, University of Toronto - Mississauga, Mississauga, Ontario, L5L1C6, Canada
 ²⁵Bren School of Environmental Science & Management, University of California, Santa Barbara, Santa Barbara, CA,
 93106 USA

5 ²⁶PAGES International Project Office, Bern, 3012, Switzerland

Correspondence to: Bronwen L. Konecky (bkonecky@wustl.edu)

*A full list of authors appears at the end of the paper.

Abstract. Reconstructions of global hydroclimate during the Common Era (CE; the past ~2,000 years) are important for providing context for current and future global environmental change. Stable isotope ratios in water are quantitative indicators of hydroclimate on regional to global scales, and these signals are encoded in a wide range of natural geologic archives. Here we present the Iso2k database, a global compilation of previously published datasets from a variety of natural archives that record the stable oxygen (δ¹⁸O) or hydrogen (δ²H) isotopic composition of environmental waters, which reflect hydroclimate changes over the CE. The Iso2k database contains 756 isotope records from the terrestrial and marine realms, including: glacier and ground ice (205); speleothems (68); corals, sclerosponges, and mollusks (145); wood (81); lake sediments and other terrestrial sediments (e.g., loess) (158); and marine sediments (99). Individual datasets have temporal resolutions ranging from sub-annual to centennial, and include chronological data where available. A fundamental feature of the database is its comprehensive metadata, which will assist both experts and non-experts in the interpretation of each record and in data synthesis. Key metadata fields have standardized vocabularies to facilitate comparisons across diverse archives and with climate model simulated fields. This is the first global-scale collection of water isotope proxy records from multiple types of geological and biological archives. It is suitable for evaluating hydroclimate processes through time and space using large-scale synthesis, model-data intercomparison and (paleo)data assimilation. The Iso2k database is available for download at: https://doi.org/10.6084/m9.figshare.11553162 (McKay and Konecky, 2020).

65 1. Introduction

1.1 Progress and challenges in the synthesis of Common Era hydroclimate

The past ~2,000 years, otherwise known as the Common Era (CE), are an important research target for contextualizing modern climate change. Decades of paleoclimate research have yielded numerous records spanning all or part of this time period, making it sufficiently data-rich to assess the range of natural (internal and forced) climate variability prior to the industrial revolution. These records are also used in conjunction with climate model simulations to detect and attribute anthropogenic climate change. Over the past several years, large-scale data synthesis efforts within the international paleoclimate community have produced important constraints on regional to global surface air and ocean temperature patterns during the CE (McGregor et al., 2015; McKay and Kaufman, 2014; PAGES 2k Consortium, 2013, 2017, 2019; Tierney et al., 2015). However, progress on the synthesis of hydroclimate patterns has been limited (PAGES Hydro2k



90

100

105



Consortium, 2017), despite the societal relevance of the changing water cycle (e.g., Kelley et al., 2015). The water cycle is a far more complex target than surface air and ocean temperature, and different proxy systems track different aspects of the water cycle in different ways (PAGES Hydro2k Consortium, 2017). For example, annual precipitation amount at any given location on the Earth's surface is governed not just by atmospheric processes that deliver moisture to the region, but also by topography, varying characteristics of storms and associated clouds, dynamics of the seasonal cycle, and variations in the contribution of extreme precipitation events to the water budget (Bowen et al., 2019).

Individual paleoclimatic proxy types are often sensitive to multiple aspects of the water cycle that can be difficult to disentangle, making it challenging to directly compare among proxy types. For example, precipitation amount in the Arctic could be inferred from two common precipitation proxies: grain size from lake sediments and accumulation rates from ice cores. Grain size fluctuations in lake sediments can track extreme precipitation and runoff events, but inter-lake comparison requires knowledge of lake morphometry and competing moisture source regions (Conroy et al., 2008; Kiefer and Karamperidou, 2019; Rodysill et al., 2019). Comparison of sedimentary grain size to snow accumulation rates would be uninformative without understanding how annual precipitation and dry season ablation, which both affect accumulation rates, are related to moisture delivery from extreme precipitation events (Hurley et al., 2016; Thompson et al., 1986). Snow accumulation rates can be strongly affected by air temperature, whereas grain size is generally not. Thus, although comparison of such heterogeneous hydroclimatic proxies is certainly possible, the lack of a common environmental signal to serve as a reconstruction target has been a major hindrance to the global reconstruction of hydroclimatic variables. These challenges have been further exacerbated by archive- and record-specific standards for data formatting, sampling resolution, metadata availability, and public archiving. These limitations may be addressed by creating a metadata-rich, multi-proxy, and multi-archive database of hydrological proxies united through standardized formatting and a common environmental signal: water isotopes.

1.2 The potential for a network of paleo-water isotope records to track past hydroclimate variations

In order to address these challenges, we focus here on the stable oxygen (δ¹8O) and hydrogen (δ²H) isotopic compositions of environmental waters such as precipitation, seawater, lake water, and soil and groundwater [Figure 1]. The stable isotopic compositions of such waters (here collectively referred to as "water isotopes") have long been used as integrative tracers of the modern water cycle (e.g., Bowen et al., 2019; Galewsky et al., 2016; Gat, 2010; Rozanski et al., 1993). The rare heavy isotopologues of water (e.g., ¹H₂¹8O, ¹H²H¹6O) fractionate from their lighter, more common counterpart (¹H₂¹6O) during evaporation, condensation, and other phase changes, capturing an integrative history of parcels of water as they move through and among oceans, atmosphere, and land [Figure 1]. Global databases of isotopic measurements of modern precipitation (IAEA/WMO, 2019), rivers (Halder et al., 2015), seawater (LeGrande and Schmidt, 2006), and water vapor (Galewsky et al., 2016) have contributed considerably to our understanding of the contemporary water cycle on scales from micro (e.g., cloud microphysics) (Kurita et al., 2011) to mesoscale (e.g., hurricane dynamics) (Good et al., 2014; Kurita et



110

115

120

125

130

135

140



al., 2011) to global (e.g., residence time of atmospheric moisture) (Aggarwal et al., 2012). More recently, space-borne measurements of ${}^{1}H^{2}HO/{}^{1}H_{2}O$ in multiple levels in the atmosphere have identified the critical role of poorly-observed processes such as tropical rain re-evaporation (Aggarwal et al., 2012; Worden et al., 2007) and forest-atmospheric feedbacks (Wright et al., 2017). Together with climate and Earth system model simulations, which increasingly incorporate sophisticated water isotope tracers into their hydrologic schemes (Brady et al., 2019; Haese et al., 2013), water isotopes offer observational constraints on processes that are otherwise difficult to identify or constrain (Brady et al., 2019; Nusbaumer et al., 2017).

In the paleoclimate realm, hydroclimate proxy records using water isotopes are commonly obtained from a variety of natural archives, including glaciers, ground ice, cave formations, corals, sclerosponges, mollusk shells, tree wood, lake sediments, and marine sediments. Of all of the proxy types that are used to reconstruct past hydroclimate changes, water isotopes are arguably the most common, and certainly the most widely distributed geographically. A global, spatially distributed network of water isotope proxy records therefore has the potential to capture features of large-scale circulation patterns while minimizing site-specific influences from individual locations (Konecky et al., 2019b). Paired with an understanding of water cycle processes from modern observations and isotope-enabled model simulations, reconstructions of paleo- δ^{18} O and δ^2 H from these archives can provide critical information about moisture source and air mass transport history, precipitation characteristics, glacial ice volume changes, and temperature prior to the beginning of instrumental climate observations. Further, Proxy System Models (Evans et al., 2013) are available for most water isotope proxies, facilitating direct comparison with paleoclimate model output and thus an improved understanding of the climate dynamics responsible for observed (spatial and temporal) water isotope variability (Dee et al., 2015, 2018; Jones and Dee, 2018; Konecky et al., 2019a; Thompson et al., 2011).

One of the obstacles to synthesizing hydroclimate-sensitive paleoclimate records has been a lack of standardized metadata at the proxy system level that systematically encodes important variables necessary for both integrating records into a multiproxy synthesis, and interpreting the results. Although the paleoclimate community is in the process of defining and adopting metadata conventions (Khider et al., 2019), the 'bare minimum' current standards (e.g., ISO 19115 for geographic metadata) used by World Data System (WDS) repositories (e.g., NOAA Paleoclimatology, PANGAEA) are insufficient for characterizing water isotope proxy systems in a way that can be reliably applied to large-scale paleo-hydroclimate syntheses. One key example of this challenge is the temperature dependence of O- and H-isotopic fractionation, which has frequently been exploited to reconstruct past temperature changes in locations where air or water temperature exerts first-order influence on isotope ratios in precipitation and/or seawater (Kilbourne et al., 2008; Meyer et al., 2015; Porter et al., 2014). Yet in most places, the influence of temperature on isotopic fractionation is only one of many factors that influence the δ^{18} O and δ^{2} H of precipitation (Liu et al., 2012; Thomas et al., 2018) and seawater (Cobb et al., 2003; Partin et al., 2012). A network of water isotope records will inevitably contain information about air and water temperature, but also other key



145

150

155

160

165



hydroclimatic variables such as atmospheric moisture source changes and surface water evaporation. In order to tap the full potential of water isotope proxy records in a large-scale synthesis, metadata associated with such records must be sufficient to capture at least a bare minimum of the complexity of the environmental signals that the records contain.

Additional metadata challenges have hindered progress in paleo-water isotope synthesis thus far. Most published datasets shared outside WDS repositories follow non-uniform metadata standards or contain minimal metadata. Datasets are often catalogued using different conventions (often at the authors' discretion), stored in varying formats (e.g., text, CSV, PDF), and uploaded to different public or private (i.e., behind journal paywalls) repositories. Furthermore, datasets are frequently archived without the raw chronological information that would be required to propagate age uncertainties if desired. These challenges are common to any paleoclimate synthesis effort and are not unique to water isotopes (Atsawawaranunt et al., 2018; Emile-Geay and Eshleman, 2013; PAGES 2k Consortium, 2017), but they exacerbate the challenge of hydroclimate-specific metadata needs.

1.3 The PAGES Iso2k database

Here we introduce the Past Global Changes (PAGES) Iso2k database, a collection of 756 water isotope proxy records (i.e., individual time series) from 505 sites (geographic locations) covering all or part of the CE. The database has been assembled by the PAGES Iso2k Project (hereafter "Iso2k"). The Iso2k database contains δ^{18} O and δ^{2} H-based paleoclimate records from ten different archives: glacier and ground ice (205 records); speleothems (68 records); corals, sclerosponges, and mollusks (145 records); wood (81 records); terrestrial and lake sediments (158 records); and marine sediments (99 records). Of these, 606 records are considered to be primary time series for each site [Figure 2] (see Section 2.4 and Supplementary Table 1). To address the complexity of environmental signals preserved in these proxy records, the database contains detailed metadata about each record's isotope systematics and proxy system context, as well as details about the original authors' climatic interpretation, chronological and analytical uncertainties, and other information required for robust data synthesis and interpretation. Iso2k has developed a uniform framework suitable for all proxy archives in the database. The architecture of the Iso2k database therefore provides a scalable foundation on which future multi-proxy hydroclimatic databases can be built, for example incorporating non-isotopic proxy records such as the grain size and ice accumulation example in section 1.1.

170

175

The Iso2k database is the latest in a series of community-led paleoclimate data synthesis efforts endorsed by PAGES (Atsawawaranunt et al., 2018; Kaufman et al., in revision; McGregor et al., 2015; McKay and Kaufman, 2014; PAGES 2k Consortium, 2013, 2017; Tierney et al., 2015). The main distinguishing feature of the Iso2k database is that it is not organized around one archive type, climate variable, or region; rather, it contains a systematic representation of the suite of environmental signals preserved in the water isotopic composition of diverse paleoclimatic archives, with no *a priori* assumptions about the underlying climatic interpretation of those signals. This novel approach yields a database that is



180

185

190

205



flexible enough to evaluate many different environmental parameters and processes during the CE, depending on investigator interest. The Iso2k database also contains even more comprehensive metadata descriptions compared with previous PAGES compilations (e.g., PAGES 2k Consortium, 2017). Database users can therefore filter for and process only the records required for their research question of interest.

This data descriptor presents version 1.0.0 of the PAGES Iso2k database. We describe the collaborative process of assembling the database (including quality control and validation), and outline the structure and contents of the database (including data selection criteria, metadata, and chronological information). All data are provided in the Linked Paleo Data (LiPD) format (McKay and Emile-Geay, 2016) and are machine readable across different platforms and operating systems. We provide files with sample code to quickly explore the database using various programming languages and platforms (R, Matlab, Python). The database itself is available from https://doi.org/10.6084/m9.figshare.11553162 (McKay and Konecky, 2020) (note this beta version will become version 1.0.0 upon acceptance of this manuscript). Upon acceptance of this manuscript the database will be made available through the NOAA NCEI World Data Service for Paleoclimatology (WDS-NOAA), with a landing page and links to download the serializations for R, MATLAB, and Python.

2. Methods

2.1 Collaborative model

Iso2k is a contribution to Phase 3 of the PAGES2k Network (PAGES 2k Network Coordinators, 2017). Calls for
participation in Iso2k were widely distributed, ensuring a representative cross-section of scientists from various disciplines
(Konecky et al., 2017, 2018, 2015; Partin et al., 2015). Iso2k built on the successes and challenges of previous PAGES2k
projects (Anchukaitis and McKay, 2014; Kaufman, 2014; PAGES 2k Consortium, 2017; PAGES Hydro2k Consortium,
2017) when deciding on the selection criteria (i.e., requirements for inclusion of records) and metadata fields necessary to
make the database suitable for a wide range of applications. Most work was done remotely via teleconferences, with one inperson meeting at the 2017 PAGES Open Science Meeting in Zaragoza, Spain.

The workload for assembling the data and metadata was subdivided among working groups, representing one of the following archive types: marine sediment, marine carbonates (corals, mollusks, sclerosponges), glacier ice, ground ice, lake sediments, speleothems, and wood. This archive-based approach ensured that data were collated by researchers with an indepth, process-based understanding of each proxy system.

2.2 Data aggregation and formatting

The database comprises publicly-available water isotope proxy records that span all or part of the CE and meet the criteria outlined in Section 2.3. The database was compiled in two main stages. During the first stage, the archive teams obtained



215

220

225

230



records, entered data, and compiled the extensive metadata outlined in Section 4. During the second stage, the data and metadata were extensively quality controlled following the procedure outlined in Section 2.4.

We used a variety of sources to identify records for inclusion in the database. We first extracted records that met our selection criteria (described in section 2.3.1) from existing data compilations, including the PAGES2k temperature database (PAGES 2k Consortium, 2017), the Arctic Holocene Transitions database (PAGES 2k Consortium, 2017; Sundqvist et al., 2014), and the SISAL database (Atsawawaranunt et al., 2018). Archive teams then searched the literature and online data repositories (WDS-NOAA and PANGAEA) for additional suitable datasets. For records that had been published but not previously been made available in an online public repository (referred to as 'dark data'), datasets were digitized from publication tables, appendices, and supplementary materials. Datasets that were not available in their original publications were requested from the authors by email. If two or more email requests went unanswered the dataset was deemed not publicly available and therefore did not meet that criterion for inclusion in this database. Most archive teams added 1–5 dark datasets to the Iso2k database. However the majority of dark data added to the Iso2k database were from the lake sediments archive. Data from more than 50 of the 158 lake and other terrestrial sediment records in the Iso2k database are available in an online public repository for the first time here.

In addition to isotopic datasets, raw age control data (e.g., ¹⁴C ages) were obtained for records where age-depth modeling is required (i.e., non annually-resolved records). Many isotopic datasets that were available through data repositories did not contain raw age control data, in which case we followed the dark data procedure described previously to obtain appropriate chronological data from the authors. For dark age control data, authors were emailed with a request for the data and a spreadsheet template where chronological information could be added. Age control data from authors who did not respond to these requests could not be added to the database. Again, the majority of 'dark' age control data added to the Iso2k database was from the Lake Sediments archive (over 40 age control datasets).

Metadata (Section 4) were obtained from the data source, extracted from the original publication, or requested from the original data generators. We note that even for datasets that were previously publicly available, the Iso2k database has expanded on these data by adding chronological data and compiling an extended suite of metadata not previously available in a consolidated format.

2.3 Record selection criteria

240 Criteria for inclusion in the database were formulated to optimize spatio-temporal coverage of the data, with the goal of building a comprehensive database of water isotope records that can be sub-sampled as needed to address diverse scientific questions. The selection criteria for data records to be included in the Iso2k database are as follows.



250

255

260



2.3.1 Record resolution and duration

The duration and temporal resolution of records included in the Iso2k database varies by archive type. For ~annually- or ~sub-annually-banded archives (corals, shells, sclerosponges, tree wood, varved lake and marine sediments, and glacier ice), the minimum record duration for inclusion in the database is 30 years. For all other archives (speleothems, non-varved lake and marine sediments), records must have a minimum duration of 200 years and contain at least five data points during the CE.

2.3.2 Chronological constraints

The PAGES2k temperature database (PAGES 2k Consortium, 2017) was used as a guide for minimum chronological control criteria. Records from annually-banded archives must be either cross-dated or layer-counted; records from non-annually banded archives must have at least one age control point near both the oldest and youngest portions of the record, with one additional age control point somewhere near the middle required for records longer than 1,000 years.

2.3.3 Peer review and public availability

To qualify for inclusion in the database, isotope records must be published in a peer-reviewed journal (i.e., not university published theses and dissertations). Records included in version 1.0 of the database had to be published and publicly available before 4 May 2018 (see definition in Section 2.2).

2.3.4 Ancillary data

In some cases, paired geochemical measurements are also included in the Iso2k database to complement interpretation of the isotopic data, such as paired trace elemental measurements (e.g., Sr/Ca or Mg/Ca) that accompany some carbonate δ¹⁸O records from corals, sclerosponges, and planktonic foraminifera, or δ¹³C data that accompany some carbonate records. Derived isotopic data for deuterium excess (dxs) are also included for glacier and ground ice, where paired measurements of δ¹⁸O or δ²H allowed the original authors to calculate this additional hydroclimatic indicator. Similarly, derived values for the δ¹⁸O of seawater are available for coral and marine sediment records in cases where an independent temperature reconstruction was available for the same archive (e.g., Sr/Ca for corals and Mg/Ca for planktonic foraminifera). Where the paired carbonate δ¹⁸O and Sr/Ca or Mg/Ca records can be used to infer the δ¹⁸O of seawater (Cahyarini et al., 2008; Elderfield and Ganssen, 2000; Gagan et al., 1998), both time series (δ¹⁸O measured directly on carbonate and δ¹⁸O seawater calculated from paired records) as well as the ancillary, non-isotopic geochemical records are included in the database (Section 4).

275 **2.4 Quality control procedure**

Records considered to be a primary time series for their respective sites (Section 4; Table 6) were quality controlled to the highest degree possible, as described below. Primary time series were judged to be the one or two time series upon which the



280

285

295

310



original authors based their main climatic interpretations. For archives such as corals and speleothems, the primary time series is typically a composite of multiple records from a site or the latest of a series of modified records from a site, whereas for other archives the primary time series is one deemed to have the most robust climatic signal (e.g., for lake sediments, a biomarker of terrestrial versus mixed terrestrial/aquatic origin). Non-primary time series were quality controlled as much as possible and are included because they may contain valuable information for database users. Both data and required metadata fields were screened for accuracy and completeness by one or more project members, with initials of the project member performing the final quality control (QC) check included in the Iso2k_QC_certification metadata field. Records were screened by their respective archive teams to ensure that criteria for inclusion in the database were met. Metadata fields that required standardized or controlled vocabularies were double checked to ensure those terms were adhered to (Section 4). During the quality control certification process, project members used a web-based data viewer (lipdverse.org) and other visualization tools to display the raw data and metadata.

290 Each metadata field in the database (Tables 1–7) has a quality control certification "level" from 1–3, defined as follows:

- Level 1 fields are required metadata for inclusion in the Iso2k database. These fields are generalizable enough to be suitable for all archive types, and they are recommended as primary fields for filtering, sorting, and querying records in the database. Level 1 required fields were subject to the highest QC standard. They follow standardized Iso2k vocabularies, where appropriate (Table 7); geographical data were checked against maps, and interpretation fields were checked against the original publication. Examples of level 1 metadata include geographical (ISO 19115) and publication information (DOI), and the minimum required subset of isotope and proxy system interpretation metadata fields (see Section 4).
- Level 2 fields are highly useful, but not required, metadata fields in the Iso2k database. They may be used as secondary fields for further filtering, sorting, and querying records in the database; these fields may be particularly useful for certain archives, or to refine interpretations after an analysis has been performed. Examples of Level 2 fields include species name (marine and lake sediments and corals) and compound chain length for compound-specific δ²H measurements (lake sediments). Terminology was standardized only where necessary and appropriate.
 In other cases, these fields contain freeform text with direct quotes from the original publications. During the QC certification process these fields were checked against the original publication for clarity and consistency.
 - Level 3 fields may be useful to some users of the Iso2k database but are not generally recommended as fields for filtering and sorting records in the database. Level 3 fields are not entered as standardized vocabularies and the information is sometimes not given in the original publications. Examples of level 3 fields include information pertaining to the integration time of a proxy sensor.



315

325

330

335

340

345



• Automatic fields: The database also contains several automatically-generated fields that were computed directly from the data records following QC certification. Fields use standardized vocabularies and units. Examples include binary fields for whether the dataset contains raw chronological control data.

Ancillary data are not quality-controlled, but are included in LiPD format for reference.

3. Contents of Iso2k database

320 3.1 Archive types within the Iso2k database

The Iso2k database contains data from a variety of geological and biological archives. Following Proxy System terminology (Evans et al., 2013), each *archive* has one or more *sensors* that directly sense and incorporate *environmental* signals, i.e., the δ^{18} O and δ^{2} H of environmental waters, into their structures. Over time these sensors then form, are deposited into, or are otherwise imprinted upon an *archive* that is then subsampled and subjected to isotopic measurements or *observations*. In this section, we describe the key characteristics of the archives and sensors that are important for the interpretation of the paleohydrological signals that they preserve.

Corals, sclerosponges, and mollusks

Corals, sclerosponges, and mollusks (predominantly bivalves and gastropods) form hard body parts of calcium carbonate (aragonite or calcite) that record the conditions of the aquatic environment in which they live (see reviews of (Black et al., 2019; Corrège, 2006; Druffel, 1997; Evans et al., 2013; Sadler et al., 2014; Surge and Schöne, 2005). Further, except for sclerosponges (which are dated using U/Th geochronology), these aquatic carbonates contain annual banding structures, enabling precise chronology development. Reef-building corals represent the bulk of annually-resolved marine archives included in the Iso2k database. These corals are distributed in warm shallow waters throughout the tropical oceans, whereas sclerosponges (i.e., coralline sponges or Demospongiae) and mollusks are found worldwide, the latter in both estuarine and freshwater environments. Micro-sampling and laser ablation technologies allow for sub-annual to annual sampling resolution in corals, mollusks, and sclerosponges for elemental (e.g., Sr/Ca, Mg/Ca) and isotopic analysis (δ^{18} O and δ^{13} C). When living samples are collected in modern waters, they contain environmental archives of the recent past (decades to several centuries), whereas dead, fossil, and archaeological material can be radiometrically dated to provide windows of past isotopic variability, some of which have been cross-dated with modern records (Black et al., 2019 and refs therein). The δ^{18} O signal in these archives represents a combination of linear, temperature-dependent isotopic fractionation, as well as changes in the isotopic composition of the surrounding water ($\delta^{18}O_w$) (Grottoli and Eakin, 2007; Rosenheim et al., 2005). In some regions, the temperature component dominates the δ^{18} O signal, whereas in other regions δ^{18} O_w variability is the primary driver of the δ^{18} O variability and reflects hydrological and/or oceanographic processes such as vertical and horizontal advection or the freshwater endmember (Conroy et al., 2017; Russon et al., 2013; Stevenson et al., 2018). In many ocean





settings, the close coupling between ocean-atmosphere variability leads to co-occurring cool and dry (or warm and wet) anomalies that produce complementary isotopic anomalies (Carilli et al., 2014; Russon et al., 2013; Stevenson et al., 2015, 2018). In estuarine or freshwater settings, mollusk δ^{18} O values are closely linked to the local precipitation-evaporation budget (Azzoug et al., 2012; Carré et al., 2019). Coral δ^{18} O and δ^{13} C contain a vital effect and coral δ^{18} O is offset from δ^{18} O_w, whereas mollusk and sclerosponge δ^{18} O is generally precipitated in equilibrium with environmental water. Some coral δ^{18} O records in the Iso2k database have had their mean δ^{18} O removed by original authors for comparison and crossdating with other coral records and this is noted in the metadata.

Glacier ice

350

370

375

Climate records from glacier ice are found primarily at high latitudes (Antarctica, Arctic) and high elevation (e.g., Andes, Himalayas) (Eichler et al., 2009; Meese et al., 1994). Glacier ice is formed from the accumulation of snow, which over time compacts into a section of chronologically continuous layered ice. Cores drilled through layers of glacier ice preserve subannually to centennially resolved climate information, with resolution varying among records due to snow accumulation rates and laboratory sampling and analysis methods (Rasmussen et al., 2014). Ice cores are dated through a variety of methods; annual layer counting and alignment to volcanic horizons are the most common approaches for records spanning the CE (Sigl et al., 2014). This database contains records of δ¹⁸O, δ²H, and/or dxs of glacier ice. These proxies reflect the isotopic composition of precipitation (snowfall and ice), which is highly correlated to local temperature but additionally reflects changes in moisture source and condensation processes (Goursaud et al., 2019). Physical processes such as isotopic diffusion in the firn, melt and infiltration, and compaction of ice layers generally smooths the seasonal to interannual signal of climate variability in glacier ice, and the potential influence of these processes is site specific.

Ground ice (wedge ice and syngenetic pore ice)

Ground ice includes all types of ice found in permafrost; wedge ice and syngenetic pore ice hold the largest potential for paleoclimate reconstructions (Opel et al., 2018; Porter et al., 2016). Ice wedges in permafrost landscapes form via repetitive thermal contraction cracking in winter and infilling of frost cracks mostly by snowmelt in spring (with potential minor contribution of snow and/or depth hoar). The integrated isotopic composition of the previous winter's snow pack is transferred into a single ice vein without additional isotopic fractionation due to rapid freezing in the permafrost. Thus, ice wedges preserve precipitation of the meteorological winter and spring, with $\delta^{18}O$ and $\delta^{2}H$ commonly interpreted as proxies for local air temperature (Meyer et al., 2015). Ice-wedge records are temporally constrained by radiocarbon dating of macrofossils or dissolved organic carbon in the ice. Conversely, pore ice in syngenetic permafrost integrates precipitation that reaches the maximum thaw depth in the late summer. The pore ice seasonality is a function of the local precipitation climatology and residence time of active layer pore waters, and pore ice is enriched in heavy isotopes relative to the initial pore waters due to equilibrium fractionation during freezing (O'Neil, 1968). Because syngenetic pore ice formed within





accumulating surface sediments, its age can be modeled based on a radiometrically constrained sediment age-depth profile.

Syngenetic pore ice can be cored and sub-sampled in the same way as glacier ice (Porter et al., 2019).

Lake sediments

385

390

395

400

405

Lake sediments may provide long and continuous records of past environmental change (Dee et al., 2018; Mills et al., 2017), and preserve a number of sensors for oxygen and hydrogen isotopes (Leng and Marshall, 2004). Carbonate minerals—precipitated inorganically from lake waters or in the shells of aquatic invertebrates—have been used as sensors for the isotopic composition of lake water (Hodell et al., 2001; Jones and Dee, 2018; Von Grafenstein et al., 1998). Additional proxies analysed with increasing frequency include biogenic silica (mostly from diatoms; e.g., (Chapligin et al., 2016; Swann et al., 2018), cellulose (Heyng et al., 2014), chitinous invertebrate remains (Van Hardenbroek et al., 2018) and lipids (Konecky et al., 2019a; Sachse et al., 2012). Of these proxies, the oxygen isotope composition of carbonates and silicates is subject to temperature-dependent isotope fractionation during mineralisation, whereas the isotopic composition of organic materials is generally not influenced by temperature (Rozanski et al., 2010). The compound-specific hydrogen isotopic composition of a lipid reflects the environment in which the organism producing the lipid grew. Lipids produced by aquatic macrophytes or algae reflect the isotopic composition of the lake water, whereas lipids produced by terrestrial plants reflect the isotopic composition of soil or leaf water (which is, in many cases, highly influenced by the isotopic composition of precipitation). Both types of lipids are preserved in lake sediments (Castañeda and Schouten, 2011; Rach et al., 2017; Thomas et al., 2016).

For sensors that record the $\delta^{18}O$ or $\delta^{2}H$ of lake water, the climatic or hydrological change recorded in $\delta^{18}O$ or $\delta^{2}H$ depends primarily on the degree to which evaporation influences the lake's hydrological balance (Gibson et al., 2016). In turn, the effect of evaporation on lake water isotopes largely depends on the residence time of water within the lake system, and the degree of hydrological 'closure' of the lake. In open lake systems—which often have surface water inflows and outflows, with a resulting short water residence time—lake waters often reflect the isotopic values of the inflowing waters, which itself generally approximates, a (sometimes) lagged, signal of the weighted mean of the isotopic composition of local precipitation (Jones et al., 2016; Tyler et al., 2007). In hydrologically closed lakes—often without surface outflows and where more water leaves the system through evaporation—the initial isotopic composition of inflowing waters is altered due to this evaporation, with the $\delta^{18}O$ or $\delta^{2}H$ of water increasing with increasing evaporation (Dean et al., 2015; Leng and Marshall, 2004).

Wood

The wood in tree rings (tree-ring cellulose) is one of the few terrestrial proxy archives that can be directly constrained to calendar years (McCarroll and Loader, 2004; Schweingruber, 2012). Seasonal to annual information about climatic and environmental changes is recorded in tree-ring cellulose δ^{18} O. The δ^{18} O of tree-ring cellulose is influenced by the δ^{18} O of





leaf water, which in turn depends upon the δ¹⁸O of precipitation-derived soil water and its evaporative ¹⁸O-enrichment in the leaf as dictated by physiological traits and ambient humidity (Barbour et al., 2004; Roden et al., 2000). Equilibrium biosynthetic fractionation causes cellulose precursors (e.g., glucose) to be enriched relative to the bulk leaf water by ~27‰ (Sternberg et al., 1986). As the biosynthetic fractionation is relatively constant (Cernusak et al., 2005), the environmental factors that influence the δ¹⁸O of water used by plants during photosynthesis dictates the fluctuation of δ¹⁸O of the tree-ring cellulose. The primary climatic signals vary widely by latitude and degree of continentality. For example, temperature typically influences cellulose δ¹⁸O at mid- to high-latitude sites (e.g., (Churakova et al., 2019; Porter et al., 2014; Saurer et al., 2002; Sidorova et al., 2012) whereas precipitation amount influences cellulose δ¹⁸O in tropical or monsoon affected regions (e.g., (Brienen et al., 2013; Managave et al., 2011).

Speleothems

435

440

445

Speleothems are secondary cave deposits that form when water percolates through carbonate bedrock. Both atmospheric

CO₂ and CO₂ generated by plant root respiration and organic matter decomposition are dissolved into rainwater as it
percolates through the soil, producing carbonic acid that rapidly dissociates to produce weakly acidic water. As this acidic
water percolates through the bedrock, it dissolves carbonate until the water becomes supersaturated with respect to calcium
and bicarbonate (Fairchild and Baker, 2012). When the percolating waters emerge in a cave, CO₂ degassing from the drip
water to the cave atmosphere induces CaCO₃ precipitation, resulting in the formation of stalagmites and stalactites (Atkinson
et al., 1978) that preserve the δ¹⁸O signal of the waters that have percolated through from the surface (Lachniet, 2009). The
δ¹⁸O of the deposited carbonate therefore reflects the δ¹⁸O of soil/groundwater that infiltrates, which is strongly influenced
by the δ¹⁸O of precipitation but with additional influences of aquifer mixing times, seasonality of infiltration, and in some
cases extreme events (Moerman et al., 2014; Taylor et al., 2013) processes within the karst and cave, such as calcite
precipitation prior to speleothem deposition and/or kinetic isotope effects, can alter the δ¹⁸O of the deposited carbonate.

Although there are hydroclimatic limits on speleothem growth, speleothem distribution is largely constrained by the presence of carbonate bedrock (Fairchild and Baker, 2012). Speleothems form in a wide range of hydroclimate conditions, from extremely cold climates in Siberia to arid regions in the Middle East and Australia. The temporal resolution of speleothem paleoclimate series ranges from sub-annual to centennial, and primarily depends on the karst and cave environment. Due to the high precision of uranium-series dating, speleothems provide opportunities to determine the timing of regional hydrological response to global events and links to external forcing mechanisms (e.g., insolation changes) (Fischer, 2016). The different types of measurements made on speleothems—including δ^{18} O, δ^{13} C, and various trace elements—can be used to reconstruct past changes in the hydrological cycle.

Marine sediments



450

455

460

465

470

475



Marine sediments contain two types of sensors that have widely been used for measuring water isotope variability: planktonic foraminifera and biomarkers. Planktonic foraminifera are unicellular zooplankton living in the upper hundreds of meters of the ocean. They build a calcite skeleton, which is preserved in the sediment. The $\delta^{18}O$ of planktonic foraminifera calcite reflects a spatially (and temporally) variable combination of temperature and $\delta^{18}O_{sw}$ (Urey, 1948) and to a lesser degree also the seawater carbonate ion concentration (Spero et al., 1997), although changes in the latter parameter are likely negligible during the CE. The temperature effect on the $\delta^{18}O$ of foraminifera calcite is systematic, the $\delta^{18}O_{sw}$ can be reconstructed using (species-specific) paleotemperature equations in conjunction with an independent estimate of calcification temperature based on Mg/Ca (Elderfield and Ganssen, 2000). Planktonic foraminifera have a short life cycle (about a month) and species-specific seasonal and depth habitat preferences (Jonkers and Kučera, 2015; Meilland et al., 2019), such that any planktonic foraminifera record bears an imprint of the ecology of the sensor (Jonkers and Kučera, 2017).

Biomarkers in marine sediments are lipids synthesized either by marine photoautotrophs, which track past changes in surface seawater isotopic values, or from vascular plants, which track soil water isotopic values on an adjacent land mass (Sachse et al., 2012). Biomarkers are strongly affected by isotopic fractionation during lipid biosynthesis, and that fractionation is often assumed to be constant (Sachse et al., 2012). However, as for planktonic foraminifera, biomarker $\delta^2 H$ values are also affected by a combination of environmental parameters. The $\delta^2 H$ values of C_{37} alkenones (synthesized by coccolithophorids) are impacted by fractionation that changes with salinity and growth rates (Schouten et al., 2006), which can mask changes in the $\delta^2 H$ of seawater. The sources of leaf waxes are terrestrial plants, and the processes affecting leaf waxes in marine sediments are the same as in lake sediments but generally with longer associated time lags between the sensor recording the $\delta^2 H$ of soil water and ultimate deposition in the marine sediment archive.

4. Description of Iso2k metadata fields

The Iso2k database contains over 180 metadata fields. The 55 main fields are described in Tables 1–6; 23 of these were strictly quality-controlled following the Level 1 definition in Section 2.4. Entries for some required metadata fields were standardized with controlled vocabulary to allow users to easily query the database for records based on archive type, isotope ratio (O or H), waters from which the isotope ratios are derived, materials on which the isotope ratios were measured, or the environmental parameter that controls isotopic variability [Figure 1]. Metadata fields describe the primary isotopic variable being inferred, i.e., the 'isotope interpretation' (e.g., the δ^2 H of precipitation), the water from which it was inferred, i.e., 'inferred material' (e.g., soil water), the material that was actually measured, i.e., 'measured material' (e.g., long-chain *n*-alkane components of leaf waxes), and information about the original climate interpretation. Distinction between the archive type [Figure 2], inferred material [Figure 3], and the isotope interpretation [Figure 4] allow for advanced analyses and straightforward data-model comparisons using the database. These metadata interpretation fields were derived from interpretations reported in the original publications. Below and in Tables 1–6, we describe key metadata fields in the





database, including all Level 1 and Level 2 fields (see Section 2.4 for a description of levels). Table 7 provides standardized vocabularies and common terminologies. Table 8 provides selected chronological control metadata. Supplementary Table 1 gives key metadata for each primary time series (Section 2.4), including all Level 1 fields and selected additional Level 2 fields, and references to original publications (citations also listed in Supplementary Tables 2 and 3).

485 4.1 Entity metadata

490

495

505

510

The entity metadata fields provide basic information for each record, including the isotope measured, the archive type, location (longitude, latitude, and elevation), start and end dates of each record, and both the DOI and citation for the original publication. Entries for *archiveType*, *paleoData_variableName*, and *paleoData_units* metadata fields are standardized (Table 7) across all archive types to facilitate easy querying and analyses. Each record is assigned a unique LiPD identifier, and all isotope records are assigned a unique Iso2k identifier. The alphanumeric Iso2k identifiers contain 11 characters and digits as follows: archive type (2 characters), year published (2 digits), first author's last name (2 characters), site name (2 characters), sample number (e.g., 00, 01, 02, 03...) for different cores or core composites from the same site, and letter (A, B, C...) for multiple time series derived from the same core. A list and detailed description of key entity metadata fields are provided in Table 1.

The $paleoData_variableName$ indicates the variable measured for each archiveType, usually $\delta^{18}O$ or $\delta^{2}H$. In some cases other paired geochemical measurements are included in the database to complement interpretation of the isotopic data (section 2.3.4).

500 4.2 Paleodata metadata

The paleodata metadata fields provide information for each proxy record; a detailed description of key paleodata metadata fields are provided in Table 2. Measured and derived water isotope time series are identified using the $paleoData_variableType$ and $paleoData_description$ fields, and should not be confused with the isotope interpretation metadata fields (section 4.3), which more broadly refer to the way each proxy record is interpreted (e.g., speleothem carbonate interpreted as a proxy for the $\delta^{18}O$ of precipitation). The variable description ($paleoData_description$) is the general category of material that was measured for its isotopic ratio (e.g., carbonate or terrestrial biomarker). Further details are given by measurementMaterial, which is a more specific description of what was measured (e.g., coral, glacier ice, lake sediment), and measurementMaterialDetail, which provides further specificity of the measurementMaterial, such as mineral, species, or compound. In contrast, the inferredMaterial field indicates the environmental source waters whose isotope variability is inferred (e.g., precipitation, lake water, groundwater) [Figure 1]. The environmental source waters in the inferredMaterial field are not meant to be highly specific (e.g., intracellular leaf water) but rather broad pools of environmental waters that have direct analogs or counterparts in climate models.



525

530

535

540

545



4.3 Isotope interpretation metadata

The isotope interpretation metadata fields compile critical information about environmental variables that influence isotopic variability within each record (Table 3). These fields indicate the environmental variable thought to exert dominant control on isotopic variability of the inferred environmental source waters (*inferredMaterial*) of each record, the mathematical relationship between the isotope interpretation variable and the isotope record, and the season(s) during which this interpretation applies. All isotope interpretation fields in the database are prefaced by *isotopeInterpretation*. The

520 *isotopeInterpretation1_variable* field lists the primary driver of isotopic variability in the environmental source waters according to the original publications, for example air temperature or relative humidity (Table 7). For records where multiple variables can explain some fraction of the variability, the *isotopeInterpretation2* and *isotopeInterpretation3* fields are also populated. The *isotopeInterpretation1_direction* is a field that gives the sign (positive or negative) of the relationship between the isotope measurements and the environmental variable.

The *isotopeInterpretation1_variableGroup* field is a simplified supergrouping of terms in the *isotopeInterpretation1_variable* field in order to facilitate comparisons across different archives and realms, with three options (temperature, isotopic composition of precipitation ('P_isotope'), or effective moisture). Controlled vocabulary for metadata fields *isotopeInterpretation1_variable* and *isotopeInterpretation1_variableGroup* are standardized across all archive types (Table 7).

The isotope interpretation metadata fields reflect the isotope systematics of the environmental source waters, and as such are distinct from the climatic inferences that one can make from a proxy record (Section 4.4). In some publications, this distinction is explicitly spelled out. For example, the cave drip water that becomes incorporated into the δ^{18} O of speleothem carbonate in Borneo reflects the δ^{18} O of water mixed throughout an aquifer system over many months, which ultimately reflects a smoothed version of precipitation δ^{18} O (Moerman et al., 2014). In that case, the *inferredMaterial* is soil/groundwater and the *isotopeInterpretation1_variable* is δ^{18} O_{precipitation} ('P_isotope'). Separately, δ^{18} O_{precipitation} at that same study site reflects multiple hydroclimatic processes such as moisture transport and precipitation amount that lend it a regional imprint of the El Niño Southern Oscillation (ENSO) (Moerman et al., 2013), and so the climate interpretation of speleothem δ^{18} O is related to ENSO, which would be described separately in the climate interpretation fields (Section 4.4). In many publications, the isotope systematics of the environmental source waters and the climate interpretation are stated implicitly rather than explicitly (e.g., by stating that the δ^{18} O of speleothem carbonate reflects monsoon intensity, or by stating that it reflects local precipitation amount via the amount effect (Dansgaard, 1964). In these cases, the *isotopeInterpretation1_variable* is still 'P_isotope' and information about the climatic interpretation is included in the climate interpretation fields. These distinctions are critical for facilitating comparisons with isotope-enabled climate models, where complex and nonstationary climate/isotope relationships can be examined directly.



550

555

560

565

570

575



For *isotopeInterpretation1_seasonality*, some proxy sensors and/or archives are interpreted to record a seasonally-biased signal whereas others may record climate at an annual or sub-annual resolution (e.g., corals, some speleothems, sclerosponges, mollusks, wood). If the record is interpreted to be biased towards a specific season, the calendar months corresponding to that season—given as the first letter of each month unless clarification is necessary—are recorded in the metadata field (e.g., MAM, DJFM, Jan). If the record represents an approximately mean annual signal, 'annual' is recorded in the seasonality field. For coral records, if the record has sub-annual resolution (e.g., sampled at monthly or bimonthly intervals) but the overall record is not biased to any particular season, 'sub-annual' is recorded in the metadata field.

4.4 Climate interpretation metadata

In contrast to the isotope interpretation (Table 3), climate interpretation metadata (Table 4) represent the original authors' expert judgment about the primary climatic controls on the isotope ratios at their study site. Climate interpretation metadata specify either climatic variables (e.g., temperature, precipitation amount) or processes (e.g., the Pacific Decadal Oscillation, Asian monsoon intensity) that the authors interpreted to influence the isotopic composition of the proxy record, and as such, they are neither standardized nor quality controlled. These metadata are included as useful background information, but should not serve as a primary filter for users of the Iso2k database. A user might filter records based on the isotope interpretation field, then check the climate interpretation field for a qualitative understanding of which climatic processes may be important for the filtered set of records. For records where the *isotopeInterpretation2* and *isotopeInterpretation3* metadata may also be provided.

4.5 Queryable and standardized metadata

To make the database more user-friendly and queryable, some metadata fields contain logical flags (e.g., 0 or 1, true or false), cross-links (e.g., to a corresponding record ID in another PAGES2k database), or geographic labels (e.g., continent or ocean basin) that allow for easy sorting (Table 6). For example, if a record was included in the PAGES2k temperature database and reconstructions (Abram et al., 2016; Kaufman, 2014; PAGES 2k Consortium, 2017; Stenni et al., 2017; Tierney et al., 2015), that record is cross-linked to its associated PAGES2k ID wherever possible, permitting easy database query and analysis of records in only one database and those common to both databases. Approximately 15% of the records in the Iso2k database were also incorporated into other PAGES2k compilations with the most overlap occurring in coral records and high-latitude ice cores. For these records, the extensive metadata can be used to facilitate deeper analyses of the hydroclimatic signals contained in these mainly temperature-dominated isotopic records. For example, with coral δ^{18} O records, many of which are included in both the PAGES2k temperature and Iso2k databases, the isotope interpretation fields denote the relative influence of δ^{18} Osw vs. temperature to the isotopic variability of the coral carbonate skeleton.

580



585

600

605



4.6 Chronological control data

Chronological or depth-age metadata provides essential chronological information for isotope records across all archive types, including an age model and the average temporal resolution for each isotope record. For non-annually banded records, age-depth models and radiometric dating information (Table 8) are included where available to facilitate independent age modeling. This information is stored in 'chronData' tables that are linked to the measured data ('paleoData') tables. If there are raw chronology data associated with a record (e.g., radiometric age determinations), *hasChron* is set to 1; otherwise this parameter is 0. Similarly, if sample depth data are available (e.g., core depth), *hasPaleoDepth* is set to 1.

To support the information implicit within each record's age-depth model, chronological metadata are provided for all individual age constraints (when available) and these metadata are summarized in Table 8. If available, sample information (thickness and labID) is provided for all age constraints. Each age constraint that is not in radiocarbon years has age in calendar years before 1950 CE, and ageUncertainty. Radiocarbon age constraints have age14C in radiocarbon years before 1950 CE and age14Cuncertainty. The materialDated, reservoirAge14C, and reservoirAge14Cuncertainty are also provided for radiocarbon age constraints to allow users to derive their own age-depth models if desired. For radiocarbon ages, we also provide fractionModern, fractionModernUncertainty, delta13C (of the material that was radiocarbon dated), and delta13Cuncertainty when available.

Several lake and marine sediment archives contain measurements of radiogenic isotopes—²¹⁰Pb, ¹³⁷Cs, and/or ²³⁹⁺²⁴⁰Pu—to constrain the age of the sediment at and near the surface/core top. Where applicable, we provide the isotope *activity* and the *activityUncertainty*. For ²¹⁰Pb measurements, the *supportedActivity* field is Y if the activity is supported by ²¹⁰Pb production in the surrounding matrix and N if the activity is not supported. The *x210PbModel* describes the type of model used to determine the age based on the radiogenic isotope measurements. For carbonate systems such as speleothems and corals, U/Th dating is often used. Where available, chronological tables in the database contain information about the ²³⁸U and ²³²Th content (*U238*, *Th232*), the ²³⁰Th/²³⁸U activity ratio (*Th230_U238activity*), $\delta^{234}U$ (*d234U*), and their uncertainties (*U_Thactivity_error* and *d234U_error*). Fields such as the initial ²³⁴U/²³⁸U (*dU234intial*) and ²³⁰Th/²³²Th activity ratios (*Th230_Th232ratio*) are also included for correcting ages for the initial ²³⁴U/²³⁸U activity, and detrital thorium contamination, respectively.

The *useInAgeModel* is a binary field where Y indicates that age constraint was used in the published age model and N indicates that age constraint was not used in the published age model.

The amount and type of uncertainty in each chronology are provided in *paleoData_chronologyIntegrationTimeUncertainty* and *paleoData_chronologyIntegrationTimeUncertaintyType* respectively, while *paleoData_chronologyIntegrationTimeBasis* outlines how the chronology was constructed. By contrast, the



625

630

635

640

645



paleoData_sensorIntegrationTime, paleoData_sensorIntegrationTimeBasis, paleoData_sensorIntegrationTimeUncertainty, paleoData_sensorIntegrationTimeUncertaintyType, and paleoData_sensorIntegrationTimeUnits fields—where available—describe the amount of time over which a sample integrates isotopic values.

5. Key characteristics of Iso2k data records

620 5.1 Spatial, temporal, archival, and isotopic characteristics of data coverage

The Iso2k database contains 756 stable isotope ($\delta^{18}O$, $\delta^{2}H$) records from 505 unique sites. There are 10 archive types, including: 145 records from annually-banded skeletal carbonate marine archives (corals (n = 140), sclerosponges (n = 4), and mollusks (n = 1)); 205 from glacier ice (n = 200) and ground ice (n = 5); 158 from lake or terrestrial sediments, 99 from marine sediments, 68 from speleothems, and 81 from wood [**Figure 2a**]. The database is primarily composed of $\delta^{18}O$ records (65.1%) and $\delta^{2}H$ (9.7%), with 12 sites having records of both isotope systems (derived from the same sensor in ice cores, or different sensors in lake sediments). 255 additional records containing ancillary data (e.g., $\delta^{13}C$, Mg/Ca, Sr/Ca) are also included. Of the 756 records, 601 are considered 'primary' $\delta^{18}O$ or $\delta^{2}H$ time series (Supplementary Table 1 and Section 2.4), including 101 records from annually-banded skeletal carbonate marine archives (corals (n = 96), sclerosponges (n = 4), and mollusks (n = 1)), 165 from glacier ice (n = 161) and ground ice (n = 4), 114 from lake or terrestrial sediments, 95 from marine sediments, 47 from speleothems, and 79 from wood.

Spatial coverage of the sites in the database is global, but most sites are from the low latitudes and Northern Hemisphere mid-latitudes [Figure 2a; Figure 4b]. Data availability is low for most of the Southern Hemisphere, with the exception of glacier ice records from Antarctica [Figure 4b]. The temporal coverage increases from about 250 proxy time series near the year 0 CE to more than 400 time series at the beginning of the twentieth century [Figure 2b]. The average length and resolution of each δ^{18} O time series vary considerably and are archive-dependent. Banded, biologically-derived archives (corals, sclerosponges, mollusks, and wood) offer the highest resolution (monthly to seasonal), and a temporal extent of between 24 years to 375 years for corals and 38 to 1030 years for tree records (timespan is the 2.5–97.5% quantiles). Layer-counted archives such as glacier ice generally offer annual resolution and a time span between 41–1979 years. Other archives have lower resolution, but provide more continuous coverage across the CE. The median resolution of records is 12 years/sample for speleothems, 25 years/sample for lake sediments, 28 years/sample for marine sediments, and 97 years/sample for ground ice, and the median time span of records in these archives is >1200 years. These lower resolution time series almost exclusively make up the records in the database prior to ~1700 CE and prevent a drop in coverage in older time periods described in other PAGES2k compilations (PAGES 2k Consortium, 2013).

The records in the Iso2k Database capture many aspects of hydroclimate [Figure 4]. The first-order interpretation (*isotopeInterpretation1_variable*) for 44% of the $\delta^{18}O$ and $\delta^{2}H$ records in the database is 'P_isotope', meaning that $\delta^{18}O$ and $\delta^{2}H$ of the inferred material (ice, soil water, seawater, etc.) is primarily driven by the $\delta^{18}O$ and $\delta^{2}H$ of precipitation. The first-



650

655

660

665

675

680



order interpretation for 26% of the records in the database is 'T_water' or 'T_air', meaning that the temperature of water or air is the primary driver of $\delta^{18}O$ and $\delta^{2}H$ of the inferred material. Finally, 24% of records in the database are primarily driven by some aspect of evaporation or evapotranspiration, collectively referred to as 'Effective Moisture' in the *isotopeInterpretation1_variableGroup* category. This category includes 'd18O_seawater' (driven by ocean circulation and by precipitation/evaporation at the sea surface) , 'ET' (evapo-transpiration), 'I_E' (infiltration/evaporation), and 'P_E' (precipitation/evaporation) entries for *isotopeinterpretation1_variable*.

5.2 Validation

There is currently no existing observational dataset of isotope ratios in all major pools of the water cycle that can serve as a true validation of the Iso2k database. However, the vast majority of ice records in the Iso2k database have an inferred material of 'precipitation' and a first-order isotope interpretation of 'P_isotope'. For these records, the δ^{18} O averaged for the twentieth century (all data points after 1900 CE) provides a reasonable match with the observed annual average δ^{18} O of precipitation from the Global Network of Isotopes in Precipitation (GNIP) (Terzer et al., 2013) [Figure 5]. This provides confidence that the isotopic data contained in the Iso2k database can reasonably be used for analyses such as calculation of latitudinal gradients in δ^{18} O over the CE, even before accounting for seasonal biases and other transformations within the proxy system. We note that while other proxy data types such as speleothems and leaf wax biomarkers are sensitive to P_isotope (and *isotopeinterpretation1_variable* for many of these records is listed as 'P_isotope'; Figure 4), their most direct inferred materials are meteoric waters such as soil water or groundwater rather than precipitation and are therefore not as directly comparable to the GNIP database.

6. Usage notes

670 **6.1 General applications**

The Iso2k database is the most comprehensive database of paleo-water isotope records to date for the CE. For the first time, this database allows investigation of spatial and temporal hydroclimate variability from regional to global scales across multiple proxy systems. Using the 'inferred material' metadata, the database can be directly compared with the output of climate models, allowing investigation of the water cycle in far greater depth than was previously possible.

Alongside the data itself, the detailed 'isotope interpretation' metadata fields are the foundation of this database. These fields allow users to understand the processes reflected in the isotope data, and filter the database according to particular scientific questions. For example, a user may be interested in the temporal variability of isotope records driven primarily by changes in effective moisture, and the Iso2k standardized vocabulary means that it is straightforward to filter for these records. Note that for many records in the database, isotopic variability is affected by more than one variable and these secondary influences may not be trivial when conducting meta-analyses. Although only 'isotopeinterpretation1' fields have been





quality-controlled to the highest level, the subsequent isotope interpretation fields also contain well-curated information that is important for data interpretation.

685 6.2 Example workflow for filtering and querying data records

Records in the Iso2k database are provided as published (i.e., not re-calibrated or validated). This preserves the large amount of information contained within water isotope proxy measurements that would be lost if condensed to reconstruct discrete variables. Rather, we leave it to the database users to filter and assess records as needed.

- 690 For initial querying of the database, in nearly all cases, we recommend first filtering by the following:
 - 1. variableName = 'd18O' or 'd2H' (excludes any non-isotopic data)
 - 2. paleoData units = 'permil' (excludes records published as z-scores or anomalies)
 - 3. paleoData_iso2kPrimaryTimeseries = 'TRUE' (includes only primary time series for each site)
- 695 Additional filtering of records should be performed using Level 1 or Level 2 fields. For example:
 - isotopeInterpretation1_variable = 'P_isotope' (includes only records where the first-order control of isotopic variability is the isotopic composition of precipitation)
 - paleoData_description = 'carbonate' or 'terrestrial biomarker' or 'tree ring cellulose' (to extract terrestrial archives sensitive to P isotope aside from ice cores), *or*:
 - paleoData_inferredMaterial = 'groundwater' or 'soil water' or 'lake water' (accomplishes similar results to the above)

Additional filtering of records may be useful with other Level 2 fields, for example:

• climateInterpretation1_variable = contains 'P' or 'Precipitation_amount' or 'P_amount' (to extract only records where authors' primary climatic interpretation was based on the amount effect)

The sample code provided with this dataset (Supplementary Material) provides a similar example to users.

6.3 Versioning scheme

700

705

This publication marks Version 1.0.0 of the Iso2k database (editors and reviewers: please note that you are reviewing version 0.14.2; this will be become version 1.0.0 upon publication, following any edits during the review process).

Following publication, the database will continue to evolve, as new datasets are added (both new studies and previous records that have been missed) and existing data or metadata are extended, or as necessary, corrected. Readers who know of missing datasets, or who find errors in this version are asked to contact one of the lead authors, or submit new or edited datasets directly through http://lipd.net/playground. As the database updates, it will be versioned following the scheme used



720



by other PAGES data collections (Kaufman et al., in revision; McKay and Kaufman, 2014; PAGES 2k Consortium, 2013, 2017), with the following format: X1.X2.X3, where X1, X2 and X3 are incrementing integers. When X1 increases, X2 and X3 reset to zero. When X2 increases, X3 resets to zero. X1 represents the number of publications describing the database. X2 increments each time the set of records in the database changes (addition or removal of a dataset). X3 increments when the data or metadata within the dataset change, but the set of records remains the same. Upon updates, extensions or corrections to the database, rather than issuing errata to this publication, changes will be included in subsequent versions of the database and updated and described through the online data repository.

6.4 Availability of data and code

Following the previous PAGES2k and the Temperature 12k data compilations (Kaufman et al., in revision; PAGES 2k Consortium, 2017), the Iso2k database employs the Linked Paleo Data (LiPD) format (McKay and Emile-Geay, 2016), with serializations available for R, MATLAB, and Python. The LiPD format is machine-readable, with codebases to facilitate input, output, visualization and data manipulation in R, Python and Matlab. Simple visualization and data access (both as LiPD and csv files) is available through the LiPDverse at http://lipdverse.org/iso2k/current_version/. The LiPDverse additionally houses other paleoclimate records and compilations that may be of interest to users of the Iso2k database. The serializations contain all LiPD files included in the current version of the Iso2k database. Serializations of the database can be downloaded from https://doi.org/10.6084/m9.figshare.11553162 (McKay and Konecky, 2020).

6.5 Citation

We encourage users of the database to not only cite the Iso2k data product but also the original publications and primary data sources (Supplementary Tables 2 and 3), particularly when analyses make explicit use of individual records.

7. Conclusions and anticipated applications of the Iso2k database

The global extent, quantity and quality of metadata included in the Iso2k database allow examination of the multiple
variables that impact water isotopes, including moisture source and transport history, temperature, and precipitation amount.
These multivariate controls mean that water isotopes contain a wealth of information about climate. Importantly, water isotope signals contained in proxy archives can be modified by local environmental processes such as evaporation, biosynthetic fractionation, bioturbation in sediments, or diffusion. These archive- or proxy-specific transformations therefore additionally allow for reconstruction of water balance (E:P), different forms of drought (e.g., meteorological, hydrological or soil moisture), and relative humidity (Rach et al., 2017). It is difficult to tease apart the effects of multiple variables in a single proxy record, but this global compilation of water isotope proxy records from a range of archives will help to overcome this barrier, facilitating extraction of common signals from the noise of individual proxies, and providing insights into different aspects of the hydrological cycle at a range of spatial and temporal scales.





The Iso2k database also provides an unprecedentedly direct comparison for state-of-the-art water isotope-enabled climate models. Many data-model comparison efforts compare climate model variables such as temperature and precipitation to paleoclimate data; the latter is often a complex and nonlinear signal integration of multiple climate influences, and uncertainties arise from the assumptions that must be made (Dee et al., 2016). Comparing water isotope fields from climate model outputs to isotope proxy records of the same components of the water cycle circumvents these uncertainties,
providing a more direct comparison of proxies and model simulations in the same units. Model validation on this relatively level playing field will improve estimates of climate models' ability to simulate changes in hydroclimate on long timescales. For those archives that further filter the isotopic signal, proxy system models can aid data model comparison (Dee et al., 2015, 2018; Jones and Dee, 2018). Therefore, the Iso2k database will not only enable global-scale comparisons with isotope-enabled climate models, but may also serve as an input database for paleoclimate data assimilation reconstructions such as
the Last Millennium Reanalysis (Hakim et al., 2016; Steiger et al., 2014) and the Paleo Hydrodynamics Data Assimilation (Steiger et al., 2018).





Tables

765 Table 1: Key entity metadata (*bold = Level 1 or required fields in database, *italics are references to other metadata or variable in the database*)

<u>Variable</u>	Name of field in database	Additional description	QC Level
Archive type	*archiveType	Type of proxy archive (Table 2 and Table 7).	1
Latitude	*geo_latitude	Site latitude in decimal degrees (-90 to +90).	1
Longitude	*geo_longitude	Longitude in decimal degrees (-180 to +180).	1
Elevation	*geo_elevation	Site elevation in meters relative to mean sea level (- below sea level, + above sea level).	1
Site name	*geo_siteName	Name of the site, locality of nearest geopolitical center/municipality if applicable (i.e., islands retain their names).	1
Dataset ID	*dataSetName	Iso2k-specific identifier assigned to all isotope records from a given site and publication.	1
Unique record ID	•paleoData_iso2kUI	Unique Iso2k identifier assigned to each isotope record to distinguish among records when more than one record exists in the original publication.	1
LiPD ID	*paleoData_TSid	Unique LiPD file identifier for each time series in the database.	1
Variable name	*paleoData_variableName	Variable measured (e.g., δ^{18} O, δ^{2} H). See Table 2 for more metadata and Table 7.	1
Variable units	*paleoData_units	Units for <i>paleoData variableName</i> (e.g., permil). See Table 2 for more metadata and Table 7.	1
LiPD link	*lipdverseLink	Link to LiPDverse webpage.	1
Maximum year	maxYear	Maximum (most recent) year of each isotope record in calendar year (CE). See Table 8 for more chronology metadata.	auto
Minimum year	minYear	Minimum (earliest) date of each isotope record in calendar year (CE). See Table 8 for more chronology metadata.	auto





Publication DOI	pub1_doi	Digital Object Identifier for the first publication presenting the isotope record.	1
Publication citation	pub1_citation	Citation for the first publication presenting the isotope record.	3
Dataset DOI	datasetDOI	Digital object identifier for dataset assigned by original authors if available.	3
Dataset URL	paleoData_WDSPaleoUrl	URL linking back to records obtained from the NOAA NCEI data repository	3



770



Table 2: Key paleodata metadata (*bold = Level 1 or required fields in database, *italics are references to other metadata or variable*)

<u>Variable</u>	Name of field in database	Description	QC Level
Variable description	*paleoData_description	Human-readable description of paleodata_variableName (e.g., carbonate, δ^{18} O of glacier ice).	1
Measurement material	*paleoData_measurementMaterial	Type of material in which paleodata_variableName was measured (e.g., coral, cellulose, biomarkers).	1
Measurement material detail	paleoData_measurementMaterialDetail	Free-form text with additional information about <i>paleoData_measurementMaterial</i> .	2
Inferred material	*paleoData_inferredMaterial	Source water whose isotope variability is inferred (e.g., surface seawater, lake water, precipitation). See Table 7.	1
Inferred material group	*paleoData_inferredMaterialGroup	Supergroup of inferred material, see Table 7 for controlled vocabulary. See Table 7.	1
Archive genus	paleoData_archiveGenus	Genus name of the archive, if available.	3
Archive species	paleoData_archiveSpecies	Species name of the archive, if available.	3
Values (data field)	paleoData_values	Field containing isotope time series or other measurements for each paleorecord.	3
Analytical uncertainty	paleoData_uncertaintyAnalytical	Analytical uncertainty in the measured variable when provided by the original publication; based on long-term precision of an internal standard of known value.	3
Analytical reproducibility	paleoData_uncertaintyReproducibility	Analytical reproducibility in the measured variable when provided by the original publication; based on repeat measurements of replicate samples, transects or cores from the same site.	3
Equilibrium evidence	paleoData_equilibriumEvidence	Indicates whether equilibrium conditions were present when the archive formed.	2





Variable type	paleoData_variableType	Indicates whether the isotope value was measured directly, temporally interpolated (e.g., from age tie points for annually-banded archives), or inferred (e.g., seawater isotopic variability, inferred from paired $\delta^{18}O$ and Sr/Ca or $\delta^{18}O$ and Mg/Ca in marine sediments). This information is also incorporated into paleoData_description.	3
---------------	------------------------	--	---





Table 3: Key isotope interpretation metadata (*bold = Level 1 or required fields in database, *italics are references to other metadata or variable*)

<u>Variable</u>	Name of field in database	<u>Description</u>	QC Level
Primary isotope interpretation	*isotopeInterpretation1_variable	Variable that controls isotopic variability within the record (e.g., 'Temperature_air', 'd18O seawater'). See Table 7.	1
Direction of relationship	*isotopeInterpretation1_direction	Sign ('positive' or 'negative') of the relationship between the isotope values and the isotope interpretation variable. For example, a record with a temperature interpretation may have a decrease in $\delta^{18}O$, that corresponds to an increase in temperature.	1
Interpretation group	*isotopeInterpretation1_variableGroup	Supergroup of isotope interpretations (one of temperature, effective moisture, or precipitation isotope ratio). See Table 7.	1
Mathematical relation	$isotope Interpretation 1_mathematical Relation$	Type of relationship between isotope and climate variable ('linear' or 'nonlinear').	2
Seasonality	isotopeInterpretation1_seasonality	The calendar months the isotope interpretation applies to is given as first initial of the months or as 'annual' or 'sub-annual' where applicable (e.g., corals, speleothems).	2
Basis	isotopeInterpretation1_basis	Basis for the isotope interpretation of each record as stated in the original publication (text or citation maybe given).	2
Coefficient	isotopeInterpretation1_coefficient	Numerical coefficient with interpretation variable.	2
Fraction	isotopeinterpretation1_fraction	Fraction of variance of explained by given climate variable.	2





Table 4: Key climate interpretation metadata

<u>Variable</u>	Name of field in database	<u>Description</u>	QC Level
Primary climate interpretation	climateInterpretation1_variable	Climate variables interpreted in each record (queryable freeform text with quotes from original publications; e.g., 'salinity', 'temperature').	2
Primary climate interpretation detail	climateInterpretation1_variableDetail	Provides more information about the climate variable (e.g., sea surface for temperature or salinity).	2
Climate interpretation relationship direction	climateInterpretation1_direction	Sign ('positive' or 'negative') of the relationship between the isotope ratios and climate variable. For example, a record with a temperature interpretation may have a decrease in δ^{18} O, that corresponds to an increase in temperature.	2
Climate interpretation basis	climateInterpretation1_basis	Basis for climate interpretation of each record as stated in the original publication.	2





Table 5: Key depth-age metadata (*bold = Level 1/required fields in database)

<u>Variable</u>	Name of field in database	<u>Description</u>	QC Level
Year (data field)	*year	Field containing year data (units are CE) for the paleorecord.	1
Year units	*yearUnits	Units of year data (CE).	1
Depth (data field)	depth	Depth in archive (e.g., in sediment core, stalagmite).	2
Depth units	depthUnits	Units of depth measurements.	2
Chronological integration time	paleoData_chronologyIntegrationTime	Average temporal resolution of each record in years/measurement.	3
Chronological integration time units	paleoData_chronologyIntegrationTimeUnits	Units for the paleoData_chronologyIntegrationTime field.	3

780





Table 6: Selected queryable metadata (*bold = Level 1/required fields in database)

<u>Variable</u>	Name of field in database	<u>Description</u>	QC Level
Has chronology?	hasChron	Indicates whether chronology data for the isotope record are available in the database.	auto
Record included in previous PAGES2k compilation?	paleoData_inCompilation	Indicates whether the record was used in earlier PAGES2k databases.	2
Ocean2k ID	paleoData_ocean2kID	Ocean2k unique ID for records included in both databases.	2
PAGES2k Dataset ID	paleoData_pages2kID	PAGES2k temperature dataset ID for records included in both databases.	2
QC Certification	*paleoData_iso2kCertification	Initials of Iso2k Project Member that QC'ed the record.	1
Iso2k primary time series for dataset	*paleoData_iso2kPrimaryTimeseries	For sites with multiple time series (e.g., caves with multiple stalagmites and a final composite), this time series should be primarily used ('TRUE' or 'FALSE').	1
PAGES2k region	geo_pages2kRegion	The continental (e.g., 'SAm' for South America) or ocean (i.e., Ocean) regions corresponding to the PAGES2k or Ocean2k temperature reconstructions for the records included in those data compilations.	3
Ocean region	geo_ocean	The ocean region (e.g., Pacific) corresponding to the record site.	3





785 Table 7: Standardized controlled vocabulary options for metadata fields in the Iso2k database (Standardized labels show labels used in Iso2k Database, parentheses expand any abbreviations)

Metadata Field	Standardized labels
archiveType	coral, glacier_ice, ground_ice, lake_sediment, marine_sediment, mollusk_shells, terrestrial_sediment, speleothem, sclerosponge, wood
paleoData_variableName	d2H, d18O
paleoData_units	permil, zscore, permil_anomaly (specify relative to), PC (principal component)
isotopeInterpretation1_direction	positive, negative
isotopeInterpretation1_variable	T_water, d18O_seawater, P_E (precipitation/evaporation), I_E (input/evaporation), P_isotope, T_air, relative humidity, Veg (vegetation dynamics), ET (evapotranspiration: soilwater)
isotopeInterpretation1_variableGroup	 Temperature (comprising T_water, T_air) EffectiveMoisture (comprising d18O_seawater, P_E, I_E, relative humidity, Veg, ET) P_isotope
isotopeInterpretation1_inferredMaterial	Surface seawater (1 thermocline), subsurface seater, precipitation, lake water, soil water, lagoon water, groundwater
paleoData_inferredMaterialGroup	 Surface water (comprising surface seawater, lake water, lagoon water, subsurface seawater) Precipitation Soil/leaf water (comprising soil water, groundwater)
paleoData_measurementMaterial (Level 2 QCed, not fully standardized)	Coral, mollusk, ostracod, gastropod, glacier ice, aquatic or terrestrial biomarkers (n-alkane, n-alkanoic acid, dinosterol, botryococcene), planktonic foraminifera, cellulose, carbonate, or bulk carbonate





Table 8: Key chronological metadata

<u>Variable</u>	Name of field in database	Description
Age	age	Age in calendar years before 1950 CE (after any dating technique-specific corrections have been applied).
Age Uncertainty	ageUncertainty	1 standard deviation uncertainty of calendar age.
Radiocarbon Age	age14C	Age in radiocarbon years before 1950 CE.
Radiocarbon Age Uncertainty	age14Cuncertainty	One standard deviation uncertainty of radiocarbon age in years.
Fraction modern ¹⁴ C activity	fractionModern	Fraction of modern radiocarbon activity.
Fraction modern ¹⁴ C activity uncertainty	fractionModernUncertainty	One standard deviation uncertainty of fraction of modern radiocarbon activity.
δ ¹³ C	delta13C	δ^{13} C of material analyzed for radiocarbon.
δ ¹³ C uncertainty	delta13Cuncertainty	One standard deviation uncertainty of δ^{13} C of material analyzed for radiocarbon.
Thickness	thickness	Thickness of the layer analyzed for the age constraint.
Lab Identifier	labID	Unique identifier provided by lab where age analysis was conducted.
Material Dated	materialDated	For radiocarbon age constraints, the material dated.
Activity	activity	²¹⁰ Pb, ²³⁹⁺²⁴⁰ Pu or ¹³⁷ Cs activity.
Activity Uncertainty	activityUncertainty	²¹⁰ Pb, ²³⁹⁺²⁴⁰ Pu or ¹³⁷ Cs activity uncertainty.
Supported Activity	supportedActivity	"Y" if supported ²¹⁰ Pb activity, "N" if unsupported ²¹⁰ Pb activity.
²¹⁰ Pb model	x210PbModel	Model used to convert ²¹⁰ Pb activity to age (e.g., constant rate of supply).
¹⁴ C reservoir age	reservoirAge14C	¹⁴ C reservoir age.
¹⁴ C reservoir age uncertainty	reservoirAge14CUncertainty	¹⁴ C reservoir age uncertainty.
U/Th depth	depthUTh	Mid-point depth of the sub-sample drilled for U-Th age.





U/Th sample ID	sampleID	Sample ID for the U-Th age measured.
U/Th sample weight	weight	Weight of powder analyzed for U-Th age in mg.
²³⁸ U content	U238	²³⁸ U content of the sub-sample in ppb.
²³⁸ U error	U238_error	Analytical uncertainty of ²³⁸ U in ppb.
²³² Th content	Th232	²³² Th content of the sub-sample in ppt.
²³² Th error	Th232_error	Analytical uncertainty of ²³² Th in ppt.
d234U ratio	d234U	d234U ratio measured in the subsample.
d234U error	d234U_error	Analytical uncertainty of d234U.
²³⁰ Th/ ²³⁸ U activity	Th230_U238activity	[²³⁰ Th/ ²³⁸ U] activity measured in the subsample.
²³⁰ Th/ ²³⁸ U activity error	U_Thactivity_error	Analytical uncertainty of ²³⁰ Th- ²³⁸ U activity.
²³⁰ Th/ ²³² Th ratio	Th230_Th232ratio	[²³⁰ Th/ ²³² Th] ratio in the subsample in ppm.
²³⁰ Th/ ²³² Th ratio error	Thratio_error	Analytical uncertainty of ²³⁰ Th- ²³² Th ratio in ppm.
Uncorrected U/Th age	AgeUncorrected	Uncorrected U-Th age of the subsample in years ago.
Uncorrected U/Th age uncertainty	AgeUncorr_error	Analytical uncertainty of uncorrected Age in years.
Corrected U/Th age uncertainty	AgeCorr_error	Uncertainty of corrected age (includes Th correction) in years.
Initial d234U	dU234initial	Calculated initial d234U ratio in the subsample.
Initial d234U error	dU234i_error	Analytical uncertainty of calculated d234U initial.
Use in age model?	useInAgeModel	"Y" if this age constraint was used in the published age model, "N" if not.

790





References

- Abram, N. J., McGregor, H. V., Tierney, J. E., Evans, M. N., McKay, N. P., Kaufman, D. S. and PAGES 2k Consortium: Early onset of industrial-era warming across the oceans and continents, Nature, 536(7617), 411–418, doi:10.1038/nature19082, 2016.
- Aggarwal, P. K., Alduchov, O. A., Froehlich, K. O., Araguas-Araguas, L. J., Sturchio, N. C. and Kurita, N.: Stable isotopes in global precipitation: A unified interpretation based on atmospheric moisture residence time, Geophys. Res. Lett., 39(11), 2012.
 - Anchukaitis, K. J. and McKay, N.: PAGES2k: Advances in climate field reconstructions, Past Global Changes Magazine, 22(2), 98, 2014.
 - Atkinson, T. C., Harmon, R. S., Smart, P. L. and Waltham, A. C.: Palaeoclimatic and geomorphic implications of ²³⁰Th/²³⁴U dates on speleothems from Britain, Nature, 272(5648), 24–28, 1978.
- Atsawawaranunt, K., Comas-Bru, L., Amirnezhad Mozhdehi, S., Deininger, M., Harrison, S. P., Baker, A., Boyd, M., Kaushal, N., Ahmad, S. M., Ait Brahim, Y. and Others: The SISAL database: A global resource to document oxygen and carbon isotope records from speleothems, Earth System Science Data, 2018.
- Azzoug, M., Carré, M. and Schauer, A. J.: Reconstructing the duration of the West African Monsoon season from growth patterns and isotopic signals of shells of Anadara senilis (Saloum Delta, Senegal), Palaeogeogr. Palaeoclimatol. Palaeoecol., 346, 145–152, 2012.
 - Barbour, M. M., Roden, J. S., Farquhar, G. D. and Ehleringer, J. R.: Expressing leaf water and cellulose oxygen isotope ratios as enrichment above source water reveals evidence of a Péclet effect, Oecologia, 138(3), 426–435, 2004.
- Black, B. A., Andersson, C., Butler, P. G., Carroll, M. L., DeLong, K. L., Reynolds, D. J., Schöne, B. R., Scourse, J., van der Sleen, P., Wanamaker, A. D. and Others: The revolution of crossdating in marine palaeoecology and palaeoclimatology, Biol. Lett., 15(1), 20180665, 2019.
 - Bowen, G. J., Cai, Z., Fiorella, R. P. and Putman, A. L.: Isotopes in the water cycle: regional-to global-scale patterns and applications, Ann. Rev. Earth Planet. Sci., 47, 2019.
- Brady, E., Stevenson, S., Bailey, D., Liu, Z., Noone, D., Nusbaumer, J., Otto-Bliesner, B. L., Tabor, C., Tomas, R., Wong, T. and Zhang, J.: The connected isotopic water cycle in the Community Earth System Model version 1, Journal of Advances in Modeling Earth Systems, 11(8), 2547–2566, 2019.
 - Brienen, R. J. W., Hietz, P., Wanek, W. and Gloor, M.: Oxygen isotopes in tree rings record variation in precipitation δ^{18} O and amount effects in the south of Mexico, Journal of Geophysical Research: Biogeosciences, 118(4), 1604–1615, 2013.
- Cahyarini, S. Y., Pfeiffer, M., Timm, O., Dullo, W.-C. and Schönberg, D. G.: Reconstructing seawater δ¹⁸O from paired coral δ¹⁸O and Sr/Ca ratios: Methods, error analysis and problems, with examples from Tahiti (French Polynesia) and Timor (Indonesia), Geochim. Cosmochim. Acta, 72(12), 2841–2853, 2008.
 - Carilli, J. E., McGregor, H. V., Gaudry, J. J., Donner, S. D., Gagan, M. K., Stevenson, S., Wong, H. and Fink, D.: Equatorial Pacific coral geochemical records show recent weakening of the Walker Circulation, Paleoceanography, 29(11), 1031–1045, 2014.





- Carré, M., Azzoug, M., Zaharias, P., Camara, A., Cheddadi, R., Chevalier, M., Fiorillo, D., Gaye, A. T., Janicot, S., Khodri, M. and Others: Modern drought conditions in western Sahel unprecedented in the past 1600 years, Clim. Dyn., 52(3-4), 1949–1964, 2019.
 - Castañeda, I. S. and Schouten, S.: A review of molecular organic proxies for examining modern and ancient lacustrine environments, Quaternary Science Reviews, 30(21-22), 2851–2891, 2011.
- Cernusak, L. A., Farquhar, G. D. and Pate, J. S.: Environmental and physiological controls over oxygen and carbon isotope composition of Tasmanian blue gum, Eucalyptus globulus, Tree Physiology, 25(2), 129–146, 2005.
 - Chapligin, B., Narancic, B., Meyer, H. and Pienitz, R.: Paleo-environmental gateways in the eastern Canadian Arctic-recent isotope hydrology and diatom oxygen isotopes from Nettilling Lake, Baffin Island, Canada, Quaternary Science Reviews, 147, 379–390, 2016.
- Churakova, O., Fonti, M. V., Saurer, M., Guillet, S., Corona, C., Fonti, P., Myglan, V. S., Kirdyanov, A. V., Naumova, O.
 V., Ovchinnikov, D. V. and Others: Siberian tree-ring and stable isotope proxies as indicators of temperature and moisture changes after major stratospheric volcanic eruptions, Climate of the Past, 15(2), 685–700, 2019.
 - Cobb, K. M., Charles, C. D., Cheng, H. and Edwards, R. L.: El Niño/Southern Oscillation and tropical Pacific climate during the last millennium, Nature, 424(6946), 271, 2003.
- Conroy, J. L., Overpeck, J. T., Cole, J. E., Shanahan, T. M. and Steinitz-Kannan, M.: Holocene changes in eastern tropical Pacific climate inferred from a Galápagos lake sediment record, Quat. Sci. Rev., 27(11-12), 1166–1180, 2008.
 - Conroy, J. L., Thompson, D. M., Cobb, K. M., Noone, D., Rea, S. and Legrande, A. N.: Spatiotemporal variability in the δ^{18} O-salinity relationship of seawater across the tropical Pacific Ocean, Paleoceanography, 32(5), 484–497, 2017.
 - Corrège, T.: Sea surface temperature and salinity reconstruction from coral geochemical tracers, Palaeogeogr. Palaeoclimatol. Palaeoecol., 232(2-4), 408–428, 2006.
- Dansgaard, W.: Stable isotopes in precipitation, Tell'Us, 16(4), 436–468, 1964.
 - Dean, J. R., Eastwood, W. J., Roberts, N., Jones, M. D., Yiğitbaşıoğlu, H., Allcock, S. L., Woodbridge, J., Metcalfe, S. E. and Leng, M. J.: Tracking the hydro-climatic signal from lake to sediment: A field study from central Turkey, Journal of Hydrology, 529, 608–621, 2015.
- Dee, S., Emile-Geay, J., Evans, M. N., Allam, A., Steig, E. J. and Thompson, D. M.: PRYSM: An open-source framework for PRoxY System Modeling, with applications to oxygen-isotope systems, Journal of Advances in Modeling Earth Systems, 7(3), 1220–1247 [online] Available from: https://agupubs.onlinelibrary.wiley.com/doi/abs/10.1002/2015MS000447, 2015.
 - Dee, S. G., Steiger, N. J., Emile-Geay, J. and Hakim, G. J.: On the utility of proxy system models for estimating climate states over the Common Era, Journal of Advances in Modeling Earth Systems, 8(3), 1164–1179, 2016.
- Dee, S. G., Russell, J. M., Morrill, C., Chen, Z. and Neary, A.: PRYSM v2. 0: A Proxy System Model for Lacustrine Archives, Paleoceanography and Paleoclimatology, 33(11), 1250–1269, 2018.
 - Druffel, E. R. M.: Geochemistry of corals: Proxies of past ocean chemistry, ocean circulation, and climate, Proceedings of the National Academy of Sciences, 94(16), 8354–8361, 1997.
 - Eichler, A., Brütsch, S., Olivier, S., Papina, T. and Schwikowski, M.: A 750 year ice core record of past biogenic emissions from Siberian boreal forests, Geophys. Res. Lett., 36(18), 2009.





- 865 Elderfield, H. and Ganssen, G.: Past temperature and δ¹⁸O of surface ocean waters inferred from foraminiferal Mg/Ca ratios, Nature, 405(6785), 442, 2000.
 - Emile-Geay, J. and Eshleman, J. A.: Toward a semantic web of paleoclimatology, Geochemistry Geophysics Geosystems, 14(2), 457–469, 2013.
- Evans, M. N., Tolwinski-Ward, S. E., Thompson, D. M. and Anchukaitis, K. J.: Applications of proxy system modeling in high resolution paleoclimatology, Quat. Sci. Rev., 76, 16–28, 2013.
 - Fairchild, I. J. and Baker, A.: Speleothem science: from process to past environments, John Wiley & Sons., 2012.
 - Fischer, M. J.: Predictable components in global speleothem δ^{18} O, Quaternary Science Reviews, 131, 380–392, 2016.
- Gagan, M. K., Ayliffe, L. K., Hopley, D., Cali, J. A., Mortimer, G. E., Chappell, J., McCulloch, M. T. and Head, M. J.: Temperature and surface-ocean water balance of the mid-Holocene tropical western Pacific, Science, 279(5353), 1014–1018, 1998.
 - Galewsky, J., Steen-Larsen, H. C., Field, R. D., Worden, J., Risi, C. and Schneider, M.: Stable isotopes in atmospheric water vapor and applications to the hydrologic cycle, Rev. Geophys., 54(4), 809–865, 2016.
 - Gat, J.: Isotope Hydrology: A Study of the Water Cycle, Imperial College Press., 2010.
- Gibson, J. J., Birks, S. J., Yi, Y., Moncur, M. C. and McEachern, P. M.: Stable isotope mass balance of fifty lakes in central Alberta: Assessing the role of water balance parameters in determining trophic status and lake level, Journal of Hydrology: Regional Studies, 6, 13–25, 2016.
 - Good, S. P., Mallia, D. V., Lin, J. C. and Bowen, G. J.: Stable isotope analysis of precipitation samples obtained via crowdsourcing reveals the spatiotemporal evolution of Superstorm Sandy, PLoS One, 9(3), e91117, 2014.
- Goursaud, S., Masson-Delmotte, V., Favier, V., Preunkert, S., Legrand, M., Minster, B. and Werner, M.: Challenges associated with the climatic interpretation of water stable isotope records from a highly resolved firn core from Adélie Land, coastal Antarctica, The Cryosphere, 13(4), 1297–1324, 2019.
 - Grottoli, A. G. and Eakin, C. M.: A review of modern coral δ^{18} O and Δ^{14} C proxy records, Earth-Sci. Rev., 81(1-2), 67–91, 2007.
- Haese, B., Werner, M. and Lohmann, G.: Stable water isotopes in the coupled atmosphere-land surface model ECHAM5-JSBACH, Geoscientific Model Development, 6, 1463–1480, 2013.
 - Hakim, G. J., Emile-Geay, J., Steig, E. J., Noone, D., Anderson, D. M., Tardif, R., Steiger, N. and Perkins, W. A.: The last millennium climate reanalysis project: Framework and first results, Journal of Geophysical Research D: Atmospheres, 121(12), 6745–6764, 2016.
- Halder, J., Terzer, S., Wassenaar, L. I., Araguás-Araguás, L. J. and Aggarwal, P. K.: The Global Network of Isotopes in Rivers (GNIR): integration of water isotopes in watershed observation and riverine research, Hydrol. Earth Syst. Sci., 19(8), 3419–3431, 2015.
 - Heyng, A. M., Mayr, C., Lücke, A., Wissel, H. and Striewski, B.: Late Holocene hydrologic changes in northern New Zealand inferred from stable isotope values of aquatic cellulose in sediments from Lake Pupuke, Journal of Paleolimnology, 51(4), 485–497, 2014.





- Hodell, D. A., Brenner, M., Curtis, J. H. and Guilderson, T.: Solar forcing of drought frequency in the Maya lowlands, Science, 292(5520), 1367–1370, 2001.
 - Hurley, J. V., Vuille, M. and Hardy, D. R.: Forward modeling of $\delta^{18}O$ in Andean ice cores, Geophys. Res. Lett., 43(15), 8178–8188, 2016.
- IAEA/WMO: Global Network of Isotopes in Precipitation: The GNIP Database, [online] Available from: http://www.iaea.org/water (Accessed 2019), 2019.
 - Jones, M. D. and Dee, S. G.: Global-scale proxy system modelling of oxygen isotopes in lacustrine carbonates: New insights from isotope-enabled-model proxy-data comparison, Quat. Sci. Rev., 202, 19–29, 2018.
- Jones, M. D., Cuthbert, M. O., Leng, M. J., McGowan, S., Mariethoz, G., Arrowsmith, C., Sloane, H. J., Humphrey, K. K. and Cross, I.: Comparisons of observed and modelled lake δ¹⁸O variability, Quaternary Science Reviews, 131, 329–340,
 2016.
 - Jonkers, L. and Kučera, M.: Global analysis of seasonality in the shell flux of extant planktonic Foraminifera, Biogeosciences, 12(7), 2207–2226, 2015.
 - Jonkers, L. and Kučera, M.: Quantifying the effect of seasonal and vertical habitat tracking on planktonic foraminifera proxies, Climate of the Past, 13(6), 573–586, 2017.
- Kaufman, D.: A community-driven framework for climate reconstructions, Eos Trans. Amer. Geophys. Union, 95(40), 361–362, 2014.
 - Kaufman, D., McKay, N., Routson, C., Erb, M., Davis, B., Heiri, O., Jaccard, S., Tierney, J., Dätwyler, C., Axford, Y., Brussel, T., Cartapanis, O., Chase, B., Dawson, A., de Vernal, A., Engels, S., Jonkers, L., Marsicek, J., Moffa-Sánchez, P., Morrill, C., Orsi, A., Rehfeld, K., Saunders, K., Sommer, P., Thomas, E., Tonello, M., Tóth, M., Vachula, R., Andreev, A.,
- 920 Bertrand, S., Biskaborn, B., Bringué, M., Brooks, S., Caniupán, M., Chevalier, M., Cwynar, L., Emile-Geay, J., Fegyveresi, J., Feurdean, A., Finsinger, W., Fortin, M., Foster, L., Fox, M., Gajewski, K., Grosjean, M., Hausmann, S., Heinrichs, M., Holmes, N., Ilyashuk, B., Ilyashuk, E., Juggins, S., Khider, D., Koinig, K., Langdon, P., Larocque-Tobler, I., Li, J., Lotter, A., Luoto, T., Mackay, A., Magyari, E., Malevich, S., Mark, B., Massaferro, J., Montade, V., Nazarova, L., Novenko, E., Pařil, P., Pearson, E., Peros, M., Pienitz, R., Płóciennik, M., Porinchu, D., Potito, A., Rees, A., Reinemann, S., Roberts, S.,
- Rolland, N., Salonen, S., Self, A., Seppä, H., Shala, S., St-Jacques, J., Stenni, B., Syrykh, L., Tarrats, P., Taylor, K., van den Bos, V., Velle, G., Wahl, E., Walker, I., Wilmshurst, J., Zhang, E. and Zhilich, S.: A global database of Holocene paleotemperature, Scientific Data, in revision.
 - Kelley, C. P., Mohtadi, S., Cane, M. A., Seager, R. and Kushnir, Y.: Climate change in the Fertile Crescent and implications of the recent Syrian drought, Proceedings of the National Academy of Sciences, 112(11), 3241–3246, 2015.
- Whider, D., Emile-Geay, J., McKay, N. P., Gil, Y., Garijo, D., Ratnakar, V., Alonso-Garcia, M., Bertrand, S., Bothe, O., Brewer, P. and Others: PaCTS 1.0: a crowdsourced reporting standard for paleoclimate data, Paleoceanography and Paleoclimatology, 2019.
 - Kiefer, J. and Karamperidou, C.: High-Resolution Modeling of ENSO-Induced Precipitation in the Tropical Andes: Implications for Proxy Interpretation, Paleoceanography and Paleoclimatology, 34(2), 217–236, 2019.
- Kilbourne, K. H., Quinn, T. M., Webb, R., Guilderson, T., Nyberg, J. and Winter, A.: Paleoclimate proxy perspective on Caribbean climate since the year 1751: Evidence of cooler temperatures and multidecadal variability: CARIBBEAN CLIMATE OF THE LAST 250 YEARS, Paleoceanography, 23(3), doi:10.1029/2008PA001598, 2008.





- Konecky, B., Comas-Bru, L. and Dassié, E.: Assessing hydroclimate patterns of the past 2000 years with paleo-δ18O and δD records, Past Global Changes Magazine, 25(2), 111, doi:10.22498/pages.25.2.111, 2017.
- Wonecky, B., Comas-Bru, L., Dassié, E., DeLong, K. and Partin, J.: Piecing together the big picture on water and climate, EOS, 99, doi:10.1029/2018EO095283, 2018.
 - Konecky, B., Dee, S. G. and Noone, D.: WaxPSM: A forward model of leaf wax hydrogen isotope ratios to bridge proxy and model estimates of past climate, Journal of Geophysical Research: Biogeosciences, 124(7), 2107–2125, 2019a.
- Konecky, B. L., Partin, J. W. and Iso2k Project Members: Iso2k: A community-driven effort to develop a global database of paleo-water isotopes covering the past two millennia, in AGU Fall Meeting Abstracts., 2015.
 - Konecky, B. L., Noone, D. C. and Cobb, K. M.: The Influence of Competing Hydroclimate Processes on Stable Isotope Ratios in Tropical Rainfall, Geophys. Res. Lett., 46(3), 1622–1633, 2019b.
 - Kurita, N., Noone, D., Risi, C., Schmidt, G. A., Yamada, H. and Yoneyama, K.: Intraseasonal isotopic variation associated with the Madden-Julian Oscillation, J. Geophys. Res. D: Atmos., 116(D24), 2011.
- Lachniet, M. S.: Climatic and environmental controls on speleothem oxygen-isotope values, Quaternary Science Reviews, 28(5-6), 412–432, 2009.
 - LeGrande, A. N. and Schmidt, G. A.: Global gridded data set of the oxygen isotopic composition in seawater, Geophys. Res. Lett., 33(12), 2006.
- Leng, M. J. and Marshall, J. D.: Palaeoclimate interpretation of stable isotope data from lake sediment archives, Quat. Sci. Rev., 23(7-8), 811–831, 2004.
 - Liu, Z., Carlson, A. E., He, F., Brady, E. C., Otto-Bliesner, B. L., Briegleb, B. P., Wehrenberg, M., Clark, P. U., Wu, S., Cheng, J. and Others: Younger Dryas cooling and the Greenland climate response to CO₂, Proceedings of the National Academy of Sciences, 109(28), 11101–11104, 2012.
- Managave, S. R., Sheshshayee, M. S., Ramesh, R., Borgaonkar, H. P., Shah, S. K. and Bhattacharyya, A.: Response of cellulose oxygen isotope values of teak trees in differing monsoon environments to monsoon rainfall, Dendrochronologia, 29(2), 89–97, 2011.
 - McCarroll, D. and Loader, N. J.: Stable isotopes in tree rings, Quaternary Science Reviews, 23(7-8), 771-801, 2004.
- McGregor, H. V., Evans, M. N., Goosse, H., Leduc, G., Martrat, B., Addison, J. A., Mortyn, P. G., Oppo, D. W., Seidenkrantz, M.-S., Sicre, M.-A. and Others: Robust global ocean cooling trend for the pre-industrial Common Era, Nat. Geosci., 8(9), 671–677, 2015.
 - McKay, N. P. and Emile-Geay, J.: The Linked Paleo Data framework--a common tongue for paleoclimatology, Clim. Past, 12(4), 1093–1100, 2016.
 - McKay, N. P. and Kaufman, D. S.: An extended Arctic proxy temperature database for the past 2,000 years, Scientific Data, 1, 140026, 2014.
- 970 McKay, N.P. and Konecky, B.L.: The Iso2k Database v.0.14.2, https://doi.org/10.6084/m9.figshare.11553162, 2020.
 - Meese, D. A., Gow, A. J., Grootes, P., Stuiver, M., Mayewski, P. A., Zielinski, G. A., Ram, M., Taylor, K. C. and Waddington, E. D.: The accumulation record from the GISP2 core as an indicator of climate change throughout the





- Holocene, Science, 266(5191), 1680-1682, 1994.
- Meilland, J., Siccha, M., Weinkauf, M. F. G., Jonkers, L., Morard, R., Baranowski, U., Baumeister, A., Bertlich, J.,
 Brummer, G.-J., Debray, P. and Others: Highly replicated sampling reveals no diurnal vertical migration but stable speciesspecific vertical habitats in planktonic foraminifera, Journal of Plankton Research, 41(2), 127–141, 2019.
 - Meyer, H., Opel, T., Laepple, T., Dereviagin, A. Y., Hoffmann, K. and Werner, M.: Long-term winter warming trend in the Siberian Arctic during the mid- to late Holocene, Nat. Geosci., 8(2), 122–125, doi:10.1038/ngeo2349, 2015.
- Mills, K., Schillereff, D., Saulnier-Talbot, É., Gell, P., Anderson, N. J., Arnaud, F., Dong, X., Jones, M., McGowan, S., Massaferro, J. and Others: Deciphering long-term records of natural variability and human impact as recorded in lake sediments: a palaeolimnological puzzle, Wiley Interdisciplinary Reviews: Water, 4(2), e1195, 2017.
 - Moerman, J. W., Cobb, K. M., Adkins, J. F., Sodemann, H., Clark, B. and Tuen, A. A.: Diurnal to interannual rainfall δ180 variations in northern Borneo driven by regional hydrology, Earth Planet. Sci. Lett., 369-370, 108–119, doi:10.1016/j.epsl.2013.03.014, 2013.
- Moerman, J. W., Cobb, K. M., Partin, J. W., Meckler, A. N., Carolin, S. A., Adkins, J. F., Lejau, S., Malang, J., Clark, B. and Tuen, A. A.: Transformation of ENSO-related rainwater to dripwater δ¹⁸O variability by vadose water mixing, Geophysical Research Letters, 41(22), 7907–7915, 2014.
- Nusbaumer, J., Wong, T. E., Bardeen, C. and Noone, D.: Evaluating hydrological processes in the Community Atmosphere Model Version 5 (CAM5) using stable isotope ratios of water, Journal of Advances in Modeling Earth Systems, 9(2), 949–977, 2017.
 - O'Neil, J. R.: Hydrogen and oxygen isotope fractionation between ice and water, The Journal of Physical Chemistry, 72(10), 3683–3684, 1968.
 - Opel, T., Meyer, H., Wetterich, S., Laepple, T., Dereviagin, A. and Murton, J.: Ice wedges as archives of winter paleoclimate: A review, Permafrost Periglacial Processes, 29(3), 199–209, 2018.
- 995 PAGES 2k Consortium: Continental-scale temperature variability during the past two millennia, Nature Geoscience, (6), 339–346, 2013.
 - PAGES 2k Consortium: A global multiproxy database for temperature reconstructions of the Common Era, Scientific Data, 4(1), doi:10.1038/sdata.2017.88, 2017.
- PAGES 2k Consortium: Consistent multidecadal variability in global temperature reconstructions and simulations over the Common Era, Nat. Geosci., 12, 643–649, 2019.
 - PAGES 2k Network Coordinators: Understanding the climate of the past 2000 years: Phase 3 of the PAGES 2k Network, PAGES Magazine, 25(2), 110–110, doi:10.22498/pages.25.2.110, 2017.
 - PAGES Hydro2k Consortium: Comparing proxy and model estimates of hydroclimate variability and change over the Common Era, Climate of the Past, 13(12), 1851–1900, doi:10.5194/cp-13-1851-2017, 2017.
- Partin, J. W., Jenson, J. W., Banner, J. L., Quinn, T. M., Taylor, F. W., Sinclair, D., Hardt, B., Lander, M. A., Bell, T., Miklavič, B. and Others: Relationship between modern rainfall variability, cave dripwater, and stalagmite geochemistry in Guam, USA, Geochemistry Geophysics Geosystems, 13(3), 2012.
 - Partin, J. W., Konecky, B. and Iso2k Project Members: Iso2k: a community-driven effort to develop a global database of





- paleowater isotopes covering the past two millennia, Eos Trans. AGU, Fall Meet. Suppl, 2015.
- 1010 Porter, T. J., Pisaric, M. F. J., Field, R. D., Kokelj, S. V., Edwards, T. W. D., deMontigny, P., Healy, R. and LeGrande, A. N.: Spring-summer temperatures since AD 1780 reconstructed from stable oxygen isotope ratios in white spruce tree-rings from the Mackenzie Delta, northwestern Canada, Clim. Dyn., 42(3-4), 771–785, 2014.
- Porter, T. J., Froese, D. G., Feakins, S. J., Bindeman, I. N., Mahony, M. E., Pautler, B. G., Reichart, G.-J., Sanborn, P. T., Simpson, M. J. and Weijers, J. W. H.: Multiple water isotope proxy reconstruction of extremely low last glacial temperatures in Eastern Beringia (Western Arctic), Quat. Sci. Rev., 137, 113–125, 2016.
 - Porter, T. J., Schoenemann, S. W., Davies, L. J., Steig, E. J., Bandara, S. and Froese, D. G.: Recent summer warming in northwestern Canada exceeds the Holocene thermal maximum, Nature Communications, 10(1), 1631, 2019.
 - Rach, O., Kahmen, A., Brauer, A. and Sachse, D.: A dual-biomarker approach for quantification of changes in relative humidity from sedimentary lipid D/ H ratios, Climate of the Past, 13(7), 741–757, 2017.
- Rasmussen, S. O., Svensson, A. and Winstrup, M.: State of the art of ice core annual layer dating, Pages Magazine, 22(1), 26–27, 2014.
 - Roden, J. S., Lin, G. and Ehleringer, J. R.: A mechanistic model for interpretation of hydrogen and oxygen isotope ratios in tree-ring cellulose, Geochimica et Cosmochimica Acta, 64(1), 21–35, 2000.
- Rodysill, J. R., Russell, J. M., Vuille, M., Dee, S., Lunghino, B. and Bijaksana, S.: La Niña-driven flooding in the Indolo25 Pacific warm pool during the past millennium, Quat. Sci. Rev., 225, 106020, 2019.
 - Rosenheim, B. E., Swart, P. K., Thorrold, S. R., Eisenhauer, A. and Willenz, P.: Salinity change in the subtropical Atlantic: Secular increase and teleconnections to the North Atlantic Oscillation, Geophys. Res. Lett., 32(2), 2005.
 - Rozanski, K., Araguás-Araguás, L. and Gonfiantini, R.: Isotopic patterns in modern global precipitation, in Climate Change in Continental Isotopic Records, vol. 78, pp. 1–36, Wiley Online Library., 1993.
- Rozanski, K., Klisch, M. A., Wachniew, P., Gorczyca, Z., Goslar, T., Edwards, T. W. D. and Shemesh, A.: Oxygen-isotope geothermometers in lacustrine sediments: New insights through combined δ¹⁸O analyses of aquatic cellulose, authigenic calcite and biogenic silica in Lake Gościąż, central Poland, Geochimica et Cosmochimica Acta, 74(10), 2957–2969, 2010.
- Russon, T., Tudhope, A. W., Hegerl, G. C., Collins, M. and Tindall, J.: Inter-annual tropical Pacific climate variability in an isotope-enabled CGCM: implications for interpreting coral stable oxygen isotope records of ENSO, Clim. Past, 9(4), 1543–1035 1557, 2013.
 - Sachse, D., Billault, I., Bowen, G. J., Chikaraishi, Y., Dawson, T. E., Feakins, S. J., Freeman, K. H., Magill, C. R., McInerney, F. A., Van der Meer, M. T. J. and Others: Molecular paleohydrology: interpreting the hydrogen-isotopic composition of lipid biomarkers from photosynthesizing organisms, Annual Review of Rarth and Planetary Sciences, 40, 221–249, 2012.
- Sadler, J., Webb, G. E., Nothdurft, L. D. and Dechnik, B.: Geochemistry-based coral palaeoclimate studies and the potential of "non-traditional" (non-massive Porites) corals: recent developments and future progression, Earth-Sci. Rev., 139, 291–316, 2014.
 - Saurer, M., Schweingruber, F., Vaganov, E. A., Shiyatov, S. G. and Siegwolf, R.: Spatial and temporal oxygen isotope trends at the northern tree-line in Eurasia, Geophysical Research Letters, 29(9), 7–1, 2002.





- Schouten, S., Ossebaar, J., Schreiber, K., Kienhuis, M. V. M., Langer, G., Benthien, A. and Bijma, J.: The effect of temperature, salinity and growth rate on the stable hydrogen isotopic composition of long chain alkenones produced by *Emiliania huxlevi* and *Gephyrocapsa oceanica*, Biogeosciences, 3, 113–119, 2006.
 - Schweingruber, F. H.: Tree rings: basics and applications of dendrochronology, Springer Science & Business Media., 2012.
- Sidorova, O. V., Saurer, M., Myglan, V. S., Eichler, A., Schwikowski, M., Kirdyanov, A. V., Bryukhanova, M. V., Gerasimova, O. V., Kalugin, I. A., Daryin, A. V. and Others: A multi-proxy approach for revealing recent climatic changes in the Russian Altai, Climate Dynamics, 38(1-2), 175–188, 2012.
 - Sigl, M., McConnell, J. R., Toohey, M., Curran, M., Das, S. B., Edwards, R., Isaksson, E., Kawamura, K., Kipfstuhl, S., Krüger, K. and Others: Insights from Antarctica on volcanic forcing during the Common Era, Nat. Clim. Chang., 4(8), 693, 2014.
- Spero, H. J., Bijma, J., Lea, D. W. and Bemis, B. E.: Effect of seawater carbonate concentration on foraminiferal carbon and oxygen isotopes, Nature, 390(6659), 497, 1997.
 - Steiger, N. J., Hakim, G. J., Steig, E. J., Battisti, D. S. and Roe, G. H.: Assimilation of time-averaged pseudoproxies for climate reconstruction, Journal of Climate, 27(1), 426–441, 2014.
- Steiger, N. J., Smerdon, J. E., Cook, E. R. and Cook, B. I.: A reconstruction of global hydroclimate and dynamical variables over the Common Era, Scientific Data, 5, 180086, 2018.
 - Stenni, B., Curran, M. A. J., Abram, N. J., Orsi, A., Goursaud, S., Masson-Delmotte, V., Neukom, R., Goosse, H., Divine, D., van Ommen, T., Steig, E. J., Dixon, D. A., Thomas, E. R., Bertler, N. A. N., Isaksson, E., Ekaykin, A., Werner, M. and Frezzotti, M.: Antarctic climate variability on regional and continental scales over the last 2000 years, Climate of the Past, 13(11), 1609–1634, doi:10.5194/cp-13-1609-2017, 2017.
- Sternberg, L. D. S. L., Deniro, M. J. and Savidge, R. A.: Oxygen isotope exchange between metabolites and water during biochemical reactions leading to cellulose synthesis, Plant Physiology, 82(2), 423–427, 1986.
 - Stevenson, S., Powell, B. S., Merrifield, M. A., Cobb, K. M., Nusbaumer, J. and Noone, D.: Characterizing seawater oxygen isotopic variability in a regional ocean modeling framework: Implications for coral proxy records, Paleoceanography, 30(11), 1573–1593, 2015.
- 1070 Stevenson, S., Powell, B., Cobb, K., Nusbaumer, J., Merrifield, M. and Noone, D.: Twentieth Century Seawater δ¹⁸O Dynamics and Implications for Coral-Based Climate Reconstruction, Paleoceanography and Paleoclimatology, 33(6), 606–625, 2018.
- Sundqvist, H. S., Kaufman, D. S., McKay, N. P., Balascio, N. L., Briner, J. P., Cwynar, L. C., Sejrup, H. P., Seppä, H., Subetto, D. A., Andrews, J. T. and Others: Arctic Holocene proxy climate database--new approaches to assessing geochronological accuracy and encoding climate variables, Clim. Past, 10(4), 1605–1631, 2014.
 - Surge, D. and Schöne, B. R.: Looking back over skeletal diaries? High-resolution environmental reconstructions from accretionary hard parts of aquatic organisms, Palaeogeogr. Palaeoclimatol. Palaeoecol., 228(1), 1–3, 2005.
- Swann, G. E. A., Mackay, A. W., Vologina, E., Jones, M. D., Panizzo, V. N., Leng, M. J., Sloane, H. J., Snelling, A. M. and Sturm, M.: Lake Baikal isotope records of Holocene central Asian precipitation, Quaternary Science Reviews, 189, 210–222, 2018.
 - Taylor, R. G., Todd, M. C., Kongola, L., Maurice, L., Nahozya, E., Sanga, H. and MacDonald, A. M.: Evidence of the





- dependence of groundwater resources on extreme rainfall in East Africa, Nature Climate Change, 3(4), 374, 2013.
- Terzer, S., Wassenaar, L. I., Araguás-Araguás, L. J. and Aggarwal, P. K.: Global isoscapes for $\delta^{18}O$ and $\delta^{2}H$ in precipitation: improved prediction using regionalized climatic regression models, Hydrology and Earth System Sciences, 17(11), 4713–4728, 2013.
 - Thomas, E. K., Briner, J. P., Ryan-Henry, J. J. and Huang, Y.: A major increase in winter snowfall during the middle Holocene on western Greenland caused by reduced sea ice in Baffin Bay and the Labrador Sea, Geophysical Research Letters, 43(10), 5302–5308, 2016.
- Thomas, E. K., Castañeda, I. S., McKay, N. P., Briner, J. P., Salacup, J. M., Nguyen, K. Q. and Schweinsberg, A. D.: A wetter Arctic coincident with hemispheric warming 8,000 years ago, Geophysical Research Letters, 45(19), 10–637, 2018.
 - Thompson, D. M., Ault, T. R., Evans, M. N., Cole, J. E. and Emile-Geay, J.: Comparison of observed and simulated tropical climate trends using a forward model of coral δ^{18} O, Geophys. Res. Lett., 38(14), 2011.
 - Thompson, L. G., Mosley-Thompson, E., Dansgaard, W. and Grootes, P. M.: The Little Ice Age as recorded in the stratigraphy of the tropical Quelccaya ice cap, Science, 234(4774), 361–364, 1986.
- Tierney, J. E., Abram, N. J., Anchukaitis, K. J., Evans, M. N., Giry, C., Kilbourne, K. H., Saenger, C. P., Wu, H. C. and Zinke, J.: Tropical sea surface temperatures for the past four centuries reconstructed from coral archives, Paleoceanography, 30(3), 226–252, 2015.
 - Tyler, J. J., Leng, M. J. and Arrowsmith, C.: Seasonality and the isotope hydrology of Lochnagar, a Scottish mountain lake: implications for palaeoclimate research, Holocene, 17(6), 717–727, 2007.
- 1100 Urey, H. C.: Oxygen isotopes in nature and in the laboratory, Science, 108(2810), 489–496, 1948.
 - Van Hardenbroek, M., Chakraborty, A., Davies, K. L., Harding, P., Heiri, O., Henderson, A. C. G., Holmes, J. A., Lasher, G. E., Leng, M. J., Panizzo, V. N. and Others: The stable isotope composition of organic and inorganic fossils in lake sediment records: Current understanding, challenges, and future directions, Quaternary Science Reviews, 196, 154–176, 2018.
- Von Grafenstein, U., Erlenkeuser, H., Müller, J., Jouzel, J. and Johnsen, S.: The cold event 8200 years ago documented in oxygen isotope records of precipitation in Europe and Greenland, Climate Dynamics, 14(2), 73–81, 1998.
 - Worden, J., Noone, D., Bowman, K., Beer, R., Eldering, A., Fisher, B., Gunson, M., Goldman, A., Herman, R., Kulawik, S. S. and Others: Importance of rain evaporation and continental convection in the tropical water cycle, Nature, 445(7127), 528, 2007.
- Wright, J. S., Fu, R., Worden, J. R., Chakraborty, S., Clinton, N. E., Risi, C., Sun, Y. and Yin, L.: Rainforest-initiated wet season onset over the southern Amazon, Proceedings of the National Academy of Sciences, 114(32), 8481–8486, 2017.

Acknowledgments

We gratefully acknowledge Helen Xiu, Washington University in St. Louis for the illustration in Figure 1. Iso2k is a contribution to Phase 3 of the PAGES2k Network. PAGES is supported by the US National Science Foundation and the Swiss Academy of Sciences. Support for this project includes NSF-AGS #1805141 to BLK and SS, and NSF-AGS PRF #1433408 to BLK.





Team list

The "Iso2k Project members" group author includes: Kerstin Braun (Institute of Human Origins, Arizona State University, Tempe, Arizona, 85287, USA), Matthieu Carré (LOCEAN Laboratory, Sorbonne Universités (UPMC)-CNRS-IRD-MNHN, Paris, 75005, France), Sylvia G. Dee (Department of Earth, Environmental, and Planetary Sciences, Rice University, Houston, Texas, 77005, USA), Alessandro Incarbona (Department of Earth and Marine Sciences, Palermo University, Palermo, 90134, Italy), Nikita Kaushal (Department of Earth Sciences, University of Oxford, Oxford, Oxfordshire, OX1 3AN, United Kingdom), Robert M. Klaebe (Department of Earth Sciences, The University of Adelaide, Adelaide, South Australia, 5005, Australia), Hannah R. Kolus (School of Earth and Sustainability, Northern Arizona University, Flagstaff, AZ, 86011, USA), P. Graham Mortyn (33ICTA and Dept. of Geography, Universitat Autonoma de Barcelona (UAB), Bellaterra, 08193, Spain), Andrew D. Moy (34Australian Antarctic Division, Kingston, Tasmania, 7050, Australia), Heidi A. Roop (Climate Impacts Group, University of Washington, Seattle, WA, 98195, USA) and Marie-Alexandrine Sicre (LOCEAN Laboratory, Sorbonne Universités (UPMC)-CNRS-IRD-MNHN, Paris, 75005, France)

Author contributions

AJO, DSK, HRS, JWP, KLD, NPM, JJT designed the database (including development of metadata fields, data selection criteria). DMT, OVC, BM, EPD, GL, SRM, LJ, LCB, EKT, AJO, TO, DSK, MDJ, HRS, JWP, TJP, JJT coordinated an archive team. BLK, DMT, GMF, OVC, BM, EPD, AA, GL, SRM, LJ, LCB, EKT, AJO, TO, DSK, MDJ, HRS, MJF, HAR, JWP, MC, ADM, KLD, TJP, PGM, MAS, NPM, JJT, HRK, RMK, NK, KB assembled or entered datasets and/or metadata into database. BLK, DMT, GMF, AI, OVC, BM, EPD, AA, GL, SRM, LJ, LCB, EKT, AJO, ZK, TO, DSK, JLC, MDJ, HRS, MJF, JWP, MC, ADM, KLD, TJP, PGM, MAS, NPM, JJT performed quality control, term standardization, database cleaning, and/or QC certification. BLK, DMT, OVC, BM, EPD, AA, GL, SRM, LJ, LCB, EKT, AJO, ZK, TO, DSK, JLC, MDJ, HRS, MJF, JWP, ADM, KLD, TJP, PGM, MAS, JJT located missing isotopic and/or chronological datasets. GMF, OVC, MDJ, MJF, NPM analyzed data and generated figures for this manuscript. BLK, DMT, GMF, OVC, BM, AA, NJA, GL, LJ, LCB, SGD, EKT, ZK, TO, DSK, SS, JLC, MDJ, HRS, MJF, MC, KLD, TJP, NPM, JJT wrote the manuscript text.

BLK directed the Iso2k Project. NPM built and managed the Iso2k database. BLK, DMT, OVC, BM, EPD, GL, SRM, EKT,

BM, NJA, and LvG coordinated with the broader 2k Network. SS and SGD helped align metadata with model comparison needs.

Competing interests

The authors declare no competing interests.





Figures

1155

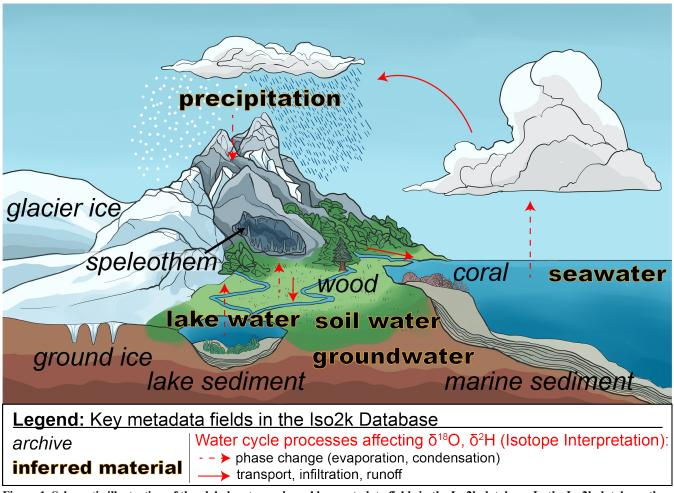


Figure 1. Schematic illustration of the global water cycle and key metadata fields in the Iso2k database. In the Iso2k database, the histories (including phase changes and transport; 'Isotope Interpretation'; red text and arrows) of different pools of environmental waters ('inferred material'; black bold text) can be inferred by interpretation of proxy records from different archives ('archive,' italic text).





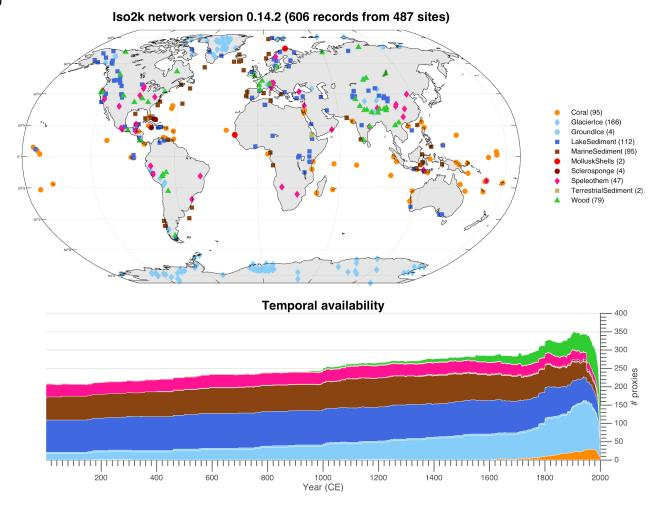


Figure 2. The Iso2k database version 1.0. a) Spatial distribution of "primary time series" records in the Iso2k database. Symbols represent records from different archives. b) Availability of records in the Iso2k database over time during the past 2,000 years.

1170

1165



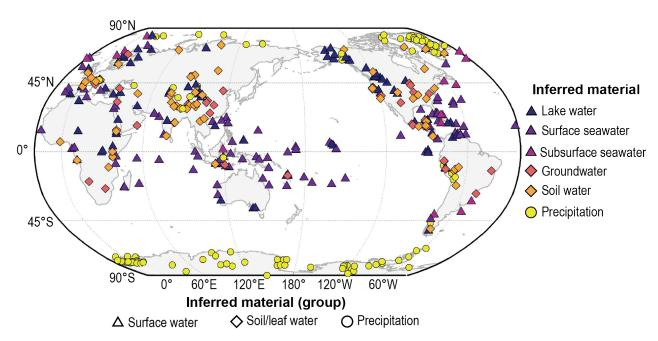


Figure 3. Map of records in the Iso2k database with colours representing the 'Inferred Material' metadata field (Section 4.2) for each record (primary time series only; see Section 2.4). Symbols correspond to the inferred material supergroups.



1185

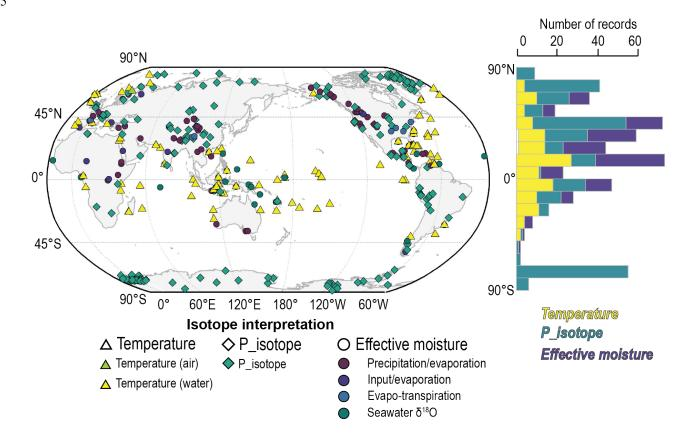


Figure 4. a) Map of records in the Iso2k database with colours representing the first-order 'Isotope Interpretation' metadata field for each record (primary timeseries only; see Section 2.4). Symbols correspond to the three isotope interpretation 'supergroupings' (see Sections 4.3 and 5.1). b). Bar chart showing the latitudinal distribution of records in the Iso2k database. Each bar represents ten degrees of latitude.



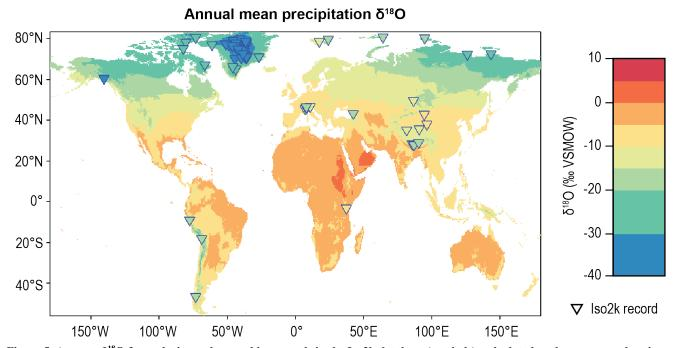


Figure 5. Average $\delta^{18}O$ from glacier and ground ice records in the Iso2k database (symbols), calculated as the average value since 1900 CE, compared with mean annual $\delta^{18}O$ from the Global Network of Isotopes in Precipitation (GNIP) (shading) (Terzer et al., 2013). Antarctica is excluded from this map due to the scarcity of GNIP stations.