University of Nebraska - Lincoln DigitalCommons@University of Nebraska - Lincoln

Conservation and Survey Division

Natural Resources, School of

2000

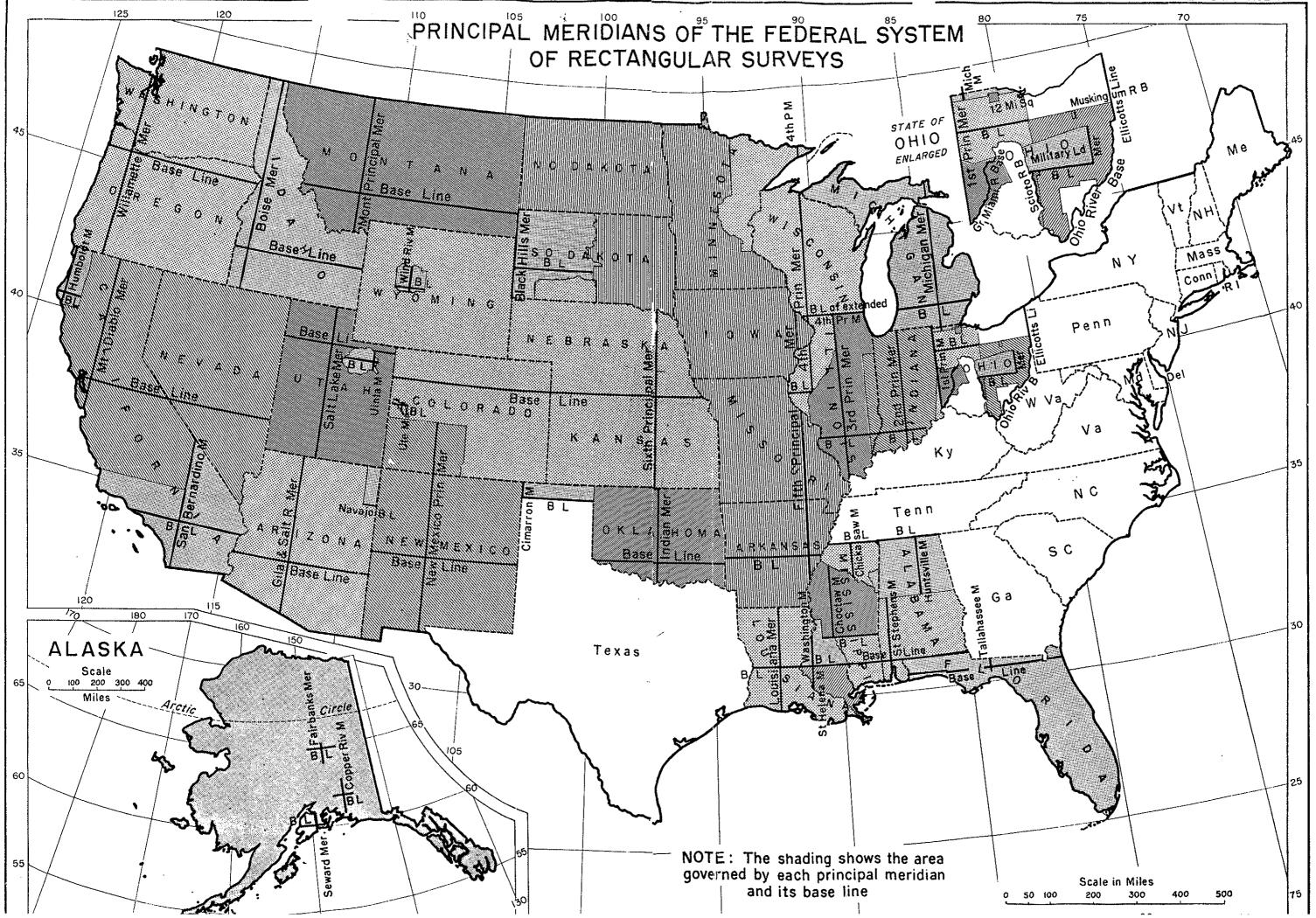
Principal Meridians of the Federal System of Rectangular Surveys

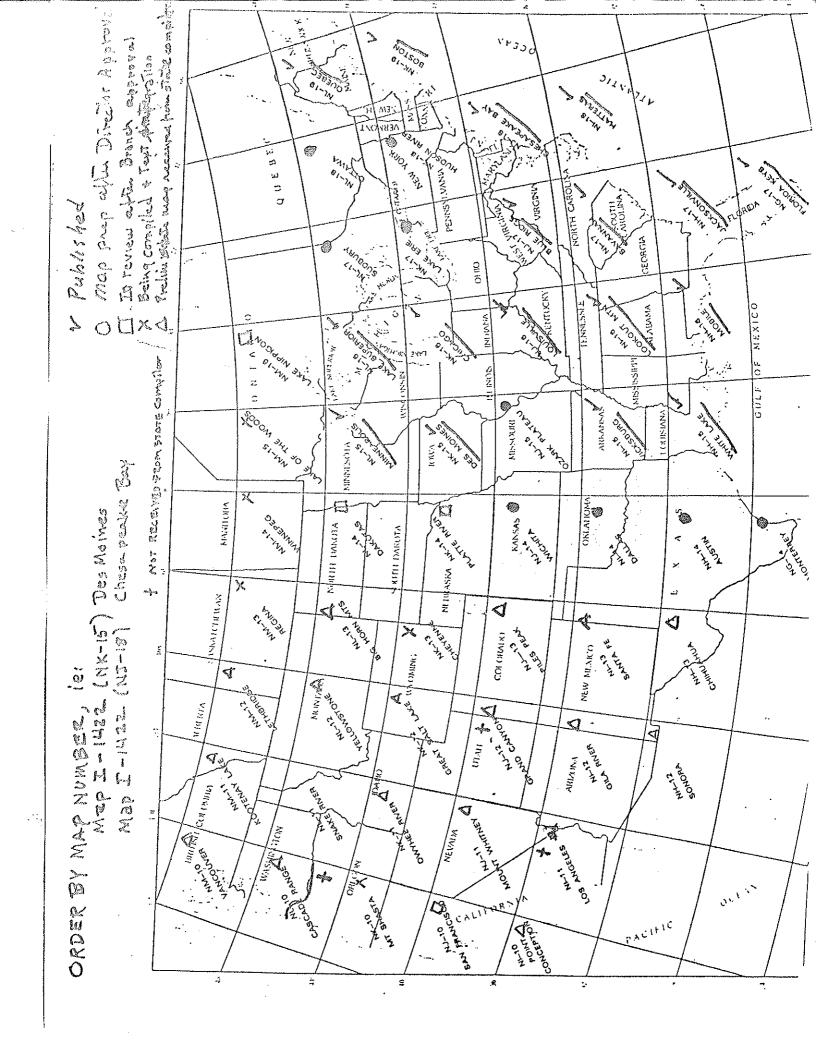
Bureau of Land Management

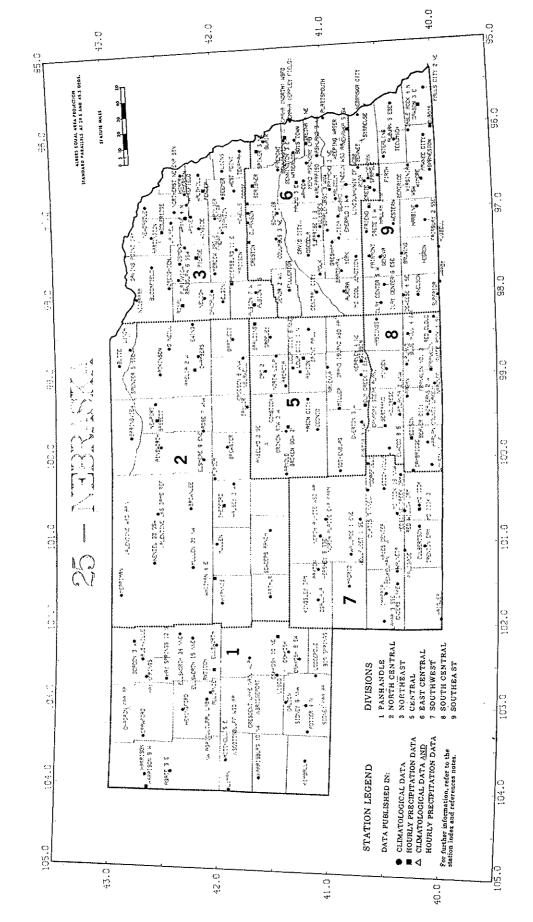
Follow this and additional works at: https://digitalcommons.unl.edu/conservationsurvey Part of the Geology Commons, Geomorphology Commons, Hydrology Commons, Paleontology Commons, Sedimentology Commons, Soil Science Commons, and the Stratigraphy Commons

Bureau of Land Management, "Principal Meridians of the Federal System of Rectangular Surveys" (2000). *Conservation and Survey Division*. 739. https://digitalcommons.unl.edu/conservationsurvey/739

This Article is brought to you for free and open access by the Natural Resources, School of at DigitalCommons@University of Nebraska - Lincoln. It has been accepted for inclusion in Conservation and Survey Division by an authorized administrator of DigitalCommons@University of Nebraska - Lincoln.







Nelswester Christe Thursiens