

G OPEN ACCESS

Citation: Bernabei M, Bontadi J, Rea R, Büntgen U, Tegel W (2019) Dendrochronological evidence for long-distance timber trading in the Roman Empire. PLoS ONE 14(12): e0224077. https://doi.org/ 10.1371/journal.pone.0224077

Editor: Andrea Zerboni, Universita degli Studi di Milano, ITALY

Received: July 25, 2019

Accepted: October 5, 2019

Published: December 4, 2019

Peer Review History: PLOS recognizes the benefits of transparency in the peer review process; therefore, we enable the publication of all of the content of peer review and author responses alongside final, published articles. The editorial history of this article is available here: https://doi.org/10.1371/journal.pone.0224077

Copyright: © 2019 Bernabei et al. This is an open access article distributed under the terms of the Creative Commons Attribution License, which permits unrestricted use, distribution, and reproduction in any medium, provided the original author and source are credited.

Data Availability Statement: All relevant data are within the paper and Supporting Information files.

Funding: WT received funding from the German Research Foundation (DFG, TE 613/3-2). UB

RESEARCH ARTICLE

Dendrochronological evidence for longdistance timber trading in the Roman Empire

Mauro Bernabei^{1*}, Jarno Bontadi¹, Rossella Rea², Ulf Büntgen^{3,4,5,6}, Willy Tegel^{7,8}

 CNR-IBE, Institute for BioEconomy, National Research Council, S. Michele all'Adige, TN, Italy,
Soprintendenza Speciale Archeologia, Belle Arti e Paesaggio di Roma, Italy, 3 Department of Geography, University of Cambridge, Cambridge, United Kingdom, 4 Swiss Federal Research Institute (WSL), Switzerland, 5 Global Change Research Centre (CzechGlobe), Czech Republic, 6 Department of Geography, Faculty of Science, Masaryk University, Czech Republic, 7 Institute of Forest Sciences, Chair of Forest Growth, Albert-Ludwigs-University Freiburg, Freiburg, Germany, 8 Amt für Archäologie, Kanton Thurgau, Frauenfeld, Switzerland

* mauro.bernabei@ibe.cnr.it

Abstract

An important question for our understanding of Roman history is how the Empire's economy was structured, and how long-distance trading within and between its provinces was organised and achieved. Moreover, it is still unclear whether large construction timbers, for use in Italy, came from the widespread temperate forests north of the Alps and were then transported to the sparsely-wooded Mediterranean region in the south. Here, we present dendrochronological results from the archaeological excavation of an expensively decorated portico in the centre of Rome. The oak trees (*Quercus* sp.), providing twenty-four well-preserved planks in waterlogged ground, had been felled between 40 and 60 CE in the Jura Mountains of north-eastern France. It is most likely that the wood was transported to the Eternal City on the Saône and Rhône rivers and then across the Mediterranean Sea. This rare dendrochronological evidence from the capital of the Roman Empire gives fresh impetus to the ongoing debate on the likelihood of transporting timber over long distances within and between Roman provinces. This study reconstructs the administrative and logistic efforts required to transport high-quality construction timber from central Europe to Rome. It also highlights an advanced network of trade, and emphasises the enormous value of oak wood in Roman times.

Introduction

"Mille praetera sunt usus earum, sine quis vita degi non possit", ("Wood has thousands of uses, and without it, life would not be possible", Pliny the Elder: Naturalis Historia XVI, 1–5). With this declaration, Pliny (23/24-79 CE) points out the value wood had for the Romans. Wood was important for any aspect of everyday life, ranging from the construction of buildings [1] to heating systems [2], and from shipbuilding [3] to metalworking [4]. In Latin, the distinction between firewood, *lignum*, and construction timber, *materia*, is indicative in this respect. The current Spanish word for wood is *madera*. However, in other languages the word "material" (in English) or *Material* (in German) has taken on a more general meaning, signifying "matter" or "substance". Basically, wood was so important for the Romans that they considered it as "material" in the modern, English, sense of the word.

received funding from the Czech Republic Grant Agency (17-22102s).

Competing interests: The authors have declared that no competing interests exist.

In Rome, timber requirements were immense [5,3]. The demand for timber led to the rapid depletion of the woodlands surrounding the capital and in much of the Apennines. As the Empire expanded, timber cutting continued abroad: in Pliny's time (1st century CE), some of Algeria's forests rich in sandarac trees (*Tetraclinis articulata*), a wood particularly appreciated by the Romans, had already been fully exploited so that its timber supply shifted to Morocco [1]. And Emperor Hadrian created an imperial forest, by fencing off the cedar of Lebanon woodland and marking its perimeter with inscribed boundary stones, in order to conserve those woods [6].

A great variety of tree species was available in Rome in large quantities: ebony (*Diospyros* spp.), cedar (*Cedrus* spp.), box (*Buxus sempervirens* L.), terebinth (*Pistacia terebinthus* L.), holm oak (*Quercus ilex* L.) and many others. Patrician houses commonly contained a wide choice of wood [7] and were adorned with other precious material like gold or ivory. For the construction of buildings, silver fir (*Abies alba*) was the preferred tree species. Vitruvius himself, in his treatise on architecture (*De Architectura*, II, chap. 9–10; 30–15 BCE), indicates the characteristics that make silver fir particularly valuable: its light wood and a large, regular stem. Archaeological finds in Pompeii and Herculaneum confirm this, where silver fir was the most common construction timber [8], followed by oak wood, which is heavier than silver fir and has a less regular stem, especially in the case of trees from the Apennines [4]. However, oak is stronger, harder and much more durable than fir. These characteristics made oak less suitable for providing long roof beams or roof trusses but perfect for all kinds of foundations in contact with the ground. Despite our understanding of the many uses of wood in Roman times, detailed insight into long-distance timber trading, the preferred tree species used and its sources of supply is still limited [1,9].

At the same time, recent advances in dendrochronology have made important contributions to archaeological research [10]. Given the right conditions, wood can be dendrochronologically dated to the calendar year [11,12]. Moreover, tree-ring research can determine the wood's provenance [13], and sometimes it may even help to identify political and economic networks of commercial trade [14]. Unfortunately, in the Mediterranean region, the necessary conditions for dendrochronological analysis are rarely given [15,16]. Wood is preserved over a long period of time only in very humid or very dry locations, at very low temperatures, in contact with metal or in the form of charcoal [7,17]. In Mediterranean archaeological excavations, pottery and iron, for example, are easily found but wood is rare, and often it only occurs as minute fragments bonded to metal [18].

Due to the scarcity of datable wood, only a few and so far unpublished multi-millennial reference chronologies exist for Italy. This circumstance effectively hampers the dendrochronological assessment of Roman timbers. Hence, most studies on Roman timber constructions refer to archaeological sites outside of Italy concerning, for instance, the dating of ships [19,20,21,22], barrels [23] and the reconstruction of trade routes [24,25].

This study is, therefore, the rare exception of a successful dendrochronological investigation of archaeological timbers in the city of Rome, which has allowed us to: a) date these timbers by the method of dendrochronological cross-dating, b) determine the timbers' geographical origin (provenance), and c) compare the dendrochronological results with those derived from historical and archaeological sources (multi-proxy comparison).

Material and methods

Archaeological evidence

During the construction of Rome's Metro line C (underground railway line) in 2014–16 CE, an archaeological excavation was carried out, covering an area of approximately 1,440 m², in

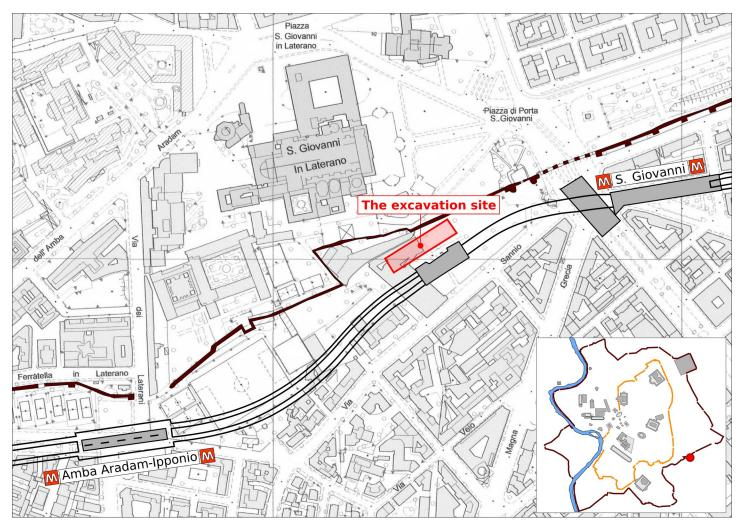


Fig 1. The archaeological site. The map shows the site of the excavation in Rome, between the ancient Aurelian walls (marked by a black line) and Rome's Metro line C (underground railway line), near the Basilica of San Giovanni in Laterano. Map sourced from http://dati.lazio.it/catalog/it/dataset/carta-tecnica-regionale-2002-2003-5k-roma. On a map of ancient Rome at the bottom right corner, the excavation site is indicated by a red dot.

https://doi.org/10.1371/journal.pone.0224077.g001

the gardens of via Sannio, next to the line. On this site, a total of twenty-four oak planks (*Quercus* sp.) were found under via Sannio (Fig 1), near the Basilica of San Giovanni in Laterano, just outside the ancient Aurelian walls. These planks had been part of the foundations of a richly-decorated portico (Fig 2), belonging to a vast and wealthy property [26]. All samples were well-preserved, as they were saturated with water. In many cases, the vessels of the wooden planks were filled with hard, glassy, translucent whitish mineral deposits deriving from the site. Six planks come from the south-eastern foundations (stratigraphic unit, s.u., 1141, Table 1), and consist of two non-continuous rows of horizontal planks, shored up by round posts (Figs 2 and 3). Most of the planks were about 3.60 m long, with the shortest one having a length of 1.15 m. The round posts were 60–66 cm long, with a diameter of 3.5–8 cm. Sixteen planks are from the north-western foundations (s.u. 1143, Fig 3), making up four rows of horizontal planks (1.67–3.57 m, though mostly about 3.50 m long; 25–30 cm wide). These planks were also shored up with 65 cm long posts of 4–9 cm diameter. Another sample, code A (Table 1) (s.u. 1286), belonged to the foundations of an older construction on the same site. Finally, sample B (s.u. 1383) was a support for a small bridge over a watercourse.

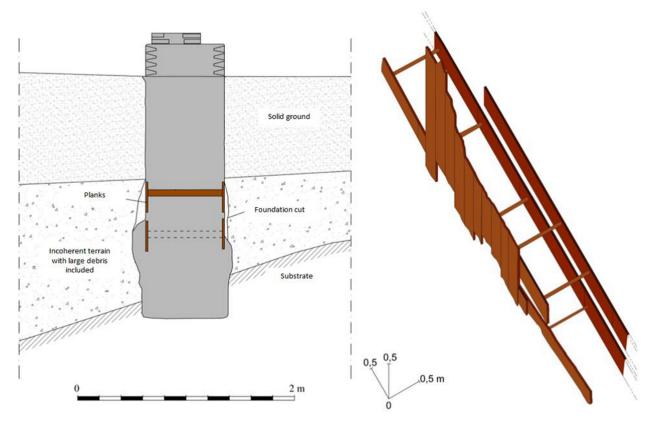


Fig 2. The foundation of the portico. Schematic section of the foundations of the south-eastern lateral portico (u.s 1141–1178) [26]. https://doi.org/10.1371/journal.pone.0224077.g002

A description of the archaeological site is found at the San Giovanni Station Museum in Rome, an exhibition showing the stratigraphy of the excavation and some of the objects found. All necessary permits for the described study were obtained from the Soprintendenza Speciale Archeologia, Belle Arti e Paesaggio di Roma.

Dendrochronological dating

Cross-sections of each plank were carefully prepared with a scalpel, and chalk was rubbed into the clean surface in order to highlight the anatomical tree-ring pattern. Tree-ring widths (TRW) were measured perpendicularly to the ring tangent, using a LINTAB device (LINear TABle, RinnTech, Heidelberg, Germany), with an accuracy of 0.01 mm. The TSAP-Win program [27] was used to record measurements and create individual TRW series. Where more than one TRW series was obtained from the same sample, these series were averaged. In oak trees, the ring border is often deformed by large parenchymatous rays, hence, the measurement direction required continuous adjustment. Where a cross-section also contained the pith, both radii were measured to exclude possible deformed rings. Another aspect that will affect ring-measurement precision on planks, though not on stem cross-sections, are anomalous, eccentric growth rings that are typical of oak. Each individual TRW series was compared visually and statistically (using PAST4 [28]) with all other individual series to ensure measurement accuracy and to identify possible xylological anomalies such as false or missing rings, or deformation caused by large parenchymatous rays. Finally, a mean TRW chronology was obtained by averaging TRW series with significant cross-correlation values ($T_{BP} > 4$, see details below).

Sample code	Stratigraphic unit	Position	
A	M1286	Oldest foundation	
В	1383	Canal bridge	
C1	1359 (1143)	NW Foundation	
C2	1359 (1143)	NW Foundation	
C3	1359 (1143)	NW Foundation	
C7	1359 (1143)	NW Foundation	
C14	1359 (1143)	NW Foundation	
C17	1359 (1143)	NW Foundation	
C20	1359 (1143)	NW Foundation	
C22	1359 (1143)	NW Foundation	
C24	1359 (1143)	NW Foundation	
C25	1359 (1143)	NW Foundation	
C27	1359 (1143)	NW Foundation	
C29	1359 (1143)	NW Foundation	
C31	1359 (1143)	NW Foundation	
C32	1359 (1143)	NW Foundation	
C37	1359 (1143)	NW Foundation	
C43	1359 (1143)	NW Foundation	
C53	1178 (1141)	SE Foundation	
C54	1178 (1141)	SE Foundation	
C56	1178 (1141)	SE Foundation	
C58	1178 (1141)	SE Foundation	
C59	1178 (1141)	SE Foundation	
C60	1178 (1141)	SE Foundation	

Table 1. Samples from the archaeological excavation.

https://doi.org/10.1371/journal.pone.0224077.t001

Each comparison was based on two statistical parameters: a) T_{BP} and T_{HO} : t-value adapted to time-series by Baillie and Pilcher [29] and Hollstein [30]; b) Glk: *Gleichläufigkeit* and its value *Gleichläufigkeitswert*, as discussed by Eckstein and Bauch [31]. Glk is a non-parametric test, which, by comparing two time series at a given time-interval, represents the percentage of agreement between the growth sign (+ or -) from one year to the next. The significance level of the correlation coefficient is assessed at p = 0.05, 0.01 and 0.001, here indicated as *, ** and ***; c) overlap: the number of rings compared, to which the statistical tests refer.

Results

All samples belong to *Quercus* sp, subgenus *Quercus*. The wood's decay rendered any microscopic distinction between the sections *Quercus* and *Cerris* [32] impossible.

Visual examination of the planks did not reveal any traces of previous usage, such as old dowels, engravings, marks from previous work or traces of insects. Only axe marks from very accurate cutting and wood preparation ($\operatorname{Fig 3}$) were found, indicating that the timbers used were cut specifically for this construction.

A total of thirteen planks was successfully dated. The individual TRW series ranged from 27 to 284 years, with a mean segment length of 135 rings and an average growth increment of 1.1 mm. Four of twenty samples had more than 250 rings (Table 2). The TRW patterns of thirteen series were very similar, which is reflected in their significant, positive inter-series correlation (Rbar = 0.4, Table 2 and Fig 4). These individual TRW series form the mean site chronology RMC1 (Roman Metro Chronology 1) that spans 320 years (Fig 4). Given the lack



Fig 3. Oak planks *in situ*. At the bottom right, axe marks are visible on the planks [26]. https://doi.org/10.1371/journal.pone.0224077.g003

of a solid Italian oak reference chronology for the Roman period, RMC1 was compared with several floating Italian chronologies in the Roman period (Martinelli N., unpublished data). However, no significant correlation was found. Hence, RMC1 was further compared with central European oak chronologies [30,33], which indicates a statistically significant correlation for the years 279 BCE-40 CE.

Having successfully dated the Roman oak planks against central European reference chronologies (above), a closer look at regional reference chronologies points to the timber's provenance in eastern France, i.e. Alsace (Upper Rhine Valley), Lorraine, Champagne and Burgundy.

Indeed, high correlation values were obtained with a reference chronology for the Alsace region (T_{HO} 6.0), followed by Burgundy (T_{HO} 5.6). By contrast, regions located further north such as Lorraine and Champagne show less significant correlations (<u>Table 3</u>). RMC1 has the highest correlation values (T_{HO} and T_{BP} 6.1) with the Moissey "La Tuilerie" Chronology, Dép. Jura [34], which confirms that the timber originates from the Jura mountain range (Fig 5).

Sapwood was identified in eight samples (Table 2). The presence of sapwood was also microscopically verified by the absence of tyloses in large vessels of the porous rings. Even if a sample only contained sapwood remains, this narrows down the estimate of the tree's felling date. As a general rule, mature oaks develop between 10 and 30 sapwood rings [30]. Hence, the felling date can be estimated with a precision of ± 10 years. On the basis of these calculations, and considering that sapwood estimates may vary geographically, all dated trees were felled between 40 and 60 CE (Table 2).

Discussion

The Romans based their hegemony on an imposing road system, which enabled long-distance trade and the massive exploitation of resources in the regions they controlled [37]). Metal,

Code	Stratigraphic unit	Distance to pith (cm)	Sapwood ^a	Tree rings	Dating	T _{BP} ; Glk (%)***
	0 1	······································	(no. of rings)	(no.)	(last ring)	
A	M1286	10	35	81	// ^b	
В	1383	5	0	44	//	
C1	1359 (1143)	3	15	284	40 CE	12.20; 65.50***
C2	1359 (1143)	>10	0	278	//	
C3	1359 (1143)	5	0	283	3 CE	9.21; 65.90***
C7	1359 (1143)	10	0	269	14 CE	7.30; 61.90***
C14	1359 (1143)	10	0	//	//	
C17	1359 (1143)	>10	12	174	40 CE	7.36; 63.90***
C20	1359 (1143)	5	0	//	//	
C22	1359 (1143)	1	1(?)	100	23 CE	5.77; 75.00***
C24	1359 (1143)	10	0	60	54 BCE	4.28; 62.50*
C25	1359 (1143)	10	0	78	//	
C27	1359 (1143)	>10	0	102	84 BCE	5.36; 69.10***
C29	1359 (1143)	0	1(?)	114	21 CE	4.72; 68.40***
C31	1359 (1143)	5	0	//	//	
C32	1359 (1143)	1	0	69	15 CE	4.52; 62.30*
C37	1359 (1143)	8	10	97	34 CE	8.52; 64.40**
C43	1359 (1143)	>10	0	27	//	
C53	1178 (1141)	1	0	61	11 BCE	4.76; 73.00***
C54	1178 (1141)	>10	20	81	30 CE	$4.08; 51.90^{*}$
C56	1178 (1141)	3	1(?)	//	//	
C58	1178 (1141)	>10	0	141	//	
C59	1178 (1141)	2	0	59	4 BCE	5.15; 71.20***
C60	1178 (1141)	0	0	28	//	

Table 2. Dendrochronological correlation values of each individual TRW series against the mean chronolog	gy of all other samp	oles.

^aSapwood is the outer layer of recently formed wood, usually of lighter colour, between the heartwood and the bark, containing the functioning vascular tissue. ^b// indicates: no results

https://doi.org/10.1371/journal.pone.0224077.t002

pottery, marble and many other luxury goods were transported, regardless of distance and possible geographical barriers. This is fairly easy to imagine in the case of luxury goods and nonperishable food but it is more complicated to achieve for imposing blocks of marble for Roman squares or with the wild animals to be killed by gladiators in Roman amphitheatres [38]. Hence, the infrastructures of the Roman Empire, combined with advanced logistical skills, require our admiration and respect to the present day.

The principal routes for commercial transport in Roman times are well known [37,39], and there are detailed descriptions of the Romans' means of acquisition as well as the exact origin of the goods [1,38]. However, very little is known about timber trading to Rome and the existence of commercial routes for this purpose [40,9]. Particularly valuable tree species, or those used as status symbols, like the sandarac tree (*Tetraclinis articulata*) or ebony (*Diospyros* sp.), were imported but there are no documents in support of this, and there is no evidence or any proof at all that would indicate long-distance timber trading to Rome for construction purposes [9]. We do know that wood was transported over long distances after the fall of the Roman Empire. Timber, coming from the Alps and already in the form of long beams, was shipped right across the Mediterranean Sea to be used in Palestine [14].

Our research has shown that in Roman times central European wood was used for construction purposes in central Rome, and a commercial route of transport has been identified

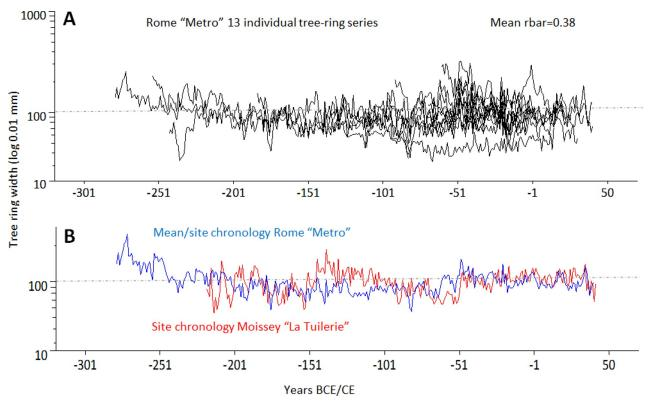


Fig 4. The TRW visual comparison. Visual comparison of all dated individual Roman oak TRW series (A), and of the mean "Rome Metro Site Chronology" (RMC1, in red) with the "Moissey-La Tuilerie Site Chronology" (B) from the French Jura, demonstrate the highest correlation values for the year 40 CE ($T_{BP} = 6,57$, Glk 64,40***, see Table 3).

https://doi.org/10.1371/journal.pone.0224077.g004

for this scope. In fact, a comparison between the Roman oak planks examined and existing site chronologies (Table 3) does not leave any doubt that the provenance of the oaks used for building the patrician porch is today's north-eastern French region of the Jura. This statement is based on the following results:

- There is no statistically significant correlation between the Rome Metro Chronology (RMC1) and any dendrochronological series of Italian oak wood from Roman times. Although it is difficult to find wooden samples in archaeological excavations in Italy, numerous valid dendrochronological series have, in fact, been obtained for ancient times (Martinelli N., Wazny T. pers. com.) but they had to be radiocarbon-dated.
- Comparing the Roman oak chronology with non-Italian site chronologies has, on the other hand, produced increasingly significant results as one moves towards Central Europe, where the highest correlation values were obtained for site chronologies from north-eastern

Table 3. Correlation values of the Rome Metro Site	Chronology (RMC1) in comparison wi	ith European reference chronologie	es for the year 40 CE.
--	------------------------------------	------------------------------------	------------------------

Region/Site	Reference	Overlap	T _{BP}	T _{HO}	Glk (%)
Moissey-La Tuilerie (Jura)	Charlier 2001 [34]	260	6.1	6.1	64.8***
Alsace	Tegel et al. 2016 [35]	260	5.5	6.0	65.6***
Lorraine	Tegel et al. 2016 [35]	260	3.3	4.1	55.6*
Champagne	Tegel et al. 2016 [35]	260	3.6	4.2	61.0**
Burgundy	Lambert and Lavier 1991 [36]	260	4.7	5.6	58.5**

https://doi.org/10.1371/journal.pone.0224077.t003

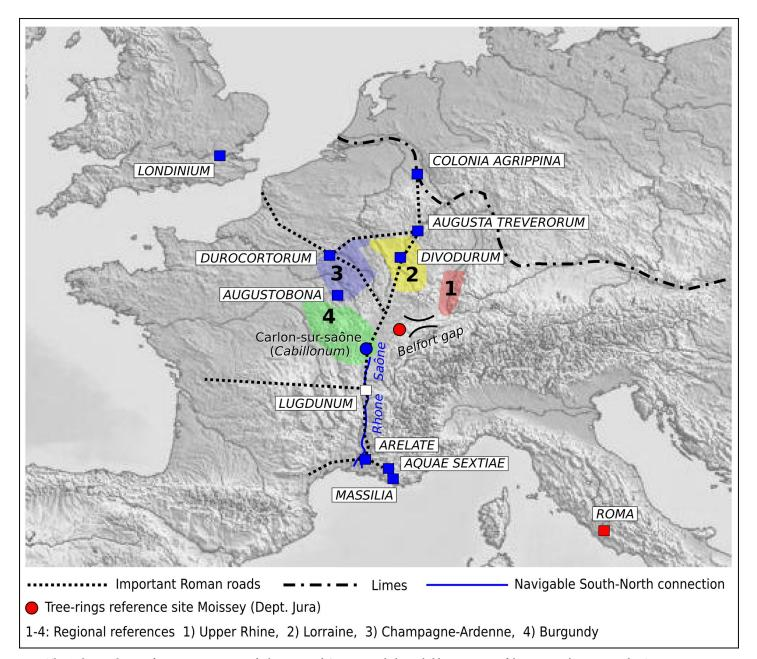


Fig 5. The timber road. Map of Roman provinces in today's France and Germany, with the probable provenance of the Roman oak Metro samples. Some important Roman towns are indicated (*Colonia Agrippina* = Cologne; *Augusta Treverorum* = Trier; *Divodurum* = Metz; *Dorocortorum* = Reims; *Augustobona* = Troyes; *Lugdunum* = Lyon; *Arelate* = Arles; *Aquae Sextiae* = Aix-en-Provence and *Massilia* = Marseilles), as well as the regions where the reference chronologies (Table 3) come from and also the rivers (Saône and Rhône) leading to the Mediterranean Sea. Map sourced from https://mapswire.com/europe/.

https://doi.org/10.1371/journal.pone.0224077.g005

France. These correlation values are even better if one considers that the Rome Metro Chronology only consists of thirteen individual time series, whose total length of 320 tree rings is reduced to 280 rings if only the well-replicated part of the chronology is considered (Table 3, Fig 4).

It is well-known that Central European oak growing in an oceanic or continental climate is very different from that in the Mediterranean [41]. Hence, Mediterranean site chronologies

from Roman times cannot be successfully cross-dated with the long central European oak reference chronologies [41].

As our TRW series cross-dated best with the Moissey site chronology in the French Jura, it can be assumed that the oaks originate from this region, which is also close to the most important-and in great part navigable-commercial trade routes of ancient Gaul [40]. Moissey is located 60 km north-east of Chalon-sur-Saône (*Cabillonum*), at the onset of the Belfort Gap (Fig 5), which separates the drainage basins of the rivers Rhine and Rhône (Doubs, Ognon and Saône) between the low mountain ranges of Vosges and Jura. Due to its outstanding topographic location, this was an important area, connecting the provinces of Gaul and *Germania Superior*. The timber was most likely transported by road or rafted and floated downstream on the Saône river up to Chalon-sur-Saône, an important commercial centre of Gaul and, at the time, the administrative headquarters of a river fleet [40]. From this point, the Saône is then navigable southwards, down to the river Rhône. At the confluence, there is Lyon (ancient *Lugdunum*), the most important commercial and administrative centre of the province of Gaul (*Gallia Lugdunensis*). Even large ships could transport the timber to Rome's ancient port of Ostia, via the river Rhône and the Ligurian Sea, and then up the river Tiber [42].

The dendrochronological dates are confirmed by archaeological finds such as large quantities of ancient, red Roman pottery, which contains many marked fragments that were found underneath the pavement and date to the same time period.

It is interesting to note how the wooden samples that contain a few sapwood rings are correctly aligned towards the end of the site chronology. This proves [19] that the samples belong to a single wood lot and that, therefore, they have the same provenance.

The samples' high reciprocal correlation values further confirm this, which has also led to the hypothesis that some planks may come from the same tree. Samples C1 and C3, in particular, have T_{BP} -values above 8 (8.15), if some external rings are excluded from the calculation. Similar correlation values are also found for samples C7 and C37 and the T_{BP} -values between individual tree-ring series and the site chronology of the remaining samples are rather high (Table 2).

Although four oak samples have more than 250 rings (Table 2), no sample extended from pith to bark, indicating that some of the oaks must have been fairly long-lived. Other trees from the same lot have considerably fewer rings. This might indicate that the trees came from near-natural oak woodlands, with an uneven age structure and very little human disturbance.

The vast forests in the northern provinces would have supplied seemingly endless raw material that, during the initial occupation of the new territories, was locally used to construct encampments and to supply the necessary war machinery, but at the end of the war was also employed for the upkeep of various strategic fortifications of the Empire, the fleet and for construction purposes [9]. Cutting the trees, stockpiling and working, and then transporting the timber; everything had to be organised in such a way that the half-prepared timber travelled safely from the French woodlands to the heart of Rome.

The felled trees were most likely split to make planks on site and were further processed by axes or adzes, as proven by characteristic toolmarks (Fig 3). Their plain surface indicates the use of freshly cut oaks. Also for practical reasons, we assume that the planks were prepared before the timber was transported over long distances. The dimension and weight of the oak planks suggest river and maritime rather than land transport. A dense network of waterway trade routes were intensively used to connect the Roman Empire.

Considering the distances, calculated to be over 1700 km, the timber's dimensions, road transport with all the possible obstacles along the way, floating the timber down rivers and finally shipping it across the sea, the logistic organisation of the Romans must have been formidable. Even more so as, in this case, the buried oak planks would not even have been visible, being part of the foundations.

It would probably have been more difficult, and less convenient, to find solid oak with the necessary characteristics in Apennine forests, rather than making them arrive from the occupied provinces, where a large workforce and the abundance of raw material made it easier to obtain wood of the best quality. In the province of Gaul, it was only necessary to manage the workforce but that was organised by Roman logistics.

Conclusions

Although enormous quantities of wood were used in Roman times, south of the Alps dendrochronological analysis is difficult because few remains have survived intact [15]. So far, dendrochronological dating of southern Alpine oak timbers has proved to be difficult due to the lack of long reference chronologies. Here, the first successful cross-dating results of thirteen, on average 3.6 m long oak planks, from the foundations of a patrician villa in Rome, are presented. The planks are from up to 300-year old oak trees, felled between 40 and 60 CE in north-eastern France, possibly in near-natural woodlands of the Jura Mountains. The timber was rafted and floated down the principal waterways of the province of Gaul, the Saône and Rhône rivers, and then crossed the Mediterranean Sea to be finally taken up the river Tiber to Rome. For the first time, the use of oak trees grown in the Roman provinces north of the Alps has been proved for the construction of buildings in ancient Rome. The transport routes have been reconstructed on the basis of still existing waterways.

Supporting information

S1 Table. Thirteen individual tree ring series from Rome and the resulting mean chronology. Species: *Quercus* sp. Tucson format. (PDF)

Acknowledgments

The authors thank Christophe Perrault and Nicoletta Martinelli for providing reference chronologies; Katarina Čufar, Peter Ian Kuniholm, Lars-Ake Larsson, Petra Ossowski Larsson, Charlotte Pearson and Tomasz Wazny for their suggestions and results; Nicoletta Saviane for documents and information regarding the archaeological excavation. MB thanks Alessandro Bezzi from Arc-Team for his fundamental help and suggestions.

Author Contributions

Conceptualization: Mauro Bernabei, Rossella Rea, Ulf Büntgen.

Data curation: Mauro Bernabei, Jarno Bontadi.

Investigation: Mauro Bernabei, Jarno Bontadi, Willy Tegel.

Project administration: Rossella Rea.

Resources: Willy Tegel.

Supervision: Mauro Bernabei, Ulf Büntgen, Willy Tegel.

Validation: Willy Tegel.

Writing - original draft: Mauro Bernabei, Jarno Bontadi, Rossella Rea.

Writing - review & editing: Mauro Bernabei, Ulf Büntgen, Willy Tegel.

References

- 1. Diosono F. Il legno produzione e commercio. Collana: Arti e mestieri nel mondo Romano antico. Ed Quasar, Roma. 2008.
- Janssen E, Poblome J, Claeys J, Kint V, Degryse P, Marinova E, Muys B. Fuel for debating ancient economies. Calculating wood consumption at urban scale in Roman Imperial times. Journal of Archaeological Science Reports. 2017; 11: 592–599.
- 3. Paci M. L' uomo e la foresta. Ed. Booklet, Milano. 2002.
- 4. Di Pasquale G, Buonincontri MP, Allevato E, Saracino A. Human-derived landscape changes on the northern Etruria coast (western Italy) between Roman times and the late Middle Ages. The Holocene. 2014; 24(11): 1491–1502.
- 5. Meiggs R. Trees and timber in the ancient Mediterranean world. Oxford: Clarendon Press. 1982.
- Shackley M. Managing the Cedars of Lebanon: Botanical Gardens or Living Forests? Current Issues in Tourism. 2004; 7 (4–5): 417–425.
- Mols S. Ancient Roman household furniture and its use: from Herculaneum to the Rhine. An Murcia. 2008; 23–24: 145–160.
- 8. Moser D, Nelle O, Di Pasquale G. The Romans, the wood and the forest: state of the art and new data from the Vesuvius area (Naples, Italy). SAGVNTVM Extra, Vol 11 (2011): 5th International Meeting of Charcoal Analysis: Charcoal as Cultural and Biological Heritage. 2011; 113–114.
- Veal R. The politics and economics of ancient forests: timber and fuel as levers of Greco-Roman control. In: Économie et inégalité: ressources échanges et pouvoir dans l'antiquité classique, ed. Derron P. (Vandoeuvres 2017), 2017; 317–357.
- 10. Büntgen U. Re-thinking the boundaries of dendrochronology. Dendrochronologia. 2019; 53: 1–4
- 11. Baillie MGL. Tree-Ring Dating and Archaeology. The University of Chicago Press Ltd, London; 1982.
- Büntgen U, Wacker L, Galván JD, Arnold S, Arseneault D, Baillie D, et al. Tree rings reveal globally coherent signature of cosmogenic radiocarbon events in 774 and 993 CE. *Nature Communications*. 2018; 9: 3605. https://doi.org/10.1038/s41467-018-06036-0 PMID: 30190505
- Bridge M. Locating the origins of wood resources: a review of dendroprovenancing. Journal of Archaeological Science. 2012; 39 (8): 2828–2834.
- 14. Bernabei M, Bontadi J. Dendrochronological analysis of the timber structure of the Church of the Nativity in Bethlehem. Journal of Cultural Heritage. 2012; 13 (4): e54–e60.
- Kuniholm PI. Dendrochronological investigations at Herculaneum and Pompeii. In "The Natural History of Pompeii", edited by Jashemski W. F. and Meyer F. G.; Cambridge University Press, Cambridge. 2002. pp. 235–239.
- ČCufar K, Tegel W, Merela M, Kromer B, Veluscek A. Eneolithic pile dwellings south of the Alps precisely dated with tree-ring chronologies from the north. Dendrochronologia. 2015; 35: 91–98.
- Tegel W, Elburg R, Hakelberg D, Stäuble H, Büntgen U. (2012) Early Neolithic Water Wells Reveal the World's Oldest Wood Architecture. PLoS ONE. 2012 7(12): e51374. https://doi.org/10.1371/journal. pone.0051374 PMID: 23284685
- Tegel W, Muigg B, Büntgen U. The Wood of Merovingian Weaponry. Journal of Archaeological Science. 2016; 65: 148–153.
- Guibal F. First dendrochronological dating of a shipwreck in the western Mediterranean area. Dendrochronologia. 1992; 10: 147–156.
- Guibal F, Pomey P. Dendrochronologie et construction navale antique. Revue d'Archéométrie. 2004; 28: 35–42.
- Thiebaux A. The GalloRoman boats found in Pommeroeul: a reassessment of their dendrochronological dating. Revue du Nord. 2011; 93(393): 227–232.
- Čufar K., Merela M., Erič M., A Roman barge in the Ljubljanica river (Slovenia): wood identification, dendrochronological dating and wood preservation research. Journal of Archaeological Science. 2014; 44, 128–135.
- Čufar K., Horvat J., Tolar T., Berden T., Merela M1. Research potential of wood of barrel from Roman water wells. Les/Wood. 2019; 68 (1), 47–60.
- van Lanen RJ, Jansma E, van Doesburg J, Groenewoudt BJ. Roman and early-medieval long-distance transport routes in northwestern Europe: Modelling frequent-travel zones using a dendroarchaeological approach. Journal of Archaeological Science. 2016; 73: 120–137.
- 25. Domínguez-Delmás M, Driessen M, García-González I, van Helmond N, Visser R, Jansma E. Long-distance oak supply in mid-2nd century AD revealed: the case of a Roman harbour (Voorburg-Arentsburg) in the Netherlands. Journal of Archaeological Science. 2014; 41: 642–654.

- Paolillo FR, Saviane N. Relazione tecnica dello scavo. Land s.r.l., Bodies of the Special Superintendency for the Archaeological Heritage of Rome. 2017.
- Rinn F. TSAPWin. Time series analysis and presentation for dendrochronology and related applications. User Reference Version 0.53. Rinntech, Heidelberg. 2005.
- Knibbe B. PAST 4. Personal Analysis System for Tree-ring Research. Version 4.3. Instruction Manual. Wien, pp. 159. 2011.
- **29.** Baillie MGL, Pilcher JR. A simple cross-dating program for tree-ring research. Tree-Ring Bull, 1973; 33: 7–14.
- Hollstein E. Mitteleuropäische Eichenchronologie. Trierer dendrochronologische Forschungen zur Archäologie und Kunstgeschichte. Trierer Grabungen u. Forsch. 11 (Mainz 1980). 1980.
- Eckstein D, Bauch J. Beitrag zur Rationalisierung eines dendrochronologischen Verfahrens und zur Analyse seiner Aussagesicherheit. Forstwiss, Centralblatt. 1969; 88: 230–250.
- 32. Cambini A. Riconoscimento microscopico del legno delle querce italiane. CNR Ed., Roma. 1967.
- **33.** Becker B. Fällungsdaten Römischer Bauhölzer anhand einer 2350-jährigen Süddeutschen Eichen-Jahrringchronologie. Fundberichte aus Baden Württemberg, 1981; 6: 369–386.
- Charlier F. Moissey–Tuilerie antique, ADLFI. Archéologie de la France—Informations [En ligne], Franche-Comté, mis en ligne le 01 mars 2001, consulté le 27 février 2017. Available from: <u>http://adlfi.revues.org/8456</u>.
- 35. Tegel W, Vanmoerkerke J, Hakelberg D, Büntgen U. Des cernes de bois à l'histoire de la conjoncture de la construction et à l'évolution de la pluviométrie en Gaule du Nord entre 500 BC et 500 AD. In: G. Blancquaert/F. Malrain (Hrsg.), Évolution des sociétés gauloises du Second âge du Fer, entre mutations internes et influences externes. Actes du 38e colloque de l'AFEAF. Revue Archéologique de Picardie n° spécial 30, Amiens. 2016: 639–653.
- Lambert G, Lavier C. A new historical master chronology for dendrochronology of the oak in the East of France. Questions about the dating in a large geographical area. Dendrochronologia. 1991; 9: 165– 180.
- 37. Momigliano A. Manuale di storia romana. Ed. UTET Università, Torino. 2016.
- **38.** Rea R. Gli animali per la venatio: cattura, trasporto, custodia. In: Sangue e Arena. Edited by La Regina A. Roma. 2001. pp. 245–275.
- 39. Geraci G, Marcone M, Storia romana, Le Monnier, Firenze. Pp. 215. 2004.
- Bekker-Nielsen T. Rivers and development in Roman Gaul, In: Bergier JF (ed.) Berge, Flüsse, Wälder in der Geschichte, 1989; 111–122.
- 41. Wazny T. Is there a Separate Tree-ring Pattern for Mediterranean oak? In: Tree-Rings, Kings, and Old World Archaeology and Environment. Papers Presented in Honor of Peter Ian Kuniholm. Edited by Sturt W. Manning and Mary Jaye Bruce. Oxbow Books, Oxford. 2009.
- 42. Guyon M, Rieth E. The Gallo Roman wrecks from Lyon Parc Saint Georges (France): new archaeological data on ancient inland «bottom based» shipbuilding. In: Bockius R (ed) Between the seas/transfer and exchange in nautical technology: proceedings of the 11th international symposium on boat and ship archaeology, Mainz 2006. Römisch-Germanisches Zentralmuse um Mainz; 2009. pp. 157 165.