# **Article**



# **Charting Nigerian Waters for Safer Navigation**

Chief Innocent N. Egbuh, Nigeria



#### **Abstract**

In pursuit of Nigeria's international obligations on maritime safety, the elimination of dangers to search and rescue efforts in our coastal

waters, environmental pollution and destruction of maritime habitats, and hide-out for sea-borne criminal elements, the Federal Ministry of Transport through the National Maritime Authority (NMA), entered into an agreement on June 16, 2003, with Humber Marine Werks Limited (HMW) for Consultancy on Removal of Wrecks and Derelicts in Nigerian Waterways aimed the contract to conduct a hydrographic survey of the Lagos Ports Area; a critical input to quotations for actual removal of wrecks by contractors to be nominated by the Ministry.



# Résumé

A l'appui des obligations du Nigéria en matière de sécurité maritime, pour l'élimination des dangers présents lors des efforts de recherche

et de sauvetage dans nos eaux côtières, pour lutter contre la pollution environnementale et la destruction des habitats maritimes, et pour contrer la dissimulation d'éléments criminels à bord, le Ministère fédéral des Transports, par le biais de l'Autorité maritime nationale, a conclu un accord, le 16 juin 2003, avec la société «Humber Marine Werks Limited (HMW)» pour des services de consultant en rapport avec l'enlèvement des épaves et des navires abandonnés dans les voies navigables nigérianes. Ce contrat a pour objet d'exécuter un levé hydrographique de la zone des ports Lagos; une contribution essentielle aux devis pour l'enlèvement des épaves par des sociétés contractées par le Ministère. Il s'agit de la première phase de quatre phases de levés devant être réalisés sous contrat.



# RESUMEN

Intentando respetar las obligaciones internacionales de Nigeria en relación con la seguridad marítima; la eliminación de peligros en los

esfuerzos de búsqueda y salvamento en nuestras aguas costeras; la contaminación marina y la destrucción de hábitat marinos, y los escondidos elementos criminales llevados a cabo en el mar, el Ministerio Federal de Transporte, a través de la Autoridad Marítima Nacional (AMN), llegó a un acuerdo el 16 de Junio del 2003 con la empresa 'Humber Marine Werks Limited' (HMW) para su Asesoramiento sobre la Supresión de Restos de Naufragios y Objetos abandonados en las Vías Navegables Nigerianas. El objetivo del contrato fue dirigir un levantamiento hidrográfico de la zona portuaria de Lagos; una contribución crítica para la cotización de la remoción de restos de naufragios por parte de los contratistas a ser designados por el Ministerio. Esta es la primera de cuatro fases de contratos de levantamientos.

#### 1. Introduction

Hydrographic surveys measure and define the configuration of the bottom and adjacent land areas of water bodies, especially as they pertain to navigation. This information is critically important to the production of nautical charts and, also, useful to the fishing industry and coastal zone managers. These activities are the primary responsibility of the Coast Survey's Hydrographic Surveys Division, the Nigerian Ports Authority (NPA), National Maritime Authority (NMA), National Inland Waterways Authority (NIWA), etc.

The primary product of a hydrographic survey is a smooth sheet. The smooth sheet depicts corrected depths relative to an appropriate vertical datum (usually a water level datum) along with relevant shoreline derived from a variety of remote sensing techniques. Smooth sheets also depict hazards to navigation (rocks, wrecks, obstructions, etc.), shoal developments, channel delineations, aids to navigation and landmarks.

The principal objective of hydrographic surveys is to obtain basic data for the compilation of nautical charts with emphasis on features that may affect safe navigation. In addition to measuring water depths, surveys identify hazards to navigation, delineate channels, and verify aids to navigation and landmarks. Each survey represents a comprehensive record of the coastline and adjacent waters. A record of changes caused by natural processes and human activities can be compiled from a review of contemporary and prior surveys of the same area.

#### 2. Problems identified

In the Maritime industry, "wreck" refers to a vessel that is sunk, stranded, or abandoned in a harbour, dock, pier, tidal water, or port approaches under the control of a harbour authority. Wrecks include jetsam, flotsam, and all derelicts (including logs) floating or submerged in the tidal waters or the operational shores of a nation.

Wrecks are viewed with seriousness, in international shipping, because they constitute a danger to navigation, and to lifeboats engaged in rescue operations and other services for a country's har-

bour and waters. The International Maritime Organisation (IMO) insists that member countries have a clear waterway and a regime of clean navigable waters. In developed countries, very special attention is given to the issue of wrecks. Apart from imposing stiff penalties on owners of wrecks, English Law also empowers nearly all harbour authorities with dual and, to some extent, overlapping power to remove wrecks where the wrecks pose significant dangers.

Although Section 273 of the Merchant Shipping Act Chapter 224 Laws of Federation of Nigeria 1990 contains some provisions on "Dealing with wrecks" the Act is not adequate on how to promptly deal with the issue of wrecks, even when they constitute a serious danger to navigation and/or the environment. Numerous wrecks exist in Nigerian waters, posing various risks to navigation, pilotage, search and rescue, recreational boating and routine patrol.

In recent times, there have been reports of abandoned ships in the ports and territorial waters of Nigeria, constituting a danger to navigation, and a threat to national security. Although there are Government Receivers of Wrecks in each of the country's ports, no significant efforts have been made to firmly address the matter of wrecks, or seek the removal of wrecks in Nigerian waters. Non-availability of funds to promptly address the issue is reported to be a major consideration for this lack of significant effort.

The problems posed by wrecks include:

- Risks to navigation and recreational boating.
- Constraints, and danger to search and rescue operations in emergencies.
- Environmental pollution and destruction of marine habitats,
- Security risk, as abandoned vessels could be used as hideouts for criminals, especially robbers.

The Nigerian Government recognizes these problems, and had made some limited efforts in the past to address the problems. This observation is included in the findings of a Federal Ministry of Transport Ministerial Committee on Wrecks in Nigeria. According to the report of the Ministerial Committee, two Committees had been set up previously.

Firstly, on October 5, 1988, Maglee Salvage Company entered into a contract with the Federal Ministry of Transport (FMOT) for the clearance of wrecks, derelicts, flotsam, and other obstructions from the nation's navigable waters, ports, dockyards, and shorelines. A change in government policy, via Circular No. SCD/2/320/1/233 of 6 February 1990 reviewed all agreements entered on behalf of government for sales and export of scrap to avoid further export. This circular put an end to the contracts. This initial effort, which involved a detailed listing of the location of the scraps, and full mobilization for removal, was aborted.

Again, in November 1993, a main committee of the Federal Ministry of Transport and Aviation was constituted and charged with the following responsibilities:

- To identify and position the wrecks, derelicts, flotsam and similar obstructions within the navigable waterways of Nigeria (including international and local ports) etc.
- Suggest the most economic ways of clearing the obstructions (with the financial implication) of the same.

A Sub-Committee of this Committee was constituted and given the following Terms of Reference (TOR):

- To collect, compile, collate, and coordinate inputs from the Nigerian Navy (NN); Nigerian Ports Authority (NP Plc); Nigerian Shippers' Council (NCS); Government Inspector of Shipping (GIS), and the Inland Waterways Department (IWD) of the Ministry, on the identified and identifiable location of obstruction in all ports approaches and navigable channels.
- To use relevant base maps and plot each point of location by indicating the longitude and latitude of the same.
- While focusing on the approach to ports and navigable channels, efforts should be made to draw the line between those obstructions that constitute immediate navigation problems and those that are not in the immediate vicinity.
- Suggest the most economic way(s) of getting rid
  of the obstructions and, where necessary, identify safe passages around any serious obstructions, with attendant implication in both cases.
- An Interim Report should be rendered within a month from the inaugural date while the final

report, with recommendations, should be submitted to the Committee within two months.

The Committee Report concluded that as of 28 May 1994, no significant effort had been made towards the achievement of these Terms of Reference, simply because there were no funds. The absence of any progress caused the government to inaugurate another Technical Committee on Wrecks in Nigerian Waters on July 10, 2002 to address the issue. Almost ten (10) years after the last effort, the wreck situation in Nigeria waters has worsened, yet there have been no serious wreck removal operations since this period.

All the efforts above suffered from:

- Inadequate funding to meet the needs of the data collection exercise;
- Inadequate time frame within which to produce results commensurate with the magnitude of survey expected;
- Weather problems due to disruption by rain;
- Equipment problems such as the lack of positioning system in some areas, and total absence of sounding, and side scan sonar equipment.

# 3. Technical solutions proposed

These may be summarized as:

- To conduct a bathymetric/wreck detection survey for the purpose of identifying the positions of wrecks/derelicts in the Lagos Ports Area;
- To identify the wrecks that constitute the most danger to navigation in the Lagos Ports Area, with a view to taking adequate steps towards wreck removal:

However, there were overall project goals. These include

- To ensure the safe navigation of ships in Nigerian waters
- To fulfill Nigeria's national and international responsibilities in Africa and to emphasize Nigeria's close interests in the region, especially with the International Ship and Port Facility Security (ISPS) Code
- To satisfy future information needs Nigeria may have in her waters
- To supplement the existing chart coverage of other nations by the addition of accurate and

- recent coastline data
- To provide a framework for future survey work, especially in relation to monitoring of and early removal of wrecks/derelicts
- To contribute to the International Hydrographic Organisation's (IHO) International chart scheme for Nigeria

# 4. Detailed programme prepared

To collect up-to-date hydrographic survey data and to satisfy the maritime constituency, Humber Marine Werks Ltd developed a survey priority plan to identify those areas with the highest risk of serious maritime accidents. This risk assessment is based on a combination of traffic volume, inadequacy of charts or surveys, and potentially insufficient under keel clearance.

More modern technologies were implemented to increase the quality and productivity of the survey. These included the detection, location, and identification of wrecks and obstructions primarily using side scan sonar, magnetometer, and Differential GPS technology.

# 5 Standards adopted

The standards adopted for the entire survey conform to the US National Ocean and Atmospheric Administration (NOAA), National Ocean Service (NOS) Hydrographic Surveys Specifications and Deliverables.

These technical specifications detail the requirements for hydrographic surveys to be undertaken by either NOAA field units or organizations under contract to the Director, Office of the Coast Survey (OCS), NOS, NOAA, U.S. Department of Commerce.

The specifications are based in part on the International Hydrographic Organization's Standards for Hydrographic Surveys, Special Publication 44, Fourth Edition, April 1998, specifically for Order 1 surveys. Hydrographic surveys classified as Order 1 are intended for harbours, harbour approach channels, recommended tracks, inland navigation channels, coastal areas of high commercial traffic density, and are usually in shallower areas lower than 100 meters depth.

# 6. Team/resources deployed

- Equipment & Personnel Sourcing Policy:

"Humber Marine shall retain a core staff of professionals and consultants relevant to our overall Company objectives. But for the execution of specific contracts, Humber shall optimise the utilization of locally available equipment and skills without sacrificing quality and safety." In line with this broad Company policy, the following resources in the execution of the survey were deployed:

# 6.1 Technical Crew

- Surv. Innocent Egbuh Hydrographic Surveyor/
Team Leader

- Tom Logan Consultant Marine Engineer & Diver

Roger Zaune
 Titus Igbokei
 Senior Geophysical Engineer

- Titus Igbokei Senior Geophysical Engineer - Temitope Solomon Hydrographic Surveyor

- Henry Adimoha Surveyor

- Ovie O. Anaidhaimu Surveyor

- Rufus O. A. Underwater Engineer

- Emeka Awazie Driver

- Bassey Etim Driver

# 6.2 Software

- HYPACK Max hydrographic software
- Trimble GeoExplorer Pathfinder GPS software
- Magnetometer software
- AutoCAD 2000 Computer-Aided Design (CAD) software
- MicroStation SE (CAD) software
- Surfer Digital Terrain Modelling (DTM) software
- SurvCAD software, includes transformations
- HydroCAD software for reducing sounding data

# 7 Execution of the survey

# 7.1 Positioning System

The positioning method used for the survey was the Sokkia Global Positioning System (GPS) receiver interfaced with HYPACK navigation software to compute vessel position from direct satellite observations to get the actual position.

# 7.2 Navigation And Data Logging System

The navigation system comprised a Compaq Computer driving a printer and a dedicated monitor for the helmsman. The computer received GPS derived coordinates in WGS84 from the Sokkia system to

output the final grid coordinates in Universal Transverse Mercator (UTM) Zone 31.

Navigation was conducted with no smoothing applied to the position computation. The HYPACK navigation system software provided display presentations suitable for navigating predetermined lines and included a visual aid for the Helmsman. The GPS antenna was used as the Positioning Reference Point (PRP) for the survey. All other sensors like side scan sonar and magnetometer tow points offsets were measured and cable out documented for data/records post-processing.



Photo 1: Sokkia Radian GPS Receivers. (Photo Courtesy: Innocent Egbuh).

The HYPACK system was interfaced with the echo sounder, this enabled raw depths to be recorded in real time and event marking appropriately carried out. Fix intervals were at 50m for all the sensors and logged in the analogue traces as well as in the hard disk for onshore post – processing.

#### 7. 3 Echo Sounder

Odom Hydrotrac dual frequency (33 KHz/ 210KHz) digital / analogue recorder was used for survey. The over the side mounted transducer shoe was marked at 1m intervals.

The transducer was installed rigidly to its bracket and side mounted on the survey vessel. The transducer shoe was sufficiently deep and well positioned so as not to experience turbulence and aeration from the vessel during data acquisition. The depth of the transducer below the waterline was guided by the calibrated marks on the transducer pole.

# 7.4 Side Scan Sonar

J.W. Fishers side scan sonar system was used for the survey. During mobilization, the tow cable was



Photo 2: Odom Hydrotrac Echosounder onboard survey Boat. (Photo Courtesy: Innocent Egbuh).

measured and calibrated at 1m intervals to three times the maximum operating depth throughout the survey. The recorder was set to 100m to 200m ranges, ensuring a theoretical 100% overlap on lines run. Cable out, and range scale were noted at the start of each line, and whenever course alterations were made.

# 7.5 Magnetometer

The magnetomedata was acquired with a JW Fishers Proton - 4 magnetometer. The data was displayed on a chart paper. The magnetometer was towed 5m astern of the vessel at approximately 2m depth below the waterline and operated on the 32,000 -33200 nanoTesla (nT) range.

# the 32,000 – 3200 nanoTesla T) range. Photo 4: The magnetometer and

Photo 4: The magnetometer and side scan sonar consoles. (Photo Courtesy: Innocent Egbuh).

**Administration**Daily progress

7.6 Survey

reports were maintained onboard and regularly reviewed by the Party Chief and the Survey Representative. The on – line computer system was interfaced for closure to all analogue and digital



Photo 3: Preparing the side scan sonar for deployment.

recorders. Event marks corresponding to position fixes were generated automatically from the navigation computer interface, and passed to the analogue records at fixed intervals set at 50m.

To facilitate the post – processing it was essential that acquired data were clearly labeled and cross – referenced to the survey line log. Each survey line was given a unique identity. Regular checks of time against fix were also carried out and the analogue records marked accordingly. Vessel offset diagram and cable out of the towed sensors was documented, taking care of range, scale, or cable out variations.

#### 7.7 Data processing

Field data were processed using appropriate survey software such as HYPACK, HydroCAD, Surv-CAD, AutoCAD, GPS Pathfinder Office, etc.

GPS positions were processed and differentially corrected in the coordinate system: UTM Zone 31. Tidal corrections were applied to soundings and reduced to chart datum or 0.38m below BM1 at East Mole Signal Station.

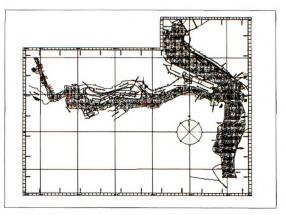
#### 7.8 Data presentation

For the purpose of the survey, the Lagos Ports Area was divided into 5 blocks namely, Sheets 1, 2, 3, 4 & 5, plotted on scale 1:5000. In addition, a composite chart covering the entire area was produced on a scale of 1: 12,500.

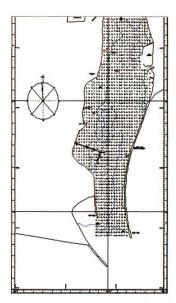
Each wreck site is highlighted on the chart with the symbol of wreck and a number printed in red colour (e.g. Wrk 12). Database of the wrecks, their positions, and other attributes was designed and created using Microsoft Access.

# 9. Survey results and findings

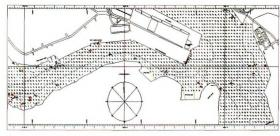
- Water depth in the surveyed area varies from a minimum of 1.1 metres in the Kirikiri area to a maximum of 24.0 metres in the Lagos Port Limit in the Lagos Bar.
- One hundred and two (102) wrecks were located at sixty-two (62) wreck sites within the Lagos Ports Area under survey. Another seven (7) wrecks were located on the Lagos Bar, making a grand total of one hundred and nine (109). Some of the sites may have a cluster of two, three or more wrecks. Each site is numbered with a pre-fix "Wrk" and the number of



Sheet A: Composite sheet of the whole channel without the Anchorage.

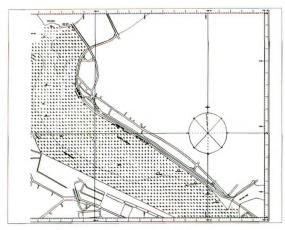


Sheet 1. Atlas Cove to Commodore Pool.

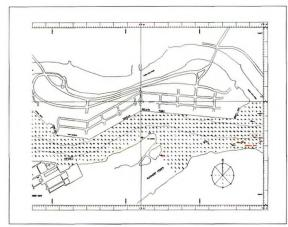


Sheet 2: Commodore Pool to Porto Novo Creek.

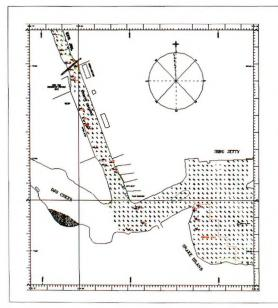
- wrecks at a site may be determined from the database.
- About twenty-one (21) wreck sites have wrecks either fully or partially submerged. At least three (3) of the wreck sites were marked with marker buoys.
- Three portions of the Lagos Ports Area were



Sheet 3: Five Cowries Creek to Ijora Jetty.



Sheet 4: Porto Novo Creek to Dantata Jetty.



Sheet 5: Ibru Jetty to Kirikiri Channel.

identified as numerous wreck areas. Wrecks are highly concentrated in these places.

- Badagry Creek Bay (Sheet 3): This area is opposite the Porto Novo Creek. Several wrecks were found there. In addition, Buoys 30 & 32 have drifted to this bay. The present positions of the drifted buoys, and litter of wrecks in this area are capable of misleading vessels navigating the channel.
- Snake Island Bay (Sheet 5): This bay overlooks the Tin-Can Island Turning Basin. Numerous wrecks were found there.
- Kirikiri Channel (Sheet 5): It would be difficult to establish, on a first visit, whether the area is a fishery terminal or wreck colony. There is high concentration of wrecks in this creek, right from the entrance. Some of the private jetty owners on this creek have converted their jetties to wreck dumps, both on their waterfront, and ashore.

#### 10. Problems of wrecks

The problems posed by these wrecks include:

- Pollution to marine life
- Danger to man's health
- Environment degradation
- Danger to navigation
- Harbour accessibility/navigation problems
- Security problems.

# 11. Recommendations

- A preliminary estimate of the cost of removal of all the wrecks in the Lagos Ports Area is in excess of forty million dollars (USD 40 million). However, it is recognized that funding could be a major constraint. Therefore, a "Danger to Navigation Report" was prepared. It lists, by sections, wrecks which constitute the greatest risks to navigation and which should be given priority.
- The National Maritime Authority (NMA) should, as a matter of urgency, notify the Maritime Industry of the locations and distribution of wrecks in the Lagos Ports Area, and of the dangers they pose to navigation.
- Now that the essential first step to any meaningful process of Wrecks removal ie detailed hydrographic survey has been accomplished, the NMA should immediately commence the follow-

#### ing actions:

- Determination of the modalities for the removal of each wreck or cluster of wrecks.
- Definition of the mode of disposal, including delineation of areas for dumping of removed wrecks. In this connection, it should be noted that metal scraps from wrecks can be sold to recover part or all of the removal costs. There is indeed, a ready market for this in the iron and steel recycling industry.
- Since the Removal of Wrecks from the Nigerian Waterways is a long, costly but necessary venture, there is a need for a constant professional factor linking the implementation of the series of related activities listed below:
  - Preparation of realistic cost estimates for the removal of each wreck or cluster of wrecks, as basis for the assessment of the quotations from potential Wreck Removal Contractors
  - Advising the National Maritime Authority\Federal Ministry of Transport on the realistic basis for determination of the economic value of the wrecks to be removed.
  - Monitoring the performance of actual wreck removal contractors in the field.

- Up-date of the relevant Admiralty Charts to reflect a clean bill of health for the waterways after the wrecks shall have been removed.

#### References:

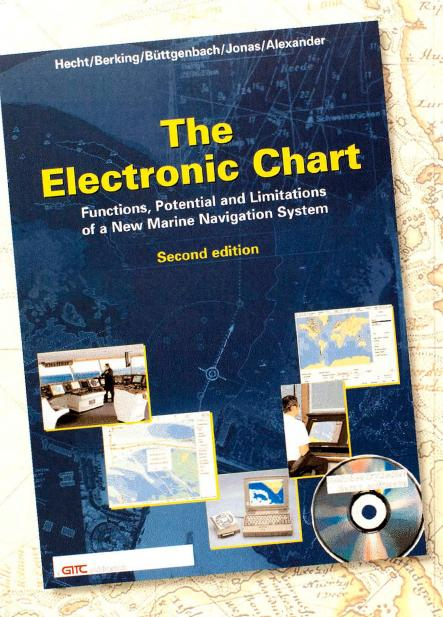
- NOAA (2003). NOS Hydrographic Surveys Specifications and Deliverables
- National Maritime Authority,
- Nigeria Ports Authority
- Report on previous effort at wreck identification and removal - Federal Ministry of Transport Technical Committee on Wrecks in Nigerian waters

# Biography of the author

Innocent Egbuh is the CEO of Aero-Geodetic Services (NIG) LTD, a firm of surveyors, engineers and architects involved in economic and financial appraisals, feasibility studies, preparation of detailed designs, programming and supervision of construction works (post-design), and specialized in computing and drafting/ system support, **GPS**, **GIS** and Land Information Systems (**LIS**).

€59,-

The second edition with demo software



Order your copy at www.hydro-international.com more than a bookstore

LANDT.