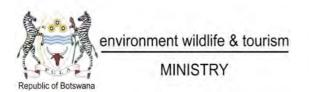


CHOBE DISTRICT BUSH FIRE OPERATIONS MANAGEMENT PLAN









2016 - 2017

TABLE OF CONTENTS

1.	GEOGRAPHY OF THE AREA	. 2
2.	VEGETATION	. 4
3.	WEATHER	. 5
4.	FIRE HISTORY	. 5
4	.1 Town/ Village details	. 7
5.	VULNERABLE ASSETS IN DISTRICT	. 9
6.	CHOBE ACCESS ROUTES	10
7.	FIRE MITIGATION OPTIONS (RECOMMENDED FROM RISK ASSESSMENT)	11
8.	DISTRICT RESOURCES SUMMARY	12

1. GEOGRAPHY OF THE AREA

Chobe district is located in the Northern tip of Botswana, with abundant flora and fauna. The district is covered by thick forest inhabited by a rich diversity of wild animal species, attracting tourists from all over the world thereby making a significant contribution to the country's economic growth and development.

The district borders the following countries: Zambia at the North, Zimbabwe on the East, and Namibia on the west. This geographic positioning makes the district to be at the highest risk of importing communicable diseases to the country. Moreover, the district being surrounded by Caprivi-Chobe Rivers and Lake Liambezi, is at the greatest risk of flooding, as it has been documented in the past.

The district has been flooded almost every 10th year with damage to human life and property. Therefore, it is high time to plan ahead in order to mitigate any perceived risk of anthropogenic or natural calamities in the district. It is with this notion that the District Disaster Management Committee developed this disaster mitigation and response plan.

This mobilisation plan will operate in Chobe District. The area is bounded by the latitude line 19° 00' 00' in south, the Linyanti/ Chobe and Zambezi rivers which form the border with Namibia in the north, the Botswana/ Zimbabwe boundary in the east, and the Chobe/ Ngamiland district boundary in the west. The Botswana/ Zimbabwe and the Ngamiland/ Chobe boundaries are clearly marked with firebreaks running along them.

Chobe District covers a total area of 22,052 km² (2, 205, 200 ha). The 2011 Population and Housing census showed that the district had 23,347 people. The two main rivers, that is, Chobe/ Linyanti and Zambezi Rivers play a significant role on the lives of Chobe people through fishing, recreation and transportation among others.

About eighty percent (80%) of Chobe District consists of protected lands, which include the Chobe National Park, and six (6) forest reserves. In addition, some areas are classified as wildlife management areas. The remaining percentage of land is used for residential, pastoral and arable farming. The Pandamatenga commercial farms also cover a significant area of the district.

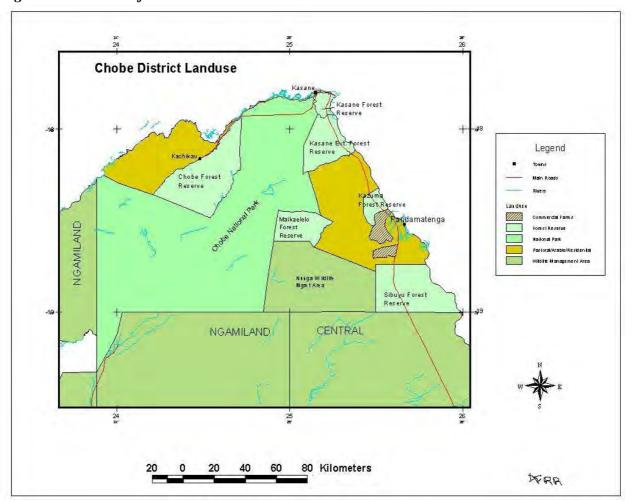
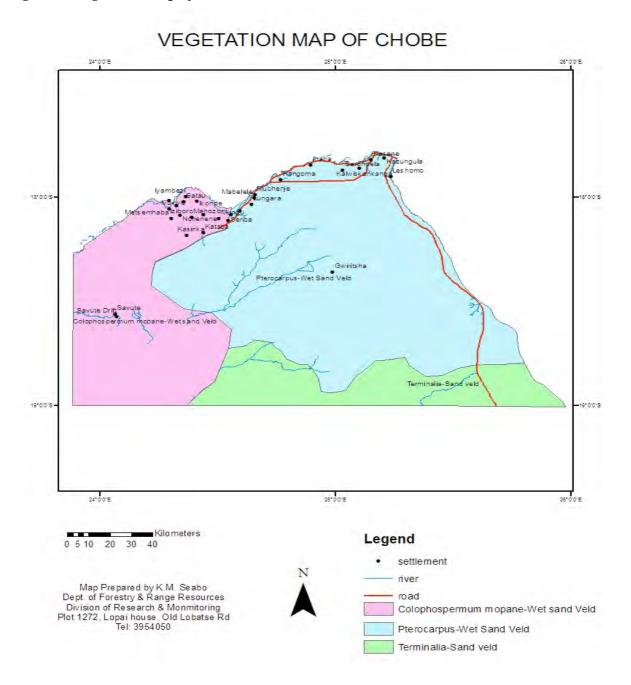


Figure 1: Land use of Chobe district

2. VEGETATION

Mukwa (*Pterocarpus angolensis*), Mukusi (*Baikiaea plurijuga*) and Mosheshe/ Monato (*Burkea africana*) are the dominant tree species in the district. There is also a dominance of three species of good thatching grass, these being motshikiri (*Eragrostis pallens*), Mokamakama (*Cymbopogon plurinodes*) and Dekgrass (*Hyparrhenia hirtha*). Species of good grasses for livestock grazing are however limited.

Figure 2: Vegetation map of Chobe district



3. WEATHER

Chobe district has a subtropical climate, and receives an average of 600mm of annual rainfall. The rainfall pattern therefore leads to a high biomass accumulation or fuel load. The high fuel load explains the high incidences of intensive fires that are experienced in the district annually. The high temperatures between September and December averaging 35° Celsius worsen the situation by drying the fuel load. In most cases these high temperatures make it to be difficult to suppress bush fires during the day.

4. FIRE HISTORY

Fires are generally observed to cross from neighbouring Zimbabwe into Botswana (and the other way around) near Lesoma and Pandamatenga villages. Yearly fires mostly occur at Kasane Extension Forest Reserve, Chobe National Park around Phoha Camp and Sibuyu Forest Reserve. This are one of the fire prone areas in the District.

Figure 3: Map of Burnt Area Scars in 2010.

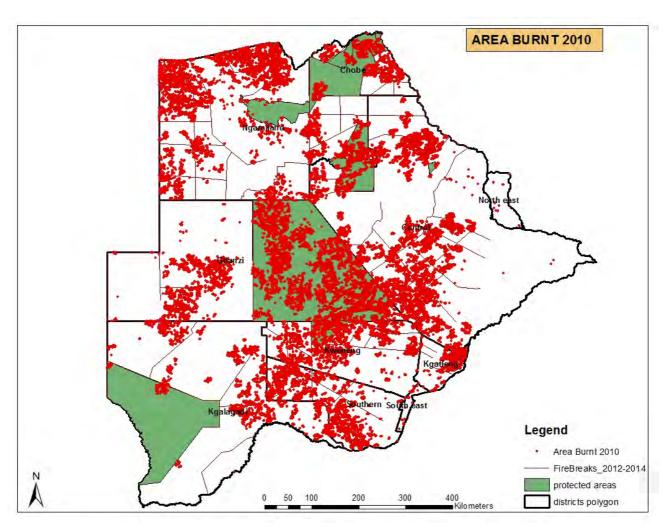
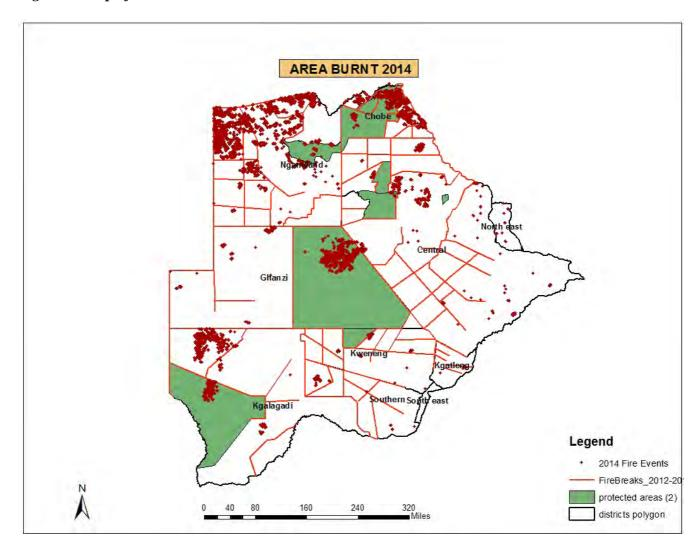


Figure 4: Map of Burnt Area Scars in 2014.



4.1 Town/ Village details

The District has the east and west villages. There is nine (9) villages in the District with some assets that provide service to local communities at all times.

Town	Location	Population	Assets	Fire or	Hazards
				community	
	0			Resources	
Kasane	17°49°S025°09°E Located near Chobe River and attached to Plateau to Kasane Forest Reserve. Located Latitude Between S17°and S18°. Longitude Between 25°and 26°	9250	Homes BHC Houses 3x Schools Hospital, Lodges, Roads Communication towers & Telephone line Power station Businesses Government Buildings / properties Cultural village Cemetery Kasane Fruit Farms Fish Farm Shell Fuel Filling Station CTO Fuel Filling Station 2 x Shopping Malls International Airport Water purifying Plant	Fire Brigade DFRR Fire team BDF Police Enviro- 911 Community Teams	Close to cross border fires from Zimbabwe Border and the township surrounded by large vegetation. Regular uncontrolled burning conducted in the Wetland area between Zambezi and Chobe river on the Namibian Side pose a threat to lodges found along the chobe river.
Kazungula	17°48'14"S025°1 4'28"E Adjacent to Kasane Forest Reserve	1860	Homes, Houses Chobe Land Board Staff Council Staff Houses, School Engen Fuel Station, Lodges BDF Ferry Camp Shell Fuel Station Botswana/Zimbabw e Immigration Facility Botswana/Zambia immigration Facility, Roads Shopping Mall Cattle, Cemetery	Fire Brigade DFRR Fire Brigade BDF Police Enviro- 911 Community Fire Fighting Teams	Close to cross border fires from Zimbabwe border and the township surrounded by thick forest.

Lesoma	17°54'21"S25°14' 15"E Adjacent to Kasane Forest Reserve Extension	410	School, Quarry Lodges, Camp Site, Kgotla Cemetery, Cattle Ploughing Fields	Fire Brigade DFRR Fire Brigade BDF, Police Enviro – 911 Community Fire Fighting Teams	Close to cross border fires from Zimbabwe border and the village surrounded by thick forests.
Pandamatenga	18°32'35"S25°38' 35"E Surrounded by Commercial Farms and some patches of forests.	1685	Commercial Farms; Ploughing Fields, School Police, Camp sites, Police Botswana / Zimbabwe Immigration Facilities, Cattle Meteorological Station, Homes Businesses Thatching Grass land Area 171 Forest Camp BDF Training Camp, Air-strip Cemetery	Fire Brigade DFRR Fire Brigade, BDF, Police Enviro – 911 Community Fire Fighting Teams	Close to cross border fires from Zimbabwe border and the village surrounded by Grassland and some thick forests.
Parakarungu	18 ⁰ 2'7"S24 ⁰ 19'27 "E Adjacent to Chobe Forest Reserve and surrounded by Grass land areas.	806	Thatching Grass Area, Kgotla School, Homes Businesses Power Lines Ploughing fields Cattle, Cemetery BDF Camp	Fire Brigade DFRR Fire Brigade BDF Police Enviro – 911 Community Fire Fighting Teams	Close to cross border fires from Namibia and the village surrounded by thick grass and
Satau	18°0'45"S24°24'2 2"E Near Flood plains and surrounded by ploughing fields	730	Thatching Grass Area Kgotla Ploughing Fields School Homes Cattle Cemetery	Fire Brigade DFRR Fire Brigade BDF Police Enviro – 911 Community Fire Fighting Teams	Close to cross border fires from Namibia
Kachikau	18 ⁰ 9'26"S24 ⁰ 30'0 0"E Adjacent to Chobe Forest Reserve	961	Thatching Grass Area, Cattle Police Station School, Clinic	Fire Brigade DFRR Fire Brigade BDF, Police	Fuel load around the village

			Homes, Water Tank, Kgotla Forest Camp Cemetery	Enviro – 911 Community Fire Fighting Teams	
Kavimba	18°4'20"S24°35'7 "E Adjacent to Chobe Forest Reserve	519	Camp Site Kgotla, School Ploughing Fields Cattle, Clinic Cemetery	Fire Brigade DFRR Fire Brigade, BDF, Police Enviro – 911 Community Fire Fighting Teams	Fuel load around the village
Mabele	17°55'46.99"S24° 43' 13.84"E Adjacent to Chobe Forest Reserve	773	Communication tower, School Kgotla Camp sites Businesses Lodges; Cemetery	Fire Brigade DFRR Fire Brigade BDF Police Enviro -911 Community Fire Fighting Teams	Fuel load around the village

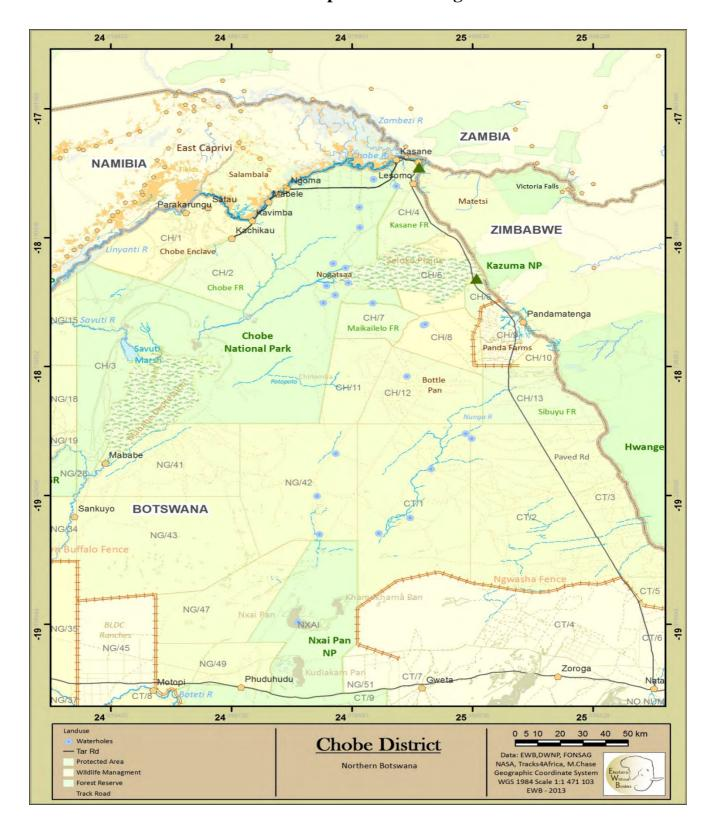
5. VULNERABLE ASSETS IN DISTRICT

Town/ Location	Asset Name	Asset Description	Risk Rating (from RMP)
Parakarungu, Satau, Kachikau, Legothwane, Sibuyu, 256km area, cattle posts (Chobe West and East) and Kazuma areas	Thatching Grass areas	People from various parts of the country harvest and sell the grass locally and outside the Country	High
Chobe National Park Concessionary areas and Forest Reserves, (Kasane, Kasane Ext, Kazuma, Sibuyu, Maikaelelo, Chobe)	Fauna	Wild Animals	High
Chobe National Park (Savuti, River Front, Ghoha, Ihaha, HATAB camping sites), Kasane township, Pandamatenga, Lesoma and Mabele	Lodges, Campsites	Local and International visitors accommodated there	Critical
Kavimba, Mabele, Lesoma, Kazungula, Pandamatenga and Concessionary areas.	Camp Sites	Local and International visitors accommodated there	Critical
Forest Reserves (Kasane, Kasane Ext, Kazuma, Sibuyu, Maikaelelo, Chobe), Chobe National Park and Concessionary areas.	Flora	Vegetation (trees, shrubs, Grasses) available	High

256 Area Cattle posts, Kasane, Kazungula, Lesoma, Pandamatenga, Parakarungu,	Settlements (Homes), Cemetery	Households, houses and fences	Medium
Satau, Kachikau, Kavimba,	Cemetery		
Mabele and Kataba.			
Kasane, Mabele, Kachikau,	Communicatio	Towers for mobile phones	Low
Lesoma Pandamatenga,	n Towers		
Chobe West villages	Power and telecommunica tion lines	Supported with wood poles	High
Kasane	Kasane	Receives tourist, business people from	High
	International	various parts of the world	
	Airport		
Pandamatenga, Kasane and	Weather	Gather and Provide all weather data in	Low
Kasane Airport	stations	the area	
Pandamatenga	Commercial	Produce Sorghum, Maize, and Sunflower	High
	Farms	for national food security.	
Around the following villages	Subsistence	Local farmer produce food (maize,	Medium
Parakarungu, Satau, Kachikau,	farmers	sorghum and water melons)	
Kavimba, Mabele ,Lesoma and	Ploughing		
Pandamatenga	fields		
Pandamatenga, Pandamatenga	Air Strips	Used by locals tourism indiustry in its	Medium
Commercial Farms, Concession		operations and local business people.	
areas.			
Kasane and Kazungula	Chobe and	Rivers that provide food (water lily and	High
	Zambezi Rivers	Fish)	

6. CHOBE ACCESS ROUTES

The map below shows some of the routes that can be used as an alternative to access to burning areas.



7. FIRE MITIGATION OPTIONS (RECOMMENDED FROM RISK ASSESSMENT)

Town/ Location	Mitigation strategy
	(from Risk Management Plan)
Kazungula, Lesoma to	Department of Roads to do lawn mowing by tractor along A33 road reserve from
Pandamatenga Areas	19 Parallel Firebreak to Kazungula in the months of March to June annually.

	Early burning exercise along the Botswana/ Zimbabwe Boarder by DFRR, Community Teams from Lesoma area to Pandamatenga jointly with Zimbabwe Wange National Park employees annually from May to July.
	Another Early burning exercise from Sedudu gate to Phoha gate by DWNP and Community Fire Fighting Teams and DFRR from May to July annually.
	Regular Internal Fire Break (10m) wide Maintenance by DFRR and DWNP by use of Tractor and some with grader in all Forest Reserves.
Thatching Grass Areas- (Sibuyu Forest	Facilitation, Creation and protection of Thatching Grass harvesters Camps to reduce fires from the camp and in to the camp by DFRR and Community.
Reserve, Kazuma Flood plains, 256 Area, Parakarungu, Satau, and Kachikau)	Training of Grass harvesters on Basic Bush Fire Fighting. Zoning of Thatching Grass Areas.
Chobe West Villages (Muchenje, Mabele, Kavimba, Kachikau,	Maintenance of Ngoma- Ghoha Fire Break along Chobe Forest Reserve by DFRR. Controlled burning at Satau flood plains where Molapo farming is being practiced in partner with DFRR.
Satau and Parakarungu) CECT villages	Formation of Fire Teams with the Community Trust involvement and DFRR. Partnership with Namibian SALAMBALA Community Development Trust in combatting cross border fires by sourcing funds for Fire Management through KAZA to buy fire management equipment.
	Basic Bush Fire Training to be intensified in the villages by DFRR. Engagement of aerial fire fighting/ water bombers.
НАТАВ	Training of 2-3 personnel on training of trainers per lodge need to be done as soon as possible so that they can train others.
Chobe National Park	Rotational Burn needed in the Bush Encroached areas by DWNP. Early burning exercise along the easterly boundary of the Park to reduce chances of fires from Zimbabwe Border from entering the park. Regular Internal Fire breaks Maintenance.
Forest Reserves - (Kasane, Kasane Extension, Kazuma, Maikaelelo, Sibuyu, and Chobe)	Regular Maintenance of Internal and External Fire Breaks. Regular patrols and surveillance Research on impact of fires.
Pandamatenga Commercial Farms	Regular maintenance of 5m inside and 5m outside the perimeter fence around the farms by Pandamatenga Farmers association.
All Settlements	Training and formation of Community Groups.

8. DISTRICT RESOURCES SUMMARY

Agencies to be accessed during fire operations:

Agency	Role(s)	Reso	ource		Contact Person	Contact numbers
Office of the	Incident	1x	Toyota	Land	Mrs G.N Moremi/	73875660/71585725/62

District	Commander:	Cruiser	Mrs K. Tsokedi	50346
Commissioner	• Facilitates	3x Personnel	Wits K. Tsokedi	gnmoremi@gmail.com/
(ODC)	acquisition &	3X 1 crsonner		gtshupoyamodimo@go
(ODC)	mobilisation			v.bw;
	of required			<u>v.bw</u> ,
	resources.			
	• Information			
	dissemination			
Danasturant of	to NDMO.	20 1	Ma V O Taalalaaai/	6250688/73592549
Department of Forestry &	Lead Agency: Coordinates	20x personnel 3x Land Cruiser	Ms K. O Tselakgosi/ Mr K. Rauwe/	Ktselakgosi@gov.bw
•		1x Diesel Tanker	Mr C. Sakhu	Ktsetakgost@gov.bw
Range			Mir C. Sakilu	
Resources	at the fire	1x Open Truck		
(DFRR)	site.	1x Bell Water		
	• Provide fire	Damper (converted		
	fighting	fire engine)		
	equipments.	3 x Walkie Talkies		
	• Education	1x Grader		
	and	2 camp sites		
	awareness	(171km and		
	campaign.	Kachikau)		
	Maintenance	2 x boom sprayers		
	of firebreaks	2 knapsack		
		sprayers		
		10 x shovels		
		24 x fire balls		
		2 x fire rakes		
		2 x mobile phones		
		1 x first Aid kit		
		2 x garden rakes		
		2 x drip torches		
		Food rations and		
		water		
		1 x camera		
		2 x GPS devices		
Elt.	D '1	1 x computer	M IZ I 1 1	76650010 71577050 60
Elephants	 Provide 	5 x Personnel	Mrs K. Landen and	76658212,71577358,62
Without	manpower	1 x Land Rover	Mr. R. Sutcliffe and	50202
Borders	and	1 x Toyota Land	EWB Office	
	resources	Cruiser		
		Aircraft Cessna 206		
		(4 seats)		
		2 x Satellite phones		
		2 x Aerial Radio		
		(Ground to plane)		
		3 x GPS		
		Cell phones		
		3 x Cameras		
		Computer and		
		mapping		
		programmes		
		5 x Shovels		
		First Aid/Trauma		
		Kit and BVMs		
		Camping		

		Equipment		
		First Aid trained		
TZ 1 T 1	D 11	responders	G1	71265000/71006052
Kubu Lodge	• Provide	Water and Food	Sharon	71265000/71886952 / 75896840;
	manpower and			kubu@botsnet.bw
	resources			<u>kubu@botsilet.bw</u>
Department of	Lead agency	2 x Vehicles	Mr. B. Marotsi	bmarotsi@gov.bw
Wildlife and	in protected	10 x Personnel	Wife B. Warotsi	6250486/71436929
National Parks	areas (Parks			
(DWNP)	&			
	Reserves).			
	 Maintenanc 			
	e of fire			
	breaks			
	around			
	wildlife			
	managemen			
	t areas. • Provide			
	manpower and			
	resources			
Chobe District	Provide	5 x Manpower	Mr. G. Khachana	71546418
Council- Fire	manpower	1 x Fire appliances		
Brigade	and			
Services	resources			
Civil Aviation	Maintenance	2 x Aviation fire	Mr. Stanley	74237632
Authority of	of fire breaks	appliances		
Botswana	around			
(CAAB)	airport.			
	• Provide			
	manpower and			
	resources			
Enviro 911/	To conduct	Fire information	Mr. M. Vandewalle	6252392
Caracal	researches	and Research	THE THE TENT OF TH	0202072
	and provide			
	fire			
m '1 1	information.		N	C250127/75404100
Tribal Administratio	 Community mobilisation, 	2x manpower 1x Toyota Land	Ms Lorato Mogopodi	6250127/75494199
n	Law	cruiser	Wiogopoui	
11	enforcement,	1x Tent		
	Facilitate			
	acquisition of			
	resources			
Central	Maintenance	4 x Mechanics	Mr. Madande	6250330
Transport Organisation	and services of vehicles	2x Land Cruisers		
(CTO)	involved in			
	fire			
	1110	<u> </u>	l	

	Т .			
	suppression.			
	• Provide			
	transport and fuel.			
	• Provide back			
	up to fleet			
	engaged in			
	fire			
	suppression			
Bio Chobe	Provide fire	Funding in fire	Ms R. Masilo-	71824056
Project	suppression	activities	Rakgoasi	71021030
	equipment's.			
KAZA	Provide fire	Funding	Mr. Dipotsi	6251452/71690984
	suppression	S	1	
	equipment's.			
Chobe Land	Provide	3x Vehicles	Mrs D. Tshukudu	6250371
Board	manpower	6 personnel		
	and			
	resources			
Botswana	Provide	1x Vehicle	Sgt. E. Edward	71700148
Police	manpower	5x Personnel	Sg. 2. 2awara	esayeaedward@yahoo.
	(fire			com
	suppression.			
	• Law			
	enforcement.			
	 Incident 			
	investigation			
BDF	 Communica 	2 x vehicles	Colonel Jeba Jeba/	71373447/ 76214601
	tion	10 x personnel	Lt Colonel K.M	
	logistics.		Setso	
	 Provide 			
	manpower			
	and			
	resources			
Farmers	 Provide 	5x Personnel	Mr. L.B Chika	73150386
Association	manpower			
(Chobe West	and			
and Chobe	resources			
East)				
Chobe	 Provide 	3x Personnel	Mr. K Masule	73282763/6240120
Enclave	manpower			cect@botsnet.co.bw
Conservation	and			
Trust (CECT)	resources			
Chobe District	Deputy Incident	5 Vehicles	Ms R. Jeremiah	6250275/6/71588277
Council	Commander:	15 x Personnel		
	• Facilitates			
	acquisition &			
	mobilisation			
	of required			
	resources. • Information			
	• Information dissemination			
	to NDMO			

Botswana Tourism Organisation (BTO)	 Provide manpower and resources. 	1x Vehicle 2x Personnel	Mr. M. Ntana	71356752
University of Botswana (UB)- Okavango Research Institute	 To conduct research, monitoring on fires and provide advices. 	Research and Monitoring	Mr. Masunga	6862538
Ministry of Agriculture (Dept. of Crops and Veterinary Services).	 Provide manpower (Fire suppression). Provide data on affected arable areas. Incident reporting using extension staff. 	3 xVehicles 6x Personnel	Mr. R.B. Sebadieta	6250251
Dept. of Labour	 Provide manpower and resources 	1x Vehicle 3x Personnel	Mr. D.Lekokoto	6250216/71744448
District Health Management Team	 Provide health medicals to fire fighters. Provide manpower and resources 	Nurses	Chief Admin Officer	6250091
Other governments departments and parastatals	 Provide manpower and resources 	Vehicles Personnel		