

Western Washington University
Western CEDAR

Salish Sea Ecosystem Conference

2018 Salish Sea Ecosystem Conference (Seattle, Wash.)

Apr 4th, 4:00 PM - 4:15 PM

Integrated agricultural riparian stewardship in the Stillaguamish and Snohomish watersheds

Kristin Marshall Snohomish Conservation District, United States, kristin@snohomishcd.org

Cindy Dittbrenner Snohomish Conservation District, United States, cindy@snohomishcd.org

Carrie Byron Washington State Dept. of Ecology, United States, cbyr461@ecy.wa.gov

Colin Hume Washington State Dept. of Ecology, United States, chum461@ecy.wa.gov

Follow this and additional works at: https://cedar.wwu.edu/ssec

Part of the Fresh Water Studies Commons, Marine Biology Commons, Natural Resources and Conservation Commons, and the Terrestrial and Aquatic Ecology Commons

Marshall, Kristin; Dittbrenner, Cindy; Byron, Carrie; and Hume, Colin, "Integrated agricultural riparian stewardship in the Stillaguamish and Snohomish watersheds" (2018). *Salish Sea Ecosystem Conference*. 85.

https://cedar.wwu.edu/ssec/2018ssec/allsessions/85

This Event is brought to you for free and open access by the Conferences and Events at Western CEDAR. It has been accepted for inclusion in Salish Sea Ecosystem Conference by an authorized administrator of Western CEDAR. For more information, please contact westerncedar@wwu.edu.

Integrated Riparian Stewardship in the Stillaguamish and Snohomish Watersheds

Salish Sea Ecosystem Conference

April 4th, 2018



Snohomish Conservation District

working together for better ground since 1941



Snohomish Conservation District

working together for better ground since 1941





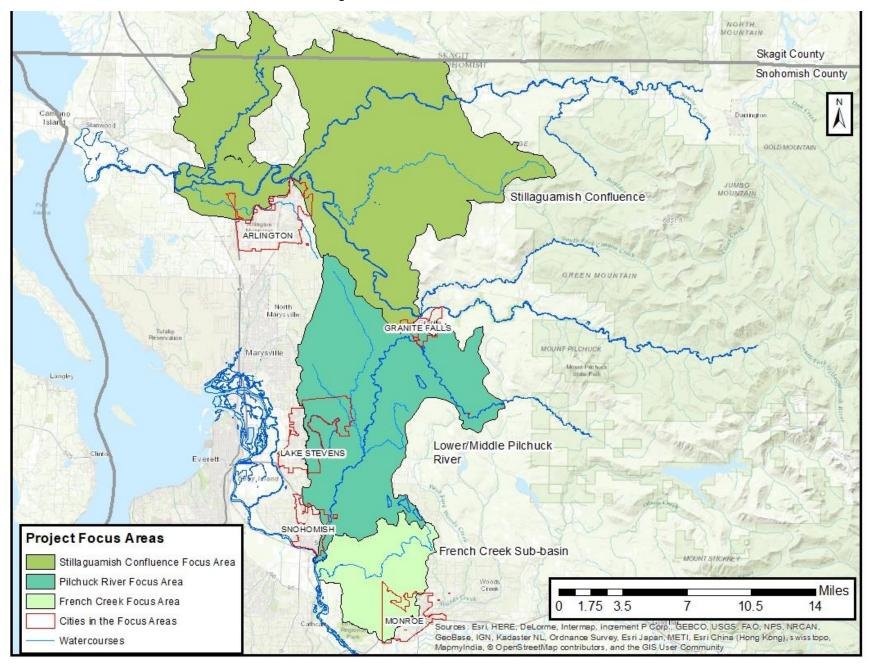
Public Works Surface Water Management







Project Focus Areas



We want to:

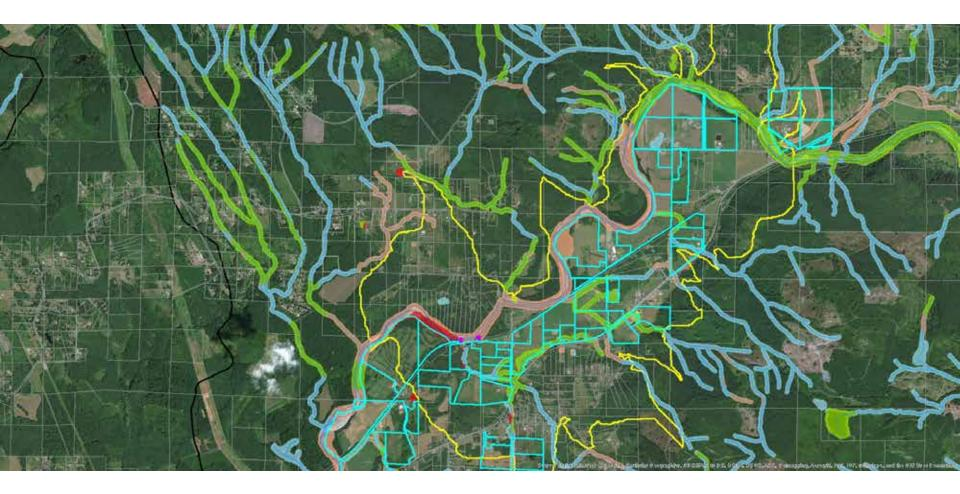
- Create or protect cold water refuges
- Retain water to protect hydrology
- Create fish habitat with LWD and cover (long-term) Focus on restoration opportunities rather strictly protection

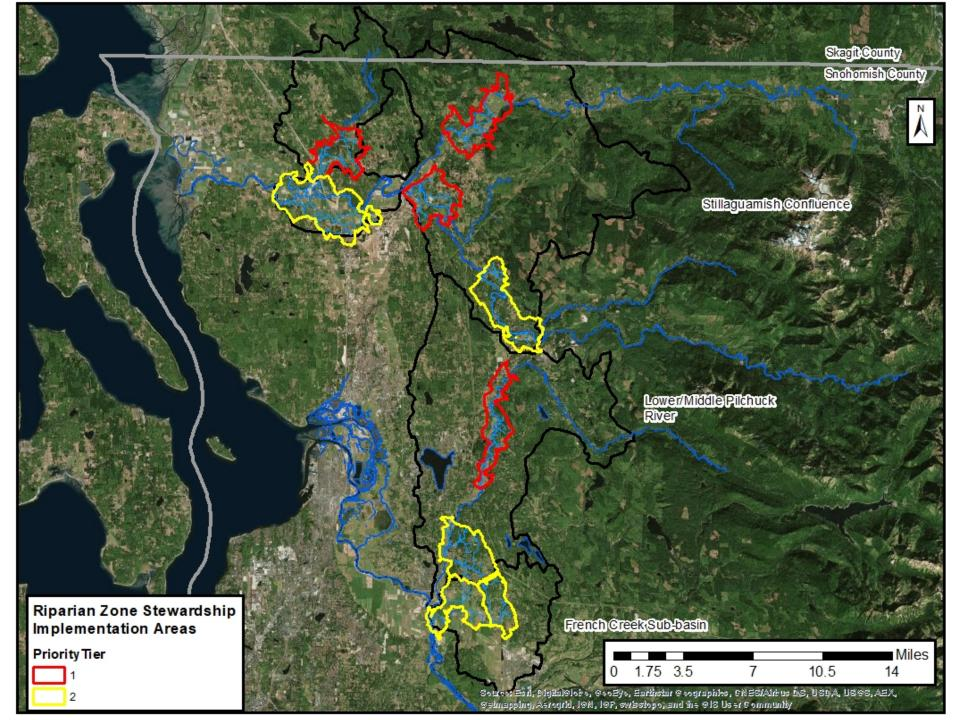


Focus on:

- Degraded areas (private ownership)
- Continuous riparian corridors
- Provide incentives to producers
- Leverage programs

Focus on riparian as well as other restoration project opportunities





Tier 1 Implementation Area	% Existing forest and Wetland Cover in 100 ft Riparian Buffer (based on SWM 2008 CAR data)	Acres of Rest and Wetland Re-forestation needed to Achieve 80% Cover	Number of Identified High Priority Parcels (Number of Landowners) Identified for Phase I Outreach
Lower Pilchuck Creek	66%	53 acres	22 parcels (20 landowners)
Lower NF Stillaguamish	63%	70 acres	95 parcels (56 landowners)
Lower SF Stillaguamish	63%	58 acres	25 parcels (21 landowners)
Middle Pilchuck River	67%	55 acres	60 parcels (44 landowners)
Total		236 acres	202 parcels (141 landowners; 156 mailing addresses)



Precision Outreach Identified 141 property owners (202 parcels)



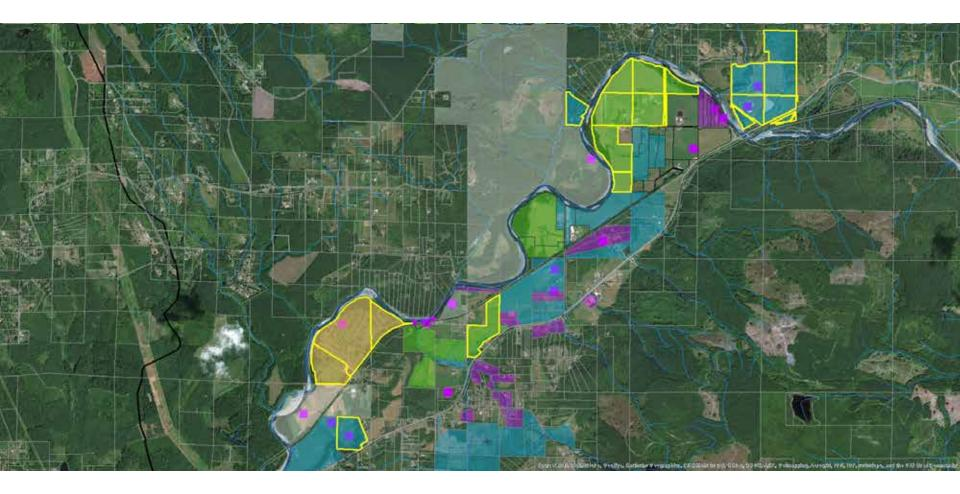
Photo Credit: PhotoVoice

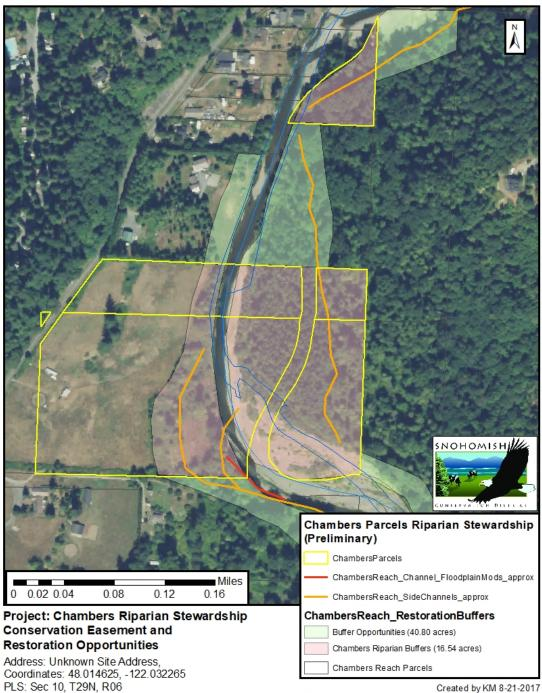












Snohomish County Parcels: 29061000300300, 29061000200700

Created by KM 8-21-2017 Last modified KM 2-02-2018

Snohomish Conservation District

working together for better ground since 1941

Kristin Marshall Senior Habitat Restoration Specialist Snohomish Conservation District 425-377-7017 kristin@snohomishcd.org



Public Works Surface Water Management







"This project has been funded wholly or in part by the United States Environmental Protection Agency under assistance agreement PC-00J89401 through the Washington Department of Ecology. The contents of this document do not necessarily reflect the views and policies of the Environmental Protection Agency or the Washington Department of Ecology, nor does mention of trade names or commercial products constitute endorsement or recommendation for use."