

#### University of Southern Maine USM Digital Commons

**Presentations** 

Casco Bay Estuary Partnership (CBEP)

2015

### Monitoring Casco Bay Connections: a fresh perspective (2015 State of the Bay Presentation)

Karen Wilson University of Southern Maine

Follow this and additional works at: https://digitalcommons.usm.maine.edu/cbep-presentations

#### **Recommended Citation**

Wilson, Karen, "Monitoring Casco Bay Connections: a fresh perspective (2015 State of the Bay Presentation)" (2015). *Presentations*. 23.

https://digitalcommons.usm.maine.edu/cbep-presentations/23

This Book is brought to you for free and open access by the Casco Bay Estuary Partnership (CBEP) at USM Digital Commons. It has been accepted for inclusion in Presentations by an authorized administrator of USM Digital Commons. For more information, please contact jessica.c.hovey@maine.edu.

## Monitoring Casco Bay Connections: a freshwater perspective

Karen Wilson

Dept. of Environmental Science and Policy
University of Southern Maine
karen.wilson@maine.edu


#### Freshwater-marine linkages



Aug 14, 2014 Presumpscot River plume after a 6 inch rainfall (Source: Portland Press Herald, Photographer John Patriquin)



Alewife on their spawning run, Mill Brook, 2014. Photo: T. Willis.



Gulls feeding at Mill Brook (Source: PRLT)

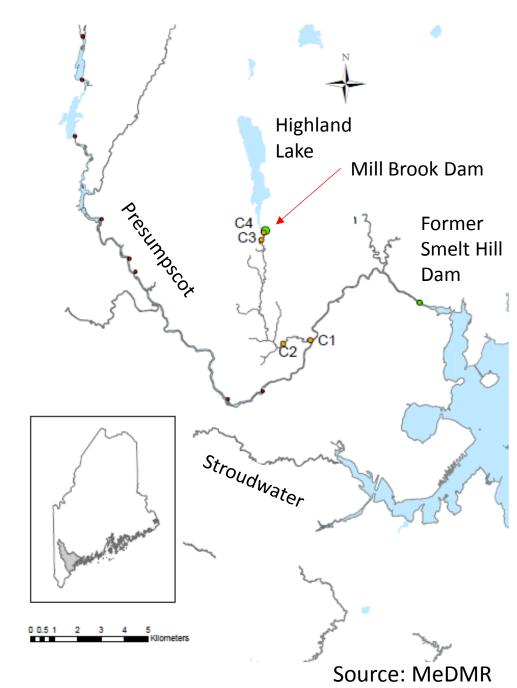
#### Monitoring

- Presumpscot River water quality [Presumpscot River Watch, VRMP, CBEP, DEP, CCSWCD, PWD, USM, EPA, SAPPI]
- Presumpscot River fish [IFW]
- Highland Lake [VLMP]
- Cumberland Mills Dam fish counts [SAPPI]
- Highland Lake/Mill Brook alewife spawning run [DMR, USM, CBEP, PRLT, GMRI]

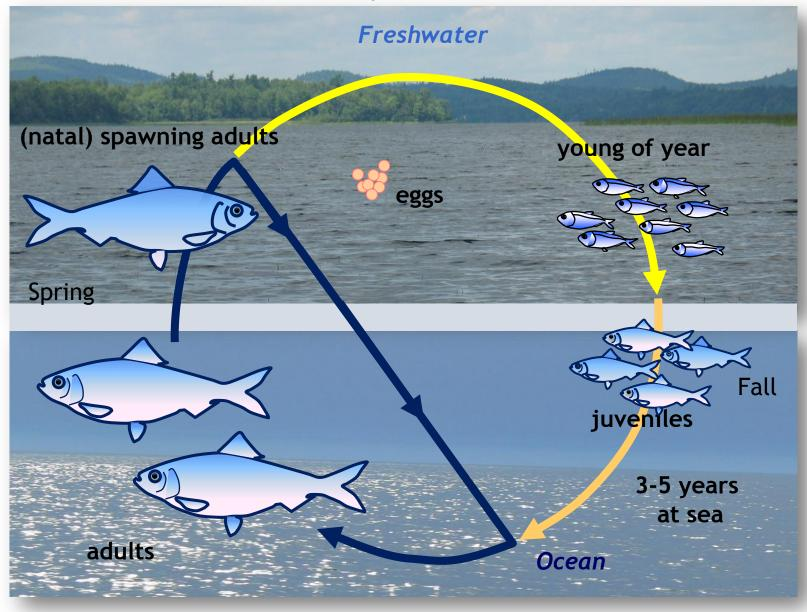
Maine.

# Highland Lake alewife spawning run

- Valuable: one of only nonharvested, counted runs
- Largest accessible lake habitat in Presumpscot watershed



#### Alewife life history

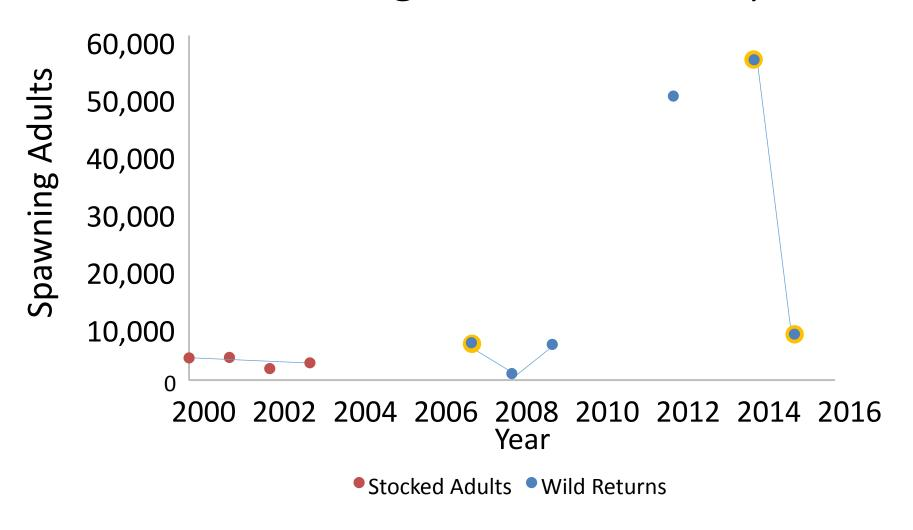


#### restoration timeline

- 1987 DMR constructed fishway at Highland Lake outlet dam, stocked lake with alewives for many years
- 1990 Fishway constructed at Smelt Hill Dam
- 2000 Renewed efforts to stock Highland & improve passage
- 2002 Smelt Hill Dam removed
- 2004 to 2006 Multi-partner collaboration to improve passage into Highland Lake
  - Channel restoration
  - Fishway improvements at upper and lower ends
  - Entrance guidance weir installed
  - Baffle replacement, additions, and reconfigurations
  - New trashrack at fishway exit
- 2011 DOT replaced two culverts on Mill Brook

Source: C. Enterline, MeDMR

#### Alewife stocking & return history



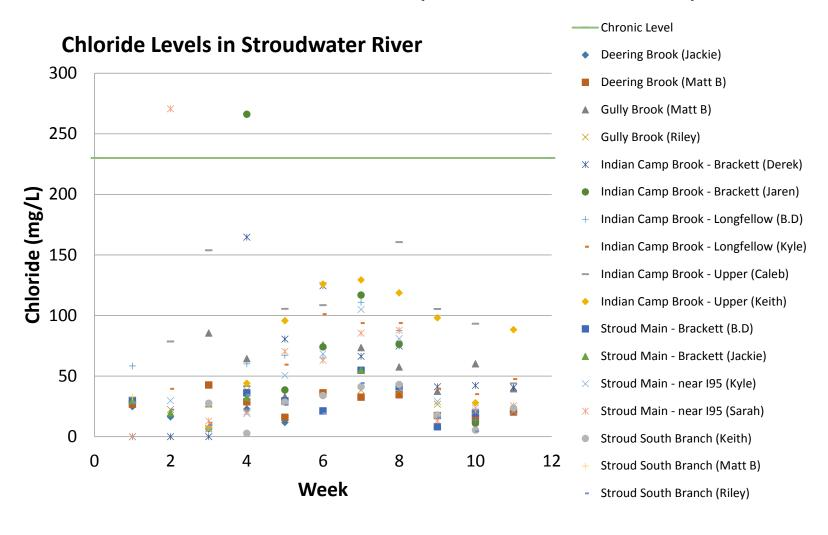
#### Presumpscot River Watch (PRW)

- Mission: preserve and improve health of the Presumpscot River watershed by scientific monitoring of water quality and sharing data to increase awareness of river conditions (1989)
- Monitors: dissolved oxygen, temperature and *E. coli* bacteria in Presumpscot River & tributaries
- Methods: May Aug sampling early every other weekend at 22+ sites by volunteers
- Contact: Fred Dillon, <a href="mailto:prw@maine.rr.com">prw@maine.rr.com</a>, 774-6476

#### Other information

- Work on Presumpscot and Casco Bay tributaries by Cumberland County Soil and Water Conservation District (watershed plans, etc)
- Sebago Lake watershed lakes [PWD, LEA, MFS, CCSWCD, Oxford CSWCD, DEP lakes]

#### Other information (intermittent)



USM Water Quality class: January - April 2015