## Précis of Palaeozoic Palaeontology in the Southern Tablelands Region of New South Wales

## IAN G. PERCIVAL AND YONG YI ZHEN

Geological Survey of New South Wales, WB Clarke Geoscience Centre, 947-953 Londonderry Rd, Londonderry NSW 2753 (ian.percival@industry.nsw.gov.au)

Published on 9 June 2017 at http://escholarship.library.usyd.edu.au/journals/index.php/LIN

Percival, I.G. and Zhen, Y.Y. (2017). Précis of Palaeozoic palaeontology in the Southern Tablelands region of New South Wales. *Proceedings of the Linnean Society of New South Wales* **139**, 9-56.

This compilation of all known palaeontological data from Lower Ordovician to Upper Devonian rocks exposed in the Boorowa–Crookwell–Taralga–Yass–Goulburn–Braidwood region of southeastern New South Wales, draws on a voluminous scientific literature of more than 270 papers and reports. Within this region are some of the most famous and intensively studied fossiliferous localities in the state, particularly in the Yass–Taemas area. Revised faunal lists provide the basis for new or refined age determinations, resulting in improved biostratigraphic correlation amongst the 64 formations and their members that yield fossils in the region. Early Silurian (early Wenlock) condonts found in allochthonous limestones of the Hawkins Volcanics, the lowermost unit of the Yass Basin succession, are documented, as are representative condonts from allochthonous limestone of late Silurian (Ludlow) age previously erroneously assigned to the early Silurian (late Llandovery) Jerrawa Formation. A new species of the coniform condont *Panderodus* is described under open nomenclature. It is recommended that the name Hanaminno Limestone be suppressed.

Manuscript received 19 October 2016, accepted for publication 8 May 2017.

KEYWORDS: Biostratigraphy, Conodonts, Devonian, Graptolites, Ordovician, Palaeontology, Silurian.

### INTRODUCTION

Palaeozoic strata exposed in the Boorowa-Crookwell-Taralga-Yass-Goulburn-Braidwood region of southeastern New South Wales (Fig. 1) range in age from Early Ordovician to Late Devonian (Fig. 2) and include, in the Yass-Taemas area, some of the most famous fossiliferous localities in New South Wales. This compilation of all known palaeontological information from these rocks draws on a voluminous scientific literature including more than 270 papers and reports (approximately 15% of which have been published in the Proceedings of the Linnean Society of New South Wales) in which Palaeozoic fossils from the region have been documented. The region falls largely within the confines of the Goulburn 1:250,000 and Braidwood 1:100,000 mapsheets that have recently been investigated and remapped by the Geological Survey of NSW (GSNSW), but palaeontological data from adjacent mapsheets is also utilised to provide

age constraints. However, unpublished works, such as student theses, are largely excluded to avoid the possibility of introducing nomina nuda or clouding the record with identifications that have not been peerreviewed. Although some parts of the present paper were incorporated into the Palaeontological Appendix (published on DVD) for the Goulburn Geological Sheet Explanatory Notes (Percival 2012b, in Thomas and Pogson 2012), several identifications and some correlations proposed therein have been revised for this expanded review, which also incorporates previously unpublished data and fossil determinations from the Braidwood region (Fitzherbert in press).

Previous palaeontological studies in the Southern Tablelands region have been concentrated in two highly fossiliferous areas: (1) the Silurian to earliest Devonian succession of the Yass Basin, and (2) the carbonate-dominated Murrumbidgee Group (of Early Devonian age) surrounding Burrinjuck Reservoir. Additional research has focussed on faunas of the

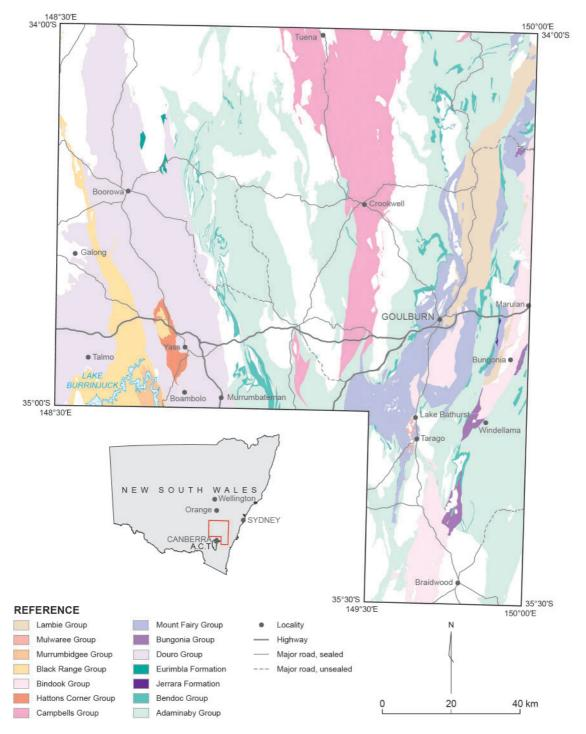


Figure 1. Map of the Southern Tablelands region of southeastern New South Wales, showing the main localities mentioned in the text. Simplified geology, including sedimentary groups referred to in the text, is adapted from the Goulburn 1:250,000 Geological Sheet, Second Edition (Thomas et al. 2013) and the preliminary Second Edition of the Braidwood 1:100,000 Geological Sheet (Fitzherbert et al. 2011). Uncoloured areas are unfossiliferous rocks, predominantly granites.

Early Devonian Windellama Limestone Member of the Tangerang Formation, on Late Ordovician graptolites in the Bendoc Group, and conodont biostratigraphy of cherts in the Early to Middle Ordovician Adaminaby Group.

## ORDOVICIAN STRATIGRAPHY AND BIOSTRATIGRAPHY

## **Adaminaby Group**

Abercrombie Formation (0aa on Fig. 2)

The Abercrombie Formation ranges in age from the Early Ordovician (?late Tremadocian to Floian, equivalent to Bendigonian) to the earliest Late Ordovician (Sandbian, or early Gisbornian) (Fig. 2). This latter age is relatively well-constrained, the maximum age less so, with almost all biostratigraphic data being derived from conodonts and other microfauna preserved in cherts (Percival 2012a). Recent mapping of the Abercrombie Formation on the Goulburn 1:250,000 mapsheet has resulted in recognition of several new chert-dominated members (Thomas and Pogson 2012). A summary of the lithostratigraphy of this formation and its constituents is given in Percival et al. (2011).

## Unnamed cherts in lowermost Abercrombie Formation

A few very thin and discontinuous chert beds interbedded in a shale-dominated section beneath the Mummel Chert Member are characterised by the presence of *Paracordylodus gracilis* and the absence of *Oepikodus evae*. This suggests an age range for the lowermost Abercrombie Formation of late Tremadoc to early Floian (early Bendigonian).

#### <u>Mummel Chert Member</u> (θaam on Fig. 2)

Conodonts commonly observed in thick sections of cherts from the Mummel Chert Member include *Oepikodus evae* (often abundant), *Paracordylodus* gracilis, *Periodon flabellum*, *Acodus* sp., *Drepanodus* arcuatus, and other coniform elements probably assignable to *Drepanoistodus*. *Bergstroemognathus* extensus is a rare but distinctive associate, *Microzarkodina* (species indeterminate) is equally uncommon, and one element possibly referrable to *Fahraeusodus marathonensis* was observed. Where *O. evae* is present (e.g. Percival et al. 2003:fig. 1.19, 21-22; Percival et al. 2011:photograph 1; Percival 2012a:fig. 3F), the age of this assemblage could potentially span the range of the eponymous zone, i.e. late Bendigonian (Be3-4) to early Castlemainian (top Ca1). Co-occurrence of *Oepikodus evae* and *Paracordylodus gracilis* restricts the possible age range of some chert horizons to the late Bendigonian (Be3-4). An unusual assemblage identified in one chert sample comprised *Cooperignathus* cf. *C. aranda, Prioniodus* sp., and *Periodon flabellum,* together with various coniform elements including *Drepanodus*. Murray and Stewart (2001) incorrectly attributed a Darriwilian-Gisbornian age to this horizon (their locality R16472) on the basis of a misidentified *Pygodus*.

Remains of sponges preserved in siliceous siltstones grading to spiculites within the Mummel Chert Member are mostly in the form of disaggregated spicules. However, in one sample from the Braidwood mapsheet, two different whole sponges are present. One of these, visible in transverse section across the cylindrical sponge body, shows remarkably well-preserved nail-head spicules characteristic of lithistid demosponges (Percival 2012a:fig. 3L).

#### <u>Unnamed cherts in middle Abercrombie Formation</u> (θaac on Fig. 2)

Most occurrences of the distinctive conodont Spinodus spinatus are in cherts from within the undifferentiated middle part of the Abercrombie Formation (Thomas and Pogson 2012). Typical coniform elements co-occurring in these cherts include Paroistodus venustus, Protopanderodus sp., Drepanoistodus sp. and "Drepanodus" sp. Rarer associates include Periodon macrodentata?, Baltoniodus sp., Protoprioniodus simplicissimus, and Ansella? sp. Cherts containing this assemblage are most likely of early Darriwilian (Da1?-2) age, although Spinodus spinatus has a longer range, extending into the Late Ordovician. For example, in one sample (interpreted to be of Da3 age) from the Goulburn 1:250,000 mapsheet, S. spinatus occurs with fragmentary Histiodella together with a probable Paroistodus horridus element.

Jenkins (1982b) documented a diverse graptolite fauna from black mudstone interbedded with turbiditic sandstone near the crossing of the Kings Highway over the Mongarlowe River, 15 km east of Braidwood. Species recognised include Didymograptus cognatus, Tetragraptus sp., Isograptus sp., Glossograptus acanthus, Glossograptus sp., Paraglossograptus cf. tentaculatus, Apiograptus? crudus, Cryptograptus inutilis, Glyptograptus intersitus, Pseudoclimacograptus differtus and Diplograptus? decoratus, together with a lingulate brachiopod. Jenkins deduced an age close to the boundary of the Da2 and Da3 zones for this fauna.

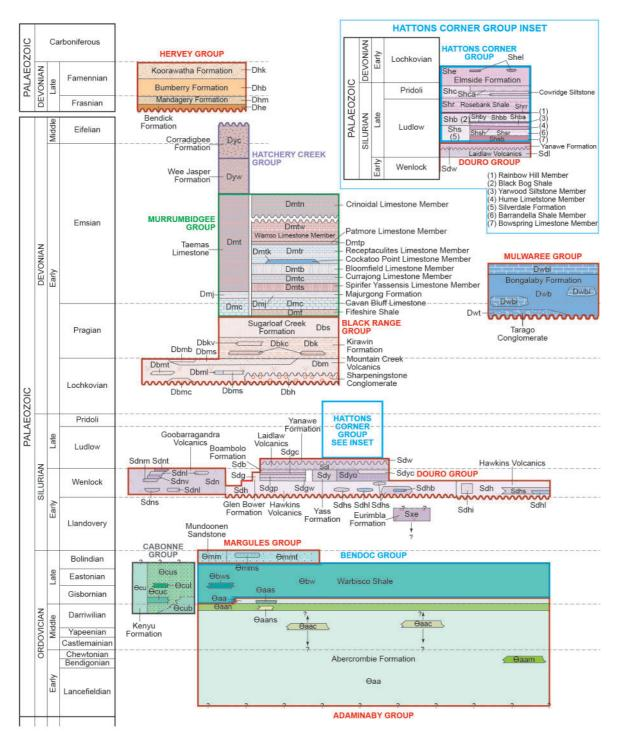
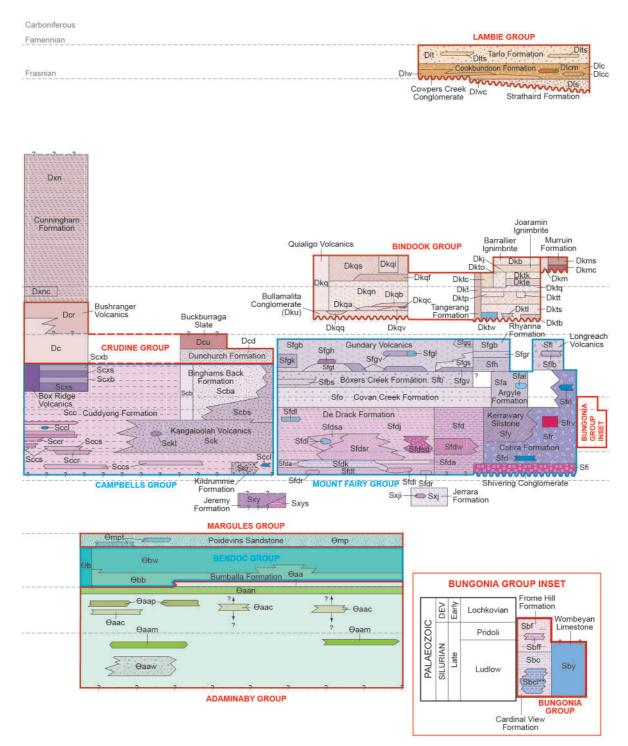


Figure 2 (above and right). Correlation chart for Ordovician, Silurian and Devonian fossiliferous strata (discussed in the text) in the Southern Tablelands region of southeastern New South Wales, mainly adapted from the Time-Space Plot in the Explanatory Notes for the Goulburn 1:250,000 Geological Sheet (Thomas and Pogson 2012), except for Mulwaree Group (modified from Fitzherbert et al. 2011). Units depicted on left side of figure are generally distributed in the western part of the region; those on the facing page are represented in the eastern part of the region. Stratigraphic groups are outlined in solid coloured lines (same colour as their names, in capital letters). Space constraints require many units at formation and member levels to be designated by three- and four-letter codes; for full description of these units refer to Thomas and Pogson (2012).

## I.G. PERCIVAL AND Y.Y. ZHEN



<u>Peach Tree Chert Member</u> (θaap on Fig. 2)

Murray and Stewart (2001) first identified conodonts including *Cordylodus* (now *Paroistodus*) *horridus* and *Histiodella* sp. from what is now called the Peach Tree Chert Member (their sample R16475) near the junction of Silent Creek and Oaky Creek (approximately 20 km NW of Taralga), and recognised *Periodon aculeatus* in a separate chert band nearby (sample R16476). Resampling of the latter locality (GR 747433 6217083) during the GSNSW Goulburn mapping project yielded *Paroistodus horridus*, *Periodon macrodentata* and *Histiodella*  sp. (Percival and Sherwin 2005). Those species were depicted by Percival and Zhen (2007:pl. 1, figs 5-9, 16) together with the less common *Baltoniodus* cf. *parvidentatus* and *Nordiora*? sp. Other conodonts recognised in the Peach Tree Chert Member include *Erraticodon* sp., *Multioistodus* sp., *Drepanoistodus*? sp., "Oistodus" tablepointensis, Pseudobelodina? sp., *Protopanderodus* sp. and *Spinodus spinatus*.

Paroistodus horridus locally ranges through most of Darriwilian 3 (although occurrences reported outside Australia rarely extend beyond the upper part of Da2). At least four species of Histiodella are known worldwide, and provide the basis for finescale subdivision of the Darriwilian from Da1 to the middle of Da3, but these species are extremely difficult to differentiate in chert sections. Baltoniodus cf. parvidentatus resembles a species typical of the early Darriwilian Kundian stage in Baltoscandia. Pygodus anitae (associated with Paroistodus horridus and Histiodella sp. in a chert from the Silent Creek fire trail on the Taralga 1:100,000 mapsheet) is of middle Darriwilian age (Da3, pre Pygodus serra Zone). Overall the age of the Peach Tree Chert Member is interpreted as middle Darriwilian (earlymiddle Da3).

## Nattery Chert Member (0aan on Fig. 2)

Characteristic conodonts found in the Nattery Chert Member are Periodon aculeatus and Pygodus serra (Percival and Zhen 2007:pl. 1, figs 1-3, 10, 12), Ansella sp., Baltoniodus sp., together with a variety of generally indeterminate coniform elements. Microzarkodina sp. is rarely encountered. Where P. aculeatus and P. serra co-occur, the potential age of the sample corresponds to the range of *P. serra*, i.e. very late Da3 to the top of Da4. The presence of P. aculeatus alone may indicate a late Da3 age, as it slightly precedes the first occurrence of P. serra. However, the latter is relatively uncommon, and hence a sample containing just P. aculeatus may also be more broadly constrained to the entire range of that species, i.e. late Da3 to early Gisbornian (Gi1) - although this younger limit is somewhat imprecise. Stewart and Fergusson (1995) illustrated a specimen of Pygodus serra from the Sunlight Creek Formation (now regarded as Nattery Chert Member) in a cutting on the Bungonia-Goulburn road, where it is associated with Periodon aculeatus. Two occurrences of Pygodus anserinus were noted in the Nattery Chert Member on the Boorowa 1:100,000 mapsheet; this youngest species of Pygodus overlaps with the range of P. serra in latest Da4 time and extends into the early Gisbornian (Gi1). Thus all palaeontological evidence consistently points to a maximum age range

for the Nattery Chert Member of late Darriwilian (late Da3) to early Gisbornian (Gi1).

Other microfauna observed in thick sections of cherts from the Nattery Chert Member include radiolaria (generally poorly preserved as silica blebs, though occasionally with relic skeletal structure and spines), sponge spicules, and fragmentary acrotretide brachiopods (Percival 2012a).

## <u>Uppermost Abercrombie Formation (above Nattery</u> <u>Chert Member)</u>

Graptolites are relatively common in two horizons within the uppermost Abercrombie Formation. Siliceous black siltstones interbedded with, and immediately overlying, the uppermost Nattery Chert Member contain pyritised graptolites, identified by L. Sherwin as Dicellograptus geniculatus and Pseudoclimacograptus cf. riddellensis. These indicate an age range of latest Darriwilian (Da4) to early Gisbornian (Gi1), consistent with the age of the chert. Also present in these siltstones is a trace fossil preserved in epirelief with three straight arms diverging at 120° from a central point (Percival and Sherwin 2004). This trace fossil could not be identified from the literature, and its significance is unknown. Elsewhere in shales in the upper Abercrombie Formation, Nemagraptus gracilis has been identified (Percival and Sherwin 2003). This graptolite is the zonal indicator for the early Gisbornian (Gi1) zone but also ranges through the entire Gisbornian stage. Constraints from fossils in underlying and overlying stratigraphic units imply that the most likely age for the top of the Abercrombie Formation is early Gisbornian.

## **Bendoc Group**

Bumballa Formation (θbb on Fig. 2)

Most fossils obtained from the Bumballa Formation are graptolites, but at many localities these are poorly preserved, so identifications and age connotations are not necessarily precise. Typical species present include Climacograptus bicornis, C. cf. cruciformis, Dicranograptus nicholsoni, D. sp. and Orthograptus calcaratus subsp. The most diverse fauna occurs at GR 765682 6165816 and includes Dicellograptus sextans, D. cf. divaricatus, D. cf. intortus, Nemagraptus gracilis, Reteograptus? geinitzianus, Pseudoclimacograptus cf. scharenbergi and *Glyptograptus*? sp. (identifications by L. Sherwin). This assemblage, located approximately 320 m above a chert containing Darriwilian conodonts, clearly indicates a Gisbornian age, probably Gi1 (Percival and Sherwin 2004). A graptolite fauna from GR 764830 6216182 on the Taralga 1:100,000 mapsheet includes several other species whose ranges overlap in the late Gisbornian (Gi2), including *Glossograptus ciliatus*, *Pseudoclimacograptus* sp., dicranograptid fragments and *Corynoides*? sp., associated with lingulate brachiopods and indeterminate caryocaridid arthropods (Percival and Sherwin 2005; Sherwin et al. 2006).

Conodonts found in cherts assigned to the Bumballa Formation at GR 747703 6216870 on the Taralga 1:100,000 mapsheet (Percival and Sherwin 2005) include a pygodiform element of *Pygodus anserinus* (with four clearly-defined rows of nodes), which dates this sample to the *anserinus* Zone (ranging from topmost Da4 to basal Gi1, i.e. straddling the Middle to Late Ordovician boundary). The haddingiform element of *Pygodus* is also present, as well as numerous elements of *Periodon aculeatus*.

Fergusson and Fanning (2002) illustrated trace fossils interpreted as unidentified animal tracks (i.e. grazing trails) on bedding planes at the base of turbidite beds in the Bumballa Formation from the Shoalhaven Gorge, and Jones et al. (1993) reported *Nereites* trace fossils from this area in rocks now attributed to the Bumballa Formation. Both occurrences imply that the ocean floor at the time of deposition of these turbidites was at least partially oxygenated, rather than being anoxic.

#### Warbisco Shale (0bw on Fig. 2)

Graptolites of Late Ordovician age were first documented from the Goulburn-Marulan-Bungonia region by Naylor (1936), who provided brief descriptions and line drawings of Orthograptus quadrimucronatus and O. calcaratus tenuicornis. Although not specifically referring to Naylor's paper, VandenBerg and Cooper (1992) examined other specimens attributed to O. calcaratus tenuicornis and concluded that its presence in Australasia was doubtful. Sherrard (1943) listed a large number of graptolite species (none of which were described or figured) from localities in the Jerrawa district, east of Yass. She distinguished two horizons, one probably in the latter part of the Gisbornian (from three localities), and the other level (recognised at 30 localities) of definite Eastonian aspect. From the Goulburn-Marulan-Bungonia area, Sherwin (1972) briefly noted the occurrence of conodonts preserved on bedding planes in siliceous shales (now assigned to the Warbisco Shale) with graptolite faunas of Gisbornian and Eastonian ages.

The majority of graptolites identified from the Warbisco Shale on the Goulburn 1:100,000 mapsheet (Percival and Sherwin 2004) and Taralga 1:100,000 mapsheet (Percival and Sherwin 2005) are of Eastonian age. Similar fauna was collected from the Braidwood 1:100,000 mapsheet in the vicinity of Sally Trigonometric Station, about 7.5 km WSW of Tarago (Strusz and Nicoll 1973). The preservation of some specimens does not permit confident recognition of species necessary for precise age determinations, so the following faunal lists only include material that is distinctive or well preserved. The oldest species identified is Climacograptus tridentatus, indicative of a late Gisbornian (Gi2) age, from GR 767540 6181065. No species restricted to the earliest Eastonian (Ea1) zone were recognized. One assemblage from GR 765010 6169658 comprises long-ranging species that overlap in Ea2, such as Dicranograptus nicholsoni, D. hians, Dicellograptus sp., Cryptograptus cf. insectiformis, Diplacanthograptus spiniferus, Orthograptus cf. amplexicaulis, and O. ex gr. pageanus. Other graptolites of middle to late Eastonian (Ea2-4) age are widespread, including Dicellograptus species with the rhabdosome formed into a distinctive figure-8 shape (D. cf. caduceus), D. flexuosus, D. elegans, D. n. sp. cf. D. minor, D. gravis, Orthograptus ruedemanni?, Dicranograptus kirki, Pseudoclimacograptus? sp., Leptograptus eastonensis, Ensigraptus caudatus and Normalograptus tubuliferus. Williamson and Rickards (2006) described a similar fauna from weathered black shales now included in the Warbisco Formation at Ryrie Hill, 8 km SSE of Michelago (south of Canberra), to which they assigned an Eastonian 2-3 age, based on the presence of Leptograptus flaccidus cf. macer, L. ?flaccidus spinifer, Dicellograptus morrisi, D. cf. caduceus, Climacograptus [=Ensigraptus] caudatus, C. [=Normalograptus] tubuliferus, C. mohawkensis, Orthograptus quadrimucronatus, O. calcaratus calcaratus, O. c. ?priscus, O. c. cf. vulgatus, O. c. aff. tenuicornis, O. amplexicaulis pauperatus, O. a. intermedius and Glyptograptus daviesi. Graptolites found in the Warbisco Shale that are typical of (though not necessarily restricted to) the early Bolindian include Appendispinograptus longispinus, Dicellograptus cf. morrisi, Euclimacograptus ornatus, D. hastatus, Leptograptus sp. or Pleurograptus sp., Orthograptus cf. thorsteinssoni or O. fastigatus, O. quadrimucronatus and O. cf. amplexicaulis. The early Bolindian age of this association is confirmed by co-occurrence, e.g. at GR 765732 6151522 and GR 756841 6109803, of Styracograptus uncinatus, the zonal indicator species for Bo1 (although this is quite rare). This species was also noted at Ryrie Hill by Williamson and Rickards (2006), possibly from a different level to that yielding the middle Eastonian fauna. Very occasionally, e.g. at GR 758848 6128704, cherty silicified siltstone is present in the Warbisco Shale. Thin sections prepared of this lithology reveal proximal fragments of graptolites, identified (by L. Sherwin) as *Diplacanthograptus spiniferus* of Eastonian 2-4 age. Conodonts are very rare, generally only represented by simple coniforms, including a possible eobelodiniform element of *Belodina* sp.

### **Cabonne Group**

## Kenyu Formation (θcu on Fig. 2)

Percival et al. (2008) documented the conodonts Belodina compressa, Scabbardella cf. S. altipes, Drepanoistodus suberectus, Panderodus gracilis, Phragmodus Periodon aculeatus, undatus, Protopanderodus liripipus, Yaoxianognathus wrighti, and Yaoxianognathus sp. from an allochthonous limestone lens ( $\theta$ cul) towards the top of the Kenyu Formation. This fauna indicates a Late Ordovician (late Gisbornian to earliest Eastonian) age for the limestone. Also present in the insoluble residue were the acrotretide brachiopod Scaphelasma? sp., the discinide brachiopod Orbiculoidea sp., indeterminate large thick-shelled lingulide brachiopods, flat-spired gastropods and hyolithids.

# EARLY SILURIAN STRATIGRAPHY AND BIOSTRATIGRAPHY

#### Eurimbla Formation (Sxe on Fig. 2)

Two samples attributed to this formation (defined by Thomas and Pogson 2012) give conflicting ages (Percival 2001). Thin sections of dark grey-black siltstone, from a small road quarry at GR 662240 6202708 on the Boorowa 1:100,000 mapsheet, contain fragments of graptolites that resemble hairlike species of Monograptus s.l. comparable with mid-late Llandoverian forms (L. Sherwin, pers. comm.), together with very well-preserved spinose radiolaria, and a partially disaggregated sponge. This presumably represents the depositional age of the Eurimbla Formation. Another site nearby on the Gunnary Road yields clasts of translucent pale brownyellow chert in which conodonts (predominantly Paracordylodus gracilis, with a few associated Oepikodus evae) are abundant and well-preserved. These chert clasts therefore have an age equivalent to the lower part of the evae Conodont Zone (Early Ordovician, late Bendigonian to early Chewtonian), and are interpreted as having been reworked into the lower Silurian Eurimbla Formation.

## Jerrara Formation (Sxj on Fig. 2)

Naylor (1936) described several species of monograptids from what was then known as the

Jerrara Series near Bungonia, and subsequently (Naylor 1939) provided expanded faunal lists from this area. One locality on the Bungonia Road was resampled by Sherwin (1968) who reappraised the fauna, identifying *Streptograptus exiguus* and *Monograptus* cf. *M. nudus*, and assigning a late Llandoverian (*turriculatus* Zone) age.

#### EARLY SILURIAN TO EARLY DEVONIAN

## History of study of Yass Basin fossils

The Silurian to earliest Devonian rock succession in the Yass Basin contains arguably the best known and most intensively studied shallow water shelly faunas of this age in Eastern Australia. Fossil groups that are particularly well represented in the Yass Basin succession include trilobites, brachiopods, corals, conodonts and graptolites; other less conspicuous groups include stromatoporoids, molluscs (bivalves, gastropods, nautiloids), bryozoa, and algae. Relatively precise age constraints (particularly in the upper part of the succession) are provided by conodonts obtained from limestones that are interbedded with siltstones bearing abundant well-preserved graptolitic faunas.

The first documentation of fossils from the "Yass Plains" resulted from their discovery by the explorer Paul de Strzelecki, whose record of his journey in southeastern Australia included a description of a tabulate coral questionably referred to *Favosites gothlandicus* by Lonsdale (1845). Shortly thereafter, W.B. Clarke described the first trilobites from this area (Clarke 1848). Unfortunately, Lonsdale's specimens (though still extant in the Sedgwick Museum at Cambridge University, UK) bear only very generalised locality details, and Clarke's collection – the fossils from which had been described by de Koninck (1876-77, transl. 1898) – was destroyed in the Garden Palace fire in Sydney on September 22, 1882.

An important series of palaeontological investigations in the Yass Basin, particularly concerning trilobites and brachiopods, was undertaken between the 1870s and the early 1920s by Charles Jenkins, A.J. Shearsby, John Mitchell, Robert Etheridge Jr and Felix Ratte. The first three mentioned were self-taught amateur scientists: Robert Etheridge Jr was palaeontologist in the Geological Survey of NSW and subsequently Director of the Australian Museum. W.S. Dun, Etheridge's assistant curator at the Geological Survey (and later palaeontologist there), also participated in several papers. Jenkins (1879) illustrated (without description) several trilobites. Ratte (1887a, 1887b) contributed two papers describing several species. Etheridge and Mitchell (a local schoolteacher who later was head of Newcastle Technical College) had a productive collaboration describing the trilobite faunas of the Yass region, in a series of six major papers from 1892 to 1917 published in the *Proceedings of the Linnean Society of New South Wales*. Significant later trilobite studies revising and expanding these earlier works are those of Chatterton (1971), Chatterton and Campbell (1980), and Strusz (1980).

Pioneering work on the graptolites of the Yass Basin was carried out by T.S. Hall in 1903, but a detailed study of the faunas throughout the succession was not published for another 34 years. Kathleen Sherrard, initially with assistance from R.A. Keble, described a considerable number of Silurian graptolites, forming the basis for her subsequent recognition of several biostratigraphically significant assemblages (Sherrard and Keble 1937, Brown and Sherrard 1952). Many of the earlier identifications of Sherrard and co-workers have been systematically revised, initially by Jaeger (1967) and subsequently by Rickards and Wright (1999), establishing ties to the global standard graptolite zonation.

Study of the conodont faunas of the Yass Basin was part of a detailed Ph.D mapping project by A.G. Link in the late 1960s and early 1970s. Link (1971) reported initial results, followed by publication of the systematic descriptions of the faunas (Link and Druce 1972). Although based on the form-species concept prevalent at the time (prior to the establishment of multi-element taxonomy), this work was of great significance in establishing a rigorous biostratigraphic framework especially in the upper part of the succession. Subsequent analysis of the faunas (Simpson 1995) has revised the maximum age of the lower formations from Ludlovian to Wenlockian (see discussion later in this paper).

The history of research into Silurian brachiopods of the Yass Basin was recently reviewed by Strusz (2010b). The initial phase of systematic descriptions, commencing with Etheridge (1892b), Dun (1907), Mitchell and Dun (1920), Mitchell (1921, 1923) and Booker (1926), was followed in the 1940s by the studies of Johnston (1941), St Joseph (1942) and Brown (1949) who revised and synonymised several of Mitchell's (1923) species. Commencing in the 1980s, D.L. Strusz published descriptions of the Silurian brachiopods of the Canberra district, also recording identical species from the Yass Basin (Strusz 1984, 1985a). In a series of papers between 2002 and 2010, Strusz completed description and revision of all brachiopods represented in the Yass Basin.

Following the initial documentation of the diverse Silurian coral faunas by Lonsdale (1845) and de Koninck (1876), A.F. Foerste (1888) described a few rugosans (and trilobites) sent to his laboratory in the USA. Other early contributions on the rugosan faunas by R. Etheridge Jr (1881-1894, 1904c, 1913) and A.J. Shearsby (1905, 1906), and subsequently O.A. Jones (1932, 1936), were revised and expanded by Dorothy Hill (1940). Jones (1937) described favositid tabulates and collaborated with Hill to document the heliolitids (Jones and Hill 1940). Pickett and Jell (1974) and McLean (1974, 1976) have systematically revised some of the earlier identifications. Other generic reassignments have been made by Strusz and Munson (1997) for the rugosans, and Munson et al. (2000) for the tabulate corals and chaetetid sponges.

# Reinterpretation of the age of the Yass Basin sequence based on conodonts

Link and Druce (1972) recognised four conodont assemblages in rocks of the Yass Basin, the oldest Neoprioniodus excavatus fauna succeeded by the Spathognathodus sp cf. ranuliformis, Ancoradella ploeckensis-Kockelella variabilis, and Belodella triangularis-Polygnathoides siluricus faunas. They suggested correlations with the conodont zonation of the Carnic Alps (Austria) established by Walliser (1964). Thus the two older Yass Basin faunas were inferred by Link and Druce (1972) to correlate with the Zone of Ozarkodina crassa, of early Ludlovian age, although this zonal indicator species was not recognised at Yass. The two younger assemblages contained the zonal indicator conodont species A. ploeckensis and P. siluricus, respectively, providing precise correlation with international biostratigraphic zonations. Graptolite faunas were consistent with a late Ludlovian to latest Pridolian age for the upper part of the succession, overlying the limestone containing siluricus Zone conodonts.

At the time of publication of Link and Druce's research, conodont taxonomy was just commencing a fundamental revolution which would see the elimination of single-element species nomenclature in favour of a multielement apparatus-based species concept. Link and Druce (1972) was also a pioneering work, in that there was no previous local Silurian biostratigraphic zonation using conodonts to correlate with. Link's mapping and stratigraphy was (with some minor revisions in nomenclature) sufficiently rigorous to be widely accepted to the present day. Not until the revision by Simpson (1995) of Australian Silurian biostratigraphy was a reassessment of the Link and Druce conodont faunas undertaken (Table 1).

Yass Basin conodont identifications of Link and Druce (1972)	Revised and multielement identifications (based on Simpson and Talent 1995)
Acodus curvatus	Walliserodus curvatus
Ancoradella ploeckensis	Ancoradella ploeckensis
Belodella devonica	Belodella silurica
Cordylodus? dubius	Coryssognathus dubius [Sc element]
Coryssognathus dentatus	Coryssognathus dubius [Pa element]
Distomodus curvatus	Coryssognathus dubius [Pb, Pc]
Hindeodella equidentata	Wurmiella excavata
Icriodus woschmidti	possibly I. woschmidti hesperius
Kockelella variabilis	Kockelella variabilis variabilis & K. variabilis ichnusae S and C 1998
Ligonodina elegans	Oulodus elegans
Ligonodina salopia	Kockelella variabilis [Sc element]
Ligonodina silurica	Kockelella variabilis
Lonchodina detorta	
Lonchodina greilingi	Kockelella variabilis [Sb element]
Lonchodina walliseri	Pseudolonchodina fluegeli? or
	Oulodus elegans
Neoprioniodus bicurvatoides	
Neoprioniodus bicurvatus	Ozarkodina confluens
Neoprioniodus bicurvatus Neoprioniodus excavatus	Wurmiella excavata
1	
Neoprioriodus latidentatus	Anoonadalla planskamia EM -1
Neoprioniodus multiformis	Ancoradella ploeckensis [M element]? or
	Kockelella variabilis [M element]
Oneotodus? beckmanni	Pseudooneotodus beckmanni
Ozarkodina crassa	
Ozarkodina denckmanni	
Ozarkodina gaertneri	Ancoradella ploeckensis [Pb element]?
Ozarkodina media	Wurmiella excavata
Ozarkodina ortus	
Ozarkodina typica	Ozarkodina confluens
Ozarkodina ziegleri aequalis	
Ozarkodina cf. O. ziegleri tenuiramea	
Ozarkodina cf. O. ziegleri ziegleri	Kockelella variabilis [Pb element]
Ozarkodina sp.	
Panderodus gracilis	Panderodus unicostatus
Panderodus panderi	Panderodus recurvatus
Panderodus simplex	Panderodus unicostatus
Panderodus unicostatus serratus	Panderodus serratus
Panderodus unicostatus unicostatus	Panderodus unicostatus
Plectospathodus extensus s.l.	Wurmiella excavata
Plectospathodus extensus lacertosus	
Plectospathodus flexuosus	Ozarkodina confluens
Polygnathoides emarginatus	
Polygnathoides siluricus	Polygnathoides siluricus
Scolopodus diplicatus	
	Kockelella absidata sardoa S and C 1999
Spathognathodus fundamentatus	
Spathognathodus inclinatus inclinatus	Wurmiella excavata
Spathognathodus primus	Ozarkodina confluens
Spathognathodus cf. S. ranuliformis	Kockelella ranuliformis
Spathognathodus remscheidensis	Zieglerodina remscheidensis
S. cf. S. steinhornensis eosteinhornensis	Oz. remscheidensis eosteinhornensis
Synprioniodina silurica	Ancoradella ploeckensis [M element]?
Trichonodella excavata	Wurmiella excavata
Trichonodella inconstans	Kockelella variabilis [Sa element]
Trichonodella symmetrica	Ozarkodina confluens
Trichonodella trichonodelloides	Aspelundia? fluegeli

Table 1 Revised identifications of those conodonts originally described from the Yass Basin using form-species nomenclature by Link and Druce (1972).

[Note: species not italicised in first column have no revised equivalent in second column] S and C 1998 = Serpagli and Corradini 1998 S and C 1999 = Serpagli and Corradini 1999

Wurmiella excavata (Branson and Mehl, 1933), previously known as Ozarkodina excavata, and recognised by Link and Druce (1972) as the form species Neoprioniodus excavatus, dominates the oldest assemblage. This is a prolific, easily recognised and long ranging multielement species distributed world-wide in the Silurian and Early Devonian. Although long presumed to occur no earlier than the late Wenlockian, it is now widely identified in strata of Telychian (late Llandoverian) age. Link and Druce identified a few specimens of W. excavata in the Cliftonwood Limestone Member (of the Yass Formation) and the lower part of the Euralie Limestone Member (now assigned to the Yanawe Formation). Additional material of W. excavata was found in allochthonous limestones in the older Hawkins Volcanics (Fig. 3c-g) as a result of sampling undertaken during the Goulburn mapping program by the GSNSW (Thomas and Pogson 2012). However, due to its extended range, W. excavata is of no use as a zonal indicator, and other species must be sought to constrain the age of inception of deposition in the Yass Basin.

The characteristic form of the second of Link and Druce's conodont faunas, Spathognathodus sp. cf. S. ranuliformis, is compared with a species which is more restricted stratigraphically than W. excavata. Now referred to in multi-element nomenclature as Kockelella ranuliformis (Walliser, 1964), this species typically occurs in the eponymous ranuliformis Zone of lower to mid-Sheinwoodian age, but first appears in the underlying Pterospathodus amorphognathoides Zone (late Telychian to earliest Sheinwoodian) that spans the Llandovery-Wenlock boundary. Its local upper limit was placed by Bischoff (1987) within the K. amsdeni to K. variabilis zones (late Sheinwoodian to mid-Homerian, or about mid-Wenlockian). In a detailed evaluation of lineages in Kockelella species, Serpagli and Corradini (1999) came to a similar conclusion, noting the first appearance of K. ranuliformis in the mid-Telychian Pterospathodus celloni Zone, and placing its last appearance near the top of the Ozarkodina sagitta rhenana Zone, in the latest Sheinwoodian. Previously published Australian records of K. ranuliformis occurring in mid-Ludlow strata (base of siluricus Zone - cf. Link and Druce 1972, Simpson et al. 1993, Simpson and Talent 1995) are probably incorrect, and refer to aberrant specimens of the somewhat similar species Ozarkodina crispa (A. Simpson pers. comm. May 2006). There is some uncertainty in the identification (apparent from the cf.) of the Link and Druce species from Yass, but Simpson (1995) believed this corresponded to a late form of K. ranuliformis. Hence the age of the

Euralie Limestone Member of the Yanawe Formation (immediately below the Silverdale Formation) that contains this second conodont fauna is most likely no younger than mid-Wenlockian, not mid-Ludlovian as shown by Simpson (1995: text-fig. 2). We have now identified *K. ranuliformis* in allochthonous limestone blocks in the Hawkins Volcanics, towards the base of the Yass Basin succession (Fig. 3a-b).

This reassessment has significant age connotations for older units of the Yass Basin succession beneath the Yanawe Formation. The Hawkins Volcanics (in which K. ranuliformis is known to occur), Yass Formation and Laidlaw Volcanics most likely range in age from early to mid-Wenlockian (early Sheinwoodian to mid Homerian). The Yanawe Formation and the lower half of the Silverdale Formation, up to the middle of the Bowspring Limestone Member, probably span the mid-Wenlockian to early Ludlovian (mid Homerian to late Gorstian) interval. Units assigned to the A. ploeckensis Zone, of latest Gorstian to early Ludfordian age, include the upper Bowspring Limestone Member, the Barrandella Shale Member and lower Hume Limestone Member of the Silverdale Formation. The P. siluricus Zone extends through the upper Hume Limestone Member, lower Black Bog Shale and Yarwood Siltstone Member. Age dating of the overlying Yass Basin succession (upper Black Bog Shale, Rosebank Shale, and Cowridge Siltstone) is well-constrained by late Ludlovian and Pridolian graptolites. Our current knowledge of Yass Basin biostratigraphy, summarised in Strusz (2010b: fig. 1), demonstrates that this re-evaluation of the age, particularly of the oldest units, has doubled the estimated duration of sedimentation in the Yass Basin from about 5 Ma (at the time of Link and Druce's study) to approximately 10 Ma.

#### **Douro Group**

<u>Goobarragandra Volcanics</u> (Sdn on Fig. 2)

Isolated limestone pods (Sdnl) occurring within the Goobarragandra Volcanics in the Talmo-Galong district have been assigned a Silurian (most likely Wenlockian - Ludlovian) age on the basis of macrofauna, identified by Sherwin (1968) as including the corals Aphyllum lonsdalei, Tryplasma daintreei, halysitids (possibly Heliolites sp., Acanthohalysites australis), Striatopora sp. and pentamerid brachiopods (cf. Kirkidium). Attempts to increase the precision of this age determination during GSNSW mapping of the Yass 1:100,000 sheet were unsuccessful as conodont yields were extremely low, with only non-diagnostic coniform elements (Panderodus gibber?, and Panderodus unicostatus or P. gracilis) and one valve of the lingulide brachiopod Paterula sp. being recovered.



Figure 3. a-b, *Kockelella ranuliformis* (Walliser, 1964) from sample C2045, a, Pa element, MMMC5071, upper view (IY312-001); b, Pb element, MMMC5072, inner-lateral view (IY312-002). c-g, *Wurmiella excavata* (Branson and Mehl, 1933); c, Pb element, MMMC5073, from sample C2045, inner-lateral view (IY312-003); d-e, Pa elements from sample C2063, d, MMMC5074, outer-lateral view (IY312-004), e, MMMC5075, inner-lateral view (IY312-006); f, Sa element, MMMC5076, from sample C2063, upper-posterior view (IY312-005); g, Sc element, MMMC5077, from sample C2051, inner-lateral view (IY312-013). h-l, *Panderodus greenlandensis* Armstrong, 1990. h, Sd element, MMMC5078, from sample C2063, outer-lateral view (IY312-010); i, Sc element, MMMC5079, from sample C1859, outer-lateral view (IY312-015); j, Sa element, MMMC5080, from sample C2051, posterior view (IY312-016); k, P element, MMMC5081, from sample C2063, outer-lateral view (IY312-017). m-n, *Panderodus* sp. A of Wang and Aldridge, 2010; m, falciform element, MMMC5083, from sample C2025, outer-lateral view (IY312-014); n, MMMC5084, from sample C2051, outer-lateral view (IY312-018). o, *Panderodus panderi* (Stauffer, 1940); falciform element, MMMC5085, from sample C2063, outer-lateral view (IY312-007). All from limestone blocks in the Hawkins Volcanics. Scale bar 100 µm.

Hawkins Volcanics (Sdh, Sdhl, Sdhs on Fig. 2)

Sherwin and Strusz (2002) re-evaluated a graptolite specimen found in mudstones within the lower Hawkins Volcanics, determining it to be Pristiograptus ex. gr. meneghini. A comparable species Pristiograptus sp. cf. P. meneghini, described by Rickards et al. (1995) from the lower Panuara Formation in the Quarry Creek district, west of Orange, was assigned an age of "middle Wenlock, possibly in the range of rigidus to linnarssoni (=flexilis) zones" equating to the middle to upper Sheinwoodian. The age of the top of the Hawkins Volcanics is constrained by conodonts from the Euralie Limestone Member (of the overlying Yanawe Formation) that are most likely to be no younger than latest Sheinwoodian, or mid-Wenlockian (see preceding discussion on age of the Yass Basin sequence).

Biostratigraphically significant conodonts were recovered from several limestone blocks in the lower Hawkins Volcanics during GSNSW mapping of the Boorowa and Gunning 1:100,000 mapsheets. Most useful of these are Kockelella ranuliformis (Fig. 3a-b) which extends from the Pterospathodus celloni conodont Zone (late Llandoverian) through its eponymous Zone to the succeeding Ozarkodina sagitta rhenana conodont Zone (early Wenlockian) in Europe and Greenland (Serpagli and Corradini 1999), and Panderodus greenlandensis Armstrong, 1990 (Fig. 3h-l) which in the Boree Creek area (near Orange) ranges from the uppermost Pterospathodus amorphognathoides Zone into the lower part of the succeeding K. ranuliformis Zone in the early Wenlockian (Cockle 1999). Although these two species do not co-occur in any of the samples examined, the overlap in their ranges in the early Wenlockian supports this as the maximum age of the lower Hawkins Volcanics. Long ranging conodonts identified in limestones within the Hawkins Volcanics on the Boorowa mapsheet (Percival 2001) include Wurmiella excavata (Fig. 3c-g) and other species of Panderodus (Fig. 3m-o).

Macrofossils from conodont sample C1858 on the Boorowa mapsheet (Percival 2001) include the tabulate coral *Cladopora seriatopora*, together with a new species of the stromatoporoid *Labechia* and large indeterminate strophomenide brachiopods. Occurring with *Panderodus greenlandensis* on the Gunning mapsheet (Percival and Sherwin 2003) are macrofossils including pentameride brachiopods (possibly *Kirkidium*) and a large solitary rugose coral.

The Hanaminno Limestone, a unit of very limited extent on the Boorowa 1:100,000 mapsheet (exposed in a creek east of Meringullalong locality at GR 668080 6193016, about 11 km NE of Boorowa and 13.5 km south of Frogmore), was formally defined in Thomas and Pogson (2012) on the basis of a single well-preserved Pa element attributed to the conodont irregularis Mostler, Astropentagnathus 1967. recovered from the residue of GSNSW conodont sample C1862 (Percival 2001). This identification supported a late Llandovery age for this limestone, distinguishing it from allochthonous limestone blocks (containing an early to middle Wenlock conodont fauna) assigned to the Hawkins Volcanics which are exposed in the nearby vicinity, although stratigraphic relationships in the area are obscured by alluvial deposits. However, both the original identification and the age inference were incorrect, and this conodont (Fig. 4a-b) is now regarded as a Pa element of Kockelella, most likely close to K. variabilis Walliser, 1957 (Peep Männik, pers. comm. 2016). In the sample it was associated with three elements of Panderodus sp. nov. (Fig. 6a). These conodonts are described in the Appendix to the present paper.

The age implied by the presence of *K*. cf. *K*. *variabilis* is certainly no older than Wenlock, possibly similar to that of the fauna in the Hawkins Volcanics, and removes the rationale of naming the Hanaminno Limestone as a separate, older, stratigraphic unit. We therefore recommend that further usage of this name be abandoned.

Sherrard (1952) described the gastropods *Euomphalopterus* cf. *E. alatus subundulatus* and *Temnospira monilis*, together with a new species of bivalve *Cosmogoniophora sinuosa*, from a locality known as "Vallance's Hill", about 2.5 km due east of the village of Murrumbateman, and from near Nanima Trig on strike approximately 3 km southeast, in sandstone within an area now mapped as Hawkins Volcanics. These shells (identifications of which are in need of revision) are associated with a brachiopod referred to *Howellella* cf. *elegans*, and a fragmentary echinoid (Philip 1963).

Bango Limestone Member (Sdhb on Fig. 2)

Common on weathered surfaces in the Bango Quarry is a halysitid coral that Brown (1941) identified as *Acanthohalysites pycnoblastoides*. However, Byrnes (in Pickett 1982) considered it closer to a species group now synonymised with *Falscicatenipora chillagoensis*. Pervasive recrystallisation of the limestone hinders a precise species determination. The tabulate coral fauna is assigned to the Dripstone Assemblage of Wenlockian to basal Ludlovian age (Munson et al. 2000). Conodont yields from the recrystallised limestone are extremely low, with only non-diagnostic coniform elements recovered. Glen Bower Formation (Sdg, Sdgc on Fig. 2)

Rugose corals from the Glen Bower Formation, described by Hill (1940), include Hercophyllum shearsbyi – now Phaulactis shearsbyi - and Entelophyllum latum. Tabulate corals listed by Munson et al. (2000) as occurring in the Glen Bower Formation (based on an unpublished study by Byrnes 1972) include Desmidopora multitabulata, D. sp., Laceripora sp., Favosites allani, F. gothlandicus, F. lichenaroides, F. regularis, F. yassensis, Cladopora seriatopora, Parastriatopora coreanica, Pseudoplasmopora heliolitoides, Propora conferta, Heliolites daintreei, Coenites juniperinus, C. pinaxoides, Alveolites spp, Syringopora spp, and Syringoporinus cf. tonkinensis. These forms are typical of the Hattons Corner Assemblage, as interpreted by Strusz and Munson (1997) and Munson et al. (2000), who correlated the Glen Bower Formation with the Cliftonwood Limestone Member of the Yass Basin.

In redescribing the brachiopod *Atrypoidea* (*Atrypoidea*) *australis*, Strusz (2007a) illustrated one specimen from the Glen Bower Formation at Glenbower, and listed several others in the Australian Museum collection that had been obtained in the Boambolo area, southeast of Yass.

Nautiloids *Actinoceras* and *Ormoceras* have been recognized in this formation by Teichert and Glenister (1952) but remain undescribed. From probable Glen Bower Formation at Forest Creek in the Boambolo district, Sherrard (1960) recorded the bivalves *Cyrtodonta lissa*, *Grammysia compressa*, *Paracyclas orbiculata*, *Grammysioidea declivis* and *Goniophora* sp.

Conodonts identified from the middle part of the Glen Bower Formation were reported by Feary (1986) as Ozarkodina excavata (now Wurmiella excavata), Panderodus sp. and a single element of Pelekysgnathus dubius (now Coryssognathus dubius). These species occur in what Feary (1986) termed the upper Glen Bower Formation (equating to the Connell Member of the current terminology - Thomas and Pogson 2012) together with Kockelella ranuliformis. As discussed earlier, K. ranuliformis first appears locally in the Pterospathodus amorphognathoides Zone (late Telvchian to earliest Sheinwoodian) and according to Bischoff (1987) it ranges into the K. amsdeni to K. variabilis zones (late Sheinwoodian, or early Wenlockian), although Serpagli and Corradini (1999) record its last appearance in European successions as near the top of the Ozarkodina sagitta rhenana Zone (latest Sheinwoodian). Hence the Connell Member is most likely no younger than early Wenlockian (latest Sheinwoodian) in age.

<u>Yass Formation</u> (Sdy on Fig. 2)

Most fossils described from the Yass Formation have come from the Cliftonwood Limestone Member (see below). The fauna listed here is from the undifferentiated Yass Formation.

Strusz (1984, 2005a, 2007a, 2009, 2010a) described the brachiopods *Atrypa* (*Atrypa*) cf. *A. dzwinogrodensis*, *Atrypina* (*Atrypina*) cf. *A. latesinuata*, *Atrypoidea* (*Atrypoidea*) *australis*, *Agarhyncha australe*, *Hedeina bruntoni*, *Spirinella caecistriata* and *Tuvaerhynchus*? sp. from the Yass Formation. The '*Striispirifer*'–*Spirinella* Community to which this fauna was assigned by Strusz and Garratt (1999) should now be referred to as the *Hedeina–Spirinella* Community; according to their interpretation this fauna inhabited subtidal (to locally intertidal) depths generally consistent with Benthic Assemblage (BA) 3.

Bivalves described by Sherrard (1960) from the "Yass Series at Yass" include *Rhombopteria laminosa*, Orthonota sp., Ctenodonta (Tancrediopsis) victoriae, Grammysia compressa, Actinopterella minuta, A. formosa, Paracyclas orbiculata, and Goniophora sp.

Cliftonwood Limestone Member (Sdyc on Fig. 2)

Brachiopods (*Spirinella caecistriata*) from this unit were first described by Johnston (1941). Strusz (1985b, 2002, 2003, 2007a, 2007b, 2010a) described the entire brachiopod fauna, including *Atrypina (Atrypina)* cf. *A. latesinuata, Spirigerina mitchelli, Coelospira cavata, Navispira? bicarinata, Epelidoaegiria minuta chilidifera, Morinorhynchus shearsbyi*, and *Salopina mediocostata.* 

McLean (1976) listed rugose corals from the Cliftonwood Limestone Member as *Phaulactis shearsbyi*, *Holmophyllum multiseptatum*, *Rhizophyllum interpunctatum* and *R. robustum*. Tabulate corals recorded by Munson et al. (2000) include *Heliolites* sp., *Alveolites piriformalis*, *A.* sp., *Coenites pinaxoides*, *Syringopora* sp. and *Aulopora* sp.

Chapman (1909) described the ostracod *Leperditia shearsbii* from this unit.

#### <u>Yanawe Formation (Sdw on Fig. 2)</u>

Rugose corals recorded from the Euralie Limestone Member of the Yanawe Formation by McLean (1976) are *Phaulactis shearsbyi* and *Tryplasma lonsdalei* [now assigned to *Aphyllum*]. *Heliolites* sp. is the only tabulate coral recognised in this unit, according to Munson et al. (2000). Link and Druce (1972) noted the presence of the stromatoporoids *Anostylostroma*, *Intexodictyon*, *Clathrodictyon*, *Hermatostroma* and *Stromatopora typica*, none of which have been described or illustrated from this level.

Link and Druce (1972) also list several species of corals as occurring in the overlying Gums Road Limestone Member of the Yanawe Formation, although again only *Heliolites* sp. was recorded from this unit by Munson et al. (2000) in their survey of all tabulate coral species present in the Silurian of Australia.

#### **Hattons Corner Group**

#### Silverdale Formation (Shs on Fig. 2)

The *Ancoradella ploeckensis* conodont Zone spans the upper Bowspring Limestone Member, the Barrandella Shale Member and the lower Hume Limestone Member (Link and Druce 1972), indicating a latest Gorstian to early Ludfordian age for much of the Silverdale Formation (using the timescale of Strusz 2007c). The upper Hume Limestone Member contains conodonts of the ensuing *Polygnathoides siluricus* Zone, of mid to late Ludfordian age (late Ludlovian).

The dendroid graptoloid *Dictyonema delicatulum barnbyensis*, described from the Silverdale Formation by Rickards and Wright (1999), is otherwise known only from the Barnby Hills Shale near Neurea (SSW of Wellington in central west NSW), where it is associated with a late Ludlovian (*inexpectatus/kozlowskii* zones) graptolite assemblage (Rickards and Wright 1997).

Brachiopods from the Silverdale Formation described by Strusz (2002, 2003, 2007a, 2007b, 2010a) include Atrypa (Atrypa) cf. A. dzwinogrodensis, Atrypoidea (Atrypoidea) australis, Dolerorthis exatripalude, Mesoleptostrophia (Mesoleptostrophia) quadrata and Morinorhynchus oepiki [the latter two species restricted to the basal part of the formation], Spirinella caecistriata, Nanattegia yassensis, and possibly Navispira? bicarinata.

## Bowspring Limestone Member (Shsb on Fig. 2)

Conodonts of the *Ancoradella ploeckensis* Zone make their initial appearance in the upper part of the Bowspring Limestone Member (Link and Druce 1972), indicating a latest Gorstian (early Ludlovian) age for this level.

The brachiopod fauna of the Bowspring Limestone Member is not as diverse as in other more shaly units of the Yass Basin succession, but one particularly distinctive form – the large pentameride *Aliconchidium yassi*, described by St Joseph (1942) and Boucot et al. (1969) – is restricted to this limestone member. Other brachiopods (described by

Strusz 2005b, 2007a, 2010a) include *Atrypa* (*Atrypa*) cf. *A. dzwinogrodensis*, *Spirinella caecistriata* and *Conchidium* cf. *C. hospes*. The presence of large pentamerides in the Bowspring Limestone Member (and their absence from the remainder of the Yass Basin succession) supports assignment of this fauna to the Pentamerinid Community that was characteristic of a rough water BA3 environment (Strusz and Garratt 1999).

Birkhead (1978) described stromatoporoids from the Bowspring Limestone Member including *Anostylostroma conjugatum*, *A. furcatum*, *Intexodictyon* cf. *I. perplexum*, *Parallelostroma maestermyrense*, and the new species *Plexodicyon hattonense*. An attungaiid sponge (unnamed new genus and species, known from only one specimen) was described by Pickett (1969) from this level at Silverdale.

Following the important contribution by Hill (1940) describing the rugose coral fauna, McLean (1974) redescribed *Yassia enormis*, and McLean (1976) listed all rugose corals known from the Bowspring Limestone Member, including *Phaulactis shearsbyi*, *Entelophyllum yassense*, *Zelolasma? praecox*, *Toquimaphyllum spongophylloides*, *T*.? *shearsbii*, *Yassia enormis*, *Stylopleura liliiformis*, *Pycnostylus dendroides*, *Aphyllum lonsdalei*, *Cystiphyllum* sp. cf. *bohemicum*, and *Holmophyllum colligatum*.

Favositid tabulate corals described (by Walkom 1912, and Jones 1937) from the Bowspring Limestone Member at Hattons Corner include *Favosites* gothlandicus, *F. triporus*, *F. richardsi*, *F. regularis*, *F. libratus* and possibly *F. allani*. The heliolitid fauna (Dun 1927; revised by Jones and Hill 1940) comprises *Heliolites daintreei*, *H.* sp., *Pseudoplasmopora* heliolitoides, and Propora conferta. Coenites sp. is also present. These species lists include synonymies noted by Munson et al. (2000:54).

#### Barrandella Shale Member (Shsr on Fig. 2)

Strusz (2002, 2003, 2005b, 2007a, 2007b, 2009, 2010a) completely revised the brachiopod fauna of the Barrandella Shale Member and documented several new species; forms described include Atrypa (Atrypa) cf. A. dzwinogrodensis, Atrypoidea (Atrypoidea) australis, Nucleospira paula, Ascanigypa glabra, Barrandina wilkinsoni, Clorinda minor, Dolerorthis exatripalude, ambocoeliinae? gen. et sp. indet., Endospirifer anxius, Nanattegia vassensis, Salopina mediocostata, Leptaena compitalis, Mesopholidostrophia bendeninensis, Epelidoaegiria minuta chilidifera, Morinorhynchus oepiki and Tuvaerhynchus? sp.

Tabulate corals described or recorded from this unit (by Walkom 1912; Etheridge 1921; Jones 1927, 1937; Jones and Hill 1940), at Hattons Corner on the Yass River, include *Favosites gothlandicus*, *F. triporus*, *F. richardsi*, *F. regularis*, *F. libratus* and *F. allani*, *Hattonia etheridgei* (redescribed by Pickett and Jell 1974), *Heliolites daintreei*, *Alveolites piriformalis*, *Alveolites* sp., *Coenites* sp., *Syringopora* sp. and *Aulopora* sp.

The Barrandella Shale Member contains the greatest diversity of rugose corals in the Yass Basin succession, most of which were described by Etheridge (1890a, 1891, 1894, 1907) and Hill (1940). Species listed by McLean (1976) as occurring in this unit [with generic reassignments following Munson et al. (2000)], include Entelophyllum yassense, Idiophyllum patulum, Zelolasma? praecox (redescribed by McLean 1976), Phaulactis shearsbyi, Toquimaphyllum spongophylloides, T.? shearsbii, Stylopleura liliiformis, Mucophyllum crateroides, Pvcnostvlus congregationis, Р. dendroides. Aphyllum lonsdalei, A. delicatulum, Tryplasma derrengullenense, Cystiphyllum sp., Rhizophyllum interpunctatum, R. vassense, and R. brachiatum (described by McLean 1976).

Etheridge (1897) described the only known example of a polyplacophoran (chiton) in the Silurian of NSW, that he named *Chelodes calceoloides*, from this level. The type specimens of *C. calceoloides* were refigured by Hoare and Farrell (2004). The nautiloid *Ophioceras giblini* described by Chapman (1934) probably comes from the Barrandella Shale Member, according to Strusz (1996:104).

Bryozoa documented from this unit include the new species *Penniretepora lobata* and *Pesnastylus humei* of Crockford (1941), and *Fenestella yassensis* and *Heterotrypa humensis* described by Ross (1961).

The crinoids *Lecanocrinus breviarticulatus*, described by Chapman (1934), and *Pisocrinus yassensis*, described by Etheridge (1904b), also occur in this member. Unfortunately, the type material of both taxa was unable to be located for this review.

Strusz and Garratt (1999) selected the fauna of the Barrandella Shale Member to represent their *Barrandina–Atrypoidea–Spirinella* Community that lived in a moderately deep water BA3-4 environment.

### Hume Limestone Member (Shsh on Fig. 2)

The fauna of the Hume Limestone Member is dominated by framework-building organisms such as corals, stromatoporoids and sponges, representative of the widespread *Favosites*-massive stromatoporoid Community that inhabited high energy environments

in tidal to high subtidal water depths of Benthic Assemblages 2-3, most likely BA3 (Strusz and Garratt 1999). Tabulate corals described from this unit include Favosites regularis, heliolitids (documented by Dun 1927 and revised by Jones and Hill 1940) including Pseudoplasmopora heliolitoides, Propora conferta, Heliolites daintreei and Heliolites sp., and the alveolitines Alveolites piriformalis, Alveolites sp. and Coenites sp.; Hattonia etheridgei illustrated by Picket and Jell (1974) probably came from this level. Hill (1940) documented the rugose coral fauna, though many of these species have subsequently been reassigned to other genera (see Strusz and Munson 1997). Rugose corals listed by McLean (1976) [generic attributions revised by Munson et al. 2000] include Phaulactis shearsbyi, Entelophyllum vassense, Idiophyllum patulum, Zenophila walli, Toquimaphyllum spongophylloides, Mucophyllum crateroides, and Aphyllum lonsdalei.

The stromatoporoid fauna described by Birkhead (1976) from the Hume Limestone Member includes *Plumatalinia balticivaga*, *P. densa*, *Rosenella dentata*, *Clathrodictyon delicatulum*, *C. tenuis*, *Actinodictyon keelei*, *Picnodictyon densum*, *Diplostroma yavorskyi*, *Schistodictyon conjugatum*, and *Parallelostroma maestermyrense*. Pickett (1969) described the sponge *Astylospongia radiata* from shales immediately above the Hume Limestone Member at Hattons Corner, although the exact stratigraphic horizon is uncertain.

Bryozoa from either this unit or the underlying Barrandella Shale Member include *Cheilotrypa* sp. A, described by Ross (1961), and an undescribed *Fistulipora*.

Brachiopods are rare in the Hume Limestone Member, relative to the remainder of the Yass Basin succession; only *Reticulatrypa pulchra*, redescribed by Strusz (2007a), possibly comes from this level – though that record is based on a locality description provided by Mitchell and Dun (1920) in the original description and has not been able to be corroborated. This species is certainly common in the overlying Black Bog Shale.

*Tentaculites ornatus*, described by Sherrard (1967) from limestone at Hattons Corner, comes from the Hume Limestone Member.

## Black Bog Shale (Shb on Fig. 2)

Brachiopods are abundant and diverse within the Black Bog Shale. Many of the species listed here, described or revised by Strusz (2002, 2003, 2007a, 2007b, 2009, 2010a), are also present in the Yarwood Siltstone Member but some are confined to levels in the Black Bog Shale below that unit. The fauna includes *Atrypa* (*Atrypa*) cf.

A. dzwinogrodensis [possibly present in the basal few metres of this unit], Reticulatrypa pulchra, Atrypina (Atrypina) cf. A. latesinuata, Gracianella (Gracianella) kausi yassensis, Spirinella caecistriata, Spirigerina mitchelli, Atrypoidea (Atrypoidea) australis, Nucleospira paula, Coelospira cavata, compitalis, Desistrophia Leptaena papilio, Mesopholidostrophia bendeninensis, Endospirifer anxius, Epelidoaegiria minuta minuta, Hedeina bruntoni, Janius bowningensis, ambocoeliinae? gen. et sp. indet., Morinorhynchus oepiki, Nanattegia yassensis, Skenidioides thrinax, Isorthis (Arcualla) salicipontis [lower part, below Yarwood Siltstone Member], Miniprokopia sp. [below Yarwood Siltstone Member], Dicoelosia cf. D. johnsoni, Salopina mediocostata, Salopina pusilla, Talentella yassensis and Tuvaerhynchus? sp.

Ross (1961) described the bryozoan *Calopora hattonensis* from this unit.

From the upper part of the Black Bog Shale, above the Yarwood Siltstone Member, Rickards and Wright (1999) described a diverse dendroid and monograptid graptolite fauna consisting of *Dictyonema elegans*, *Dendrograptus* sp., *Pristiograptus dubius*, *P. shearsbyi*, *Linograptus posthumus posthumus*, *L. posthumus introversus*, *Bohemograptus bohemicus tenuis*, *B. praecornutus*, and *B. paracornutus*. Age of this fauna is, according to Rickards and Wright, equivalent to the late Ludlovian *praecornutus* biozone, and may potentially extend into the succeeding *cornutus* biozone in the top 2-3 m of the formation. Strusz (2010b) correlated these zones with the middle Ludfordian (middle to late Ludlovian).

Recently described from the Black Bog Shale is the new taxon *Porosothyone picketti*, the earliestknown holothurian body fossil (Jell 2010).

Probably also from this formation are bivalves described by Sherrard (1960), occurring on graptolitebearing slabs; species recorded include *Actinopterella minuta*, *Pteronitella rugosa* and *Cardiola* (*Slava*) *fibrosa*.

## Yarwood Siltstone Member (Shby on Fig. 2)

Some of the first fossils to be described from the Yass Basin came from the Yarwood Siltstone Member (initially termed the "Lower Trilobite Bed"), and included trilobites documented in a series of papers over two decades by Mitchell (1887, 1920) and Etheridge and Mitchell (1890, 1892, 1893, 1897, 1916, 1917). Revision of these faunas commenced fifty years later and continued for a further quartercentury (Chatterton 1971; Chatterton and Perry 1979; Chatterton and Campbell 1980; Strusz 1980; Thomas 1981; Adrain and Chatterton 1996). The

fauna as currently recognised was listed by D. Holloway (in Pickett et al. 2000) and includes the following: Australoscutellum longispinifex, Batocara bowningi, B. etheridgei?, B. mitchelli, B. robustum, B. rothwellae, Ceratocephala bowningensis, C. phalaenocephala, C. vogdesi, Crotalocephalus? silverdalensis, Decoroproteus sculptus, C?australis, Dudleyaspis bowningensis, Diacanthaspis (Acanthalomina) parvissima, Japonoscutellum jenkinsi, Prantlia yassensis, Scharyia ritchei, Scotoharpes trinucleoides, Sphaerexochus lorum, Staurocephalus mitchelli, and Tropidocoryphe rattei [reassigned to the new genus Cirriticeps by Holloway (2013)]. To this list can be added Cyphaspis horani, according to Adrain and Chatterton (1996).

The brachiopod fauna is equally diverse. A few species were originally described by Mitchell (1921), but the entire fauna has since been fully documented by Strusz (2002, 2003, 2005b, 2007a, 2009, 2010a) who formally named several species that remained unpublished from the Ph.D thesis of Kemezys (1967). The fauna comprises Barrandina wilkinsoni, Reticulatrypa pulchra, Atrypina (Atrypina) cf. A. latesinuata, Gracianella (G.) kausi vassensis, Gracianella (Sublepida)? sp., Atrypoidea (A.) australis, Leptaena compitalis, Desistrophia papilio, Endospirifer anxius, Mesopholidostrophia bendeninensis, Epelidoaegiria minuta minuta, Janius bowningensis, Hedeina bruntoni, Nanattegia vassensis, Spirinella caecistriata, Strophochonetes kemezysi, Morinorhynchus oepiki, Skenidioides thrinax, Dolerorthis exatripalude, Dicoelosia cf. D. johnsoni, Salopina mediocostata, Salopina pusilla, Talentella yassensis and Tuvaerhynchus? sp.

McLean (1976) recorded and redescribed only one rugose coral from the Yarwood Siltstone Member, *Entelophyllum yassense patulum*, now referred to *Idiophyllum patulum* according to Munson et al. (2000). However, Strusz and Garratt (1999) listed a more diverse coral fauna including *Zenophila walli*, *Phaulactis shearsbyi*, *Tryplasma derrengullenense?*, *Mucophyllum* sp. and an unnamed sheet-like alveolitid. Probably from this level (according to Hill 1941:table B) came the specimen of the tabulate coral "*Pleurodictyum*" *problematicum* recorded by Foerste (1888). Plusquellec (2015:24) suggested that this specimen shows affinities with cf. *Petridictyum* n. gen. *sensu* Plusquellec (2007).

Crockford (1941) described several new species of bryozoa from this level, including *Penniretepora lobata*, *Pesnastylus humei* and *Pseudohornera? retiformis* (though there is some doubt about the stratigraphic horizon from which the latter was collected).

Etheridge (1890b) described the machaeridian *Turrilepas mitchelli*, and several scolecodonts (annelid worm jaws) referred to *Arabellites bowningensis*, *Eunicites mitchelli*, and *Oenonites hebes*, from this level – all are in need of revision.

Only one graptolite is presently known from the Yarwood Siltstone Member (Rickards and Wright 1999), the dendroid *Dictyonema* sp. cf. *D. sherrardae sherrardae*.

The fauna of the Yarwood Siltstone Member was selected by Strusz and Garratt (1999) as representative of their *Aegiria*–Alveolitid Community, part of the deeper-water brachiopod-dominated *Dicoelosia– Skenidioides* Community Group. They interpreted this high-diversity assemblage as inhabiting subtidal to mid-shelf marine environments assigned to BA4 in moderately agitated water.

## Rosebank Shale (Shr on Fig. 2)

Excluding the diverse faunas of the Rainbow Hill Member (listed below), graptolites are the only fossils described from the Rosebank Shale (Jaeger 1967; Packham 1968; Rickards and Wright 1999, 2004). The fauna includes Dictvonema sp. cf. D. sherrardae sherrardae, Dictyonema spp., Pristiograptus dubius, P. shearsbyi, P. kolednikensis, Linograptus posthumus posthumus, Monograptus formosus, M. parultimus, M. pridoliensis, Crinitograptus operculatus, Enigmagraptus yassensis, E. mitchelli and 'Medusaegraptus' sp. The presence of M. parultimus, nominative species of the parultimus Zone, indicates a basal Pridoli age for this fauna and hence the Rosebank Shale spans the late Ludlovian, just extending into the Pridolian.

#### Rainbow Hill Member (Shrr on Fig. 2)

Previously known as the "Middle Trilobite Bed", the trilobites of the Rainbow Hill Member have been described by Etheridge and Mitchell (1895, 1897), Mitchell (1919), Gill (1948), Chatterton (1971), Sherwin (1971), Strusz (1980), Sun (1990), and Ramsköld (1991). Currently recognized species were listed by Holloway (in Pickett et al. 2000:164) and include Ananaspis latigenalis [referred to Paciphacops latigenalis by Edgecombe and Ramsköld 1994], Batocara robustum, Dalmanites meridianus, Decoroproteus yassensis, Dicranurus longispinus?, Kettneraspis rattei, Latiproteus bowningensis, Malimanaspis rhaptomyosa, Miraspis impedita, M. jackii, and Radnoria elongata. Reassignment of Odontochile meridianus to Dalmanites implies that the trilobite-dominated Odontochile Community established by Strusz and Garratt (1999) to characterise the fauna of the Rainbow Hill Member

should be renamed the *Dalmanites* Community. This fauna inhabited quiet deeper water environments corresponding to BA4.

Strusz (2002, 2003, 2007a, 2007b) described the following species of brachiopods from the Rainbow Hill Member: Leptaena compitalis, Mesoleptostrophia (Mesoleptostrophia) quadrata, Plectodonta (Plectodonta) psygmata, Strophochonetes kemezysi, Salopina mediocostata, Salopina rainbowella, Talentella yassensis, gen. et sp. indet. cf. Becscia sp., Spirigerina mitchelli and Nucleospira paula. A possible occurrence of Clorinda minor in this unit was noted by Strusz (2005b).

The bivalve *Goniophora* sp. was recorded by Sherrard (1960) as very rarely occurring in the Middle Trilobite Bed (=Rainbow Hill Member) at Bowning.

McLean (1976) redescribed the rugose coral *Palaeocyathus australis* from this unit, its only occurrence in the Yass succession.

The cystoid (echinoderm) *Austrocystites* branagani, first described by Brown (1964) from the Rainbow Hill Member, was redescribed and assigned to the genus *Eucystis* by Jell (2010). Another cystoid fragment from a similar stratigraphic level, identified as *Palaechinus* by Mitchell (1897), was reassigned to the new species *Trematocystis wrighti* by Jell (2010).

#### Cowridge Siltstone (Shc on Fig. 2)

Graptolites from the Cowridge Siltstone were first described by Sherrard and Keble (1937), and Brown and Sherrard (1952), although due to misidentifications they inferred a considerably older age than is now known to be the case. Jaeger (1967) discussed the earlier identifications and figured a specimen of Monograptus bouceki from this level. The fauna was revised and expanded by Rickards and Wright (1999) to include Dictyonema spp., Pristiograptus shearsbyi, Monograptus parultimus, M. bouceki, M. transgrediens, and Monograptus sp. Monograptus parultimus occurs in the lower part of the formation and M. bouceki first appears approximately 30 m higher, indicating that the Cowridge Siltstone spans both the parultimus and bouceki zones of the early to middle Pridoli.

Brachiopods described by Strusz (2002, 2003, 2007a, 2007b, 2010a) from the Cowridge Siltstone include *Strophochonetes kemezysi* and *Nanattegia yassensis* (both in basal beds of the formation), *Endospirifer anxius, Plectodonta (Plectodonta) bipartita, Meifodia?* cf. *M. lenticulata, Salopina pusilla, Talentella yassensis, Nucleospira paula* and *Navispira? bicarinata.* 

A gastropod collected at Bowning, identified by Tassell (1980) as *Australonema*? sp. B, probably came from this formation.

Elmside Formation (She on Fig. 2)

The lower mudstone-dominated part of the Elmside Formation is of *transgrediens* Zone age (i.e. latest Pridoli Stage, or terminal Silurian), indicated by a graptolite fauna first described by Jenkins (1982a), and revised and expanded by Rickards and Wright (1999) who identified *Dictyonema elegans*, *Linograptus posthumus posthumus*, *Pristiograptus shearsbyi*, *Monograptus transgrediens*, *M. perneri elmsidensis*, *M. hornyi*, and *M. formosus jenkinsi*.

Brachiopods present in this latest Pridoli section (described by Brown 1949; Strusz 2000, 2003) include *Plectodonta* (*Plectodonta*) bipartita and Strophochonetes kemezysi.

Sherrard (1960) described numerous bivalves from this level, including *Nuculites pseudodeltoides*, *N. scissa*, *Ctenodonta (Tancrediopsis) victoriae*, *C. (T.) elegantula*, *C. (T.) minuta*, *Grammysia* (*Grammysioidea*) declivis, *G. ampla*, *Actinopterella lamellosa*, *A. minuta*, *Nuculopsis triangula*, *Rhombopteria laminosa*, *Lunulicardium* sp., *Modiolopsis elongata*, *Paracardium* cf. *P. filosum*, *Cypricardinia contexta* and *Paracyclas orbiculata*.

Echinoderms are represented by a unique starfish described by Etheridge (1899) as *Sturtzaster mitchelli* – unfortunately this specimen was unable to be located in the Australian Museum collections, and is presumed lost. The new genus and species *Porosothyone picketti*, described by Jell (2010) from this unit, is the earliest-known holothurian body fossil (also present in the Black Bog Shale).

The nautiloid *Graftonoceras bowningensis*, originally described by Etheridge (1904a) as a species of *Cyclolituites* but reassigned by Teichert and Glenister (1952), possibly comes from the lower beds of the Elmside Formation (fide Strusz 1996).

Conodonts identified as early Lochkovian (*woschmidti* Zone) in age were described by Link and Druce (1972) from limestone lenses in the Elmside Formation above the graptolitic mudstones in the lower part of the unit. Klapper and Johnson (1980) reidentified these conodonts as *Icriodus hesperius* (now *Caudicriodus hesperius*), an indicator of the basal conodont zone of the Early Devonian Lochkovian Stage.

Wright (1981) described the brachiopod *Notanoplia mitchelli* from the upper part of the Elmside Formation; an illustrated specimen doubtfully attributed to this species by Wright was reassigned by Talent et al. (2001:159) to *Notoparmella plentiensis* Garratt.

The trilobite *Leonaspis jenkinsi* was mentioned by Edgecombe (in Talent et al. 2000:205) as occurring in the Elmside Formation. Sherwin (1971) redescribed the trilobites "*Phacops*" serratus and "*Phacops*" crosslei [=*Ananaspis crosslei*] from the "Upper Trilobite Bed" in the upper part of the Elmside Formation. Other trilobites from this level include longer-ranging taxa that first appear in the Yarwood Siltstone Member or Rainbow Hill Member, according to Strusz (1989, 1995), such as *Leonaspis rattei*, *Latiproetus bowningensis* and *Maurotarion bowningensis*.

Fletcher (1938, 1946) described the conularids *Conularia chapmani*, *C. mitchelli* and *C. bowningensis* from the "Upper Trilobite Bed". These were revised by Sherwin (1969), who recognised *C. mitchelli* as a crushed nautiloid specimen; the other two species are valid.

From the 'lower Gedinnian' (i.e. earliest Devonian) part of the Elmside Formation, Birkhead (1978) described the stromatoporoids *Stachyodes* cf. *S insignis* and *Stromatopora foveolata*, and Pickett and Jell (1974) described a new species of tabulate coral, *Hattonia fascitabulata*.

A primitive plant identified as *Dawsonites racemosa*, illustrated by White (1986), was found near Bowning. Trilobite pygidia of Early Devonian age associated with the specimen suggests that it comes from the Elmside Formation.

## REGIONAL SILURIAN TO EARLIEST DEVONIAN STRATIGRAPHY OUTSIDE THE YASS BASIN

#### **Campbells Group**

Kildrummie Formation (Sci on Fig. 2)

In their revision of a late Silurian conodont fauna originally described (in form species nomenclature) by De Deckker (1976) from the type section of the Kildrummie Formation, 11 km south of Rockley, Simpson and Talent (1995) and Simpson (1995) interpreted elements identified as "Spathognathodus crispus" and "S. snajdri" by De Deckker to be Pa elements of Kockelella ranuliformis, hence placing an age limit no younger than the basal siluricus Zone of the Yass Basin succession. Serpagli and Corradini (1999), who studied contemporaneous faunas from Sardinia, restricted the upper limit of K. ranuliformis to the mid-Wenlockian, near top of the Sheinwoodian (uppermost Ozarkodina sagitta rhenana Zone), although the species could conceivably range into the succeeding lower Homerian sagitta Zone. Simpson and Talent (1995) also recognised Coryssognathus dubius (comprising elements referred to the form species "Dialdelognathus primus", "Distomodus curvatus" and Acodus cf. curvatus by De Deckker 1976), implying a Ludlovian age for the upper part of the Kildrummie Formation.

Mitchell (1923) described *Stropheodonta tarloensis* from outcrops now mapped as Kildrummie Formation in the Tarlo River southwest of Taralga; this brachiopod was tentatively reassigned to *Aegiria* (*Epelidoaegiria*) by Strusz (1982) but was subsequently considered by Strusz (2003:17) to be a *nomen dubium*, too poorly preserved to be confidently identified.

#### Cuddyong Formation (Scc on Fig. 2)

Fossils are sparse in the Cuddyong Formation, and consist of poorly preserved conodonts and occasional corals in limestones that are non-diagnostic of age. A graptolite found in the unit about 4.5 km west of Tuena, identified by L. Sherwin as *Bohemograptus* (possibly *B. bohemicus* subsp.), is indicative of a Ludlovian (late Silurian) age. Sherwin (cited in Percival 2012b) noted that while preservation is poor, the characteristic sickle shape of the rhabdosome is clear, as are a couple of thecae.

#### **Mount Fairy Group**

## Shivering Conglomerate (Sfi on Fig. 2)

The only fossiliferous site known from this unit is located on the Oberon 1:100,000 mapsheet, immediately north of the boundary with the Taralga 1:100,000 mapsheet (Percival and Sherwin 2005). The lithology at this outcrop is heavily silicified, with poorly preserved macrofauna including a small rugose coral with long septa, resembling *Palaeophyllum*. Cross-sections of brachiopods observed in outcrop indicate the presence of pentamerides, implying most likely a Wenlockian or Ludlovian age.

#### Cobra Formation (Sfr on Fig. 2)

Valentine et al. (2006) documented a diverse fauna of linguliformean brachiopods and conodonts from the type section of the Cobra Formation in Murruin Creek near Taralga. Species described include the brachiopods Kosagittella? sp., Rowellella? sp., Paterula sp., Orbiculoidea sp., Schizotreta sp., Artiotreta longisepta, Acrotretella dizeugosa, Opsiconidion ephemerus and O. sp., together with several indeterminate taxa. The conodont fauna includes Belodella anomalis, Dapsilodus obliquicostatus, Decoriconus fragilis, Panderodus recurvatus, P. serratus, P. unicostatus, Coryssognathus dubius, Oulodus cf. O. elegans, Wurmiella excavata excavata and Kockelella maenniki. The last-named species is restricted to the early to middle P. siluricus Zone of the middle Ludlovian in Europe and North America (Serpagli and Corradini 1999), implying a similar age for the sample near the top of the Cobra Formation in which it occurs. The formation may be as old as mid-Wenlockian at its base, according to Valentine et al. (2006), although a maximum late Wenlockian age – interpreted from coral faunas corresponding to the Hattons Corner Assemblage of Strusz and Munson (1997) and Munson et al. (2000) – is more plausible.

Another limestone sample from the Cobra Formation (Percival and Sherwin 2005) yielded numerous conodont elements, most of which are longranging species including *Panderodus unicostatus* and *Wurmiella excavata excavata*. The only biostratigraphically significant species, *Kockelella variabilis*, was represented by two fragmentary Sc elements and one broken but highly distinctive Pb element. This restricts the age of the sample to no younger than the basal *Polygnathoides siluricus* Biozone (middle Ludlovian), with a maximum age likely approximating the base of the Ludlow (late *K. crassa* Biozone) (Serpagli and Corradini 1999), although the species has been reported from Wenlock strata in China (Wang 2013).

Macrofossils in the Cobra Formation are present at two localities on the Taralga 1:100,000 mapsheet, where they occur as pavements of shelly fauna on bedding planes. Brachiopods are dominant, with *Mesopholidostrophia* cf. *M. bendeninensis* the most abundant, associated with *Atrypoidea* sp. and *Howellella* cf. *H. elegans*. The trilobite *Batocara* cf. *B. mitchelli* is present sporadically. Apart from hydrodynamic sorting, the bedding plane assemblages look to be largely undisturbed by waves, with all shells unbroken and some still articulated. Strusz (2003) noted that *M. bendeninensis* has a mid Ludlovian age, with the possibility that it might range to the end of the Ludlovian.

Evidence for the age of the Cobra Formation from both conodonts and macrofauna therefore is mostly consistent with a Ludlovian age, probably no younger than the top of the *siluricus* Zone, but potentially extending into the mid to late Wenlockian at its base.

#### <u>De Drack Formation, Kingsdale Limestone Member</u> (Sfdk on Fig. 2)

The Kingsdale Limestone Member contains a macrofauna characteristic of a quite shallow water depositional environment, evidenced by the presence of megalodont bivalves in the Kingsdale Limestone Quarry (near Goulburn). Although stromatoporoids are fairly common, other macrofauna is neither abundant nor diverse, with brachiopods (apart from occasional disarticulated pentamerides) poorly represented. Conodonts are relatively uncommon to rare in the unit, with only one biostratigraphically useful species recovered. *Kockelella ranuliformis* (found in GSNSW conodont sample C1938, and questionably in C2058) is characteristic of a conodont biozone named for the species, but it also occurs in the underlying *Pterospathodus amorphognathoides* Zone that spans the Llandovery–Wenlock boundary and ranges upwards into the early Wenlockian *K. amsdeni* to *K. variabilis* zones (Bischoff 1987).

The age of the Kingsdale Limestone Member therefore is most likely confined to the mid-Wenlockian, ranging from the upper *K. amsdeni* Zone into the overlying *K. variabilis* Zone. This is broadly in accord with limited data available from associated macrofossils. For example, a rugose coral from the Kingsdale Limestone Member, identified as *Cyathactis* cf. *C. variabilis*, is similar to *C. variabilis* from the Rosyth Limestone of the Boree Creek area, west of Orange (McLean 1975). The Rosyth Limestone is assigned to the *Pterospathodus amorphognathoides* conodont Zone, which spans the Llandovery–Wenlock boundary. However, the range of the coral *Cyathactis* extends into the Ludlovian.

#### Sooley Volcanic Member (Sfds on Fig. 2)

GSNSW conodont sample C1962, from an allochthonous limestone block surrounded by Sooley Volcanic Member rocks in the upper De Drack Formation (above the Kingsdale Limestone Member), yielded a single specimen most likely referrable to the distinctive conodont *Belodella anomalis*, which is known to range from the mid-Ludlovian *siluricus* Zone (basal Ludfordian) up to the top of the Pridolian.

#### Joppa Siltstone Member (Sfdj on Fig. 2)

The graptolite *Bohemograptus bohemicus* subsp. was found in an outcrop of the Joppa Siltstone Member behind the pumphouse at the Goulburn Waterworks Museum. This indicates a late Silurian (early to mid Ludlovian) age (Percival and Sherwin 2004).

#### Undifferentiated De Drack Formation (Sfd on Fig. 2)

A graptolite fauna including both the *bohemicus* and *tenuis* subspecies of *Bohemograptus bohemicus*, found in black shale of the undifferentiated De Drack Formation near Wowagin Creek, west of Taralga (Percival and Sherwin 2005), indicates a mid to late Ludlovian age (*scanicus* to *leintwardinensis* zones).

Several fossiliferous localities on the Braidwood 1:100,000 mapsheet are assigned to undifferentiated De Drack Formation (Percival and Sherwin 2008). On "Mulloon Creek", a large coarsely ribbed pentameride brachiopod has been identified as *Kirkidium* (*Pinguaella*) by D.L. Strusz. Another site yielded the graptolite *Bohemograptus bohemicus* subsp., found elsewhere in the Joppa Siltstone Member (see above) and in the Kerrawary Siltstone overlying the De Drack Formation. Conodonts recovered from a limestone within the De Drack Formation in this area include *Panderodus recurvatus*, *Wurmiella excavata*, *Pseudooneotodus beckmanni*, and a coniform element of *Coryssognathus dubius*.

#### Kerrawary Siltstone (Sfy on Fig. 2)

Although most specimens of graptolites from this formation are poorly preserved or are distorted by cleavage, sufficient of the diverse fauna has been identified to constrain the age of the unit quite precisely to the nilssoni and overlying scanicus zones of the early Ludlovian (Percival and Sherwin 2004; Percival 2012b). Species recognised in the region east of Goulburn (identifications by L. Sherwin; not all are co-occurring) include Bohemograptus bohemicus subsp., Neodiversograptus nilssoni, Monograptus dubius, M. dalejensis, M. sp., Cucullograptus progenitor cudalensis, Linograptus cf. L. orangensis and Saetograptus chimaera. Associated macrofossils include a small strophomenide brachiopod, possibly Aegiria sp. or Epelidoaegiria sp. Of this fauna, only one species (B. bohemicus) has previously been described and illustrated (as Monograptus bohemicus) from the Taralga region, by Naylor (1936). Two of these taxa – Cucullograptus progenitor cudalensis and Linograptus cf. L. orangensis - were previously recognized in the Spring Creek and Quarry Creek region southwest of Orange (Rickards et al. 1995).

Limestone exposed in an abandoned guarry at Jerrara Creek, NW of Bungonia (GR 765575 6144050, Goulburn 1:100,000 mapsheet), was previously mapped as an allochthonous block occurring within the early Silurian Jerrara Formation, on the basis of a conodont fauna determined (by Percival 2012b) to be of late Llandovery to earliest Wenlock age. The limestone at Jerrara Creek yielded more than 200 conodont elements, many of which are deformed, with a CAI of 4.5 to 5. Reappraisal of this conodont fauna (Peep Männik, pers. comm. 2016) suggests that the age is considerably younger - most likely mid Ludlow (lower-middle Polygnathoides siluricus Biozone), based on the identification of Kockelella maenniki Serpagli and Corradini, 1998 (Fig. 4c-h). Associated conodonts (Figs 4i-s, 5, 6b-s, 7) include Kockelella sp. A, Kockelella sp. B, Kockelella sp. C, Ozarkodina sp., Panderodus sp. nov. and Wurmiella excavata. Also present are beyrichian ostracodes and an acrotretid brachiopod. Kockelella maenniki

has previously been recorded in the type section of the Cobra Formation in Murruin Creek near Taralga (Valentine et al. 2006). Though the Cobra Formation does not occur on the Goulburn 1:100,000 mapsheet, a slightly younger unit in the Mount Fairy Group, the Covan Creek Formation, is mapped between Goulburn and Bungonia wrapping around a very narrow tract of Jerrara Formation that includes large isolated limestone outcrops. All stratigraphic boundaries between these formations are depicted as inferred faults on the published map (they could also be interpreted as disconformable boundaries, though given the discontinuity of outcrop in the area it is difficult to be certain of their true nature). To explain the presence of a middle Ludlow limestone apparently occuring within the late Llandovery Jerrara Formation, one solution would be to reassign the siltstone beds in which the limestone blocks are emplaced to Kerrawary Siltstone, which has been mapped in this region, is of the right age, and underlies the unfossiliferous Covan Creek Formation. Alternatively, the boundaries between units might be better placed on the western side of the limestone blocks, thereby separating the early Silurian succession to the west from the late Silurian Mount Fairy Group to the east.

## Boxers Creek Formation (Sfb on Fig. 2)

The brachiopod *Notanoplia* sp. and a trilobite referred to *Phacops* sp. have been identified from strata now attributed to the Boxers Creek Formation, near the top of that formation (Sherwin 1968, 1974). These fossils were obtained in the vicinity of the Bungonia Road–Kooringaroo Road junction, and in a nearby creek. They most likely indicate a Pridolian (latest Silurian) to Lochkovian (earliest Devonian) age.

## <u>Rhyanna Formation</u> (Sfh on Fig. 2)

Various ages were obtained from allochthonous limestone blocks emplaced as an olistostrome near the base of the Rhyanna Formation (Percival and Sherwin 2005). The oldest, of late Wenlockian (latest Sheinwoodian to lower Homerian) age, was derived from a conodont fauna including *Panderodus unicostatus*, *P. panderi*, *Coelocerodontus* sp., *Wurmiella excavata* s.l. and *Ozarkodina sagitta sagitta*, the latter (represented by a Pa and possible Sa elements) providing the definitive age constraint. Sections of another limestone revealed crinoid ossicles, heliolitid corals, *Thamnopora* (a thickwalled favositid coral), a tryplasmatid rugose coral, and a laminar stromatoporoid exhibiting welldeveloped astrorhizal canals (but not sufficiently well preserved for identification). The Thamnopora is similar to a species common in the Nandillyan and Molong Limestones of the northern Molong High (J.W. Pickett, pers. comm.), suggesting a generalised Wenlockian to Ludlovian age. The residue of this sample (GSNSW conodont sample C2200) yielded conodonts with younger and inconsistent ages, implying that a variety of allochthonous limestone clasts were collected and processed together. Species identified included the long-ranging Panderodus unicostatus, Belodella anomalis which ranges from the siluricus Zone of the middle Ludlovian to the top of the Pridolian, and Zieglerodina paucidentata. This latter species is restricted to the basal Lochkovian woschmidti/hesperius to eurekaensis zones, and does not overlap with the range of Belodella anomalis (although these species do occur in adjacent zones at the Silurian/Devonian boundary). Another sample yielded Zieglerodina remscheidensis which ranges from the basal Pridolian (eosteinhornensis Zone) to the middle Lochkovian delta Zone. The most productive sample (GSNSW C2193) included Caudicriodus hesperius (zonal indicator for the early Lochkovian woschmidti-hesperius Zone), Wurmiella excavata, Oulodus sp., Panderodus unicostatus, P. recurvatus, and Belodella resima. That assemblage indicates an earliest Devonian depositional age for the lower Rhyanna Formation.

## Gundary Volcanics (Sfg on Fig. 2)

An allochthonous limestone (Sfgl; GSNSW conodont sample C1939) in the Gundary Volcanics yielded more than 100 conodont elements including Panderodus unicostatus, Belodella anomalis. Wurmiella excavata excavata, Kockelella sp. (Pa and Sb elements), together with the lingulate brachiopod Opsiconidion sp. (Percival and Sherwin 2004). Although this occurrence provides a maximum late Silurian age, ranging from the mid-Ludlovian siluricus Zone i.e. basal Ludfordian, to the top of the Pridolian, regional correlations suggest that the depositional age of the Gundary Volcanics is Early Devonian (Thomas and Pogson 2012).

# Longreach Volcanics, Brayton Limestone Member (Sflb on Fig. 2)

Sampling of this unit (GSNSW conodont sample C1893), exposed in the Longreach limestone quarry on the Goulburn 1:100,000 mapsheet, yielded four conodont elements, including *Wurmiella excavata excavata* and *Amydrotaxis* sp., the latter indicating a Lochkovian to Pragian age (Percival and Sherwin 2004).

#### **Bungonia Group**

Cardinal View Formation, Lookdown Limestone Member (Sbcl on Fig. 2)

Hundreds of conodont elements have been recovered from insoluble residues of the Lookdown Limestone Member (Percival and Sherwin 2004), but these are predominantly panderodids. Most useful biostratigraphically are platform (Pa) elements of Ancoradella ploeckensis, which is the index species for the *ploeckensis* Zone (early Ludlovian) and also ranges into the succeeding siluricus Zone of mid Ludlovian age. Also rarely present in residues of the member (GSNSW conodont sample C2030) are Pb and M? elements of a large Ozarkodina; these resemble Ozarkodina sp. nov. (illustrated in Percival 1998: fig. 4.3-4.4) from allochthonous limestone blocks in the Barnby Hills Shale. The suggested age for those Ozarkodina is early to mid Ludlovian, which accords with the age deduced for the Lookdown Limestone Member. Elements from GSNSW conodont sample C2012 that were attributed (by Percival and Sherwin 2004) to the Pa element of Kockelella ranuliformis are closely comparable (if not identical) with specimens identified by Link and Druce (1972:pl. 9, figs 22-28) as the form-species 'Spathognathodus sp. cf. S. ranuliformis' from the lower part of the Yass Basin succession.

Cook (1994) described a gastropod, *Michelia bauerae*, and subsequently (Cook 1995) described a new genus and species of a megalodont bivalve *Schismadon bungoniensis* from the Lookdown Limestone Member, which has also yielded the rugose corals *Bungoniella clarkei* and *Hedstroemophyllum* sp. (Wright and Bauer 1995).

Shales overlying the Lookdown Limestone Member contain a graptolite fauna, reported by Carr et al. (1980) to include *Bohemograptus bohemicus tenuis*, indicating a mid-Ludlovian age.

#### Frome Hill Formation (Sbf on Fig. 2)

Copeland (1981) described a new genus of ostracode, *Bungonibeyrichia*, from "near the top of the upper shale unit, Bungonia Limestone" which suggests a level equivalent to the Efflux Siltstone Member of Bauer (1994), within the Frome Hill Formation above the Folley Point Limestone Member (Sbff on Fig. 2). Camilleri et al. (2017) recently reassessed the species identification, describing *B. copelandi* and designating it as the type species of this taxon. The Frome Hill Formation also contains brachiopods, identified as *Eospirifer eastoni* and *Schizophoria* sp. by Jones et al. (1981), a trilobite referred by them to *Scabriscutellum* cf. *S. scabrum*, together with a conodont identified by Jones et al.

as "Spathognathodus cf. S. remscheidensis" which supported a Lochkovian age for the upper Bungonia Limestone. However, Mawson (1986) reassigned that conodont to Ozarkodina steinhornensis eosteinhornensis, indicative of a Pridolian age, and rejected the brachiopod identifications of Jones et al. (1981) due to inadequacy of the available material. Mawson also suggested that the trilobite belonged to the long-ranging subgenus Scutellum (Scutellum), but this identification has subsequently been rejected (Camilleri et al. 2017). Wright and Bauer (1995) mention the subsequent recovery of the characteristically Devonian brachiopod Cyrtina from the Sawtooth Ridge Limestone Member (not shown on Fig. 2) which forms the uppermost unit of the Frome Hill Formation.

## EARLY TO MIDDLE DEVONIAN STRATIGRAPHY OF THE BURRINJUCK AREA

#### **Black Range Group**

Sharpeningstone Conglomerate (Dbh on Fig. 2)

Reworked clasts in the Sharpeningstone Conglomerate, derived from underlying Silurian strata (and hence providing evidence of the Bowning Orogeny) contain fragments of corals Halysites sp. (Wright and Byrnes 1980), Aphyllum lonsdalei and Phaulactis shearsbyi (identified by Link and Druce 1972), and the rhynchonellide brachiopod Tuvaerhynchus? sp. described by Strusz (2009). The latter is otherwise only known from the Black Bog Shale and its Yarwood Siltstone Member in the Yass Basin. Link and Druce also identified 11 form species of conodonts from clasts in the conglomerate, spanning four of their assemblage zones and thereby implying that the erosion associated with the orogenic episode had sampled virtually the entire Yass Basin succession.

#### <u>Kirawin Formation</u> (Dbk on Fig. 2)

*Maldybulakia angusi*, a terrestrial myriapod arthropod, was described by Edgecombe (1998) from the Sugarloaf Creek Formation east of the Mountain Creek Road, about 5 km south of its junction with the Taemas–Wee Jasper road. However, some doubt exists regarding the precise stratigraphic level of this site (see discussion in Young 2011:87) as it corresponds to locality 10 of Campbell (1976), who attributed the strata to the underlying Kirawin Formation to which it probably belongs.

## Sugarloaf Creek Formation (Dbs on Fig. 2)

The only fossil definitely known from this unit is

an undescribed fish plate assigned to the placoderm *Groenlandaspis*? (A. Richie, pers. comm. 1993) collected from material excavated during roadworks near the entrance to "Fifeshire" property on the lakeside road from Good Hope.

## **Murrumbidgee Group**

## Overview of palaeontological research

The Taemas-Wee Jasper area at the southern boundary of the Yass 1:100,000 mapsheet includes another series of significant palaeontological localities, such as the heritage-listed site known as 'Shearsby's Wallpaper', world-famous fossil fish sites (Young 2011), and a rich and diverse invertebrate fauna that has been the subject of much research over the past century and a half. The Early Devonian biostratigraphy of this area was established by Philip and Jackson (1967), Philip and Pedder (1967) and Pedder et al. (1970), who documented a series of conodont zones and coral faunas in the Goodradigbee River valley exposures immediately north of Wee Jasper. Garratt and Wright (1988) integrated these zonations with their own Assemblage Zones based on brachiopods to provide an expanded macrofossilbased biostratigraphy with wide applicability to Lower Devonian rocks throughout NSW and Victoria.

Descriptions of conodont form species from the Wee Jasper area published in Pedder et al. (1970) have been superseded by modern conodont studies of Mawson et al. (1989) and Mawson and Talent (2000), culminating in a precise zonation for the Murrumbidgee Group (Basden 2003). The oldest conodont fauna (from the Cavan Bluff Limestone) is now confirmed as late Pragian (*pireneae* Zone) in age (Mawson et al. 1992), whereas that from the uppermost Taemas Limestone indicates a late Emsian age (*serotinus* Zone – Mawson 1987).

Fish faunas, both macrofossil and microvertebrate, have assumed increasing importance in Early Devonian biostratigraphy and regional correlation in recent years as the diversity of these fossils is explored, and their distribution is tied into the conodont zonation (Basden et al. 2000). Young (2011) summarised the history of research into fossil fish of the Murrumbidgee Group, with notable early contributions by Etheridge (1906) who described a lungfish skull (subsequently named Dipnorhynchus) found near old Taemas Bridge, Woodward (1941) who described the skull of the placoderm Notopetalichthys hillsi, and White (1952, 1978) who pioneered the technique of acid-etching limestone to obtain threedimensional specimens of fish skulls from the Burrinjuck region. A major research program at ANU, Canberra, led by K.S.W Campbell documented the

lungfish fauna (Campbell and Barwick, 1982-2007; Campbell et al. 2009), while the diverse placoderm fauna was described by G. Young and co-workers in publications spanning 1978-2009. A complete listing of papers describing Devonian fish from the Burrinjuck region to 2010 is given by Young (2011).

Rugose corals, initially studied by Etheridge (1892a, 1902, 1920) and Hill (1941) and subsequently comprehensively revised by Pedder (1964, 1965, 1967; in Pedder et al. 1970), are prominent in the Taemas and Wee Jasper areas. Currently-accepted rugose coral genera from the Cavan Bluff and Taemas limestones are listed by Zhen et al. (2000).

Other significant components of the invertebrate fauna of the Murrumbidgee Group have been described in several major monographic works (based on higher degree projects undertaken at ANU, Canberra under supervision of K.S.W. Campbell). Trilobites and associated brachiopods of the Taemas Limestone were described by Chatterton in 1971 and 1973 respectively. Ostracodes from the Taemas Limestone were documented by Reynolds (1978), and the gastropods have been described by Tassell (1982). Johnston (1993) provided the definitive systematic account of bivalves from the Cavan Bluff and Taemas limestones.

#### Cavan Bluff Limestone (Dmc on Fig. 2)

The Cavan Bluff Limestone [= Cavan Formation of previous authors] is well-dated on the basis of conodonts that were initially studied by Philip and Jackson (1967) and more extensively documented by these authors in Pedder et al. (1970). Subsequent revisions by Mawson et al. (1992) identified the Pragian-Emsian boundary, defined by the first appearance of the conodont *Polvgnathus dehiscens* dehiscens (previously identified as P. linguiformis dehiscens by those authors), as occurring within the Cavan Bluff Limestone approximately 72 m above the base of the section measured at Wee Jasper (just south of the boundary of the Yass 1:100,000 mapsheet). Species recovered by Mawson et al. included (in addition to non-platform elements) Oulodus murrindalensis, Ozarkodina buchanensis, O. linearis, O. prolata, O. pseudomiae, O. selfi, Pandorinellina exigua philipi, Polygnathus dehiscens abyssus and P. pireneae. The latter is the index species for the latest Pragian *pireneae* Zone, which is represented in the lower Cavan Bluff Limestone.

Rugose corals were described from the Cavan Bluff Limestone initially by Etheridge (1902) and Hill (1941), with systematic revisions given by Pedder (1964, in Pedder et al. 1970). Genus reassignments by Zhen et al. (2000) and Pickett (2010) are reflected in the following faunal list: *Pseudomicroplasma* australasica, *Embolophyllum* aequiseptatum aequiseptatum, *Tipheophyllum* bartrumi, *Sterictophyllum* trochoides, *Zelolasma* gemmiforme, *Z. abrogatum* and *Z. curtum*. Tabulate corals are abundant, notably *Favosites* murrumbidgeensis.

Bivalves were described by Johnston (1993) from calcareous sandstone and siltstone in the Cavan Bluff Limestone south of Mountain Creek (immediately south of the Yass 1:100,000 mapsheet boundary). He recorded the following fauna: *Nuculopsis* sp., *Polidevcia* cf. *P. insolita*, *Mytilarca bloomfieldensis*?, *Glyptodesma buchanensis*, *Goniophora pravinasuta*?, *Guerangeria* sp., *Sanguinolites*? concentrirugosa, and Schizodus oweni.

The brachiopod *Spinella yassensis* first appears in the Cavan Bluff Limestone, although according to Strusz et al. (1970) it may be a different subspecies to that found in the lower Taemas Limestone. Chatterton (1973) also recognised *Athyris waratahensis* in the Cavan Bluff Limestone (confirmed by Talent et al. 2001).

Long (1986) and Lindley (2000) described acanthodian fish remains including jawbones with teeth, fin spines and scales, from exposures around Lake Burrinjuck between Taemas and Good Hope. Species described include Taemasacanthus erroli, T. porca, Cavanacanthus warrooensis and Cambaracanthus goodhopensis. According to Lindley (2002b:fig. 5) all specimens came from flaggy limestone associated with shale and quartzite in the basal part of the Cavan Bluff Limestone; T. erroli is also shown as ranging up into more massive algal limestones in the middle part of the formation, and also occurs in the lower units of the Taemas Limestone. Burrow (2002), however, argued that the incomplete nature of the specimens described by Lindley (2000) potentially allowed them all to be synonyms of T. erroli. An indeterminate ischnacanthid scale figured by Lindley is referred by Burrow to Gomphonchus? bogongensis. A new genus and species of arthrodire, Bimbianga burrinjuckensis, was described by Young (2005) from the Cavan Bluff Limestone just north of the Goodradigbee Valley, where it is associated with the arthrodire Cavanosteus australis described by Young (2004b). Campbell et al. (2009) noted fragmentary dipnoan material possibly referable to Speonesydrion iani from the lower part of the Cavan Bluff Limestone. Thelodont scales assigned to Turinia cf. T. australiensis were described and illustrated by Basden (1999) from the Cavan Bluff Limestone, and Basden (in Basden et al. 2000) and Basden (2003) illustrated a variety of fish scales and bone from this formation in a road section on the north side of the Taemas Bridge; these include material from thelodont, placoderm (including *Goodradigbeeon* sp.), acanthodian (including *Cheiracanthoides* sp.), chondrichthyan and dipnoan fish. The same exposure yielded an echinoid, *Cavanechinus warreni*, described by Brown (1967).

## Majurgong Formation (Dmj on Fig. 2)

Fletcher (1964) described *Lingula murrumbidgeensis* from strata now referred to the Majurgong Formation at a locality given as "beyond woolshed on Bloomfield Station" in the Taemas district. Lingulide brachiopods are common elsewhere in maroon siltstones of this formation, such as in the Good Hope area. No internal details of this species have been described, and its generic attribution is in need of reassessment.

Microvertebrate remains illustrated from limestones in the Majurgong Formation in the vicinity of Taemas Bridge (Basden 2003) include *Ohiolepis* sp., *Onychodus* sp., and scales of *Ligulalepis toombsi*.

#### Taemas Limestone (Dmt on Fig. 2)

Rugose corals were described from the undifferentiated Taemas Limestone in the Wee Jasper area by Pedder (in Pedder et al. 1970), who established five informal 'tetracoral teilzones' (essentially range or interval zones) within this section. In stratigraphical order from oldest to youngest these are: Chalcidophyllum recessum zone, Embolophyllum aggregatum aggregatum zone, Vepresiphyllum falciforme zone, Hexagonaria smithi smithi zone, Chalcidophyllum vesper zone. These zones are difficult to apply precisely to the sections exposed around the eastern perimeter of the Burrinjuck Reservoir (Taemas-Good Hope), as this and the Wee Jasper areas only share similar coral species in the three lower zones. Due to the demonstrably diachronous nature of the contact with the underlying Majurgong Formation, the base of the Taemas Limestone is younger in the Wee Jasper area (where it probably lacks equivalents of the Spirifer vassensis Limestone Member, according to Pedder et al. 1970) than at Taemas. The Taemas Limestone at Wee Jasper may also extend slightly higher than in the Taemas succession. Remapping of the southern Goodradigbee Inlet NW of Wee Jasper (Lindley 2002b) allowed recognition there of four of the limestone members forming the lower Taemas Limestone in the Taemas-Good Hope area. The upper part of the Taemas Limestone in this western area (Warroo and Crinoidal Limestone Member equivalents) is represented by a reef facies.

From unspecified horizons in the Taemas Limestone, Ross (1961) described the bryozoans

*Cyphotrypa murrumbidgensis, Stereotoechus shearsbyi, Leptotrypa* sp. A, *Homotrypa*? sp. B and *Ikelarchimedes warooensis* (from Por. 208, Parish of Warroo – possibly in the Receptaculites Limestone Member), and Bassler (1939) described the new species *Hederella browni.* 

# <u>Spirifer yassensis Limestone Member</u> (Dmts on Fig. 2)

The famous palaeontological heritage site known as 'Shearsby's Wallpaper' (Cramsie et al. 1978: photos 9 and 10) was named for the avid amateur fossil collector and geologist A.J. Shearsby. It occupies a cutting on the old coach road leading down to the crossing of the Murrumbidgee River (now submerged by Lake Burrinjuck) downstream from Taemas Bridge. The cutting exposes numerous steeplydipping bedding planes in the lower Spirifer yassensis Limestone Member that are covered in fossils of the brachiopod Spinella yassensis, previously referred to Spirifer prior to revision by Strusz, Chatterton and Flood (1970), together with the chonetid brachiopod Johnsonetes culleni (Dun, 1904) redescribed by Strusz (2000). Other brachiopods recognised by Chatterton (1973) include Athyris waratahensis, Howittia howitti and "Howittia" multiplicata.

Also found at 'Shearsby's Wallpaper' and its immediate vicinity were two almost complete skulls of the primitive lungfish Dipnorhynchus sussmilchi, including the holotype (Etheridge 1906; Hills 1933, 1941; Campbell 1965; Thomson and Campbell 1971; Campbell and Barwick 1982), an incomplete placoderm skull described by Young (1985) as Shearsbyaspis oepiki, and isolated trunk-shield plates of the petalichthyid Lunaspis sp. Fossil fish described from elsewhere in the Spirifer yassensis Limestone Member include the acanthodian (ischnacanthid) Taemasacanthus erroli, Ligulalepis toombsi, and species of Ohioaspis, Ohiolepis, and Onychodus described by Schultze (1968). Basden (2003) illustrated a scale of Gomphonchus? bogongensis and a fragment of a platelet of *Lunaspis* sp. from this level. Placoderms described by Young (1981, 2004b, 2005) from the Spirifer vassensis Limestone Member in the Goodradigbee Valley, north of Wee Jasper, include Arenipiscis westolli, Cavanosteus australis and Bimbianga burrinjuckensis; Cavanosteus australis also occurs at this level at 'Shearsby's Wallpaper'. The arthrodire Parabuchanosteus murrumbidgeensis, described by White and Toombs (1972) from the Spirifer yassensis Limestone Member and younger units of the Taemas Limestone, was synonymised with Buchanosteus confertituberculatus by Young (1979). From a similar horizon at Wee Jasper, Long et al. (2014) described the buchanosteoid placoderm *Richardosteus barwickorum*.

Sherrard (1967) described the tentaculitids *Tentaculites chapmani* and *Nowakia* aff. *N. acuaria* from this locality. Probably this was also the site from which the ostracod *Primitia yassensis*, described by Chapman (1914) was collected by A.J. Shearsby; Chapman noted the locality in Portion 65, Parish of Taemas, as the "Cavan cutting" and mentioned associated specimens of the brachiopod *Chonetes culleni*, now *Johnsonetes culleni*.

Undescribed nautiloids recognised in this unit by Browne (1959) include *Pectinoceras*, *Buchanoceras*, *Macrodomoceras* and *Polyelasmoceras*?, comparable at species level with those described by Teichert and Glenister (1952) from other Lower Devonian limestones in eastern Australia.

Conodonts from the Spirifer yassensis Limestone Member belong to the *dehiscens* Zone of the earliest Emsian, which commences in the upper Cavan Bluff Limestone. Species recognised (Basden 2003) include *Polygnathus nothoperbonus, Oulodus murrindalensis, Ozarkodina buchanensis, Oz. linearis, Oz. prolata,* and *Pandorinellina exigua exigua.* 

### Currajong Limestone Member (Dmtc on Fig. 2)

Species of conodonts identical to those in the underlying Spirifer yassensis Limestone Member continue into the Currajong Limestone Member, implying that the latter is of *dehiscens* Zone age (earliest Emsian) for almost all its stratigraphic thickness. However, the uppermost beds may be of the succeeding *perbonus* Zone age (Basden 2003).

Coral fauna D of Philip and Pedder (1967), equivalent to the *Chalcidophyllum recessum* teilzone of Pedder (in Pedder et al. 1970), ranges through the Currajong Limestone Member, with specimens of this rugosan particularly abundant in bands in the lower part. *Embolophyllum asper* is associated with *C. recessum* only in the lowermost beds of this unit in the Wee Jasper area. The tabulate coral *Syringopora speleanus*, described by Etheridge (1902), is also present in the lower part of the member.

Burrow (2002) described acanthodian fish scales from the Currajong Limestone Member, including *Nostolepis* sp. cf. *N. taimyrica, Cheiracanthoides* sp. cf. *C. comptus, Gomphonchus? fromensis,* and *Gomphonchus? bischoffi*. Jawbones of two new species of acanthodian (ischnacanthid) fish *Taemasacanthus narrengullenensis* and *T. cooradigbeensis,* associated with *T.* cf. *erroli* Long, were described by Lindley (2002a) from two levels within the Currajong Limestone Member near Good Hope and in the Goodradigbee Valley. A new genus and species of dipnoan (lungfish), *Cathlorhynchus trismodipterus*, was described by Campbell et al. (2009) from the basal Currajong Limestone Member in the Wee Jasper area. In the Taemas area, another dipnoan named *Dipnorhynchus kurikae* occurs in the upper half of this unit (Campbell and Barwick 1985).

#### Bloomfield Limestone Member (Dmtb on Fig. 2)

Conodont faunas from the Bloomfield Limestone Member are predominantly of *perbonus* Zone (early Emsian) age, although there is some possibility that the lowermost beds of the unit are of *dehiscens* Zone (earliest Emsian) age (Basden 2003).

No corals have been described from this level in the Taemas–Good Hope region of the eastern part of Burrinjuck Reservoir, but *Embolophyllum aggregatum aggregatum* occurs in the Bloomfield Limestone Member in the Goodradigbee Valley north of Wee Jasper (Pedder et al. 1970). The tabulate coral *Desmidopora nicholsoni*, described by Etheridge (1902) from Cave Flat (now Cave Island) at the former confluence of the Goodradigbee and Murrumbidgee rivers, probably also comes from this unit.

Fish are represented in this unit in the Taemas – Good Hope area and in the Goodradigbee Valley by the dipnoans *Dipnorhynchus sussmilchi*, *D. kurikae* and *Speonesydrion iani* (Campbell et al. 2000, 2009) and the acanthodian (ischnacanthid) *Taemasacanthus narrengullenensis* (described by Lindley 2002a). From a level correlated with the upper Bloomfield Limestone Member at Goodradigbee Inlet, Young (2004a, 2009) described the new arthrodire taxa *Cathlesichthys weejasperensis*, *Dhanguura johnstoni*, *Elvaspis tuberculata* and *E. whitei. Brindabellaspis stensioi* Young, 1980, an acanthothoracic placoderm, is likely from this level or the slightly younger Receptaculites Limestone Member.

Johnston (1993) described numerous bivalves from the uppermost Bloomfield Limestone Member (his localities R1a and R4), transitional in the case of R1 into the overlying Receptaculites Limestone Member. This interval may correspond in other areas of the Taemas Limestone succession to the newly recognised Cockatoo Point Limestone Member. Bivalves found in the Bloomfield Limestone Member include: Nuculites sp., Nuculopsis sp., Mytilarca bloomfieldensis, Cornellites cattellus, C. campbelli, Limoptera murrumbidgeensis, Tolmaia erugisulca, Actinopteria cf. A. murrindalensis, Pseudaviculopecten etheridgei, Phorinoplax striata, Nargunella comptorae, Goniophora pravinasuta, G. duplisulca, Cypricardinia sinuosa, Sanguinolites? phlyctaenatus, and Eoschizodus taemasensis. All these species apart from P. etheridgei were newly recognised by Johnston (1993).

<u>Cockatoo Point Limestone Member</u> (Dmtk on Fig. 2)

As this stratigraphic name has only recently been introduced in the Taemas – Good Hope area (Thomas and Pogson 2012), there has not been a long history of its use in published palaeontological descriptions. The dipnoans [lungfish] *Dipnorhynchus kurikae*, described by Campbell and Barwick (1985) from the vicinity of Cave Island in Burrinjuck Reservoir (collected when the water level was low), and *Speonesydrion iani* (see Campbell and Barwick 1983, 1984, 2007) obtained from limestone in the Goodradigbee Valley near Wee Jasper, potentially come from an equivalent level in the western area of outcrop of the Taemas Limestone, where they occur in the transition between the Bloomfield and Receptaculites limestone members of this area.

#### <u>Receptaculites Limestone Member</u> (Dmtr on Fig. 2)

Large specimens of the postulated dasycladacean alga *Receptaculites australis* are (or were – many having been removed by collectors) characteristic of this unit and give the member its name. They were first described from "Humewood" property by Etheridge and Dun (1898). However, not all of the type material they illustrated belongs to *R. australis*; as pointed out by Byrnes (1968), one example of another Early Devonian receptaculitid, *Ischadites struszi* that is preserved in matrix typical of the Garra Formation from the Wellington Caves district, was mistakenly included with the Burrinjuck specimens.

The sponge *Devonospongia clarkei*, redescribed by Howell (1957) and Pickett (1969), occurs in this limestone; it is one of the few fossils from the Murrumbidgee Valley that is recognisable from the monographic study by de Koninck (1876-1877) based on collections made by W.B. Clarke that were destroyed in the Garden Palace fire of 1882.

According to Chatterton (1973), the rugose coral *Xystriphyllum mitchelli* is found in biostromal bands or lenses about 60 m above the base of the Receptaculites Limestone Member rather than occurring at the base as claimed by Browne (1959). Hill (1941) described "*Cystiphyllum*" cf. *americanum* from the Receptaculites Limestone Member near Taemas Bridge; that coral was referred to an indeterminate species of *Plasmophyllum* by Pedder (in Pedder et al. 1970). Occurrence of this coral in the Taemas succession provides an important tie-point to the section in the Goodradigbee Valley described by Pedder et al., where it is found associated with *X. mitchelli* in the *Vepresiphyllum falciforme* zone.

Although Browne (1959) noted that the Spirifer yassensis Limestone Member was probably the source

Proc. Linn. Soc. N.S.W., 139, 2017

of the tabulate coral described by Etheridge (1920) as *Columnopora* (*Gephuropora*) *duni*, Etheridge's own description suggested that this coral came from "near the Sponge Limestone, from which it may have been derived" which implies that the original level was the Receptaculites Limestone Member. This coral is now regarded as a species of *Favosites* with unusual morphological features interpreted as commensal worm tubes; Pickett (2010) noted that this association was described by Sokolov (1948) as *Phragmosalpinx australiensis*.

Trilobites described by Chatterton (1971) from his locality A on the boundary between the Receptaculites Limestone Member and Warroo Limestone Member have been subsequently revised, with current determinations including Cyphaspis dabrowni redescribed by Adrain and Chatterton (1996), Ceratocephalina vexilla revised by Ramsköld (1991), Kettneraspis clavata reassigned by Ramsköld and Chatterton (1992), and Maurotarion struszi revised by Adrain and Chatterton (1995). Edgell (1955) described Acanthopyge (Mephiarges) bifida, subsequently referred by Temple (1972) to Acanthopyge (Jasperia), from probably an equivalent level in the Goodradigbee Valley sequence.

Brachiopods in this unit tend to be concentrated at certain levels where silicification was optimal. The lower part of the member on "Bloomfield" property at the eastern side of Lake Burrinjuck near Taemas Bridge is the type locality for Malurostrophia flabellicauda Campbell and Talent, 1967. The majority of the brachiopod fauna was described by Chatterton (1973) mostly as new species, although some identifications have since been revised or reassigned by Talent et al. (2001:160). From the lower part of the Receptaculites Limestone Member, Chatterton described Craniops australis, Salopina kemezysi, Cymostrophia dickinsi [=Mesodouvillina (Protocymostrophia) dickinsi], C. multicostella, Malurostrophia flabellicauda, M. flabellicauda reverta [=Malurostrophia flabellicauda s.s.], Leptostrophia clarkei, Schuchertella murphyi, Parachonetes flemingi and P. konincki [both species redescribed by Strusz 2000], Protochonetes culleni [now Johnsonetes culleni, redescribed by Strusz 2000], Ambothyris runnegari, Coelospira dayi, Atrypa penelopeae, Anatrypa erectirostris, Athyris waratahensis, Cyrtina aff. C. wellingtonensis, Howittia howitti, H. multiplicata, Spinella yassensis, Quadrithyrina allani, Howellella aff. H. textilis, Hysterolites sp., Callipleura? sp., Eoglossinotoechia linki, Adrena expansa, Cydimia robertsi, C. parva, and Micidus shandkyddi.

With the exception of *Mesodouvillina* (*Protocymostrophia*) dickinsi, *Hysterolites* sp.,

Callipleura? sp., Cydimia robertsi and C. parva, all of the above brachiopod species are also represented in Chatterton's Assemblage A from the top of the Receptaculites Limestone Member, with the addition of the following species: Aulacella stormeri [=Dalejina philipi, according to Talent et al. (2001:160)], Malurostrophia flabellicauda [synonymised by Talent et al. with Chatterton's M. flabellicauda reverta, M. minima and M. aura], Spinulicosta campbelli, Cyrtinopsis aff. C. cooperi [=Plicocyrtina crenulata Gratsianova and Talent], Delthyris hudsoni, Browneella browneae, Pugnax oepiki, Adrena cernua [synonymised with A. expansa by Talent et al.], and Micidus? glaber. Johnsonetes latus from this level was revised by Strusz (2000).

Reynolds (1978) documented a diverse fauna of ostracodes (22 genera and 33 species, 21 of which were new) from the Receptaculites Limestone Member. These included Renibeyrichia pulcher, R. pustulosa, Thuringobolbina australis, Acinacibolbina anteropinnata, Subligaculum? sp. A., Nezamyslia carinata, Gyrgathella garryi, Cavanites robustihamatus, C. minilobatus, Hanaites sp. A, Hyperchilarina devonica, Libumella follis, Berounella verrrucosa, B. thymosa, B. trifolispina, B. spinosa, B. sp., Tricornina robusticerata, Coniferina humensis, Bairdiocypris reynoldsi, B. astalis, Praepilatina sp. A., Tubulibairdia tumida, Newsomites dorsennus, Acanthoscapha brevicristata, A. aff A. laterispina, Cavellina sp., Batalaria epicopella, Risboa sarculina and Ampuloides sp. A., together with several indeterminate forms.

Tassell (1980, 1982) described gastropods from this unit, the majority of which were recognized as new species. The fauna includes Ptychosphaera convolutus, Coelocyclus hadroni, Tropidodiscus centrifugalis, retifera, Straparollus (Euomphalus) Retispira leptoni, Straparollus (Serpulospira?) sp., Arizonella? conoidea, Mourlonia subglobosa, Oehlertia pioni, Bembexia micula, Bembexia sp., Hesperiella sp., Umbotropis mesoni, Coelozone? sp., Trochonema sp., Trochonema? nodosa, Holopea protoni, Platyceras (Platyceras) sp. A, Platyceras (Platyceras) sp. B, Naticopsis (Naticopsis) taemasensis, Murchisonia (Murchisonia) turris, Murchisonia (Murchisonia) fermioni, Murchisonia (Ostioma) bloomfieldia, Mesocoelia quarki, Michelia darwini, Stegocoelia (Stegocoelia) bononi, Taemasotrochus giganticus, *Mitchellia* striatula, Loxonema altacostatum, Palaeozygopleura muoni, Hemizyga (Hyphantozyga) granifera, Subulites (Fusispira) sp., Leptoptygma australe, and Ianthinopsis ornatus.

Johnston (1993) described a very diverse bivalve fauna (dominated by new species) from the lower

part of this unit, including Polidevcia cf. P. insolita, Deceptrix? clarkei, Nuculites sp., Nuculopsis sp., Solemyidae sp. indet., Mytilarca bloomfieldensis, Rhombopteriidae gen et sp. nov., Cornellites cattellus, C. campbelli, C. talenti, Limoptera murrumbidgeensis, Tolmaia erugisulca, Actinopteria cf. A. murrindalensis, Pseudaviculopecten etheridgei, Phorinoplax striata, Nargunella comptorae, Goniophorapravinasuta, G. duplisulca, Cypricardinia sinuosa, Sanguinolites? phlyctaenatus, Cimitaria? sp., Grammysioidea sp., Eoschizodus taemasensis, Schizodus truemani, Paracyclas proavia, P. rugosa, P. alleni, and Crassatellopsis lenticularis. From the top of the Receptaculites Limestone Member, Johnston recorded the bivalves Deceptrix? clarkei, Nuculites sp., Solemyidae sp. indet., Mytilarca bloomfieldensis, Rhombopteriidae gen et sp. nov., Cornellites cattellus, Goniophora duplisulca, Cypricardinia sinuosa, C. minima, Eoschizodus taemasensis, Schizodus truemani, Paracyclas rugosa, and Crassatellopsis lenticularis.

Campbell and Barwick (1985, 2000) described the dipnoan Dipnorhynchus kurikae from the Receptaculites Limestone Member in the Goodradigbee Valley. The placoderm Murrindalaspis wallacei was described from this level both at Taemas and in the Goodradigbee area by Long and Young (1988). Giffin (1980) documented the following vertebrate microfauna from the lower 65 m of the Receptaculites Limestone Member: Skamolepis fragilis, Ohioaspis tumulosa, Ohiolepis sp., Cheiracanthoides comptus, an indeterminate acanthodian spine, Onychodus? sigmoides, Onychodus? sp. teeth, Ligulalepis toombsi, and paleoniscoid scales. Further acanthodian fish scales including Nostolepis sp. cf. N. taimyrica and Gomphonchus? fromensis were described by Burrow (2002). Basden (2003) illustrated Cheiracanthoides sp. cf. C. wangi and ischnacanthid scales from this level at Taemas, and a scale of Murrindalaspis from the Receptaculites Limestone Member at Wee Jasper. New taxa of brachythoracid placoderms described from this area by Young (1981) include Arenipiscis westolli and Errolosteus goodradigbeensis.

Bryozoa are represented in the Receptaculites Limestone Member by *Semicoscinium vallatum* and possibly also by *Ikelarchimedes warooensis*, described by Crockford (1941) and Ross (1961), respectively.

*Tentaculites chapmani*, described by Sherrard (1967) from Portion 208, Parish of Warroo, downstream from Taemas Bridge on the north bank of the Murrumbidgee River opposite 'Shearsby's Wallpaper', may also come from this level.

The age of the Receptaculites Limestone Member, based on conodonts, is early Emsian (*perbonus* Zone) (Basden 2003).

#### Warroo Limestone Member (Dmtw on Fig. 2)

The Warroo Limestone Member also yields conodonts of *perbonus* Zone age (early Emsian), possibly extending into the overlying *inversus* Zone in the uppermost beds (Lindley 2002b, Basden 2003).

Brachiopods described by Chatterton (1973) from this unit in the Taemas area include Craniops australis, Isorthis spedeni, Resserella careyi, Muriferella hillae [=M. punctata, according to Talent et al. 2001], Aulacella philipi and A. stormeri [both assigned to Dalejina philipi by Talent et al.], Cymostrophia dickinsi, Taemostrophia patmorei, Malurostrophia minima and M. bella [both assigned to Malurostrophia flabellicauda by Talent et al.], Leptostrophia clarkei, Schuchertella murphyi, Parachonetes konincki, Spinulicosta campbelli, Ambothyris runnegari, Coelospira dayi, Cyrtina aff. C. wellingtonensis, Howittia howitti, Hysterolites sp., Delthyris hudsoni, Eoglossinotoechia linki, Pugnax oepiki, Adrena cernua [synonymised with A. expansa by Talent et al.] and Micidus shandkyddi. Campbell and Chatterton (1979) further documented Coelospira dayi, and Strusz (2000) revised Johnsonetes latus (from the lower part of the unit) and Septachonetes melanus.

The only trilobite described from this level (Chatterton et al. 1979) is *Acanthopyge* (*Lobopyge*) sp.

Johnston (1993) described bivalves, mostly new species, from the lower to middle part of the Warroo Limestone Member, including *Polidevcia* cf. *P. insolita, Deceptrix? clarkei, Nuculites* sp., *Mytilarca bloomfieldensis*, Rhombopteriidae gen et sp. nov., *Cornellites cattellus, Goniophora duplisulca, Cypricardinia sinuosa, C. minima, Eoschizodus taemasensis, Paracyclas rugosa, Crassatellopsis lenticularis,* and *C. yongei.* 

Fish remains from the Warroo Limestone Member were compared by Findlay (1996) to *Arenipiscis westolli*. Lindley (2002b) documented the acanthodian *Taemasacanthus narrengullenensis* and fragmentary ischnacanthid material including jawbones and scales, together with *Cheiracanthoides comptus* and a new species of *Onychodus*, *O. yassensis*.

#### Crinoidal Limestone Member (Dmtn on Fig. 2)

Basden (2003) assigned an *inversus* and *serotinus* Zone age (middle to late Emsian) to the Crinoidal Limestone Member. However, evidence for conodonts characteristic of the *inversus* Zone age is minimal and that zone may be absent, due to a disconformity between the Warroo Limestone Member and the Crinoidal Limestone Member (Chatterton 1973).

Findlay (1996) described fish fossils from this unit in the Taemas area, including cf. Errolosteus goodradigbeensis, cf. Arenipiscis westolli, and cf. Parabuchanosteus murrumbidgeensis. Other fish have been described from laterally equivalent strata near the top of the Taemas Limestone exposed in the Goodradigbee Valley, north of Wee Jasper. These include a new species of petalichthyid placoderm described by Young (1978) as Wijdeaspis warrooensis, and a new species of the dipnoan (lungfish) Dipnorhynchus, D. cathlesae, described by Campbell and Barwick (1999). The latter was collected approximately 197 m below the base of the Hatchery Creek Group, at a level probably equivalent to the Crinoidal Limestone Member, though lacking the distinctive crinoidal fauna associated with that unit. Immediately beneath the Hatchery Creek Group, Campbell and Barwick identified a white, thin-bedded limestone 69 m thick and commonly cross-bedded, which they interpreted as having been deposited in the intertidal zone. Only ptyctodont fish teeth, together with rare fragmentary macrofossils, are present in this limestone, which they imply is transitional between the underlying marine limestones and the overlying fresh water clastic-dominated sediments forming the Hatchery Creek Group.

#### Hatchery Creek Group

Corradigbee Formation (Dyc on Fig. 2)\_

Outcrop of the Hatchery Creek Group is largely confined to the Brindabella 1:100,000 mapsheet, where it is bounded by the Goodradigbee Valley to the east, the Burrinjuck Granite to the west, and Burrinjuck Reservoir to the north. Two formations have been recognised in this area by Hunt and Young (2010) – the Wee Jasper Formation (Dyw on Fig. 2, including conglomeratic and sandstone facies) in the lower part, overlain by the finer-grained Corradigbee Formation.

Young and Gorter (1981) described a fish fossil fauna from calcareous nodular mudstone at least 1500 m above the base of the clastic-dominated non-marine sequence that conformably overlies limestones of the Murrumbidgee Group (Taemas Limestone). This locality is now regarded as lying within the Corradigbee Formation. The diverse fauna (with updated identifications, from Hunt and Young 2010, 2011 and additional material figured in Young et al. 2010) includes the thelodontid *Turinia*? cf. *T. hutkensis*; acanthodians:

climatiid gen. et sp. indet., diplacanthiform? gen. et sp. indet., *Tareyacanthus* cf. *T. magnificus* and *Watsonacanthus*? sp.; sarcopterygians: *Gyroptychius*? *australis*, two new taxa of osteolepiforms, and an indeterminate onychodontid?; arthrodire placoderms: *Denisonosteus weejasperensis*, cf. *Denisonosteus* sp. nov., cf. *Coccosteus* sp., and *Edgellaspis gorteri* (a new arthrodire described by Hunt and Young 2011); and the antiarch placoderms *Sherbonaspis hillsi*, cf. *Sherbonaspis* sp. nov., and *Monarolepis verrucosa*. An early Middle Devonian (early to mid Eifelian) age is now ascribed to this fauna, which is designated macrovertebrate (MAV) assemblage 3 in the scheme proposed by Young (1993, 2007).

# EARLY DEVONIAN STRATIGRAPHY AROUND WINDELLAMA

#### **Bindook Group**

Tangerang Formation (Dkt on Fig. 2)

Jones et al. (1986) illustrated a variety of macrofossils from the lower part of the Tangerang Formation including the encrusting tabulate coral *Pleurodictyum* sp., brachiopods cf. *Nucleospira* sp. and cf. *Salopina* sp., and trilobites including cf. *Lioharpes* sp., *Crotalocephalus*? sp., *Acanthopyge*? (*Lobopyge*) sp., fragmentary proetid, scutellid and odontopleurid remains, together with the new species *Ananaspis ekphyma*. Although this fauna lacks precise age connotations, the stratigraphic correlation suggested by Jones et al. with the middle Windellama Limestone Member implies a Lochkovian age, based on the conodonts described by Mawson (1986).

Mawson and Talent (1999) described the brachiopod *Aulacella* sp. from the Tangerang Formation above the Windellama Limestone Member, and noted the occurrence of *Howellella* sp. and an indeterminate rhynchonellid from this level. Mawson (1975) listed the corals *Pleurodictyum megastoma*, *Cladopora* cf. *C. corrigia* and *Syringaxon* sp., bryozoans *Fenestella* sp. nov., *F. dargonensis* and an indeterminate trepostome, and a trilobite fauna including *Koneprusites* sp., *Acanthopyge australis*, *Leonaspis* sp., *Phacops* sp., scutellids, and *Cheirurus* (*Crotolocephalides*) gaertneri that suggests a Pragian age for a level about 375 m above the base of the Tangerang Formation.

Limestones in the Tangerang Formation that yield a Windellama-type condont and fish fauna were almost certainly derived from the upper Windellama Limestone Member, which was the only level to yield fish remains (Basden et al. 2000). Other limestone pods in the Tangerang Formation, which lacked this distinctive association, may have had a different provenance.

Windellama Limestone Member (Dktw on Fig. 2)

[Note that Ruth Mawson, John Talent and their colleagues from Macquarie University, who have studied the Windellama area in great detail over the past four decades, refer to this unit in their publications as a formation, rather than a member].

Mawson (1986) documented a sparse conodont fauna from the lower 128 m of the Windellama Limestone Member. She ascribed to this fauna a Pridolian (eosteinhornensis Zone) age on the basis of a single poorly preserved juvenile Pa element assigned to Ozarkodina remscheidensis eosteinhornensis; the other three specimens recovered (but not illustrated) from this interval are of no assistance in confirming the Pridolian age. The conodont fauna from the upper Windellama Limestone Member is much more diverse, with several age-diagnostic species. Conodonts described by Mawson from the upper 161 m of this unit include Amydrotaxis corniculans, A. johnsoni, Belodella devonica, B. triangularis, B. resima, Icriodus postwoschmidti, Oulodus greilingi spinosus, O. greilingi hirpex, O. aclys, O. spicula, O. tenustriata, O. walliseri, O. sp., Ozarkodina parvidentata, Panderodus unicostatus, Pedavis? sp., Wurmiella excavata excavata, W. excavata emaciata, and Zieglerodina remscheidensis remscheidensis. Mawson determined that this upper part of the Windellama Limestone Member spans the postwoschmidti/eurekaensis and delta zones of the early to middle Lochkovian (earliest Devonian). The uppermost limit of the Windellama Limestone Member is more contentious. Although Mawson suggested that the top of the unit may range as high as pesavis Zone, the evidence quoted in support of this relies on a new species of Ozarkodina (O. parvidentata) - which, as far as we are aware, is not known in sequence elsewhere locally - and a fragment of a Pa element "referred to Pedavis sp. somewhat hesitantly" (Mawson 1986:45) that elsewhere in this paper is termed cf. Pedavis sp. or Pedavis? sp. The range of Pedavis is, however, not restricted to the *pesavis* Zone (latest Lochkovian); the genus first appears in the late Ludlovian, and the species P. pesavis extends through both its nominate zone and the underlying delta Zone, according to Sweet (1988, Appendix B, Chart 4). Furthermore, Zieglerodina remscheidensis remscheidensis occurs right to the top of the QU section at Windellama; both Sweet (1988) and Mawson (1987) depict the range of this species as extending no higher than the top of the delta Zone. On balance, the conodont evidence

supports an age range of probably Pridolian to the top of the mid Lochkovian *delta* Zone for the Windellama Limestone Member in its type area. A *delta* zone conodont assemblage recovered from near the base of the Windellama Limestone Member (Percival and Sherwin 2008) in the Braidwood district, implies that the base of this unit is markedly diachronous.

Mawson and Talent (1999) described the following rhynchonelliform brachiopods (predominantly new taxa) from the Windellama Limestone Member: Schizophoria antiqua erugata, Isorthis cf. I. clivosa, Pelecymya caperata, Pelecymya? sp., Mesodouvillina (Protocymostrophia) torosa, Morinorhynchus trypeter, Asymmetrochonetes picketti, Gypidula pelagica Machaeraria formosa, lunata Hadrorhvnchia? attinarium, Sphaerirhynchia? mastodon, Atrypa nieczlawiensis, Ambothyris? inopsis, Howellella placeotextilis, H. alatextilis, H. legirupa, Reticulariopsis saginatus and Cyrtina praecedens. Associated discinid and acrotretid brachiopods include Schizotreta sp. and Opsiconidion sp. (Brock et al. 1995).

Gastropods from the Windellama Limestone Member, mostly new species described by Mawson et al. (2002) include: *Bellerophon* sp., *Ruedemannia* (*Batteniella*) calvata, *Straparollus* (Euomphalus) sp., Holopea? sp., Gyronema chico, Australonema parva, Yochelsonatia resticula, Murchisonia (Murchisonia) auctor, Domiporta laxa, Loxonema sp., Stylonema sp., Perneratia aristerospira, Subulites (Fusispira) aulakion and Vetotuba? sp.

Bell et al. (2000) described the following agglutinated foraminifera from the Windellama Limestone Member: Astrorhiza triquetra, Rhabdamminasp.B,Bathysiphonsp.,Psammosphaera cava, P. aspera, Sorosphaera confusa, S. tricella, Stegnammina cylindrica, Stomasphaera cyclops, Hemisphaerammina crassa, Tolypammina anguinea, Ammovertella sp., Ammovolummina bostryx, Serpenulina uralica and S. aulax.

Parkes (in Basden et al. 2000) illustrated representative microvertebrates (fish) from the upper 161 m (Lochkovian age) of the Windellama Limestone Member, including placoderms (a variety of scale types and bone fragments comprising buchanosteids, a possible weejasperaspid and an acanthothoracid), acanthodian remains such as scales of *Nostolepis*, scales and a tooth whorl of *Gomphonchus*?, and a dentition cone assigned to *Poracanthodes*.

#### <u>Murruin Formation</u> (Dkm on Fig. 2)

GSNSW conodont sample C2334 (Percival and Sherwin 2005) from limestone clasts in a conglomerate at the base of the Murruin Formation in Cobra Creek produced 54 identifiable conodont elements, including three specimens of *Flajsella stygia*. This species has a very restricted range in the middle part of the Lochkovian Stage of the Early Devonian, equivalent to the upper half of the *delta* Zone. However, as this sample came from clasts it provides only a maximum age that may not necessarily reflect the true depositional age of the Murruin Formation.

## EARLY DEVONIAN STRATIGRAPHY AROUND LAKE BATHURST

#### **Mulwaree Group**

Bongalaby Formation (Dwb on Fig. 2)

Etheridge (1881) first described fossils from Devonian limestone at 'Bungaralaby, Lake Bathurst', including a gastropod questionably referred to Loxonema sulculosa, and "a mutilated specimen of Conocardium". Fletcher (1943) assigned the latter specimen to C. sowerbyi, and also described and illustrated another specimen from Tarago, south of Lake Bathurst, which he designated as the neotype of that species, to replace de Koninck's specimens occurring in black argillaceous limestone from the "Yass district" (most probably Taemas), that were destroyed in the Garden Palace fire of 1882. Another species of Conocardium, C. mundulum, was described by Fletcher (1943) based on a single specimen collected from limestone at Lake Bathurst Railway Station. Ross (1961:18) recorded corals, the dasycladacean alga Receptaculites australis and the bryozoan Hemitrypa sp. A from this area. Pedder (in Pedder et al. 1970:235) noted the presence of the compound rugose coral Hexagonaria smithi smithi in Emsian limestone at the junction of Limestone and Bongaralaby creeks near Lake Bathurst Railway Station.

The occurrence of *Receptaculites australis* and *Hexagonaria smithi smithi* confirms the similarity in age between the limestones of the Lake Bathurst area and the Taemas Limestone of the Burrinjuck region. Conodonts recovered from limestones at several levels in the Bongalaby Formation (including the Lake Bathurst Limestone Member) during recent remapping of the Braidwood 1:100,000 mapsheet by the Geological Survey of NSW provide greater biostratigraphic precision in support of this correlation. However, in many cases, specific identifications are hindered by a combination of abrasion and fragmentation of conodont elements in a turbulent shallow marine environment, subsequent tectonic distortion and high CAI (5 or greater).

Lake Bathurst Limestone Member (Dwbl on Fig. 2)

Pa and Pb elements of a robust species of Amydrotaxis, close to A. druceana, were found in GSNSW conodont sample C2403 from the base of this unit. The Pa elements in particular appear to have been tumbled by wave or current action so that the denticles and lateral lobes of the basal cavity have been broken or eroded, thus preventing a definitive identification. Pickett (1980) noted that A. druceana ranged through both the pesavis and sulcatus zones of the latest Lochkovian to earliest Pragian. Elsewhere it apparently extends to the end of the Pragian (consistent with the range of the genus, which in NSW terminates in the pireneae Zone). GSNSW sample C2407, obtained from the upper part of the Lake Bathurst Limestone Member in the well-exposed and highly fossiliferous section along Bongalaby Creek, yielded a diverse and abundant fauna, including juvenile Polygnathus dehiscens or P. perbonus, Ozarkodina buchanensis, Oz. linearis, Oulodus murrindalensis, and either Pandorinellina exigua or P. philipi. This assemblage constrains the age of the sample to the *dehiscens* to *perbonus* zones of the early Emsian. The microfossils, which also include numerous fish scales and teeth, are generally broken and abraded. Burrow et al. (2010, fig. 5, K and L respectively) identified some of the acanthodian fish scales from this sample as Cheiracanthoides wangi and Gomphonchus? bischoffi. Macrofossils noted on the outcrop include the corals Syringopora and a very fine tabulate, possibly Desmidopora.

Ages of other limestones in the lower Bongalaby Formation are similar to the Pragian to early Emsian range established for the Lake Bathurst Limestone Member. In many samples, the presence of polygnathid conodont elements implies an age no older than late Pragian (*Polygnathus pireneae* Zone). The age of GSNSW sample C2526 can be restricted to the late Pragian to earliest Emsian interval (*pireneae* to *dehiscens* zones), based on the association of *Pandorinellina optima* with an undetermined polygnathid. Another sample, C2437 of comparable age, yielded specimens of *Polygnathus* (possibly *P. dehiscens*), and a few indeterminate elements of *Pandorinellina*, together with elements tentatively identified as *Ozarkodina buchanensis*.

Conodonts identified in GSNSW sample C2527 include *Panderodus unicostatus*?, *Belodella devonica*, *Pelekysgnathus* sp., *Polygnathus perbonus*, *Pandorinellina optima* or *P. prolata*, and *Pandorinellina exigua*. *Polygnathus perbonus* (also found in the lower Taemas Limestone) indicates an early Emsian (*P. perbonus-P. gronbergi* Zone) age, consistent with the ranges of the associated species that extend over neighbouring zones.

GSNSW conodont sample C2404 from the base of the upper limestone sequence in the Bongalaby Formation yielded a Pa element of *Pandorinellina exigua philipi*. Elsewhere in central NSW the range of this subspecies extends from the base of the *pesavis* Zone (late Lochkovian) to the *patulus* Zone at the top of the Emsian (Farrell 2003). Also recovered from the residue were a variety of unidentified fish scales.

A quite different clastic facies assigned to the Bongalaby Formation on the Braidwood 1:100,000 mapsheet (Fitzherbert et al. 2011), comprising reddishpurple siltstone to pale greenish grey silty mudstone, contains abundant fragmentary remains of a primitive terrestrial plant comparable with *Cooksonia* sp. This material consists of fragmentary bifurcating stems, ranging in width from 2mm to 5mm, although the width is uniform in individual fragments.

#### **Ungrouped Devonian strata**

Cunningham Formation, Copperhannia Member (Dxnc on Fig. 2)

GSNSW conodont sample C1768 was obtained from a thin-bedded calcarenite in the Copperhannia Member of the Cunningham Formation, on the Blayney 1:100,000 mapsheet (Percival 2000). Identifiable conodonts included Pa elements of *Zieglerodina remscheidensis* sensu lato, Pb and other elements assigned provisionally to *Wurmiella excavata*, *Oulodus* sp, and *Panderodus*? sp. The presence of *Z. remscheidensis* indicates a Pridoli (latest Silurian) to Early Devonian age.

#### LATE DEVONIAN

#### Lambie Group

Strathaird Formation (Dls on Fig. 2)

Samples of the Strathaird Formation that were processed for conodonts failed to yield any, the residue being dominated by eroded and polished lingulide brachiopod fragments. Probably this unit accumulated very near to the shoreline, where intertidal lingulide brachiopods were continually reworked in the swash zone. Presence of the brachiopod Cyrtospirifer in the Strathaird Formation is further indication of a marine incursion into the otherwise predominantly fluvio-lacustrine Lambie Group. Young (2007) recognised this maximum marine incursion within the Merimbula Group of the far South Coast (a correlative of the Lambie Group) as the Ettrema-Westwood transgression. In Ettrema Creek gorge on the Moss Vale 1:100,000 mapsheet, a comparable fauna with Cyrtospirifer is associated with limestone containing late Frasnian (rhenana or gigas Zone) conodonts (Pickett 1973). Conodont species present at Ettrema (identifications revised from form species described in the original report by Pickett) include *Ancyrodella curvata*, *Ancyrognathus asymmetricus*, *Apatognathus varians*, *Icriodus* sp., *Icriodus expansus*, *Palmatolepis hassi*, *Pelekysgnathus* cf. *P. planus*, *Polygnathus webbi* and *Polygnathus ettremae* [also referred to *Uyenognathus wadleighensis* by Savage 2004].

#### ACKNOWLEDGEMENTS

Geological Survey of NSW regional mapping teams collected many of the fossil samples listed herein during fieldwork in the Goulburn and Braidwood regions. Lawrence Sherwin provided identifications of graptolites. Kate Holdsworth (Geological Survey of NSW, Maitland) is thanked for cartographic expertise. The Geological Survey of NSW editorial team (Simone Meakin, Geneve Cox and Carey Martin) carefully checked an early version of this manuscript. Reviewers John Pickett and Des Strusz contributed helpful and perceptive comments that further improved the final submission. For comments on and corrections to some early and late Silurian conodont identifications we are indebted to Peep Männik and Andrew Simpson. Published with permission of the Executive Director, Geological Survey of NSW, Division of Resources and Geoscience, Maitland.

### REFERENCES

- Adrain, J.M. and Chatterton, B.D.E. (1995). The otarionine trilobites *Harpidella* and *Maurotarion*, with species from northwestern Canada, the United States and Australia. *Journal of Paleontology* 69, 307-326.
- Adrain, J.M. and Chatterton, B.D.E. (1996). The otarionine trilobite *Cyphaspis*, with new species from the Silurian of northwestern Canada. *Journal of Paleontology* 70, 100-110.
- Armstrong, H.A. (1990). Conodonts from the Upper Ordovician–lower Silurian carbonate platform of North Greenland. *Bulletin Grønlands Geologiska* Undersøgelse 159, 1-151.
- Barrick, J.E. (1974). Multielement simple cone conodonts from the Clarita Formation (Silurian), Arbuckle Mountains, Oklahoma. *Geologica et Palaeontologica* 11, 47-68.
- Basden, A.M. (1999). Emsian (Early Devonian) microinvertebrates from the Buchan and Taemas areas of southeastern Australia. *Records of the Western Australian Museum, Supplement* No. 57, 15-21.
- Basden, A.M. (2003). Devonian vertebrate microremains from southeastern Australia: correlation with

conodonts and inferred palaeoecology. *Courier* Forschungsinstitut Senckenberg **242**, 21-37.

Basden, A.M., Burrow, C.J., Hocking, M., Parkes, R. and Young, G.C. (2000). Siluro-Devonian microvertebrates from southeastern Australia. *Courier Forschungsinstitut Senckenberg* 223, 201-222.

- Bassler, R.S. (1939). The Hederelloidea, a suborder of Paleozoic cyclostomatous Bryozoa. *Proceedings of* the United States Natural History Museum 87, 25-91.
- Bauer, J.A. (1994). Siluro-Devonian Bungonia Group, Southern Highlands. *Helictite* **32**, 25-34.

Bell, K.N., Cockle, P. and Mawson, R. (2000). Agglutinated foraminifera (Silurian and Early Devonian) from Borenore and Windellama, New South Wales. *Records of the Western Australian Museum, Supplement* No. 58, 1-20.

Birkhead, P.K. (1976). Silurian stromatoporoids from Cheesemans Creek, with a survey of some stromatoporoids from the Hume Limestone Member, Yass, New South Wales. *Records of the Geological Survey of New South Wales* 17, 87-122.

Birkhead, P.K. (1978). Some stromatoporoids from the Bowspring Limestone Member Ludlovian) and Elmside Formation (Gedinnian), Yass area, New South Wales. *Records of the Geological Survey of New South Wales* **18**, 155-168.

Bischoff, G.C.O. (1987). Early and Middle Silurian conodonts from midwestern New South Wales. *Courier Forschungsinstitut Senckenberg* 89, 1-337. [imprint 1986].

Booker, F.W. (1926). The internal structures of some of the Pentameridae of New South Wales. *Journal and Proceedings of the Royal Society of New South Wales* **60**, 130-146.

Boucot, A.J., Johnson, J.G. and Link, A.G. (1969).
Redescription of *Aliconchidium* (Silurian, Pentameridae) and its variation. *Palaeontographica Abt. A* 133, 177-183.

Brock, G.A., Engelbretsen, M.J. and Dean-Jones, G. (1995). Acrotretoid brachiopods from the Devonian of Victoria and New South Wales. *Memoirs of the Association of Australasian Palaeontologists* 18, 105-120.

Brown, I.A. (1941). The stratigraphy and structure of the Silurian and Devonian rocks of the Yass–Bowning district, New South Wales. *Journal and Proceedings* of the Royal Society of New South Wales 74, 312-341.

Brown, I.A. (1949). Occurrence of the brachiopod genus *Plectodonta* Kozlowski at Bowning, New South Wales. *Journal and Proceedings of the Royal Society of New South Wales* **82**, 196-201.

Brown, I.A. (1964). A new cystoid (Pelmatozoa, Echinodermata) from the Silurian of New South Wales. *Proceedings of the Linnean Society of New South Wales* **88**, 386-391.

Brown, I.A. (1967). A Devonian echinoid from Taemas, south of Yass, N.S.W. Proceedings of the Linnean Society of New South Wales 92, 157-161. Brown, I.A. and Sherrard, K.M. (1952). Graptolite zones in the Silurian of the Yass–Bowning district of New South Wales. *Journal and Proceedings of the Royal Society of New South Wales* **85**, 127-134.

Browne, I.A. (1959). Stratigraphy and structure of the Devonian rocks of the Taemas and Cavan areas, Murrumbidgee River, south of Yass, New South Wales. *Journal and Proceedings of the Royal Society* of New South Wales **92**, 115-128.

Burrow, C.J. (2002). Lower Devonian acanthodian faunas and biostratigraphy of south-eastern Australia. *Memoirs of the Association of Australasian Palaeontologists* 27, 75-137.

Burrow, C.J, Turner, S. and Young, G.C. (2010). Middle Palaeozoic microvertebrate assemblages and biogeography of East Gondwana (Australasia, Antarctica). *Palaeoworld* **19**, 37-54.

Byrnes, J.G. (1968). Notes on the nature and environmental significance of the Receptaculitaceae. *Lethaia* **1**, 368-381.

Byrnes, J.G. (1972). Biotic and palaeoenvironmental aspects of Palaeozoic limestones (Lachlan Fold Belt). Unpublished Report, Geological Survey of NSW GS 1972/451.

Camilleri, T.T.A., Warne, M.T. and Holloway, D.J. (online 2017). Review and clarification of *Bungonibeyrichia* Copeland, 1981 (Ostracoda) from the upper Silurian–Lower Devonian of New South Wales, Australia. *Alcheringa*. http://dx.doi.org/10.10 80/03115518.2017.1296190

Campbell, K.S.W. (1965). An almost complete skull roof and palate of the dipnoan *Dipnorhynchus sussmilchi* (Etheridge). *Palaeontology* 8, 634-637.

Campbell, K.S.W. (1976). 'Yass-Taemas Excursion guide 9B'. 25<sup>th</sup> International Geological Congress, Sydney. 16pp.

Campbell, K.S.W. and Barwick, R.E. (1982). The neurocranium of the primitive dipnoan Dipnorhynchus sussmilchi (Etheridge). Journal of Vertebrate Paleontology 2, 286-327.

Campbell, K.S.W. and Barwick, R.E. (1983). Early evolution of dipnoan dentitions and a new genus *Speonesydrion. Memoirs of the Association of Australasian Palaeontologists* **1**, 17-49.

Campbell, K.S.W. and Barwick, R.E. (1984). *Speonesydrion*, an Early Devonian dipnoan with primitive toothplates. *Palaeo Ichthyologica* 2, 1-48.

Campbell, K.S.W. and Barwick, R.E. (1985). An advanced massive dipnorhynchid lungfish from the Early Devonian of New South Wales, Australia. *Records of the Australian Museum* **37**, 301-316.

Campbell, K.S.W. and Barwick, R.E. (1999). A new species of the Devonian lungfish *Dipnorhynchus* from Wee Jasper, New South Wales. *Records of the Australian Museum* **51**, 123-140.

Campbell, K.S.W. and Barwick, R.E. (2000). The braincase, mandible and dental structure of the Early Devonian lungfish *Dipnorhynchus kurikae* from Wee Jasper, New South Wales. *Records of the Australian Museum* 53, 102-128. Campbell, K.S.W. and Barwick, R.E. (2007). Structure and stratigraphy of *Speonesydrion*, and the dentition of primitive dipnoans. *Paläontologische Zeitschrift* 81, 146-159.

Campbell, K.S.W., Barwick, R.E. and Lindley, I.D. (2000). New data on the structure of the Early Devonian lungfish, *Dipnorhynchus. Alcheringa* **24**, 277-298.

Campbell, K.S.W., Barwick, R.E. and Senden, T.J. (2009). Evolution of dipnoans (lungfish) in the Early Devonian of southeastern Australia. *Alcheringa* 33, 59-78.

Campbell, K.S.W. and Chatterton, B.D.E. (1979). *Coelospira*: do its double spires imply a double lophophore? *Alcheringa* **3**, 209-223.

Campbell, K.S.W. and Talent, J.A. (1967). Malurostrophia, a new genus of stropheodontid brachiopod from the Devonian of Australia. Proceedings of the Royal Society of Victoria 80, 309-330.

- Carr, P.F., Jones, B.G. and Wright, A.J. (1980). Dating of rocks from the Bungonia district, New South Wales. *Proceedings of the Linnean Society of New South Wales* 104, 111-117.
- Chapman, F. (1909). On a new species of *Leperditia* from the Silurian of Yass, New South Wales. *Proceedings* of the Royal Society of Victoria (n.s) **22**, 1-5.
- Chapman, F. (1914). Note on an ostracod and ostracodal limestone from the Middle Devonian of New South Wales. *Journal and Proceedings of the Royal Society* of New South Wales 47, 244-247.

Chapman, F. (1934). New species of a crinoid (*Lecanocrinus*) and a cephalopod (*Ophidioceras*) from the Silurian of Yass. *Proceedings of the Royal Society of Victoria* 47, 190-195.

Chatterton, B.D.E. (1971). Taxonomy and ontogeny of Siluro-Devonian trilobites from near Yass, New South Wales. *Palaeontographica Abt. A*, **137**, 1-108.

Chatterton, B.D.E. (1973). Brachiopods of the Murrumbidgee Group, Taemas, New South Wales. *Bureau of Mineral Resources, Geology and Geophysics, Australia, Bulletin* **137**, 1-146.

Chatterton, B.D.E. and Campbell, K.S.W. (1980). Silurian trilobites from near Canberra and some related forms from the Yass Basin. *Palaeontographica Abt. A*, **167**, 77-119.

Chatterton, B.D.E., Johnson, B.D. and Campbell, K.S.W. (1979). Silicified Lower Devonian trilobites from New South Wales. *Palaeontology* 22, 799-837.

Chatterton, B.D.E. and Perry, D.G. (1979). *Acanthalomina* Prantl and Pribyl, a valid subgenus of the trilobite genus *Diacanthaspis*. *Journal of Paleontology* **53**, 1327-1342.

Clarke, W.B. (1848). On the occurrence of trilobites in New South Wales, with remarks on the probable age of the formation in which they occur. *Quarterly Journal of the Geological Society, London* **4**, 63-66.

Cockle, P. (1999). Conodont data in relation to time, space and environmental relationships in the Silurian (Late Llandovery–Ludlow) succession at Boree Creek (New South Wales, Australia). *Abhandlungen der Geologischen Bundesanstalt* **54**, 107-133.

Cook, A.G. (1994). A septate gastropod from the Silurian Bungonia Limestone, New South Wales. *Memoirs of* the Queensland Museum 35, 27-30.

Cook, A.G. (1995). A new Silurian megalodont bivalve genus from Bungonia, New South Wales. *Memoirs of* the Queensland Museum 38, 437-440.

Copeland, M.J. (1981). Bungonibeyrichia n. gen. (Ostracoda, Beyrichiidae) from New South Wales, Australia, with observations on the genus Velibeyrichia Henningsmoen, 1954. Current Research, Part A, Geological Survey of Canada Paper 81-1A, 41-44.

Cramsie, J.N., Pogson, D.J. and Baker, C.J. (1978). 'Geology of the Yass 1:100,000 Sheet 8628'. (Geological Survey of New South Wales: Sydney).

Crockford, J. (1941). Bryozoa from the Silurian and Devonian of New South Wales. *Journal and Proceedings of the Royal Society of New South Wales* 75, 104-114.

De Deckker, P. (1976). Late Silurian (late Ludlovian) conodonts from the Kildrummie Formation, south of Rockley, New South Wales. *Journal and Proceedings of the Royal Society of New South Wales* **109**, 59-69.

De Koninck, L.G. (1876-77). Recherches sur les fossils paléozoiques de la Nouvelle-Galles du Sud (Australie). *Memoires de la Société royale des Sciences de Liège, série 2*, 2, 373 pp, 25 pls [translated by T.W. Edgeworth David, Mrs David, and W.S. Dun (1898). Descriptions of the Palaeozoic fossils of New South Wales (Australia). *Memoirs of the Geological Survey of New South Wales, Palaeontology* 6, 1-298].

Drygant, D.M. (1974). Simple conodonts from the Silurian and lowermost Devonian. *Palaeontologischeskii Sbornik Bratislava* 10, 64-74.

Dun, W.S. (1904). Notes on some new species of Palaeozoic Brachiopoda from New South Wales. *Records of the Geological Survey of New South Wales* 7, 318-325.

Dun, W.S. (1907). Notes on Palaeozoic Brachiopoda and Pelecypoda from New South Wales. *Records of the Geological Survey of New South Wales* 8, 265-269.

Dun, W.S. (1927). Descriptions of Heliolitidae from the Upper Silurian, Yass, New South Wales. Based on notes by the late R. Etheridge, Junior. *Records of the Australian Museum* 15, 255-262.

Edgecombe, G.D. (1998). Early myriapodous arthropods from Australia: *Maldybulakia* from the Devonian of New South Wales. *Records of the Australian Museum* **50**, 293–313.

Edgecombe, G.D. and Ramsköld, L. (1994). Earliest Devonian phacopide trilobites from central Bolivia. *Paläontologische Zeitschrift* **68**, 397-410.

Edgell, H.S. (1955). A Middle Devonian lichid trilobite from south-eastern Australia. *Paläontologische Zeitschrift* 29, 136-145.

Proc. Linn. Soc. N.S.W., 139, 2017

Etheridge, R. Jr (1881). Notes on a collection of fossils from the Palaeozoic rocks of New South Wales, Part 1. Journal and Proceedings of the Royal Society of New South Wales 14, 247-258.

Etheridge, R. Jr (1890a). On the occurrence of the genus *Tryplasma* Lonsdale (*Pholidophyllum* Lindström) and another coral apparently related to *Diphyphyllum* Lonsdale in the Upper Silurian and Devonian rocks respectively of New South Wales. *Records of the Geological Survey of New South Wales* **2**, 15-21.

Etheridge, R. Jr (1890b). On the occurrence of the genus *Turrilepas* H. Woodward, and Annelid Jaws, in the Upper Silurian (?Wenlock) rocks of N.S.W. *Geological Magazine (dec. III)* 7 (No. 314), 337-340.

Etheridge, R. Jr (1891). The operculate Madreporaria Rugosa of New South Wales. *Records of the Australian Museum* 1, 201-205.

Etheridge, R. Jr (1892a). Descriptions of four Madreporaria Rugosa – species of the genera *Phillipsastrea*, *Heliophyllum* and *Cyathophyllum* – from the Palaeozoic rocks of New South Wales. *Records of the Geological Survey of New South Wales* 2, 165-174.

Etheridge, R. Jr (1892b). The Pentameridae of New South Wales. *Records of the Geological Survey of New South Wales* **3**, 49-60.

Etheridge, R. Jr (1894). Description of a proposed new genus of rugose coral (*Mucophyllum*). *Records of the Geological Survey of New South Wales* **4**, 11-18.

Etheridge, R. Jr (1897). On the occurrence of the genus *Chelodes*, Davidson and King, in the Upper Silurian of New South Wales. *Records of the Geological Survey of New South Wales* **5**, 67-70.

Etheridge, R. Jr (1899). On the occurrence of a starfish in the Upper Silurian Series of Bowning, New South Wales. *Records of the Australian Museum* **3**, 128-129.

Etheridge, R. Jr (1902). Additions to the Middle Devonian and Carboniferous corals in the Australian Museum. *Records of the Australian Museum* **4**, 253-262.

Etheridge, R. Jr (1904a). On the occurrence of a lituitacean in the Upper Silurian rocks of Bowning, New South Wales. *Records of the Australian Museum* 5, 75-77.

Etheridge, R. Jr (1904b). The occurrence of *Pisocrinus* in the Yass district. *Records of the Australian Museum* **5**, 289.

Etheridge, R. Jr (1904c). A monograph of the Silurian and Devonian corals of New South Wales, Part II. The genus *Tryplasma*. *Memoirs of the Geological Survey* of New South Wales, Palaeontology **13**, 41-102.

Etheridge, R. Jr (1906). The cranial buckler of a dipnoan fish, probably *Ganorhynchus*, from the Devonian beds of the Murrumbidgee River, New South Wales. *Records of the Australian Museum* **6**, 129-132.

Etheridge, R. Jr (1907). A monograph of the Silurian and Devonian corals of New South Wales. Part II. The genus *Tryplasma*. *Memoirs of the Geological Survey of New South Wales, Palaeontology* **13**, 41-102.

Etheridge, R. Jr (1913). A very remarkable species of *Spongophyllum* from the Upper Silurian rocks

of New South Wales. *Records of the Australian Museum* **10**, 35-37.

Etheridge, R. Jr (1920). Further additions to the coral fauna of the Devonian and Silurian of New South Wales (*Endophyllum schlueteri* var. *colligatum*, *Columnopora* (*Gephuropora*) duni, Vepresiphyllum falciforme and Syringopora trupanonoides). Records of the Geological Survey of New South Wales **9**, 55-63.

Etheridge, R. Jr (1921). Palaeontologia Novae Cambriae Meridionalis – Occasional descriptions of New South Wales fossils, No. 8. *Records of the Geological Survey of New South Wales* 10, 1-11.

Etheridge, R. Jr and Dun, W.S. (1898). On the structure and method of preservation of *Receptaculites australis* Salter. *Records of the Geological Survey of New South Wales* 6, 62-75.

Etheridge, R. Jr and Mitchell, J. (1890). On the identity of *Bronteus partschi*, de Koninck (non Barrande), from the Upper Silurian rocks of New South Wales. *Proceedings of the Linnean Society of New South Wales* **5**, 501-504.

Etheridge, R. Jr and Mitchell, J. (1892). The Silurian trilobites of New South Wales, with references to those of other parts of Australia. Part 1. *Proceedings* of the Linnean Society of New South Wales **6**, 311-320.

Etheridge, R. Jr and Mitchell, J. (1893). The Silurian trilobites of New South Wales, with references to those of other parts of Australia. Part 2. The genera *Proetus* and *Cyphaspis. Proceedings of the Linnean Society of New South Wales* **8**, 169-178.

Etheridge, R. Jr and Mitchell, J. (1895). The Silurian trilobites of New South Wales, with references to those of other parts of Australia. Part 3. The Phacopidae. *Proceedings of the Linnean Society of New South Wales* **10**, 486-511.

Etheridge, R. Jr and Mitchell, J. (1897). The Silurian trilobites of New South Wales, with references to those of other parts of Australia. Part 4. The Odontipleuridae. *Proceedings of the Linnean Society* of New South Wales **21**, 694-721.

Etheridge, R. Jr and Mitchell, J. (1916). The Silurian trilobites of New South Wales, with references to those of other parts of Australia. Part 5. The Encrinuridae. *Proceedings of the Linnean Society of New South Wales* **40**, 646-680.

Etheridge, R. Jr and Mitchell, J. (1917). The Silurian trilobites of New South Wales, with references to those of other parts of Australia. Part 6. The Calymenidae, Cheiruridae, Harpeidae, Bronteidae, etc., with an appendix. *Proceedings of the Linnean Society of New South Wales* **42**, 480-510.

Farrell, J.R. (2003). Late Pridoli, Lochkovian, and early Pragian conodonts from the Gap area between Larras Lee and Eurimbla, central western NSW, Australia. *Courier Forschungsinstitut Senckenberg* 245, 107-181.

Feary, D. (1986). Facies variation and controls in stromatoporoid/coral/algal reefs in the Silurian of southeast Australia. *12<sup>th</sup> International* 

Sedimentological Congress, Canberra, Australia, 24-30 August, 1986, Abstracts, 102-103.

Fergusson, C.L. and Fanning, C.M. (2002). Late Ordovician stratigraphy, zircon provenance and tectonics, Lachlan Fold Belt, southeastern Australia. *Australian Journal of Earth Sciences* 49, 423-436.

Findlay, C.S. (1996). Placoderm (Pisces: Placodermi) remains from Lower Devonian rocks at Taemas, New South Wales. *Proceedings of the Linnean Society of New South Wales* 116, 161-186.

Fitzherbert, J.F. (in press). 'Braidwood 1:100,000 Geological Sheet 8827, 2nd edition, Explanatory Notes'. (Geological Survey of New South Wales: Maitland).

Fitzherbert, J.F., Thomas, O.D., Deyssing, L., Bewert-Vassallo, K.E., Simpson, C.J. and Sherwin, L. (2011). Braidwood 1:100,000 Geological Sheet 8827, preliminary 2nd edition. (Geological Survey of New South Wales: Maitland).

Fletcher, H.O. (1938). A revision of the Australian Conulariae. *Records of the Australian Museum* 20, 235-255.

Fletcher, H.O. (1943). The genus *Conocardium* from Australian Palaeozoic rocks. *Records of the Australian Museum* **21**(4) 231-243.

Fletcher, H.O. (1946). Note on the nomenclature of *Conularia distincta* Fletcher and *Conularia tenuistriata* McCoy. *Records of the Australian Museum* **21**, 394.

Fletcher, H.O. (1964). New linguloid shells from Lower Ordovician and Middle Palaeozoic rocks of New South Wales. *Records of the Australian Museum* 26, 283-294.

Foerste, A.F. (1888). Notes on Paleozoic fossils. Bulletin of the Scientific Laboratories of Denison University 3, 117-137.

Garratt, M.J. and Wright, A.J. (1988). Late Silurian to Early Devonian biostratigraphy of southeastern Australia. In 'Devonian of the World III' (Eds N.J. McMillan, A.F. Embry A.F. and D.J. Glass). *Memoirs* of the Canadian Society of Petroleum Geologists 14, 647-662.

Giffin, E. (1980). Devonian vertebrates from Australia. *Postilla* **180**, 1-15.

Gill, E.D. (1948). A gens of dalmanitid trilobites. *Journal* and Proceedings of the Royal Society of New South Wales **82**, 16-24.

Hall, T.S. (1903). On the occurrence of *Monograptus* in New South Wales. *Proceedings of the Linnean Society of New South Wales* **27**, 654-655.

Hill, D. (1940). The Silurian Rugosa of the Yass–Bowning district, N.S.W. *Proceedings of the Linnean Society* of New South Wales **65**, 388-420.

Hill, D. (1941). The Lower Middle Devonian Rugose corals of the Murrumbidgee and Goodradigbee Rivers, N.S.W. *Journal and Proceedings of the Royal Society of New South Wales* 74, 247-276.

Hills, E.S. (1933). On a primitive dipnoan from the Middle Devonian rocks of New South Wales. *Annals and Magazine of Natural History* **11**, 634-643. Hills, E.S. (1941). The cranial roof of *Dipnorhynchus* sussmilchi (Eth. Fil.) Records of the Australian Museum **21**, 41-55.

Hoare, R.D. and Farrell, J.R. (2004). Lower Devonian Polyplacophora from New South Wales, Australia. *Palaeontology* 47, 1495-1506.

Holloway, D.J. (2013). The trilobite *Cirriticeps* gen. nov. (Proetida, Tropidocoryphidae) from the Silurian of New South Wales. *Memoirs of the Association of Australasian Palaeontologists* 44, 53-63.

Howell, B.F. (1957). The Australian Devonian sponge Devonospongia clarkei (de Koninck). Bulletin of the Wagner Free Institute of Science, Philadelphia 32, 13-16.

Hunt, J.R. and Young, G.C. (2010). Stratigraphic revision of the Hatchery Creek sequence (Early–Middle Devonian) near Wee Jasper, New South Wales. *Proceedings of the Linnean Society of New South Wales* 131, 73-92.

Hunt, J.R. and Young, G.C. (2011). A new placoderm fish of uncertain affinity from the Early–Middle Devonian Hatchery Creek succession at Wee Jasper, New South Wales. *Alcheringa* 35, 53-75.

Jaeger, H. (1967). Preliminary stratigraphical results from graptolite studies in the Upper Silurian and Lower Devonian of southeastern Australia. *Journal of the Geological Society of Australia* 14, 281-286.

Jell, P.A. (2010). Late Silurian echinoderms from the Yass Basin, New South Wales—the earliest holothurian body fossil and two diploporitan cystoids (Sphaeronitidae and Holocystitidae). *Memoirs of the Association of Australasian Palaeontologists* **39**, 27-41.

Jenkins, C. (1879). On the geology of Yass Plains. Proceedings of the Linnean Society of New South Wales 3, 21-32.

Jenkins, C.J. (1982a). Late Pridolian graptolites from the Elmside Formation near Yass, New South Wales. *Proceedings of the Linnean Society of New South Wales* 106, 167-172.

Jenkins, C.J. (1982b). Darriwilian (Middle Ordovician) graptolites from the Monaro Trough sequence east of Braidwood, New South Wales. *Proceedings of the Linnean Society of New South Wales* **106**, 173-179.

Johnston, J. (1941). Studies in Silurian Brachiopoda, 1. Description of a new genus and species. Proceedings of the Linnean Society of New South Wales 66, 160-168.

Johnston, P.A. (1993). Lower Devonian Pelecypoda from southeastern Australia. *Memoirs of the Association of Australasian Palaeontologists* 14, 1-134.

Jones, O.A. (1927). A new genus of tabulate corals from New South Wales. *Geological Magazine* 64, 438-440.

Jones, O.A. (1932). A revision of the Australian species of the coral genera *Spongophyllum* E. and H. and *Endophyllum* E. and H. with a note on *Aphrophyllum* Smith. *Proceedings of the Royal Society of Queensland* 44, 50-63.

Jones, O.A. (1936). On the Silurian corals: Cyathophyllum shearsbyi and Heliophyllum yassense. Memoirs of the Queensland Museum 11, 53-58.

Jones, O.A. (1937). The Australian massive species of the coral genus *Favosites*. *Records of the Australian Museum* 20, 79-102.

Jones, O.A. and Hill, D. (1940). The Heliolitidae of Australia, with a discussion of the morphology and systematic position of the family. *Proceedings of the Royal Society of Queensland* **51**, 183-215.

Jones, B.G., Carr, P.F. and Wright, A.J. (1981). Silurian and Early Devonian geochronology – a reappraisal, with new evidence from the Bungonia Limestone. *Alcheringa* **5**, 197-207.

Jones, B.G., Fergusson, C.L. and Zambelli, P.F. (1993). Ordovician contourites in the Lachlan Fold Belt, eastern Australia. *Sedimentary Geology* **82**, 257-270.

Jones, B.G., Hall, C.G., Wright, A.J. and Carr, P.F. (1986). The geology of the Bungonia–Windellama area, New South Wales. *Proceedings of the Linnean Society of New South Wales* 108, 267-286.

Kemežys, K.J. (1967). Studies in fossil brachiopod morphology. PhD thesis (unpublished), Australian National University, Canberra.

Klapper, G. and Johnson, J.G. (1980). Endemism and dispersal of Devonian conodonts. *Journal of Paleontology* 54, 400-455.

Lindley, I.D. (2000). Acanthodian fish remains from the Lower Devonian Cavan Bluff Limestone (Murrumbidgee Group), Taemas district, New South Wales. *Alcheringa* 24, 11-35.

Lindley, I.D. (2002a). Lower Devonian ischnacanthid fish (Gnathostomata: Acanthodii) from the Taemas Limestone, Lake Burrinjuck, New South Wales, *Alcheringa* **25**, 269-291.

Lindley, I.D. (2002b). Acanthodian, onychodontid and osteolepidid fish from the middle–upper Taemas Limestone (Early Devonian), Lake Burrinjuck, New South Wales. *Alcheringa* **26**, 103-126.

Link, A.G. (1971). Age and correlations of the Siluro-Devonian strata in the Yass Basin, New South Wales. *Journal of the Geological Society of Australia* 16, 711-722.

Link, A.G. and Druce, E.C. (1972). Ludlovian and Gedinnian conodont stratigraphy of the Yass Basin, New South Wales. *Bureau of Mineral Resources, Geology and Geophysics, Australia, Bulletin* 134, 1-136.

Long, J.A. (1986). New ischnacanthid acanthodians from the Early Devonian of Australia, with comments on acanthodian interrelationships. *Zoological Journal of the Linnean Society* 87, 321-339.

Long, J.A., Mark-Kurik, E. and Young, G.C. (2014). Taxonomic revision of buchanosteoid placoderms (Arthrodira) from the Early Devonian of southeastern Australia and Arctic Russia. *Australian Journal of Zoology* 62, 26-43.

Long, J.A. and Young, G.C. (1988). Acanthothoracid remains from the Early Devonian of New South Wales, including a complete sclerotic capsule and pelvic girdle. *Memoirs of the Association of Australasian Palaeontologists* 7, 65-80.

Lonsdale, W. (1845). Palaeozoic fauna: Polyparia, 262-269, pls 8-9. In Strzelecki P.E. de 'Physical descriptions of New South Wales and Van Dieman's Land'. London.

Mawson, R. (1975). The geology of the Windellama area, New South Wales. *Journal and Proceedings of the Royal Society of New South Wales* **108**, 29-36.

Mawson, R. (1986). Early Devonian (Lochkovian) conodont faunas from Windellama, New South Wales. *Geologica et Palaeontologica* 20, 39-71.

Mawson, R. (1987). Early Devonian conodont faunas from Buchan and Bindi, Victoria, Australia. *Palaeontology* **30**, 251-297.

Mawson, R., Smith, D. and Talent, J.A. (2002). Silicified Early Devonian (Lochkovian) gastropods from Windellama, south-eastern Australia. *Memoirs of the Association of Australasian Palaeontologists* 27, 59-73.

Mawson, R. and Talent, J.A. (1999). Silicified Early Devonian (Lochkovian) brachiopods from Windellama, southeastern Australia. *Senckenbergiana lethaea* **79**, 145-189.

Mawson, R. and Talent, J.A. (2000). The Devonian of eastern Australia: stratigraphic alignments, stage and series boundaries, and the transgression–regression pattern re-considered. *Courier Forschungsinstitut Senckenberg* 225, 243-270.

Mawson, R., Talent, J.A., Bear, V.C., Benson, D.S., Brock, G.A., Farrell, J.A., Hyland, K.A., Pyemont, B.D., Sloan, T.R., Sorentino, L., Stewart, M.I., Trotter, J.A., Wilson, G.A. and Simpson, A.G. (1989). Conodont data in relation to resolution of stage and zonal boundaries for the Devonian of Australia. In 'Devonian of the World III' (Eds N.J. McMillan, A.F. Embry A.F. and D.J. Glass). *Memoirs* of the Canadian Society of Petroleum Geologists 14, 485-527.

Mawson, R., Talent, J.A., Brock, G.A. and Engelbretsen, M.J. (1992). Conodont data in relation to sequences about the Pragian–Emsian boundary (Early Devonian) in southeastern Australia. *Proceedings of the Royal Society of Victoria* **104**, 23-56.

McLean, R.A. (1974). Chonophyllinid corals from the Silurian of New South Wales. *Palaeontology* 17, 655-668.

McLean, R.A. (1975). Lower Silurian rugose corals from central New South Wales. *Journal and Proceedings* of the Royal Society of New South Wales 108, 54-69.

McLean, R.A. (1976). Aspects of the Silurian rugose coral fauna of the Yass region, New South Wales. *Proceedings of the Linnean Society of New South Wales* 100, 179-194.

Mitchell, J. (1887). On some new trilobites from Bowning, N.S.W. *Proceedings of the Linnean Society* of New South Wales, 2<sup>nd</sup> series **2**, 435-440.

Mitchell, J. (1897). On the occurrence of the genus *Palaechinus* in the upper Silurian of New South Wales. *Proceedings of the Linnean Society of New South Wales* **22**, 258-259.

Mitchell, J. (1919). On two new trilobites from Bowning. *Proceedings of the Linnean Society of New South Wales* 44, 441-449.

Mitchell, J. (1920). Some additional trilobites from New South Wales. Proceedings of the Linnean Society of New South Wales 44, 850-856.

Mitchell, J. (1921). Some new brachiopods from the Middle Palaeozoic rocks of New South Wales. *Proceedings of the Linnean Society of New South Wales* **45**, 543-551.

Mitchell, J. (1923). The Strophomenidae from the fossiliferous beds at Bowning, New South Wales. Part 1. Stropheodonta. Proceedings of the Linnean Society of New South Wales **48**, 465-474.

Mitchell, J. and Dun, W.S. (1920). The Atrypidae of New South Wales, with references to those recorded from other States of Australia. *Proceedings of the Linnean Society of New South Wales* **45**, 266-276.

Mostler, von H. (1967). Conodonten aus dem tieferen Silur der Kitzbuhler Alpen (Tirol). *Annalen des Naturhistorischen Museums in Wien* **71**, 295–303.

Munson, T.J., Pickett, J.W. and Strusz, D.L. (2000). Biostratigraphic review of the Silurian tabulate corals and chaetetids of Australia. *Historical Biology* 15, 41-60.

Murray, S.I. and Stewart, I.R. (2001). Palaeogeographic significance of Ordovician conodonts from the Lachlan Fold Belt, southeastern Australia. *Historical Biology* 15, 145-170.

Naylor, G.F.K. (1936). The Palaeozoic sediments near Bungonia: their field relations and graptolite fauna. *Journal and Proceedings of the Royal Society of New South Wales* **69**, 123-134.

Naylor, G.F.K. (1939). Graptolites of the Goulburn district, New South Wales. Part 1. Some forms and localities. *Journal and Proceedings of the Royal Society of New South Wales* 72, 129-135.

Packham, G.H. (1968). Monograptus cf. ultimus Perner and Monograptus formosus Bouček from the Hume Series of the Yass district, New South Wales. Proceedings of the Linnean Society of New South Wales 92, 217-221.

Pedder, A.E.H. (1964). Two new genera of Devonian tetracorals from Australia. *Proceedings of the Linnean Society of New South Wales* **88**, 364-367.

Pedder, A.E.H. (1965). A revision of the Australian Devonian corals previously referred to *Mictophyllum. Proceedings of the Royal Society of Victoria* 78, 201-220.

Pedder, A.E.H. (1967). *Lyrielasma* and a new related genus of Devonian tetracorals. *Proceedings of the Royal Society of Victoria* **80**, 1-30.

Pedder, A.E.H., Philip, G.M. and Jackson, J.H. (1970). Lower Devonian biostratigraphy in the Wee Jasper region of New South Wales. *Journal of Paleontology* 44, 206-251.

Percival, I.G. (1998). The age of the Nandillyan and Narragal Limestones, Molong High, central western New South Wales. *Quarterly Notes of the Geological Survey of New South Wales* 107, 12-19. Percival, I.G. (2000). Palaeontological determinations from second-generation mapping of the Crookwell 1:100,000 sheet. *Geological Survey of New South Wales, Report* GS2000/437, 6 pp.

Percival, I.G. (2001). Palaeontological determinations from the Boorowa 1:100,000 sheet, between Cowra and Yass. *Geological Survey of New South Wales*, *Report* GS2001/532, 10 pp.

Percival, I.G. (2012a). Biotic characteristics of Ordovician deep-water cherts from eastern Australia. *Palaeogeography, Palaeoclimatology, Palaeoecology* 367-368, 63-72.

Percival, I.G. (2012b). Appendix 1: Palaeontological Report. In 'Goulburn 1:250,000 Geological Sheet SI/55-12, 2<sup>nd</sup> edition, Explanatory Notes' (compilers O.D. Thomas and D.J. Pogson) pp. 1855-1926. (Geological Survey of New South Wales: Maitland).

Percival, I.G., Quinn, C.D. and Glen, R.A. (2011). A review of Cambrian and Ordovician stratigraphy in New South Wales. *Quarterly Notes, Geological Survey of New South Wales* 137, 1-39.

Percival, I.G. and Sherwin, L. (2003). Palaeontological determinations, Gunning 1:100,000 sheet. *Geological Survey of New South Wales, Report* GS2003/524, 9 pp.

Percival, I.G. and Sherwin, L. (2004). Palaeontological determinations, Goulburn 1:100,000 sheet. *Geological Survey of New South Wales, Report* GS2004/457, 33 pp.

Percival, I.G. and Sherwin, L. (2005). Palaeontological determinations, Taralga 1:100,000 sheet. *Geological Survey of New South Wales, Report* GS2005/750, 25 pp.

Percival, I.G. and Sherwin, L. (2008). Palaeontological determinations, Braidwood 1:100,000 sheet. *Geological Survey of New South Wales, Report* GS2008/307, 49 pp.

Percival, I.G. and Zhen, Y.Y. (2007). Darriwilian conodonts of Eastern Australia: biostratigraphy and biogeographic implications. *Acta Palaeontologica Sinica* 46 (supplement, June 2007), 387-392.

Percival, I.G., Zhen, Y.Y., Pogson, D.J. and Thomas, O.D. (2008). The Upper Ordovician Kenyu Formation in the Boorowa district, southeastern New South Wales. *Proceedings of the Linnean Society of New South Wales* 129, 197-206.

Percival, I.G., Zhen, Y.Y. and Webby, B.D. (2003). Early Ordovician conodont distribution from craton to basin and island terranes in East Gondwana. In 'Ordovician from the Andes' (Eds. G.L. Albanesi, M.S. Beresi and S.H. Peralta). *INSUGEO, Serie Correlación Geológica* 17, 533-537.

Philip, G.M. (1963). Silurian echinoid pedicellariae from New South Wales. *Nature* **200**, 1334.

Philip, G.M. and Jackson, J.H. (1967). Lower Devonian subspecies of the conodont *Polygnathus linguiformis* Hinde from southeastern Australia. *Journal of Paleontology* **41**, 1262-1266.

Philip, G.M. and Pedder, A.E.H. (1967). The correlation of some Devonian limestones of New South Wales and Victoria. *Geological Magazine* **104**, 232-239.

Pickett, J.W. (1969). Middle and Upper Palaeozoic sponges from New South Wales. *Memoirs of* the Geological Survey of New South Wales, Palaeontology 16, 24 pp + 11 pls.

Pickett, J.W. (1973). Late Devonian (Frasnian) conodonts from Ettrema, New South Wales. *Journal and Proceedings of the Royal Society of New South Wales* 105, 31-37.

Pickett, J.W. (1980). Conodont assemblages from the Cobar Supergroup (Early Devonian), New South Wales. *Alcheringa* **4**, 67-88.

Pickett, J.W. (ed) (1982). The Silurian System in New South Wales. *Geological Survey of New South Wales*, *Bulletin* 29, 264 pp.

Pickett, J.W. (2010). Fossil corals of Australia, New Zealand, New Guinea and Antarctica: bibliography and index. *Memoirs of the Association of Australasian Palaeontologists* **40**, 1-189.

Pickett, J.W., Burrow, C.J., Holloway, D.J., Munson, T.J., Percival, I.G., Rickards, R.B., Sherwin, L., Simpson, A.J., Strusz, D.L., Turner, S. and Wright, A.J. (2000). Silurian biogeography of Australasia. In 'Palaeobiogeography of Australasian Faunas and Floras' (Eds. A.J. Wright, G.C. Young, J.A. Talent and J.R. Laurie). *Memoirs of the Association of Australasian Palaeontologists* 23, 127-165.

Pickett, J.W. and Jell, J.S. (1974). The Australian tabulate coral genus *Hattonia*. *Palaeontology* **17**, 715-726.

Plusquellec, Y. (2007). Histoire naturelle des pleurodictyformes (Cnidaria, Tabulata, Dévonien) du Massif Armoricain et des régions maghrébo– européennes principalement. Mémoires de la Société Géologique et Minéralogique de Bretagne **32**, 123 pp.

Plusquellec, Y. (2015). First record of the tabulate coral "Ligulodictyum" in the early Emsian of Victoria (Australia), with additional data on Australian Ligulodictyum sensu lato. Proceedings of the Royal Society of Victoria 127, 17-27.

Ramsköld, L. (1991). Pattern and process in the evolution of the Odontopleuridae (Trilobita). The Selenopeltinae and Ceratocephalinae. *Transactions* of the Royal Society of Edinburgh, Earth Sciences 82, 143-181.

Ramsköld, L. and Chatterton, B.D.E. (1992). Revision and subdivision of the polyphyletic 'Leonaspis' (Trilobita). Transactions of the Royal Society of Edinburgh, Earth Sciences 82, 333-371.

Ratte, F. (1887a). Notes on Australian fossils. Note 1. Note on some trilobites new to Australia. *Proceedings of the Linnean Society of New South Wales*, 2<sup>nd</sup> series 1, 1065-1069.

Ratte, F. (1887b). Notes on some trilobites new to Australia. *Proceedings of the Linnean Society of New South Wales, 2<sup>nd</sup> series* **2**, 95-102.

Reynolds, L. (1978). The taxonomy and palaeoecology of ostracodes from the Devonian *Receptaculites* Limestone, Taemas, New South Wales, Australia. *Palaeontographica Abt. A*, **162**, 144-203. Rickards, R.B., Packham, G.H., Wright, A.J. and Williamson, P.L. (1995). Wenlock and Ludlow graptolite faunas and biostratigraphy of the Quarry Creek district, New South Wales. *Memoirs of the Association of Australasian Palaeontologists* 17, 1-68.

Rickards, R.B. and Wright, A.J. (1997). Graptolites from the Barnby Hills Shale (Silurian, Ludlow), New South Wales, Australia. *Proceedings of the Yorkshire Geological Society* **51**, 209-227.

Rickards, R.B. and Wright, A.J. (1999). Systematics, biostratigraphy and evolution of the late Ludlow and Přídolí (Late Silurian) graptolites of the Yass district, New South Wales, Australia. *Records of the Australian Museum* **51**, 187-214.

Rickards, R.B. and Wright, A.J. (2004). *Enigmagraptus* n. gen., a new graptoloid (Přídolí, Silurian, New South Wales, Australia). *Paläontologische Zeitschrift* 78, 189-194.

Ross, J.P. (1961). Ordovician, Silurian and Devonian Bryozoa of Australia. *Bureau of Mineral Resources*, *Geology and Geophysics, Bulletin* 50, 172pp.

Savage, N.M. (2004). Uyenognathus, a new conodont genus from the Frasnian (Late Devonian) of southeastern Alaska. Alcheringa 28, 431-432.

Schultze, H-P. (1968). Palaeoniscoidea-schuppen aus dem Unterdevon Australiens und Kanadas und aus dem Mitteldevon Spitzbergens. Bulletin of the British Museum, Natural History (Geology) 16, 343-368.

Serpagli, E. and Corradini, C. (1998). New taxa of Kockelella (Conodonta) from Late Wenlock-Ludlow (Silurian) of Sardinia. Giornale di Geologia 60, 79-83.

Serpagli, E. and Corradini, C. (1999). Taxonomy and evolution of *Kockelella* (Conodonta) from the Silurian of Sardinia (Italy). In 'Studies on conodonts - Proceedings of the Seventh European Conodont Symposium' (Ed. E. Serpagli). *Bollettino della Società Paleontologica Italiana* 37, 275-298.

Shearsby, A.J. (1905). On a new species of *Rhizophyllum*, from the Upper Silurian rocks of Yass, N.S.W. *Proceedings of the Linnean Society of New South Wales* 29, 869-870.

Shearsby, A.J. (1906). Notes on the operculate Madreporaria Rugosa from Yass, New South Wales. *Geological Magazine* (dec. V) **3(12)**, 547-552.

Sherrard, K.M. (1943). Upper Ordovician graptolite horizons in the Yass–Jerrawa district, N.S.W. Journal and Proceedings of the Royal Society of New South Wales 76, 252-257.

Sherrard, K.M. (1952). The geology of the Nanima– Bedulluck district, near Yass, New South Wales. Journal and Proceedings of the Royal Society of New South Wales 85, 63-81.

Sherrard, K.M. (1960). Some Silurian lamellibranchs from New South Wales. *Proceedings of the Linnean Society of New South Wales* **84**, 356-372.

Sherrard, K.M. (1967). Tentaculitids from New South Wales, Australia. Proceedings of the Royal Society of Victoria 80, 229-245.

- Sherrard, K.M. and Keble, R.A. (1937). The occurrence of graptolites near Yass, New South Wales. *Proceedings* of the Linnean Society of New South Wales 62, 303-314.
- Sherwin, L. (1968). Ordovician and Silurian fossils from the Goulburn district. New South Wales *Geological Survey of New South Wales, Report* GS 1968/408.
- Sherwin, L. (1969). Silurian conularids from New South Wales. *Records of the Geological Survey of New South Wales* 11, 35-41.
- Sherwin, L. (1971). Trilobites of the subfamily Phacopinae from New South Wales. *Records of the Geological Survey of New South Wales* 13, 83-99.
- Sherwin, L. (1972). Ordovician graptolite–conodont associations from the Goulburn district. *Geological* Survey of New South Wales, Quarterly Notes 6, 3-5.
- Sherwin, L. (1974). Fossils from the Goulburn and Windellama districts. *Geological Survey of New South Wales, Report* GS 1974/087.
- Sherwin, L., Johnston, A. and Levitzke, D. (2006).
  Implications of a Middle Ordovician graptolite– caryocarydid association in East Gondwana. In 'Palaeogeography and Global Correlation of Ordovician Events (IGCP 503 Project "Ordovician Palaeogeography and Palaeoclimate"): Contributions of International Symposium Novosibirsk, Aug 5-7, 2006', pp. 61-62 (Academic Publishing House "Geo": Novosibirsk).
- Sherwin, L. and Strusz, D.L. (2002). Dating the Mundoonen Sandstone. *Geological Society of Australia, Abstracts* **68**, 273-274.
- Simpson, A.J. (1995). Silurian conodont biostratigraphy in Australia: a review and critique. *Courier Forschungsinstitut Senckenberg* 182, 325-345.
- Simpson, A.J., Bell, K.N., Mawson, R. and Talent, J.A. (1993). Late Silurian (Ludlow) conodonts and foraminifers from Cowombat, SE Australia. *Memoirs* of the Association of Australasian Palaeontologists 15, 141-159.
- Simpson, A.J and Talent, J.A. (1995). Silurian conodonts from the headwaters of the Indi (upper Murray) and Buchan rivers, southeastern Australia, and their implications. *Courier Forschungsinstitut Senckenberg* **182**, 79-215.
- Sokolov, B.S. (1948). Kommensalism u favositid. Izvestiya Akademii Nauk SSSR, seriya biologicheskaya 1, 101-110.
- Stauffer, C.R. (1940). Conodonts from the Devonian and associated clays of Minnesota. *Journal of Paleontology* 14, 417-435.
- Stewart, I.R. and Fergusson, C.J. (1995). Ordovician conodonts from the Lue beds, Mudgee and Sunlight Creek Formation, Goulburn, New South Wales. *Memoirs of the Association of Australasian Palaeontologists* 18, 164.
- St Joseph, J.K.S. (1942). A new pentamerid brachiopod genus from Yass, New South Wales. Annals and Magazine of Natural History, Series 11 9, 245-252.
- Strusz, D.L. (1980). The Encrinuridae and related trilobite families, with a description of Silurian species from

southeastern Australia. *Palaeontographica Abt. A*, **168**, 1-68.

- Strusz, D.L. (1982). Wenlock brachiopods from Canberra, Australia. Alcheringa 6, 105-142.
- Strusz, D.L. (1984). Brachiopods of the Yarralumla Formation (Ludlovian), Canberra, Australia. *Alcheringa* 8, 123-150.
- Strusz, D.L. (1985a). Brachiopods from the Silurian of Fyshwick, Canberra, Australia. *BMR Journal of Australian Geology and Geophysics* 9, 107-119.
- Strusz, D.L. (1985b). The orthotetacean brachiopod Morinorhynchus in the Silurian of Yass, N.S.W. Journal of Paleontology 59, 677-683.
- Strusz, D.L. (1989). Australian Phanerozoic Timescales: 3. Silurian biostratigraphic chart and explanatory notes. *Bureau of Mineral Resources, Australia, Record* 1989/33, 28 pp.
- Strusz, D.L. (1995). Timescales 3. Silurian. Australian Phanerozoic timescales, biostratigraphic chart and explanatory notes, second series. AGSO Record 1995/32, 29 pp.
- Strusz, D.L. (1996). Catalogue of Type, Figured and Cited specimens in the Commonwealth Palaeontological Collection: Palaeozoic Mollusca and Hyolitha (CPC Catalogues 6). AGSO Record 1996/49, 130pp.
- Strusz, D.L. (2000). Revision of the Silurian and Early Devonian chonetoidean brachiopods of southeastern Australia. *Records of the Australian Museum* 52, 245-287.
- Strusz, D.L. (2002). Brachiopods of the Orders Protorthida and Orthida from the Silurian of the Yass Syncline, southern New South Wales. *Alcheringa* 26, 49-86.
- Strusz, D.L. (2003). Late Silurian strophomenate brachiopods from Yass, New South Wales. *Alcheringa* 27, 1-35.
- Strusz, D.L. (2005a). Type specimens of *Spirinella caecistriata* (Silurian brachiopod) from Yass, New South Wales. *Alcheringa* 29, 29-30.
- Strusz, D.L. (2005b). Late Silurian pentameride brachiopods from Yass and Molong, New South Wales. *Alcheringa* 29, 205-228.
- Strusz, D.L. (2007a). Silurian atrypide brachiopods from Yass, New South Wales. *Alcheringa* 31, 299-337.
- Strusz, D.L. (2007b). Silurian athyridide brachiopods from Yass, New South Wales. *Memoirs of the Association of Australasian Palaeontologists* 34, 87-100.
- Strusz, D.L. (2007c). The Silurian timescale an Australian perspective. *Memoirs of the Association* of Australasian Palaeontologists 34, 157-171.
- Strusz, D.L. (2009). Silurian rhynchonellide brachiopods from Yass, New South Wales. *Proceedings of the Linnean Society of New South Wales* 130, 139-146.
- Strusz, D.L. (2010a). Silurian spiriferide brachiopods from Yass and Molong, New South Wales, and Canberra, Australian Capital Territory. *Memoirs of the Association of Australasian Palaeontologists* 39, 85-120.

Strusz, D.L. (2010b). Silurian brachiopod distribution in strata of the Canberra-Yass region, southeastern Australia. *Memoirs of the Association of Australasian Palaeontologists* 39, 147-158.

Strusz, D.L., Chatterton, B.D.E. and Flood, P.G. (1970). Revision of the New South Wales Devonian brachiopod "Spirifer" yassensis. Proceedings of the Linnean Society of New South Wales 95, 170-190.

Strusz, D.L. and Garratt, M.J. (1999). Australian communities. In 'Paleocommunities – a case study from the Silurian and Lower Devonian' (Eds. A.J. Boucot and J.D. Lawson), pp. 177-199. (Cambridge University Press: Cambridge).

Strusz, D.L. and Munson, T. (1997). Coral assemblages in the Silurian of eastern Australia: a rugosan perspective. Boletín de la Real Sociedad Española de Historia Natural, Sección Geológica 92, 311-323.

Strusz, D.L. and Nicoll, R.S. (1973). Palaeozoic fossils from the Tarago region, N.S.W. *Bureau of Mineral Resources, Geology & Geophysics Record* 1973/15, 9 pp.

Sun, Xiao-wen (1990). The proetacean trilobites from the Ludlow of the Yass Basin, N.S.W. (Australia). *Geobios* 23, 95-109.

Sweet, W.C. (1988). 'The Conodonta: Morphology, Taxonomy, Paleoecology, and Evolutionary History of a Long-Extinct Animal Phylum'. (Clarendon Press: Oxford).

Talent, J.A., Gratsianova, R.T. and Yolkin, E.A. (2001). Latest Silurian (Pridoli) to middle Devonian (Givetian) of the Asio–Australia hemisphere: rationalisation of brachiopod taxa and faunal lists; stratigraphic chart. *Courier Forschungsinstitut Senckenberg* 236, 1-221.

Talent, J.A., Mawson, R., Aitchison, J.C., Becker, R.T., Bell, K.N., Bradshaw, M.A., Burrow, C.J., Cook, A.G., Dargan, G.M., Douglas, J.G., Edgecombe, G.D., Feist, M., Jones, P.J., Long, J.A., Phillips-Ross, J.R., Pickett, J.W., Playford, G., Rickards, R.B., Webby, B.D., Winchester-Seeto, T., Wright, A.J., Young, G.C. and Zhen, Y.Y. (2000). Devonian palaeobiogeography of Australia and adjoining regions. In 'Palaeobiogeography of Australasian Faunas and Floras' (Eds. A.J. Wright, G.C. Young, J.A. Talent and J.R. Laurie). *Memoirs of the Association of Australasian Palaeontologists* 23, 167-257.

Tassell, C.B. (1980). Further gastropods from the Early Devonian Lilydale Limestone, Victoria. *Records of* the Queen Victoria Museum 69, 1-27.

Tassell, C.B. (1982). Gastropods from the Early Devonian "Receptaculites" limestone, Taemas, New South Wales. *Records of the Queen Victoria Museum* 77, 1-47.

Teichert, C. and Glenister, B.F. (1952). Fossil nautiloid faunas from Australia. *Journal of Paleontology* 26, 730-752.

Temple, J.T. (1972). Ontogenies of Devonian trilobites from New South Wales. *Geological Magazine* 109, 373-376. Thomas, A.T. (1981). British Wenlock trilobites. Part 2. Monograph of the Palaeontographical Society **134**, 57-99.

Thomas, O.D. and Pogson, D.J. (compilers) (2012). 'Goulburn 1:250,000 Geological Sheet SI/55-12, 2nd edition, Explanatory Notes'. (Geological Survey of New South Wales: Maitland).

Thomas, O.D., Pogson, D.J., Johnston, A.J., Scott, M.M., Warren, A.Y.E., Sherwin, L., Colquhoun, G.P., Watkins, J.J., Cameron, R.G., MacRae, G.P., Glen, R.A. and Vassallo, J.J. (2013). Goulburn 1:250,000 Geological Sheet SI/55-12, 2nd edition. (2 sheets). (Geological Survey of New South Wales: Maitland).

Thomson, K.S. and Campbell, K.S.W. (1971). The structure and relationships of the primitive Devonian lungfish *Dipnorhynchus sussmilchi* (Etheridge). *Bulletin of the Peabody Museum of Natural History* 38, 1-109.

Valentine, J.L., Cole, D.J. and Simpson, A.J. (2006). Silurian linguliformean brachiopods and conodonts from the Cobra Formation, southeastern New South Wales, Australia. *Proceedings of the Linnean Society* of New South Wales 127, 199-234.

VandenBerg, A.H.M. and Cooper, R.A. (1992). The Ordovician graptolite sequence of Australasia. *Alcheringa* 16, 33-85.

Walkom, A.B. (1912). Note on a new species of Favosites from the Yass District, New South Wales. Proceedings of the Linnean Society of New South Wales 36, 700-701.

Walliser, O.H. (1957). Conodonten aus dem oberen Gotlandium Deutschlands und der Karnischen Alpen. Notizblatt des Hessischen Landesamtes für Bodenforschung 85, 28-52.

Walliser, O.H. (1964). Conodonten des Silurs. Abhandlungen des Hessischen Landesamtes für Bodenforschung 41, 1-106.

Wang, C.Y. (2013). 'Silurian conodonts in China'. China University of Science and Technology Press, Hefei, 230 pp. (in Chinese with English summary).

Wang, C.Y. and Aldridge. R.J. (2010). Silurian conodonts from the Yangtze Platform, South China. Special Papers in Palaeontology 83, 1-136.

White, E.I. (1952). Australian arthrodires. Bulletin of the British Museum, Natural History (Geology) 1, 249-304.

White, E.I. (1978). The larger arthrodiran fishes from the area of the Burrinjuck Dam, N.S.W. *Transactions of the Zoological Society of London* 34, 149-262.

White, E.I. and Toombs, H.A. (1972). The buchanosteid arthrodires of Australia. *Bulletin of the British Museum, Natural History (Geology)* **22**, 379-419.

White, M.E. (1986). 'The greening of Gondwana'. (Reed Books: Sydney).

Williamson, P.E. and Rickards, R.B. (2006). Eastonian (Upper Ordovician) graptolites from Michelago, near Canberra. *Proceedings of the Linnean Society of New South Wales* 127, 133-156.

- Woodward, A.S. (1941). The headshield of a new macropetalichthyid fish (*Notopetalichthys hillsi*, gen. et sp. nov.) from the Middle Devonian of Australia. *Annals and Magazine of Natural History, Series 2* 8, 91-96.
- Wright, A.J. (1981). A new species of the brachiopod Notanoplia (Notanopliidea) from the early Devonian of New South Wales. *Records of the Australian Museum* 33, 361-368.
- Wright, A.J. and Bauer, J.A. (1995). New Silurian corals from New South Wales. *Memoirs of the Association* of Australasian Palaeontologists 18, 97-104.
- Wright, A.J. and Byrnes, J.G. (1980). Review of occurrences of halysitid corals in Devonian strata. *Alcheringa* **4**, 183-202.
- Young, G.C. (1978). A new Early Devonian petalichthyid fish from the Taemas/Wee Jasper region of New South Wales. *Alcheringa* 2, 103-116.
- Young, G.C. (1979). New information on the structure and relationships of *Buchanosteus* (Placodermi: Euarthrodira) from the Early Devonian of New South Wales. *Zoological Journal of the Linnean Society* 66, 309-352.
- Young, G.C. (1980). A new Early Devonian placoderm from New South Wales, Australia, with a discussion of placoderm phylogeny. *Palaeontographica Abt. A* 167, 10-76.
- Young, G.C. (1981). New Early Devonian brachythoracids (placoderm fishes) from the Taemas–Wee Jasper region of New South Wales. *Alcheringa* 5, 245-271.
- Young, G.C. (1985). Further petalichthyid remains (placoderm fishes, Early Devonian) from the Taemas–Wee Jasper region of New South Wales. *Bureau of Mineral Resources Journal of Australian Geology and Geophysics* **9**, 121-131.
- Young, G.C. (1993). Middle Palaeozoic macrovertebrate biostratigraphy of eastern Gondwana. In 'Palaeozoic Vertebrate Biostratigraphy and Biogeography' (Ed. J.A. Long), pp. 208-251. (Belhaven Press: London).
- Young, G.C. (2004a). Large brachythoracid arthrodires (placoderm fishes) from the Early Devonian of Wee Jasper, New South Wales, Australia. *Journal of Vertebrate Paleontology* 24, 1-17.
- Young, G.C. (2004b). A homostiid arthrodire (placoderm fish) from the Early Devonian of the Burrinjuck area, New South Wales. *Alcheringa* 28, 129-146.
- Young, G.C. (2005). Early Devonian arthrodire remains (Placodermi, ?Holonematidae) from the Burrinjuck area, New South Wales, Australia. *Geodiversitas* 27, 201-219.
- Young, G.C. (2007). Devonian formations, vertebrate faunas and age control on the far south coast of New South Wales and adjacent Victoria. *Australian Journal of Earth Sciences* 54, 991-1008.
- Young, G.C. (2009). New arthrodires (Family Williamsaspididae) from Wee Jasper, New South Wales (Early Devonian), with comments on placoderm morphology and palaeoecology. *Acta Zoologica (Stockholm)* **90** (Supplement 1), 69-82.

- Young, G.C. (2011). Wee Jasper–Lake Burrinjuck fossil fish sites: scientific background to national heritage nomination. *Proceedings of the Linnean Society of New South Wales* 132, 83-107.
- Young, G.C. and Gorter, J.D. (1981). A new fish fauna of Middle Devonian age from the Taemas/Wee Jasper region of New South Wales. *Bulletin of the Bureau of Mineral Resources, Australia* 209, 83-147.
- Young, G.C., Burrow, C.J., Long, J.A. and Choo, B. (2010). Devonian macrovertebrate assemblages and biogeography of East Gondwana (Australasia, Antarctica). *Palaeoworld* 19, 55-74.
- Zhen, Y.Y., Wright, A.J. and Jell, J.S. (2000). Rugose coral diversifications and migrations in the Devonian of Australasia. *Historical Biology* 15, 61-76.

## Appendix

Notes on Silurian conodonts (Y.Y. Zhen)

Kockelella sp. cf. K. variabilis Walliser, 1957 Fig. 4a-b

# Material

A single specimen of a Pa element, from an allochthonous limestone in the Hawkins Volcanics (GSNSW conodont sample C1862), exposed in a creek east of Meringullalong locality, about 11 km NE of Boorowa and 13.5 km south of Frogmore (GR 668193 6193200, Boorowa 1:100,000 mapsheet).

#### Remarks

Two subspecies of Kockelella variabilis have been described: K. variabilis variabilis Walliser, 1957 and K. variabilis ichnusae Serpagli and Corradini, 1998. The Pa element of K. variabilis variabilis has a wider and branched inner-lateral process, from which the Pa element of K. variabilis ichnusae is mainly differentiated by having a wider platform with a distinctive rim and an unbranched inner-lateral process. The Pa element documented here has a wide platform and an unbranched innerlateral process similar to the subspecies ichnusae, but the platform lacks the characteristic rim of that form, and the inner-lateral process is longer and narrower and differs from the holotype of K. variabilis ichnusae in bearing three denticles. It may represent a new subspecies, but given that only a sole specimen is presently known it is designated as K. sp. cf. K. variabilis. Serpagli and Corradini (1999) suggested an age range for K. variabilis extending from the late K. crassa Biozone (earliest Gorstian) to high in the Ludlow (basal Polygnathoides siluricus Biozone). However, K. variabilis variabilis was more recently reported from the lower Wenlock in Tibet (Wang, 2013:159-160, pl. 61, fig. 6) and K. variabilis ichnusae from the uppermost Wenlock of South China (Wang, 2013:160, pl. 61, figs 9-10). In New South Wales, both subspecies of K. variabilis were previously reported from the Bowspring Limestone Member (Ludlow, Ancoradella ploeckensis Biozone) and Hume Limestone Member (Ludlow, top A. ploeckensis Biozone to basal P. siluricus Biozone) of the Silverdale Formation in the Yass Basin (Link and Druce, 1972:41, pl. 3, figs 11, 12, 15, 16, text-fig. 21 (K. v. ichnusae); pl. 4, figs 1, 4, 5 (K. v. variabilis)).

> Panderodus sp. nov. Fig. 6a-s

#### Material

15 specimens from GSNSW conodont sample C1985 (allochthonous limestone block probably in the

Kerrawarry Formation), from abandoned limestone quarry at Jerrara Creek, approximately 6 km NW of Bungonia (GR 765575 6144050, Goulburn 1:100,000 mapsheet); three specimens from GSNSW conodont sample C1862 (allochthonous limestone in the Hawkins Volcanics), from limestone block exposed in a creek east of Meringullalong locality, about 11 km NE of Boorowa and 13.5 km south of Frogmore (GR 668193 6193200, Boorowa 1:100,000 mapsheet).

#### Description

A species of Panderodus consisting of shortbased Pa and Pb elements and long-based S elements with Sb, Sc and Sd elements recognized; all elements with a deep panderodid furrow on the outer-lateral face, pronounced basal wrinkles, and a posteriorly extended base, which is more or less triangular in outline in lateral view. Pa element (Fig. 6k-l) with a basally suberect and distally reclined cusp, and a short and posteriorly extended base, cusp moderately compressed laterally, biconvex, with sharp posterior margin, a narrow and inner-laterally slightly flexed anterior margin, a deep and narrow furrow on the outer-lateral face (Fig. 6k) and a broad weak carina on the inner-lateral face (Fig. 61); base with a straight to gently arched upper margin and a straight to slightly curved basal margin, tapering posteriorly. Pb element (Fig. 6d-e) with an erect cusp and a short base; cusp biconvex in cross section with a sharp posterior margin, a deep and narrow furrow on the outer-lateral face (Fig. 6d-e) and a less convex innerlateral face; base extended posteriorly, triangular in outline with straight basal and upper margins. Sb element (Fig. 6f-g, n-p) laterally compressed with a long base; cusp suberect and biconvex with a sharp posterior margin and a deep and narrow furrow on the more convex outer-lateral face. Sc element (Fig. 6j, m) strongly compressed laterally with a suberect cusp and a long and posteriorly extended base; cusp with sharp anterior and posterior margins, a flat (Fig. 6m) or less convex (Fig. 6j) inner lateral face, and a furrowed and more convex outer-lateral face; anterior margin often flexed inward (Fig. 6m); base triangular in outline with a straight upper margin and a slightly curved basal margin. Sd element (Fig. 6a-c, h-i, q-s) like Sb, but with cusp distally twisted inward.

## Discussion

This species differs from other known species of *Panderodus* by having a prominent posterior extension of the base particularly in the Pa and Pb elements (Fig. 6d-e, k-l). The Pb element is comparable with the M element of *Panderodus spasovi* Drygant, 1974 documented by Barrick (1974, pl. 3, fig. 13) from the upper Llandovery of Oklahoma, but other elements in the latter species lack extended bases.

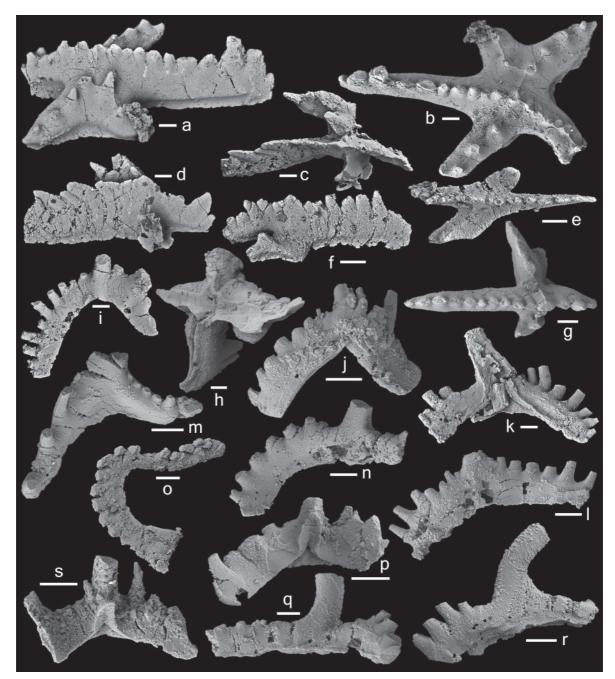


Figure 4. a-b, *Kockelella* sp. cf. *K. variabilis* Walliser, 1957; Pa element, MMMC5086, a, outer-lateral view (IY249-024), b, upper-view (IY249-002). c-h, *Kockelella maenniki* Serpagli and Corradini, 1998, Pa element, c-d, MMMC5087, c, upper view (IY249-005), d, inner-lateral view (IY249-025); e-f, MMMC5088, e, upper view (IY249-012), f, outer-lateral view (IY249-026). g, MMMC5089, upper view (IY276-020). h, MMMC5090, basal view (IY276-021). i-o, q-r, *Kockelella* sp. A; i-j, Sb element; i, MMMC5091, posterior view (IY249-018); j, MMMC5092, anterior view (IY276-018); k-n, Pb element; k, MMMC5093, basal-inner-lateral view (IY276-016); l, MMMC5094, outer-lateral view (IY276-013); m, MMMC5095, upper-inner-lateral view (IY276-014); n, MMMC5096, inner-lateral view (IY276-017); o, q-r, Sc element, o, MMMC5097, upper-posterior view (IY249-021). q, MMMC5098, inner-lateral view (IY276-015); r, MMMC5099, outer-lateral view (IY276-016). p, s, *Wurmiella excavata* (Branson and Mehl, 1933); p, Sb element, MMMC5100, posterior view (IY276-019); s, Sa element, MMMC5101, posterior view (IY277-027). a, b, from sample C1862 (limestone block in Hawkins Volcanics); all other specimens are from sample C1985 (allochthonous limestone block possibly within the Kerrawary Siltstone). Scale bar 100 µm.

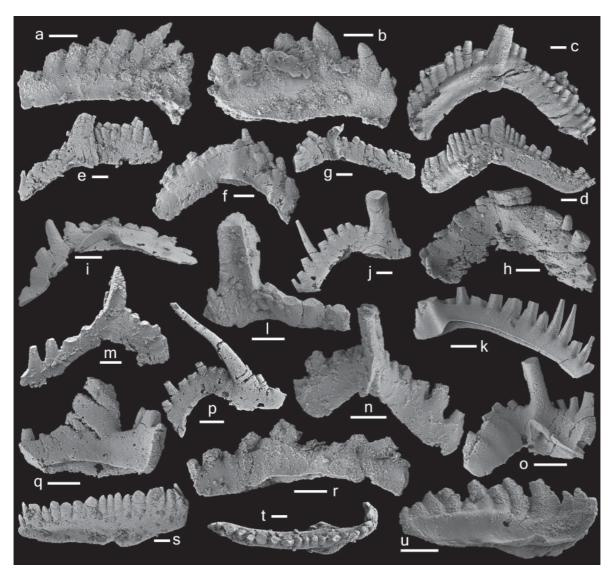


Figure 5. a-i, k-n, p-u, *Wurmiella excavata* (Branson and Mehl, 1933); a-b, Pa element; a, MMMC5102, outer-lateral view (IY276-001); b, MMMC5103, inner-lateral view (IY276-002); c-i, Pb element; c, MMMC5104, inner-lateral view (IY249-008); d, MMMC5105, outer-lateral view (IY249-011); e, MMMC5106, inner-lateral view (IY249-013); f, MMMC5107, outer-lateral view (IY276-004); g, MMMC5108, inner-lateral view (IY249-020); h, MMMC5109, inner-lateral view (IY276-003); i, MMMC5110, basal view (IY276-009); k, M element, MMMC5111, posterior view (IY277-003); l-m, Sa element; l, MMMC5112, anterior view (IY276-010); m, MMMC5113, upper-anterior view (IY249-006); n, Sb element; MMMC5114, posterior view (IY276-006); p-r, Sc element, p, MMMC5115, antero-inner-lateral view (IY249-019); q, MMMC5116, inner-lateral view (IY276-008); r, MMMC5117, inner-lateral view (IY276-011); s-u, Pa element, s-t, MMMC5118; s, outer-lateral view (IY249-023), t, upper view (IY249-009); u, MMMC5119, inner-lateral view (IY276-024); all from sample C1985 (allochthonous limestone block possibly within the Kerrawary Siltstone), except for k, from sample C1858 (Hawkins Volcanics). j, o, *Kockelella* sp. C; j, M element, MMMC5120, posterior view (IY249-017); o, Sb element, MMMC5121, posterior view (IY276-007); all from sample C1985 (allochthonous limestone block possibly within the Kerrawary Siltstone). Scale bar 100 μm.



Figure 6. a-s, *Panderodus* sp. nov.; a, from sample C1862 (Hawkins Volcanics), Sd element, MMMC5126, outer-lateral view (IY249-003); b-c, Sd element, b, MMMC5145, inner-lateral view (IY277-009); c, MMMC5127, outer-lateral view (IY249-022); d-e, Pb element, MMMC5131, d, outer-lateral view (IY277-004), e, outer-lateral view, close up showing basal wrinkles and panderodid furrow (IY277-005); f-g, Sb element; f, MMMC5132, outer-lateral view (IY277-007); g, MMMC5133, outer-lateral view (IY277-006); h-i, Sd element, MMMC5134, h, inner-lateral view (IY277-013), i, antero-basal view (IY277-012); j, m, Sc element; j, MMMC5135, inner-lateral view (IY277-022); m, MMMC5136, inner-lateral view (IY277-026); k-l, Pa element; k, MMMC5137, outer-lateral view (IY277-024); l, MMMC5138, inner-lateral view (IY277-025); n-p, Sb element; n, MMMC5139, outer-lateral view (IY277-010); o, MMMC5140, inner-lateral view (IY277-011); p, MMMC5141, lateral view (IY277-015); q-s, Sd element; q, MMMC5142, outer-lateral view (IY277-017). All specimens (except for a) from sample C1985 (allochthonous limestone block possibly within the Kerrawary Siltstone). Scale bar 100 μm unless otherwise indicated.

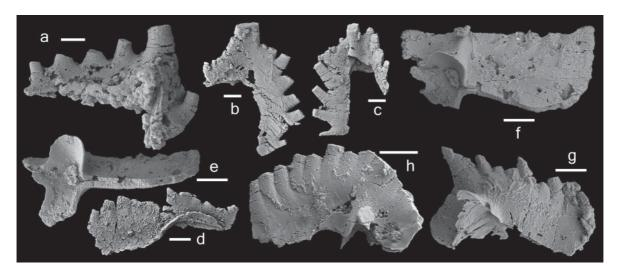


Figure 7. a-c, *Kockelella* sp. B; a, Pa element; MMMC5128, posterior view (IY276-015); b-c, Sb element; b, MMMC5129, anterior view (IY249-014); c, MMMC5130, posterior view (IY249-016). d-h, *Ozarkodina* sp.; from sample C1985 (allochthonous limestone block possibly within the Kerrawary Siltstone); d-f, Pa element; d, MMMC5122, inner-lateral view (IY249-010); e-f, MMMC5123, e, basal view (IY277-001), f, inner-lateral view (IY277-002); g-h, Pb element; g, MMMC5124, outer-lateral view (IY276-022); h, MMMC5125, inner-lateral view (IY276-023). Scale bar 100 μm.