Journal of the Iowa Academy of Science: JIAS

Volume 113 | Number 1-2

Article 6

2006

Relation of Riparian Buffer Strips to In-Stream Habitat, Macroinvertebrates and Fish in a Small Iowa Stream

Jeremy P. Duehr *Iowa State University*

Michael J. Siepker *Iowa State University*

Clay L. Pierce *Iowa State University*, cpierce@iastate.edu

Thomas M. Isenhart

Iowa State University, isenhart@iastate.edu

Copyright © Copyright 2007 by the Iowa Academy of Science, Inc. Follow this and additional works at: https://scholarworks.uni.edu/jias

Part of the Anthropology Commons, Life Sciences Commons, Physical Sciences and Mathematics Commons, and the Science and Mathematics Education Commons

Recommended Citation

Duehr, Jeremy P.; Siepker, Michael J.; Pierce, Clay L.; and Isenhart, Thomas M. (2006) "Relation of Riparian Buffer Strips to In-Stream Habitat, Macroinvertebrates and Fish in a Small Iowa Stream," *Journal of the Iowa Academy of Science: JIAS, 113(1-2),* 49-55. Available at: https://scholarworks.uni.edu/jias/vol113/iss1/6

This Research is brought to you for free and open access by UNI ScholarWorks. It has been accepted for inclusion in Journal of the Iowa Academy of Science: JIAS by an authorized editor of UNI ScholarWorks. For more information, please contact scholarworks@uni.edu.

Relation of Riparian Buffer Strips to In-Stream Habitat, Macroinvertebrates and Fish in a Small Iowa Stream

JEREMY P. DUEHR¹, MICHAEL J. SIEPKER²

Department of Animal Ecology, Iowa State University, Ames, Iowa 50011

CLAY L. PIERCE

U. S. Geological Survey, Iowa Cooperative Fish and Wildlife Research Unit, Iowa State University, Ames, Iowa 50011

THOMAS M. ISENHART

Department of Natural Resource Ecology and Management, Iowa State University, Ames, Iowa 50010

Macroinvertebrate and fish habitat is often degraded as a result of agriculture. Riparian buffer strips are commonly used to counteract the negative effects of agriculture in headwater streams. We assessed the relation of multi-aged riparian buffer strips to in-stream habitat, macroinvertebrate and fish assemblages in an Iowa stream. In-stream habitat, macroinvertebrates, and fish were sampled from two buffered sites and two unbuffered sites, with the greatest substrate, water depth, and velocity heterogeneity occurring in buffered sites. The highest macroinvertebrate richness (11) as well as fish species richness (14), diversity (1.99) and IBI score (37) were found in the site buffered the longest. Habitat heterogeneity and fish community richness and diversity were greater in buffered sites than unbuffered sites making them possible indicators with which short-term stream recovery can be measured.

INDEX DESCRIPTORS: Fish, invertebrares, habitat, riparian buffer, stream.

Degradation of in-stream habitat for macroinvertebrates and fish is a well-documented consequence of intensive agriculture (Gorman and Karr 1978, Paragamian 1990, Richards and Minshall 1992, Richards et al. 1993, Liang 1995, Waters 1995, Larimore and Baley 1996, Wang et al. 1997). In Iowa, more than 80% of counties in the Western Corn Belt Plains Ecoregion (Omernik 1987) have been converted from native prairies and are now dedicated to corn, soybeans, and forage livestock (Burkhart et al. 1994). Cultivation of tall grass prairie lowers rate of water infiltration, increases polluted surface runoff, and lowers allochthonous energy inputs (Karr and Schlosser 1978, Menzel 1981, Scott et al. 1986, Karr 1991, Weaver and Garman 1994). The resulting altered hydrology and channel morphology of Iowa streams has lead to homogenous, channelized streams (Menzel et al. 1984); thereby contributing to problems with perennial stream health and productivity (Pajak et al. 1995, Isenhart et al. 1997, Basnyat et al. 2000). Headwater streams are among the most effected due to their close proximity and

² Current address: Missouri Department of Conservation, 551 Joe Jones Blvd., West Plains, Missouri 65775

subsequent maximum interface with agricultural areas (Karr and Schlosser 1978, Karr et al. 1985, Liang 1995).

One of the more promising approaches to restoring streams and maintaining water quality in agricultural regions is the establishment of riparian buffers. Castelle et al. (1994) described riparian buffers as vegetated zones, situated between streams and adjacent agricultural areas, intended to 'buffer' the stream from agricultural effects. An effective buffer design consists of three zones containing trees, shrubs, and an outer zone of native grasses (Isenhart et al. 1997). Trees and shrubs provide permanent root structure close to the stream holding the bank while native grasses dissipate energy of surface runoff, thereby increasing infiltration. Riparian management systems (RIMS) established along Bear Creek, Iowa are an example of such multi-species riparian buffer strips (Schultz et al. 1995).

The purpose of this study was to examine in-stream habitat conditions and two biological indicators (i.e., macroinvertebrate and fish assemblages) in relation to RIMS of varying age along Bear Creek. Objectives of our study were to observe 1) stream current velocities, depth, and substrate composition, 2) fish assemblage structure and richness, and 3) macroinvertebrate assemblage structure and richness in stream reaches with or without RIMS. We expect to observe the highest fish and

Current address: Westwood Professional Services, 7699 Anagram
 Dr., Eden Prairie, Minnesota 55344
 Current address: Missouri Department of Conservation, 551 Joe

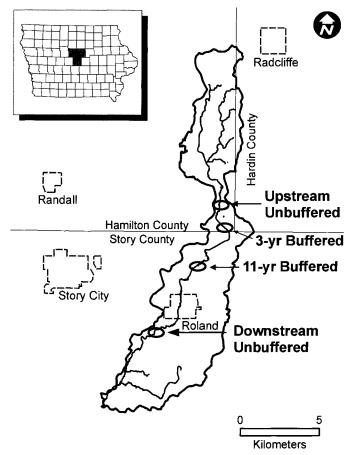


Fig. 1. Locations of four sampling sites on Bear Creek, a third order tributary to the Skunk River in the North Central Iowa counties of Hamilton, Hardin and Story. Upstream unbuffered and downstream unbuffered sites did not have established riparian buffers. The 3-yr buffered and 11-yr buffered had riparian buffers established for three and nine years, respectively.

macroinvertebrate assemblage richness where RIMS have been established the longest.

STUDY SITE

Bear Creek is typical of small prairie streams located within the Des Moines Lobe Sub-Ecoregion of north central Iowa (Griffith et al. 1994, Anderson and Bishop 1996). It is a third order tributary to the Skunk River in the Iowa counties of Hamilton, Hardin and Story (Fig. 1). The stream course is 38.2 km of perennial and intermittent stream sections. Watershed area is approximately 7,660 ha and has been dominated by intensive row-crop agriculture and pasture since 1953 (Anderson and Bishop 1996). Artificial drainage of wetlands and marshes in the upper watershed was completed around 1902, and ditch dredging completed shortly afterwards (Isenhart et al. 1997). Installation of RIMS began in the Bear Creek watershed in 1990 (Schultz et al. 1995 and Isenhart et al. 1997).

Four sampling sites were selected based on length of time that the stream stretch had been buffered, or by the absence of any buffering vegetation. The first sire (upstream unbuffered) had no planted vegetative buffer and consisted of heavily grazed pasture

up to the stream edge with portions lacking ground cover. The drainage area above this site was approximately 2550 ha. The second site (3-yr buffer), with RIMS installed three years prior to our study, was located downstream of the upstream unbuffered site and had a watershed area of nearly 2710 ha. The third site (11-yr buffer) had RIMS installed 11 years prior to the study, and a watershed area of approximately 3280 ha. A fourth, unbuffered site (downstream unbuffered) was located downstream of the 11yr buffer site and had a watershed area of approximately 5240 ha. Fish and habitat sampling of three sites; upstream unbuffered, 3yr buffer and 11-yr buffer, occurred during October of 2000 while fish and habitat sampling of the downstream unbuffered site and all macroinvertebrate sampling was completed in April of 2001. A mixed season sampling of fish populations may influence our results due to seasonally induced changes in fish behavior and physiology, as well as changes in habitat and water quality (Pope and Willis 1996).

METHODS

Habitat Sampling

At each site, twenty transects spaced every two-mean stream widths were sampled perpendicular to the stream channel (Simonson et al. 1994). Lengths of streambed sampled were: upstream non-buffered (53 m), 3-yr buffered (73 m), 11-yr buffered (140 m), and downstream non-buffered (201 m). Stream depth (m), current velocity (m/sec) and substrate composition were recorded at four evenly spaced points along each of the 20 transects. Current velocity was measured at 60% of water depth when depth < 0.75 m and at 20 and 80% of depth when depth was > 0.75 m using a Marsh McBirney Model 2000 Flomate Portable Water Flometer. Substrate was visually estimated within 0.5 m \times 0.5 m quadrats centered at each point. Substrate was classified into one of nine categories: coarse particulate organic matter (CPOM), clay (<0.004 mm), mud/silt (0.004-0.062 mm), sand (0.062-2 mm), gravel (2-64 mm), cobble (64-256 mm), boulder (> 256 mm), bedrock (solid, uniform rock bottom), and riprap (artificial rock) (Simonson et al. 1994). Mean and coefficient of variation (CV) of depth and velocity were determined for each site. CVs were calculated as the standard deviation divided by the mean, multiplied by 100 (Ott and Longnecker 2001).

Macroinvertebrate Sampling

Habitat data were used to divide each stream section into three main habitats: pools, riffles, and runs (Hauer and Resh 1996). The stream stretch was mapped, and one transect from each habitat was sampled to provide a quantitative estimate of macroinvertebrate families present. A modified Hess sampler (area = 0.11 m^2 capture net mesh = $363 \mu m$; Karr and Kerans 1992) was pressed into the streambed, the enclosed substrate mixed by hand to a depth of 5 cm, and left in place until all debris had settled. Invertebrates were washed from the cod end of the catch net into a #30 sieve (mesh size 600 μm), retaining only macroinvertebrates for analysis. The large macroinvertebrates were identified to family in the field whereas the remaining sample was placed in a 500 ml collection bottle and preserved with 70% ethanol (Hauer and Resh 1996). Preserved macroinvertebrates were identified to family and feeding guild (Merritt and Cummins 1995) and tolerance level determined in the lab. Tolerance levels range from zero to ten with zero being the most intolerant and 10 the most tolerant (Barbour et al. 1999).

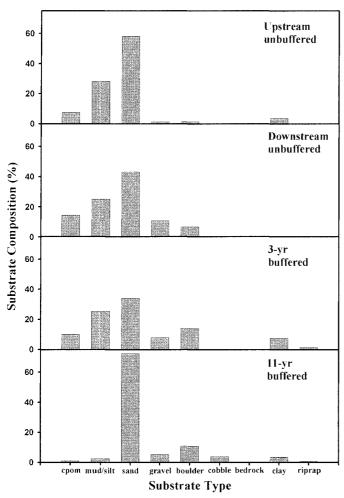


Fig. 2. Distribution of substrates sampled by site on Bear Creek, Iowa during the fall of 2000 and spring of 2001. Substrates are reported as a percentage of the total in each site.

Fish Sampling

Fish were collected in each site within the area delineated by our 20 habitat transects. Fish collection was completed with a single upstream pass in a zigzag motion using a DC backpack electrofishing unit (Smith-Root Inc. Model 15-C, POW Electrofisher, 300 volts, 40 Hz, 6 amps) with two dip netters. Fish were enumerated and identified to species before being released. Species richness was reported as the total number of species present whereas species relative abundance was reported as percent of individual fish species in the total catch for each site. Fish species diversity (Shannon-Weiner) was calculated for fish communities at each site (Shannon and Weaver 1949). Additionally, an Index of Biotic Integrity (IBI) was calculated for the fish assemblage at each site as a measure of stream biological health (Wilton 2004).

RESULTS

Habitat

Substrate composition varied among sites; however, all sites were dominated by sand (Fig. 2) with mud/silt the second most

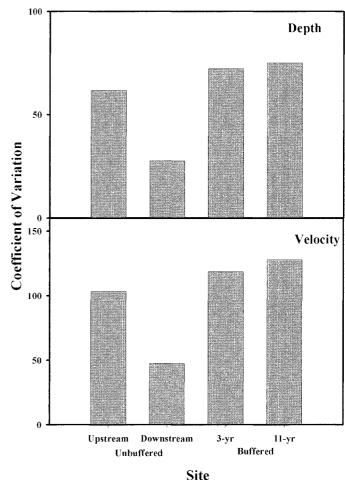


Fig. 3. Coefficient of variation of depth and velocity by site sampled on Bear Creek, Iowa during 2000 and 2001. Coefficient of variation was calculated using means from each of 20 transects spaced two mean stream widths.

common substrate in three of the four sites. Coarse particulate organic matter (CPOM) was found in greater percentages in the 3-yr (14.5%) and 11-yr (10.1%) buffered sites than in either the upstream (7.5%) or downstream (1%) unbuffered sites. Buffered sites also had greater percentages of gravel, cobble, and riprap substrates (Fig. 2). The riprap was not implemented as part of RIMS but rather a preexisting condition found on one bank at the downstream end of the 11-yr buffered site. It is not likely that riprap had a marked effect on current velocity and stream structure due to its location. In addition, it is not likely that the percent of riprap, an artificial substrate, varied among sites because of the presence or absence of RIMS; therefore, riprap was excluded from further analysis.

The 11-yr buffered site had the highest mean depth (0.14 \pm 0.11 m) of all sites sampled in 2000. The average depth of the downstream unbuffered site, sampled in the spring of 2001, was greater than all others at 0.34 \pm 0.09 m. Depth CV for buffered sites showed a higher degree of variability than unbuffered sites (Fig. 3).

Mean current velocity was also very similar for sites sampled in the fall (0.02 \pm 0.03 m/sec) while much higher for the downstream unbuffered site sampled in the spring (0.28 \pm

Tabl	e 1.	Family	names,	feeding	guilds,	and	tolerances	levels	of	macroinvertebrate	s collected	in :	Bear	Creek,	Iowa,	
sprin	g 200	1.		_												
-	_															

	,		Site						
Families	Functional Group	Tolerance	Upstream Unbuffered	Downstream Unbuffered	3-yr Buffered	11-yr Buffered			
Aeshnidae	predators	3	-	-	X	_			
Caenidae	collectors	7	X	X	-	_			
Calopterygidae	predators	6	-	X	-	X			
Carabidae	predators	4	-	-	-	X			
Ceratopogonidae	predators	6	X	-	-	-			
Chironomidae	collectors	6	X	X	X	X			
Coenagrionidae	predators	8	X	-	X	-			
Corixidae	predators	10	-	-	-	X			
Culicidae	collectors	8	-	X	-	-			
Dixidae	collectors	8	-	X	-	-			
Elmidae	collectors	5	X	X	X	=			
Ephemeridae	collectors	6	X	-	X	_			
Halipidae	shredders	5	-	X	-	X			
Hyalellidae	collectors	6	X	-	X	X			
Hydropsychidae	collectors	5	X	-	-	X			
Leptophelbiidae	collectors	4	-	-	X	X			
Libellulidae	predators	9	-	-	-	X			
Mermithidae	parasites	5	X	X	-	X			
Simuliidae	collectors	6	-	-	X	-			
Tipulidae	shredders	4	X	-	X	X			

0.13 m/sec). The highest velocity CV was observed in the 11-yr buffered site, suggesting a greater variation in current velocity within this site (Fig. 3).

Macroinvertebrates

The 11-yr buffered site contained the greatest macroinvertebrate family richness (11) (Table 1). The upstream unbuffered site, 3-yr buffered site and the downstream unbuffered site contained ten, nine, and eight families, respectively. The lowest tolerance value was found in the 3-yr buffered site with Aeshnidae having a tolerance of 3. All sites except the downstream unbuffered site exhibited families with tolerances of 4, with the primary family in this range being Tipulidae. The 11-yr buffer site expressed the highest tolerances in the study producing Libellulidae and Corixidae with tolerances of 9 and 10, respectively. Collector families were the most common group in both unbuffered sites and in the 3-yr buffer site (Fig. 4). Families of shredders and collectors were equally prominent within the 11-yr buffered site.

Fish

A total of fourteen fish species from five families were collected among the four sites. All fourteen species sampled were found in the 11-yr buffered site (Table 2), which also had the highest diversity (1.99) and IBI score (37). Species included seven Cyprinids, three Ictalurids, two Centrarchids, one Catostomid and one Percid (Table 2). Bluntnose Minnow Pimephales notatus, creek chub Semotilus atromaculatus, and common shiner Luxilus cornutus, were the most abundant species at this site representing 40%, 12%, and 10% of the catch, respectively. The downstream unbuffered site had the next highest species richness (8) and diversity (1.62), yet scored third highest on IBI (20). Again, the

bluntnose minnow was the most dominant (34%) followed by bigmouth shiner *Notropis dorsalis* (28%) and creek chub (15%) (Table 2). Seven species were collected at the 3-yr buffered site, while five species were collected at the upstream unbuffered site (Table 2). Bigmouth shiner, bluntnose minnow, and creek chub dominated the catch in both the 3-yr buffered and unbuffered upstream sites resulting in diversities of 1.38 and 1.15

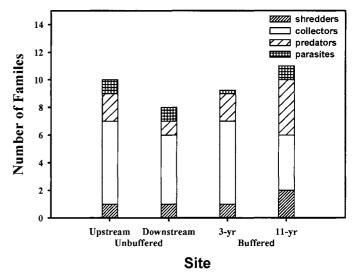


Fig. 4. Number of macroinvertebrate families captured within each site on Bear Creek, Iowa during the fall of 2000 and spring of 2001. Each family is grouped into one of four trophic feeding guilds.

Table 2. Families, names, and number of fish species captured by site in Bear Creek, Iowa, fall 2000 and spring 2001.

Family	Site						
Common Name	Scientific Name	Upstream Unbuffered	3-yr Buffered	11-yr Buffered	Downstream Unbuffered		
Cyprinidae							
Central stoneroller	Campostoma anomalum	3	18	16	50		
Common shiner	Luxilus cornutus	4	30	11	59		
Bigmouth shiner	Notropis dorsalis	87	76	158	36		
Sand shiner	Notropis stramineus	-	-	-	9		
Bluntnose minnow	Pimephales notatus	85	95	77	249		
Fathead minnow	Pimephales promelas	-	-	-	8		
Creek chub	Semotilus atromaculatus	30	42	35	74		
Catostomidae							
White sucker	Catostomus commersoni	-	2	1	37		
Ictaluridae							
Black bullhead	Ameiurus melas	-	_	_	4		
Yellow bullhead	Ameiurus natalis	-		-	5		
Stonecat	Noturus flavus	-	_	_	4		
Centrarchidae	ý						
Bluegill	Lepomis macrochirus	-	_	_	9		
Green sunfish	Lepomis cyanellus	-	1	_	20		
Percidae	1						
Johnny darter	Etheostoma nigrum	-	12	17	58		

respectively. The 3-yr buffered site scored second highest on IBI (24) and the unbuffered upstream site scored lowest (10).

DISCUSSION

Although fine sediments dominated all sites, our results suggest greater substrate heterogeneity (more coarse substrates) in buffered sites compared to unbuffered sites. In addition, greater depth and velocity CV's were noted in buffered sites than unbuffered sites, which suggests greater geomorphic diversity in buffered sites (Schlosser and Karr 1981, Talmage et al. 2002). In headwater streams of this region, a greater variation of depth likely indicates the availability of deepwater habitats, which may be important refugia during periods of stream intermittency.

Fish diversity is often positively associated with habitat complexity (Gorman and Karr 1978, Schlosser 1982, Sedell et al. 1990). In our study, fish communities were the most diverse in the 11-yr buffered site, where substrates were the most diverse and depth and velocity CV were the greatest. However, the downstream unbuffered site (the most downstream site) had higher fish diversity than the 3-yr buffered site; interestingly, IBI score was greater in the 3-yr buffered site than the downstream unbuffered site. One explanation may be that landscape position and greater catchment areas have also been shown to result in higher fish diversity in downstream sites (Stehr and Branson 1938, Fausch et al. 1984, Snodgrass and Meffe 1998); however, the substrate and depth diversity in the 3-yr buffered site may provide greater potential for a healthy fish community than the more homogenous habitats of the downstream unbuffered site.

The overall fish community was dominated by tolerant species (i.e., bluntnose minnow, creek chub, and bigmouth shiner), widespread in earlier collections of Bear Creek and other small central Iowa streams (Starrett 1950, Liang 1995). Only one species (stonecat *Noturus flavus*) is considered intolerant (Barbour et al. 1999) and it was found in the 11-yr buffer site. Though our

sites were adequately spaced, streams act as conduits for non-point source pollutants, thereby affecting the water quality of the entire system. Tolerance ratings of some intolerant species can be based on a combination of water and habitat quality. Localized improvements in habitat quality, without similar improvements in water quality, may not increase the numbers of intolerant species. Large-scale and long-term agricultural disturbances in a watershed can limit the recovery of stream diversity for many decades (Harding et al. 1998). However, the expansion of buffer strips along the corridor of Bear Creek may increase water and habitat quality, and the movement and survival of intolerant species, while concurrently promoting establishment of macroinvertebrate communities.

Macroinvertebrate community richness did not vary by more than three families among sites; however, this is common in streams affected by intensive agriculture (Delong and Brusven 1998). All macroinvertebrate families collected in this study were primarily tolerant of non-point source pollution and sedimentation. Future monitoring of macroinvertebrates as the restoration of riparian areas continues may reveal colonization of more intolerant species.

Although this study lacks pre-restoration sampling of buffered sites and was limited to one stream with two sites per treatment, our results suggest enhancement of instream habitat and fish communities in the presence of buffer strips. The number of macroinvertebrate families found at a stream site, in the spring of the year, may not be a good indicator of stream recovery due to a potential lack of adults vulnerable to sampling. Indeed, bottom substrate and fish communities did show differences among sites, suggesting that the riparian buffer strips may positively influence stream morphology, substrate, and fish communities. We suggest future studies to investigate the effectiveness of buffer strips by expanding sampling to include pre-restoration information, water quality sampling, and more sites on additional streams maintained over longer time periods, thereby providing sufficient data for more rigorous analysis.

ACKNOWLEDGEMENTS

The authors would like to thank Iowa State University and the Iowa State University Department of Forestry for providing an undergraduate research assistantship for M. Siepker throughout the study. The Iowa Cooperative Fish and Wildlife Research Unit provided equipment for fish collection while the macroinvertebrate collecting material was obtained from Jeffrey Kopaska (ISU Department of Animal Ecology). Gregory Gelwicks and an anonymous reviewer provided comments, which greatly enhanced this manuscript. Travis Paul, Kirk Hansen, Andy Fowler, Brandon Harland, and Paul Port assisted with field collection and sample identification. Joe Herring provided the study area map.

LITERATURE CITED

- ANDERSON, K. L. and T. R. BISHOP. 1996. Historical analysis of fifty years of agricultural land use in the Storm Lake and Bear Creek watersheds. Progress Report and Renewal Request prepared for the Leopold Center for Sustainable Agriculture Advisory Board of Directors.
- BARBOUR, M. T., J. GERRITSEN, B. D. SNYDER, and J. B. STRIBLING. 1999. Rapid bioassessment protocols for use in streams and wadeable rivers: periphyton, benthic macroinvertebrates, and fish, second edition. EPA 841-B-99-002. U. S. Environmental Protection Agency, Office of Water, Washington, D. C.
- BASNYAT, P., L. TEETER, B. G. LOCKABY, and K. M. FLYNN. 2000. Land use characteristics and water quality: A methodology for valuing of forested buffers. Environmental Management 26:153–161.
- BURKHART, M. R., S. L. OBERLE, M. J. HEWITT, and J. PICKUS. 1994. A framework for regional agroecosystems characterization using the Natural Resources Inventory. Journal of Environmental Quality 23:866-874.
- CASTELLE, A. J., A. W. JOHNSON, and C. CONOLLY. 1994. Wetland and stream buffer size requirements-a review. Journal of Environmental Quality 23:878–882.
- DELONG, M. D. and M. A. BRUSVEN. 1998. Macroinvertebrate community structure along the longitudinal gradient of an agriculturally impacted stream. Environmental Management 22(3):445–457.
- FAUSCH, K. D., KARR, J. R., and P. R. YANT. 1984. Regional application of an index of biotic integrity on stream fish communities. Transactions of the American Fisheries Society 113:39–55.
- GORMAN, O. T. and J. R. KARR. 1978. Habitat structure and stream fish communities. Ecology 59:507–515.
- GRIFFITH, G. E., J. M. OMERNIK, T. F. WILTON, and S. M. PIERSON. 1994. Ecoregions and subregions of Iowa a framework for water quality assessment and management. Journal of the Iowa Academy of Science 101(1):5–13.
- HARDING, J. S., E. F. BENFIELD, P. V. BOLSTAD, G. S. HELFMAN, and E. B. D. JONES, III. 1998. Stream biodiversity: The ghost of land use past. Proceedings of the National Academy of Sciences 95:14843–14847.
- HAUER, F. R. and V. H. RESH. 1996. Benthic macroinvertebrates. Pages 339–369. In: Methods in Stream Ecology. F. R. Hauer, and G. A. Lamberti (eds.). Academic Press, San Diego, California.
- ISENHART, T. M., R. C. SCHULTZ, and J. P. COLLETTI. 1997. Watershed restoration and agricultural practices in the Midwest: Bear Creek of Iowa. Pages 318–334. *In*: Watershed Restoration: Principles and Practices. J. E. Williams, C. A. Wood, and M. P. Dombeck (eds.). American Fisheries Society, Bethesda, Maryland.
- KARR, J. R. 1991. Biological integrity: a long neglected aspect of water resource management. Ecological Applications 1:66–84.
- KARR, J. R. and B. L. KERANS. 1992. Components of biological integrity: their definition and use in development of an invertebrate IBI. Pages 1–16. In T. P. Simon, and W. S. Davis (eds.). Proceedings of the 1991 Midwest Pollution Control Biologists Meeting. U. S. Environmental Protection Agency Report 905/r-92/003. U. S. Environmental Protection Agency Region V, Environmental Sciences Division, Chicago.

- KARR, J. R. and I. J. SCHLOSSER. 1978. Water resources and the land-water interface. Science 201:229–234.
- KARR, J. R., L. A. TOTH, and D. R. DUDLEY. 1985. Fish communities of midwestern rivers: a history of degradation. BioScience 35:90–95.
- LARIMORE, R. W. and P. B. BAYLEY. 1996. The fishes of Champaign county, Illinois, during a century of alterations of a prairie ecosystem. Illinois Natural History Survey Bulletin 35:53–183.
- LIANG, S. 1995. Fish communities in small agricultural streams of Iowa: Relationships with environmental factors. Ph.D. Dissertation. Iowa State University.
- MENZEL, B. W. 1981. Iowa's waters and fishes: a century and a half of change. Proceedings of the Iowa Academy of Science 88(1):17–23.
- MENZEL, B. W., J. B. BARNUM, and L. M. ANTOSCH. 1984. Ecological alterations of Iowa prairie-agricultural streams. Iowa State Journal of Research 59(1):5–30.
- MERRITT, R. W. and K. W. CUMMINS. 1995. An introduction to the aquatic insects of North America. Third Edition. Kendall/Hunt Publishing Company, Dubuque, Iowa.
- OMERNIK, J. M. 1987. Ecoregions of the conterminous United States (map supplement): Annals of the Association of American Geographers 77(1):118–125.
- OTT, R. L. and M. LONGNECKER. 2001. An introduction to statistical methods and data analysis. Fifth Edition. Duxbury, Pacific Grove, California.
- PAJAK, P., R. E. WEHNES, L. GATES, G. SIEGWORTH, J. LYONS, J. M. PITLO, R. S. HOLLAND, D. P. ROSEBOOM, L. ZUCKER-MAN, and THE STREAMS TECHNICAL COMMITTEE OF THE NORTH CENTRAL DIVISION OF THE AMERICAN FISHERIES SOCIETY. 1995. Agricultural land use and reauthorization of the 1990 farm bill. Fisheries 19(12):22–27.
- PARAGAMIAN, V. L. 1990. Characteristics of channel catfish populations in streams and rivers of Iowa with varying habitats. Journal of the Iowa Academy of Science 97:37–45.
- RICHARDS, C., G. E. HOST, and J. W. ARTHUR. 1993. Identification of predominant environmental factors structuring stream macroinvertebrate communities within a large agricultural catchment. Freshwater Biology 29:285–294.
- RICHARDS, C. and G. W. MINSHALL. 1992. Spatial and temporal trends in stream macroinvertebrate communities: the influence of catchment disturbance. Hydrobiologia 241:173–184.
- SCHLOSSER, I. J. 1982. Fish community structure and function along two habitat gradients in a headwater stream. Ecological Monographs 52:395–414.
- SCHLOSSER, I. J. and J. R. KARR. 1981. Water quality in agricultural watersheds: impact of riparian vegetation during base flow. Water Resources Bulletin 17(2):233–240.
- SCHULTZ, R. C., T. M. ISENHART, C. A. RODRIGUES, J. P. COLETTI, W. W. SIMPKINS, and J. RAICH. 1995. Multi-species riparian buffer strips as a component of the Riparian Management System model of agricultural landscapes. Pages 84–105. *In*: Progress Report and Renewal Request Prepared for the Leopold Center for Sustainable Agriculture Advisory Board of Directors. R. C. Schultz, and T. M. Isenhart (eds.).
- SCOTT, J. B., C. R. STEWARD, and Q. J. STOBER. 1986. Effects of urban development on fish population dynamics in Kelsey Creek, Washington. Transactions of the American Fisheries Society 115:555-567.
- SEDELL, J. R., REEVES, G. H., HAUER, F. R., STANFORD, J. A. and HAWKINS, C. P. 1990. Role of refugia in recovery from disturbances: modern fragmented and disconnected river systems. Environmental Management 14:711–724.
- SHANNON, C. E. and W. WEAVER. 1949. The mathematical theory of communication, ed. University of Illinois Press, Chicago.
- SIMONSON, T. D., J. LYONS, and P. D. KANEHL. 1994. Quantifying fish habitat in streams: transect spacing, sample size, and a proposed framework. North American Journal of Fisheries Management 14:607–615.
- SNODGRASS, J. W. and G. K. MEFFE. 1998. Influence of beavers on stream fish assemblages: effects of pond age and watershed position. Ecology 79:928–942.

- STARRETT, W. C. 1950. Distribution of the fishes of Boone County, Iowa, with special reference to the minnows and darters. American Midland Naturalist 43(1):112–127.
- STEHR, W. C. and BRANSON, J. W. 1938. An ecological study of an intermittent stream. Ecology 19:294–310.
- TALMAGE, P. J., J. A. PERRY, and R. M. GOLDSTEIN. 2002. Relation of instream habitat and physical conditions to fish communities of agricultural streams in the northern Midwest. North American Journal of Fisheries Management 22:825–833.
- WALLACE, J. B. 1990. Recovery of lotic macroinvertebrate communities from disturbance. Environmental Management 14:605–620.
- WANG, L., J. LYONS, P. KANEHL, and R. GATTI. 1997. Influences of watershed land use on habitat quality and biotic integrity in Wisconsin streams. Fisheries 22(6):6–12.
- WATERS, T. F. 1995. Sediment in streams: sources, biological effects, and control. American Fisheries Society, Monograph 7, Bethesda, Maryland.
- WEAVER, L. A. and G. C. GARMAN. 1994. Urbanization and historical changes in a stream fish assemblage. Transactions of the American Fisheries Society 123:162–172.
- WILTON, T. F. 2004. Biological assessment of Iowa's wadeable streams. Iowa Department of Natural Resources, Environmental Services Division, TMDL and Water Quality Assessment Section, Des Moines.