

ALASKA NATIVE PLACE NAMES PRESERVATION

FINDING RESOURCES, FUNDING PROJECTS, AND FOLLOWING THE LEAD OF LOCAL ELDERS

Francisca Demoski, Bristol Bay Native Corporation Mike Toyukak Anecia Toyukak

BRISTOL BAY ALASKA

- 40 million acres (region)
- 27 million acres (land)
- ■31 villages
- Three cultures:
 - Alutiiq
 - Dena'ina
 - Yup'ik



DEVELOPING A PLACE NAMES REPOSITORY



- Collecting data
- Creating a database
- Making the database accessible

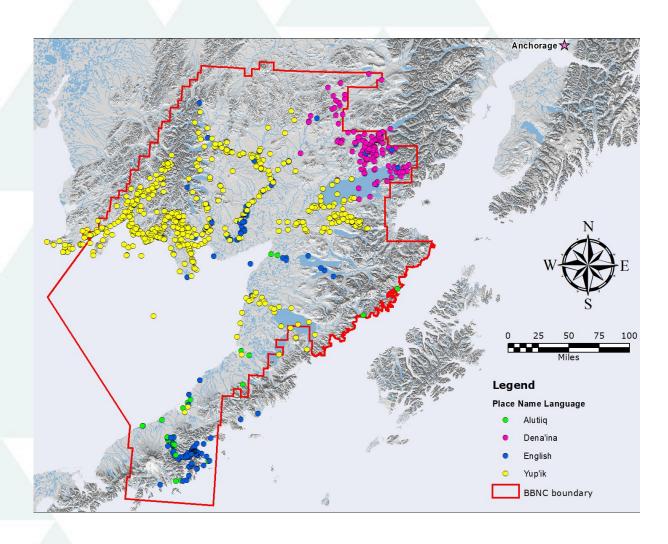


COLLECTING PLACE NAMES

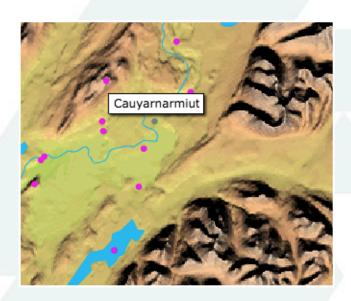


- Mine existing resources
- Collect from local knowledge base
- Work with partners to share knowledge
- Encourage community-based research

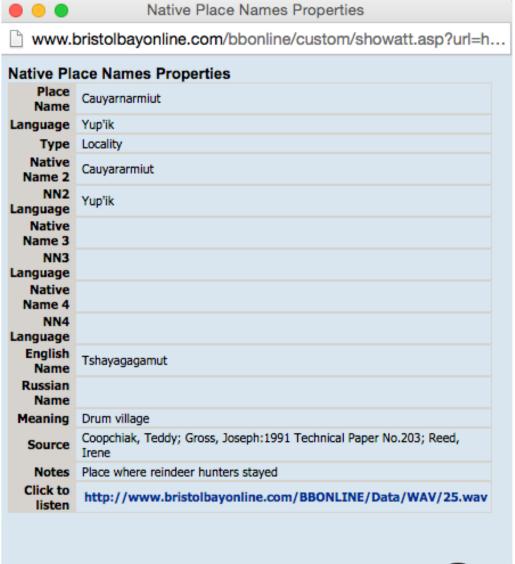
BUILDING A DATABASE



- Find a partner to build GIS database
- Think about what data it will include
- Populate the database with your place names data










PRESERVING & SHARING

- Bristolbayonline.com
 - GIS Database
 - Website news and resources
 - Online submission of place names



MECHANISMS FOR PLACE NAMES RESEARCH

- Partnerships State and federal agencies
- Educational institutions K-12 schools, Universities
- Grant funding Private, state, federal



LOCAL PERSPECTIVE





Mike and Anecia Toyukak of Manokotak, Alaska

QUYANA



111 WEST 16TH AVENUE, SUITE 400 | ANCHORAGE, AK 99501 907.278.3602 | WWW.BBNC.NET