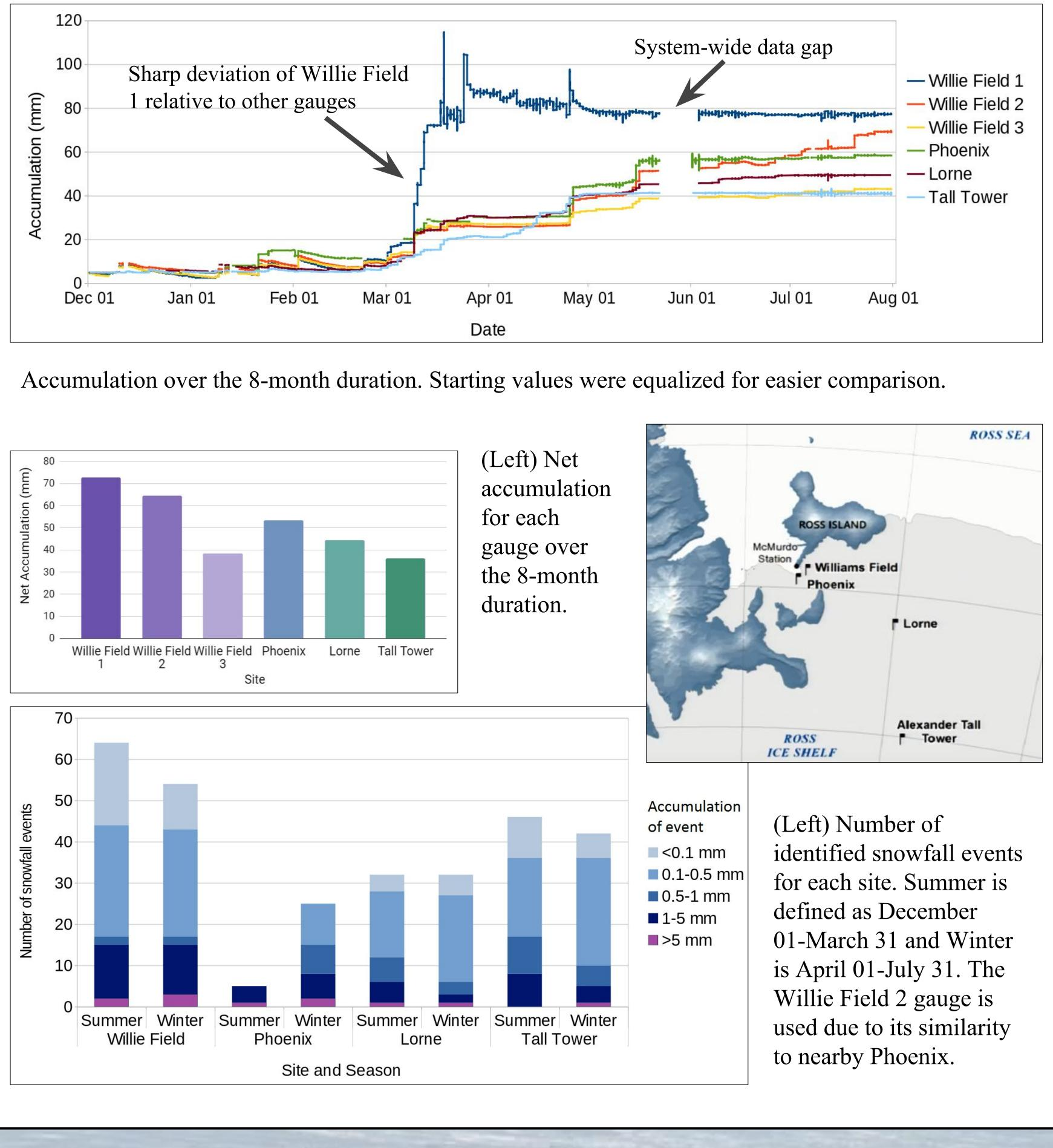
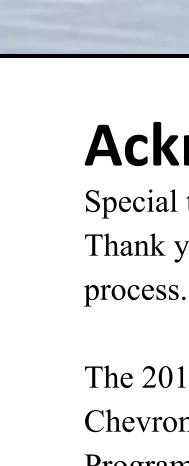


#### Introduction

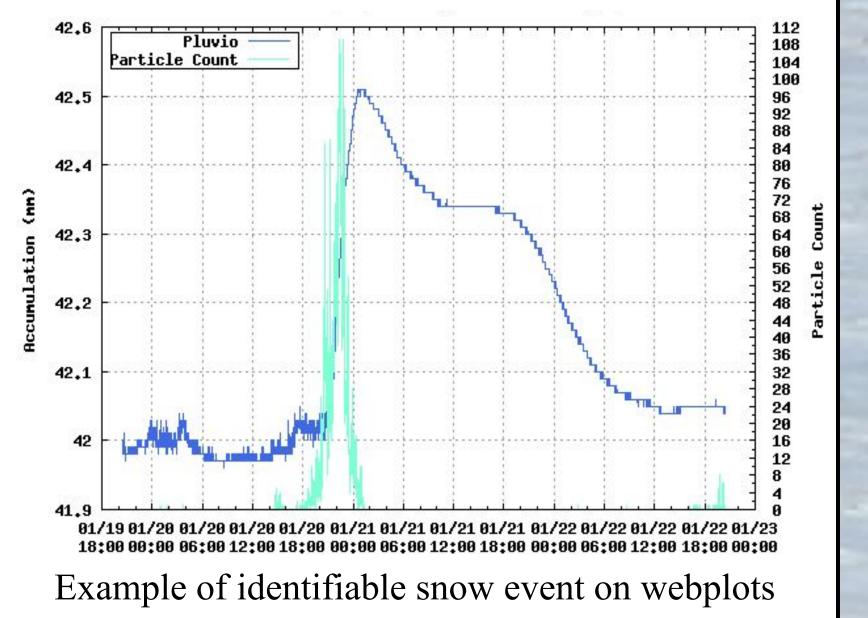
Antarctica is a relatively understudied area, where we primarily use the Antarctic Mesoscale Precipitation System (AMPS) weather model to estimate and predict snowfall amounts. Understanding snow accumulation in Antarctica may help us calculate the snowmass budget of its ice sheets and adjust estimates of sea level rise due to melting. In this study, automated weather instruments were installed to measure liquid water equivalent (LWE) amounts of snowfall across four field sites on the Ross Ice Shelf during an 8-month period and used to determine variation of snow accumulation.





# Materials and methods

- Automated systems, including the Ott Pluvio<sup>2</sup> gauge and Optical Precipitation Detector, were installed in Nov 2017 for each site
- Snow events, gaps, and anomalies were identified using the NCAR-developed Antarctica webplots.
  - Qualifying events showed sharp, coupled increases in accumulation and particle count distinct from surrounding noise
- Events were sorted by LWE and date • The raw Pluvio<sup>2</sup> data for all sites were cleared of faulty data (e.g. extreme rises/drops, negative values) and plotted, zeroed for amount comparison



# Spatial variation of snowfall accumulation on Antarctica's Ross Ice Shelf Laura Losmozos, Scott Landolt National Center for Atmospheric Research (NCAR),

STEM Teacher and Researcher (STAR) Program

## Results

#### Acknowledgments

Special thank you to Scott Landolt and the National Center for Atmospheric Research for hosting me as a summer intern. Thank you to David Jimenez, John Adrian, Jerry Cyccone, Darcy Jacobson, and Ellie Fajer for your input throughout the

The 2018 STEM Teacher and Researcher Program and this project have been made possible through support from Chevron, the National Marine Sanctuary Foundation, the National Science Foundation through the Robert Noyce Program under Grant #1836335 and 1340110, the California State University Office of the Chancellor, and California Polytechnic State University in partnership with NCAR. Any opinions, findings, and conclusions or recommendations expressed in this material are those of the author(s) and do not necessarily reflect the views of the funders.



# Conclusions

- The two sites more inland of the Ross Ice Shelf accumulated less snowfall, likely due to terrain effects of local, snowfall-enhancing upslope effects. This suggests ice sheet growth may be greater near Antarctica's coastlines
- The accumulation data is noisy at short timescales and likely reduces the accuracy of event identification
- Snow events were often followed by sublimation events, appearing greatest in summer and minimal in winter
- There were significant differences in accumulation between the Willie Field gauges that may not be fully accounted for by their varied shielding instruments. More research is needed to identify the source of this variation

#### Future study

- Continue to gather snowfall data over several years and expand to farther sites on the Ross Ice Shelf and Antarctica more generally
- Do maintenance checks on the gauges to minimize error
- Find more reliable methods for identifying snow events, as current methods are subjective
- Compare in situ precipitation measurements to WRF model amounts
- Determine how sublimation rates vary across sites to understand the snow mass budget

### Literature cited

Landolt, S., & Gaydos, A. (2018). Winter Weather Group - Antarctica Project Info. Retrieved from https://www.rap.ucar.edu /projects/winter/sites/antarctica/index.p hp?22mjkth0bmnui7gbbq4tb5b4s0

