

This is a repository copy of A review of glacier outburst floods in Iceland and Greenland with a megafloods perspective.

White Rose Research Online URL for this paper: http://eprints.whiterose.ac.uk/147924/

Version: Accepted Version

Article:

Carrivick, JL orcid.org/0000-0002-9286-5348 and Tweed, FS (2019) A review of glacier outburst floods in Iceland and Greenland with a megafloods perspective. Earth-Science Reviews, 196. 102876. ISSN 0012-8252

https://doi.org/10.1016/j.earscirev.2019.102876

© 2019 Elsevier B.V. All rights reserved. This manuscript version is made available under the CC-BY-NC-ND 4.0 license http://creativecommons.org/licenses/by-nc-nd/4.0/.

Reuse

This article is distributed under the terms of the Creative Commons Attribution-NonCommercial-NoDerivs (CC BY-NC-ND) licence. This licence only allows you to download this work and share it with others as long as you credit the authors, but you can't change the article in any way or use it commercially. More information and the full terms of the licence here: https://creativecommons.org/licenses/

Takedown

If you consider content in White Rose Research Online to be in breach of UK law, please notify us by emailing eprints@whiterose.ac.uk including the URL of the record and the reason for the withdrawal request.



A review of glacier outburst floods in Iceland and Greenland 1 2 with a megafloods perspective 3 Jonathan L. Carrivick¹ and Fiona S. Tweed² 4 5 6 ¹School of Geography, University of Leeds, Woodhouse Lane, Leeds, West Yorkshire, LS2 9JT, UK 7 ²Geography, Staffordshire University, College Road, Stoke-on-Trent, Staffordshire, ST4 2DE, UK 8 9 Correspondence to: 10 Dr. Jonathan Carrivick, 11 email: j.l.carrivick@leeds.ac.uk 12 tel.:+44 (0)113 343 3324 13 14 **Contents** 15 16 1. 17 1.1 Defining megafloods 18 Data sources and methods......5 2. 19 3. 20 21 22 23 24 4. 25 4.1 Isvand 19 26 4.2 Russell Glacier 19 27 28 29 4.5 Unnamed lakes near the Amitsulooq Ice Cap......22 30 4.6 Iluliallup Tasersua 24 31 32 33 34 The geological record of outburst floods from Iceland and Greenland32 35 5. 36 Future large glacier outburst floods in Iceland and Greenland......34 6. 37 7. 38

Abstract

39

40

41

42

43

44

45

46

47

48

49

50

51

52

53

54

55

56

57

58

59

The very largest glacier outburst floods have been termed 'megafloods' given their volume and peak discharge. That definition might be revised because those floods have become understood due to their distinctive and pervasive landscape impacts. At least three floods in Iceland can be categorized as megafloods since they produced impressive bedrock canyons and giant fluvially-transported boulders. Glacier lake outburst floods (GLOFs) in Greenland might also have megaflood-type attributes given the enormous lake volumes drained. We therefore here present the first review of glacier outburst floods in Greenland: sites Isvand, Russell Glacier, Kuannersuit Glacier, Lake Tininnilik, two unnamed lakes near Amitsulooq Ice Cap, and Iluliallup Tasersua, Base Camp Lake, Lake Hullett, Qorlortorssup Tasia, Imaersartoq, Tordensø, North Midternæs and an outlet glacier of the A. P. Olsen Ice Cap. Overall, megaflood-type landscape impacts in Iceland tend to be best-preserved and most easily identified inland although there has also been extensive offshore sedimentation. There are very few reported impacts of glacier outburst floods in Greenland. In Greenland ice-dam failure causes frequent flooding compared to the volcanically-triggered floods in Iceland and this combined with the proximity of the Greenland glacier lakes to the coast means that most proglacial channels in Greenland are flood-hardened and most landscape impact is likely to be offshore in estuaries and fjords. Future floods with megaflood-type attributes will occur in Iceland induced by volcanic activity. In Greenland they will be induced by extreme weather and rapid ice melt. Any potential landscape impact of these future floods remains open to question.

60

61

62

63

Key words: jökulhlaup; GLOF; ice-dammed lake; ice sheet; landscape impact

64 65

66

67

68

1. Introduction and aims

Glacier outburst floods are common in Iceland from whence the term 'jökulhlaup' originates. Significant advances in our understanding of the mechanisms, processes and impacts of such floods have arisen from work undertaken in Iceland. Jökulhlaups in Iceland have threatened settlements, people and hydro-electric installations on glacier-fed rivers. They have also damaged tracts of land, with associated impacts on agriculture and livestock farming. Transport has been affected by floods due to damage caused to roads, bridges and associated infrastructure and larger jökulhlaups have generated flood waves in coastal waters (Rist, 1983; Björnsson, 2002; Carrivick and Tweed, 2016).

Substantial and distinctive landscape change, as evidenced by erosional and depositional landforms, has long been caused by jökulhlaups in Iceland. They have eroded large bedrock canyons and transported huge quantities of sediment over outwash plains. Truly catastrophic floods from the drainage of large Quaternary subglacial lakes have produced a pervasive landscape impact by cutting extensive river canyons, extending the coastline and producing voluminous offshore sedimentation (Björnsson, 2002). Indeed, it is these landscape impacts that are often used to identify the occurrence and characteristics of extremely large jökulhlaups, especially of those that occurred in prehistoric times. These Icelandic jökulhlaup landscape impacts are also commonly used as analogues for megafloods, both on Earth and on Mars.

Jökulhlaups also occur frequently in Greenland, yet they have never been reviewed despite having been sporadically described in the scientific literature for ~ 230 years (Fabricius, 1788; Rink, 1862 both cited in Higgins 1970). Furthermore, drainages of glacier lakes in Greenland have been mentioned several times in expedition reports, but without further analysis; Freuchen (1915) estimated that Nyeboes Randsø in North Greenland emptied at about 25-year intervals and Koch and Wegener (1930 p. 383) reported a lake near Jakobshavn Isbræ with about 10 years between floods. Some of the lakes that have suddenly drained in Greenland are so big that there is reason to believe that jökulhlaups in Greenland, like those in Iceland, could be megaflood analogues.

This paper aims to provide a review of research on glacier outburst floods from Iceland and Greenland with a megafloods perspective. After an initial consideration of what constitutes a megaflood, we i) consolidate the state of knowledge on jökulhlaups in Iceland; ii) provide the first review of jökulhlaups in Greenland; iii) identify and explain research directions on glacier

floods in Iceland and Greenland and iv) evaluate Iceland and Greenland glacier floods as megaflood analogues.

1.1 Defining megafloods

Floods with a peak discharge of, or greater than, $10^6 \text{m}^3 \text{s}^{-1}$ or 1 sverdrup are defined as megafloods (Baker, 2002; Carling, 2013), with the prefix 'mega-' applied in its strictest sense to mean a million. The largest known floods on Earth are associated with glacial environments (Baker, 1996; 2002). Of these largest known floods, the terrestrial floods that meet the strict definition of megaflood include the sudden inundations that occurred during the Quaternary from the drainage of ice-dammed lakes along the margin of the Laurentide Ice Sheet in North America (e.g. Kehew and Lord, 1986; O'Connor and Baker, 1992) and from along the margins of the Eurasian ice sheet (e.g. Rudoy, 1988; Carling et al., 2009; Carling et al., 2010).

Other terms such as 'catastrophic flood', 'cataclysmic flood' and 'super flood' are also used, sometimes indiscriminately, in the literature to describe extremely large floods. Catastrophic floods are considered to be events that are exceptional or rare following which the preservation of erosional landforms and sedimentary evidence persists over geological timescales (Russell, 2005; Tweed, 2011). Taking 'catastrophic' or 'extreme' flooding to be defined by peak discharge in excess of 100,000 m³s⁻¹ (an order of magnitude less than a megaflood) Tómasson (2002) claims that there are two floods each century in Iceland of this magnitude. In the absence of human impacts, catastrophic or extreme might be taken to imply intense, widespread and pervasive landscape impact produced in a geological instant

In his review of megaflood sedimentation, Carling (2013) included some Icelandic jökulhlaups because their sedimentary signatures are similar to megafloods. Others have observed that bedrock canyon systems and other erosive landforms attributed to glacial outburst floods in Iceland share characteristics with those generated by recognised megafloods (e.g. Baker, 2002; Waitt, 2002). In this paper, we adopt the term 'megaflood attributes' to recognise that flood characteristics other than peak discharge, such as bed shear stresses and stream powers, are also key factors in determining the severity and hence pervasiveness of the landscape impacts of particular events.

2. Data sources and methods

For the novel mapping in this paper, high resolution (2 m grid mosaic) topography was obtained from the Arctic DEM (Porter et al., 2018) via the Polar Geospatial Centre (https://www.pgc.umn.edu/data/arcticdem/). High resolution (< 3 m pixel) optical wavelength and multi-spectral satellite images covering the same ground space at sub-weekly intervals were obtained from Planet (2017) images and with an 'Education and Research Program' licence. An outline of the Greenland Ice Sheet (GrIS) was obtained from http://imbie.org/imbie-2016/drainage-basins/ and mountain glacier and ice cap outlines were obtained from http://glims.colorado.edu/glacierdata/ (the October 2017 release). Historical glacier lake outlines are those from Carrivick and Quincey (2014). Modern glacier lake outlines were mapped manually using the ArcticDEM and Planet products and analysed for water surface elevation, planimetric area and volume changes using the same software. Local geomorphology was interpreted visually using a hillshade of the DEM.

3. Glacier outburst floods in Iceland

Icelandic jökulhlaups result from the drainage of ice-marginal and subglacial lakes (i.e. they can be termed glacier lake outburst floods: GLOFs), but also from subglacial volcanism and geothermal activity, which can swiftly melt vast quantities of ice (Björnsson, 2002; 2010). Notable foundations for our current understanding of glacier outburst floods in Iceland include Thorarinsson's (1939) identification and discussion of ice-dammed lakes and their relationship to glacier oscillations and Björnsson's extensive publications on ice-dammed lakes, volcanically-induced jökulhlaups and the mechanisms of jökulhlaup initiation (e.g. Björnsson, 1974; 1977; 1978; 1988; 1992, 1998; 2002). These works are augmented by observations and analyses of specific events. The November 1996 jökulhlaup on Skeiðarársandur following the Gjálp eruption has been studied intensively (e.g. Gudmundsson et al., 1997; Björnsson, 1998; Roberts et al., 2000a, 2000b, 2001; Fay, 2002; Jóhannesson, 2002; Snorrason et al., 2002; Russell and Knudsen, 1999a, 1999b, 2002) and it was also part of the impetus for 'The Extremes of the Extremes: Extraordinary Floods' symposium held in Reykjavík in July 2000. There is a substantial body of work on Icelandic jökulhlaup landscape impacts, dating and the sedimentology of flood deposits (e.g. Dugmore, 1987; Larsen, 2000; Maizels, 1989a, 1989b, 1991, 1997; Russell et al., 2001, 2005, 2006; Smith and Haraldson, 2005; Smith and Dugmore, 2006; Duller, 2008; 2014).

Icelanders have recorded glacier floods for centuries and the research literature on Icelandic glacier outburst floods is extensive (Björnsson, 2010). For this reason, we summarise the key contributions with respect to megaflood analgues here and direct the reader to other work for further information. Tómasson (2002) identified four 'catastrophic' floods: i) a flood under Mýrdalsjökull flowing north and west about 1700 years ago; ii) a series of jökulhlaups down the Hvítá river about 9500 years ago; iii) jökulhlaups along the Jökulsá á Fjöllum from the northern margin of Vatnajökull 2500 years ago, and iv) floods generated by the 1918 Katla eruption. In this paper we devote more attention to the latter two events due to their impacts being megaflood analogues (see sections 3.3 and 3.4) and we also identify the jökulhlaup generated by the Öræfajökull eruption of 1362 as a catastrophic flood with megaflood attributes.

3.1 Ice-dammed lake drainage in Iceland

Early work identified ice-dammed lakes in Iceland, their extent and their drainage history. The two largest persistent ice-dammed lakes are Grænalón (Fig. 1, 64° 10' N, 17° 21' W), which is dammed by Skeiðararjökull, and Hagavatn (64° 29' N, 20° 17' W) dammed by Langjökull (Thorarinsson, 1939; Sigbjarnasson, 1967; Bennett et al., 2000). In the early 20th century Grænalón was the largest subaerial lake in the world capable of draining subglacially (Walder and Costa, 1996). Jökulhlaups from Grænalón have evolved from comparatively infrequent events involving almost total emptying of the lake to much smaller more frequent floods during which a small fraction of the lake volume drains (Björnsson, 1976; Roberts et al, 2005). This evolution has been driven by ice-water interactions and thinning of the ice dam since the beginning of the 20th century, which has gradually reduced the volume of Grænalón by 75% (Roberts et al., 2005). Significantly, Grænalón's processes and mechanisms of drainage and floodwater pathways have evolved as the lake has diminished in size, thereby countering the general assumption that ice-marginal lakes drain by a similar set of processes each time (Roberts et al., 2005). These observations may assist us in understanding both the evolution of modern ice-dammed lakes and associated jökulhlaups and also the behaviour of ancient icemarginal lakes and prehistoric 'palaeofloods'. Other smaller ice-marginal ice-dammed lakes in Iceland have reduced in size with glacier recession and thinning, draining more frequently with smaller floodwater volumes, thereby conforming to the 'jökulhlaup cycle' (Evans and Clague, 1994; Tweed and Russell, 1999).

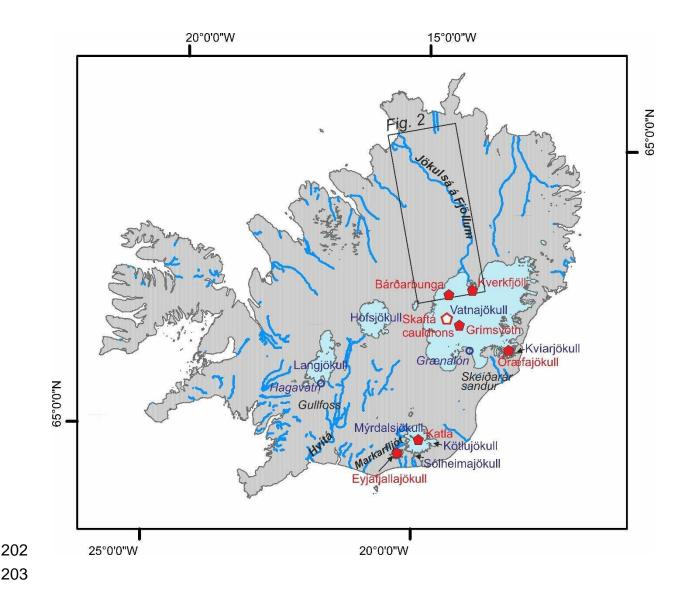


Figure 1. Sites associated with glacier outburst floods in Iceland mentioned in the text.

The area around the Hvítá river (Fig. 1) had favourable conditions for the creation of very large lakes and extremely large floods at the end of the last glacial period about 9500 years ago. Ice-dammed lakes formed when the main glacier retreated over a topographic water divide at Kjólur damming meltwater to the south (Tómasson, 1993). The first floods drained towards the north under a glacier tongue west of Kjólur, but most drained south under a glacier at Bláfell. Evidence of the existence and drainage of ice-dammed lakes is present in the form of shorelines, some of which have been surveyed (Tómasson, 2002) and there is widespread erosional landform evidence that is analogous to that of megafloods. For example, the cutting of the stepped canyon at Gullfoss (Fig. 1) is attributed to these floods, which are estimated to have had a peak discharge of 200,000m³s⁻¹; the volume of the canyon at Gullfoss is 100 x 10^6 m³ (Tómasson, 2002).

3.2 Volcanically-generated jökulhlaups in Iceland

Many floods in Iceland are triggered by subglacial volcanism and some arise from the release of water from subglacial lakes that have developed because of geothermal and volcanic activity. Most jökulhlaups from volcanic eruptions under Vatnajökull have drained northwards to the Jökulsá á Fjöllum (Fig. 1; see section 3.3) or southwards via Skeiðarársandur (Fig. 1) (e.g. Thorarinsson, 1974; Björnsson and Einarsson, 1991). The largest jökulhlaups in Iceland have been generated from eruptions in the huge ice-filled calderas of Barðabunga and Kverkfjöll in northern Vatnajökull (Fig. 1) (Björnsson, 1988; Björnsson and Einarsson, 1991) and these floods will be discussed further below in section 3.3 because they had megaflood attributes.

There have been notable and relatively frequent jökulhlaups from Grímsvötn, some of which have been associated with volcanic eruptions. Grímsvötn lake is situated at 64° 25' N, 17° 19 W' beneath a depression in the surface of Vatnajökull created by subglacial geothermal activity which melts ice; this generates a subglacial meltwater lake that is trapped by an ice dam. The depression fills with water via geothermal and volcanic activity, but then requires a separate trigger (breaking of the seal on the ice dam by flotation or the opening of waterways by increased localised melting, for example) to initiate flooding (e.g. Björnsson, 1974, 1992, 1998, 2002; 2010; Einarsson et al., 2016a). Jökulhlaups occur at four to ten-year intervals, inundating Skeiðarársandur (Björnsson, 2010). The study of floods from Grímsvötn has greatly advanced our knowledge of jökulhlaup processes (e.g. Thorarinsson, 1953; Björnsson, 1974, 1975, 1988, 1998, 2002, 2010; Jóhannesson, 2002; Roberts, 2005) and processes evident during the November 1996 jökulhlaup on Skeiðarársandur prompted re-evaluation of flood models. The swift rise to peak discharge marked the event as a rapidly-rising jökulhlaup (Björnsson, 1998; Roberts et al., 2000b) and the flood was characterised by hydrofracturing of ice due to high subglacial water pressures and fluvial emplacement of debris within Skeiðararjökull (Roberts et al., 2000b; Roberts et al., 2003).

The Skaftá cauldrons are located at 64° 29' N, 17° 30' W (Fig. 1) over geothermal systems ~10 to 15 km north-west of Grímsvötn and they frequently give rise to outburst floods. The peak discharge of 50-3000 m³s⁻¹ in the Skaftá river is usually reached in one to three days and floods typically recede in one to two weeks (Björnsson, 1977; 1992; 2002). Like floods from Grímsvötn, these jökulhlaups are triggered by flotation, of the glacier (Björnsson, 2002) and

many are on the rapidly rising end of the spectrum of jökulhlaups (Einarsson et al., 2016a). Recent research has identified that, like other rapidly-rising floods, some of the floods in Skaftá cannot be explained by Nye's (1976) jökulhlaup theory and instead the passage of a subglacial pressure wave forms the initial flood path (Einarsson et al., 2016a, 2016b). This assertion supports other work on rapidly rising jökulhlaups, which have been identified in Iceland and elsewhere (e.g. Björnsson, 1992, 2002; Roberts, 2005; Jóhannesson, 2002; Flowers et al., 2004) and our understanding of these processes has advanced significantly over the last twenty years. However, the conditions that govern whether a jökulhlaup develops as a rapidly rising event or more slowly, with an exponential rise to peak discharge, remain poorly understood.

260261

262

263

264

265

266

267

268

269

270

271

272

273

274

275

276

277

278

279

280

281

282

259

251

252

253

254

255

256

257

258

Eruptions of Öræfajökull (Fig. 1, 64° 00' N, 16° 38' W) have resulted in extensive flooding due to rapid ice melt. The 1362 eruption of Öræfajökull was the largest explosive eruption in Europe since Vesuvius in AD79. A powerful jökulhlaup was generated, which lasted less than a day, but may have had a peak discharge greater than 100,000 m³s⁻¹ (Thorarinsson, 1958) which defines it as a catastrophic event. Less powerful floods were produced by an eruption in 1727, but the peak discharge of this event was still equivalent to the peak discharge of the November 1996 jökulhlaup on Skeiðarársandur (Roberts and Gudmundsson, 2015). Both floods carried copious quantities of ice which took decades to melt; some of the large stranded blocks were re-named as glaciers (Sigurdsson and Williams, 2008), which is testimony to their prominence, and there are reports of ice reaching the sea (Roberts and Gudmundsson, 2015). The flows also transported extremely large boulders; for example, the 10 m-long smjörsteinn or 'butterstone' (Fig. 2A) which is believed to have been deposited by the 1362 jökulhlaup, and a collection of angular boulders estimated to weigh 500 tonnes, which are embedded within jökulhlaup deposits (Thorarinsson, 1958; Roberts and Gudmundsson, 2015; Everest et al., 2017). The transport of these large boulders is an indication of exceptionally high flood competence and the lasting nature of the evidence akin to that of a megaflood environment. Examination of jökulhlaup deposits at the Kota fan, which is believed to have been formed during the 1727 eruption of Öræfajökull, suggests that the flows were highly debris-charged or hyperconcentrated (e.g. Maizels, 1993). Some of the landform and sedimentary evidence of the 1362 jökulhlaup was eradicated by the 1727 flood. The steep-sided nature of the topography and the short floodwater travel-time to settled locations and infrastructure makes Öræfajökull one of the most dangerous volcanoes in Iceland.

Similar floods have been produced from eruptions in Eyjafjallajökull (Fig. 1, 63° 38' N, 19° 37' W) in 1612 and 1821-23 and Hekla (Fig. 1, 63° 59' N, 19° 41' W) in 1845 and 1947 (Kjartansson, 1951). The most recent eruption of Eyjafjallajökull, which began on 14th April 2010, generated jökulhlaups in the Markarfljót river (Fig. 1). The flood sequence was dominated by two large jökulhlaups on 14th and 15th April, but from 20th April to 16th May 2010, there were >140 discrete outburst floods with discharges ranging from 10 to 226 m³s⁻¹ above an elevated Markarfljót base flow of 200 to 300 m³s⁻¹ (Dunning et al., 2013). Research indicates that peak discharge and peak sediment flux were de-coupled and the dominant iceproximal surface landforms were the product of a series of late stage lower discharge jökulhlaups over a period of weeks (Dunning et al., 2013). This abrupt and pervasive landscape impact challenges traditional ideas regarding the magnitude and frequency of landforming events. It has also become evident that the time of year of an eruption may influence flood timing and floodwater routing. For example, the 2010 Eyjafjallajökull eruption occurred at the end of winter when the glacial drainage system was inefficient and it took five hours from start of eruption for floodwater to reach the proglacial lake 5 km at the glacier margin. The 1996 Gjálp eruption, which generated the November 1996 jökulhlaup on Skeiðarársandur, occurred at the end of the summer when the glacier drainage system was better developed; hence a journey time of ten hours to travel 50 km on a gentler slope (Einarsson et al., 1997; Sgattoni et al, 2017).

303 304

305

306

307

308

309

310

284

285

286

287

288

289

290

291

292

293

294

295

296

297

298

299

300

301

302

The Markarfljót river canyon owes its origin to a flood from Mýrdalsjökull (Fig. 1), believed to have been volcanically-induced, which flowed north and west through the Innri Emstrur River area and the Markarfljót river basin and then down to the sea at Landeyjar 1700 years ago (e.g. Tómasson, 2002; Smith and Dugmore, 2006). The flood is estimated to be as large as the jökulhlaup generated from the 1918 eruption of Katla (see section 3.4). Researchers have noted the difference in canyon erosion in móberg (subglacially-erupted hyaloclastite and tuff) and basalt; the móberg section is narrow and deep, the basalt section is wide (Tómasson, 2002).



Figure 2. Giant boulders moved by outburst floods in Iceland and Greenland; the smjörsteinn or butter stone believed to have been deposited by the Öræfajökull floods of 1362 (A: image courtesy of Svava Björk Þorláksdóttir, 11th April 2017), along the Jökulsá á Fjöllum (B), and by Katla 1918 jökulhlaup (C: image courtesy of Hugh Tuffen), and In west Greenland giant boulders were moved between June 1988 and May 2010 in the upper Watson, most likely by the 2007 glacier outburst flood from the ice dammed lake on the northern margin of Russell Glacier. In panel D white circles indicate boulders moved and arrows indicate static boulders for reference. Note persons in each panel for scale. All panel D images courtesy of Andy Russell.

3.3 Jökulsá á Fjöllum

Many historical and early- to mid-Holocene glacier outburst floods have occurred along the Jökulsá á Fjöllum (Fig. 1, 3) in Iceland (Helgason, 1987; Thórarinsson, 1950, 1959; Waitt, 2002; Kirkbride et al., 2006; Baynes et al., 2015; see Table 2 in Carrivick et al., 2013). The earliest of these were also the largest and can been classified as megafloods by their reconstructed peak discharge, volume and landscaping impact (Waitt, 1998, 2002). Indeed it was the dry waterfalls or 'cataracts', plucked-bedrock 'scablands', bedrock flutings and plastically-sculpted or 'p-forms', potholes, giant boulders mobilised by the floods (Fig. 2B) and large-scale gravel bars (see both Table 1 in Carrivick et al., 2012 and Table 1 in Baynes et

al., 2015a) that first attracted attention during surveys for hydroelectric development (Thórarinsson, 1950, 1959; Helgason, 1987). Most profoundly, it was realised that the modern Jökulsá á Fjöllum is far too small to have formed the Dettifoss canyon and the (now dry) canyon system at Ásbyrgi (Fig. 4; Tómasson, 1973; Elíasson, 1977; Malin and Eppler, 1981) and therefore that they must be products of very large jökulhlaups that routed ~ 150 km from northern Vatnajökull (Thórarinsson, 1950; Sæmundsson, 1973; Tómasson, 1973; Waitt, 1998, 2002). Megafloods generated by the Barðabunga (Fig. 1, 64° 38' N, 17° 32' W) volcanic system have drained through Dyngujökull on the northern margin of Vatnajökull and hence into the Jökulsá á Fjöllum (Tómasson, 2002) but there is also extensive geomorphological and sedimentological evidence for the occurrence of jökulhlaups with megaflood-type impacts routing into the Jökulsá á Fjöllum from the Kverkfjöll volcano (64° 36' N, 16° 44' W), which has two calderas (Carrivick, 2004; Carrivick et al., 2004a, b, 2007, Carrivick and Twigg, 2005; Marren et al., 2009). There is also geomorphological evidence that jökulhlaups from Kverkfjöll have been intimately associated with subglacial volcanism (Carrivick et al., 2009a). Overall, the geometric scale of the Dettifoss and Ásbyrgi canyons (Fig. 4) in the distal parts of the Jökulsá á Fjöllum (Fig. 3), and the presence of giant boulders and gravel bars, has prompted comparisons of the Jökulsá á Fjöllum floods with (i) the Columbia plateau or Missoula megafloods (Tómasson, 1973, 2002; Waitt, 1998, 2002), (ii) other terrestrial megafloods (Baker, 2002), and (iii) megafloods on Mars (Malin and Eppler, 1981; Baker, 2002; Lapotre et al., 2016) and brought awareness to the geological importance and deglacial association of jökulhlaups (c.f. Carrivick, 2011).

332

333

334

335

336

337

338

339

340

341

342

343

344

345

346

347

348

349

350

351

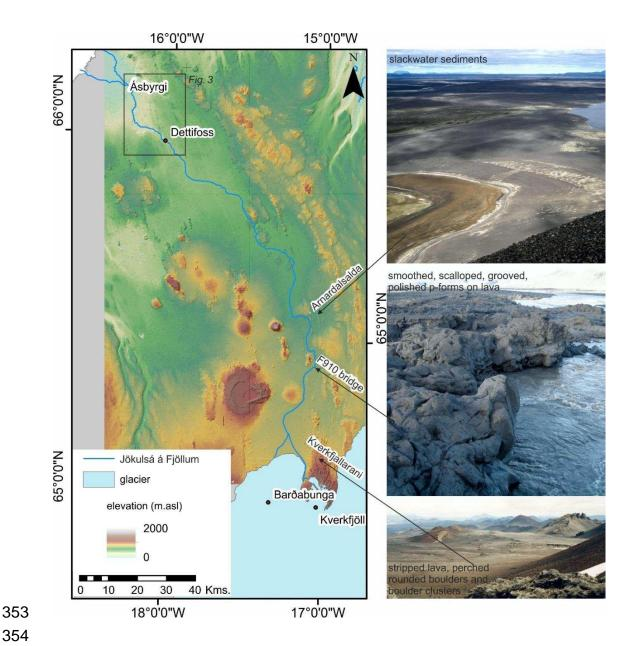


Figure 3. Route of the Jökulsá á Fjöllum through north-central Iceland from the northern margin of Vatnajökull.




Figure 4. The 500 m wide Dettifoss canyon and the 1100 m wide Ásbyrgi canyons as represented in the ArcticDEM with some of the major palaeochannels as identified by Tómasson (2002) and Baynes et al. (2015a) indicated with black arrows. The direction of view of each of the photographs is indicated by the white dashed arrows.

Most recent research on the Jökulsá á Fjöllum floods has firstly used the geomorphological (e.g. Baynes et al., 2015) and sedimentological (e.g. Knudsen and Russell, 2002) evidence of the distal canyons to inform conceptual landscape evolution and palaeoflow character. Secondly, that field evidence and conceptualisation has been combined to drive mechanistic hydraulic models that not only consider the distal but also the proximal reaches, thereby enabling a relatively sophisticated quantification of the inundation, peak discharge, behaviour and likely source of the Jökulsá á Fjöllum floods (e.g. Alho et al., 2005; Carrivick, 2006, 2007a,b, 2009; Alho and Aaltonen, 2008). Particularly significant advances in understanding of the Jökulsá á Fjöllum floods have been made when such analyses have been combined with geochronological methods to give timings and rates of change; megaflood episodes at ~ 9000, 5000 and 2000 years ago with > 2000 m knickpoint recession associated with these individual (and geologically instantaneous) events: Baynes et al. (2015b). These rates can be compared with mean rates of knickpoint erosion during the Holocene of 0.7 m.a⁻¹ (de Quay et al., 2019), and mechanical denudation of 0.8 to 3.5 kg.m⁻²yr⁻¹ (Eiriksdottir et al., 2008), for example.

3.4 Katla

Katla caldera is situated at 63° 38' N, 19° 08' W (Fig. 1) and is 10 to 15 km in diameter, 600 to 700 m deep and covered by the Mýrdalsjökull ice cap in southern Iceland (Björnsson et al., 2000). The caldera wall is breached in three places: to the south-east, the north-west and the south-west; these gaps provide outflow paths for ice to feed main outlet glaciers, Kötlujökull, Sólheimajökull and Entujökull and they are also potential jökulhlaup pathways (Sturkell et al., 2010; Sgattoni et al., 2017). Katla has a history of explosive eruptions that rapidly generate meltwater, as most eruptions are confined to the caldera area. Eruptions can break through 400 m of ice cover in one to two hours (Björnsson, 2002) and give rise to jökulhlaups ('Katlahlaups') routed onto Mýrdalssandur. The path of each flood depends on the location of the eruptive site, the geometry of Mýrdalsjökull and the hydrological pathways under the ice (Björnsson et al., 2000; Larsen, 2000; Sturkell et al., 2010). Although most historic Katlahlaups exited Kötlujökull, several floods are known to have inundated Sólheimasandur and Skógasandur in the early 10th century (Dugmore, 1987; Dugmore et al., 2000; Larsen, 2009) and some floodwater from the 1860 Katla eruption also drained through Sólheimajökull (Hákonarson, 1860; Björnsson et al., 2000; Larsen, 2000). During more recent floods on Mýrdalssandur, floodwaters have exited Kötlujökull (Björnsson et al., 2000; Larsen, 2000; Russell et al., 2010).

The Katla volcanic system is one of the most active in Iceland; there have been at least twenty eruptions within the central volcano (Larsen, 2000) and one in its fissure swarm over the last 1,100 years. Water-transported volcanic debris has been estimated as from 0.7 to 1.6 km³ per event (Tómasson 1996; Larsen 2000) and evidence suggests that jökulhlaup peak discharge of $1 - 3 \times 10^5 \,\mathrm{m}^3\mathrm{s}^{-1}$ was typically reached in a few hours with total water volumes of $1 - 8 \,\mathrm{km}^3$ draining over three to five days (Thorarinsson, 1974; Tómasson, 1996; Larsen, 2000). The jökulhlaups from Katla can therefore be classified as catastrophic floods. They can also be recognised for having megaflood attributes; Mýrdalssandur, Sólheimasandur and Skógasandur have been largely built by Katla jökulhlaups and are type-sites for Icelandic volcanogenic floods and their sedimentary characteristics (e.g. Einarsson et al., 1980; Haraldsson, 1981; Jónsson, 1982; Maizels and Dugmore, 1985; Maizels, 1989a, 1989b, 1991, 1993; Tómasson, 1996; Duller et al., 2008). Furthermore, marine sediments found several hundred kilometres south of Iceland reportedly contain sediments from the Katla eruption site (Björnsson, 2002). The intense, widespread and pervasive 'megaflood-type' impact of the jökulhlaups from Katla is perhaps in part due to the rate of increase of discharge and peak discharges that are both an order of magnitude higher than for any known jökulhlaup from a subglacial lake in Iceland (Tómasson, 2002).

The last major Katla eruption was in 1918. On 12th October, an earthquake was followed by 30 minutes of continuous tremor marking the onset of the eruption. Floodwaters burst from Kötlujökull and across Mýrdalssandur; it is reported that the leading edge of the outburst flood flowed from the glacier margin to the sea in 45 minutes (Tómasson, 1996). The main flood lasted 5 to 6 hrs before it began to wane; the calculated peak discharge was 300,000 m³s⁻¹, which is five to six times higher than the November 1996 jökulhlaup on Skeiðarársandur (Björnsson, 2002). It is estimated that 8 km³ of water was drained, inundating 400 km² of land (Tómasson, 1996). The floodwaters were sediment-rich and carried large boulders (Fig. 2C) and large blocks of ice in the flow, which were deposited on the sandur (Tómasson, 1996; Tómasson, 2002). The 1918 Katla jökulhlaup had high acceleration on the rising limb of 7 m³s⁻² (Roberts, 2005) and mean flow velocity of 6 to 12 ms⁻¹ (Duller et al., 2008). Combined with the high peak discharge, these characteristics define it as one of the largest and most powerful (historic) floods ever directly observed.

There has been debate over the nature of the flow properties of the Katla floods with research evaluating the sedimentary evidence for a turbulent water flow, hyperconcentrated flow or

debris flow (e.g. Jónsson 1982; Maizels, 1991; Tómasson, 1996; Duller et al., 2008). Given that floodwater burst from the surface of Kötlujökull (Tómasson, 1996) it has been hypothesised that flood sediments were emplaced in the glacier in a similar way to the November 1996 jökulhlaup at Skeiðararjökull (Roberts et al., 2000a). Other more recent research has concentrated on landscape impacts of the 1918 Katla jökulhlaup; Duller et al. (2014) used time series analysis of historical topographic surveys over a 90-year period following the flood to identify regions of persistent topography that are likely to influence flow routing in future jökulhlaups and highlighted complete reorganisation of the main perennial meltwater channel. They identified extremely rapid and geologically-pervasive impact; ~ 4 km of coastline advance and ~ 2 km³ of sediment accumulation on Mýrdalssandur in only a few hours, which are analogous to megaflood impacts.

In 1955, a jökulhlaup from Katla swept away the Múlakvísl bridge. The flood was associated with the development of two ice cauldrons in Mýrdalsjökull, but there was no observable eruption (Rist, 1967). In July 1999, a volcanically-generated jökulhlaup burst from Sólheimajökull, marking the onset of a period of volcanic unrest from the Katla subglacial volcano (Einarsson, 2000; Sigurdsson et al., 2000; Einarsson et al., 2005; Soosalu et al., 2006; Gudmundsson et al., 2007; Sturkell et al., 2009; Russell et al., 2010). This event advanced our knowledge of jökulhlaup processes in several ways. This flood, like that of the November 1996 jökulhlaup on Skeiðarársandur, was characterised by a rapid rise to peak discharge (Roberts et al., 2000b; Roberts et al., 2003). The 1999 flood smoothed the long profile of the channel system considerably (Staines et al., 2014) and the peak erosion and deposition rates have been calculated to be 650 m³s-¹ and 595 m³s-¹ respectively, with deposition occurring on the rising stage of the event and erosion on the falling limb (Staines and Carrivick, 2015), challenging conceptual models of jökulhlaup sediment dynamics.

4. Glacier outburst floods in Greenland

A brief summary of the best-known ice-dammed lakes in West Greenland with periodic sudden drainages was given in Weidick and Olesen (1980). However, with technological advances, a more complete inventory of ice-dammed lakes that drain suddenly can be identified. For example, using (LandSat) satellite image analysis to construct multi-temporal ice-marginal lake inventories, Carrivick and Quincey (2014) found that between 1987 and 2010 15 % of (total n = 823) ice-marginal lakes in west Greenland decreased in size and a further number (> 15 %) drained completely. Whether these were sudden or slow drainages is hard to determine

because the time interval between those satellite images is typically several months and in some cases several years. However, a common diagnostic signature of recent jökulhlaup events is the accumulation of huge ice blocks on the exposed lake floor and along the inundated downstream river plain. These time interval problems have been encountered by virtually all of the studies reviewed below with remote observations, but are reducing as WorldView, Planet and other satellites increase temporal coverage to just a few days, yet whilst maintaining near-complete global spatial coverage. In the section below we provide the first review of the ice-dammed lakes in Greenland that have been reported in the literature to produce glacier outburst floods (Fig. 5) and note where they have exhibited megaflood attributes.



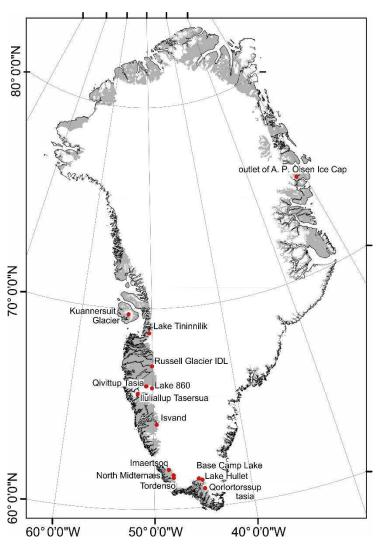


Figure 5. Overview of location of ice-dammed lakes that have been reported to produce glacier outburst floods in Greenland.

4.1 Isvand

Isvand (64° 13' N, 49° 38' W) is the earliest-described ice-dammed lake in Greenland, apparently appearing in written sources as early as the beginning of the 18th century (Weidick and Citterio, 2011) and named by Fridtjof Nansen at the culmination of his Greenland Ice Sheet (GrIS) crossing in 1888. The thinning of Kangiata Nunaata Sermia and the contemporaneous recession of the ice margin to Isvand was followed by a gradual growth of the ice-dammed lake from ~2 km² in 1888 to ~10 km² around 1960 (Fig. 6A). Satellite images (Fig. 6B) reveal that it drained in 2004 and again in 2009 (Weidick and Citterio, 2011). Those 2004 and 2009 drainages caused profound landscape impacts via changes in the proglacial hydrological routing; after ~ 250 years of permanent drainage to Ameralla fjord, Isvand now drains via Kangiata Nunaata Sermia to Kangersuneq fjord, as it did in the mediaeval epoch (Weidick and Citterio, 2011). In August 2018 the water level of Isvand was above that of 2010 but still relatively low at 409 m.asl and the wetted area was 9.05 km² (Fig. 6A).

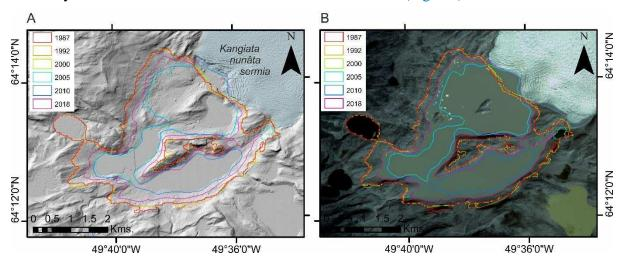


Figure 6. Lake Isvand in west Greenland with historical lake outlines derived from LandSat images (see Carrivick and Quincey, 2014) and from year 2018 Planet (2017) imagery, overlaid on the ArcticDEM mosaic (A) and a Planet (2017) image (B).

4.2 Russell Glacier

The most well-documented glacier outburst floods in Greenland have come from an ice-dammed lake at 67° 08' N, 50° 04' W on the northern margin of Russell Glacier (Fig. 7A) near Kangerlussuaq in west Greenland. This lake has formed repeatedly throughout the middle to late Holocene as the ice margin has advanced and retreated on a retrograde bedrock slope (Carrivick et al., 2018). There were outburst floods from this lake in 1945, 1953, 1974 (Gordan, 1986), 1984 (Sugden et al., 1985) and 1987 (Russell and de Jong, 1988; Scholz et al., 1988; Russell, 1989), and potentially also in 1968 and 1983 (Sugden et al., 1985). A new cycle of

sudden lake drainages began in 2007 (Mernild et al., 2008; Russell et al., 2011) and continues to the present. In August 2018 the water level of the ice-dammed lake on the northern margin of Russell Glacier was very low at just 415 m.asl and the wetted area was 0.48 km² (Fig. 7B). Lake drainage events also have been reported from two small nearby ice-dammed lakes (Russell et al., 1990; Carrivick et al., 2018) but these lakes did not fill up after being drained.

511512

513

514

515

516

517

518

519

520

521

522

523

524

525

526

527

528

529

530

531

506

507

508

509

510

The more recent floods from Russell Glacier ice dammed lake (IDL) have not only been studied at source (Russell et al., 2011; Carrivick et al., 2017b; Hasholt et al., 2018) but have also noted within gauged river water stage/discharge Watson River records at Kangerlussuaq (Mernild and Hasholt, 2009; Rennermalm et al., 2012; Hasholt et al., 2013; Yde et al. 2014, 2016), which is ~ 28 km down valley. The outburst floods affect fishing in the Kangerlussuaq fjord and farther beyond to coastal regions through sudden massive fluxes of suspended sediment and salinity changes (McGrath et al., 2010; Kjeldsen et al., 2014). Outburst floods from this part of the GrIS have been recognised in modern erosional and depositional landforms (Cesnulevicius et al., 2009; Carrivick et al., 2013), in Holocene braidplain deposits along the Watson River (Storms et al., 2012) and in terrestrial glacifluvial landforms situated far away from contemporary meltwater drainage and pertaining to the mid Holocene (Carrivick et al., 2017a). These glacifluvial landforms in the Russell Glacier area could be megaflood-type landforms because they are pervasive in the landscape despite having probably been formed in geologically-instantaneous time. They include bedrock canyons and spillways, streamlined bedrock hummocks, giant boulders mobilised by the floods (Fig. 2D), large-scale coarse gravel deltas and bars, erosional river terrace edges and large-scale outwash surfaces (Russell, 2007, 2009; Carrivick et al., 2013; Carrivick et al., 2017a). The diagnostic evidence of outburst floods in the Russell Glacier area extends to the sedimentology of the depositional landforms, which most distinctively comprises large-scale gravel-cobble cross-bedding that is often capped by an imbricated boulder lag (c.f. Maizels, 1997, 2002).

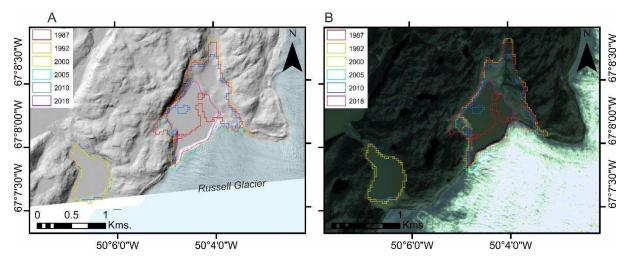


Figure 7. Ice-dammed lake on the northern margin of Russell Glacier in west Greenland with historical lake outlines derived from LandSat images (see Carrivick and Quincey, 2014) and from year 2018 Planet (2017) imagery, overlaid on the ArcticDEM mosaic (A) and a Planet (2017) image (B).

4.3 Kuannersuit Glacier

A 1.6 km long and 0.4 km wide ice-marginal lake formed at Kuannersuit Glacier (69°46′N, 53°15′W), which is on Qeqertarsuaq (formerly Disko Island) in west Greenland, as a result of a surge between 1995 and 1998 that advanced the glacier terminus by 10.5 km (Yde et al., 2019). The lake drained between the 11th and 13th August 2006 and did not re-fill but examination of the routing of water into and beyond the glacier before and after the drainage suggests that the outburst flood fundamentally changed the subglacial hydrological network (Yde et al., 2019). The most impressive landform produced by the outburst flood and exacerbated by the re-routed subglacial water was an ice-walled canyon through the Kuannersuit Glacier terminus (Yde et al., 2019) that is reminiscent of the ice-walled canyon produced in the 1996 Skeiðarárjökull outburst flood in Iceland (Russell et al., 2001; Burke et al., 2008). The surge produced a distinctive sedimentary signal in Kangerdluk (Disko Fjord) on Disko Island comprising diurnal laminations in fine-grained deposits and thin beds of sandy turbidites originating from slope failures on a delta front (Gilbert et al., 2002) but there has been no assessment of the sedimentological impact of the outburst flood.

4.4 Lake Tininnilik

Sudden ice-dammed lake drainage and glacier outburst floods have been reported from Lake Tininnilik (formerly known as Tiningilik) which is situated at 68° 46' N, 50° 25' W (Fig. 8A) for five occasions at ~ 10-year intervals between 1945 and 1985 (Braithwaite and Thomsen, 1984). Lake Tininnilik also outburst in 1993 and 2003 (Furuya and Wahr, 2005) and again in

2010 (Kelley et al., 2012). Braithwaite and Thomsen (1984) inferred a drainage time constant of 0.24 years and filling rates that varied by only about 10 % from one year to another. Furuya and Wahr (2005) found the total water volume lost during the 1993 jökulhlaup was ~ 2.3 km³. That volume is ~ 2/3 of the 1996 Grímsvötn outburst in Iceland (Gudmundsson et al., 1997) and ~ 1/4 of the volume of the flood generated by the 1918 eruption Katla in Iceland (Thorarinsson, 1974; Tómasson, 1996; Larsen, 2000), but we do not know over what time-frame the drainage lasted, so a peak discharge has never been proposed for floods from Lake Tininnilik. In August 2018 the level of Lake Tininnilik was above that in 2010, but still low at 207 m.asl and the wetted area was 28.94 km² (Fig. 8B).

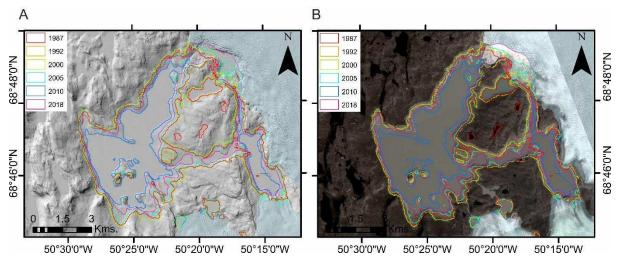


Figure 8. Lake Tininnilik in west Greenland with historical lake outlines derived from LandSat images (see Carrivick and Quincey, 2014) and from year 2018 Planet (2017) imagery, overlaid on the ArcticDEM mosaic (A) and a Planet (2017) image (B).

4.5 Unnamed lakes near the Amitsuloog Ice Cap

Qivittup Tasia (unofficial name) is a ~6 km² lake situated at 66°09'N, 50°54'W in west Greenland. It produced a jökulhlaup in August 2008 (Yde, 2011). Google Earth images indicate that it was full on 9th October 2009, drained on 22nd June 2011 and full on 11th July 2012. It appears partially drained in the ArcticDEM with a water level at 840 m.asl (Fig. 9A). No impacts of floods from Qivittup Tasia have ever been reported.

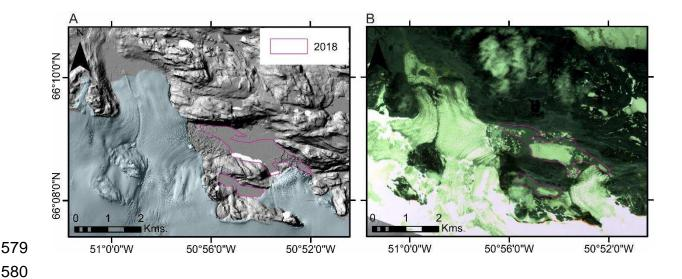


Figure 9. Qivittup Tasia (unofficial name) in west Greenland with lake outline for August 2018 derived from Planet (2017) imagery, overlaid on the ArcticDEM mosaic (A) and a Planet (2017) image (B).

Lake 860 (unofficial name by Olsen, 1986) at 66°00'N, 50°13'W just south of Amitsulooq Ice Cap and bordered by the Greenland Ice Sheet and Tasersiap Sermia (also known as Qaarajuttoq Ice Cap) (Fig. 10A) was reported by Olesen (1986) to have partially drained between 17th and 23rd August 1985. In 2018 it appeared full with a surface area of 85 km² (Fig. 10B). No impacts of floods from Lake 680 have ever been reported.

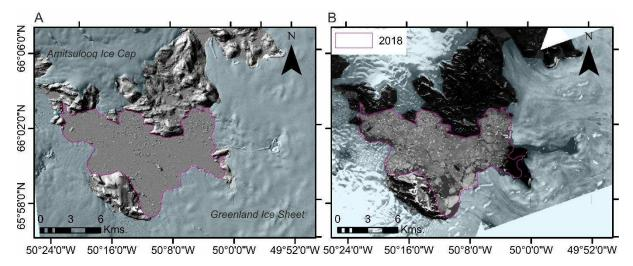


Figure 10. Lake 860 (unofficial name by Olsen, 1986) in west Greenland with lake outline for August 2018 derived from Planet (2017) imagery, overlaid on the ArcticDEM mosaic (A) and a Planet (2017) image (B).

4.6 Iluliallup Tasersua

Iluliallup Tasersua (previously known as Iluliagdlup Tasia) (Fig. 11A) is an ice-dammed lake situated at 65'45' N, 51'45' W that was first photographed in 1936 and repeated photographs since then and correspondence with people in Sukkertoppen, which is SW and 75 km away, has shown that the lake empties suddenly every five to seven years (Helk, 1966). When full, the lake has an area of 51 km² and when empty an area of 21 km² and the difference in the height of the water is ~ 180 m giving volume losses of ~ 6.4 km³ (Helk, 1966). That flood volume is comparable to the size of jökulhlaups in Iceland that produce megaflood-type impacts, but in contrast this is an ice-dammed lake outburst and not a volcanogenic flood. As with Lake Tininnilik, a peak discharge of outburst floods from Iluliallup Tasersua has never been proposed. The Iluliallup Tasersua floods route across valley-head sandar plains and into the fjord, so no distinctive flood impacts can be discerned in the terrestrial realm.

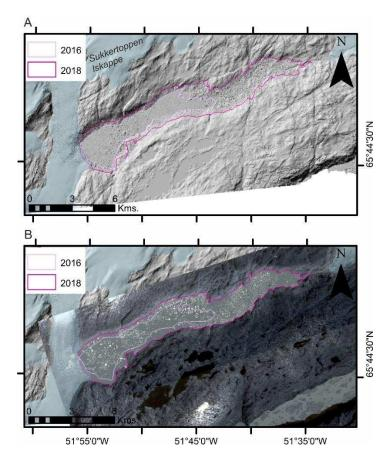


Figure 11. Iluliagdlup tasia in west Greenland with lake outlines derived from the ArcticDEM mosaic (A) and an August 2018 Planet (2017) image (B).

Iluliallup Tasersua was not considered by Carrivick and Quincey (2014) because it is not on the margin of the GrIS. However, it is evident in recent high-resolution data (Fig. 11B) that it

(i) recently drained in 2016 to an area of 14.03 km^2 (ii) had refilled to a total area of 32.99 km^2 by August 2018 (Fig. 11A) and (iii) thus in just a few years had ~ 100 m gain in water surface elevation and thus ~ 2 km^3 gain in volume.

619620

621

622

623

624

625

626

627

628

629

630

631

632

633

634

635

636

637

638

616

617

618

4.7 Ice-dammed lakes in Johan Dahl Land

Base Camp Lake (unofficial name) is an ice-dammed lake at 61° 26' N, 45° 20' W on the eastern margin of Nordbogletscher, Johan Dahl Land, south Greenland (Fig. 12). In 1984 Clement (1984) reported that it drained annually by a submarginal stream to the proglacial lake Nordbosø and that the maximum water level and timing of that was virtually the same each year over a five-year time period. Nordbosø and Lake Hullet (Fig. 12) were linked during the mid-Holocene as indicated by palaeo-shorelines and moraines (Weidick, 1963; Dawson, 1983). Clement (1984) noted that Base Camp Lake did not appear to leak during filling and this was also found to be the case at Russell Glacier by Carrivick et al. (2017b). However, a key difference between the drainages of Base Camp Lake and those at Russell Glacier is that at Base Camp Lake the tapping level, i.e. the water level immediately after drainage, changes each year, whereas at Russell Glacier the tapping level is constant and it is the maximum water level that varies (Carrivick et al., 2017). Furthermore, and unusually amongst Greenland icedammed lakes, the drainage of Base Camp Lake is slow at ~ 2 months, because water initially breaks through the ice and overflows a threshold eventually eroding its way into and under the ice to become thereafter entirely submarginal or englacial (Clement, 1984). Exceptionally large drainages, as recorded by extremely low water levels and water level reductions of ~ 64 m occurred in 1953 and 1980 (Clement, 1984). At maximum water level the volume of Base Camp Lake is 12.8 million m³ and the area is 0.8 km³.

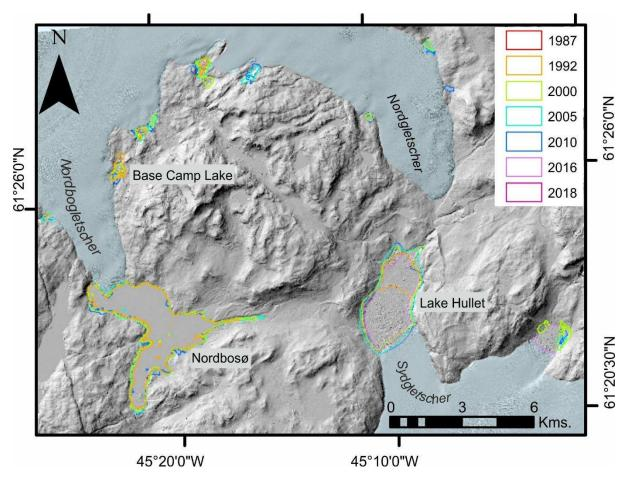


Figure 12. Lake Hullet, Nordbosø and Base Camp Lake Lake Isvand in Johan Dahl Land, south Greenland with historical lake outlines derived from LandSat images (see Carrivick and Quincey, 2014) and from year 2018 Planet (2017) imagery, overlaid on the ArcticDEM mosaic.

Lake Hullet situated at 61° 21'N, 45° 10' W and 28 km NE of Narssarssuaq in Johan Dahl Land (Fig. 12) is one of the biggest ice-dammed lakes in south Greenland (Weidick, 1963). It drains primarily through Sydgletscher, which is unusual for flowing up-valley, i.e. with a retrograde bed slope, but also through the Kiagtût Sermiat glacier with a total subglacial tunnel length of ~ 23 km (Dawson, 1983). Information about its sudden outbursts are available back to 1957 (see citations in Clement, 1983). At least ten outbursts have been reported, each occurring at the end of a summer season or in the autumn with an interval of ~ 2 years (Clement, 1983a, b). The Lake Hullet water level decreases in each sudden drainage by ~ 110 m and given that the lake has an area 6.5 km² then the volume drained is typically $\sim 600 \times 10^6$ m³. The 1981 outburst had a peak discharge of ~ 200 m³s¹¹ and a volume of 235×10^6 m³ (Dawson, 1983). The largest outburst has been reconstructed from palaeo-shorelines to be 950 x 10^6 m³ and was sufficient to cause pervasive landscape impact analogous to megaflood-type impacts via localised neotectonic crustal deformation; specifically faulting and displacement of shorelines, as well

as rapid deglaciation of the Rundesø glacier outlet lobe (Dawson, 1983). The Lake Hullet outbursts temporarily disrupt proglacial drainage, especially due to sudden and widespread and intense deposition of ice blocks. The floods inundate the river plain at Narssarssuaq and the enormous amount of fresh water affects the hydrographic system of the Tunugdliarfik fjord. In 2018 Lake Hullet was refilling from a water level elevation of 500 m.asl and from a minimum surface area of 5.2 km² (Fig. 13).




Figure 13. Lake Hullet with a water level at ~ 500 m.asl (A) and with steadily increasing water level throughout the summer of 2018 (B, C).

4.8 Qorlortorssup Tasia

Qorlortorssup Tasia (Fig. 14A) situated at 60° 55' N, 44° 51' W in south Greenland is fed by an ice-marginal lake within a basin that is empty of glacier ice. Mayer and Schuler (2005) report that this lake was impounded by an ice dam in 2005. This setting is similar to that at Russell Glacier and indeed so is the drainage event trigger: as the ice dam at Qorlortorssup Tasia thins it permits water to escape beneath it (Mayer and Schuler, 2005). The lake area increased from about 1.7 km² in 1942 to 2.25 km² in 1985 and during the same time the front of the dam retreated ~ 1 km, followed by a further retreat of 600 m between 1985 and 2003 (Mayer and Schuler, 2005). The final maximum extent of the lake in 2003 was 2.9 km² and ~ 55 x 106m³ of water drained during an eight to ten-day period (Mayer and Schuler, 2005). Mayer and Schuler (2005) noted that the 2003 outburst re-routed subglacial(?) water and that flow became at least an order of magnitude greater than before the lake drainage. In Carrivick and Quincey's (2014) analysis the lake was not detected as being ice-marginal (Fig. 14B) but in the analysis of this paper it can be shown that in August of 2018 the lake was not ice-dammed

and the lake level was low at 1040 m.asl and with an area of just 1.25 km² (Fig. 14A). There has never been an analysis of the impacts of floods from Qorlortorssup Tasia.

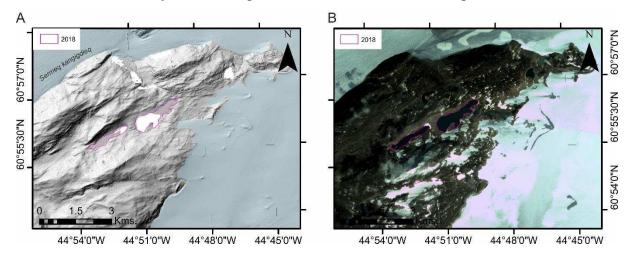


Figure 14. Qorlortorssup Tasia in south Greenland with lake outline derived from year 2018 Planet (2017) imagery, overlaid on the ArcticDEM mosaic (A) and a Planet (2017) image (B).

4.9 Ice-dammed lakes in Frederikshåb region

The ice-dammed lakes of Imaersartoq at 61° 57' N, 48° 28' W (Fig. 15A), Tordensø at 61° 33' N, 47° 56' W (Fig. 15A) and a temporary lake in the North Midternæs (61° 41' N, 47° 59' W) (Fig. 13A), part of Frederikshåb region of south Greenland, were all described by Higgins (1970). These three lakes empty periodically by subglacial drainage in the Frederikshab district, south-west Greenland. No landscaping impacts have been described for the floods from these lakes.

Drainages of Imaersartoq 'A' (Fig. 15B) which when full is 4.7 km², and of another 2 km² lake nearby and connected to it informally named as 'Imaersartoq B' (Higgins, 1970) have long been recognised to discharge ice bergs down valley into Sermilik fjord past the settlement of Narssalik (Fabricius, 1788; Rink, 1862, both cited in Higgins, 1970). The difference between high and low water levels in both lakes is about 50 m yielding drainage volumes of at least ~ 285 x 10⁶ m³ of water not accounting for water beneath the floating glacier termini (Higgins, 1970). Imaersartoq appeared to drain annually and usually in late August between 1942 and 1968 (Higgins, 1970).

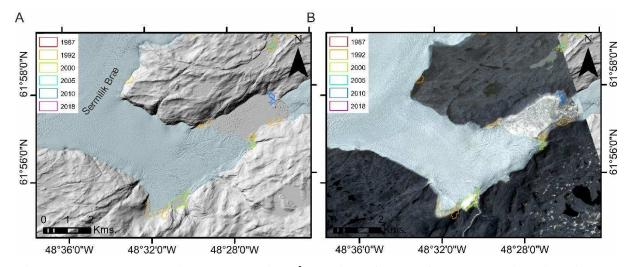


Figure 15. Imaersartoq in the Frederikshåb region of south Greenland with historical lake outlines derived from LandSat images (see Carrivick and Quincey, 2014) and from year 2018 Planet (2017) imagery, overlaid on the ArcticDEM mosaic (A) and a Planet (2017) image (B).

Tordensø is situated about 15 km east of the front of Sioralik Bræ (Fig. 16A) between the mainland of Midternæs and a large nunatak. Glaciers dam the lake at the east and west ends, in a situation comparable with Imaersartoq. The surface area of Tordensø at highest water levels is about 4.8 km², the maximum difference in water levels is ~ 160 m and so the volume of water released when Tordensø drains is of the order of 605 x 10⁶ m³, excluding water supporting the floating part of the west glacier at high water levels (Higgins, 1970). Tordensø probably emptied regularly, between 1942 and 1967 but at intervals of ~ 2 years (Higgins, 1970). In August 2018 the water level of Tordenso was at 360 m.asl and with an area of 3.74 km² (Fig. 16B).

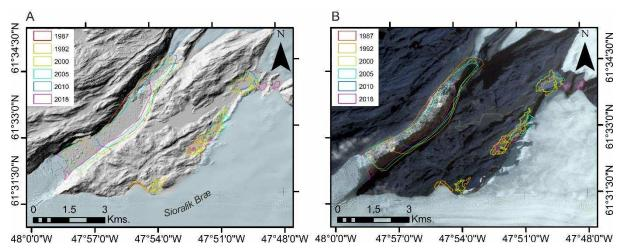


Figure 16. Tordensø in the Frederikshåb region of south Greenland with historical lake outlines derived from LandSat images (see Carrivick and Quincey, 2014) and from year 2018 Planet (2017) imagery, overlaid on the ArcticDEM mosaic (A) and a Planet (2017) image (B).

North Midternæs temporary lake (Fig. 17A) is situated ~ 20 km north-east of the front of Sermiligârssuk Bræ and has many lacustrine terraces surrounding it. These terraces could either mean that i) the critical water level for sudden lake drainage varies from year to year, or ii) the higher terraces were formed when the glacier front was differently configured or the glacier dam was higher/thicker (Higgins, 1970). The glacier dam is < 70 m high and in August 2018 the water level was very high at 499 m.asl. and was impounding up to 4.99 km² of lake water (Fig. 17B). Therefore the volume of water released during sudden drainage is ~ 70 x 10⁶ m³ and drainages occurred ~ annually between 1942 and 1967, typically in late July (Higgins, 1970).

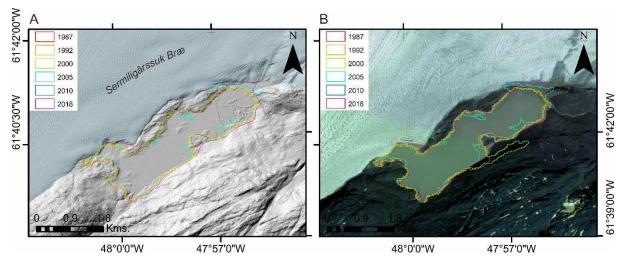


Figure 17. North Midternæs in the Frederikshåb region of south Greenland with historical lake outlines derived from LandSat images (see Carrivick and Quincey, 2014) and from year 2018 Planet (2017) imagery, overlaid on the ArcticDEM mosaic (A) and a Planet (2017) image (B).

4.10 A. P. Olsen Ice Cap

The only sudden lake drainages and consequent glacier outburst floods reported from locations other than west and south Greenland are those of an ice-dammed lake that is situated at 21° 23' W on the margin of an outlet glacier of the A. P. Olsen Ice Cap in north-east Greenland (Fig. 18A). Floods from this ice-dammed lake route 38 km along Store-Sødal and past Zackenberg research station, where there is a hydrological gauging station that has enabled their detection. The first known glacial lake outburst was in 2005 and since then floods have been virtually annual, with durations of just one to two days (APRI, 2018). The lake drained completely between 4th and 8th August 2017 from an area of 0.64 km² (Fig. 18B, C) but from Planet (2017) imagery there is no indication that it drained in 2018. The approximate volume of the outbursts is 5 to 10 x 10⁶ m³ (APRI, 2018) and that is sufficient to strongly influence suspended sediment,

mineral and nutrient exports from the catchment (Hasholt and Hagedorn, 2000; Hasholt et al., 2008; Søndergaard et al., 2015).

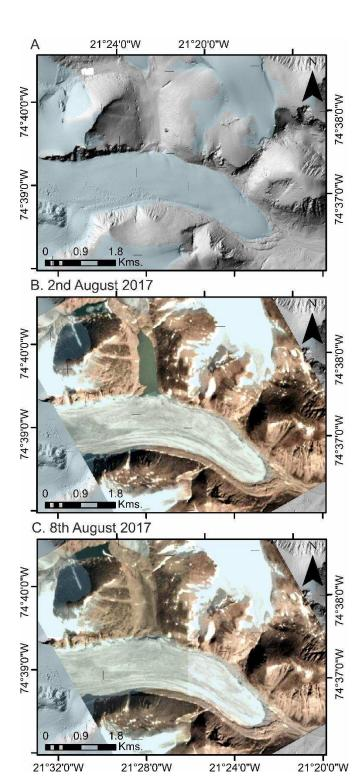


Figure 18. Ice-dammed lake on the eastern margin of an outlet glacier of the A. P. Olsen Ice Cap in north east Greenland as represented in the ArcticDEM mosaic (A) and as seen to have drained completely in August 2017 in Planet (2017) images (B, C).

5. The geological record of outburst floods from Iceland and Greenland

Given that glacier outburst floods are common in Iceland and Greenland, it stands to reason that they were also common in the past. However, there are two issues to identifying and understanding the geological record of outburst floods in Iceland and Greenland and these issues are no different to analyses of outburst floods and megafloods worldwide. Firstly, despite the sudden onset, high-magnitude nature of these flows both in terms of peak discharge and volume, the creation of diagnostic landforms and the subsequent preservation of those landforms is not necessarily guaranteed (Marren, 2005; Carrivick and Rushmer, 2006, 2009). For example, in terrestrial settings landforms can be created and destroyed within a single outburst flood, destroyed or subdued by successive floods or buried by sedimentation under normal flow conditions. Secondly, eventual detection of outburst flood landforms and sediments requires a variety of data, a coordinated research effort and expertise to piece together what will inevitably be a disparate and partly ambiguous set of landform and sedimentary evidence. Nonetheless, with care compelling models of the landscape impact of discrete extreme outburst floods events can be reconstructed (e.g. Lamb et al., 2014; Baynes et al., 2015b).

In Iceland the geological record of megafloods is limited to terrestrial settings in which the flood source was far from the coastline and in which contemporary environmental processes have been insufficient to remove or obscure that impact. The distal parts of the Jökulsá á Fjöllum, especially the Ásbyrgi and Dettifoss canyons (section 3.3), are perhaps the best examples but also the Gullfoss waterfall and the Hvítá canyon (section 3.1) have been attributed to sudden drainage of an extremely large proglacial lake. In contrast, there is widespread recognition of vast areas of outwash gravels deposited from high-energy outburst floods becoming hyperpycnal flows as they enter the ocean, especially off the south coast of Iceland, from both modern and ancient outburst floods (e.g. Lacasse et al., 1998; Carey et al., 2000; Geirsdóttir et al., 2000; Jennings et al., 2000; Maria et al., 2000; Mulder et al., 2003; Mulder and Chapron, 2011; Van Vliet-Lanoë et al., 2017).

In Greenland the situation of preserved megaflood impacts is similar to that in Iceland, whereby the majority of outburst floods discharge immediately onto valley-confined sandar or into fjords. Therefore even the very largest outburst floods leave very little diagnostic terrestrial landform and sedimentary evidence, but can be recognised in estuarine or fjord-head deltas (e.g. Storms et al., 2012). Where land-terminating parts of the Greenland Ice Sheet or

Greenland's peripheral glaciers and ice caps are far from the coastline, then evidence of past (Holocene) outburst floods has been recognised as bedrock canyons, streamlined hillocks, perched deltas and inactive outwash plains that are situated far from contemporary surface drainage routes (Carrivick et al., 2016). Additionally, in rare cases a suite of evidence can be brought together to unequivocally identify outburst floods in the Quaternary geological record in Greenland; Dam (2002) has shown that two valleys in the Nuussuaq Basin, west Greenland, were incised along normal faults and infilled by up to 120 m thick deposits of large-scale, lowangle, cross-bedded pebbly sandstones and conglomerates. These deposits have a sedimentology indicating rapid deposition from outburst flood(s) characterised by high concentrations of suspended coarse-grained sediment load (Dam, 2002). Dam also argued for a rapid decrease in that outburst flow and the establishment of a lacustrine environment within the valley(s). Dam (2002) reports that these deposits in west Greenland correspond to megaflood deposits described elsewhere by Baker (1973) and Carling (1996), for example, for glacier outburst floods in valley-confined settings and he asserts that a similar origin for the deposits in the Nuussuaq Basin is possible, although with an influence of tectonic faulting.

The few sediment cores that have been retrieved from offshore in Greenland come from estuaries and fjord heads and they all contain evidence of episodes of accumulation of vast volumes of relatively coarse-grained sediments and hyperpycnal deposits (e.g. Lloyd et al., 2005; Moros et al., 2006; Ó Cofaigh et al., 2013; Jennings et al., 2014; Gilbert et al., 2017). Most of these analyses have been conducted on ancient sediments and have not attributed a specific timing or duration to the emplacement of these deposits; i.e. a particular meltwater-sediment flux runoff regime has not been determined. It therefore seems reasonable to suggest that for most parts of Greenland the geological record of outburst floods, perhaps of megafloods, has yet to be detected. Indeed, Willems et al. (2011) have suggested that glacier outburst flood deposits in shallow marine settings are probably far more widespread than previously thought due to having similar sedimentological properties to normal proximal glacimarine accumulation.

Large glacier outburst floods in Iceland and Greenland might be detected in the geological record by identifying evidence of stress unloading as lakes suddenly drain, such as the faulted shorelines at Lake Hullet in west Greenland (Dawson, 1983). Alternatively, a seismic tremor can be caused by the propagation of an outburst flood wave through a pressurised glacier hydrological network, as noted at Grænalón in Iceland (Roberts et al., 2005). Evidence of

unloading or of seismic tremors cannot be uniquely diagnostic of outburst floods however because they have been noted in Greenland to be caused by normal ablation-fed water movement (e.g. Bartholomaus et al., 2015).

832 833

834

835

836

837

838

839

840

841

842

843

844

845

846

847

848

849

850

851

852

853

854

855

856

857

858

859

830

831

6. Future large glacier outburst floods in Iceland and Greenland

Over half of the volcanic systems in Iceland considered active in the Holocene are overlain by glacier ice (Pagnuex et al., 2015a). There is a relationship between glacier retreat and thinning and increased volcanic activity (Pagli and Sigmundsson, 2008; Tuffen, 2010); in Iceland renewed volcanic activity could clearly signal eruptions that give rise to jökulhlaups. Volcanically-generated glacier outburst floods are likely to persist for at least another two centuries, despite the impact of climate change on ice cover (Jóhannesson et al., 2012). Over the last few years, particularly in the wake of the Eyjafjallajökull eruption and associated floods, attention has been focused on the possibility of large jökulhlaups from Katla and Öræfajökull (e.g. Pagneux et al., 2015b). In July 2011, there was a deepening of ice cauldrons on Mýrdalsjökull and a glacial flood that swept away the Múlakvísl bridge and damaged sections of road (Veðurstofa Íslands, 2011). There have been seismic swarms over recent years, usually intensifying in late summer and autumn. Yet, if the seismic record is examined, similar unrest has taken place at Katla several times since the 1950s without resulting in an explosive eruption. Some studies indicate that there is magma storage in the roots of the volcano (Veðurstofa Íslands, 2018), but there are currently no signs of this moving. Öræfajökull has also been under greater surveillance recently. In November 2017, there was a period of increased seismic activity and an ice cauldron 1 km wide and 15 to 20 m deep developed in the ice-covered caldera, fuelling speculation about an eruption (McGarvie et al., 2017). The development of the ice cauldron was associated with geothermal activity in the Öræfajökull caldera from which there was a steady release of geothermal water through Kvíarjökull (Veðurstofa Íslands, 2017). It could be as little as 20 minutes from the eruption onset to floods reaching populated areas and infrastructure hence Öræfajökull, like Katla, is carefully monitored. The potential for floods large enough to exhibit megaflood attributes and impacts from both volcanoes exists, but the future temporal evolution of events in Katla and Öræfajökull, along with other glacierised volcanoes in Iceland, is uncertain.

860 861

862

863

In Greenland, ongoing climate change and consequent deglaciation is causing glacier termini to retreat and thin and thus according to the jökulhlaup cycle (Evans and Clague, 1994) successive floods would be expected to become smaller. However, recently many lakes have

drained apparently for the first time during the satellite era (Carrivick and Quincey, 2014) and some of these lakes are truly vast (e.g. Lake 480, Iluliallup Tasersua, Lake Tininnilik). Furthermore, ongoing climate change is also causing record ice surface melt across the GrIS and in July 2012, due to unusually warm air temperatures (e.g. Ngheim et al., 2012), ice melt was augmented by unprecedented supraglacial lake drainage (Fitzpatrick et al., 2014). Runoff from the GrIS, as recorded by a gauge on the Watson River at Kangerlussuaq, reached a record high, which was reached via a tripling of discharge in just two days (Mikkelsen et al., 2016). Whilst this event in Greenland in July 2012 was not itself an outburst flood in the strictest sense, the rapid onset, record flow magnitude and exceptional hydraulic power that it produced are all characteristics of an outburst flood. There has never been an analysis of the landscape impact of this latter type of flows, nor whether the record melt rapidly filled and/or caused drainage of any ice-marginal lakes in Greenland. As climate change proceeds, it is reasonable to expect more record melt, more record runoff and perhaps therefore large outburst floods in Greenland that are large enough to have megaflood-type impacts.

7. Conclusions

In terms of total flood volume or peak discharge, few glacier outburst floods in Iceland and Greenland are true megafloods. However, in terms of erosional and depositional impacts, which were formed over very short time scales (often hours to days) and which are pervasive in the landscape and geological record, several Iceland and Greenland jökulhlaups can be identified to have megaflood attributes, most notably in their extensive landscape impact. For these impacts to have been produced in this manner, then the hydraulics of these floods must have been comparable to those of megafloods, whether bed shear stress was sufficient to cause bedrock erosion, high sediment transport capacity (very high volume) and extreme flood competence permitting the transport very high calibre boulders where they were available (Fig. 2), for example.

Nonetheless, there is a still a question as to the extent to which the impacts of volcanically-generated floods, which account for the majority of jökulhlaups in Iceland, can be used as analogues to Quaternary megafloods, because the trigger mechanisms and hence the flood routing and resultant hydrograph are likely to be different. For example, floodwater routing through multiple outlets across the flanks of Kverkfjöll and Dyngjujökull on the north of Vatnajökull, or the multiple outlets attributed to single floods into the Markarfljót (e.g. Smith and Dugmore, 2006) are unlikely to be representative of many Quaternary ice-dammed lake

outburst floods where a dam breach and a single channel for initial floodwater egress is more likely.

In Greenland many more ice-dammed lakes and many more sudden ice-dammed lake outbursts probably occur than have been detected and reported. Of those lake drainages that have been reported, some have been of a volume that would suggest the resultant floods were capable of producing megaflood-type impacts. However, there has been no analysis of the landscapes and landforms downstream of large ice-dammed lakes in Greenland. The exception is at Russell Glacier, near Kangerlussuaq where the landscape in the vicinity Russell Glacier has been studied and does contain bedrock canyons and giant fluvially-transported boulders (Carrivick et al., 2016), which are megaflood-type landforms. Furthermore, almost all the ice-dammed lakes in Greenland that have been reported to have drained have done so multiple times within a few years as the lake basins refill with ablation-fed meltwater. This frequency of flooding in Greenland contrasts strongly with the decades in between volcanically-generated floods in Iceland and the millennia between the few megafloods in Iceland and megafloods elsewhere. This repeated outburst flooding in Greenland means i) sustained high sedimentation rates in confined valley sandar and so a flood signature in those sediments is obscured and ii) most impacts of Greenland floods are probably offshore.

More widely, there remain several unresolved questions in the study of large glacier outburst floods that are not specific to Iceland and Greenland floods but are important in determining the geomorphological and sedimentary impacts of extremely large jökulhlaups; i.e. a megaflood signature. For example, trigger mechanisms are negated in models of outburst flooding (c.f. Carrivick et al., 2017b). We cannot constrain the processes that occur at flood initiation sufficiently to be able to identify why some floods have a rapid rise to peak discharge and some develop more slowly. We rarely have enough data to parameterise and validate models of outburst floods that include sediment transport (e.g. Carrivick et al., 2009b, 2010, 2013) and geomorphological changes via bed and bank evolution (e.g. Guan et al., 2015).

Acknowledgements

Thank you to special issue editor Paul Carling for inviting us to contribute to this body of work and for his assistance with the scoping of this paper. Thank you to an anonymous reviewer and to Edwin Baynes who very helpfully suggested amendments to improve the coherence of this paper.

932

933

References

- Alho, P. and Aaltonen, J., 2008. Comparing a 1D hydraulic model with a 2D hydraulic model for the
- 935 simulation of extreme glacial outburst floods. Hydrological Processes: An International Journal,
- 936 22(10), pp.1537-1547.
- 937 Alho, P., Russell, A.J., Carrivick, J.L. and Käyhkö, J., 2005. Reconstruction of the largest Holocene
- 938 jökulhlaup within Jökulsá á Fjöllum, NE Iceland. Quaternary Science Reviews, 24(22), pp.2319-2334.
- 939 APRI., 2018. Glacier lake outburst flood in Greenland. http://www.polarresearch.at/glacier-lake-
- 940 outburst-flood-in-greenland/ last visited in November 2018.
- 941 Baker, V.R., 1973. Paleohydrology and sedimentology of Lake Missoula flooding in eastern
- Washington. Geol. Soc. Amer. Spec. Pap., 144, 79 pp.
- 943 Baker, V.R., 1996. Megafoods and glaciation. In: Late Glacial and Postglacial Environmental Changes
- 944 (Ed. Martini, I.P.), pp. 98-108. Oxford University Press, NY.
- Baker, V.R., 2002. High-energy megafloods: planetary settings and sedimentary dynamics. In:
- Martini, P., Baker, V.R., Garzon, G. (Eds.), Flood and Megaflood Processes and Deposits: Recent
- and Ancient Examples. IAS Special Publication 32, Blackwell, Oxford, UK, pp. 3-15.
- 948 Bartholomaus, T.C., Amundson, J.M., Walter, J.I., O'Neel, S., West, M.E. and Larsen, C.F., 2015.
- 949 Subglacial discharge at tidewater glaciers revealed by seismic tremor. Geophysical Research Letters,
- 950 42(15), pp.6391-6398.
- 951 Baynes, E.R., Attal, M., Dugmore, A.J., Kirstein, L.A. and Whaler, K.A., 2015a. Catastrophic impact of
- extreme flood events on the morphology and evolution of the lower Jökulsá á Fjöllum (northeast
- 953 Iceland) during the Holocene. Geomorphology, 250, pp.422-436.
- Baynes, E.R., Attal, M., Niedermann, S., Kirstein, L.A., Dugmore, A.J. and Naylor, M., 2015b. Erosion
- 955 during extreme flood events dominates Holocene canyon evolution in northeast Iceland. Proceedings
- of the National Academy of Sciences, 112 (8), pp. 2355-2360.
- 957 Bennett, M.R., Huddart, D. and McCormick, T. 2000. An integrated approach to the study of
- 958 glaciolacustrine landforms and sediments: a case study from Hagavatn, Iceland. Quaternary Science
- 959 Reviews 19, 633-665.
- 960 Björnsson, H., 1974. Explanation of jökulhlaups from Grímsvötn, Vatnajökull, Iceland. Jökull 24, 1-26.
- 961 Björnsson, H. 1975. Subglacial water reservoirs, jökulhlaups and volcanic eruptions. Jökull 25, 1-11.
- 962 Björnsson, H. 1976. Marginal and Supraglacial Lakes in Iceland. Jökull 26, 40-50.
- 963 Björnsson, H., 1977. The cause of jökulhlaups in the Skaftá river, Vatnajökull. Jökull 27, 71-78.
- 964 Björnsson, H., 1978. Subglacial Water Reservoirs, Jökulhlaups and Volcanic Eruptions. Jökull 25, 1-
- 965 15.
- 966 Björnsson, H., 1988. Hydrology of Ice Caps in Volcanic Regions 45, Societas Scientarium Islandica,
- 967 Reykjavík.
- 968 Björnsson, H., 1992. Jökulhlaups in Iceland: prediction, characteristics and simulation. Annals of
- 969 Glaciology 16, 95-106.
- 970 Björnsson, H., 1998. Hydrological characteristics of the drainage system beneath a surging glacier:
- 971 Nature 395, 771-774.
- 972 Björnsson, H., 2002. Subglacial lakes and jökulhlaups in Iceland. Global and Planetary Change, 35,
- 973 255-271.

- 974 Björnsson, H., 2010. Understanding jökulhlaups: from tale to theory. Journal of Glaciology 56, 1002-
- 975 1010.
- 976 Björnsson, H. and Einarsson, P. 1991. Volcanoes beneath Vatnajökull, Iceland: evidence from radio
- echo-sounding, earthquakes and jökulhlaups. Jökull 40, 147-168.
- 978 Björnsson, H., Pálsson, F., and Gudmundsson, M.T., 2000. Surface and bedrock topography of the
- 979 Mýrdalsjökull ice cap, Iceland: The Katla caldera, eruption sites and routes of jökulhlaups. Jökull 49,
- 980 29-46.
- 981 Braithwaite, R. J., and H. H. Thomsen (1984), Runoff conditions at Kuussuup Tasia, Christianshab,
- 982 estimated by modeling, Gletscher-Hydrol. Meddelelser 84(2), 23 pp., Greenlands Geol.
- 983 Underseegelse, Copenhagen.
- 984 Burke, M.J., Woodward, J., Russell, A.J., Fleisher, P.J. and Bailey, P.K., 2008. Controls on the
- 985 sedimentary architecture of a single event englacial esker: Skeiðarárjökull, Iceland. Quaternary
- 986 Science Reviews, 27(19-20), pp.1829-1847.
- 987 Carey, S., Maria, A. and Sigurdsson, H., 2000. Use of fractal analysis for discrimination of particles
- 988 from primary and reworked jökulhlaup deposits in SE Iceland. Journal of Volcanology and Geothermal
- 989 Research, 104(1-4), pp.65-80.
- 990 Carling, P.A., 1996. Morphology, sedimentology and palaeohydraulic significance of large gravel
- dunes, Altai Mountains, Siberia. Sedimentology, 43(4), pp.647-664.
- 992 Carling, P.A., 2013. Freshwater megaflood sedimentation: What can we learn about generic
- processes? Earth Science Reviews 125, 87-113.
- Carling, P.A., Martini, I.P., Herget, J., Boradavko, P. and Parnachov, S. 2009. Megaflood sedimentary
- 995 fill: Altai Mountains, Siberia. (Chapter 13) In: Burr, D.M., Carling, P.A. and Baker, V.R. (Eds.)
- Megaflooding on Earth and Mars. CUP, pp. 243-264.
- 997 Carling, P.A., Villaneuva, I., Herget, J., Wright, N., Boradavko, P. and Morvan, H. 2010. Unsteady 1D
- and 2D hydraulic models with ice dam break for Quaternary megaflood, Altai Mountains, southern
- 999 Siberia. Global and Planetary Change 70, 24-34.
- 1000 Carrivick, J.L. and Tweed, F.S., 2016. A global assessment of the societal impacts of glacier outburst
- floods. Global and Planetary Change, 144, pp.1-16.
- 1002 Carrivick, J.L. and Quincey, D.J., 2014. Progressive increase in number and volume of ice-marginal
- lakes on the western margin of the Greenland Ice Sheet. Global and Planetary Change, 116, pp.156-
- **1004** 163.
- 1005 Carrivick, J.L. and Rushmer, E.L., 2006. Understanding high-magnitude outburst floods. Geology
- 1006 Today, 22(2), pp.60-65.
- 1007 Carrivick, J.L. and Rushmer, E.L., 2009. Inter-and intra-catchment variations in proglacial
- 1008 geomorphology: an example from Franz Josef Glacier and Fox Glacier, New Zealand. Arctic,
- 1009 Antarctic, and Alpine Research, 41(1), pp.18-36.
- 1010 Carrivick, J.L. and Twigg, D.R., 2005. Jökulhlaup-influenced topography and geomorphology at
- 1011 Kverkfjöll, Iceland. Journal of Maps, 1(1), pp.7-17.
- 1012 Carrivick, J.L., 2004. Characteristics and impacts of jökulhlaups (glacial outburst floods) from
- 1013 Kverkfjöll, Iceland (Doctoral thesis, University of Keele, UK).
- 1014 Carrivick, J.L., 2006. Application of 2D hydrodynamic modelling to high-magnitude outburst floods: an
- example from Kverkfjöll, Iceland. Journal of Hydrology, 321(1-4), pp.187-199.
- 1016 Carrivick, J.L., 2007a. Hydrodynamics and geomorphic work of jökulhlaups (glacial outburst floods)
- 1017 from Kverkfjöll volcano, Iceland. Hydrological Processes: An International Journal, 21(6), pp.725-740.

- 1018 Carrivick, J.L., 2007b. Modelling coupled hydraulics and sediment transport of a high-magnitude flood
- and associated landscape change. Annals of Glaciology, 45, pp.143-154.
- 1020 Carrivick, J.L., 2009. Jökulhlaups from Kverkfjöll volcano, Iceland: modelling transient hydraulic
- phenomena. Megaflooding on Earth and Mars, p.273.
- 1022 Carrivick, J.L., 2011. Jökulhlaups: geological importance, deglacial association and hazard
- 1023 management. Geology Today, 27(4), pp.133-140.
- 1024 Carrivick, J.L., Russell, A.J. and Tweed, F.S., 2004a. Geomorphological evidence for jökulhlaups from
- 1025 Kverkfjöll volcano, Iceland. Geomorphology, 63(1-2), pp.81-102.
- 1026 Carrivick, J.L., Russell, A.J., Tweed, F.S. and Twigg, D., 2004b. Palaeohydrology and sedimentary
- impacts of jökulhlaups from Kverkfjöll, Iceland. Sedimentary Geology, 172(1-2), pp.19-40.
- 1028 Carrivick, J.L., Pringle, J.K., Russell, A.J. and Cassidy, N.J., 2007. GPR-derived sedimentary
- architecture and stratigraphy of outburst flood sedimentation within a bedrock valley system,
- Hraundalur, Iceland. Journal of Environmental & Engineering Geophysics, 12(1), pp.127-143.
- 1031 Carrivick, J.L., Russell, A.J., Rushmer, E.L., Tweed, F.S., Marren, P.M., Deeming, H. and Lowe, O.J.,
- 1032 2009a. Geomorphological evidence towards a de-glacial control on volcanism. Earth Surface
- 1033 Processes and Landforms, 34(8), pp.1164-1178.
- 1034 Carrivick, J.L., Manville, V. and Cronin, S.J., 2009b. A fluid dynamics approach to modelling the 18th
- March 2007 lahar at Mt. Ruapehu, New Zealand. Bulletin of Volcanology, 71(2), pp.153-169.
- 1036 Carrivick, J.L., Manville, V., Graettinger, A. and Cronin, S.J., 2010. Coupled fluid dynamics-sediment
- transport modelling of a Crater Lake break-out lahar: Mt. Ruapehu, New Zealand. Journal of
- 1038 hydrology, 388(3-4), pp.399-413.
- 1039 Carrivick, J.L., Turner, A.G., Russell, A.J., Ingeman-Nielsen, T. and Yde, J.C., 2013. Outburst flood
- 1040 evolution at Russell Glacier, western Greenland: effects of a bedrock channel cascade with
- intermediary lakes. Quaternary Science Reviews, 67, pp.39-58.
- 1042 Carrivick, J.L., Tweed, F.S., Carling, P., Alho, P., Marren, P.M., Staines, K., Russell, A.J., Rushmer,
- 1043 E.L. and Duller, R., 2013. Discussion of 'Field evidence and hydraulic modeling of a large Holocene
- 1044 jökulhlaup at Jökulsá á Fjöllum channel, Iceland' by Douglas Howard, Sheryl Luzzadder-Beach and
- 1045 Timothy Beach, 2012. Geomorphology, 201, pp.512-519.
- 1046 Carrivick, J.L., Yde, J., Russell, A.J., Quincey, D.J., Ingeman-Nielsen, T. and Mallalieu, J., 2017a. Ice-
- margin and meltwater dynamics during the mid-Holocene in the Kangerlussuaq area of west
- 1048 Greenland. Boreas, 46(3), pp.369-387.
- 1049 Carrivick, J.L., Tweed, F.S., Ng, F., Quincey, D.J., Mallalieu, J., Ingeman-Nielsen, T., Mikkelsen, A.B.,
- Palmer, S.J., Yde, J.C., Homer, R. and Russell, A.J., 2017b. Ice-dammed lake drainage evolution at
- 1051 Russell Glacier, West Greenland. Frontiers in Earth Science, 5, p.100.
- 1052 Carrivick, J.L., Yde, J.C., Knudsen, N.T. and Kronborg, C., 2018. Ice-dammed lake and ice-margin
- evolution during the Holocene in the Kangerlussuag area of west Greenland. Arctic, Antarctic, and
- 1054 Alpine Research, 50(1), p.S100005.
- 1055 Cesnulevicius et al. 2009. Morphology and sediments of ice-dammed lake after its outburst, West
- 1056 Greenland. Geologija, 51(1-2), 42-52.
- 1057 Clement, P., 1983a. Observationer omkring Hullet en isdæmmet sø i Sydgrønland. Dansk geol.
- 1058 Foren, Årsskrift for 1983, 65-71.
- 1059 Clement, P. 1983b. Glaciologiske undersøgelser i Johan Dahl Land 1982. Grønlands geol. Unders.
- 1060 Gletscher-hydrol. Aføtør 83/l, 56pp.
- 1061 Clement, P., 1984. The drainage of a marginal ice-dammed lake at Nordbogletscher, Johan Dahl
- Land, South Greenland. Arctic and Alpine Research, 16(2), pp.209-216.

- Dam, G., 2002. Sedimentology of magmatically and structurally controlled outburst valleys along rifted
- volcanic margins: examples from the Nuussuaq Basin, West Greenland. Sedimentology, 49(3),
- **1065** pp.505-532.
- Dawson, A.G., 1983. Glacier-dammed lake investigations in the Hullet Lake area, South Greenland.
- 1067 Meddelelser om Grønland, Geoscience, 11, 24pp.
- de Quay, G.S., Roberts, G.G., Rood, D.H. and Fernandes, V.M., 2019. Holocene uplift and rapid
- fluvial erosion of Iceland: A record of post-glacial landscape evolution. Earth and Planetary Science
- 1070 Letters, 505, pp.118-130.
- 1071 Dugmore, A.J. 1987. Holocene glacier fluctuations around Eyjafjallajökull, south Iceland: A
- tephrochronological study. Unpublished PhD thesis. Department of Geography, University of Aberdeen.
- 1073 Dugmore, A.J., Newton, A.J., Larsen, G. and Cook, G.T. 2000. Tephrochronology, environmental
- 1074 change and the Norse settlement of Iceland. Environmental Archaeology 5, 21-34.
- 1075 Duller, R.A., Mountney, N.P., Russell, A.J. and Cassidy, N.J. 2008. Architectural analysis of a
- 1076 volcaniclastic jökulhlaup deposit, southern Iceland: sedimentary evidence for supercritical flow.
- 1077 Sedimentology 55, 939-964.
- Duller, R.A., Warner, N.H., McGonigle, C., De Angelis, S., Russell, A.J. and Mountney, N.P. 2014.
- Landscape reaction, response and recovery following the catastrophic 1918 Katla jökulhlaup, southern
- 1080 Iceland. Geophysical Research Letters 41, 4214-4221.
- Dunning, S.A., Large, A.R.G., Russell, A.J., Roberts, M.J., Duller, R., Woodward, J., Mériaux, A.S.,
- Tweed, F.S. and Lim, M. 2013. The role of multiple glacier outburst floods in proglacial landscape
- evolution: the 2010 Eyjafjallajökull eruption, Iceland. Geology 41, 1123-1126.
- Einarsson, B., Magnússon, E., Roberts, M.J., Pálsson, F., Thorsteinsson, T., Jóhannesson, T. 2016a.
- 1085 A spectrum of jökulhlaup dynamics revealed by GPS measurements of glacier surface motion. Annals
- 1086 of Glaciology 57, 47-61.
- 1087 Einarsson, B., Jóhannesson, T., Thorsteinsson, T., Gaidos, E. and Zwinger, T. 2016b. Subglacial flood
- path development during a rapidly rising jökulhlaup from the western Skaftá cauldron, Vatnajökull,
- 1089 Iceland. Journal of Glaciology 63, 670-682.
- 1090 Einarsson, E.H., Larsen, G., and Thorarinsson, S., 1980. The Sólheimar tephra layer and the Katla
- eruption of 1357. Acta Naturalia Íslandica 28, 1-24.
- 1092 Einarsson, P., 2000. Course of events connected with the flood in Jökulsá á Sólheimasandi in July
- 1093 1999. Geoscience Society of Iceland, February Meeting, 2000, p. 14.
- 1094 Einarsson, P., Brandsdóttir, B., Gudmundsson, M.T., Björnsson, H., Grönvold, K., Sigmundsson, F.,
- 1095 1997. Center of the Iceland hotspot experiences volcanic unrest. EOS Transactions of the American
- 1096 Geophysical Union 78, 369. http://dx.doi.org/10.1029/97EO00237
- Einarsson, P., Soosalu, H., Sturkell, E., Sigmundsson, F., Geirsson, H., 2005. The activity at the central
- volcano Katla and its vicinity since 1999 and possible scenarios. In: Gudmundsson, M.T., Gylfason,
- 1099 Á.G. (Eds.), Evaluation of Risk Due to Volcanic Eruption in Western Mýrdalsjökull and Eyjafjallajökull.
- 1100 University Press, Reykjavík, Iceland, pp. 151-158 (in Icelandic).
- 1101 Eiriksdottir, E.S., Louvat, P., Gislason, S.R., Óskarsson, N. and Hardardóttir, J., 2008. Temporal
- variation of chemical and mechanical weathering in NE Iceland: evaluation of a steady-state model of
- erosion. Earth and Planetary Science Letters, 272(1-2), pp.78-88.
- 1104 Elíasson, S., 1977. Molar um jökulsárhlaup og Ásbyrgi.
- 1105 Evans, S.G. and Claque, J.J. 1994: Recent climatic change and catastrophic geomorphic processes in
- mountain environments. Geomorphology 10, 107-28.

- 1107 Everest, J., Bradwell, T., Jones, L. and Hughes, L. 2017. The geomorphology of Svínafellsjökull and
- 1108 Virkisjökull-Falljökull glacier forelands, southeast Iceland. Journal of Maps 13, 936-945.
- 1109 Fabricius, O. 1788: On the floating ice in the northern waters and particularly in the strait of Davis.
- 1110 Geogrl Rev. 45, 407-415.
- 1111 Fay, H., 2002. Formation of kettle holes following a glacial outburst flood (jökulhlaup), Skeiðarársandur,
- southern Iceland, in Snorasson, A., Finnsdóttir, H.P. and Moss, M., eds., The extremes of the Extremes:
- 1113 Extraordinary Floods, International Association of Hydrological Sciences Publication 271, 205-210.
- 1114 Fitzpatrick, A.A.W., Hubbard, A.L., Box, J.E., Quincey, D.J., Van As, D., Mikkelsen, A.P.B., Doyle, S.H.,
- Dow, C.F., Hasholt, B. and Jones, G.A., 2014. A decade (2002–2012) of supraglacial lake volume
- estimates across Russell Glacier, West Greenland. The Cryosphere, 8(1), pp.107-121.
- 1117 Flowers, G.E., Björnsson, H., Pálsson, F. and Clarke, G.K.C. 2004. A coupled sheet-conduit mechanism
- for jökulhlaup propagation. Geophysical Research Letters 31, L05401 (doi: 10.1029/2003GL019088).
- 1119 Freuchen, P. 1915: General observations as to natural conditions in the country traversed by the
- expedition. (Report of the 1st Thule Expedition, 1912). Meddr Grønland 51, 341-370.
- 1121 Furuya, M. and Wahr, J.M., 2005. Water level changes at an ice-dammed lake in west Greenland
- inferred from InSAR data. Geophysical research letters, 32(14).
- 1123 Geirsdóttir, Á., Hardardóttir, J. and Sveinbjörnsdóttir, Á.E., 2000. Glacial extent and catastrophic
- meltwater events during the deglaciation of Southern Iceland. Quaternary Science Reviews, 19(17-
- **1125** 18), pp.1749-1761.
- 1126 Gilbert, G.L., Cable, S., Thiel, C., Christiansen, H.H. and Elberling, B., 2017. Cryostratigraphy,
- sedimentology, and the late Quaternary evolution of the Zackenberg River delta, northeast
- 1128 Greenland. The Cryosphere 11, 1265 -1282.
- Gilbert, R., Nielsen, N., Möller, H., Desloges, J.R. and Rasch, M., 2002. Glacimarine sedimentation in
- 1130 Kangerdluk (Disko Fjord), West Greenland, in response to a surging glacier. Marine Geology, 191(1-
- **1131** 2), pp.1-18.
- 1132 Gordon, J.E. 1986. Glacial lake drainage near Søndre Strømfjord, West Greenland. Journal of
- 1133 Glaciology, 32(111), page 304.
- 1134 Guan, M., Wright, N.G., Sleigh, P.A. and Carrivick, J.L., 2015. Assessment of hydro-morphodynamic
- modelling and geomorphological impacts of a sediment-charged jökulhlaup, at Sólheimajökull, Iceland.
- 1136 Journal of Hydrology, 530, pp.336-349.
- 1137 Gudmundsson, M.T., Sigmunðsson, F., and Björnsson, H., 1997. Ice-volcano interaction of the 1996
- 1138 Gjálp subglacial eruption, Vatnajökull, Iceland. Nature 389, 954-957.
- 1139 Gudmundsson, M.T., Högnadóttir, Þ., Kristinsson, A.B., Guðbjörnsson, S., 2007. Geothermal activity in
- the subglacial Katla caldera, Iceland, 1999-2005, studied with radar altimetry. Annals of Glaciology 45,
- 1141 66-72.
- Hákonarson, M., 1860. Kötluhlaup í Jökulsá á Sólheimasandi: Íslendingur 1, 19th July.
- Haraldsson, H., 1981. The Markarfljót sandur area, southern Iceland: Sedimentological, petrographical
- and stratigraphical studies. Ph.D. Thesis, Uppsala University, Sweden.
- Hasholt, B. and Hagedorn, B., 2000. Hydrology and geochemistry of river-borne material in a high
- 1146 arctic drainage system, Zackenberg, Northeast Greenland. Arctic, Antarctic, and Alpine Research,
- **1147** 32(1), pp.84-94.
- Hasholt, B., van As, D., Mikkelsen, A.B., Mernild, S.H. and Yde, J.C., 2018. Observed sediment and
- solute transport from the Kangerlussuag sector of the Greenland Ice Sheet (2006–2016). Arctic,
- 1150 Antarctic, and Alpine Research, 50(1), p.S100009.

- Hasholt, B., Bech Mikkelsen, A., Holtegaard Nielsen, M. and Andreas Dahl Larsen, M., 2013.
- 1152 Observations of runoff and sediment and dissolved loads from the Greenland ice sheet at
- 1153 Kangerlussuaq, West Greenland, 2007 to 2010. Zeitschrift für Geomorphologie, Supplementary
- 1154 Issues, 57(2), pp.3-27.
- Hasholt, B., Mernild, S.H., Sigsgaard, C., Elberling, B., Petersen, D., Jakobsen, B.H., Hansen, B.U.,
- Hinkler, J. and Søgaard, H., 2008. Hydrology and transport of sediment and solutes at Zackenberg.
- Advances in Ecological Research, 40, pp.197-221.
- 1158 Helgason, J., 1987. Jarðfræðirannsóknir á Vatnasviði Jökulsár á Fjöllum við Möðrudal., Report OS-
- 1159 87005/VOD-01: Orkustofnun, Reykjavík.
- Helk, J. V. 1966: Glacier mapping in Greenland. Canadian Journal of Earth Science 3, 771-774.
- Higgins, A. K., 1970: On some ice-dammed lakes in Frederikshåb district, south-west Greenland.
- 1162 Meddelelser fra Dansk Geologisk Forening, 19: 378-397.
- Jennings, A., Syvitski, J., Gerson, L., Grönvold, K., Geirsdóttir, Á., Hardardóttir, J., Aandrews, J. and
- Hagen, S., 2000. Chronology and paleoenvironments during the late Weichselian deglaciation of the
- southwest Iceland shelf. Boreas, 29(3), pp.163-183.
- 1166 Jennings, A.E., Walton, M.E., Ó Cofaigh, C., Kilfeather, A., Andrews, J.T., Ortiz, J.D., De Vernal, A.
- and Dowdeswell, J.A., 2014. Paleoenvironments during Younger Dryas-E arly Holocene retreat of the
- 1168 Greenland Ice Sheet from outer Disko Trough, central west Greenland. Journal of Quaternary
- 1169 Science, 29(1), pp.27-40.
- 1170 Jóhannesson, T., 2002. The initiation of the 1996 jökulhlaup from Grímsvötn, Vatnajökull, Iceland, in
- 1171 Snorasson, A., Finnsdóttir, H.P., and Moss, M., eds., The extremes of the Extremes: Extraordinary
- 1172 Floods, International Association of Hydrological Sciences Publication 271, 57-64.
- 1173 Jóhannesson, T., Aðalgeirsdóttir, G., Ahlstrøm, A., Andreassen, L.M. Beldring, S., Björnsson, H.,
- 1174 Crochet, P. Einarsson, B., Elvehøy, H., Guðmundsson, S., Hock, R., Machguth, H., Melvold, K.,
- 1175 Pálsson, F., Radić, V., Sigurðsson, O., and Thorsteinsson, T. 2012. Hydropower, snow and ice. In
- 1176 Thorsteinsson, T. and Björnsson, H. (Eds.) Climate change and energy systems. Impacts, risks and
- adaptation in the Nordic and Baltic countries, pp 91-111. Copenhagen: Nordic Council of Ministers.
- 1178 Jónsson, J., 1982. Notes on the Katla volcanogenic debris flows. Jökull 32, 61-68.
- 1179 Kehew, A.E. and Lord, M.L. 1986. Origin and large-scale erosional features of glacial-lake spillways in
- the northern Great Plains. Geological Society of America Bulletin 97, 162-177.
- Kelley, S.E., Briner, J.P., Young, N.E., Babonis, G.S. and Csatho, B., 2012. Maximum late Holocene
- extent of the western Greenland Ice Sheet during the late 20th century. Quaternary Science Reviews,
- 1183 56, pp.89-98.
- 1184 Kirkbride, M.P., Dugmore, A.J. and Brazier, V., 2006. Radiocarbon dating of mid-Holocene megaflood
- deposits in the Jokulsa a Fjollum, north Iceland. The Holocene, 16(4), pp.605-609.
- 1186 Kjartansson, G., 1951. The Eruption of Hekla, 1947–48, II. 4. Water Flood and Mud Flows. Societas
- 1187 Scientiarum Islandica Reykjavik, 60 pp.
- 1188 Kjeldsen, K.K., Mortensen, J., Bendtsen, J., Petersen, D., Lennert, K. and Rysgaard, S., 2014. Ice-
- dammed lake drainage cools and raises surface salinities in a tidewater outlet glacier fjord, west
- 1190 Greenland. Journal of Geophysical Research: Earth Surface, 119(6), pp.1310-1321.
- 1191 Knudsen, O., and Russell, A.J., 1995. Jökulhlaup deposits at the Asbyrgi Canyon, northern Iceland:
- sedimentology and implications for flow type. In: Proceedings of The Extremes of The Extremes
- 1193 symposium, Reykjavik, Iceland, IAHS Publication (Vol. 271).

- Koch, J. P. and Wegener, A. 1930: Wissenschaftliche ergebnisse der Danischen expedition nach
- 1195 Dronning Louises-Land und quer fiber das Inlandeis von Nordgrønland 1912-13. Meddr Grønland 75,
- 1196 676 pp.
- 1197 Lacasse, C., Carey, S. and Sigurdsson, H., 1998. Volcanogenic sedimentation in the Iceland Basin:
- influence of subaerial and subglacial eruptions. Journal of Volcanology and Geothermal Research,
- **1199** 83(1-2), pp.47-73.
- 1200 Lamb, M.P., Mackey, B.H. and Farley, K.A., 2014. Amphitheater-headed canyons formed by
- megaflooding at Malad Gorge, Idaho. Proceedings of the National Academy of Sciences, 111(1),
- 1202 pp.57-62.
- 1203 Lapotre, M.G., Lamb, M.P. and Williams, R.M., 2016. Canyon formation constraints on the discharge
- of catastrophic outburst floods of Earth and Mars. Journal of Geophysical Research: Planets, 121(7),
- **1205** pp.1232-1263.
- 1206 Larsen, G., 2000. Holocene eruptions within the Katla volcanic system, south Iceland: Characteristics
- 1207 and environmental impact: Jökull 49, 1-28.
- Larsen, G., 2009. Katla: tephrochronology and eruption history. In: Krüger J; Schomacker A; Kjær KH,
- eds. The Mýrdalsjökull ice cap, Iceland: glacial processes, sediments and landforms on an active
- 1210 volcano. Amsterdam, The Netherlands: Elsevier Science, 23-49.
- 1211 Lloyd, J.M., Park, L.A., Kuijpers, A. and Moros, M., 2005. Early Holocene palaeoceanography and
- deglacial chronology of Disko Bugt, west Greenland. Quaternary Science Reviews, 24(14-15),
- **1213** pp.1741-1755.
- Maizels, J.K., 1989a. Sedimentology, palaeoflow dynamics and flood history of jökulhlaup deposits:
- 1215 palaeohydrology of Holocene sediment sequences in southern Iceland sandur deposits. Journal of
- 1216 Sedimentary Petrology 59, 204-223.
- 1217 Maizels, J.K., 1989b. Sedimentology and palaeohydrology of Holocene flood deposits in front of a
- 1218 jökulhlaup glacier, South Iceland, in Bevan, K. and Carling, P., eds., Floods: Hydrological,
- 1219 Sedimentological and Geomorphological Implications: an Overview. John Wiley & Sons, 239-253.
- Maizels, J.K., 1991. The origin and evolution of Holocene sandur deposits in areas of jökulhlaup
- drainage, south Iceland, in Maizels, J.K. and Caseldine, C., eds., Environmental Change in Iceland:
- 1222 Past and Present, Kluwer, Dordrecht, 267-302.
- 1223 Maizels, J.K. 1993. Lithofacies variations within sandur deposits: the role of runoff regime, flow
- dynamics and sediment supply characteristics. Sedimentary Geology 85, 299-325.
- Maizels, J.K., 1997. Jökulhlaup deposits in proglacial areas: Quaternary Science Reviews 16, 793-819.
- 1226 Maizels, J., 2002. Sediments and landforms of modern proglacial terrestrial environments. In Modern
- and past glacial environments (pp. 279-316).
- Maizels, J.K., and Dugmore, A.J., 1985. Lichenometric dating and tephrochronology of sandur deposits,
- 1229 Sólheimajökull area, southern Iceland: Jökull 35, 69-77.
- Malin, M.C., Eppler, D.B. 1981. Catastrophic Floods of the Jökulsá á Fjöllum, Iceland. Reports of
- 1231 Planetary Geology Program 1981, NASA Technical Memorandum 84211, Government Printing
- 1232 Office, Washington D.C., 272–273 pp.
- Maria, A., Carey, S., Sigurdsson, H., Kincaid, C. and Helgadóttir, G., 2000. Source and dispersal of
- jökulhlaup sediments discharged to the sea following the 1996 Vatnajökull eruption. Geological
- 1235 Society of America Bulletin, 112(10), pp.1507-1521.
- 1236 Marren, P.M., 2005. Magnitude and frequency in proglacial rivers: a geomorphological and
- sedimentological perspective. Earth-Science Reviews, 70(3-4), pp.203-251.

- Marren, P.M., Russell, A.J. and Rushmer, E.L., 2009. Sedimentology of a sandur formed by multiple
- jökulhlaups, Kverkfjöll, Iceland. Sedimentary Geology, 213(3-4), pp.77-88.
- Mayer, C. and Schuler, T.V., 2005. Breaching of an ice dam at Qorlortossup tasia, south Greenland.
- 1241 Annals of Glaciology, 42, pp.297-302.
- 1242 McGarvie, D., Stevenson, J.A. and Nicholls, P. 2017. Is Iceland's tallest volcano awakening? The
- 1243 Conversation, November 10th https://theconversation.com/amp/is-icelands-tallest-volcano-
- 1244 awakening-87132
- 1245 McGrath, D., Steffen, K., Overeem, I., Mernild, S.H., Hasholt, B. and Van Den Broeke, M., 2010.
- 1246 Sediment plumes as a proxy for local ice-sheet runoff in Kangerlussuag Fjord, West Greenland.
- 1247 Journal of Glaciology, 56(199), pp.813-821.
- Mernild, S.H. and Hasholt, B., 2009. Observed runoff, jökulhlaups and suspended sediment load from
- the Greenland ice sheet at Kangerlussuaq, West Greenland, 2007 and 2008. Journal of Glaciology,
- 1250 55(193), pp.855-858.
- Mernild, S.H., Hasholt, B., Kane, D.L. and Tidwell, A.C., 2008. Jökulhlaup observed at Greenland ice
- sheet. Eos, Transactions American Geophysical Union, 89 (35), pp.321-322.
- 1253 Mikkelsen, A.B., Hubbard, A., MacFerrin, M., Box, J.E., Doyle, S.H., Fitzpatrick, A., Hasholt, B.,
- Bailey, H.L., Lindbäck, K. and Pettersson, R., 2016. Extraordinary runoff from the Greenland ice sheet
- in 2012 amplified by hypsometry and depleted firn retention. The Cryosphere, 10(3), pp.1147-1159.
- Moros, M., Jensen, K.G. and Kuijpers, A., 2006. Mid-to late-Holocene hydrological and climatic
- variability in Disko Bugt, central West Greenland. The Holocene, 16(3), pp.357-367.
- Mulder, T., and Chapron, E., 2011, Flood deposits in continental and marine environments: Character
- and significance, in R. M. Slatt and C. Zavala, Eds., Sediment transfer from shelf to deep water—
- 1260 Revisiting the delivery system: AAPG Studies in Geology 61, p. 1–30.
- Mulder, T., J. P. M. Syvitski, S. Migeon, J.-C. Faugeres, and B. Savoye, 2003, Hyperpycnal turbidity
- 1262 currents: Initiation, behavior and related deposits: A review, in E. Mutti, G. S. Steffens, C. Pirmez, M.
- Orlando, and D. Roberts, eds., Turbidites: Models and problems: Marine and Petroleum Geology,
- 1264 Special Issue 20, no. 6–8, p. 861–882.
- 1265 Nghiem, S.V., Hall, D.K., Mote, T.L., Tedesco, M., Albert, M.R., Keegan, K., Shuman, C.A.,
- 1266 DiGirolamo, N.E. and Neumann, G., 2012. The extreme melt across the Greenland ice sheet in 2012.
- 1267 Geophysical Research Letters, 39(20).
- 1268 Nye, J.F. 1976. Water flow in glaciers: jökulhlaups, tunnels and veins. Journal of Glaciology 17, 181-
- **1269** 207.
- 1270 Ó Cofaigh, C., Andrews, J.T., Jennings, A.E., Dowdeswell, J.A., Hogan, K.A., Kilfeather, A.A. and
- 1271 Sheldon, C., 2013, Glacimarine lithofacies, provenance and depositional processes on a West
- 1272 Greenland trough-mouth fan. Journal of Quaternary Science, 28(1), pp.13-26.
- 1273 O'Connor, J.E. and Baker, V.R. 1992. Magnitudes and implications of peak discharges from Glacial
- 1274 lake Missoula. Geological Society of America Bulletin 104, 267-279.
- Olesen, O.B. 1986. Fourth year of glaciological field work at Tasersiaq and Qapiarfiup sermia, West
- 1276 Greenland. Rapport Grønlands Geologiske Undersøgelse, 130, 121-126.
- 1277 Pagli, C. and Sigmundsson, F. 2008 Will present day glacier retreat increase volcanic activity? Stress
- induced by recent glacier retreat and its effect on magmatism at the Vatnajökull ice cap, Iceland.
- 1279 Geophysical Research Letters 35, L09304.
- 1280 Pagneux, E., Karlsdóttir, S. Gudmundsson, M.T., Roberts, M.J. and Reynisson. V. 2015a. Volcanogenic
- 1281 floods in Iceland: an exploration of hazards and risks. In Pagneux, E., Gudmundsson, S., Karlsdóttir, S

- and Roberts, M.J. (Eds.) Volcanogenic floods in Iceland: An assessment of hazards and risks at
- 1283 Öræfajökull and on the Markarfljót outwash plain. Reykjavik: IMO, IES-UI, NCIP-DCPEM, p. 17-42.
- Pagneux, E., Gudmundsson, M.T., Karlsdottir, S. and Roberts, M.J. (Eds.) 2015b. Volcanogenic floods
- 1285 in Iceland: An assessment of hazards and risks at Öræfajökull and on the Markarfljót outwash plain.
- 1286 Reykjavík: IMO, IES-UI, NCIP-DCPEM.
- 1287 Planet Team (2017). Planet Application Program Interface: In Space for Life on Earth. San Francisco,
- 1288 CA. https://api.planet.com
- Porter, C.,; Morin, P., Howat, I., Noh, Myoung-Jon; Bates, B., Peterman, K., Keesey, S., Schlenk, M.,
- 1290 Gardiner, J., Tomko, K., Willis, M., Kelleher, C., Cloutier, M., Husby, E., Foga, S., Nakamura, H.,
- 1291 Platson, M., Wethington, M. Jr.; Williamson, C., Bauer, G., Enos, J., Arnold, G., Kramer, W., Becker,
- 1292 P., Doshi, A., D'Souza, C., Cummens, P., Laurier, F., Bojesen, M., 2018, "ArcticDEM",
- 1293 https://doi.org/10.7910/DVN/OHHUKH, Harvard Dataverse, V1, Accessed: November 2018.
- 1294 Rennermalm, A.K., Smith, L.C., Chu, V.W., Forster, R.R., Box, J.E. and Hagedorn, B., 2012.
- 1295 Proglacial river stage, discharge, and temperature datasets from the Akuliarusiarsuup Kuua River
- northern tributary, Southwest Greenland, 2008–2011. Earth System Science Data, 4(1), pp.1-12.
- 1297 Rink, H. 1862: Om vandets afløb fra det indre af Grønland ved kilder under isen. Naturhistorisk
- 1298 Ttdsskr. 3. række,l, 17 pp.
- 1299 Rist, S. 1967. Jökulhlaups from the Ice Cover of Mýrdalsjökull on June 25, 1955 and January 20, 1956.
- 1300 Jökull 17, 243-248.
- 1301 Rist, S., 1983. Floods and flood danger in Iceland. Jökull 33, 119-132.
- 1302 Roberts, M.J. 2005. Jökulhlaups: A Reassessment of Floodwater Flow Through Glaciers. Reviews of
- 1303 Geophysics 43 (RG1002). 1-21.
- Roberts, M.J. and Gudmundsson, M.T. 2015. Öræfajökull volcano: geology and historical floods. In
- Pagneux, E., Gudmundsson, S., Karlsdóttir, S and Roberts, M.J. (Eds.) Volcanogenic floods in Iceland:
- An assessment of hazards and risks at Öræfajökull and on the Markarfljót outwash plain. Reykjavik:
- 1307 IMO, IES-UI, NCIP-DCPEM, p. 17-42.
- 1308 Roberts, M.J., Pálsson, F., Guðmundsson, M.T., Björnsson, H. and Tweed, F.S. 2005. Ice-water
- 1309 interactions during floods from Grænalón glacier-dammed lake, Iceland. Annals of Glaciology 40, 133-
- 1310 138
- 1311 Roberts, M.J., Russell, A.J., Tweed, F.S., and Knudsen, Ó., 2000a. Rapid sediment entrainment and
- 1312 englacial deposition during jökulhlaups. Journal of Glaciology 153, 349-351.
- Roberts, M.J., Russell, A.J., Tweed, F.S., and Knudsen, Ó., 2000b. Ice fracturing during jökulhlaups:
- 1314 implications for englacial floodwater routing and outlet development. Earth Surface Processes and
- 1315 Landforms 25, 1429-1446.
- 1316 Roberts, M.J., Russell, A.J., Tweed, F.S., and Knudsen, Ó., 2001. Controls on englacial sediment
- deposition during the November 1996 jökulhlaup, Skeiðarárjökull, Iceland. Earth Surface Processes
- 1318 and Landforms 26, 935-952.
- 1319 Roberts, M.J., Tweed, F.S., Russell, A.J., Knudsen, Ó., and Harris, T.D., 2003. Hydrologic and
- 1320 geomorphic effects of temporary ice-dammed lake formation during jökulhlaups. Earth Surface
- 1321 Processes and Landforms 28, 723-737.
- Rudoy, A.N., 1988. The regime of intermontane ice-dammed lakes of south Siberia. Data Glacial
- Research, Academy of Science USSR 61, 36-42.
- 1324 Russell, A.J., 1989. A comparison of two recent jökulhlaups from an ice-dammed lake, Søndre
- 1325 Strømfjord, West Greenland. Journal of Glaciology, 35(120), pp.157-162.

- 1326 Russell, A.J., 2005. Catastrophic floods. In Selley, R.C., Cooks, I.R.M. and Primer, I.R. (Eds.)
- 1327 Encyclopedia of Geology. Elsevier Oxford pp. 628-641.
- 1328 Russell, A.J., 2007. Controls on the sedimentology of an ice-contact jökulhlaup-dominated delta,
- Kangerlussuaq, west Greenland. Sedimentary Geology, 193(1-4), pp.131-148.
- 1330 Russell, A.J., 2009. Jökulhlaup (ice-dammed lake outburst flood) impact within a valley-confined
- 1331 sandur subject to backwater conditions, Kangerlussuaq, West Greenland. Sedimentary Geology,
- **1332** 215(1-4), pp.33-49.
- 1333 Russell, A.J. and De Jong, C., 1988. Lake drainage mechanisms for the ice-dammed oberer
- russellsee, Søndre Strømfjord, West Greenland. Zeitsch. Gletscherk. Glazialg, 24, pp.143-147.
- Russell, A.J. and Knudsen, Ó., 1999a. Controls on the sedimentology of November 1996 jökulhlaup
- deposits, Skeiðarársandur, Iceland, in Smith, N.D., and Rogers, R., eds., Fluvial Sedimentology VI,
- 1337 International Association of Sedimentologists Special Publication 28, 315-329.
- Russell, A.J., and Knudsen, Ó., 1999b. An ice-contact rhythmite (turbidite) succession deposited during
- the November 1996 catastrophic outburst flood (jökulhlaup), Skeiðarárjökull, Iceland. Sedimentary
- 1340 Geology 127, 1-10.
- 1341 Russell, A.J., Aitken, J.F. and De Jong, C., 1990. Observations on the drainage of an ice-dammed
- lake in West Greenland. Journal of Glaciology, 36(122), pp.72-74.
- Russell, A.J., and Knudsen, Ó., 2002. The effects of glacier-outburst flood flow dynamics in ice-contact
- deposits: November 1996 jökulhlaup, Skeiðarársandur, Iceland, in Martini, I.P., Baker, V.R., and
- Garzón, G., eds., Flood and megaflood processes and deposits: recent and ancient examples, Special
- 1346 Publication of the International Association of Sedimentologists 32, 67-83.
- 1347 Russell, A.J., Carrivick, J.L., Ingeman-Nielsen, T., Yde, J.C. and Williams, M., 2011. A new cycle of
- jökulhlaups at Russell Glacier, Kangerlussuaq, West Greenland. Journal of Glaciology, 57(202),
- **1349** pp.238-246.
- Russell, A.J., Fay, H., Marren, P.M., Tweed, F.S. and Knudsen Ó. 2005. Icelandic jökulhlaup impacts.
- 1351 Caseldine, C.J., Russell, A.J., Knudsen, Ó. & Harðardóttir, H. (eds.) Iceland: Modern Processes and
- Past Environments. Developments in Quaternary Science 5, 154-203.
- Russell, A.J., Knudsen, O., Fay, H., Marren, P.M., Heinz, J. and Tronicke, J., 2001. Morphology and
- sedimentology of a giant supraglacial, ice-walled, jökulhlaup channel, Skeiðarárjökull, Iceland:
- implications for esker genesis. Global and Planetary Change, 28(1-4), pp.193-216.
- Russell, A.J., Knudsen, Ó., Fay, H., Marren, P.M., Heinz, J., and Tronicke, J., 2001. Morphology and
- 1357 sedimentology of a giant supraglacial, ice-walled, jökulhlaup channel, Skeiðarárjökull, Iceland:
- implications for esker genesis. Global and Planetary Change 28, 193-216.
- Russell, A.J., Roberts, M.J., Fay, H., Marren, P.M., Cassidy, N.J., Tweed, F.S., and Harris, T. 2006.
- 1360 Icelandic jökulhlaup impacts: implications for ice-sheet hydrology, sediment transfer and
- geomorphology. Geomorphology 75, 33-64.
- Russell, A.J., Tweed, F.S., Roberts, M.J., Harris, T.H., Gudmundsson, M.T., Knudsen, Ó. and Marren,
- 1363 P.M. 2010. An unusual jökulhlaup resulting from subglacial volcanism, Sólheimajökull, Iceland.
- 1364 Quaternary Science Reviews 29, 1363-1381.
- 1365 Sæmundsson, K., 1973. Straumrákaðarklappir í kringum Ásbyrgi. Náttúrufræðingurinn 43, 52-60.
- 1366 Scholz et al. 1988. Der Einfluss von Gletscherläufen auf die Schmelzwasserablagerungen des
- 1367 Russell-Gletschers bei Söndre Strömfjord (Westgrönland). Zeitschrift für Gletscherkunde und
- 1368 Glazialgeologie, 24(1), 55-74.

- 1369 Sgattoni, G., Gudmundsson, Ó., Einarsson, P.Lucchi, F., Li, K.L., Sadeghistorkhani, H., Roberts, R.
- and Tryggvason, A. 2017. The 2011 unrest at Katla volcano: Characterization and interpretation of the
- tremor sources. Journal of Volcanology and Geothermal Research 338, 63-78.
- 1372 Sigbjarnarson, G., 1967. The changing level of Hagavatn and glacial recession in this century. Jökull
- **1373** 17, 263-279.
- 1374 Sigurðsson, O and Williams, R.S. 2008. Geographic names of Iceland's Glaciers: Historic and Modern.
- 1375 U.S. Geological Survey.
- 1376 Sigurðsson O., Zóphóníasson, S. and Ísleifsson, E., 2000. Jökulhlaup úr Sólheimajökuli 18 Júlí 1999:
- 1377 Jökull 49, 75-80.
- 1378 Smith, K.T. and Dugmore, A.J. 2006. Jökulhlaups circa Landnam: mid- to late first millennium AD floods
- in south Iceland and their implications for landscapes of settlement. Geografiska Annaler 88A, 165-176.
- Smith, K.T. and Haraldsson, H. 2005. A late Holocene jökulhlaup, Markarfljót, Iceland: nature, impact
- and implications for future hazards. Jökull 55, 75-86.
- 1382 Snorrason, Á., Jónsson, P., Pálsson, S., Árnason, S., Víkingsson, S., Kaldal, I., 2002. November 1996
- 1383 jökulhlaup on Skeiðarársandur outwash plain, Iceland. in Martini, I.P., Baker, V.R., and Garzón, G.,
- eds., Flood and megaflood processes and deposits: recent and ancient examples, Special Publication
- of the International Association of Sedimentologists 32, 55-65.
- 1386 Søndergaard, J., Tamstorf, M., Elberling, B., Larsen, M.M., Mylius, M.R., Lund, M., Abermann, J. and
- 1387 Rigét, F., 2015. Mercury exports from a High-Arctic river basin in Northeast Greenland (74 N) largely
- 1388 controlled by glacial lake outburst floods. Science of the Total Environment, 514, pp.83-91.
- 1389 Soosalu, H., Jónsdóttir, K., Einarsson, P. 2006. Seismicity crisis at the Katla volcano, Iceland-signs of
- a cryptodome? Journal of Volcanology and Geothermal Research 153, 177-186.
- 1391 Staines, K.E.H. and Carrivick, J.L. 2015. Geomorphological impact and morphodynamic effects on flow
- 1392 conveyance of the 1999 jökulhlaup at Sólheimajökull, Iceland. Earth Surface Processes and Landforms
- 1393 40, 1401-1416.
- 1394 Staines, K.E.H., Carrivick, J.L., Tweed, F.S., Evans, A.J., Russell, A.J., Jóhannesson, T. and Roberts,
- 1395 M. 2014. A multi-dimensional analysis of proglacial landscape change at Sólheimajökull, southern
- 1396 Iceland. Earth Surface Processes and Landforms 40, 809-822.
- 1397 Storms, J.E., de Winter, I.L., Overeem, I., Drijkoningen, G.G. and Lykke-Andersen, H., 2012. The
- 1398 Holocene sedimentary history of the Kangerlussuaq Fjord-valley fill, West Greenland. Quaternary
- 1399 Science Reviews, 35, pp.29-50.
- 1400 Sturkell., E., Einarsson, P., Sigmundsson, F., Hooper, A., Ófeigsson, B.G., Geirsson, H., and Ólafsson,
- 1401 H. 2010. Katla and Eyjafjallajökull Volcanoes. Developments in Quaternary Sciences 13, 5-21.
- 1402 Sugden, D.E., Clapperton, C.M. and Knight, P.G., 1985. A jökulhlaup near Søndre Strømfjord, West
- 1403 Greenland, and some effects on the ice-sheet margin. Journal of Glaciology, 31(109), pp.366-368.
- 1404 Thorarinsson, S., 1939. The ice-dammed lakes of Iceland, with particular reference to their value as
- indicators of glacier oscillations. Geografiska Annaler 21A, 216-242.
- 1406 Thórarinsson, S., 1950. Glacier outbursts in the river Jökulsá a Fjöllum. Náttúrufræðingurinn 20, 113-
- **1407** 133
- 1408 Thorarinsson, S., 1953. Some new aspects of the Grímsvötn problem. Journal of Glaciology 2, 267-
- 1409 274.
- 1410 Thorarinsson, S., 1957. The jökulhlaup from the Katla area in 1955 compared with other jökulhlaups in
- 1411 Iceland. Jökull 7, 21-25.

- 1412 Thórarinsson, S., 1959. Some Geological Problems Involved in the Hydroelectric Development of the
- 1413 Jökulsá á Fjöllum. Report to the State Electricity Authority, Reykjavík, Iceland: 35 pp.
- 1414 Thórarinsson, S., 1974. Vötnin stríð. Saga Skeidarárhlaupa og Grímsvatnagosa [The swift flowing
- rivers: the history of Grímsvötn jökulhlaups and eruptions. In Icelandic]. Menningarsjóður, Reykjavík.
- 1416 Tómasson, H., 1973. Hamfarahlaup í Jökulsá a Fjöllum. Náttúrufræðingurinn 43, 12-34.
- 1417 Tómasson, H. 1993. Jökulstifluð vötn á Kili og hamfarahlaup í Hvitá í Árnessýslu. Náttúrufræðingurinn
- **1418** 62, 77-98.
- 1419 Tómasson, H., 1996. The jökulhlaup from Katla in 1918. Annals of Glaciology 22, 249-254.
- 1420 Tómasson, H., 2002. Catastrophic floods in Iceland. In: The Extremes of the Extremes: Extraordinary
- 1421 Floods. In: Snorrason, A., Finnsdóttir A.P., Moss, M., (Eds.), Proc. of a Symp. July 2000, Reykjavík,
- Publ. no. 271, IAHS Press, Wallingford, Oxfordshire, UK, pp. 121-126.
- Tuffen, H. 2010. How will melting of ice affect volcanic hazards in the twenty-first century? Philosophical
- 1424 Transactions of the Royal Society 368, 2535-2558.
- 1425 Tweed, F.S. 2011. Catastrophic Flooding. Encyclopedia of Snow, Ice and Glaciers. (Ed.) Singh, V.P.,
- 1426 Singh, P. and Haritashya, U.K. Encyclopedia of Earth Sciences Series, Springer, Dordrecht, pp. 112-
- 1427 113.
- 1428 Tweed, F. S., and Russell, A.J., 1999. Controls on the formation and sudden drainage of glacier-
- 1429 impounded lakes: implications for jökulhlaup characteristics: Progress in Physical Geography 23, 79-
- 1430 110.
- 1431 Van Vliet-Lanoë, B., Schneider, J.L., Guðmundsson, Á., Guillou, H., Nomade, S., Chazot, G., Liorzou,
- 1432 C. and Guégan, S., 2017. Eemian estuarine record forced by glacio-isostasy (southern Iceland)—link
- with Greenland and deep sea records. Canadian Journal of Earth Sciences, 55(2), pp.154-171.
- 1434 Veðurstofa Íslands ((Icelandic Meteorological Office). 2011. Glacier-outburst flood from Mýrdalsjökull.
- 1435 https://en.vedur.is/about-imo/news/nr/2236
- 1436 Veðurstofa Íslands (Icelandic Meteorological Office). 2017. Monitoring Öræfajökull.
- 1437 http://en.vedur.is/about-imo/news/monitoring-oraefajokull
- 1438 Veðurstofa Íslands (Icelandic Meteorological Office). 2018. 100 years since Katla erupted.
- 1439 https://en.vedur.is/about-imo/news/100-years-since-katla-erupted
- 1440 Waitt, R.B., 1998. Cataclysmic flood along Jökulsá á Fjöllum, north Iceland, compared to repeated
- 1441 colossal jökulhlaups of Washington's channelled scabland. 15th Int. Sedimentol. Congr., Alicante,
- 1442 Abstracts: 811-12.
- Waitt, R.B., 2002. Great Holocene floods along Jökulsá á Fjöllum, north Iceland. In: Martini, P., Baker,
- 1444 V.R., Garzon, G. (Eds.), Flood and Megaflood Processes and Deposits: Recent and Ancient
- 1445 Examples. IAS Special Publication 32, Oxford, UK, pp. 37-51.
- Walder, J.S., Costa, J.E., 1996. Outburst floods from glacier-dammed lakes: the effect of mode of
- drainage on flood magnitude. Earth Surface Processes and Landforms 21, 701-723.
- 1448 Weidick, A., 1963: Ice margin features in the Julianehab district, South Greenland. Meddelelser om
- 1449 Grenland, 163(3). 133 pp.
- 1450 Weidick, A. and Citterio, M., 2011. The ice-dammed lake Isvand, West Greenland, has lost its water.
- 1451 Journal of Glaciology, 57(201), pp.186-188.
- Weidick, A., and Olesen, O.B., 1980, Hydrological basins in West Greenland Grønlands Geologiske
- 1453 Undersegelse, Report No. 94, 51 p.

- Willems, B.A., Powell, R.D., Cowan, E.A. and Jaeger, J.M., 2011. Glacial outburst flood sediments
- 1455 within Disenchantment Bay, Alaska: implications of recognizing marine jökulhlaup deposits in the
- stratigraphic record. Marine Geology, 284(1-4), pp.1-12.
- 1457 Yde, J.C. 2011. Greenland glaciers outside the ice sheet. In: Encyclopedia of Snow, Ice, and
- 1458 Glaciers, 478-484.
- 1459 Yde, J.C., Knudsen, N.T., Hasholt, B. and Mikkelsen, A.B., 2014. Meltwater chemistry and solute
- export from a Greenland ice sheet catchment, Watson River, West Greenland. Journal of Hydrology,
- **1461** 519, pp. 2165-2179.
- 1462 Yde, J.C., Knudsen, N.T., Steffensen, J.P., Carrivick, J.L., Hasholt, B., Ingeman-Nielsen, T.,
- 1463 Kronborg, C., Larsen, N.K., Mernild, S.H., Oerter, H. and Roberts, D.H., 2016. Stable oxygen isotope
- variability in two contrasting glacier river catchments in Greenland. Hydrology and Earth System
- 1465 Sciences, 20(3), pp.1197-1210.
- 1466 Yde, J.C., Žárský, J.D., Kohler, T.J., Knudsen, N.T., Gillespie, M.K. and Stibal, M., 2019. Kuannersuit
- 1467 Glacier revisited: Constraining ice dynamics, landform formations and glaciomorphological changes in
- the early quiescent phase following the 1995–98 surge event. Geomorphology, 330, pp. 89-99.